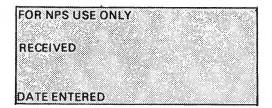


Form No. 10-301a (Rev. 10-74)

UNITED STATES DEPARTMENT OF THE INTERIOR NATIONAL PARK SERVICE

NATIONAL REGISTER OF HISTORIC PLACES PROPERTY PHOTOGRAPH FORM




SEE INSTRUCTIONS IN HOW TO COMPLETE NATIONAL REGISTER FORMS TYPE ALL ENTRIES -- ENCLOSE WITH PHOTOGRAPH

| 1 | NAME | | | | | | | | | |
|---|------------------------------|------|----------|--------------------|---------------|----------|------------------|--|-------------------|--|
| | HISTORIC | Joh | n Philip | Sousa | Home | | | | | |
| | AND/OR COMM | | n Philip | Sousa | Home | | | | | |
| 2 | LOCAT | ION | 1 | | | , | | | | |
| | city.town Port Was | hing | ton | | VICINITY OF | | COUNTY Nassau | | state New York | |
| 3 | РНОТО | RE | FEREM | NCE | | | | | | |
| | PHOTO CREDIT R. E. Greenwood | | | DATE OF PHOTO 1975 | | | | | | |
| | NEGATIVE FILE | D AT | Histori | ic Site | s Survey, Was | hington, | D.C. | | | |

IDENTIFICATION

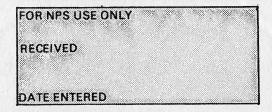
DESCRIBE VIEW. DIRECTION. ETC. IF DISTRICT. GIVE BUILDING NAME & STREET south (end) elevation of the main house, with Manhasset Bay in the left background.



Form No. 10-301a (Rev. 10-74)

UNITED STATES DEPARTMENT OF THE INTERIOR NATIONAL PARK SERVICE

NATIONAL REGISTER OF HISTORIC PLACES PROPERTY PHOTOGRAPH FORM



SEE INSTRUCTIONS IN HOW TO COMPLETE NATIONAL REGISTER FORMS TYPE ALL ENTRIES -- ENCLOSE WITH PHOTOGRAPH

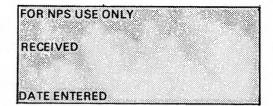
| 1 NAME | | |
|---|------------------|-------------------|
| HISTORIC John Philip Sousa Home | | |
| AND/OR COMMON John Philip Sousa Home | | |
| 2 LOCATION | | |
| CITY, TOWNVICINITY OF Port Washington | COUNTY Nassau | STATE New York |
| 3 PHOTO REFERENCE | | |
| PHOTO CREDIT R.E. Greenwood | DATE OF PHOTO | 1975 |
| NEGATIVE FILED AT Historic Sites Survey, Washington, | | |
| 4 IDENTIFICATION | | |
| DESCRIBE VIEW, DIRECTION, ETC. IF DISTRICT, GIVE BUILDING NAME & STREET | | ΡΗΟΤΟ ΝΟ. |
| south stable and west garage elevations | 5 | |



Form No. 10-301a (Rev. 10-74)

UNITED STATES DEPARTMENT OF THE INTERIOR NATIONAL PARK SERVICE

NATIONAL REGISTER OF HISTORIC PLACES PROPERTY PHOTOGRAPH FORM



SEE INSTRUCTIONS IN HOW TO COMPLETE NATIONAL REGISTER FORMS TYPE ALL ENTRIES -- ENCLOSE WITH PHOTOGRAPH

| 1 NAME | | | | |
|---|------------------------------|--------|----------|--|
| HISTORIC John Philip Sousa Hom | e | | | |
| AND/OR COMMON John Philip Sousa Hom | e | | | |
| 2 LOCATION | | | | |
| CITY. TOWN | VICINITY OF | COUNTY | STATE | |
| Port Washington | | Nassau | New York | |
| 3 PHOTO REFERENCE | | | | |
| PHOTO CREDIT R. E. Greenwood | PHOTO CREDIT R. E. Greenwood | | | |
| NEGATIVE FILED AT Historic Sites Survey, Washington, D.C. 20240 | | | | |
| IDENTIFICATION | | | | |

DESCRIBE VIEW, DIRECTION, ETC. IF DISTRICT, GIVE BUILDING NAME & STREET

west end and south elevation of house wing

PHOTO NO.

INT: 2983-75