Department of Commerce · National Oceanic & Atmospheric Administration · National Weather Service

NATIONAL WEATHER SERVICE INSTRUCTION 10-513

October 12, 2015

Operations and Services Public Weather Services, NWSPD 10-5

WFO WINTER WEATHER PRODUCTS SPECIFICATION

NOTICE: This publication is available at: http://www.nws.noaa.gov/directives/.

OPR: AFS21 (D. Soroka) **Certified by:** AFS2 (E. Jacks)

Type of Issuance: Routine.

SUMMARY OF REVISIONS: This instruction supersedes NWSI 10-513, "WFO Winter Weather Products Specification," effective March 5, 2013. The following revisions were made to this instruction:

- 1. Changed OPR from P. Stokols to D. Soroka.
- 2. Changed Signature Authority from David B. Caldwell to Andrew D. Stern, and office from Climate, Water, and Weather Services to Analyze, Forecast and Support Office.
- 3. Removed incorrect verbiage under Table 4 which said, "An attribution phrase is not necessary for Wind Chill Warnings and Advisories."
- 4. Removed all mention of using SPS for Winter Storm Outlooks in 5.2.
- 5. Amended 6.2.2.4 Table 1 to add Singular/Multiple Event and Impact Driven Event.
- 6. Amended 6.3.4.1.2 to encourage brief, non-repetitive Overview section.
- 7. Corrected 6.3.4.2.1 3rd bullet to read Table 3 instead of Table 2.
- 8. Corrected Table 3 to mention watch/warning in addition to advisory in a few locations.
- 9. Amended wording in 6.3.4.2.2 (c) to indicate attribution line will not be included for follow-up issuances where the event-specific phenomenon remains the same.
- 10. Corrected 6.3.4.2.3 section b to read Table 4 instead of Table 3.
- 11. Edited Figure 1 to include attribution line will not be used on follow-up issuances when event specific criteria remains the same.
- 12. Added 6.5.3 Upgrade Warning with a Warning.
- 13. Added 6.5.3.1 Upgrade Warning with a Warning Segment Example.
- 14. Amended wording in 6.6.1 on Upgrading Warning to Warning.
- 15. Edited examples in Appendix A sections 4 and 5 to eliminate attribution line on follow-up issuances where the event-specific phenomenon remains the same.
- 16. Added new examples in Appendix A for Blizzard and Ice Storm Warnings and example of new upgrade from Winter Storm Warning to Blizzard Warning.
- 17. Fixed incorrect 10-1710 Header in Appendices B and C.
- 18. Added new Appendix D to include Regional Winter Storm/Heavy Snow criteria.

Signed	September 28, 2015
Andrew D. Stern	Date
Director, Analyze, Forecast	
and Support Office	

<u>Ta</u>	able of Contents	Page
1	Introduction	4
2	Winter Weather Event and Definitions	4
	2.1 Winter Weather Event	
	2.2 Winter Weather Event Beginning Time	4
	2.3 Winter Weather Event Ending Time	4
3	Introduction	4
	3.1 Outlook	4
	3.2 Watch	4
	3.3 Warning / Advisory	4
4	Forecaster Judgment.	5
5	Winter Storm Outlook (product category HWO)	
	5.1 Mission Connection	5
	5.2 Issuance Guidelines	5
	5.3 Technical Description	
6	Winter Weather Watches, Warnings and Advisories (product category WSW)	
	6.1 Mission Connection	5
	6.2 Issuance Guidelines	
	6.2.1 Creation Software	6
	6.2.2 Issuance Criteria	
	6.2.2.1 Winter Weather Watches Issuance Criteria	
	6.2.2.2 Winter Weather Warning and Advisory Criteria	
	6.2.2.3 Impact Criteria	
	6.2.2.4 Winter Weather Products	6
	6.2.2.5 Multiple Segments	
	6.2.2.6 Forecast Snowfall Criteria	
	6.2.3 Issuance Time	
	6.2.3.1 Winter Storm Watch Issuance Time	
	6.2.3.2 Winter Weather Warning / Advisory Issuance Time	
	6.2.4 Valid Time	
	6.2.4.1 Event Beginning Time	
	6.2.4.2 Event Ending Time	
	6.2.5 Product Expiration Time	
	6.2.5.1 Winter Weather Watch Expiration Time	
	6.2.5.2 Winter Weather Warning or Advisory Expiration Time	
	6.3 Technical Description	
	6.3.1 UGC Type	
	6.3.2 Mass News Disseminator Broadcast (MND) Instruction Line	
	6.3.3 MND Product Type Line	
	6.3.4 WSW Content	
	6.3.4.1 Overview Section	
	6.3.4.1.1 Overview Headline	

6.3.4.1.2	Overview Text	11
6.3.4.2 Segme	nted Forecast Information	11
6.3.4.2.1	Watch, Warning, Advisory Headline	11
6.3.4.2.2	Descriptive Text	13
6.3.4.2.3	Order of Segments	16
6.3.4.2.4	Order of Headlines	16
6.3.5 Format		16
6.4 Updates, Cancella	tions and Corrections	18
	Watch Update Time Frame	
6.4.2. Minimum	Warning/Advisory Update Times Frame	18
	Vatch to Warning or Advisory	
	de Watch to Warning Example	
	Advisory to Warning	
	de Advisory to Warning Segment Example	
6.5.2 Upgrade A	Advisory to Warning	20
	g or Advisories	
6.6.1 Replacing	Warning with a Warning	21
-	e Ice Storm Warning with Winter Storm Warning Segment	
6.6.2 Replace A	dvisory with Advisory	21
6.6.2.2 Replac	e Freezing Rain Advisory with Winter Weather Advisory	22
APPENDIX A Winter Wea	ather Product Examples	A-1
APPENDIX B Winter Wea	ather Definitions	B-1
	ime Phrases	
APPENDIX D Regional W	Tinter Storm Warning / Snow Criteria	D-1

1 Introduction. This Instruction describes the winter weather products issued by National Weather Service (NWS) Weather Forecast Offices (WFOs), and provides guidelines associated with these products, along with detailed content and format for each product type.

2 Winter Weather Event and Definitions.

- **2.1 Winter Weather Event.** A winter weather event is a meteorological phenomenon that impacts public safety, transportation, and/or commerce, and typically occurs during the climatological winter season.
- **2.2 Winter Weather Event Beginning Time.** A winter weather event begins when public safety, transportation and/or commerce are adversely affected as a direct result of the expected or occurring meteorological conditions.
- **2.3 Winter Weather Event Ending Time.** A winter weather event ends when meteorological conditions no longer pose a threat to public safety, transportation and / or commerce, or when such conditions are forecast to end.
- **Multi-tiered Concept.** The NWS winter weather warning program will use, when appropriate, the multi-tiered concept to increase public awareness and promote a proper response to the impending hazardous winter weather event. Generically, the multi-tiered concept is: Outlook, Watch, Warning/Advisory.
- **3.1 Outlook.** An outlook is used to indicate that a hazardous winter weather event may develop. It is intended to provide information to those who need considerable lead time to prepare for the event.
- **3.2 Watch.** A watch is used when the risk of a hazardous winter weather event has increased, but its occurrence, location, and / or timing is still uncertain. It is intended to provide enough lead time so those who need to set their plans in motion can do so.
- **3.3 Warning / Advisory.** These products are issued when a hazardous winter weather event is occurring, is imminent, or has a very high probability of occurrence. A warning is used for conditions posing a threat to life or property. An advisory is for less serious conditions that cause significant inconvenience and, if caution is not exercised, could lead to situations that may threaten life and / or property.

To properly apply the multi-tiered concept, it is important to have agreement for the tiers used by forecast staff and other affected WFOs to reach a forecast consensus. This will enhance consistency with respect to geographical / time discontinuities, especially for outlooks and

watches. Proper coordination will enable the NWS to speak with one voice when alerting users to the potential for such an event.

4 Forecaster Judgment. Written instructions cannot address every operational situation. All WFO personnel exercise initiative and professional judgment to minimize risk to public safety and property and the needs of users in situations not explicitly covered by written instructions. Protection of life and property takes precedence in these decision making processes. As such, criteria for winter storm watches, warnings and advisories are considered as guidance only, not strict thresholds. Forecasters may issue products based upon lower criteria if the event in question poses a significant threat to life due to timing or other circumstances. For example, an advisory or warning may be appropriate for a minor snowfall event that takes place near rush hour, even if forecasted amounts do not meet strict criteria.

5 Winter Storm Outlook (product category HWO).

- **5.1 Mission Connection.** Winter storm outlooks provide our users and partners three to seven (3-7) day advance notice of a hazardous winter weather event which has the potential to threaten life or property. The primary goal of this product is to provide information to those who need considerable lead time to prepare for the event.
- **5.2 Issuance Guidelines.** WFOs should use the Hazardous Weather Outlook (HWO) to issue winter weather outlooks. Winter weather outlooks should follow the issuance guidelines described in NWS Instruction (NWSI) 10-517, section 4.2.
- **5.3 Technical Description.** Winter weather outlooks should follow the format and content described in NWSI 10-517, section 4.3.
- 6 Winter Weather Watches, Warnings and Advisories (Product Category WSW).
- **6.1 Mission Connection.** Winter weather watches, warnings and advisories provide our users and partners with advance notice of a hazardous winter weather event which has the potential to threaten life or property. The primary goal of these products is to provide users and partners enough lead time to take appropriate action, and to describe the severity, location, timing and evolution of hazardous winter weather events occurring or forecast to occur.

6.2 Issuance Guidelines.

6.2.1 Creation Software. WFOs will use the Advanced Weather Interactive Processing System (AWIPS) Graphical Hazards Generator (GHG) as the primary software to create and issue WSWs.

6.2.2 Issuance Criteria.

- **6.2.2.1 Winter Weather Watch Issuance Criteria.** WFOs will issue a winter weather watch when conditions are favorable for a hazardous winter weather event to develop over part or all of the forecast area, but where its occurrence is uncertain. WFOs should issue winter weather watches with as much lead time as possible when there is a 50 percent or greater chance of a hazardous winter weather event meeting or exceeding local warning and / or impact criteria. Watches are typically issued with lead times of 36 to 48 hours, and are encouraged to be issued with longer lead times in the three to four day time period when confidence is high. Care should be taken to balance the need to inform the public of impending hazardous weather with the need to avoid reducing the effectiveness of watches by issuing too many false alarms.
- **6.2.2.2 Winter Weather Warning and Advisory Criteria.** WFOs will issue winter weather warnings or advisories when hazardous winter weather is occurring, imminent, or has a high probability of occurrence over part or all of the forecast area. WFOs should issue winter weather warnings and advisories with as much lead time as possible for the first, second, or occasionally third forecast periods (fourth period on rare occasions), when there is an 80 percent or greater chance of a hazardous winter weather event meeting or exceeding local warning, advisory and / or impact criteria.
- **6.2.2.3 Impact Criteria.** The following is an example of impact vs strict criteria: A winter storm is forecasted but accumulations will not meet published criteria. However, if it is early in the season or during a critical time of day such as rush hour when the impact will likely be high, then a Winter Storm Warning might be warranted. The forecaster has the discretion to issue what best describes the impending winter hazard even if traditional criteria may not be met. WFOs will coordinate with adjacent WFOs regarding the warning type.
- **6.2.2.4** Winter Weather Products. WFOs will issue the following winter weather products:

Watch Product Name	Description
Blizzard Watch	Conditions are favorable for a blizzard event to meet or exceed Blizzard Warning criteria.
Lake Effect Snow Watch	Conditions are favorable for a lake effect snow event to meet or exceed <u>local</u> Lake Effect Snow Warning criteria.
Wind Chill Watch	Conditions are favorable for wind chill temperatures to meet or exceed <u>local</u> Wind Chill Warning criteria.
Winter Storm Watch	Conditions are favorable for a winter storm event (Heavy Sleet, Heavy Snow, Ice Storm, Heavy Snow and Blowing Snow or a combination of events) to meet or exceed <u>local</u> Winter Storm Warning criteria.
Warning Product Name	Description
Blizzard Warning	Sustained wind or frequent gusts greater than or equal to 35 mph accompanied by falling and/or blowing snow, frequently reducing visibility to less than 1/4 mile for three hours or more.
Lake Effect Snow Warning	Widespread or localized lake induced snow squalls or heavy showers which produce snowfall accumulation meeting or exceeding locally defined warning criteria. Lake Effect Snow usually develops in narrow bands and impacts a limited area within a zone(s).
Ice Storm Warning	Ice accumulation meeting or exceeding locally defined warning criteria (typical value is 1/4 inch or more).
Wind Chill Warning	Wind chill temperatures reaching or exceeding locally defined warning criteria (typical value is -18°F or colder).
Winter Storm Warning	Winter weather event including: 1) Singular Event: snow, ice, or sleet meeting or exceeding locally defined 12 and / or 24 hour warning criteria; or 2) Multiple Event: a combination of snow, ice, or sleet and blowing snow with at least one of the precipitation elements meeting or exceeding locally defined 12 and/or 24 hour warning criteria. 3. Impact Driven: Winter Storm is forecast but accumulations will not meet traditional criteria (see section 6.2.2.3).
Advisory Product Name	Description
Freezing Rain Advisory	Light ice accumulation (freezing rain and / or freezing drizzle) meeting or exceeding locally defined advisory criteria, but

	remaining below warning criteria.
Lake Effect Snow Advisory	Widespread or localized lake effect snowfall accumulation (and blowing snow as appropriate) reaching or exceeding locally defined advisory criteria, but remaining below warning criteria.
Wind Chill Advisory	Wind chill temperatures reaching or exceeding locally defined advisory criteria, but remaining below warning criteria.
Winter Weather Advisory	Winter weather event having one or more hazards (i.e., snow, snow and blowing snow, snow and ice, snow and sleet, or snow, ice and sleet) meeting or exceeding locally defined 12 and / or 24 hour advisory criteria for at least one of the precipitation elements, but remaining below warning criteria or based on Impact Driven criteria (see section 6.2.2.3).

Table 1. Winter Weather Products. NOTE: These are guidance values only; criteria are set locally in conjunction with key partners, and considers factors such as public impact, storm timing, and snowfall rate in addition to standard accumulation criteria.

6.2.2.5 Multiple Segments. If there is a high level of confidence that more than one discernible winter weather event (e.g., Winter Storm Warning and Ice Storm Warning) will occur within a WFO's warning area, or if the timing and / or accumulation is different, then the forecast team will issue separate WSW segments for each warning event.

Example: A winter storm is expected to produce a band of heavy snow across the northern sections of the local warning area (Zones 001-005), an area of mixed snow, sleet and freezing rain in the central portion of the warning area (Zones 006-010), and an area of mostly ice accumulation of more than ½ inch in the southern portion of the warning area (Zones 011-016).

This scenario would require three separate warnings designated by three segments in one WSW. The three warnings would be as follows:

- 1) Winter Storm Warning for Zones 001 to 005
- 2) Winter Storm Warning for Zones 006 to 010
- 3) Ice Storm Warning for Zones 011 to 016

Note: The forecaster will addend the attribution line to say "WINTER STORM WARNING FOR HEAVY SNOW" in case 1 and "WINTER STORM FOR HEAVY SNOW...SLEET...AND FREEZING RAIN" in case 2. See examples in Section 6.3.4.2.

6.2.2.6 Forecast Snowfall Criteria. Winter Storm Warnings and Winter Weather Advisories are based on an average value (rounded up to the nearest inch) of the forecast snowfall or sleet

range and meets or exceed the 12 and / or 24 hour local criteria depending on the duration of the event. The event duration is from the time winter weather precipitation begins to when it ends.

Local Criteria (Inches)	Forecast Range (Inches)	Midpoint Value (Inches)	Issue Advisory / Warning?
4	3 to 5 2 to 4	4 3	Yes No
6	4 to 8	6	Yes
	3 to 6	4.5	No
8	5 to 10	7.5	Yes (round up to 8)
	4 to 8	6	No
12	10 to 14	12	Yes
	6 to 12	9	No

Table 2. Example of Minimum Snowfall / Sleet Forecast Criteria for Winter Storm Warning and Winter Weather Advisory.

- **6.2.3 Issuance Time.** Winter weather watches, warnings and advisories are event-driven products.
- **6.2.3.1 Winter Storm Watch Issuance Time.** WFOs should issue the initial watch as soon as confidence is high enough that an event may occur. However, a watch should not be issued within 12 hours of the event start time by this time a decision should be made to either cancel or upgrade to a warning or advisory. Subsequent updates are issued at least once every 12 hours until a warning or advisory is issued or the watch is cancelled.
- **6.2.3.2 Winter Weather Warning / Advisory Issuance Time.** A WFO should initially issue a winter weather warning or advisory when a hazardous winter weather event is expected to meet or exceed local warning / advisory and / or impact criteria. WFOs should issue updated warnings or advisories at least once every six to eight hours until the event ends or is cancelled.
- **6.2.4 Valid Time.** A winter weather watch, warning or advisory is valid for the appropriate time period for which impacts will be experienced during the event. The valid time (event start and end time) is placed in the primary Valid Time Event Code (P-VTEC) line and described in the headline. One can have multiple lines of the same event across a County Warning Area (CWA), especially if the precipitation is spreading slowly across the CWA.
- **6.2.4.1 Event Beginning Time.** The event beginning time is when the hazardous event is expected to begin as defined in Section 2.2.

The event beginning time is placed in the P-VTEC line when issuance time is prior to the event beginning time. Otherwise, the event beginning time is zeroed out to indicate the event has begun (e.g., 000000T0000Z).

The event beginning time is also described in the watch, warning or advisory headline. If the issuance time is three or more hours prior to the event beginning time, the event beginning time is placed in the warning or advisory headline (e.g., WINTER STORM WARNING IN EFFECT FROM 10 PM THIS EVENING TO 9 AM EST MONDAY). Otherwise, the event beginning time is omitted (e.g., WINTER STORM WARNING IN EFFECT UNTIL 9 AM EST MONDAY).

- **6.2.4.2 Event Ending Time.** The event ending time is when the hazardous event is expected to end. The event ending time is placed in the P-VTEC line and described in the watch, warning, or advisory headline. The event ending time can match the product expiration time if the warning or advisory is in effect for eight hours or less.
- **6.2.5 Product Expiration Time.** The product expiration time is the time when users can expect to receive an updated WSW.
- **6.2.5.1** Winter Weather Watch Expiration Time. The watch product expiration time is generally 12 hours after the issuance time and is placed at the end of the Universal Geographic Code (UGC) string.
- **6.2.5.2 Winter Weather Warning or Advisory Expiration Time.** The warning/advisory product expiration time is generally 6 to 8 hours after the issuance time and should coincide with the next expected update or when the event is forecast to end. The product expiration time is placed in the UGC line.
- **6.3 Technical Description.** Winter Storm Watches, Warnings and Advisories will follow the format and content described in this section.
- **6.3.1** UGC Type. WSWs will use the zone (Z) form of the UGC.
- **6.3.2** Mass News Disseminator (MND) Broadcast Instruction Line. Not applicable.
- **6.3.3 MND Product Type Line.** The WSW MND line is "URGENT-WINTER WEATHER MESSAGE".
- **6.3.4 WSW Content.** The WSW may contain an overview section, but will include segmented forecast information.

6.3.4.1 Overview Section. The WSW overview section is optional. If included, it should contain at least one of the following items:

6.3.4.1.1 Overview Headline. A general headline statement that summarizes the hazardous weather threat, area affected and expected time of development. The overview headline will begin and end with three periods (...). For example:

...ANOTHER MAJOR WINTER STORM TO IMPACT THE PACIFIC NORTHWEST ON MONDAY AND TUESDAY...

...ICE STORM WARNINGS ISSUED FOR CENTRAL PENNSYLVANIA TODAY...

6.3.4.1.2 Overview Text. The body of the overview section should contain a brief, nontechnical description of the developing winter storm event. The description may include the location and movement of large scale weather features (e.g., fronts, low pressure systems). Precede the first line of this descriptive information by a period (.). The overview text section should be as brief as possible, and not contain duplicate information already provided in other products.

6.3.4.2 Segmented Forecast Information. Each segment of the WSW product will include a headline followed by text describing the reason(s) the WSW product was issued. Each segment describes a hazardous winter weather event(s) for the same geographical area.

6.3.4.2.1 Watch, Warning, Advisory Headline. The headline will include the following elements in the order shown:

- Leading ellipsis (...)
- Valid WSW product name listed in Table 1.
- Event action phrase defined in Table 3.
- Event beginning day and time phrase defined in Appendix C (when applicable).
- Event ending day and time phrase defined in Appendix C (when applicable).
- Trailing ellipsis (...)

<u>Exception</u>: When necessary (e.g., mountainous terrain), areal descriptive terms and elevation indicators are permitted after the ending day and time phrase and before the trailing ellipsis.

Generic Headline Format:

Used when watch, warning or advisory product is in effect:

...<watch product name> <event action phrase> FROM <event beginning date and time phrase> TO <event ending date and time phrase>...

Used to cancel a watch, warning or advisory prior to event beginning date and time: ...<watch product name> <event action phrase>...

<u>Event Action Phrase</u>. The event action phrase in the headline corresponds with the VTEC action code. Only the following event action phrases in Table 3 will be used in WSW headlines:

VTEC Action Code	Description	Required Event Action Phrase	Include Time/Date?
NEW	Initial watch, warning, advisory issuance.	IN EFFECT	Yes
EXA	Expansion of watch / warning / advisory area.	IN EFFECT	Yes
EXB	Expansion of watch/warning/advisory area and change to advisory valid time.	IN EFFECT	Yes
CON	Continuation or update of watch / warning / advisory.	REMAINS IN EFFECT	Yes
EXT	Extend / shorten advisory/watch/warning start and / or ending date / time.	NOW IN EFFECT	Yes
CAN	Watch / warning / advisory cancelled prior to event end time.	IS CANCELLED	No
EXP	Warning / Advisory approaching the expiration time. Used up to 30 minutes prior to advisory end time. *Note: Not valid for Watches.	WILL EXPIRE AT	Yes
	Warning / Advisory has expired. Used up to 30 minutes after advisory expiration has passed. *Note: Not valid for Watches.	HAS EXPIRED	No
UPG	Upgrade watch to warning / advisory or advisory to warning or warning to warning. No headline.		

Table 3. Event Action Phrases for WSW Headlines.

WSW Headline Examples:

- (1) Initial issuance:
- ...WINTER STORM WATCH IN EFFECT FROM SUNDAY MORNING THROUGH MONDAY MORNING...
- ...BLIZZARD WARNING IN EFFECT FROM 7 AM THIS MORNING TO 11 AM EST WEDNESDAY...
- (2) Update:
- ...WINTER STORM WATCH REMAINS IN EFFECT FROM SUNDAY MORNING THROUGH MONDAY MORNING...
- ...BLIZZARD WARNING REMAINS IN EFFECT UNTIL 11 AM EST WEDNESDAY...
- (3) Extended event end time:
- ...WINTER STORM WATCH NOW IN EFFECT FROM SUNDAY MORNING THROUGH MONDAY AFTERNOON...
- (4) Shortened event end time:
- ...BLIZZARD WARNING REMAINS IN EFFECT UNTIL 5 PM EST WEDNESDAY...
- (5) Expansion of area and shortened event start and end time:
- ...WINTER STORM WATCH IN EFFECT FROM SATURDAY EVENING THROUGH SUNDAY EVENING...
- (6) <u>Cancellation prior to event end time / date:</u>
- ...WINTER STORM WATCH CANCELLED...
- ...BLIZZARD WARNING CANCELLED...
- (7) <u>Expiration statement up to 30 minutes prior to event end time</u>:
- ...BLIZZARD WARNING WILL EXPIRE AT 5 PM EST WEDNESDAY...
- (8) Expiration statement up to 30 minutes after event end time:
- ...BLIZZARD WARNING HAS EXPIRED...
- **6.3.4.2.2. Descriptive Text.** This section will provide the following watch information:
 - (1) <u>NWS attribution line</u>. For the **initial** watch, warning and advisory issued for the event, include the following phrase to begin the descriptive text:

THE NATIONAL WEATHER SERVICE IN [WFO NAME or LOCATION] HAS ISSUED A (BLIZZARD / LAKE EFFECT SNOW / WIND CHILL / etc.) (WATCH / WARNING / ADVISORY).

The attribution line is optional, though highly recommended for subsequent issuances except where the event-specific phenomenon remains the same. If the attribution line is not included the body text will not be carried forward to subsequent issuances.

Special Attribution Instructions for Warnings and Advisories:

- a. For <u>first issuances</u> of Winter Storm Warnings or Winter Weather Advisories (WS.W or WW.Y, respectively), forecasters will specify the expected event-specific phenomena <u>directly in the attribution line</u>. This will be done for all segments of the warning. Specific guidance on the library of acceptable phrases to be used in the attribution line for this first issuance is contained in Table 4. For example, forecasters will edit the attribution line as shown in bold italic text for a WS.W where heavy snow is expected: "THE NATIONAL WEATHER SERVICE IN (WFO_NAME) HAS ISSUED A WINTER STORM WARNING **FOR HEAVY SNOW**".
- b. For <u>follow-up issuances</u> to WS.W (Winter Storm Warning) or WW.Y (Winter Weather Advisory) <u>where changes occur in the event-specific phenomena prompting updates</u>), forecasters will specify the expected event-specific phenomena <u>directly in the attribution line</u>. This will be done for all segments of the warning. Specific guidance on the library of acceptable phrases to be used in the attribution line for this first issuance is contained in Table 4. For example, forecasters will edit the attribution line as shown in bold italic text for a WS.W where snow and sleet are expected: "A WINTER STORM WARNING **FOR HEAVY SNOW AND SLEET"** IS IN EFFECT.
- c. For <u>follow up issuances</u> to WS.W (Winter Storm Warning) or WW.Y (Winter Weather Advisory) <u>where the event-specific phenomenon remains the same</u> (e.g., snow still the driving factor), the attribution line will not be included. Forecasters will use clear writing techniques to either ensure existing language within the body text still conveys the event-specific reasoning, or to update the text if needed. Your Region may provide further guidance as to their preferred option.

Warning Event	Phenomena (based on warning criteria)
Blizzard Warning	Blizzard conditions
Ice Storm Warning	Significant Icing
Lake Effect Snow Warning	Heavy Lake Effect Snow
	Heavy Lake Effect Snow and Blowing Snow
Wind Chill Warning	n/a*

Winter Storm Warning	Heavy Snow, Sleet, and / or Ice (at least one meets criteria) Heavy Snow and Blowing Snow (wind below blizzard criteria)	
Advisory Event	Phenomena (based on advisory criteria)	
Freezing Rain Advisory	Light Icing	
Lake Effect Snow Advisory	Lake Effect Snow	
	Lake Effect Snow and Blowing Snow	
Wind Chill Advisory	n/a*	
Winter Weather Advisory	Snow, Sleet, and / or Ice (at least one meets criteria)	
	Snow and Blowing Snow	

Table 4. WSW Warning and Advisory Attribution Phrasing.

- (2) Reason warning was issued. Include winter weather element(s) prompting the watch, warning or advisory.
- (3) Quantitative wind chill values, snowfall amounts or ice accumulations.

Watch statements should include *generalized* values / impacts / amounts (e.g., wind chill values to 30 below zero possible, greater than 6 inches of snow possible, the potential exists for more than one quarter inch of ice accumulation).

Warning and advisory statements should include *specific* values / impacts / amounts (e.g., 3 to 6 inches, 8 to 12 inches, one quarter to one half inch of ice accumulation, reduction of visibility in blowing snow to a quarter of a mile or less).

(4) Definition of a watch, warning or advisory and uncertainty / confidence involved. Include one of the following phrases, as appropriate, to define a winter weather watch, warning or advisory:

REMEMBER...A (BLIZZARD / LAKE EFFECT SNOW / WIND CHILL / WINTER STORM)
WATCH MEANS CONDITIONS ARE FAVORABLE FOR A HAZARDOUS (BLIZZARD /
LAKE EFFECT SNOW / WIND CHILL / WINTER WEATHER) EVENT IN AND CLOSE TO
THE WATCH AREA.

REMEMBER...A (BLIZZARD / WINTER STORM / ICE STORM / LAKE EFFECT SNOW / WIND CHILL) WARNING MEANS SEVERE WINTER WEATHER CONDITIONS ARE IMMINENT OR HIGHLY LIKELY.

(5) Brief (potential) impact or Call to Action (CTA) statements, safety rules. CTAs can be effective in reminding people what actions to take in preparing themselves for the potential hazardous winter weather event.

6.3.4.2.3 Order of Segments. In the case of multiple segments, segments will follow the order below. This order was designed to place the most important and/or time sensitive information near the beginning of the message. The order of segments is:

- (1) Cancellation
- (2) Warnings
- (3) Advisories
- (4) Watches

6.3.4.2.4 Order of Headlines. More than one headline is required in a segment when two or more winter weather events (e.g., Ice Storm Warning today and Winter Storm Watch tomorrow) are forecast to occur for the same UGC or geographical area.

The order of headlines will follow the order of segments.

Examples:

- (1) Ice Storm Warning and Winter Storm Watch in effect for the same geographical area.
- ...ICE STORM WARNING IN EFFECT UNTIL 7 PM EST THIS EVENING...
- ...WINTER STORM WATCH IN EFFECT FROM THURSDAY MORNING TO FRIDAY MORNING...
- (2) Winter Storm Warning, Winter Weather Advisory, and Winter Storm Watch in effect for the same mountain zone(s).
- ...WINTER STORM WARNING IN EFFECT UNTIL 11 AM PST WEDNESDAY ABOVE 5000 FT...
- ...WINTER WEATHER ADVISORY IN EFFECT UNTIL 11 AM PST WEDNESDAY AT OR BELOW $5000~\mathrm{FT...}$
- ...WINTER STORM WATCH IN EFFECT FROM THURSDAY MORNING TO FRIDAY MORNING...

6.3.5 Format.

Product Format	Description of Entry
WWaaii cccc ddhhmm	(WMO Heading)
WSWxxx	(AWIPS ID)
URGENT - WINTER WEATHER MESSAGE	(Product Name or MND)
NATIONAL WEATHER SERVICE city state	(Issuing Office)
time am/pm time_zone day mon dd yyyy	(Issuance time / date)
1 - , , , , , , ,	
<overview headline="" statement=""></overview>	(Optional)
<general developing="" of="" storm="" synopsis="" weather="" winter=""></general>	(Optional - one to three
	paragraphs)
stZ001-005>015-ddhhmm-	(UGC: Z & expiration time)
$/k.aaa.cccc.pp.s.\#\#\#.yymmddThhnnZ_{B}-yymmddThhnnZ_{E}/$	$(P-VTEC\ Line(s))$
zone st-zone st-	(Zone Names)
INCLUDING <the cities="" of=""> locationlocation</the>	(City / Location - optional) (Issuance time / date)
time am/pm time_zone day mon dd yyyy	(Issuance time / date)
WATCH, WARNING, ADVISORY HEADLINE(S)	
<descriptive text=""></descriptive>	
NWS attribution line	(Optional after initial issuance
1 () defined in the	except not used in follow-up when
* Bullet1	event specific criteria is the same)
Builett	event specific enterta is the same)
* Bullet2	Type, Order, and Number of bullets
	may be locally or regionally set.
* Bullet3	(*see note below)
Buncts	,
* Etc.	
PRECAUTIONARY/PREPAREDNESS ACTIONS	CTA Begin Marker
(Call to Action (CTA) statements - Use blank lines between	
multiple CTAs)	
,	
&&	CTA End Marker
\$\$	(UGC Delimiter)
	(5552500000)
Name / Initials / Forecaster ID	(Optional after last segment)

Figure 1. Generic Format for a WSW.

*Note: Bullets should be one or two sentences and used to present critical information for a winter weather event. Bullets can be locally or regionally defined in order to meet users' needs,

but should always include an Impact bullet. In addition to Impact, other bullets that may be included are any of the following: PTYPE / Hazard, Accumulation, Timing, Location, Uncertainty, Temperatures, Winds, or others as appropriate.

6.4 Updates, Cancellations and Corrections. WFOs will issue correction statements for format or grammatical errors as required. To reduce format or grammatical errors, forecasters should proofread the product before transmission.

WFOs will cancel the WSWs when the weather threat has diminished before the valid time expires or the forecaster believes the threat for hazardous weather will not develop.

All WSWs will be updated when there is a change in timing, areal extent or expected conditions or within the minimum time frames designated below. All WSWs should be updated <u>before</u> the product expiration time is reached.

- **6.4.1 Minimum Watch Update Time Frame.** At least once every 12 hours. Winter storm watches are either upgraded into warnings or advisories, or cancelled.
- **6.4.2 Minimum Warning / Advisory Update Times Frame.** At least once every six to eight hours until the event ends or is cancelled. The frequent updates will keep users and partners informed on the current and short term aspects of the event.

The AWIPS) Graphical Forecast Editor (GFE) GHG software provides the capability for forecasters to edit the headlines by "unlocking" them. Note: the default setting keeps headlines "locked". A description of best practices for editing headlines is maintained at: http://www.weather.gov/os/vtec/pdfs/headlines.pdf.

6.5 Upgrades.

6.5.1 Upgrade Watch to Warning or Advisory. When a winter weather watch is upgraded to a winter storm warning or winter weather advisory for the same geographical area, the WSW segment will contain one headline and two P-VTEC lines. The headline will list the new warning or advisory only. The first P-VTEC line will use the "UPG" action code to show the old winter storm watch is being upgraded. The second P-VTEC line will use the "NEW" action code to start the new winter weather warning or advisory.

6.5.1.1 Upgrade Watch to Warning Example.

OKZ006>008-011>024-033>036-TXZ083-281100-

/O.UPG.KOUN.WS.A.0004.080128T0500Z-080129T0000Z/ (P-VTEC line 1)
/O.NEW.KOUN.IS.W.0003.080128T0500Z-080129T0000Z/ (P-VTEC line 2) ALFALFA
OK-BECKHAM OK-BLAINE OK-CADDO OK-CANADIAN OK-CUSTER OK-DEWEY OKGARFIELD OK-GRANT OK-GREER OK-HARDEMAN TX-HARMON OK- JACKSON OKKAY OK-KINGFISHER OK- KIOWA OK- LOGAN OK-MAJOR OK-NOBLE OK-PAYNE
OK-ROGER MILLS OK-WASHITA OK-

INCLUDING THE CITIES OF....ALTUS OK...CLINTON/WEATHERFORD OK...ELK CITY OK...EL RENO OK...ENID OK...GUTHRIE OK...HOBART OK...PONCA CITY OK...STILLWATER OK
1100 PM CST THU JAN 27 2008

...ICE STORM WARNING IN EFFECT UNTIL 6 PM CST MONDAY...

(Only one headline used - lists active winter weather warning)

<descriptive text>

\$\$

6.5.2 Upgrade Advisory to Warning. When a Winter Weather Advisory is upgraded to a Winter Weather Warning for the same geographical area, the WSW segment will contain one headline and two P-VTEC lines. The headline will list the new warning only. The first P-VTEC line will use the "UPG" action code to show the old advisory being upgraded. The second P-VTEC line will use the "NEW" action code to start the new winter weather warning.

6.5.2.1 Upgrade Advisory to Warning Segment Example.

OKZ006>008-011>024-033>036-TXZ083-281600-

/O.UPG.KOUN.WW.Y.0004.00000T0000Z-070129T0000Z/ (P-VTEC line 1)
/O.NEW.KOUN.WS.W.0003.050128T1000Z-070129T0000Z/ (P-VTEC line 2) ALFALFA
OK-BECKHAM OK-BLAINE OK-CADDO OK-CANADIAN OK-CUSTER OK-DEWEY OKGARFIELD OK-GRANT OK-GREER OK-HARDEMAN TX-HARMON OK- JACKSON OKKAY OK-KINGFISHER OK- KIOWA OK- LOGAN OK-MAJOR OK-NOBLE OK-PAYNE
OK-ROGER MILLS OK-WASHITA OK-

INCLUDING THE CITIES OF....ALTUS OK...CLINTON/WEATHERFORD OK...ELK CITY OK...EL RENO OK...ENID OK...GUTHRIE OK...HOBART OK...PONCA CITY OK...STILLWATER OK 400 AM CST SUN JAN 28 2007

...WINTER STORM WARNING IN EFFECT UNTIL 6 PM CST SUNDAY...

(One headline used - lists new warning only for upgrades)

<descriptive text>

\$\$

6.5.3 Upgrade Warning with a Warning. When a Winter Storm Warning or Lake Effect Snow Warning is upgraded to an Ice Storm or Blizzard warning for the same geographical area, the WSW segment will contain one headline and two P-VTEC lines. The headline will list the new warning only. The first P-VTEC line will use the UPG action code to show the old winter storm warning being upgraded. The second P-VTEC line will use the NEW action code to start the blizzard or ice storm warning.

6.5.3.1 Upgrade Warning to a Warning Segment Example.

TNZ005>011-023>034-056>066-075-077>080-093>095-202200/O.UPG.KOHX.WS.W.0004.000000T0000Z-150221T1500Z/
/O.NEW.KOHX.IS.W.0003.150220T1800Z-150221T1500Z/
STEWART-MONTGOMERY-ROBERTSON-SUMNER-MACON-CLAY-PICKETTHOUSTON- HUMPHREYS-DICKSON-CHEATHAM-DAVIDSON-WILSON-TROUSDALESMITH-JACKSON-PUTNAM-OVERTON-FENTRESS-PERRY-HICKMAN-LEWISWILLIAMSON- MAURY-MARSHALL-RUTHERFORD-CANNON-DE KALB-WHITECUMBERLAND-BEDFORD-COFFEE-WARREN-GRUNDY-VAN BUREN-WAYNELAWRENCE-GILES-

INCLUDING THE CITIES OF...DOVER...CLARKSVILLE...SPRINGFIELD...
GALLATIN...LAFAYETTE...CELINA...BYRDSTOWN...ERIN...WAVERLY...
DICKSON...ASHLAND CITY...NASHVILLE...LEBANON...MOUNT JULIET...
HARTSVILLE...CARTHAGE...GAINESBORO...COOKEVILLE...LIVINGSTON...
JAMESTOWN...LOBELVILLE...CENTERVILLE...HOHENWALD...FRANKLIN...
BRENTWOOD...COLUMBIA...LEWISBURG...MURFREESBORO...WOODBURY...
SMITHVILLE...SPARTA...CROSSVILLE...SHELBYVILLE...TULLAHOMA...
MANCHESTER...MCMINNVILLE...ALTAMONT...SPENCER...WAYNESBORO...
LAWRENCEBURG...PULASKI
405 AM CST FRI FEB 20 2015

...ICE STORM WARNING IN EFFECT FROM NOON TODAY TO 9 AM CST SATURDAY...

(Only one headline used - lists active winter weather warning)

6.6 Replacing Warning or Advisories.

6.6.1 Replacing Warning with a Warning when not an Upgrade. When a winter weather warning is replaced with another winter weather warning for the same geographical area, the WSW segment will contain two headlines and two P-VTEC lines. (Exception: see rules for Winter Storm Warning and Lake Effect Snow Warning to Ice Storm or Blizzard Warning in 6.5.3). The first headline and P-VTEC line are used to cancel the old warning, and the second headline and P-VTEC line are used to start the new warning. However, at regional discretion, WFOs that unlock headlines will consolidate the two headlines into a single one (see Section 6.4.2).

6.6.1.2 Replace Ice Storm Warning with Winter Storm Warning Segment.

OKZ006>008-011>024-033>036-TXZ083-281800-

/O.CAN.KOUN.IS.W.0005.000000T0000Z-010129T0000Z/ (P-VTEC line 1)
/O.NEW.KOUN.WS.W.0005.010128T1030Z-010129T0000Z/ (P-VTEC line 2) ALFALFA
OK-BECKHAM OK-BLAINE OK-CADDO OK-CANADIAN OK-CUSTER OK-DEWEY OKGARFIELD OK-GRANT OK-GREER OK-HARDEMAN TX-HARMON OK- JACKSON OKKAY OK-KINGFISHER OK- KIOWA OK- LOGAN OK-MAJOR OK-NOBLE OK-PAYNE
OK-ROGER MILLS OK-WASHITA OK-

INCLUDING THE CITIES OF....ALTUS OK...CLINTON/WEATHERFORD OK...ELK CITY OK...EL RENO OK...ENID OK...GUTHRIE OK...HOBART OK...PONCA CITY OK...STILLWATER OK 430 AM CST SUN JAN 28 2001

...ICE STORM WARNING IS CANCELLED...
...WINTER STORM WARNING IN EFFECT UNTIL 6 PM CST SUNDAY...
(Two headlines used - lists cancelled warning, then new warning)

Or consolidated headline where headlines are unlocked

...ICE STORM WARNING REPLACED BY WINTER STORM WARNING...IN EFFECT UNTIL 6 PM CST SUNDAY...

<descriptive text>

\$\$

6.6.2 Replace Advisory with Advisory. When a Winter Weather Advisory is replaced with another Winter Weather Advisory for the same geographical area, the WSW segment will contain two headlines and two P-VTEC lines. The first headline and P-VTEC line are used to

cancel the old advisory, and the second headline and P-VTEC line are used to start the new advisory.

6.6.2.1 Replace Freezing Rain Advisory with Winter Weather Advisory.

ILZ033-039-INZ010-011-019-230330-

/O.CAN.KOUN.ZR.Y.0003.000000T0000Z-070223T0330Z/ (*P-VTEC line 1*)
/O.NEW.KOUN.WW.Y.0006.030222T2130Z-070223T0330Z/ (*P-VTEC line 2*)
BENTON IN-FORD IL-IROQUOIS IL-JASPER IN-NEWTON IN330 PM CST THU FEB 22 2007

...FREEZING RAIN ADVISORY IS CANCELLED...

...WINTER WEATHER ADVISORY IN EFFECT UNTIL 930 PM CST /1030 PM EST/ THIS EVENING...

(Two headlines used - lists cancelled advisory, then new advisory)

Or consolidated headline where headlines are unlocked

...FREEZING RAIN ADVISORY REPLACED BY WINTER WEATHER ADVISORY...IN EFFECT UNTIL 6 PM CST SUNDAY...

<descriptive text>

\$\$

APPENDIX A - Winter Weather Product Examples

Table	e of Contents:	Page
1	Introduction	A-1
2	Winter Storm Watch	A-1
3	Winter Storm Warning	A-3
4	Winter Weather Advisory	
5	Blizzard Warning	A-7
6	Ice Storm Warning	A-9
1 produ	Introduction. This section contains guidelines and examples of winter weather	

Winter Storm Watch. An example of a late third period Winter Storm Watch. NWS attribution line is mandatory.

WWUS45 KBOU 232105 WSWBOU

URGENT - WINTER WEATHER MESSAGE NATIONAL WEATHER SERVICE DENVER CO 205 PM MST WED FEB 23 2011

...POTENTIAL FOR HEAVY SNOW IN THE NORTHERN COLORADO MOUNTAINS FOR THURSDAY NIGHT THROUGH FRIDAY NIGHT...

A STORM SYSTEM DEVELOPING ACROSS NORTHERN CALIFORNIA WILL SPREAD MOISTURE AND SNOWFALL OVER PORTIONS OF THE NORTHERN COLORADO MOUNTAINS FROM THURSDAY NIGHT AND CONTINUING THROUGH FRIDAY NIGHT. THE SNOW WILL GRADUALLY DIMINISH ON SATURDAY.

COZ031-033-240515-

/O.NEW.KBOU.WS.A.0004.110225T0100Z-110226T1300Z/

WEST JACKSON AND WEST GRAND COUNTIES ABOVE 9000 FEET-

SOUTH AND EAST JACKSON/LARIMER/NORTH AND NORTHEAST GRAND/

NORTHWEST BOULDER COUNTIES ABOVE 9000 FEET-

INCLUDING THE CITIES OF...

EAST SLOPES PARK AND NORTHERN GORE RANGES...GORE PASS...

RABBIT EARS PASS...CAMERON PASS...

LARAMIE AND MEDICINE BOW MOUNTAINS...RABBIT EARS RANGE...

ROCKY MOUNTAIN NATIONAL PARK...WILLOW CREEK PASS

205 PM MST WED FEB 23 2011

...WINTER STORM WATCH IN EFFECT FROM THURSDAY EVENING THROUGH LATE FRIDAY NIGHT...

THE NATIONAL WEATHER SERVICE IN DENVER HAS ISSUED A WINTER STORM WATCH...WHICH IS IN EFFECT FROM THURSDAY EVENING THROUGH LATE FRIDAY NIGHT.

- * TIMING...SNOW WILL SPREAD OVER THE NORTHERN MOUNTAINS ON THURSDAY NIGHT AND CONTINUE THROUGH FRIDAY NIGHT.
- * ACCUMULATION...SNOW ACCUMULATIONS OF 7 TO 15 INCHES ARE POSSIBLE BY LATE FRIDAY NIGHT...WITH LOCAL HIGHER AMOUNTS ON WEST FACING SLOPES.
- * WIND...WEST TO SOUTHWEST WINDS OF 15 TO 30 MPH WITH GUSTS TO 45 MPH WILL CREATE SOME BLOWING AND DRIFTING SNOW OVER THE MOUNTAIN PASSES.
- * IMPACT...MOUNTAIN PASSES WILL LIKELY BECOME ICY AND SNOWPACKED WITH WINTER DRIVING CONDITIONS EXPECTED. WINDS AND SNOW WILL CREATE BLOWING SNOW AND POOR VISIBILITIES AT TIMES.

PRECAUTIONARY/PREPAREDNESS ACTIONS...

REMEMBER...A WINTER STORM WATCH MEANS THERE IS A POTENTIAL FOR A HAZARDOUS WINTER WEATHER EVENT IN AND CLOSE TO THE WATCH AREA. SIGNIFICANT SNOW ACCUMULATIONS MAY OCCUR THAT COULD IMPACT TRAVEL. STAY TUNED TO THE NATIONAL WEATHER SERVICE OR YOUR LOCAL NEWS MEDIA FOR THE LATEST UPDATES AND POSSIBLE WARNING CONCERNING THIS POTENTIAL WINTER STORM.

&&

\$\$

Winter Storm Warning. An example of an initial issuance of a Winter Storm Warning: In this initial warning issuance, the NWS attribution line is mandatory. The attribution line contains the warning and precipitation type(s).

WWUSXX KLZK 080300 WSWLZK

URGENT - WINTER WEATHER MESSAGE NATIONAL WEATHER SERVICE LITTLE ROCK AR 1000 PM CST MON DEC 7 2009

...DEVELOPING WINTER STORM EXPECTED TO IMPACT TRAVEL ACROSS ARKANSAS TUESDAY AFTERNOON AND EVENING...

.STORM INFORMATION...A DEVELOPING WINTER STORM OVER THE TEXAS PANHANDLE IS EXPECTED TO MOVE EAST AND BEGIN TO SPREAD ACCUMULATING...HEAVY WET SNOW ACROSS WESTERN AND CENTRAL ARKANSAS BY EARLY TUESDAY AFTERNOON. TRAVEL ACROSS WESTERN AND CENTRAL ARKANSAS WILL BEGIN TO DETERIORATE TUESDAY AFTERNOON AND BECOME HAZARDOUS AS THE SNOW CONTINUES TO ACCUMULATE ACROSS THE STATE THROUGH LATE TUESDAY EVENING.

ARZ037>044-054-081100-

/O.NEW.KLZK.WS.W.0001.091208T1700Z-091209T0200Z/ GARLAND-HOT SPRING-MONTGOMERY-PERRY-POLK-PULASKI-SALINE-SCOTT-YELL-

1000 PM CST MON DEC 7 2009

...WINTER STORM WARNING IN EFFECT FROM NOON TUESDAY UNTIL 8 PM CST TUESDAY...

THE NATIONAL WEATHER SERVICE IN LITTLE ROCK HAS ISSUED A WINTER STORM WARNING FOR HEAVY SNOW WHICH IS IN EFFECT FROM NOON TUESDAY UNTIL 8 PM CST TUESDAY.

- * EVENT...4 TO 6 INCHES OF WET HEAVY SNOW IS EXPECTED TO ACCUMULATE ACROSS PORTIONS OF WESTERN AND CENTRAL ARKANSAS.
- * TIMING...SNOW SHOULD BEGIN ACROSS WESTERN PORTIONS OF ARKANSAS BY EARLY AFTERNOON AND RAPIDLY SPREAD ACROSS CENTRAL PORTIONS OF THE STATE BY LATE AFTERNOON. SNOW SHOULD TAPER OFF TO FLURRIES BY LATE TUESDAY EVENING.

* IMPACT...ROADS ACROSS WESTERN AND CENTRAL ARKANSAS WILL BEGIN TO BECOME SNOW COVERED...SLIPPERY AND DANGEROUS WITH A SIGNIFICANT INCREASE IN TRAVEL TIMES EXPECTED ACROSS MOST ROADWAYS ON TUESDAY.

PRECAUTIONARY/PREPAREDNESS ACTIONS...

A WINTER STORM WARNING FOR SNOW MEANS SEVERE WINTER WEATHER CONDITIONS ARE EXPECTED OR OCCURRING. AVOID TRAVEL IF POSSIBLE.

&&

\$\$

Example of a Watch Upgraded to Warning:

MIZ038>040-044-045-120515/O.UPG.KGRR.WS.A.0003.101212T0000Z-101213T0000Z/
/O.NEW.KGRR.WS.W.0003.101212T0000Z-101213T1200Z/
LAKE-OSCEOLA-CLARE-NEWAYGO-MECOSTAINCLUDING THE CITIES OF...BALDWIN...REED CITY...CLARE...FREMONT...BIG
RAPIDS
404 PM EST SAT DEC 11 2010

...WINTER STORM WARNING IN EFFECT FROM 7 PM THIS EVENING TO 7 AM EST MONDAY...

THE NATIONAL WEATHER SERVICE IN GRAND RAPIDS HAS ISSUED A WINTER STORM WARNING FOR HEAVY SNOW AND BLOWING SNOW...WHICH IS IN EFFECT FROM 7 PM THIS EVENING TO 7 AM EST MONDAY. THE WINTER STORM WATCH IS NO LONGER IN EFFECT.

- * IMPACTS...POOR DRIVING CONDITIONS DUE TO HEAVY SNOW AND BLOWING SNOW. SIGNIFICANTLY REDUCED VISIBILITIES AND SNOW COVERED ROADS.
- * HAZARDOUS WEATHER...6 TO 10 INCHES OF SNOW ACCUMULATION TONIGHT AND SUNDAY. BLOWING SNOW AND SUB ZERO WIND CHILLS DEVELOPING SUNDAY AND CONTINUING SUNDAY NIGHT. NORTH WINDS GUSTING TO 40 MPH SUNDAY INTO MONDAY.

PRECAUTIONARY/PREPAREDNESS ACTIONS...

* A WINTER STORM WARNING FOR HEAVY SNOW MEANS SEVERE WINTER WEATHER CONDITIONS ARE EXPECTED OR OCCURRING. SIGNIFICANT AMOUNTS OF SNOW ARE FORECAST THAT WILL MAKE TRAVEL DANGEROUS. ONLY TRAVEL

IN AN EMERGENCY. IF YOU MUST TRAVEL...KEEP AN EXTRA FLASHLIGHT...FOOD...AND WATER IN YOUR VEHICLE IN CASE OF AN EMERGENCY.

&&

\$\$

Example of an updated Winter Storm Warning. The attribution line will not be included:

COZ033>036-162200-

/O.EXT.KBOU.WS.W.0008.150416T1400Z-150418T1200Z/

SOUTH AND EAST JACKSON/LARIMER/NORTH AND NORTHEAST GRAND/

NORTHWEST BOULDER COUNTIES ABOVE 9000 FEET-

SOUTH AND SOUTHEAST GRAND/WEST CENTRAL AND SOUTHWEST BOULDER/

GILPIN/CLEAR CREEK/SUMMIT/NORTH AND WEST PARK COUNTIES ABOVE

9000 FEET-LARIMER AND BOULDER COUNTIES BETWEEN 6000 AND 9000 FEET-

JEFFERSON AND WEST DOUGLAS COUNTIES ABOVE 6000 FEET/GILPIN/CLEAR

CREEK/NORTHEAST PARK COUNTIES BELOW 9000 FEET-

INCLUDING THE CITIES OF...CAMERON PASS...

LARAMIE AND MEDICINE BOW MOUNTAINS...RABBIT EARS RANGE...

ROCKY MOUNTAIN NATIONAL PARK...WILLOW CREEK PASS...

BERTHOUD PASS...BRECKENRIDGE...EAST SLOPES MOSQUITO RANGE...

EAST SLOPES SOUTHERN GORE RANGE...EISENHOWER TUNNEL...

INDIAN PEAKS...KENOSHA MOUNTAINS...MOUNT EVANS...

WILLIAMS FORK MOUNTAINS...WINTER PARK...ESTES PARK...GLENDEVEY...

NEDERLAND...RED FEATHER LAKES...BAILEY...CENTRAL CITY...

EVERGREEN...GEORGETOWN...IDAHO SPRINGS...WESTCREEK

517 AM MDT THU APR 16 2015

- ...WINTER STORM WARNING NOW IN EFFECT UNTIL 6 AM MDT SATURDAY...
- * TIMING...MODERATE TO HEAVY SNOW WILL BECOME WIDESPREAD THIS MORNING AND CONTINUE THROUGH FRIDAY EVENING. THE SNOW WILL DIMINISH FRIDAY NIGHT.
- * SNOW ACCUMULATIONS...1 TO 2 FEET WITH UP TO 3 FEET IN FAVORED AREAS ON THE EAST SLOPES OF THE FRONT RANGE.
- * WIND/VISIBILITY...EAST TO NORTHEAST WINDS 10 TO 20 MPH WITH GUSTS TO 30 MPH. VISIBILITIES WILL DROP BELOW ONE QUARTER MILE AT TIMES DUE TO HEAVY SNOW AND BLOWING SNOW.
- * IMPACTS...ROADS WILL BECOME ICY AND SNOWPACKED THURSDAY WITH HAZARDOUS TRAVEL CONDITIONS EXPECTED THROUGH FRIDAY NIGHT.

VISIBILITIES WILL BE REDUCED AT TIMES DUE TO THE HEAVY SNOWFALL. HEAVY SNOWFALL ON POWER LINES MAY CAUSE POWER OUTAGES.

PRECAUTIONARY/PREPAREDNESS ACTIONS...

A WINTER STORM WARNING FOR HEAVY SNOW MEANS SEVERE WINTER WEATHER CONDITIONS ARE EXPECTED OR OCCURRING. SIGNIFICANT AMOUNTS OF SNOW ARE FORECAST THAT WILL MAKE TRAVEL DANGEROUS. CONSIDER DELAYING UNNECESSARY TRAVEL. IF YOU MUST TRAVEL...KEEP AN EXTRA FLASHLIGHT... FOOD...AND WATER IN YOUR VEHICLE IN CASE OF AN EMERGENCY.

4 Winter Weather Advisory. An example of an updated Winter Weather Advisory. NWS attribution line will not be included.

UTZ010-517-518-162000-

/O.CON.KSLC.WW.Y.0038.000000T0000Z-150416T2300Z/ WASATCH PLATEAU/BOOK CLIFFS-CENTRAL MOUNTAINS-SOUTHERN MOUNTAINS-

INCLUDING THE CITIES OF...SCOFIELD...COVE FORT...KOOSHAREM... FISH LAKE...LOA...PANGUITCH...BRYCE CANYON 559 AM MDT THU APR 16 2015

- ...WINTER WEATHER ADVISORY REMAINS IN EFFECT UNTIL 5 PM MDT THIS AFTERNOON...
- * AFFECTED AREA...THE WASATCH PLATEAU AND BOOK CLIFFS ALONG WITH THE CENTRAL AND SOUTHERN MOUNTAINS OF UTAH.
- * SNOW ACCUMULATIONS...NEW ACCUMULATION OF 2 TO 6 INCHES THROUGH THIS AFTERNOON.
- * TIMING...OCCASIONAL SNOW SHOWERS WILL CONTINUE TODAY THEN TAPER OFF LATE.
- * IMPACTS...WINTER DRIVING CONDITIONS CAN BE EXPECTED ALONG ALL AREA ROADWAYS EARLY THIS MORNING. ROADS WILL TEND TO BECOME JUST WET BY LATE MORNING THROUGH THE AFTERNOON BUT COULD BECOME LOCALLY SLICK AGAIN DURING HEAVIER SNOW SHOWERS.

PRECAUTIONARY/PREPAREDNESS ACTIONS...

A WINTER WEATHER ADVISORY FOR SNOW MEANS THAT SNOW ACCUMULATIONS WILL CAUSE PRIMARILY TRAVEL DIFFICULTIES. BE PREPARED FOR SNOW COVERED ROADS. USE CAUTION WHILE DRIVING.

FOR WINTER ROAD CONDITIONS FROM THE UTAH DEPARTMENT OF TRANSPORTATION...VISIT HTTP://WWW.UDOTTRAFFIC.UTAH.GOV/ROADWEATHERFORECAST.ASPX OR DIAL 511.

5 Blizzard Warning. Example of an updated Blizzard Warning. The attribution line will not be included.

RIZ005-152230-/O.CON.KBOX.BZ.W.0002.000000T0000Z-150216T0000Z/ BRISTOL RI-INCLUDING THE CITY OF...BRISTOL 921 AM EST SUN FEB 15 2015

- ...BLIZZARD WARNING REMAINS IN EFFECT UNTIL 7 PM EST THIS EVENING...
- * LOCATIONS...BRISTOL COUNTY RHODE ISLAND.
- * HAZARD TYPES...BLIZZARD CONDITIONS INCLUDING...HEAVY SNOW...BLOWING SNOW AND GUSTY WINDS.
- * SNOW ACCUMULATIONS...10 TO 14 INCHES.
- * TIMING...HEAVY SNOW WILL GRADUALLY DIMINISH IN INTENSITY LATER THIS MORNING AND COME TO AN END BY MID AFTERNOON. THE WORST CONDITIONS WITH HEAVY SNOW AND BLIZZARD CONDITIONS WILL BE THIS MORNING...BUT CONSIDERABLE BLOWING SNOW AND VERY STRONG WINDS WILL CONTINUE INTO THE EVENING.
- * IMPACTS...TRAVEL WILL BECOME NEARLY IMPOSSIBLE AND POTENTIALLY LIFE THREATENING THIS MORNING DUE TO WHITEOUT CONDITIONS AND BITTERLY COLD WIND CHILLS. CONDITIONS WILL REMAIN DANGEROUS FOR TRAVEL THROUGH THIS EVENING DUE TO BLOWING AND DRIFTING SNOW...REDUCED VISIBILITY AND DANGEROUSLY COLD WIND CHILLS. POWER OUTAGES CAN BE EXPECTED AT SOME LOCATIONS DUE TO VERY STRONG WINDS.
- * WINDS...NORTHWEST 25 TO 30 MPH WITH GUSTS UP TO 55 MPH.
- * VISIBILITIES...ONE QUARTER TO ONE HALF MILE AT TIMES.

PRECAUTIONARY/PREPAREDNESS ACTIONS...

A BLIZZARD WARNING IS ISSUED WHEN SUSTAINED WINDS OR FREQUENT GUSTS OVER 35 MPH ARE EXPECTED WITH CONSIDERABLE FALLING AND/OR BLOWING AND DRIFTING SNOW. VISIBILITIES WILL BECOME POOR WITH WHITEOUT CONDITIONS AT TIMES. THOSE VENTURING OUTDOORS MAY BECOME LOST OR DISORIENTED...SO PERSONS IN THE WARNING AREA ARE ADVISED TO STAY INDOORS.

6. Winter Storm Warning Upgraded to a Blizzard Warning.

WWUS41 KCAR 252027 WSWCAR

URGENT - WINTER WEATHER MESSAGE NATIONAL WEATHER SERVICE CARIBOU ME 327 PM EST SUN JAN 25 2015

...A SIGNIFICANT WINTER STORM MONDAY INTO TUESDAY...

LOW PRESSURE WILL TRACK NORTHEAST FROM THE MID ATLANTIC REGION SUNDAY NIGHT AND THEN SLOWLY MOVE NORTHEAST ACROSS NOVA SCOTIA BY TUESDAY. SNOW IS EXPECTED TO SPREAD NORTH ACROSS DOWN EAST MAINE MONDAY MORNING AND THEN REACH THE REMAINDER OF NORTHERN MAINE BY EVENING. THE SNOW IS EXPECTED TO CONTINUE INTO TUESDAY BEFORE TAPERING TO SNOW SHOWERS TUESDAY AFTERNOON. IN ADDITION...GUSTY NORTHEAST WINDS WILL RESULT IN BLOWING AND DRIFTING SNOW.

MEZ015>017-029-030-260430-

/O.UPG.KCAR.WS.W.0002.150126T0600Z-150127T2000Z/

/O.NEW.KCAR.BZ.W.0001.150126T0900Z-150127T0600Z/

SOUTHERN PENOBSCOT-INTERIOR HANCOCK-CENTRAL WASHINGTON-

COASTAL HANCOCK-COASTAL WASHINGTON-

INCLUDING THE CITIES OF...BANGOR...BREWER...ORONO...OLD TOWN...

AMHERST...AURORA...DEDHAM...EASTBROOK...GREAT POND...ORLAND...

DEBLOIS...GRAND LAKE STREAM...MEDDYBEMPS...PEMBROKE...PERRY...

PRINCETON...ELLSWORTH...BAR HARBOR...BLUE HILL...EASTPORT...

MACHIAS...CHERRYFIELD

327 PM EST SUN JAN 25 2015

...BLIZZARD WARNING IN EFFECT FROM 4 AM MONDAY TO 1 AM EST TUESDAY...

THE NATIONAL WEATHER SERVICE IN CARIBOU HAS ISSUED A BLIZZARD WARNING...WHICH IS IN EFFECT FROM 4 AM MONDAY TO 1 AM EST TUESDAY.

^{*} LOCATIONS...DOWN EAST MAINE.

- * HAZARD TYPES...SNOW.
- * ACCUMULATIONS...SNOW ACCUMULATION OF 18 TO 24 INCHES.
- * TIMING...MONDAY INTO EARLY TUESDAY.
- * IMPACTS...SNOW...POSSIBLY HEAVY AT TIMES...WILL LIKELY RESULT IN HAZARDOUS TRAVEL CONDITIONS. AREAS OF BLOWING SNOW MAY RESULT IN WHITEOUT CONDITIONS AT TIMES.
- * WINDS...NORTH 25 TO 35 MPH WITH GUSTS UP TO 55 MPH.
- * VISIBILITIES...ONE QUARTER MILE OR LESS AT TIMES.
- * TEMPERATURES...3 TO 23 ABOVE.

PRECAUTIONARY/PREPAREDNESS ACTIONS...

A BLIZZARD WARNING MEANS SEVERE WINTER WEATHER CONDITIONS ARE EXPECTED OR OCCURRING. FALLING AND BLOWING SNOW WITH STRONG WINDS AND POOR VISIBILITIES ARE LIKELY. THIS WILL LEAD TO WHITEOUT CONDITIONS...MAKING TRAVEL EXTREMELY DANGEROUS. DO NOT TRAVEL. IF YOU MUST TRAVEL...HAVE A WINTER SURVIVAL KIT WITH YOU. IF YOU GET STRANDED...STAY WITH YOUR VEHICLE.

&&

7. Ice Storm Warning. Example of an updated Ice Storm Warning. The attribution line will not be included.

URGENT - WINTER WEATHER MESSAGE NATIONAL WEATHER SERVICE NASHVILLE TN 1019 PM CST FRI FEB 20 2015

...FREEZING RAIN AND ADDITIONAL ICE ACCUMULATIONS LIKELY THROUGH SATURDAY MORNING...

THE PRECIPITATION WITH THE CURRENT WEATHER SYSTEM MOVING THROUGH THE MID-STATE THIS EVENING HAS TRANSITIONED TO FREEZING RAIN FOR EVERYONE. THE FREEZING RAIN WILL CONTINUE FOR THE NEXT SEVERAL HOURS BEFORE SURFACE TEMPERATURES ABOVE FREEZING START TO MOVE INTO WEST MIDDLE TENNESSEE. THESE ABOVE FREEZING TEMPERATURES WILL

SPREAD WEST TO EAST THROUGH THE EARLY MORNING HOURS...HELPING TO START THE MELTING PROCESS. KEEP IN MIND THAT IT MAY TAKE SEVERAL HOURS FOR ROAD CONDITIONS TO IMPROVE...EVEN WITH ABOVE FREEZING TEMPERATURES.

TNZ005>011-023>034-056>066-075-077>080-093>095-211200-/O.CON.KOHX.IS.W.0002.000000T0000Z-150221T1500Z/ STEWART-MONTGOMERY-ROBERTSON-SUMNER-MACON-CLAY-PICKETT-HOUSTON-HUMPHREYS-DICKSON-CHEATHAM-DAVIDSON-WILSON-TROUSDALE-SMITH-JACKSON-PUTNAM-OVERTON-FENTRESS-PERRY-HICKMAN-LEWIS-WILLIAMSON-MAURY-MARSHALL-RUTHERFORD-CANNON-DE KALB-WHITE-CUMBERLAND-BEDFORD-COFFEE-WARREN-GRUNDY-VAN BUREN-WAYNE-LAWRENCE-GILES-INCLUDING THE CITIES OF...DOVER...CLARKSVILLE...SPRINGFIELD...GALLATIN...LAFAYETTE...CELINA...BYR DSTOWN...ERIN...WAVERLY...DICKSON...ASHLAND CITY...NASHVILLE...LEBANON...MOUNT JULIET...HARTSVILLE...CARTHAGE...GAINESBORO...COOKEVILLE...LIVINGSTON...JA MESTOWN...LOBELVILLE...CENTERVILLE...HOHENWALD...FRANKLIN...BRENTWOOD ...COLUMBIA...LEWISBURG...MURFREESBORO...WOODBURY...SMITHVILLE...SPARTA ...CROSSVILLE...SHELBYVILLE...TULLAHOMA...MANCHESTER...MCMINNVILLE...ALT AMONT...SPENCER...WAYNESBORO...LAWRENCEBURG...PULASKI 1019 PM CST FRI FEB 20 2015

...ICE STORM WARNING REMAINS IN EFFECT UNTIL 9 AM CST SATURDAY...

- * TIMING...UNTIL 9 AM SATURDAY.
- * ACCUMULATIONS...UP TO ONE QUARTER OF AN INCH OF ICE POSSIBLE WITH HIGHER TOTALS LIKELY ON THE CUMBERLAND PLATEAU. AN ADDITIONAL TENTH OF AN INCH IS POSSIBLE FOR AREAS WEST OF THE PLATEAU FOR STORM TOTALS OF ICE AND SLEET AROUND ONE QUARTER OF AN INCH.
- * IMPACTS...MAJOR DISRUPTIONS TO TRAVEL ARE STILL EXPECTED. MELTING OF WINTRY CONDITIONS WILL BEGIN AFTER MIDNIGHT IN THE WEST AND SPREAD ACROSS MIDDLE TN THROUGH THE EARLY MORNING HOURS...BUT ROAD CONDITIONS WILL NOT LIKELY IMPROVE UNTIL MID-MORNING. GUSTY WINDS WILL DEVELOP SATURDAY MORNING. ANY ICE REMAINING ON TREES COULD CAUSE LIMBS TO BREAK AND FALL ON POWER LINES...RESULTING IN POWER OUTAGES. THE WARMING TEMPERATURES...MELTING SNOW AND ICE...AND HEAVY RAINFALL WILL BRING THE POTENTIAL FOR LOCALIZED FLOODING ON SATURDAY.

PRECAUTIONARY/PREPAREDNESS ACTIONS...

AN ICE STORM WARNING MEANS SEVERE WINTER WEATHER CONDITIONS ARE EXPECTED OR OCCURRING. SIGNIFICANT AMOUNTS OF ICE ACCUMULATIONS WILL MAKE TRAVEL DANGEROUS OR IMPOSSIBLE. TRAVEL IS STRONGLY DISCOURAGED. COMMERCE WILL LIKELY BE SEVERELY IMPACTED. IF YOU MUST TRAVEL...KEEP AN EXTRA FLASHLIGHT...FOOD...BLANKETS AND WATER IN YOUR VEHICLE IN CASE OF AN EMERGENCY. ICE ACCUMULATIONS AND WINDS WILL LIKELY LEAD TO SNAPPED POWER LINES AND FALLING TREE BRANCHES THAT ADD TO THE DANGER.

&&

\$\$

APPENDIX B - Winter Weather Definitions

Ta	ble of (Contents:	Page
1	Introd	luction	B-1
2	Hazar	rdous Winter Weather	B-1
3	Hazar	rdous Winter Weather Phenomena Definitions	B-1
	3.1	Blizzard	B-1
	3.2	Freezing Rain or Drizzle	B-1
		Ice Storm	
	3.4	Sleet	B-2
	3.5	Heavy Sleet	B-2
		Snow	
	3.7	Blowing Snow	B-2
	3.8	Drifting Snow	B-2
		Heavy Snow	
		Snow Flurries	
	3.11	Snow Showers	B-3
	3.12	Snow Squalls	B-3
		Wind Chill	

- **1 Introduction.** This section contains definitions of winter weather elements used in the winter weather products.
- 2 Hazardous Winter Weather. Hazardous winter weather is a winter weather event that endangers life or property, provides an impediment to commerce, or if proper precaution is not taken, can become life threatening.
- 3 Hazardous Winter Weather Phenomena Definitions.
- **3.1 Blizzard.** A blizzard means that the following conditions are expected to prevail for a period of 3 hours or longer:
 - a. Sustained wind or frequent gusts to 35 miles an hour or greater and
 - b. Considerable falling and/or blowing snow, i.e., frequently reducing visibility below 1/4 mile

Although there is no set temperature requirement for blizzard conditions, the life-threatening nature of the low temperatures in combination with the other hazardous conditions of wind, snow, and poor visibility increases dramatically when the temperature falls below 20°F.

3.2 Freezing Rain or Drizzle. Rain or drizzle that falls in liquid form but freezes upon impact with the ground or exposed objects. Small accumulations of ice can cause driving and

walking difficulties while heavy accumulations produce extremely dangerous and damaging situations primarily by pulling down trees and utility lines.

- **3.3 Ice Storm.** An ice storm is used to describe occasions when damaging accumulations of ice are expected during freezing rain situations. Significant accumulations of ice pull down trees and utility lines resulting in loss of power and communication. These accumulations of ice make walking and driving extremely dangerous. Significant ice accumulations are usually accumulations of 0.25 inch (1/4 of an inch) or greater. Some variations in the criteria for "significant" accumulations of ice may be established by the regional director and formalized through the issuance of Supplements. This includes both higher thresholds for regions that are accustomed to ice events and lower thresholds for areas where lesser amounts can cause major problems.
- **3.4 Sleet.** Sleet is a type of precipitation consisting of transparent or translucent pellets of ice, 0.25 inch or less in diameter. These pellets of ice usually bounce when hitting hard ground and make a sound upon impact.
- **3.5 Heavy Sleet.** Heavy sleet is a relatively rare event defined as an accumulation of ice pellets covering the ground to a depth of 1/2 inch or more.
- **3.6 Snow.** Frozen precipitation in the form of (white or translucent) ice crystals that steadily falls for several hours or more. Qualifiers, such as occasional or intermittent, are used when a steady, prolonged (for several hours or more) fall is <u>not</u> expected.
- **3.7 Blowing Snow.** Blowing snow is snow lifted from the surface of the earth by the wind to a height of 6 feet or more above the surface (higher than drifting snow), and blown about in such quantities that horizontal visibility is reduced to less than 7 statute miles. Blowing snow is usually accompanied by drifting snow.
- **3.8 Drifting Snow.** Drifting snow is snow lifted from the surface of the earth by the wind to a height of less than 6 feet above the surface. Drifting snow may occur during or after a snowfall. Drifting snow is usually associated with blowing snow.
- **3.9 Heavy Snow.** Heavy snow generally means:
 - Snowfall accumulating to 4 inches or more in depth in 12 hours or less; or
 - Snowfall accumulating to 6 inches or more in depth in 24 hours or less.

Variation in the criteria for heavy snowfall in certain sections of the country may be established at the option of the regional director. This includes both higher thresholds for regions that are accustomed to snow and lower thresholds for areas where lesser accumulations can cause significant impacts. Such variations should be formalized through the issuance of Regional Supplements.

Express snowfall amounts as a range of values, e.g., "8 to 12 inches." However, in heavy snow situations where there is considerable uncertainty concerning the range of values, it may be more appropriate to use phrases, such as "...up to 12 inches...", or alternatively, "...8 inches or more..."

- **3.10 Snow Flurries.** Snow flurries are short duration (generally a few minutes) light snow showers with no measurable accumulation (trace category).
- **3.11** Snow Showers. Snow showers are brief periods of snowfall in which intensity can be varied and may change rapidly. Some accumulation is possible. A snow shower in which light snow falls for a few minutes is typically called a snow flurry.
- **3.12** Snow Squalls. Snow squalls are intense, but limited duration, periods of moderate to heavy snowfall, accompanied by strong, gusty surface winds and possibly lightning (generally moderate to heavy snow showers). Snow accumulation may be significant. Regional variation to this definition is expected. For example, close to the Great Lakes, snow squalls are usually locally intense, narrow bands of heavy snow that can extend over long distances, persist for many hours, and produce 6 inches or more of snow in 12 hours or less.
- **3.13 Wind Chill.** The Wind Chill Temperature (WCT, Figure B-1) is the air temperature at which the heat transfer rate and skin temperature would be the same in the absence of wind. The WCT represents the temperature the body feels when it is exposed to wind and cold. Prolonged exposure can lead to frostbite and hypothermia.

Wind Chill Chart

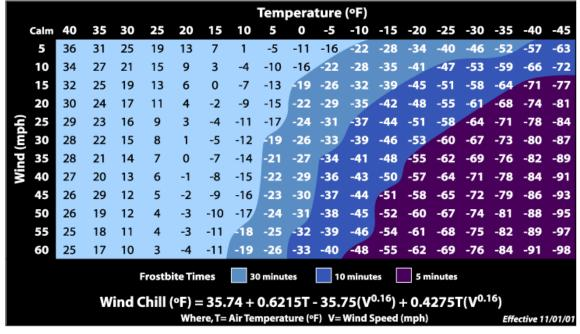


Figure B-1. Wind Chill Chart

Based on the latest human study research provided by the Office of the Federal Coordinator for Meteorology, the wind chill chart in Figure B-1 provides WCTs and objective frostbite time values. The threshold for dangerous WCT starts at -18°F, where frostbite can occur on exposed flesh within 30 minutes. As the WCT drops, the frostbite time decreases, especially with higher wind speeds. WFOs will include frostbite time references in the body of text for Wind Chill Warnings and should include frostbite time references, when applicable, for Wind Chill Advisories.

APPENDIX C - Headline Time Phrases

1	Intro	duction	C-1
2	Wint	er Weather Watch Date / Time Phrases	C-1
	2.1	Issuance Time and Event Start Time on the same Calendar Day	C-1
	2.2	Issuance Time and Event Start Time on Different Calendar Days	C-2
3	Wint	er Weather Warning and Advisory Date / Time Phrases	C-2
	3.1	Issuance Time and Event Start Time on the same Calendar day	C-2
	3.2	Issuance Time and Event Start Time are on Different Calendar Days	C-3
	3.3	Issuance Time Same as Event Start Time	
	3.4	Time Zone Indicators	C-5
	3.5	Zone Grouping with Two or More Time Zones	C-5

- **Introduction.** This section contains the headline day and time phrases used in winter weather watch, warning and advisory products.
- Winter Weather Watch Date / Time Phrases. The watch headline will include a general event beginning and event ending day / time phrase. The general day / time phrases are defined in Table C-1.

Time Period Covered	Same Calendar Day Time Phrase	Day +1 Calendar Day Time Phrase	Day + 2 Calendar Day Time Phrase
Midnight - 5:59 AM	Not Applicable	Late Tonight	Late (day + 1) Night
6 AM - 11:59 AM	Not Applicable	(day + 1) Morning	(day + 2) Morning
Noon - 5:59 PM	This Afternoon	(day + 1) Afternoon	(day + 2) Afternoon
6 PM - 11:59 PM	This Evening	(day + 1) Evening	(day + 2) Evening

Table C-1. General Headline Day / Time Phrases for Long Duration Watches.

2.1 Issuance Time and Event Start Time on the same Calendar Day. When the issuance time and event start time occur on the same calendar day, the watch headline will include the time phrases listed in Table C-1.

Example:

Issuance Time - 4 AM Tuesday Event Start Time - 8 PM Tuesday Event End Time - 4 PM Wednesday

Watch Headline:

...WINTER STORM WATCH IN EFFECT FROM THIS EVENING THROUGH WEDNESDAY AFTERNOON...

2.2 Issuance Time and Event Start Time on Different Calendar Days. When the issuance time and event start time occur on different calendar days, the watch headline will include the time phrase (Table C-2) and day(s) the product is in effect for.

Example:

Issuance Time - 4 AM Tuesday Event Start Time - 6 AM Wednesday Event End Time - 5 PM Thursday

Watch Headline:

...LAKE EFFECT SNOW WATCH IN EFFECT FROM WEDNESDAY MORNING THROUGH THURSDAY AFTERNOON...

- 3 Winter Weather Warning and Advisory Date / Time Phrases. Winter weather warning and advisory headlines will include the specific time, time zone indicator, and day the warning / advisory is in effect.
- 3.1 Issuance Time and Event Start Time on the Same Calendar Day. When the issuance time and event start time occur on the same calendar day, the warning and advisory headline will include the time phrases listed in Table C-2.

Time Period Covered	Same Calendar Day Time Phrase	
Midnight - 5:59 AM	Early This Morning	
6 AM - 11:59 AM	This Morning	
Noon - 5:59 PM	This Afternoon	
6 PM - 11:59 PM	This Evening	

Table C-2. Headline Time Phrases for Long Duration Warnings and Advisories in Effect on Same Calendar Day of Issuance.

Example:

Issuance Time - 4 AM Tuesday Event Start Time - 7 AM Tuesday Event End Time - 11 AM Wednesday

Warning Headline:

...WINTER STORM WARNING IN EFFECT FROM 7 AM THIS MORNING TO 11 AM EST WEDNESDAY...

Special Case #1:

Similar Time Phrase for the Start and End Times. If the start and end time use the same time phrase, then only one time phrase will be used and it will placed after the end time.

Example:

Issuance Time - 10 AM Tuesday Event Start Time - 1 PM Tuesday Event End Time - 5 PM Tuesday

Warning Headline:

...WINTER STORM WARNING IN EFFECT FROM 1 PM TO 5 PM MDT THIS AFTERNOON...

Special Case #2:

If the start time and end time use "Early This Morning" and "This Morning", then place the time phrase "This Morning" after the end time ONLY.

Example:

Issuance Time - 1 AM Tuesday Event Start Time - 4 AM Tuesday Event End Time - 9 AM Tuesday

Advisory Headline:

...WINTER WEATHER ADVISORY IN EFFECT FROM 4 AM TO 9 AM CST THIS MORNING...

3.2 Issuance Time and Event Start Time are on Different Calendar Days. When the issuance time and event start time occur on different calendar days, the warning and advisory headline will include the time and day(s) the product is in effect for.

Example:

Issuance Time - 3 PM Tuesday Event Start Time - 5 AM Wednesday Event End Time - 5 AM Thursday

Warning Headline:

...ICE STORM WARNING IN EFFECT FROM 5 AM WEDNESDAY TO 5 AM EST THURSDAY...

Special Case #1:

If the event start time and end time occur on same day, then the day phrase will be used after the event end time only.

Example:

Issuance Time - 10 PM Tuesday Event Start Time - 5 AM Wednesday Event End Time - 5 PM Wednesday

Warning Headline:

...LAKE EFFECT SNOW WARNING IN EFFECT FROM 5 AM TO 5 PM CST WEDNESDAY...

3.3 Issuance Time Same as Event Start Time. When the issuance time and event start time occur simultaneously, the warning and advisory headline will only include the event end time in the headline.

Special Case #1

If the event end time occurs on same calendar day as the issuance time, then use the same calendar rules for the end time phrase set in Table C-1.

Example:

Issuance Time - 4 AM Tuesday Event Start Time - 4 AM Tuesday Event End Time - 8 PM Tuesday

Advisory Headline:

...WINTER WEATHER ADVISORY IN EFFECT UNTIL 8 PM PST THIS EVENING...

Special Case #2

If the event end time occurs on a different day than the issuance time, then, the day phrase will be used after the event end time.

Example:

Issuance Time - 4 PM Tuesday Event Start Time - 4 PM Tuesday Event End Time - 2 AM Wednesday

Warning Headline:

...WINTER STORM WARNING IN EFFECT UNTIL 2 AM CST WEDNESDAY...

Special Case #3

If the issuance time is within three hours of the event start time, then only include the event end time in the headline.

Example:

Issuance Time - 10:15 PM Tuesday Event Start Time - 1 AM Wednesday Event End Time - 10 AM Wednesday

Advisory Headline:

...WINTER WEATHER ADVISORY IN EFFECT UNTIL 10 AM EST WEDNESDAY...

- **3.4 Time Zone Indicators.** The long duration WSW warning and advisory headline will include a time zone indicator after the specific time. If two times are listed, then place the time zone indicator after the second time listed.
- **3.5 Zone Grouping with Two or More Time Zones.** If the zone grouping includes more than one time zone, then the additional time zone(s) will be placed in forward slashes next to all time indicators.

Warning Headline:

...WINTER STORM WARNING IN EFFECT FROM 3 AM EDT /2 AM EST/ /2 AM CDT/ TO 10 AM EDT /9 AM EST/ /9AM CDT/ THIS MORNING...

Advisory Headline:

...WINTER WEATHER ADVISORY IN EFFECT UNTIL 8 PM PST /9 PM MST/ TONIGHT...

NWSI 10-513 OCTOBER 12, 2015 APPENDIX D – Regional Winter Storm Warning / Snow Criteria

Alaska Region:

THUSING TREATMENT	Winter Storm Warning (for Snow)	
017-026 (Juneau)	6 inches in 12 hours or 12 inches in 24 hours	
027-028 (Juneau)	6 inches in 12 hours or 12 inches in 24 hours	
029 (Juneau)	12 inches in 24 hours	
101-121 & 141-195 (Anchorage)	12 inches in 12 hours or 24 inches in 24 hours	
125 & 135 (Anchorage)	24 inches in 12 hours	
131 (Anchorage)	24 inches in 12 hours	
201-214 (Fairbanks)	6 inches in 24 hours	
215-224 (Fairbanks)	8 inches in 24 or less hours	
225 & 226 (Fairbanks)	12 inches in 24 or less hours	
131 (Anchorage)	24 inches in 12 hours	
201-214 (Fairbanks)	6 inches in 24 hours	
215-224 (Fairbanks)	8 inches in 24 or less hours	
225 & 226 (Fairbanks)	12 inches in 24 or less hours	

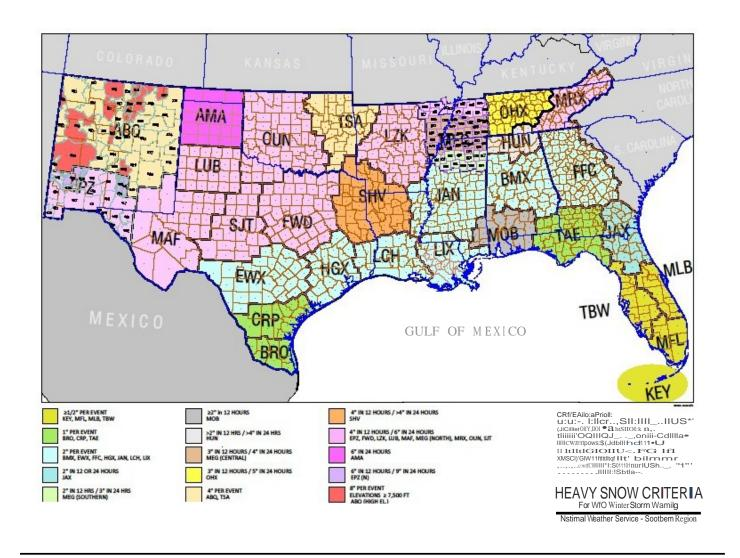
Southern Region: Heavy Snow Criteria for WFO Winter Storm Warning: Also see graphic on next page

WFO	Heavy Snow Criteria	Zones
Albuquerque (ABQ)	4" per event (Valleys)	NM: 501, 503-505, 507, 509, 516-520, 522-
	8" per event (Mountains)	525, 528-540
	Elevations \geq 7,500'	NM: 502, 506, 508, 510-515, 521, 526-527
El Paso (EPZ)	6" in 12 Hours / 9" in 24	402, 408, 414-416 above 7,500' Remaining
	Hours	zones
	4" in 12 Hours / 6" in 24	
	Hours	
Amarillo (AMA)	6" in 24 Hours	All
Lubbock (LUB)	4" in 12 Hours / 6" in 24	All
	Hours	
Midland (MAF)	4" in 12 Hours / 6" in 24	All
	Hours	
Norman (OUN)	4" in 12 Hours / 6" in 24	All
	Hours	
Tulsa (TSA)	4" per event	All
San Angelo (SJT)	4" in 12 Hours / 6" in 24	All
- , ,	Hours	
Fort Worth (FTW)	4" in 12 Hours / 6" in 24	All
	Hours	
Austin-San Antonio (EWX)	2" per event	All
Houston (HGX)	2" per event	All
Corpus Christi (CRP)	1" per event	All
Brownsville (BRO)	1" per event	All
Little Rock (LZK)	4" in 12 Hours / 6" in 24	All
,	Hours	
Memphis (MEG)	4" in 12 Hours / 6" in 24	MO: 113, 115
1 , ,	Hours	AR: 008, 009, 017, 018
		TN: 001-004, 019-022
	3" in 12 Hours / 4" in 24	Remaining zones
	Hours	MS: 010-013, 015-017, 020-024
	2" in 12 Hours / 3" in 24	
	Hours	
Nashville (OHX)	3" in 12 Hours / 5" in 24	All
	Hours	
Huntsville (HUN)	>2" in 12 Hours / >4" in 24	All
	Hours	
Morristown (MRX)	4" in 12 Hours / 6" in 24	All
	Hours	
Shreveport (SHV)	4" in 12 Hours / > 4" in 24	All
•	Hours	
Jackson (JAN)	2" per event	All
Birmingham (BMX)	2" per event	All
Atlanta (FFC)	2" per event	All
Lake Charles (LCH)	2" per event	All
New Orleans (LIX)	2" per event	All
Mobile (MOB)	≥ 2 " in 12 hours	All
Tallahassee (TAE)	1" per event	All
Jacksonville (JAX)	2" in 12 or 24 hours	All
Tampa (TBW)	$\geq \frac{1}{2}$ " per event	All
Melbourne (MLB)	> ½" per event	All
Key West (KEY)	$\geq \frac{1}{2}$ " per event	All
11000 (11111)	z /2 per event	* ***

Miami (MFL)

> Yi' per event

l.Al



Pacific Region:

-Falling snow accumulating more than 6 inches during a 24 hour period. Roads are closed to workers and public on Mauna Kea and Mauna Loa with 6 inches or more snow accumulations on them to allow snow plow crews to clear them off.

Western Region Winter Storm Warning Criteria

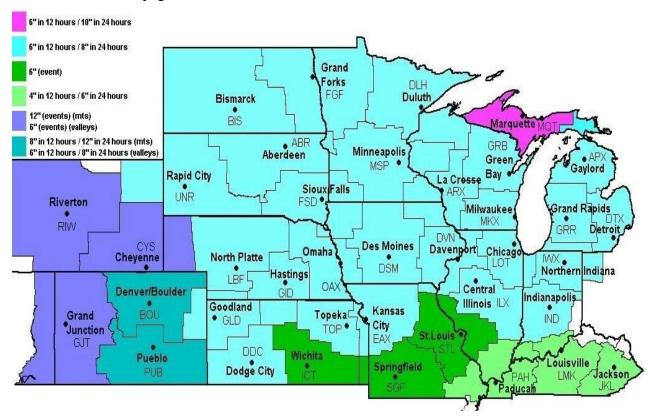
	Warning		
Office	Winter Storm		
	<6k ft = snow ≥6" in 12 hrs or ≥8" in 24 hrs		
Billings, MT	>6k ft = snow ≥12" in 24 hrs		
	Snow and wind, 1/4 <vsby<1 for="" hrs<="" mi="" td="" ≥3=""></vsby<1>		
	Zones 11, 13, 28 = snow >10" in 24 hrs		
Boise, ID	Other zones = snow ≥4" in 12 hrs or ≥6" in 24 hrs		
-II	Vlys = snow ≥6" in 12 hrs or ≥8" in 24 hrs		
Elko, NV	Mtns = snow ≥8" in 12 hrs or ≥12" in 24 hrs		
	Coastal plain = snow ≥2" in 12 hrs or ≥3" in 24 hrs		
Eureka, CA	Above coastal plain to 4.5k ft = snow ≥5" in 12 hrs or ≥7 in 24 hrs		
	Sleet = accumulation ≥ 1/2"		
Flagstaff, AZ	<5k ft = snow ≥4"		
Tiagstall, AZ	≥5k ft = snow ≥8"		
	Snow ≥6" in 12 hrs or ≥8" in 24 hrs		
	Wind ≤ 34 mph, vsby ≤ 1/4 mi, ≥ 3 hrs		
Glasgow, ,MT	Ice accumulation ≥1/4"		
Glasgow, ,ivii	mod to major impacts to travel/commerce		
Great Falls, MT	≥ 6 inches in 12 hrs or ≥ 8 inches in 24 hrs		
	<3kft = snow ≥5" in 12 hrs or ≥7" in 24 hrs		
San Joaquin	3-7kft = snow ≥8" in 12 hrs or ≥12" in 24 hrs		
Valley/Hanford, CA	>7kft = snow ≥12" in 12 hrs or ≥18" in 24 hrs		
	<3.5k ft = snow ≥2" in 12 hrs or ≥3" in 24 hrs		
Las Vegas, NV	3.5k-7k ft = snow ≥6" in 12 hrs or ≥10" in 24 hrs		
	7-9.5k ft = snow ≥8" in 12 hrs or ≥12" in 24 hrs		
	OR zones 21-26, CA80-81 <3k ft = snow ≥4" in 12 hrs or ≥7" in 24 hrs		
Medford, OR	OR zones 27-28 = snow ≥12" in 12 hrs or ≥18" in 24 hrs		
	OR zones 29-31, CA82-85, CA80-81 >3k ft = snow ≥6" in 12 hrs or ≥10" in 24 hrs		

1	If travel safety will rapidly become much worse than 6-		
Missoula, MT	12 hours before and remain poor for a prolonged period		
	>3k ft = snow ≥ 8" in 12 hrs or ≥ 12" in 24 hrs		
San Francisco Bay Area/Monterey, CA	Mtns <3k ft = ≥ 5" in 12 hrs or ≥ 7" in 24 hrs		
	Mtns >7k ft = snow 12" in 12 hrs or 18" in 24 hrs		
Los Angeles/Oxnard,	Mtns <7k ft = snow 8" in 12 hrs or 12" in 24 hrs		
CA	Otherwise = snow 4" in 12 hrs or 6" in 24 hrs		
	Sleet accumulation ≥ 1/2"		
	Sleet accumulation > 1/2" in 12 hrs		
	WAZ030, 501-502 = snow ≥8" in 12 hrs or ≥10" in 24 hrs		
	WAZ502, ORZ503 = snow ≥6" in 12 hrs or ≥8" in 24 hrs		
Pendelton, OR	WAZ042-043, 049-050, 506, ORZ504 = snow ≥5" in 12 hrs or ≥6" in 24 hrs		
	WAZ024, 026-029, ORZ041, 044, 501, 505 snow = ≥4" in 12 hrs or ≥5" in 24 hrs		
	>7k ft = snow 8-12" in 12 hrs or ≥12"in 24 hrs		
Dhamir A7	5-7k ft = snow 6-10" in 12 hrs or ≥ 10" in 24 hrs		
Phoenix, AZ	<5k ft = snow 2-4" in 12 hrs or ≥ 4" in 24 hrs		
	Snow ≥6" vlys, ≥10" mtns in 24 hrs		
Pocatello, ID	Sleet accum ≥ 3/4"		
	Cascades = snow ≥12"/12 hrs or ≥18"/24 hrs		
Portland, OR	Cst Range/Foothills = snow ≥6"/12 hrs or ≥10"/24 hrs		
	Hood Rvr Vly = snow ≥6"/12 hrs or ≥10"/24 hrs		
	Vlys/Cst/Gorge = snow ≥4"/12 hrs or ≥6"/24 hrs		
	<5k ft = snow 4" in 12 hrs or 6" in 24 hrs		
	Sierra 5-7K ft, Nev >7k ft = snow 8" in 12 hrs or 12" in 24 hrs		
Reno, NV	Sierra >7k ft = snow 12" in 12 hrs or 18" in 24 hrs		
	Nev 5-7K ft = snow 6" in 12 hrs or 10" in 24 hrs		
	>7k ft = snow 12" in 12 hrs or 18"in 24 hrs		
Sacramento, CA	3-7k ft = snow 8" in 12 hrs or 12" in 24 hrs		
	<3k ft = snow 5" in 12 hrs or 7" in 24 hrs		
	Dixie/Zion = snow ≥2" in 12 hrs or ≥4" in 24 hrs		
Salt Lake City UT	Vlys/WY = snow ≥6" in 12 hrs or ≥9" in 24 hrs		
Salt Lake City, UT	Mtn Vlys = snow ≥8" in 12 hrs or ≥12" in 24 hrs		
	Mtns = snow ≥12" in 12 hrs or ≥18" in 24 hrs		
San Diego, CA	Vlys = snow 4" in 12 hrs or 6" in 24 hrs		

	Mtns 3-5k ft = snow 8" in 12 hrs or 12" in 24 hrs		
	Mtns >7k ft = snow 12" in 12 hrs or 18" in 24 hrs		
	Sleet accumulation ≥1/2" in ≤12 hrs		
Seattle, WA	Mtns = snow ≥12" in 12 hrs or ≥18" in 24 hrs		
	<2k ft = ≥4" in 12 hrs or ≥6" in 24 hrs		
	· Accumulation sleet ≥1/2"		
Spokane, WA	vlys = snow ≥4" in 12 hrs or ≥6" in 24 hrs		
	Camas Prairie = snow ≥6" in 12 hrs or ≥8" in 24 hrs		
	Mtns = snow ≥8" in 12 hrs or ≥12" in 24 hrs		
	>7k ft, zones 510-514 = snow ≥ 12"		
Tuccon A7	5-7k ft, zones 510-515 = snow ≥ 6"		
Tucson, AZ	<5k ft, zones 501-509 = snow ≥ 3"		

Central Region:

Also see Table next page.



WFO	Heavy Snow Criteria	WFO	Heavy Snow Criteria
Aberdeen (ABR)	6" in 12 hours	Wichita (ICT)	6" per event
	8" in 24 hours		
Gaylord (APX)	6" in 12 hours	Central Illinois (ILX)	6" in 12 hours
	8" in 24 hours		8" in 24 hours
LaCrosse (ARX)	6" in 12 hours	Indianapolis (IND)	6" in 12 hours
	8" in 24 hours		8" in 24 hours
Bismarck (BIS)	6" in 12 hours	Northern Indiana	6" in 12 hours
	8" in 24 hours	(IWX)	8" in 24 hours
Denver / Boulder	6" in 12 hours/8" in	Jackson, KY (JKL)	4" in 12 hours
(BOU)	24 hours (Valleys)		6" in 24 hours
	8" in 12 hours/12" in		
	24 hours		
Cheyenne (CYS)	6" per event	North Platte (LBF)	6" in 12 hours
	(Valleys)		8" in 24 hours
	12" per event		
Dodge City (DDC)	6" in 12 hours	Louisville (LMK)	4" in 12 hours
	8" in 24 hours		6" in 24 hours
Des Moines (DMX)	6" in 12 hours	St. Louis (LSX)	6" per event
	8" in 24 hours		
Detroit (DTX)	6" in 12 hours	Milwaukee (MKX)	6" in 12 hours
	8" in 24 hours		8" in 24 hours
Quad Cities (DVN)	6" in 12 hours	Minneapolis / Twin	6" in 12 hours
	8" in 24 hours	Cities (MPX)	8" in 24 hours
Kansas City / Pleasant	6" in 12 hours	Marquette (MQT)	6" in 12 hours
Hill (EAX)	8" in 24 hours		10" in 24 hours
Grand Forks (FGF)	6" in 12 hours	Omaha (OAX)	6" in 12 hours
	8" in 24 hours		8" in 24 hours
Sioux Falls (FSD)	6" in 12 hours	Paducah (PAH)	4" in 12 hours
	8" in 24 hours		6" in 24 hours
Hastings (GID)	6" in 12 hours	Pueblo (PUB)	6" in 12 hours/8" in
	8" in 24 hours		24 hours (Valleys)
			8" in 12 hours/12" in
			24 hours (Mountains)
Goodland (GLD)	6" in 12 hours	Springfield (SGF)	6" per event
	8" in 24 hours		
Green Bay (GRB)	6" in 12 hours	Topeka (TOP)	6" in 12 hours
	8" in 24 hours		8" in 24 hours
Grand Rapids (GRR)	6" in 12 hours	Rapid City (UNR)	6" in 12 hours
	8" in 24 hours		8" in 24 hours
Grand Junction (GJT)	6" per event	Riverton (RIW)	6" per event (Valleys)
	(Valleys)		12" per event
	12" per event		(Mountains)

