### Welcome to the Maple Grove Transit System

The Maple Grove Transit System provides rush-hour express service to and from downtown Minneapolis Monday through Friday. Our buses are white with a "maple leaf" logo. There are five express routes: 780, 781, 782, 783 and 784. The Route 788 shuttle acts as a collector and transfers customers to the Route 783.

# **How to Use Maple Grove Transit**

You can catch the bus at any safe location along the route, simply motion to the driver. You can also park free at any of the nine designated park and ride lots to catch the bus. Bus routes are marked by directional signs. When waiting for the bus downtown, look at the overhead sign above the bus's windshield to see the specific route number displayed. This is important, because all Maple Grove buses use the same route through downtown and we sometimes use non-Maple Grove buses for back-up purposes.

### **Guaranteed Ride Home**

Maple Grove Transit participates in the Regional Guaranteed Ride Home program that provides you with the security of a ride home in the event of an emergency. If you have an emergency and need to get back home outside of transit service hours, you can call for any taxi to take you home. You must first pay the cab fare and get a receipt. You then mail the receipt and GRH voucher to Metro Commuter Services (formerly MN Rideshare) for reimbursement. In order to be eligible for reimbursement, you must be pre-registered for this program. To register and receive complete details, call 651-602-1602, or go to www.metrotransit.org for online registration.

### **How Much Does it Cost**

The cash fare for one-way express service is \$2.25 cash. Maple Grove Transit accepts Metro Transit *SuperSaver* Stored Value Cards and 31-day Passes. The Stored Value Card is priced at \$20.00 but contains \$22 worth of ride value, a 10 percent bonus that reduces the cost of each ride to \$2.04. The 31-Day Pass costs \$85.00 and allows unlimited rides for 31 consecutive days after its initial use. Based on an average of 42 rides per month, the per-ride cost is \$2.02. Added discounts may be available through your employer, call the *Transit Works!* hotline at 612-349-7609 for more details.

Fares subject to change without the publication of a new pocket schedule.

SuperSaver fare cards can be purchased at Metro Transit's downtown Minneapolis Transit Store (719 Marquette Avenue) or call Metro Transit at 612-349-7681 to receive an order form by mail. SuperSaver outlets in Maple Grove include: Cub Foods, and Maple Grove City Hall (City Hall accepts Visa & Master Cards). These locations also carry a supply of bus schedules.

# Where To Call For Transit Information

City of Maple Grove Transit Administrator: 763-494-6005 (TTY 763-494-6262)

Bus Route and Schedule Information: 612-373-3333 (TTY 612-341-0140)

24-Hour Automated Schedule Information: 612-341-4BUS

Dial-A-Ride: 763-493-2200

Metro Transit Customer Relations: 612-373-3333

First Student (rts. 783, 788, 789): 6 a.m. to 6 p.m. 763-545-9417 6 p.m. to 9 p.m. 763-591-5627

Lost and Found: 612-373-3333

### **Emergency Information Line:**

**763-494-5994**—In the event of an emergency related to Maple Grove Transit service, up-to-date information will be available through this voice mailbox number. Service cancellations due to severe weather would be announced on WCCO AM radio and this voice mailbox.

# Questions, Comments, Complaints

Transit Administrator City of Maple Grove P. O. Box 1180 Maple Grove, MN 55311-6180

Phone: 763-494-6005 Fax: 763-494-6421 e-mail: transit@ci.maple-grove.mn.us www.ci.maple-grove.mn.us

# Maple Grove Transit System System 780 784 781 788 782 789 783

Maple Grove Transit Administrator

763-494-6005 e-mail: transit@ci.maple-grove.mn.us

Metro Transit Information

612-373-3333 Transit Web Site

www.ci.maple-grove.mn.us www.metrotransit.org

Weekday "express" bus service to and from downtown Minneapolis.

SERVICE OPERATES MONDAY THROUGH FRIDAY EXCEPT ON THE FOLLOWING HOLIDAYS: New Year's Day, Memorial Day, Independence Day, Labor Day, Thanksgiving and Christmas. Reduced service may be operated around July 4th, on the day after Thanksgiving or on Christmas Eve. Look for details in TAKEOUT on buses prior to these holidays.

### Route 780

Pic	k-up Tir	nes				Drop-off Times				
	South t	o Down	town			Downtown				
Trip No.	Weaver Lk. Rd. E. Fish Lk. Rd.	I-494 and E. Fish Lk. Rd.	Hemlock and E. Fish Lk. Rd.	Shepherd of the Grove P & R	73rd Av. and Hemlock	4th St. and Henn.	7th St. and Marq.	11th St. and Marq.		
	AM	AM	AM	AM	AM	AM	AM	AM		
1	555	601	604	609	613	643	650	653		
2	625	631	634	639	643	713	720	723		
3	655	701	704	709	713	743	750	753		
4				740	743	813	820	823		

rom Dov Shepherd			
Shenherd			
of the Grove P & R	Hemlock and E. Fish Lk. Rd.	I-494 and E. Fish Lk. Rd.	Weaver Lk. Rd. E. Fish Lk. Rd.
PM	PM	PM	PM
407	410	412	418
442	445	447	453
512	515	517	523
551	554	556	602
	of the Grove P & R PM 407 442 512	of the Grove E. Fish P & R Lk. Rd.  PM PM 407 410  442 445  512 515	of the Grove         and E. Fish Lk. Rd.         E. Fish Lk. Rd.           P & R         Lk. Rd.         Lk. Rd.           PM         PM         PM           407         410         412           442         445         447           512         515         517

<sup>•</sup> After operating the Route 780 trip, this bus continues to the Crosswinds Park & Ride (Route 783)

### **Route 783**

Pic	k-up Ti	mes			Drop-off Times				
	South	to Downt	own			Downtown			
Trip No.	· · · · · · · · · · · · · · · · · · ·						7th St. and Marq.	11th St. and Marq.	
	AM	AM	AM	AM	AM	AM	AM	AM	
1	603	604	608	*610/611	614	643	650	653	
2	628	629	635	*639/641	644	713	720	723	
3	658	659	705	*709/711	714	743	750	753	

<sup>\*</sup>First time is arrival time at Crosswinds Park & Ride. Second time is departure time. Connects with

Pic	k-up Tin	nes		Drop-off Times						
	Downto	own		North From Downtown						
Trip No.	11th St. & 2nd Av.	7th St. & 2nd Av.	3rd St. & Henn.	Weaver Lk. Rd. E. Fish Lk. Rd.	Cross- winds Park & Ride	Weaver Lk. Rd. Dunkirk Lane	County Road 101 Weaver Lk. Rd.	Co. Rd. 101 & 82nd Ave.		
	PM	PM	PM	PM	PM	PM	PM	PM		
	(via	780)			#420					
1	412	415	420	449	452	455	459	500		
2	442	445	450	519	522	525	529	530		
3	512	515	520	549	552	555	559	600		

#This bus travels via Route 780 then continues on to the Crosswinds Park & Ride arriving at 4:20 PM.

### **Route 788**

Pic	:k-up Ti			Drop-c	off Tim	ies
	To 783	AM				
Trip No.	Quin- wood & 62nd Place	Bass Lk. Rd W. Fish Lk. Rd.	Transfer Point Cross- winds Park & Ride	4th St. & Henn -epin	7th St. & Mar- quette	11th St. & Mar- quette
	AM	AM	AM	AM	AM	AM
_1_	558	604	609	(Via 783)		
2	630	635	640	(Via 783)		
3	700	705	710	(Via 783)		
4*	725	730	735	808	815	818

\*Direct to downtown Minneapolis.

# Park and Ride Locations:

780 **Shepherd of the Grove Church:** Southeast corner of Hemlock and West Eagle Lake Drive (North).

781 **Maple Grove Community Center:** South of Weaver Lake Road between Vinewood Lane and Pineview Lane. Park only in northwest and southwest lots.

**781 Evangelical Free Church:** On Rice Lake Road. Do not park in back row.

782 **Maple Valley Shopping Center:** Revere Lane at 97th Avenue. Park in first row only.

782 **85th Ave./CSAH 81:** Southeast corner of 85th Avenue and Co. Rd. 81.

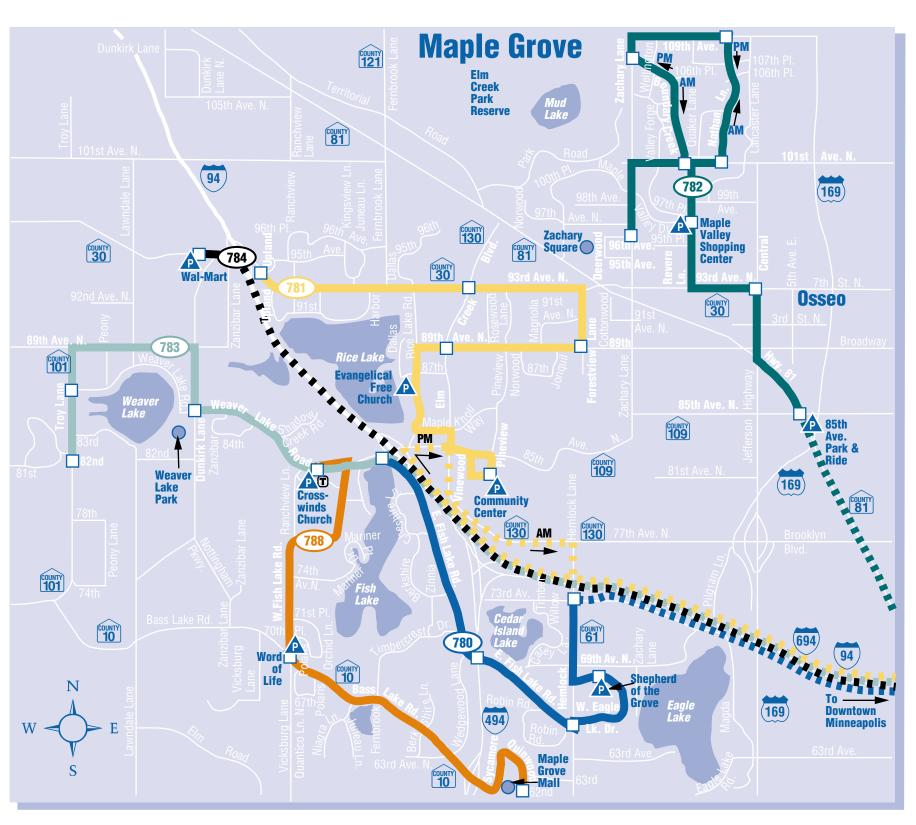
783 **Crosswinds Church:** South side of Weaver Lake Road between Ranchview Lane and West Fish Lake Road.

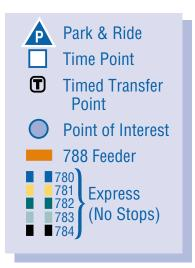
784 **Wal-Mart:** Intersection of County Road 30 and Dunkirk Lane. Northeast corner of parking lot.

788 **Word of Life Church:** Northeast corner of Bass Lake Road and W. Fish Lake Road.

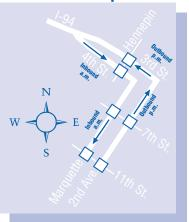
# **Drop-off Times**

All drop-off times are "estimated" times, which can vary widely due to traffic conditions. When arriving early to a drop-off time point, a bus driver is not required to wait until the listed time for that time point before leaving.





### **Downtown Minneapolis Inset**



# **Drop-off Times**

All drop-off times are "estimated" times, which can vary widely due to traffic conditions. When arriving early to a drop-off time point, a bus driver is not required to wait until the listed time for that time point before leaving.

# **Route 781**

Pic	k-up Ti	mes					Drop	-off Ti	mes
	South	to D	owntov				Down	town	
Trip No.	Co. Rd 30 & Upland	Co. Rd. 30 & Elm Creek	89th Av. Forest -view		Evangel. Church Park & Ride	Comm. Center Park & Ride	4th St. and Henn.	7th St. and Marq.	11th St. and Marq.
	AM	AM	AM	AM	AM	AM	AM	AM	AM
1	547	550	553	557	600	*606/609	643	650	653
2	602	605	608	612	615	*621/624	658	705	708
3	612	615	618	622	625	*631/634	708	715	718
4	622	625	628	632	635	*641/644	720	727	730
5	632	635	638	642	645	*651/654	730	737	740
6	642	645	648	652	655	*701/704	740	747	750
7	652	655	658	702	705	*711/714	750	757	800
8	702	705	708	712	715	*721/724	800	807	810
9					731	*737/740	816	823	826

All 781 AM buses use Hemlock Lane freeway ramp to access eastbound I-94.
\*First time is arrival time at Community Center. Second time is departure time.

*First t	ime is arriv	al time at C	ommunity	Center. S	econd tin	ne is dep	arture tir	ne.	
Picl	k-up Tin	1 <b>e</b> s		Drop	o-off T	imes			
	Downto	own		North	From	Downt	own		
Trip No.	11th St. & 2nd Av.	7th St. & 2nd Av.	3rd St. & Henn.	* Comm. Center Park & Ride	Evangel. Church Park & Ride		89th Av. Forest -view	Co. Rd. 30 & Elm Creek	Co. Rd. 30 & Upland
	PM	PM	PM	PM	PM	PM	PM	PM	PM
1	335	337	342	413	421				
2	404	407	412	445	453	456	459	502	505
3	414	417	422	455	503	506	509	512	515
4	424	427	432	505	513	516	519	522	525
5	434	438	444	517	525	528	531	534	537
6	449	453	459	532	540	543	546	549	552
7	508	510	515	548	556	559	602	605	608
8	523	525	530	603	611	614	617	620	623
9	538	540	545	618	626	629	632	635	638

\* First Stop after exiting freeway is Weaver Lake Road and Elm Creek Boulevard.

# **Route 782**

Pio	k-up T	imes							Drop	-off Ti	imes	
	South	to Do	wntow	'n					Downtown			
Trip No.	96th and Zachary	101st Ave. and Nathan	Nathan and 109th	Bound -ary Creek Zachary	101st Ave. & Boundary Creek	Maple Valley Park & Ride	Co. Rd. 30 & Central	85th Av. Park & Ride	4th St. and Henn.	7th St. and Marq.	11th St. and Marq.	
	AM	AM	AM	AM	AM	AM	AM	AM	AM	AM	AM	
1	559	602	606	608	611	612	617	625	650	657	700	
2	614	617	621	623	626	627	632	640	705	712	715	
3	629	632	636	638	641	642	647	655	720	727	730	
4	639	642	646	648	651	652	657	705	735	742	745	
5	708	711	715	717	720	721	727	735	805	812	815	

For earlier service from the 85th Avenue Park & Ride see the Route 760 schedule.

Pio	k-up T	imes		<b>Drop</b>	off Ti	mes					
	Dowr	ntown		North	From	Down	town				
Trip No.	No. 2nd Av. 2nd Av. Henn.			85th Av. Park & Ride		Park &	101st Bound -ary Creek	Bound -ary Creek Zachary	109th and Nathan	101st and Nathan	96th and Zacharv
	PM	PM	PM	PM	PM	PM	PM	PM	PM	PM	PM
1*	337	339	345	409							
2	407	410	415	443	449	454	455	458	500	504	507
3	437	440	445	513	519	524	525	528	530	534	537
4	447	450	455	523	529	534	535	538	540	544	547
5	517	520	525	553	559	604	605	608	610	614	617

 $<sup>^{\</sup>star}$ This trip is operated by First Student using a 25-passenger shutttle bus.

## Route 789 (PM Park & Ride Service)

						· · · · ·	and a ma	0 00: 1:00	• 1		
Pick-up Times Drop-off Times											
	Dowr	ntown		North Fr	om Down	town					
Trip No.	11th St. & 2nd Ave.	7th St. & 2nd Ave.	3rd St. and Henn.	85th Ave. Park & Ride	Maple Valley Park & Ride	Evangelical Church Park & Ride	Community Center Park & Ride	Cross- winds Park & Ride	Word of Life Park & Ride	Shep. of the Grove Park & Ride	Wal- Mart Park & Ride
NO.	PM	PM	PM	PM	PM	PM	PM	PM	PM	PM	PM
1	≠630	633	637	702	705	709	715	720	725	730	735

# **Route 784**

	k-up ime South	Drop	-off Ti	mes
	to Dntn	Down	town	
Trip No.	Wal- Mart Park & Ride	4th St. and Henn.	7th St. and Marq.	11th St. and Marq.
	AM	AM	AM	AM
1	600	645	652	655
2	630	715	722	725
3	700	745	752	755
4	735	820	827	830

Pic	k-up T	imes		-off Time
	Down	town		North From Dntn
Trip No.	11th St. & 2nd Av.	7th St. & 2nd Av.	3rd St. & Henn.	Wal- Mart Park & Ride
	PM	PM	PM	PM
1	340	343	348	428
2	405	408	413	453
3	435	438	443	523
4	515	518	523	603