

This stage features the many becks, stiles, farmyards and field paths between Ulverston and Gawthwaite on the southern boundary of Britain's largest National Park. There are patches of craggy moorland around Beacon Tarn and the rough, but distinct paths along the lovely wooded shoreline of Coniston Water. Rolling terrain overall with the Cumbria Way marker sculpture in The Gill at Ulverston to mark the start/finish of the trail in

this pretty part of the town. Marguerite, or Ox-eye Daisy carpets meadows and embankments

Brantwood

Grizedale

Coniston

Old Man

Coniston

Torver

Sunn

Bank

Water

Lowick Bridge

Gawthwaite

Broughton Beck

Yeat

Blawith

High Nibthwaite

Low

Nibthwaite Oxen Park

The Cumbria Way Marker (below) at the southern end of the trail





Look out for ...

The Cumbria Way marker sculpture in The Gill at Ulverston.

The 1850 monument to the geographer, Sir John Barrow, on Hoad Hill.

Dragonflies and adders on the Blawith Fells.

Great views across Morecambe Bay towards the Three Peaks area of Yorkshire from Higher Lath Farm.


The 17th century remains of Coniston Hall on the lakeshore.

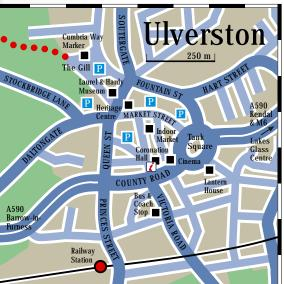
Ulverston's Charter Festival events take place during early September.


There are no mid-stage refreshment stops, so pack plenty of provisions or stock up in Ulverston or Coniston.

Enjoy a boat ride between Torver Wood and Coniston Village jetties, via Brantwood jetty.

(left) Ulverston is home to Britain's shortest, widest and deepest canal

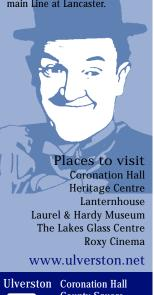






Stay awhile... Ulverston

Comedian Stan Laurel was born in this attractive market town. The Laurel and Hardy Museum is packed with memorabilia of the famous duo and visitors can sit in comfort in the tiny cinema and watch their old movies. A busy and thriving market town, street markets are held on Thursday and Saturday and there is an indoor market hall open 5 days per week. The cobbled streets hold many delights including a variety of specialist shops and welcoming pubs and cafes, together with plenty of accommodation, a cinema and a fascinating Heritage Centre. Many different festivals are held throughout the year. Ulverston has its own railway station, and visitors can arrive by train on the Furness Line, which has good connections from the West Coast main Line at Lancaster.



County Square Ulverston Cumbria LA12 7LZ Tel: +44 (0)1229 587120

Fax: +44 (0)1229 582626 E-mail: ulverstontic@southlakeland.gov.uk

Ulverston Cartmel Sands

Newland

Canal