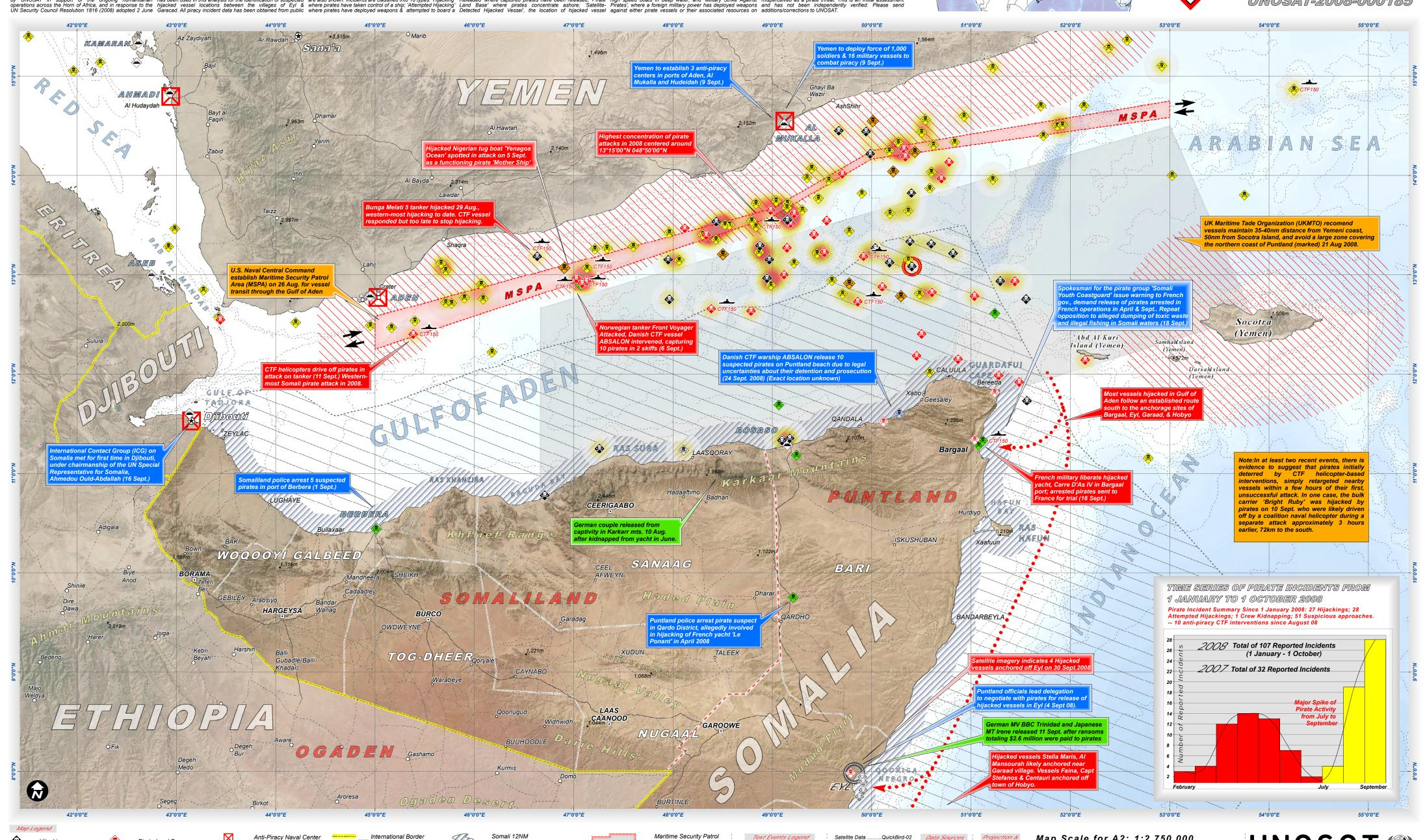
REPORTED INCIDENTS OF SOMALI PIRATE ATTACKS & HIJACKINGS IN THE GULF OF ADEN

SECURITY

2 OCTOBER 2008

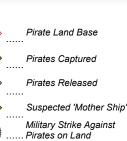
UNOSAT=2008=0001*85*





Hijacked Vessel
















(Territorial Sea)


Somali Exclusive

Economic Zone

Recommended 40-50NM

Exclusion Zone for Yemen

& Socotra Island (UKMTO)

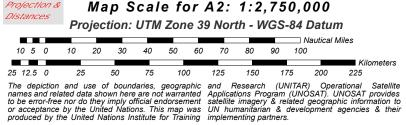


Area (MSPA) Established 24 August 08 Established Route for Vessels Hijacked in the Gulf of Aden Pirate Incident Density in 2008 (Red shift indicates higher event activity) Pre-



Satellite DataQuickBird-02 Resolution 60 cm Imagery Dates14 -30 September 2008 Copyright Digital Globe (2008) Distributed by Eurimage GIS DataGEBCO, NGA, GIST, UNOSAT .. ICC-IMB, IMO, ONI, Garowe, SMN Piracy Data . Security Analysis UNOSAT 2008 Projection Transverse Mercator

.. WGS 1984





Contact Information: info@unosat.org 24/7 Hotline: +41 76 487 4998 www.unosat.org