THE ROMAN **EMPERORS' CULTURAL ITINERARY IN SERBIA**


ITINERARIUM ROMANUM SERBIA

The Roman Emperors' Cultural Itinerary aims to connect all the places of rich antique legacy and employ these resources for the development of

The Roman Emperors' Cultural Itinerary endeavors to connect all these places of immeasurable archeological importance into one whole, such as it used to be back at the time when the Roman Empire stood on the

Far away from Rome, on the unpredictable Danube, the Roman Empire established its frontier - the limes. A sequence of fortresses were built by the road along which the legions advanced in their campaigns against barbarian tribes across the river. Next after the army ventured the merchants, artisans, and soon new towns emerged along all the important communications. In about two hundred years, starting from the third century, the Upper Moesia and Lower Pannonia turned from marginal border provinces into the center of the Empire's life. Illyricum and its elite troops gave birth to seventeen emperors who would rule the empire at the time of its worst crisis. Born either in prosperous towns on the limes or in craggy hinterland, some from among them would change the very appearance of the world known until then.


The fact that sixteen (establishment of birth data for the seventeenth is in process) emperors were born in the territory of Serbia attests to the importance of the this area of today's Serbia in the ancient Roman













First edition in the English language, 2008

Run on: 10.000 copies

ISBN 978-86-6005-005-4 COBISS.SR-ID 146616844

For the Publisher: Gordana Plamenac, Director Editor: Smiliana Novičić Editorial concept by: Smiljana Novičić, Milan Simić Map concept by: Ministry of Culture of the Republic of Serbia Text: Ministry of Culture, Republic of Serbia & Archeological Institute, Belgrade Translated by: Gordana Najčević Photographs by: Dragan Bosnić, Milan Simić, Raša Milojević, Miomir Korać Map design by: Vladimir Nikitović Design by: Coba&associates Printed by: Službeni glasnik, Belgrade

Sirmium

The Capital of Pannonia and Rhetoric

Today's Sremska Mitrovica holds the true greatness of the ancient Sirmium, one of the most important towns of the Late Roman Empire.

Established in the 1st century, Sirmium was at the peak of its grandeur in the third century A.C. (295 A.C.) when it was pronounced one of the four capitals of the Empire. The system of roads, aqueducts and military fortifications, remains of the royal palace, thermae, theatres, and hippodrome evidence that this town was the center (legion camp, imperial city and episcopal center) of the entire area - the then Roman province of Pannonia. In this period, this was one of the major trade and transit centers of the Empire.

Later, Sirmium became one of the hubs of the early Christianity, but a place of Christian martyrs' suffering, as well. The well preserved remains of Christian basilica in the city center testify to this. In memory to the ancient glory of this city, a Festival of Public Speaking is organized, each June, at the Zitni Trg square, at the remains of the artisan district from

In the end of the 4th century, Sirmium shared the fate of the entire Empire. Following incursions by Huns, Goths and Gepids, the city was ruined and



Site visiting hours: 8 a.m. - 8 p.m. Expert guide: 8 a.m. - 3 p.m.

Visiting hours: 7 a.m. - 3 p.m. Standing archeological display: 15 Trg Stefana square, Sremska Mitrovica Telephone: +381 22 623 245 E-mail: muzejsrema@neobee.net, www.muzejsrema.org.yu

Felix Romuliana

Gamzigrad – Native town of Roman emperor Galerius

On the spacious plateau nearby Gamzigrad, surrounded by thrilling mountains

of the eastern Serbia, stands the Felix Romuliana, imperial palace of emperor

Gaius Valerius Galerius Maximianus, built in the 3rd and 4th century, Galerius,

born in this area, erected this palace for himself and his mother Romula, and

On Magura hill, in the vicinity of the palace, in a religious rite, the early

Felix Romuliana is the best preserved example of Roman royal court

(apotheosis). This was the last apotheosis in human history.

temple, big temple, thermae, choreum

figural and geometric motifs.

died Galerius was elevated to the status of a god, together with his mother

The palace is surrounded by strong walls which defended the town – palace

Buildings are richly decorated with frescoes, stucco works, floor mosaics with

Felix Romuliana was placed on the UNESCO List of World Cultural Heritage in

Visiting hours: 8 a.m. to 7 p.m. (from 1 April to 31 November). Visits can be

of Zajecar. Expert guide: 8 a.m. to 7 p.m. (from 1 April to 31 November)

Site address: by Gamzigrad Spa

elephone: +381 19 421 521

Telephone: +381 19 422 930

National Museum of Zaiečar

Tourism Organisation of Zaječar

E-mail: tooza@nadlanu.com, www.toozajecar.co.yu

E-mail: muzejz19@verat.net, www.narodnimuzejzajecar.org.yu

organized at any time upon previous announcement to the National Museum

against barbarian incursions. The town encompassed: royal palace, small

Tourism Organisation of Vojvodina

Telephone: +381 21 452 910, 420 758 E-mail: office@vojvodinatourism.org.yu www.voivodinaonline.com

Singidunum Intersection of roads and cultures

Belgrade, Serbia's capital, undoubtedly ranks as one of the European capitals with exceptional geographic position. The city, located on the banks of two big rivers – the Sava and the Danube, on the slopes of the Balkan hills stretched down until meeting the Pannonian plane, has always been the intersection of important roads and a place of special military-strategic importance.

Among the numerous archeological layers of Belgrade, the Roman heritage takes a special place.

On the foundations of a Celtic town, Romans built a military camp and settlement Singidunum in the beginning of the 1st century. This city reached its peak at the time when the IV legion of Flavius was stationed here, when it got the status of a municipium (a city enjoying high degree of autonomy), and subsequently of a colony, as well.

Today Roman remains are mostly revealed at the Belgrade Castle, in the Kalemegdan Park, but in the broader town center as well. Memories of Roman times have persisted over centuries in the Belgrade tradition. Thus, one of the most attractive tourist sites at the Belgrade Castle is named Roman well, although originating from much later times.



Naissus et Mediana

Naissus – Birthplace of the first Christian emperor

Naissus is the birthplace of emperor Constantine the Great, the ruler who

frequent stays in the Balkans, between 317 and 334,

imperial residence. The most elegant suburb of the ancient Naissus was Mediana, where Constantine

built a commercial complex with a great number

favored its rapid economic progress, particularly

By this date about eighty buildings of the ancient

Mediana have been uncovered, decorated with

splendid and well preserved mosaics. The central

building is a villa with a peristyle decorated with

traced a thermae and granary, as well as the entire water supply system with aqueduct and water tower, and tombs decorated with frescoes.

floor mosaics. Next to this building have been

prominent during the 4th century, from which date the excavated artisan workshops where

City's position on an important trade route

weapons and silver plates were made.

of luxurious villas.

Naissus became an important city with a huge

pronounced Christianity the official religion of the Roman Empire. During his

Site visiting hours: 9 a.m. to 4 p.m., from Tuesday to Saturday, 10 a.m. to 2

.m. on Sunday, closed on Monday – from April to November

Expert guide: 9 a.m. to 4 p.m., from April to November

E-mail: ton@nistourism.org.yu, www.nistourism.org.yu

Standing display visiting hours: 10 a.m. to 5 p.m.

Address: Bulevar Cara Konstantina bb

National Museum of Niš

Expert guide: 10 a.m. to 5 p.m.

Tourism Organisation of Niš

Telephone: +381 18 524 877, 521 321

Address: 59 Nikole Pasica St.

www.nis.org.yu



Visiting hours: The Belgrade Castle is www.beogradskatvrdjava.co.yu

Tourism Organisation of Belgrade ephone: +381 11 3061 410, 635 622 mail: office@tob.co.yu www.belgradetourism.org.yu www.tob.co.yu

National Museum in Belgrade

inder reconstruction elephone: +381 11 330 6000 -mail: pr@narodnimuzej.org.yu www.narodnimuzej.org.yu

Museum of the City of Belgrade

elephone: +381 11 638 744 -mail: museumbg@eunet.yu www.mbg.org.yu

Viminacium

Viminacium is one of the most important Roman cities and military camps from the period from the 1st to 6th century. Civil community by the camp was granted the status of a municipium, city with a high degree of autonomy, at the time of Hadrian's rule (117-138). Under Gordian III (239) the city got the status of a colony of Roman citizens, as well as the right to mint local coins. The status of a colony was the highest status a city could get within the Roman Empire. Viminacium was several times selected for the place of troop concentration and a point of departure in numerous campaigns.

The location at the confluence of the Mlava and Danube rivers favored rapid economic progress. Exceptional finds uncovered in necropoles round the city (so far 14,000 graves have been found) confirm the assumptions on great richness of its inhabitants, while the frescoes uncovered in crypts represent the acme of the late antiquity art.

The city was several times devastated during the incursions by Goths, Huns and finally Avars. Excavations inside and round the city revealed the amphitheater, monumental edifices and traces of developed infrastructure, above all streets, aqueducts, sewerage system, and luxurious thermae.

Excavations so far have certainly confirmed the special importance of Viminacium as a leading metropolis in this part of the Danube limes.



Archeological site is open for visits from the beginning of February till the end of November

Visiting hours: 9 a.m. to 7 p.m. in summer, and 10 a.m. to 5 p.m. in spring and For visits announced in advance, tours can be organized beyond regular visiting hours, throughout the year. www.viminacium.org.vu

Tourism Organisation of Požarevac

Telephone: +381 12 221 941 F-mail: topozarevac@nadlanu.com www.topozarevac.com

National Museum of Požarevac

Telephone: +381 12 223 597 E-mail: muzejpo@ptt.yu, www.museum-po.org.yu Visiting hours: 8 a.m. to 5 p.m. from Monday to Saturday, and from 8 a.m. to

Magnum est stare et Danubii ripe How magnificent it is to stand on the banks of the Danube!


The Danube has from times immemorial bestowed life to people living on its banks. Here civilizations have been replacing each other for already ter thousand years in continuity.

At the time of Roman emperors this powerful river was a natural road in the part of Djerdap Gorge, an important natural barrier as well. The Romans established their limes on the Danube, a frontier with a syste fortifications which defended the Empire against barbarian incursion

Diana and Pontes are the names of the biggest forts here. But maybe rather the road, built as well, that lustrates the power of the ancient

in these territories. Road construction was comple Emperor Trajan in 100 AC. To m indertaking, he ordered to pos above the road: the Trajan's B it is visible only from the rive

The extent of the ancient Rom mastery is well seen from the remains of emperor Trajan's road at D the road which enabled his conquest of the until then undefeated barb Dacia. One of the most impressive building accomplishments of the ancie times was the construction of a bridge on the Danube. This event was



Archeological Museum of Djerdap, 19320 Kladovo

Telephone: +381 19 803 900, 64 289 66 59 (guide) E-mail: arh@narodnimuzej.org.yu, amdj@narodnimuzej.org.yu Visiting hours: 10 a.m. to 8 p.m. daily, except Monday. Visits car any time upon previous announcement.

Tourism Organisation of Kladovo Municipality

Telephone: +381 19 801 690, 807 656 E-mail: tookladovo@gm www.kladovo.org.vi

lustiniana Prima

Iustiniana Prima, or Empress's town is one of the most important Byzantine towns in the Balkan peninsula inland. Emperor Justinian, who originates from Southern Serbia, decided to erect a town in his native area that would glorify

Iustiniana Prima town lies on gentle slopes descending from Radan mountain

The town core comprises three segments: the Acropolis, Upper town and Lower town. The Empress's town is an example of settlements built in the style of eastern towns, while designed blocks – insulae, with grouped but separated

and architecture. Remains of fortifications, streets with porticoes, basilica, public and private buildings, defensive walls, water supply system with aqueduct and huge cistern, floor mosaic in luxurious buildings all speak about the past appearance of the town and reflect achievements of the Palaeo-

The Roman Emperors' Cultural Itinerary runs, to a great extent, along the Danube course. Na united as in the of exceptiona

al site Vinča is located on the 14th kilometer of Belgrade – oad. The prehistoric settlement in Vinča originates from two arly Neolithic and the Late Neolithic Period. In the cultural ling horizons have been traced. Dwellings in the first horizon of dugout type, while in the remaining eight horizons squarevere built. Excavations at this site uncovered characteristic temmed goblets, amphorae, altars and specially rich and pieces: cylindrical and flat statuettes.

radetourism.org.yu, www.tob.co.yu

onal Museum of Belgrade - under reconstruction

pr@narodnimuzej.org.yu

ere various rites were conducted. The oportions of this habitat allow for a that the builders of Lepenski Vir had thematical knowledge. certai

s. In the early stage only heads were shaped, while iven the form of a human figure and became true

Museum of Lepenski Vir

ustiniana Prima – New capital of Illyricum

towards Leskovac basin, at a place outside the main road routes.

buildings within the interior space, belong to the Roman tradition.

The Empress's town is an exceptional monument of the ancient town planning Byzantine civilization, built upon the Greek-Roman legacy.



National museum of Leskovac

Telephone: +381 16 212 975 Guide service, telephone: +381 16 212 975 E-mail: muzejleskovac@le.sbb.co.yu www.lemuzej.org.yu Visiting hours: 8 a.m. – 4 p.m. from Tuesday to Saturday

Lepenski Vir and Vinca by the Danube

iral and cultural heritage are at no other place so uniquely dap Gorge. A testimony to this are the two prehistoric sites rtance located at the Danube banks.

Archeo Smed stages layer, ni diverse plastic Based on these items not only the life in pre-historic Vinča can be ed, but the early cultural history of the Danube basin as well.

Tourism Organisation of Belgrade

www.narodnimuzej.org.yu

heological site Lepenski Vir is located in the p Gorge, on the lower Danube terrace. the center of one of the most important storic cultures. Excavations at this site ed the remains of sacral architecture ting from 7.000 AD to 6000 AD.

itecture of Lepenski Vir is of unique style. nter of the settlement is a specious square, conc

ace stood round-stone sculptures later the sculptures were

Visiting hours: 9 a.m. - 5 p.m. from 1 April to 31 October Donji Milanovac 19220 Telephone: +381 63 206 271 E-mail: arh@narodnimuzej.or



www.serbia.travel

National Tourism Organisaion of Serbia



ITINERARIUM ROMANUM SERBIA



