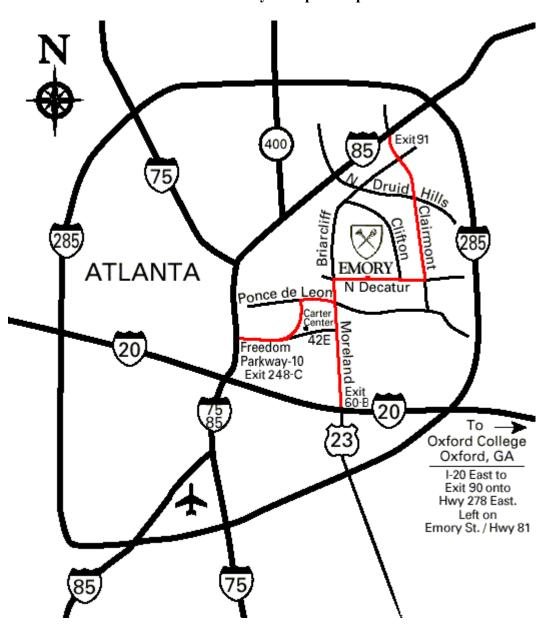
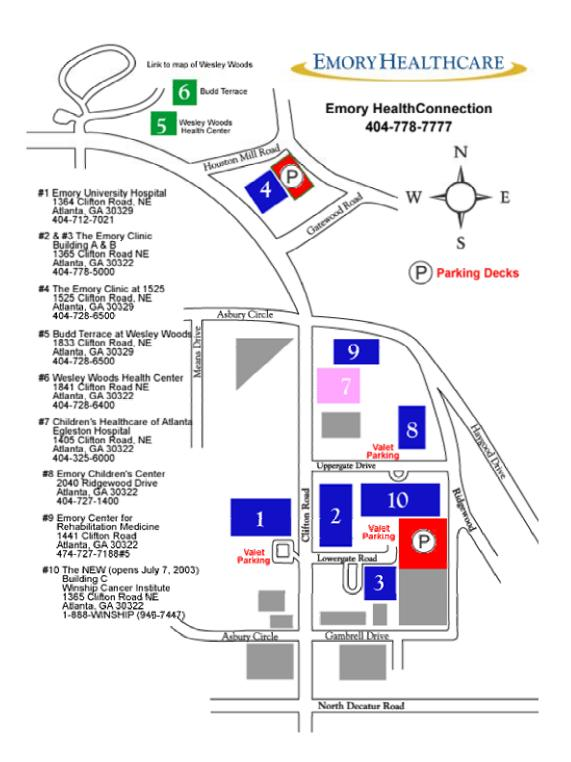
**Emory Campus Maps** 





### **Directions to Emory University Hospital and The Emory Clinic**

#### From the Northeast (I-85):

Take I-85 South to Clairmont Road (Exit #91). Turn left on Clairmont Road and follow the signs towards Decatur. Continue on Clairmont Road for 3.8 miles to North Decatur Road. Turn right on North Decatur Road. Proceed one mile to Clifton Road. Turn Right on Clifton Road. The hospital and ambulance entrance are located 0.2 miles on the left. Clinic Buildings A and B, as well as Visitor Parking, are located 0.2 miles on the right.

### From the North (GA 400):

Take GA 400 South to Sidney Marcus Boulevard exit. Turn left on Sidney Marcus Boulevard. Turn left on Buford Highway. Turn right on Lenox Road. Get on I-85 North. Take I-85 North to Clairmont Road (Exit #91). Turn right on Clairmont Road and follow the signs towards Decatur. Continue on Clairmont Road for 3.8 miles to North Decatur Road. Turn right on North Decatur Road. Proceed one mile to Clifton Road. Turn right on Clifton Road. The hospital and ambulance entrance are located 0.2 miles on the left. Clinic Buildings A and B, as well as Visitor Parking, are located 0.2 miles on the right.

-or-

Take GA 400 South to I-285. Take I-285 East for approximately 5.6 miles. Take I-85 South to Clairmont Road (Exit #91). Turn left on Clairmont Road and follow the signs towards Decatur. Continue on Clairmont Road for 3.8 miles to North Decatur Road. Turn right on North Decatur Road. Proceed one mile to Clifton Road. Turn right on Clifton Road. The hospital and ambulance entrance are located 0.2 miles on the left. Clinic Buildings A and B, as well as Visitor Parking, are located 0.2 miles on the right.

# From the South (I-75):

Take I-75 North to Freedom Parkway/Carter Center/International Boulevard (Exit #248-C). Bear right off the exit and continue straight for approximately 2.1 miles following the signs to the Carter Center and Moreland Avenue. Turn left on Moreland Avenue. Continue north on Moreland Avenue (Moreland Avenue becomes Briarcliff Road) for approximately 1.7 miles. Turn right on North Decatur Road and travel approximately 1.1 miles, going through Emory Village. Turn left on Clifton Road. The hospital and ambulance entrance are located 0.2 miles on the left. Clinic Buildings A and B, as well as Visitor Parking, are located 0.2 miles on the right.

#### From the East (US 78):

Take 285 to Stone Mountain Freeway/US-78, follow signs towards Decatur. Proceed on Scott Blvd towards North Decatur Road. Turn Right on North Decatur Road. Proceed approximately two miles on North Decatur Road. Turn right on Clifton Road. The hospital and ambulance entrance are located 0.2 miles on the left. Clinic Buildings A and B, as well as Visitor Parking, are located 0.2 miles on the right.

# From the East (I-20):

Take I-20 West to Moreland Avenue (Exit 60). Turn right (north) on Moreland Avenue. Continue on Moreland Avenue (Moreland Avenue becomes Briarcliff Road) for approximately 3.4 miles. Turn right on North Decatur Road and travel approximately 1.1 miles, going through Emory Village. Turn left on Clifton Road. The hospital and ambulance entrance are located 0.2 miles on the left. Clinic Buildings A and B, as well as Visitor Parking, are located 0.2 miles on the right.

# From the Northwest (I-75):

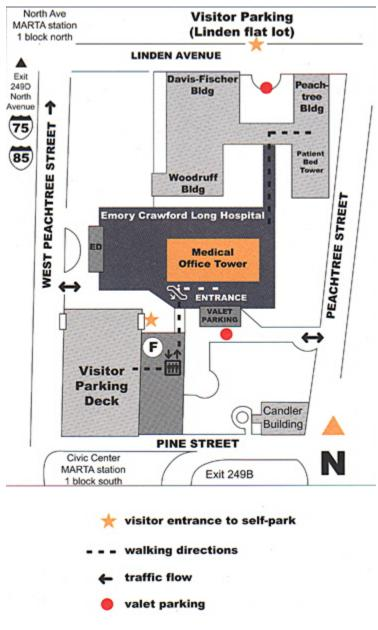
Take I-75S to I-85N. Take I-85 to Clairmont Road (Exit #91). Turn right and follow the signs towards Decatur. Stay on Clairmont Road for 3.8 miles to North Decatur Road. Turn right on North Decatur Road. Proceed one mile to Clifton Road. Turn right on Clifton Road. The hospital

and ambulance entrance are located 0.2 miles on the left. Clinic Buildings A and B, as well as Visitor Parking, are located 0.2 miles on the right.

# From the West (I-20):

Take I-20 East to Moreland Avenue (Exit 60). Turn right (north) on Moreland Avenue. Continue on Moreland Avenue (Moreland Avenue becomes Briarcliff Road) for approximately 3.4 miles. Turn right on North Decatur Road and travel approximately 1.1 miles, going through Emory Village. Turn left on Clifton Road. The hospital and ambulance entrance are located 0.2 miles on the left. Clinic Buildings A and B, as well as Visitor Parking, are located 0.2 miles on the right.

# **Crawford Campus Maps**



# From the Northwest (I-75):

Take I-75 South to North Avenue exit (Exit #249D). Turn left on North Avenue. Stay on North Avenue for three traffic lights, at third traffic light turn right onto Peachtree Street. Stay on Peachtree Street and pass Linden Avenue; take the next right into the Visitor Parking Deck.

# From the Northeast (I-85):

Take I-85 South to North Avenue exit (Exit #249D). Turn left on North Avenue. Stay on North Avenue for three traffic lights, at third traffic light turn right onto Peachtree Street. Stay on Peachtree Street and pass Linden Avenue; take the next right into the Visitor Parking Deck.

#### From the North (GA 400):

Take GA 400 south to I-85 South. Continue on I-85 South to North Avenue exit (Exit #249D). Turn left on North Avenue. Stay on North Avenue for three traffic lights, at third traffic light turn right onto Peachtree

Street. Stay on Peachtree Street and pass Linden Avenue; take the next right into the Visitor Parking Deck.

#### **From the South (I-75/I-85):**

Take 75-85 North to Pine Street exit (Exit #249B). Turn left onto Peachtree Street and take the next left into the Visitor Parking Deck for the hospital and Medical Office Tower.

**From the East (I-20):** Take I-20W to 75-85N. Take 75-85 North to Pine Street exit (Exit #249B). Turn left onto Peachtree Street and turn left into the Visitor Parking Deck for the hospital and Medical Office Tower.

From the West (I-20):
Take I-20E to 75-85N. Take 75-85 North to Pine Street exit (Exit #249B). Turn left onto Peachtree Street and turn left into the Visitor Parking Deck for the hospital and Medical Office