

Goulburn Mulwaree Council

GENERAL CEMETERY MASTER PLAN

Adopted by Council on 21 March 2006 Minute No. 06/155 Effective from 29 March 2006

Table of contents

1. LOCATION	2
2. SHORT HISTORY	2
3. MONUMENTS OF INTEREST	3
4. CURRENT LAYOUT	3
5. AIMS & OBJECTIVES	4
6. SITE ANALYSIS	4
7. MASTER PLAN OBJECTIVES	4
8. MASTER PLAN ACTIONS	4
9. MAINTENANCE	6
10. REFERENCES	6
FIGURE 1 – LOCALITY	7
FIGURE 2 – CURRENT LAYOUT	8
FIGURE 3 – SITE ANALYSIS	9
FIGURE 4 – MASTER PLAN	10
APPENDIX 1 – NOTABLE MONUMENTS	11
APPENDIX 2 – MAINTENANCE DOCUMENT	13

1. LOCATION

The Goulburn General Cemetery is located at the north east corner of Gorman Road and Sydney Road, North Goulburn. The surrounding land largely forms part of the Mount Grey bushland area with rural residential opposite (refer **Figure 1 – Locality Plan**).

2. SHORT HISTORY

The Goulburn General Cemetery opened in 1903 following the closure of the Mortis Street Cemetery. The General Cemetery had various denominational sections i.e. –

- Church of England
- Presbyterian
- Methodist
- Baptist
- Salvation Army
- Seventh Day Adventist
- Latter Day Saints

In addition to the denominational sections there is a non-sectarian section, pauper burials, lawn section and Soldiers Memorial area.

There is no Roman Catholic section due to the St Patrick's Cemetery (now Kenmore Cemetery) off Middle Arm Road.

The site was originally designed and laid out with the major avenues intersecting at the Lynchgate with large pine trees planted at its surrounds.

The Lynchgate gatehouse is a Federation brick structure with Gothic arch windows and wooden fretwork detailing. The Lynchgate is at the head of the large Church of England section and would have acted as the main entrance. The gatehouse is now centrally located within the Cemetery grounds.

The major avenues are named after significant local persons associated with the cemetery i.e. -

- Bert Gabriel Drive local grave digger
- RJ Sidney Craig Avenue local funeral director
- Clyde Walker Drive Goulburn Base Hospital Director, Methodist lay preacher
- Stephen Tazewell Place local historian

The War Memorial section is also a place of remembrance with an Australian flag surrounded by rosemary bushes.

Goulburn Mulwaree Council now operates the cemetery as a non-denominational burial facility.

In April 1998 the Catholic Church transferred ownership of the cemetery to the Goulburn City Council for ongoing management and operation. The Church retained ownership of the Chapel and the immediate surrounding burial ground area. Council renamed the cemetery to Kenmore Cemetery to reflect the change of ownership and its operation as a non-denomination burial facility.

3. MONUMENTS OF INTEREST

The Cemetery contains a variety of monument styles.

Marble monuments with Calvary Crosses (1905 - 1930) and some stelae (1907 - 1920's) are near the Lynchgate.

Wooden Roman and Celtic Crosses have been used throughout all periods of the Cemetery's use while the small concrete sarcophagi are restricted to the 1930's.

Extensive use of rough-hewn granite for kerbing, large desks and crosses are present in the Church of England section dated from the 1930's and 1940's. Most adjoin the lawn cemetery area.

The Columbarium (dedicated as the Helen Gulson Memorial Wall) is from the 1960's.

The Cemetery contains 41 war graves of those who died of wounds, illness or during training in Goulburn.

The earliest burial is of Fanny Amps, 9 September 1904 in the Church of England section.

Other notable monuments are listed in Appendix 1.

4. CURRENT LAYOUT

The current layout (refer **Figure 2 – Current Layout**) is strongly influenced by the historic sections and their grid orientation along with the central east-west drainage line.

The Lynchgate is centrally located in the southern portion of the site at the intersection of Bert Gabriel Drive and RJ Sidney Craig / Clyde Walker Drives.

The main entrance drive is now adjacent to the central drainage line.

The grid layout continues to be a strong theme in the northern portion of the site but could be better unified with the older sections.

5. AIMS & OBJECTIVES

The purpose of this Master Plan is to:

- Develop an overall plan for the ongoing Management of the Cemetery.
- Ensure future development of the site respects the historic significance of the existing Cemetery.
- Provides for alternate burial arrangements to the traditional grave and headstone (eg lawn cemetery area & memorial walls) as well as retaining the monument sections.

6. SITE ANALYSIS

The site of the Cemetery has been long established and is relatively isolated from the City at the northern periphery. The Mount Gray Reserve and bushland area restricts any expansion of the Cemetery. The vegetation now "encroaches" into the cemetery grounds presenting some restriction to the use of the site itself. The centrally located drainage line and historic sections of the cemetery further constraint the site use.

The site analysis of the constraints is shown in **Figure 3**.

7. MASTER PLAN OBJECTIVES

The objectives for the development of a Cemetery Master Plan are based on balancing:

- Retention of the heritage values.
- Developing the vacant portion of the site to meet changing community and industry demands.
- Providing for future expansion of the cemetery grounds to meet long term community needs.
- Provide on site facilities to provide for visitors to the cemetery.

8. MASTER PLAN ACTIONS

The objectives for the development of the Cemetery Master Plan are based on:

- Retention and enhancement of the heritage values
- Developing the vacant portions of the site to meet community and industry demands

In June 1996 Council commissioned a Conservation Management Plan for the site. This Plan largely reflects the above objectives and sets out guidelines and actions for three identifiable precincts i.e. –

- Southern Precinct
- Drainage Reserve
- Northern Precinct

Northern Precinct

Actions for the Northern Precinct include -

- (i) Strengthening the legibility of the precinct's grid layout and hierarchy of pathways/accessways.
- (ii) Extend major driveway/avenue on east-west axis of Cemetery.
- (iii) Removing Cemetery refuse areas and strengthening native tree and grass plantings on northern boundary.
- (iv) Protect Prostrate Geebung habitat from vehicular access, and continue maintenance by means of appropriate picket fencing or a landscaped buffer which might include plaques.
- (v) Extending plantings of Radiata Pines for replacement plantings with a Conifer Species, progressively along the Gorman Road (southern) frontage.
- (vi) Screen (or relocate) Columbaria with appropriate landscaping and/or symbolic evergreen plantings.
- (vii) Remove existing inappropriate plantings and develop thematic/symbolic plantings to reinforce layout.

Drainage Reserve Precinct

Actions for the Drainage Reserve Precinct include -

- (i) Strengthening the reserve as a "green wedge/corridor" by reinforcing / expanding the areas of existing native vegetation.
- (ii) Relocating/regrouping/screening the existing prefabricated workman's sheds.
- (iii) Architectural treatment of the toilet block to be more sympathetic to the recognised character of the site.
- (iv) Provide additional gazebos to define the perimeters of the precinct and to provide visual formation to the Cemetery's main accessway of pathways.
- (v) Construct entrance gateway, and realign entrance road to create a more formal and dignified tree-lined approach/driveway, possibly planting rows of pine trees along either side.
- (vi) Providing required parking spaces screened by trees.

Southern Precincts

Actions for the Southern Precinct include -

- (i) Reinforcing the significance and visual quality of the major axial avenues / driveways.
- (ii) Reinforce existing symbolic plantings on avenues and major pathways.
- (iii) Partially resurfaced Bert Gabriel Driveway with gravel and terminate southern end of avenue with gazebo.
- (iv) Resurface/repair minor accessways in appropriate materials and detailing to reinforce hierarchical grid.
- (v) Remove inappropriate uses/materials from the central Lynchgate and provide the timber gateways.
- (vi) Reinstate steel/picket fencing from Lynchgate along the north-south axis (along the Bert Gabriel Drive) to Bus Shelter.
- (vii) Refurbish Bus Shelter and consider possible appropriate adaptive re-use options for shelter, including museum.

The Cemetery Master Plan is depicted in Figure 4 – Master Plan

9. MAINTENANCE

While the Master Plan provides guidance for ongoing capital improvements at the site, to ensure the cemetery continues as a place for remembrance of the deceased and somber reflection site maintenance is essential. The following table details the maintenance activities and standards.

ACTIVITY	MAINTENANCE STANDARD
Landscaping	 Planting as per Council landscaping standards.
	 Maintain plant guards during establishment period.
	 Maintain appropriate watering regime during establishment period.
	 Replacement with similar or same species to maintain planting theme.
Mowing	Twice monthly during growing season
	 Trim around all beams, monument sites, accessway site boundaries.
	 Additional mowing as needed around Christmas and Mothers Day
	Remove hazards as per Council Policy (refer attachment)
Lawn Maintenance	As per "Policy for the Management and Maintenance of Lawn
	Cemeteries"
Weed Spraying	 Application of weed sprays to manufacturers specifications
	Spray around each monument site with herbicide (minimum twice)
	yearly)
	Control noxious weeds
Toilet cleaning	To public toilet standards for parks
Headstones/	Ongoing responsibility of the families of the deceased
monuments	Council to treat as private property and only maintain if invited and on
	fee for service basis.
	 All work to be carried out by qualified tradesmen.
Beams	Construction of beams in lawn cemetery areas as demanded
	 Maintenance as per "Policy for the Management and Maintenance of
	Lawn Cemeteries"
Rubbish collection	Removal of rubbish weekly

10. REFERENCES

Wyatt, Ransome T. 1972 <u>The History of Goulburn N.S.W</u> Sydney, Landsdowne Press, (First published 1941)

Masterplan Consultants Pty Ltd 1996, Conservation Management Plan – Goulburn Cemeteries

FIGURE 1 – LOCALITY

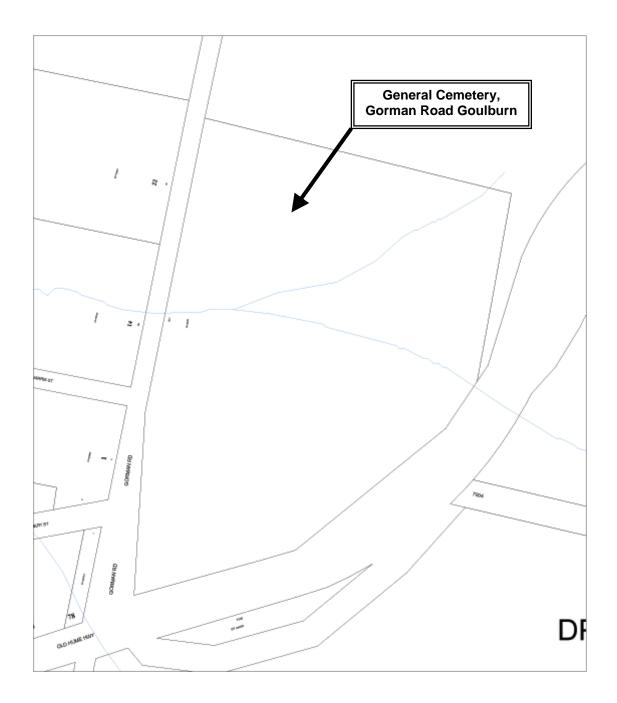


FIGURE 2 – CURRENT LAYOUT




FIGURE 3 – SITE ANALYSIS

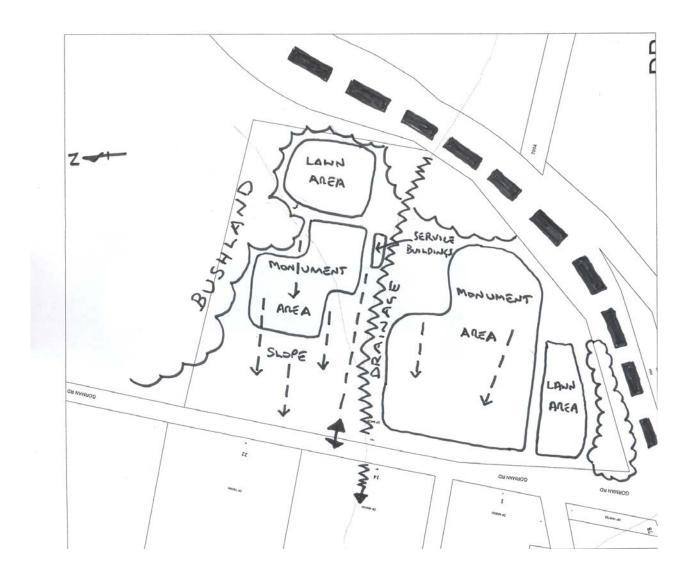
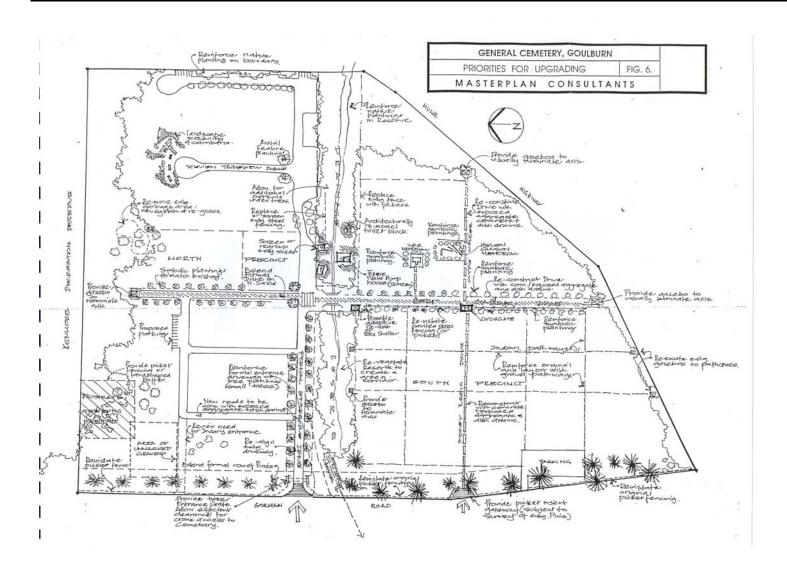


FIGURE 4 - MASTER PLAN



APPENDIX 1 – NOTABLE MONUMENTS

Church of England Section				
Description	Name(s)	Date		
Marble column	Fanny Apps	9 Sept 1904		
Granite monument	James Turner	26 Feb 1931		
	Ellen May Turner	20 Jan 1942		
	Infant son	11 Feb 1932		
	Ewan Turner	26 Dec 1963		
Sandstone Roman cross and	Richard Charles Nugent Kelly	11 Oct 1935		
sandstone grave	Edith Kelly	1924		
Small rectangular headstone with				
Chinese characters				
White painted concrete kerb and desk	Emma Rosina Cunningham	30 Jun 1933		
with marble tablet	George Arundel Allan Cunningham	5 Aug 1936		
Red terrazzo slab and desk with red	Herbert Lander	5 July 1947		
granite tablet	Tiorbort Landor	o duly 1047		
Marble cherub writing on a scroll	Marcy Painter	28 Feb 1919		
3	Allie Maree Painter	23 Feb 1937		
	Joseph Painter	21 March 1939		
	Martha Matilda Painter	18 Sept 1954		
Square schist tile on concrete slab,	Hugh Read	24 Jan 1930		
rough granite kerb and desk	Harold Read	21 Dec 1930		
grainie nerz ana acen	Ethel Read	6 Mar 1958		
Monuments	John Longuedeville Charteris	12 April 1908		
Moriamente	Alice Reid Charteris	12 Feb 1937		
	Doll Charteris	17 Nov 1969		
Marble angel	Henrietta Steele	4 Sept 1929		
Marble obelisk	Walter Pauley	15 Aug 1916		
Marzie esellek	Mary Ann Pauley	23 Oct 1931		
Black granite column	Alfred A Mitchell	11 May 1913		
Marble scroll	Emily Ann Stephen	15 Feb 1915		
Maisio coron	Benjamin Lloyd Stephen	17 Mar 1917		
Marble Celtic cross	Christopher George Barlow	30 Aug 1915		
Marble 'Rock of Ages' monument	Mary Ann Cooper	18 May 1913		
Marble draped pedestal with flaming	William Henry Thomas Hollis	16 Oct 1911		
urn	Amy Hollis	11 Sept 1889		
	Stanley Ross Hollis	6 July 1901		
	Alan Hollis	o cary ree r		
	Annie Hollis	14 Dec 1949		
Marble Gothic stele	Herbert August Beeling	22 Jan 1923		
Marble Celtic cross	Fredk W McDonnell	9 April 1923		
Waldio Collic cross	Annette Caroline McDonnell	4 March 1969		
Marble Gothic stele	Austin Harry Horton Barker	10 Feb 1910		
Warbie Course Stole	Thomas Percy Barker	10 May 1901		
White marble angle and urns	Wayne Anthony Greaves	13 Sept 1958		
Winte marble angle and units	Sidney James Llewellyn Ohlenschlager	13 Sept 1958		
Timber cross with white marble plaque	J Atkinson	23 Mar 1937		
Sandstone monument with swan	Cecil James Morphett	1964		
Infant Graves	Cooli dallies Morphett	1304		
Description Name(s) Date				
Cement desk	Phillip Desmond Fenwick	4 Jan 1951		
	•			
Black tiled cross on white ground	Carol Beryl Gallacier	19 Nov 1942		
Cement cross wit rose	Matthew Costello	14 Oct 1979		

Presbyterian Section				
Description	Name(s)	Date		
Marble Roman cross	Sarah Bailey	10 Sept 1924		
	Richard Bailey	11 Oct 1916		
Black Granite column with urn	Thomas McCaig	5 Sept 1915		
	Mary McCaig	28 Jun 1920		
Granite obelisk	James Thomas Lemon	21 Feb 1919		
	Pte James Leslie Lemon	22 Apr 1918		
	Harry Lemon	11 Mar 1904		
	Mary Jane Lemon	24 Aug 1951		
	Dorothy Lemon	17 Apr 1937		
	Sydney Lemon	24 Nov 1959		
Terrazzo grave with stele	Henry Edwards Williams	12 Oct 1942		
	Gertrude Margaret Williams	22 Apr 1971		
Black glass tablet	Rhonda Marie Cameron	18 Nov 1942		
Marble stele with engraved cross	Thomas Frederick Sames	23 Jan 1906		
Methodist Section				
Description	Name(s)	Date		
Marble column	Jean Higgins	1 Nov 1906		
	Thomas Higgins	14 Oct 1915		
Marble stele	Lily Milton	18 Mar 1908		
Monument	Almarachel Armstrong	29 Oct 1907		
Angle	Henry Ernest Foyel	7 Aug 1913		
Marble column with rose and dove	Robert William Jones	30 Jan 1910		
	Ellen Jones	14 Mar 1945		
Marble headstone	Albert A Kilepland	1 Jan 1925		
	Ivy Clarice Kilepland	17 Sept 1956		
	Marilyn G McDonald	22 Oct 144		
Marble Roman Cross	Elizabeth Guymer	18 Jan 1929		
	Harry Lance Guymer	24 July 1910		
	F Guymer	29 Sept 1942		
Marble stele	Eliza Grant	18 Dec 1910		
	Edward Grant	4 Apr 1919		
White marble cross	Colin Charles Henderson	14 Dec 1922		
Red granite open book	Barbara Frances McGuigan	26 Feb 1949		
	Mary Ellen McGuigan	26 Feb 1949		
Bull nosed brick surround and paver	Francis Gulson	26 Mar 1927		
infill	Bessie Gulson	3 July 1442		
Latter Day Saints Section				
Description	Name(s)	Date		
Concrete top and slate sides	Raymon Pool Nelson	28 Oct 1968		
	Bonnie Nelson	17 Jun 1981		
Baptist Section				
Description	Name(s)	Date		
White painted wooden Roman cross	Ernest F Charles	15 May 1952		

12

APPENDIX 2 – MAINTENANCE DOCUMENT



Management and Maintenance of Lawn Cemeteries Policy

Adopted by Council on 21 January 2003 Revised < > April 2006

This Guideline has been prepared in accordance with the relevant provisions Occupation Health and Safety Legislation

Table of contents

1.Introduction		3
1.1	Name of this Policy	3
1.2	Where this policy applies	3
1.3	Purpose of this plan	3
1.4	Aims and objectives of this policy	4
1.5	Definitions	4
2.Lawn C	Cemetery Maintenance	4
2.1	Lawn Maintenance	4
2.2	Beam Maintenance	4
3Plaques		5
3.1	Council responsibility	5
3.2	Grantee responsibility	5
4Items of	n Graves	6
4.1	Exemptions	6
42	Council responsibility	6

1. INTRODUCTION

How to use this Policy

Part 1 outlines the name of the policy, area to which this policy applies, purpose of the policy, aims and objectives, general principles, definitions, when a standard may be varied, other reference documents;

Part 2 sets out the responsibilities for lawn maintenance;

Part 3 sets out the responsibilities for the provision and maintenance of plaques; and

Part 4 outlines the restrictions for the placement of items in lawn cemeteries.

1.1 Name of this Policy

Policy for the Management and Maintenance of Lawn Cemeteries

1.2 Where this policy applies

This policy applies to all lawn sections of the Goulburn Cemetery located on the corner of Sydney and Gorman Roads, Goulburn and the Kenmore Cemetery Middle Arm Road, Goulburn.

This policy does not apply to the monumental sections of the cemeteries.

1.3 Purpose of this plan

To provide guidelines for the management and maintenance of Council controlled lawn cemeteries in Goulburn.

Council will consider the following factors when managing and carrying out regular maintenance of lawn cemeteries.

- The rights of the grantee.
- The health and safety of all people who work in and visit the lawn cemeteries.

1.4 Aims and objectives of this policy

The aims of this policy are:

- To ensure that Goulburn retains a high standard, safe and well maintained lawn cemeteries.
- To provide information to enable visitors to assist Council to ensure guidelines and suitable standards are met.
- To clearly identify restrictions that apply to grantees and visitors to the lawn cemeteries.
- To outline Councils responsibility in the care and maintenance of lawn cemeteries.

1.5 Definitions

Grantee: The person named on the certificate for the Burial Right.

2. LAWN CEMETERY MAINTENANCE

The Council is responsible for the care and maintenance of lawn cemetery graves. The quality of care will be determined by the Council and may vary from time to time.

2.1 Lawn Maintenance

The Council will ensure that:

- It maintains, preserves and repairs the lawn areas.
- It provides turf to new graves as soon as is practicable once interments or burials are completed for a row/beam.
- It conducts regular inspections and removes items that after assessing the risk pose a hazard to health and safety.
- No headstone, statue or other structure is erected or constructed over a grave in a lawn section.
- No items are placed on lawns including the planting of trees plants or other shrubs other than by Council at its absolute discretion.
- No items are placed on concrete moving strips other than cut fresh flowers and fabric artificial flowers in the vases provided.

2.2 Beam Maintenance

The Council will ensure that:

- it provides suitable beams for the placement of plaques in all lawn areas.
- no items are placed on beams other than plaques.
- it maintains, preserves and repairs the beams as required.
- it conducts regular inspections and removes items that after assessing the risk pose a hazard to health and safety.

3. PLAQUES

The supply of plaques to lawn cemetery graves can be obtained direct from suppliers, through a funeral director or via Council. The type, size and style will be determined by the Council and may vary from time to time. Plaques show signs of natural ageing that should not be confused with faulty workmanship.

Return Serviceman's plaques supplied by the Department of Veterans Affairs may be placed on the beams provided that they are not at a double grave site.

Council allows the placement of the Rising Sun and other war emblems on plaques with the consent of the Department of Veterans Affairs.

A variety of flat relief emblems may be placed on plaques. These can be viewed at the Council Customer Service Centre.

At a double grave site a book style plaque is recommended to commemorate both diseased persons. If one person is a Returned Serviceman then the placement of a Rising Sun emblem on the relevant "page" of the plaque is permitted with the permission of the Department of Veteran Affairs.

For grave sites occupied by members of the one family additional plaques may be placed between the commemorative plaques.

3.1 Council responsibility

The Council shall:

- Place over each grave in the Lawn Sections, as soon as practicable after a burial or interment has taken place in that grave, and upon receipt of payment and written instructions from the grantee, a memorial plaque, supplied by the Council, of a standard, size and type as determined by the Council.
- Conduct regular inspections and remove items that after assessing the risk pose a hazard to health and safety.

3.2 Grantee responsibility

The Grantee will:

- Be liable for the repair, maintenance, upkeep or preservation of any plaque or item placed on a plaque in a lawn cemetery.
- Be responsible for all costs associated with the provision of the plaque.
- Provide plaque wording instructions to the Council within 18 months of burial.

4. ITEMS ON GRAVES

The placement of vases, ornaments, glass jars ceramic containers and statues, metal containers and other miscellaneous items are prohibited from all lawn cemeteries other than those listed in 4.1. For occupational health & safety reasons such items will be removed without notice.

4.1 Exemptions

Some items that do not pose a risk to health and safety may be placed in lawn cemeteries. They are limited to:

- Prior to the laying of turf
 - Small soft toys and ornaments, and
 - Wreaths and flowers.

After the laying of turf

- Low relief items that do not have sharp edges and are fixed to the plaque.
 Cemetery staff will provide guidance on suitable items, and
- Council approved vases.

4.2 Council responsibility

The Council will conduct regular risk assessments and remove all items that pose a risk to safety. Items that are removed will be stored for a period of one month and may be collected from the cemetery office located at the General Cemetery off Gorman Road, Goulburn.

Items that deteriorate and become unsightly will be removed at the discretion of the cemetery staff.