## **Burghwallis Contacts and General Information**

## **Doncaster West PCT**

West Lodge, St Catherine's Hospital, Tickhill Road, Balby, Doncaster, DN4 8QN Tel: 01302 796796 Fax: 01302 796081

## www.doncasterwestpct.nhs.uk

Michael Potts – Chief Executive Christine Hall – Director of Public Health michael.potts@doncasterwestpct.nhs.uk christine.hall@doncasterwestpct.nhs.uk

#### Government

Electoral Ward: Askern Spa
Parliamentary Constituency: Doncaster North
Member of Parliament: Ed Miliband

#### **Community Development**

Neighbourhood Management Area: North Rural Community Forum: North

#### **Schools**

Burghwallis falls within the catchment area of Campsmount College
The primary schools attended by most children in Burghwallis are:
Askern Littlemoor Infant, Sprotbrough Orchard Infant and Owston Park Primary Schools
(note: this information is approximate and varies from year to year)

#### **Sure Start / New Deal for Communities Projects**

Burghwallis is included in the Spa Spiders Sure Start Project

#### **Health Visitors**

Burghwallis is covered by the Carcroft team

## **Nearest Young Peoples / Sexual Health Clinics**

Free Choices, Askern Youth Club, Selby Road, Askern Bentley Choices, Bentley West End Youth Centre, Kirkby Avenue, Doncaster

#### **GP Practices**

The practices listed below serve at least 10% of Burghwallis's resident population:

Dr IP Kerr & Partners, The Health Centre, Chestnut Avenue, Carcroft

Dr MR Taylor & Partners, The Lakeside Practice, The Health Centre, Spa Pool Road, Askern

## **Public Health Intelligence Unit**

The Doncaster Public Health Intelligence Unit provides analytical support to the public health directorates in Doncaster Central, Doncaster East, and Doncaster West Primary Care Trusts

Doncaster Public Health Intelligence Unit Doncaster East PCT, White Rose House, Ten Pound Walk, Doncaster, DN4 5DJ Tel: 01302 320111, Fax: 01302 768336

**See the PHIU Website for the Interactive Community Database** 

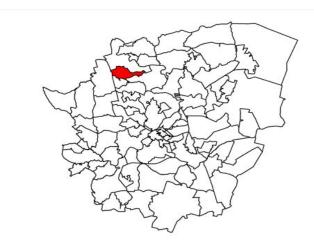
www.doncasterhealth.co.uk/phiu/communities



# Doncaster Community Profiles, 2004 Burghwallis

This profile of the health of the population of Burghwallis presents a range of indicators of health and the determinants of health. This is the first time that this information has been collected together for the 88 communities in Doncaster. It is hoped that these profiles, which are being published as part of the Doncaster Directors of Public Health 2004 Report, will be used to monitor local services.

Additional resources are available at: <a href="https://www.doncasterhealth.co.uk/phiu/communities">www.doncasterhealth.co.uk/phiu/communities</a>

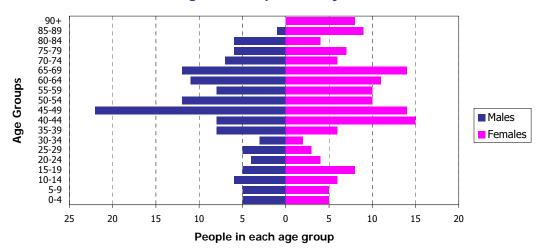


#### **Population and Demography**

	Burghwallis	Doncaster
Total Population	280	286,862
Geographical Area	3.9km²	567km <sup>2</sup>
Population Density	72 people per km <sup>2</sup>	506 people per km²

	Burgh	wallis	Doncaster		Burgh	wallis	Doncaster
Age Distribution				Ethnicity			
Age-band 0-4	9	(3.3%)	5.9%	White	278	(100.0%)	97.7%
Age-band 5-14	21	(7.6%)	13.6%	Mixed	0	( 0.0%)	0.6%
Age-band 15-64	168	(60.1%)	64.1%	Asian/Asian British	0	( 0.0%)	1.1%
Age-band 65-74	39	(14.0%)	9.1%	Black/Black British	0	(0.0%)	0.4%
Age-band 75+	42	(14.9%)	7.3%	Chinese/Other	0	( 0.0%)	0.3%

## **Burghwallis Population Pyramid**



Version 1.2 – 15 Jun 2005

## **Deaths and Life Expectancy**

	Burghwallis	Doncaste
Male Life Expectancy at birth	insufficient data for calculation	74.5
Female Life Expectancy at birth	74.9 (71.0, 79.3)	79.2

Across all ages there were 49 deaths of Burghwallis residents in 1998-2002. Of these it is estimated that 7 (14%) were caused by smoking.

triese it is estimated that 7	(1170) Were caused by	Sirioking.
All Cause Mortality Rate	468.4 (223.2, 854.9)	<b>406.5</b>
All Cancers	195.2 (60.6, 461.0)	<b>(</b>
Colorectal Cancer	<5 deaths	13.9
Lung Cancer	<5 deaths	39.1
Breast Cancer (females)	<5 deaths	24.9
Circulatory Disease	<5 deaths	132.7
CHD	<5 deaths	87.4
Stroke	<5 deaths	22.8
Chronic Lung Disease	<5 deaths	22.9
Accidents (all ages)	<5 deaths	15.6

Death rates per 100,000 resident population per year, 1998–2002, directly standardised for age and sex with 95% confidence intervals (in brackets). Ages under 75 unless stated. ⑤ ● and ⑥ ● indicate, respectively, significantly lower and higher death rates than Doncaster average (p<0.05) and ⑥ not significantly different from the average. ● ● or ● ● indicate extremely high or low values (p<0.002). Where there are fewer than 5 deaths the number is not shown. Source: ONS Annual Death Extracts and 2001 Census populations.

## **Cancer Incidence Rates**

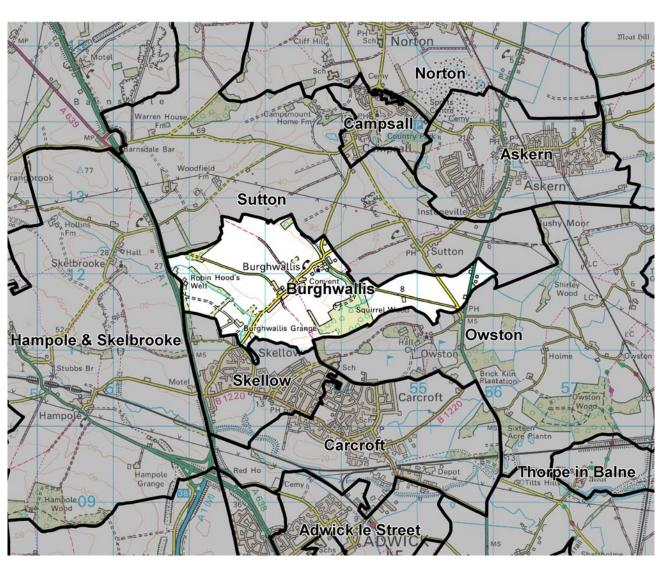
	Burghwallis	Doncaster
All Cancers	See note below	386.6
Colorectal Cancer		47.7
Lung Cancer		65.1
Breast Cancer (females)		119.0
Prostate Cancer (males)		60.7
Skin Cancer		98.0

The Trent Cancer Registry's guidelines forbid data to be released for areas with a population of less than 1.000.

Hence no data for Burghwallis can be shown.

#### **Cancer Screening**

	Burghwallis	Doncaste
Cervical Cytology (Feb 2004)	83.0% (70.2%, 91.9%)	82.4%
Breast Screening (Mar 2004)	Not available at community level West PCT: 81.4%	82.4%



#### **Map of Burghwallis Community Boundary**

Scale 1:50,000

© Crown Copyright Ordnance Survey, 2004 (licence no 100025236)

Population Health Indicators		Burghwallis	
	Number	% +/- average	Relative to Doncaster
People with limiting long-term illness	61	- 20%	
People with 'not good' general health	29	- 29%	

The percentages above/below average show comparisons with the Doncaster average. A positive score indicates that there are proportionately more people in Burghwallis with limiting long-term illness/disability or 'not good' health than expected. The comparative percentages have been standardised to take account of the age of the local population.

#### **General Deprivation Indicators**

Burghwallis	š
-------------	---

	<del>_</del>
Classification of Household Deprivation	25.2% deprived, ranked 73 of the 88 Doncaster Communities
	Quintile 5 (most affluent quintile)

Source: Census 2001 Table UV067

2004 Indices of Deprivation	Doncaster rank	Quintile ranking
Overall Deprivation Score	27 of 88	Quintile 3
Barriers to Housing & Services Domain	23 of 88	Quintile 1
Crime Domain	25 of 88	Quintile 2
Education, Skills & Training Domain	33 of 88	Quintile 4
Employment Domain	33 of 88	Quintile 4
Health & Disability Domain	33 of 88	Quintile 4
Income Domain	30 of 88	Quintile 3
Living Environment Domain	42 of 88	Quintile 3

In all the above domains, rank 1 is the most deprived community in Doncaster and quintile 1 contains the most deprived 20% of the population of Doncaster. Source: DETR Indices of Deprivation 2004

## **Hospital Admission Rates**

	Burghwal	lis	Doncaster
Emergency Admissions (all ages)	118.0 (72.8, 171.1)		86.5
Emergency Admissions (over 75s)	266.8 (189.0, 363.3)		309.5
Admissions for Serious Accidents	558.6 (188.2, 1121.1)		314.9

Emergency admission rates per 1,000 resident population per year.

Serious accident admission rates per 100,000 resident population per year.

All rates for 2001/2–2003/4, directly standardised for age and sex, with 95% confidence intervals (in brackets). Symbols indicate significance as described for death rates.

For small communities, the numbers of cases are too small to release.

Source: Contract data sets from Acute Trusts and 2001 Census populations.

#### **Births and Child Health**

There were <5 births in Burghwallis between 2001 and 2003.

The general period fertility rate is not significantly below the Doncaster average of 56.4 per 1,000.

	Burghwallis	Doncaster	
% low birth weight	<5 cases	8.5%	

Low birth weight babies (below 2.5kg) as a percentage of all live and still births with 95% confidence intervals (in brackets). Source: ONS Annual Birth Extracts, 2001–2003.

#### **Dental Health Data**

The 2001/2 survey of 5 year-old school pupils gives the extent of dental decay:

#### Burghwallis

Decayed, missing or	<5	% +/– average	Relative to Doncaster
filled teeth per child	nunils		

Number of decayed, missing or filled teeth per child with 95% confidence intervals (in brackets). Source: Doncaster 5 Year-Old School Survey. 2001/2.

#### **Modelled Prevalence Data**

Using national survey data, we can predict that, in Burghwallis:

- ullet 62 adults (24.4% of the 16+ population) and 1 children (6.3%) are obese
- 25 adults (9.9% of the 16+ population) have coronary heart disease
- 7 males (5.1% of the population) and 11 females (7.9%) have diabetes

Socio-economic Indicators	Burghwallis		
	Number	% +/- average	Relative to Doncaste
Children in households with no earner	<4 cases		
Lone parents	10	- 63%	
Carers (providing unpaid care)	33	- 4%	
People with no qualifications	34	- 62%	
People working over 48 hours a week	31	+ 73%	oxistsian
People not employed	31	- 29%	$\odot$ $\bullet$
People in low social grades	21	- 63%	
Households with no car	9	- 73%	
Overcrowded households	<4 cases		
Households without central heating	4	- 46%	$ \odot $
Vacant properties	<5 cases		

Housing Tenure	Burghwallis	Doncaster	
Owned (including mortgaged)	89.3%	72.1%	
Social rented (Council, housing assoc., etc)	2.4%	19.8%	
Private rented	2.4%	5.7%	
Living rent-free	6.0%	2.3%	

The percentages above/below average show comparisons with the Doncaster average. A positive score indicates that there are proportionately more people or households in Burghwallis meeting the criteria than expected. The car ownership figure is standardised to take account of household composition and the qualifications figure is standardised for age. Housing tenure figures are percentages of population according to tenure of their household.

Source: 2001 Census (except for Vacant properties - calculated by Rotherham MBC from Council Tax data).