Chantilly (VA027)

Location Fairfax County

Campaign Northern Virginia Campaign (June-September 1862)

Battle Date(s) September 1, 1862

Principal Commanders Maj. Gen. Philip Kearny and Maj. Gen. Isaac Stevens [US]; Maj.

Gen. Thomas J. Jackson [CS]

Forces Engaged Divisions (6,000 US; 20,000 CS)

Results Inconclusive

Study Area 1,557.86 acres

The revised Study Area includes the road corridors used by the Union divisions to meet the threat posed by the Confederate advance along

Little River Turnpike (Rt. 50).

Potential National Register Lands 0.00 acres

Protected Lands 4.92 acres

Fairfax County Parks Authority, 4.80 acres, fee simple

Private Trust, 0.12 acres, fee simple

Publicly Accessible Lands 4.80 acres

Ox Hill Battlefield Park, Fairfax County Parks Authority, 4.80 acres

Management Area Ox Hill Battlefield Park

Friends Group(s) Chantilly Battlefield Association (1986)

Preservation Activities Since 1993

Advocacy

✓ Cultural Resource Surveys and Inventories

Fundraising

✓ Interpretation Projects

Land or Development Rights Purchased

Legislation

✓ Planning Projects

Research and Documentation

Public Interpretation Since 1993

Brochure(s) Driving Tour Living History

Maintained Historic Features/Areas

Visitor Center

✓ Walking Tour/Trails

/ Wayside Exhibits/Signs

Website(s)

✓ Other

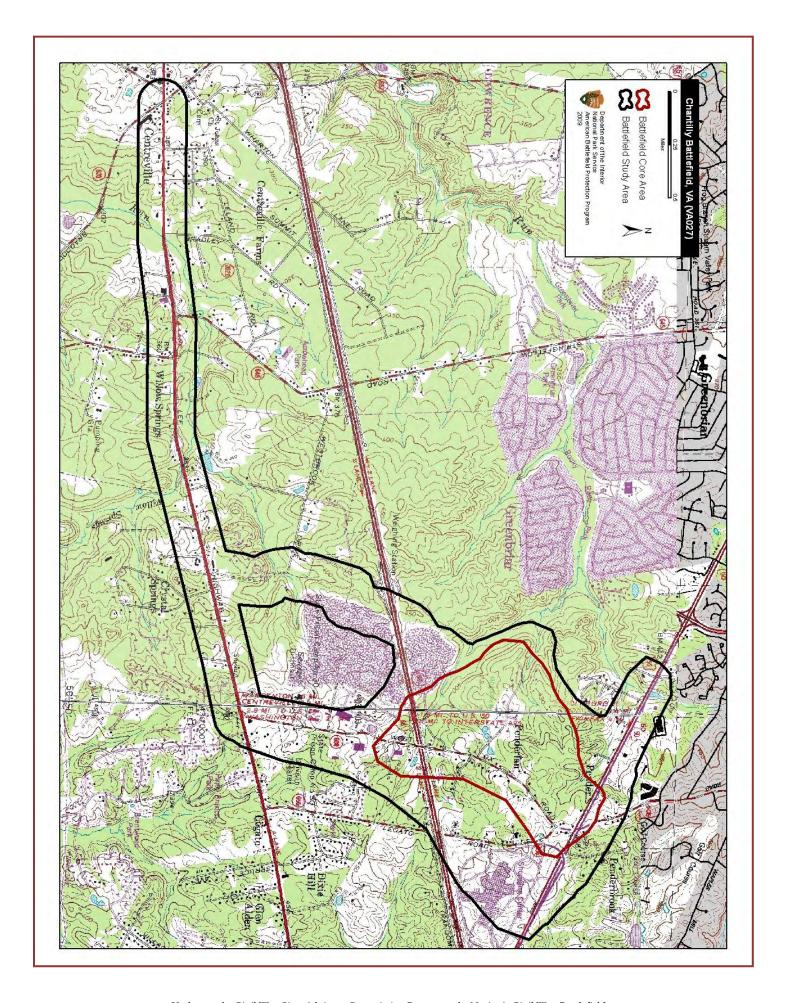
Granite Markers

Condition Statement The landscape and terrain have been altered beyond recognition

since the period of significance. Commemorative opportunities

exist.

Historical Designation None



Chester Station (VA051)

Location Chesterfield County

Campaign Bermuda Hundred Campaign (May-June 1864)

Battle Date(s) May 10, 1864

Principal Commanders Gen. Benjamin Butler [US]; Gen. P.G.T. Beauregard [CS]

Forces Engaged Divisions (unknown US; unknown CS)

Results Inconclusive (Confederate strategic victory)

Study Area 3,752.90 acres

The Study Area was revised in consultation with the National Park Service historians at Richmond National Battlefield Park and was

based upon research and survey findings since 1993.

Potential National

Register Lands

1,183.00 acres

Protected Lands 0.00 acres

Publicly Accessible Lands 0.00 acres

Management Area None

Friends Group(s) None

Preservation Activities

Since 1993

Advocacy

✓ Cultural Resource Surveys and Inventories

Fundraising

✓ Interpretation Projects

Land or Development Rights Purchased

Legislation Planning Projects

Research and Documentation

Public Interpretation

Since 1993

Brochure(s)
Driving Tour
Living History

Maintained Historic Features/Areas

Visitor Center Walking Tour/Trails Wayside Exhibits/Signs

Website(s)

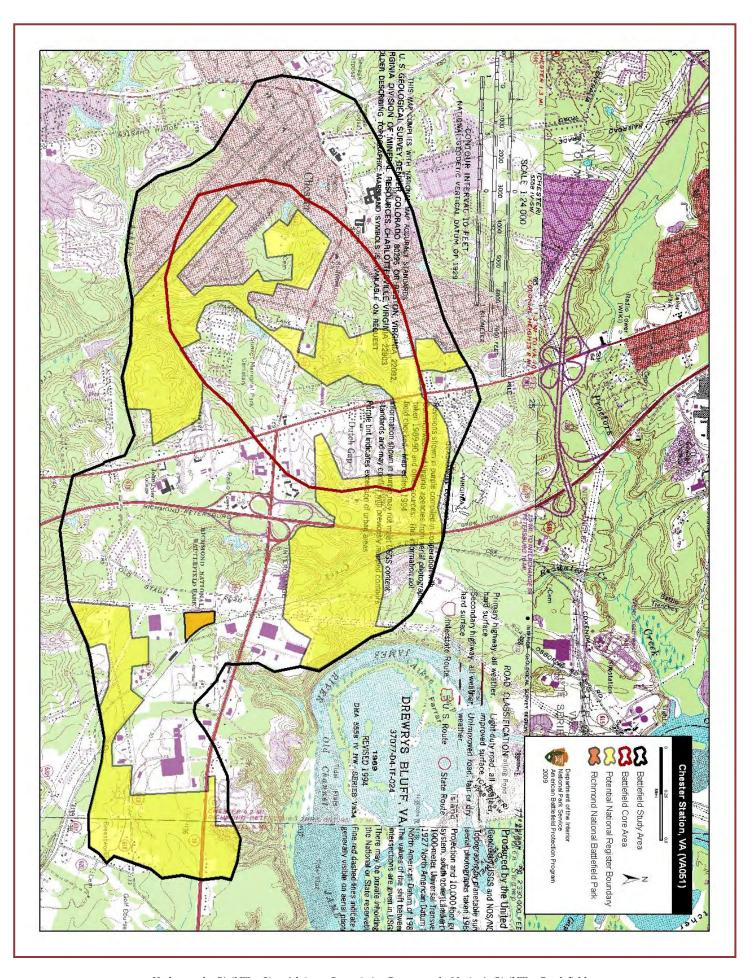
Other

Granite Markers

Condition Statement Much of the landscape has been altered and fragmented, leaving

some essential features.

Historical Designation None



Cloyd's Mountain (VA049)

Location Pulaski County

Crook-Averell Raid on the Virginia & Tennessee Railroad

(May 1864)

Battle Date(s) May 9, 1864

Principal Commanders Brig. Gen. George Crook [US]; Brig. Gen. Albert Jenkins [CS]

Forces Engaged Divisions (6,555 US; 2,400 CS)

Results Union victory

Study Area 1,906.80 acres

The revised Study Area includes Union routes of advance and

Confederate routes of advance and retreat.

Potential National Register Lands 503.49 acres

Protected Lands 0.00 acres

Publicly Accessible Lands 0.00 acres

Management Area None

Friends Group(s) None

Preservation Activities

Since 1993

Advocacy

✓ Cultural Resource Surveys and Inventories

Fundraising

✓ Interpretation Projects

Land or Development Rights Purchased

Legislation Planning Projects

Research and Documentation

Public Interpretation

Since 1993

Brochure(s)
Driving Tour
Living History

Maintained Historic Features/Areas

Visitor Center Walking Tour/Trails Wayside Exhibits/Signs

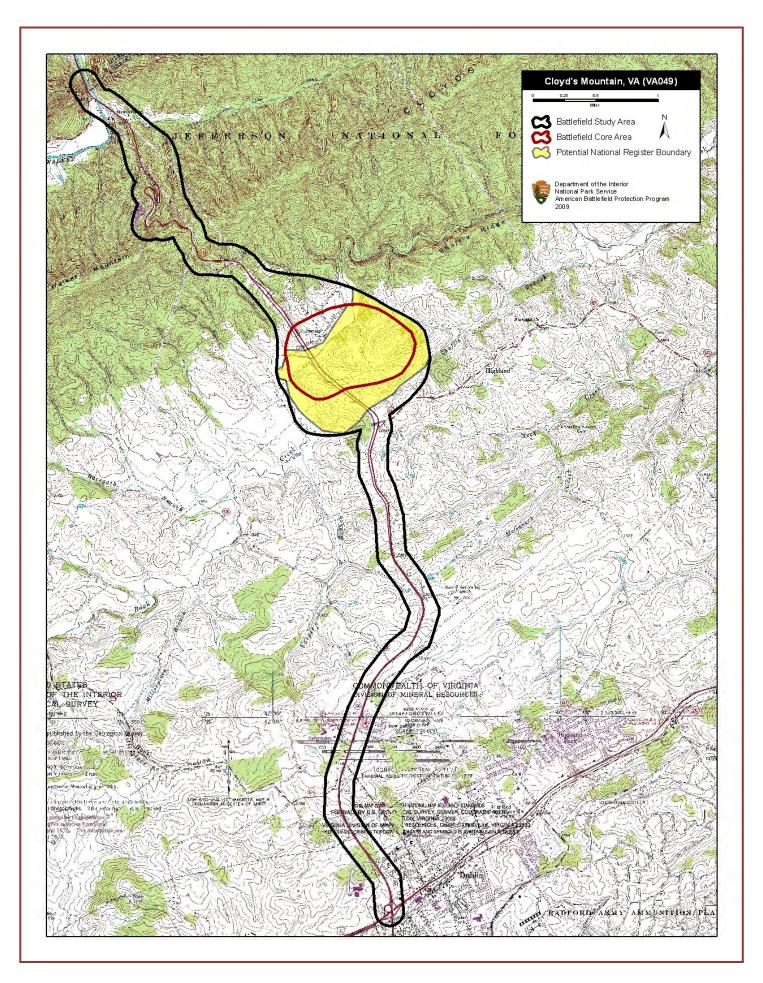
Website(s) Other

Condition Statement While heavily impacted by Rt. 100, the central portion of

Cloyd's Mountain retains integrity and provides the opportunity to preserve 500 contiguous acres of rural

battlefield.

Historical Designation None



Cockpit Point (VA100)

Location Prince William County and Charles County, Maryland

Blockade of the Potomac River (1861-62) Campaign

Battle Date(s) January 3, 1862

Principal Commanders Lt. R.H. Wyman [US]; Brig. Gen. S.G. French [CS]

Gunboats, 2 US; Battery Garrison, approximately 50 CS **Forces Engaged**

Results Inconclusive

Study Area 4,428.07 acres (197.05 acres in Virginia; 4,231.02 acres in

Maryland on the Potomac River)

This is a new Study Area; the CWSAC did not complete a boundary for

this battlefield in 1993.

Potential National Register Lands

4,373.94 acres (142.91 acres in Virginia; 4,231.03 acres in Maryland

on the Potomac River)

Protected Lands 0.00 acres

Publicly Accessible Lands 0.00 acres

Management Area None

Friends Group(s) None

Preservation Activities Since 1993

Advocacy

Cultural Resource Surveys and Inventories

Fundraising

Interpretation Projects

Land or Development Rights Purchased

Legislation Planning Projects

Research and Documentation

Public Interpretation

Since 1993

Brochure(s) **Driving Tour** Livina History

Maintained Historic Features/Areas

Visitor Center Walking Tour/Trails Wayside Exhibits/Signs

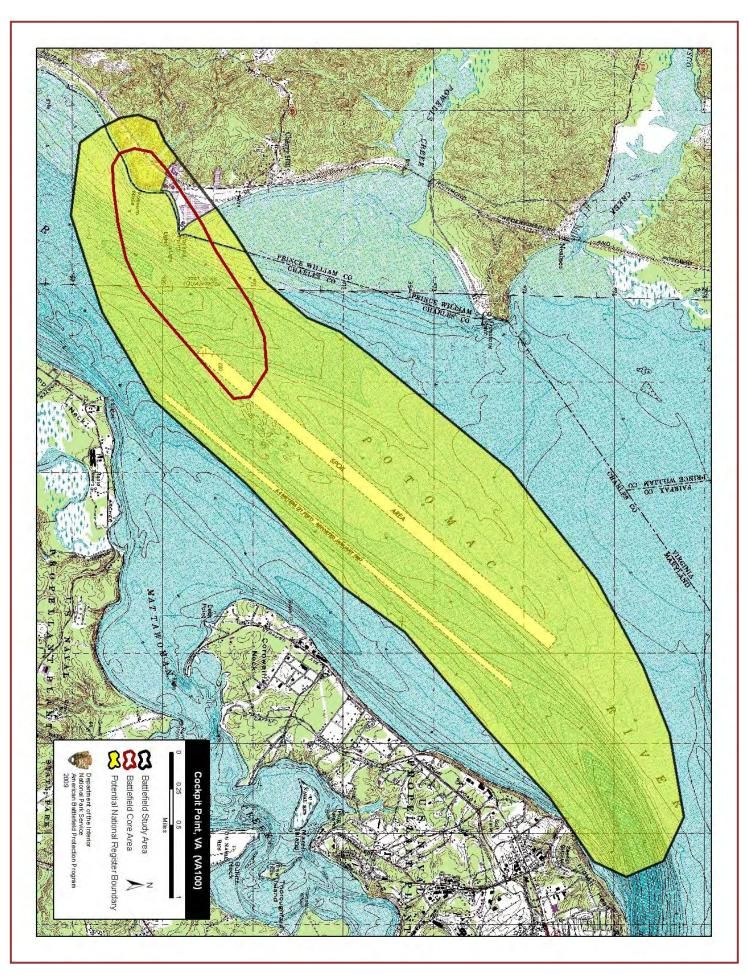
Website(s) Other

Condition Statement Much of the landscape has been altered and fragmented,

> leaving some essential features. (While the majority of the Study Area encompasses the waters of the Potomac River and therefore lies within the State of Maryland, all of the land

associated with the bombardment is in Virginia.)

Historical Designation None



Cold Harbor (VA062)

Location Hanover County

Campaign Grant's Overland Campaign (May-June 1864)

Battle Date(s) May 31-June 12, 1864

Principal Commanders Lt. Gen. Ulysses S. Grant and Maj. Gen. George G. Meade [US];

Gen. Robert E. Lee [CS]

Forces Engaged Armies (108,000 US; 62,000 CS)

Results Confederate victory

Study Area 37,422.75 acres

The revised Study Area adds areas associated with Confederate

maneuvers and the Federal withdrawal.

Potential National Register Lands 29,416.87 acres

Protected Lands 570.17 acres

National Park Service, 288.00 acres, fee simple

Association for the Preservation of Virginia Antiquities, 144.67 acres, fee simple (transferred to Central Virginia Historic Preservation

Foundation in 2006)

Virginia Outdoors Foundation, 78.30 acres, easement

Hanover County, 50.00 acres, fee simple

Virginia Department of Historic Resources, 9.20 acres, easement

Publicly Accessible Lands 338.00 acres

Richmond National Battlefield Park, National Park Service, 288.00 acres

Cold Harbor Battlefield Park, Hanover County, 50.00 acres

Management Area Richmond National Battlefield Park

Cold Harbor Battlefield Park

Friends Group(s) None

Preservation Activities Since 1993

✓ Advocacy

✓ Cultural Resource Surveys and Inventories

Fundraising

✓ Interpretation Projects

✓ Land or Development Rights Purchased

✓ Legislation

✓ Planning Projects

✓ Research and Documentation

Public Interpretation Since 1993

✓ Brochure(s)

✓ Driving Tour

Living History

Maintained Historic Features/Areas

✓ Visitor Center

Walking Tour/Trails

Wayside Exhibits/Signs

✓ Website(s)

✓ Other

Audio Tape Tour Podcast Tour **Condition Statement** Development is steadily eating away the historic landscape, but

Cold Harbor still offers substantial opportunities for land preservation beyond the publicly and privately protected

holdings.

Historical Designation Richmond National Battlefield Park (1936)

