

### CENSUS OF INDIA 2011 unicef **Tahsil Profile**



**District** 

Latur

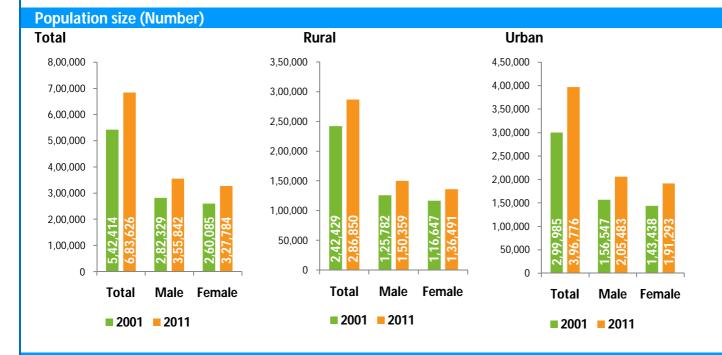
Latur

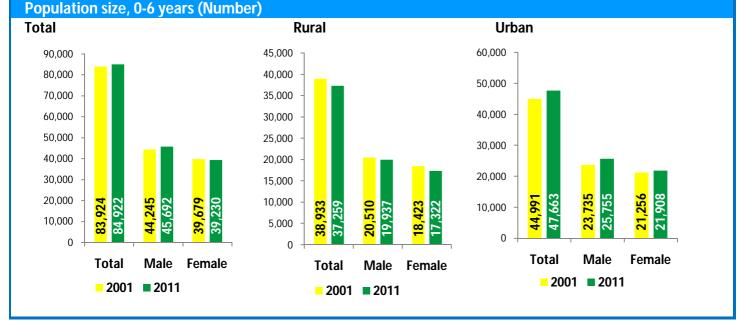
#### **PART-I Provisional Population Totals, 2011**

#### **Number of administrative units**

Administrative units	2001	2011
Number of Villages	119	122
Number of Statutory Towns	1	1
Number of Census Towns	0	1



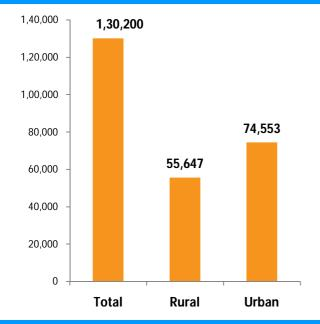


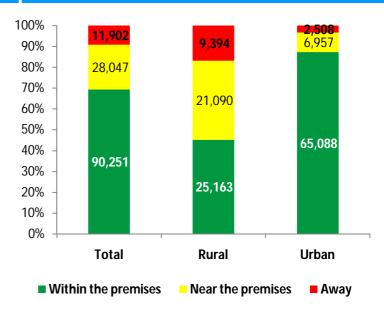


### PART- 2 Household amenities and Assets-2011

#### **Number of households**

## Distribution of households by location of drinking water

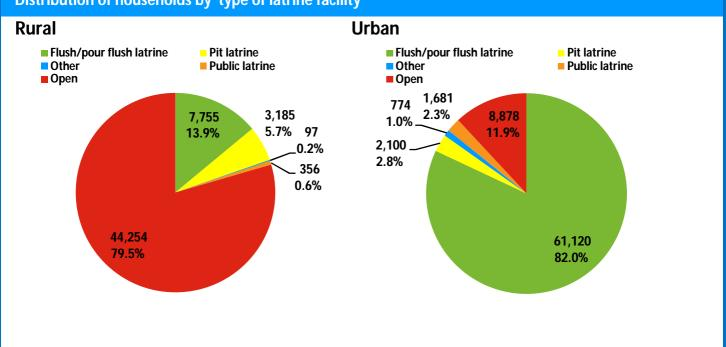




#### Distribution of households by main source of drinking water

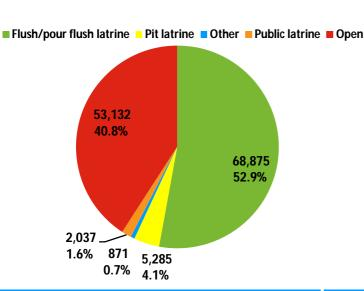
Main Source of drinking water	in numbers		in percentage			
•	Total	Rural	Urban	Total	Rural	Urban
Tapwater from treated source	80,893	18,777	62,116	62.1	33.7	83.3
Tapwater from un-treated source	14,047	11,925	2,122	10.8	21.4	2.8
Covered well	623	481	142	0.5	0.9	0.2
Un-covered well	4,315	4,211	104	3.3	7.6	0.1
Handpump	10,170	8,884	1,286	7.8	16.0	1.7
Tubewell/Borehole	17,535	9,746	7,789	13.5	17.5	10.4
Spring	66	30	36	0.1	0.1	0.0
River/Canal	70	44	26	0.1	0.1	0.0
Tank/Pond/Lake	653	460	193	0.5	0.8	0.3
Other sources	1,828	1,089	739	1.4	2.0	1.0

### Distribution of households by type of latrine facility



### Distribution of households by type of latrine facility, Total

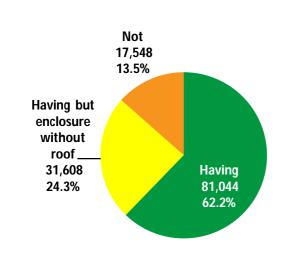
### Distribution of households by availability of latrine facility

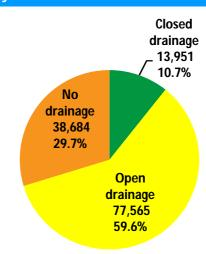


Area	Available within the premises	Public latrine	Open
Total	75,031	2,037	53,132
Rural	11,037	356	44,254
Urban	63,994	1,681	8,878

Distribution of households by availability of bathing facility within premises

Distribution of households by type of drainage connectivity for waste water outlet

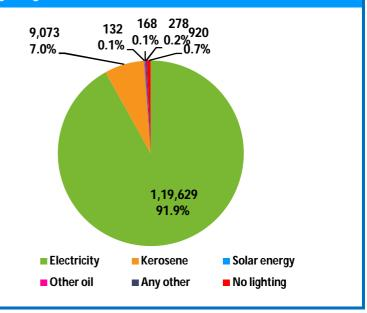




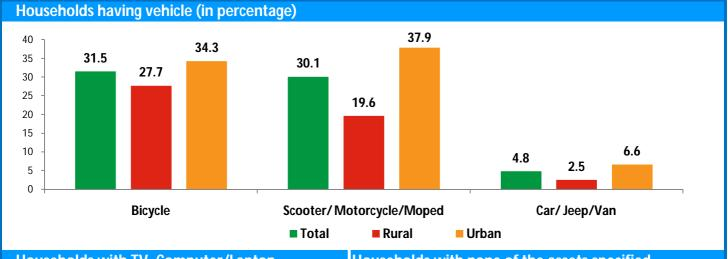
# Distribution of households by availability of separate kitchen

### No Cooking 1,154 0.9% Not having 37,494 28.8% Having 91,552 70.3%

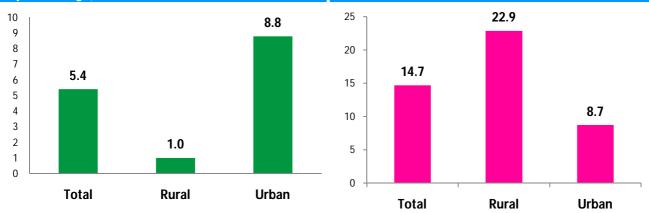
### Distribution of households by main source of lighting



#### Distribution of households by type of fuel used for cooking Fire-wood 317 335 1,154 100 0.2% 0.3% \_0.9% Crop residue 0.1% Cowdung cake ■ Coal,Lignite,Charc 51,202 ■ Kerosene 39.3% 56,266 43.2% **■ LPG/PNG ■** Electricity **■** Biogas Any other 6,904 10,074 3,725 5.3% 123 ■ No cooking 7.7% 2.9% 0.1% Distribution of households availing banking Households having radio/transistor and television (in percentage) services 100% 80 71.8 90% 70 16,697 40,879 24,182 60.6 80% 60 70% 45.6 50 60% 50% 40 40% 30 38,950 89,321 50,371 30% 20 20% 7.9 7.4 6.8 10 10% 0% 0 **Total** Urban Rural Radio/Transistor **Television** ■ Yes ■ No ■ Total ■ Rural ■ Urban Households having computer/laptop with Households having landline and mobile telephone Internet and without internet (in percentage) (in percentage) 10 80 9.1 67.8 9 70 62.4 8 7.0 55.3 60 7 50 6 4.4 5 4.2 40 4 30 2.9 3 20 2 9.9 0.9 7.6 5.4 5.8 10 4.8 0 Computer/Laptop with Computer/Laptop Landline Mobile only **Both** Internet without Internet telephone only ■ Total ■ Rural ■ Urban ■ Total ■ Rural ■ Urban



Households with TV, Computer/Laptop, Telephone/mobile phone and Scooter/ Car (in percentage) Households with none of the assets specified (in percentage)



This profile is jointly prepared by Directorate, Census operations, Maharashtra and UNICEF, field office for Maharashtra state by using DevInfo system. The profile is based on Census 2011 data. Data given in the section part-1 for the year 2011 are provisional and the section part-2 are finalized.

Please refer "Instruction manual for house listing and housing census" to get definitions and other information related to part-2, which is also available on <a href="http://www.censusindia.gov.in/2011-manuals/manuals.html">http://www.censusindia.gov.in/2011-manuals/manuals.html</a>





For more details please contact:



### Directorate of Census Operation, Maharashtra Ministry of Home Affairs, Government of India

Exchange Building IInd Floor, Sir Shiv Sagar Ramgulam Marg Ballard Estate, **Mumbai - 400 001** 

Telephone: 022-22615494, 22617950

E-mail: dco-mah.rgi@censusindia.gov.in

#### **United Nations Children's Fund**

Field office for Maharashtra state 19,Parsi Panchayat Road, Andheri (East), **Mumbai - 400 069** 

Telephone: 022-28269727, 28253663

E-mail: annair@unicef.org

nigamganesh@yahoo.com