APPENDED DOCUMENTS CONTAIN

TOP SECRET

CODEWORD MATERIAL

Declassified and approved for release by NSA on 02-13-2006 pursuant to E.O. 12958, as amended

NATIONAL SECURITY AGENCY
FORT GEORGE G. MEADE, MARYLAND

THIS DOCUMENT CONTAINS CODEWORD MATERIAL.

MEMORANDUM FOR THE RECORD

14 JANUARY 1965

SUBJECT: Chronology of Events of 18-20 September 1964 in the Gulf of Tonkin

- 1. The report forwarded herewith contains the events, in chronological order, surrounding the incident on 18 September involving the U. S. destroyers Edwards and Morton in the Gulf of Tonkin.
- 2. In-so-far as the SIGINT aspects of the actions are concerned, the report is as complete as the need for documentation of SIGINT involvement appeared to necessitate. Documentation presented by the non-SIGINT portions of this report is only as complete as DIRNSA's receipt of relevant messages allowed.

FOR THE CHIEF, B2:

DELMAR C. LANG LT. COL. USAF

CHIEF, B2Ø5

Copy to: DIR

D/DIR ADN

ADP

В

B2

B26 HQ NSAPAC

NSAPAC REP VIETNAM (C)

NSAPAC REP JAPAN

SUSLO (M)

28 September 1964

REVIEW OF THE DESOTO PATROL 16-20 September 1964

This report presents a resume' of intelligence developments and operational actions which were related to the Desoto Patrol in the Gulf of Tonkin, $16-2\emptyset$ September 1964. A chronology of significant events is attached as an Appendix.

I. PLANNING

- A. CINCPAC-JCS Actions
- B. NSA Actions
- C. B2 In-House Actions

II. NORTH VIETNAMESE REACTION

- A. Summary and Background
- B. Surveillance

III. SIGINT SUPPORT

- A. Readiness Actions Implemented
- B. B2 Support to Washington Consumers

IV. OPERATIONAL PROBLEMS ENCOUNTERED

- A. Communications Outages
- B. Distribution of USN-467P Input

V. APPENDIX

Chronology of Significant Events

I. PLANNING

A. CINCPAC-JCS Actions

On 9 September, CINCPAC queried CINCPACFLT views regarding the resumption of the Desoto Patrol in the Gulf of Tonkin. CINCPACFLT responded with a proposed orbit for a five day, two destroyer patrol. CINCPAC forwarded this proposal to JCS recommending a three day patrol with an orbit no closer than 20 miles from the North Vietnamese coastline or 12 miles from the offshore islands. The JCS concurrence, to CINCPAC also established that in case of attack, both ships and aircraft were to fire upon the target(s) with intent to destroy; ships were authorized to pursue attacker(s) to within three miles of shore; aircraft were authorized hot pursuit of any target(s) they could firmly identify as having attacked the Desoto. Aircraft pursuits were authorized to overfly North Vietnam, Hainan Island and the Chinese Communist mainland, if necessary. The patrol was originally scheduled to commence on 14 September but was twice postponed due to adverse weather and the political crisis in South Vietnam and did not proceed from its first point (17-10N 107-43E) until 162336Z. The patrol was conducted by the USS Morton and the USS Edwards.

B. NSA Actions

On 11 September DIRNAVSECGRUPAC informed DIRNSA of plans for an intercept team, USN-467P, to be aboard the USS Morton. DIRNSA was also advised of those naval command which were to be included as addressees for SIGINT reports containing reactions to or reflections of the patrol.

Upon receipt of DIRNAVSECGRU's 11 September message, the Chief, B2O5 called a meeting of appropriate B2 and P2 personnel to discuss those actions which were necessary to ensure maximum SIGINT support to the Desoto patrol as well as to determine the desired SIGINT tasking. It was agreed that the problem would be approached in two phases: first, to provide SIGINT support to a routine patrol and second, to make preparations to permit prompt SIGINT reaction in the event of hostile actions against the patrol.

In the first phase, messages were released on 11 September alerting the appropriate field stations to the forthcoming patrol. The messages outlined priority intercept targets and provided additional routine technical support to such tasking. In addition, B2 drafted a message for P2 release to the JCS requesting action to provide Queen Bee Delta collection from an orbit in the Gulf of Tonkin during the

Desoto patrol. JCS concurred in this proposal.	MSAZSX3
programs were reviewed and it was concluded that all	
planning information concerning these programs was already being n	nade 🦳
available to DIRNSA.	•

DIRNSA requested that CINCPAC provide appropriate field stations with periodic position reports of the Desoto patrol in an effort to enhance SIGINT analytic efforts. However, CINCPAC was unable to comply in that the patrol was to be under EMCOM, a mode of radio silence.

In the second phase of DIRNSA support plans, in which the patrol was to be regarded as a potential target of hostile DRV or reactions, a 12 September message was sent to field stations reviewing the intercept/forwarding/reporting problems encountered during the 2/4 August Gulf incident. In this, B205 advised of operational and reporting procedures to be followed and also informed field stations of the latest available information on the track the Desoto patrol was to follow.

C. <u>In-House Actions</u>

In anticipation of a possible incident in the Gulf of Tonkin, B205 took numerous in-house actions in an effort to attain a posture of optimum preparedness. All technical, reporting and administrative data was assembled in a central location and the B2 Conference Room was readied for immediate conversion into an operational watch area. A stand-by crew, including analytic personnel, was placed on 24 hour alert and all appropriate personnel were briefed as to their duties should the necessity arise. Messages were prepared to cover any SIGINT Readiness condition that might be called-leaving only the date to be filled in, a signature, and the concurrence of ADP before release. B205 instituted a skeleton watch during the critical hours of the first evening of the patrol (16/17 September, local).

II. NORTH VIETNAMESE REACTIONS

A. Summary/Background

The patrol vessels arrived at point Alfa (17-10N 107-43E) at 162336Z (morning of 17 September, Gulf of Tonkin time) and then proceeded on a northerly track along the DRV coast. The vessels continued on course without incident but under sporadic tracking surveillance by shorebased DRV radar elements and/or visual observation by DRV naval/shipping/fishing entities. On the morning of

18 September, the patrol returned on track in the vicinity of point Delta (18-42N 107- E) and continued along their northerly track until the evening when the vessels retired some 50 mile seaward to their night steaming area. Later that evening (181220Z), in the vicinity of 18-35N 107-50E and again at 181337Z near 18-30N 106-52N, the patrol vessels took unidentified radar targets under fire. Following the shelling and early on the morning of 19 September the patrol vessels and fighter aircraft searched the area unsuccessfully for debris or other evidence of the previous night's action prior to continuing their patrol from approximately point Echo (19-23N 106-10E) southward to point Alfa.

In response to urgent JCS/CINCPAC queries the vessels reported their fire had been prompted by five radar targets which were closing despite warning shots. No visual observation of the "targets" was made, nor was there any evidence that any rounds or torpedoes were expended against the U.S. vessels. Again based on radar surveillance the U.S. vessels claimed hits on three of the targets.

B. Surveillance

The Desoto vessels arrived at point Alfa (17-10N 107-43E) at 162336Z and then proceeded on a northerly track along the DRV coast. The initial reflection of DRV awareness of the presence of U.S. ships in the Gulf of Tonkin was at 170045Z when Northern Fleet Headquarters, Port Wallut, reported that the U.S. Seventh Fleet's intentions were to move into the area close to the shore for the purpose of provoking the DRV.

The Desoto vessels came under radar surveillance at least as early as 170300Z. DRV Naval Radar tracking entities were noted at a moderately increased state of readiness during the period 17-19 September with some 327 messages noted, approximately 98 of which reflected the Desoto mission. Although two messages from Haiphong gave orders to "report continuously" on the enemy destroyers, tracking was both sporadic and erratic when compared to activity noted during the August patrol. Comparison of the patrol's known position with available tracking indicates that although discrepancies up to ten nautical miles were observed in some reports, overall, the September trackings appear to be somewhat more accurate than the August patrol.

Available messages indicate that throughout the	NSA25X3
patrol DRV naval entities were keenly aware and fairly accurately	
informed of the presence of the Desoto vessels. Fearing a South	

Vietnamese incursion and expecting a U.S. provocation, the DRV Navy was geared to repulse the "intruders". To this end, DRV Naval authorities continually admonished subordinate units to effect a high level of defensive preparedness, to institute alert condition one, and to camouflage their locations. There were no firm SIGINT reflections of hostile intent such as were observed during the August patrol.

III. SIGINT SUPPORT

NSA25X3

A. Readiness Actions Implemented

Approximately one hour and fifteen minutes after the USS Morton opened fire on closing targets, and approximately thirty minutes subsequent to B2O5's receipt of the CRITIC from COMNAVFORJAPAN, DIRNSA declared SIGINT READINESS BRAVO "OUTBOARD" at NSA and appropriate field stations covering the North Vietnamese problem. Within this same thirty minute span, the B2 operations center was fully operational.

	During the early morning hours of 19 September (local),
	SIGINT reflected the movement of at least six jet fighters and a
_	transport aircraft from
1	
Z	In consideration of this and other unusual
	communications activity, DIRNSA extended SIGINT READINESS BRAVO
	"OUTBOARD" to additional field stations

Upon the termination of the patrol and when it became apparent that there were no firm indications of DRV/CHICOM actions, DIRNSA cancelled SIGINT READINESS BRAVO at 1805Z on 20 September.

B. Washington Area Consumer Support

Early in the morning on 18 September, prior to the USS Morton's shelling, DIA levied a telephonic requirement on B2 for a summary of DRV reactions to the Desoto patrol on 16-17 September. This information had been requested by General Wheeler. DIA requested response by 1500 local time. Despite the insuing activity, B2 met this requirement by both cable and SIGINT product prior to 1700 hours. The information was updated, per DIA request, the following morning.

At approximately 1045 on 18 September, a request was received from the Secretary of Defense for elaboration of certain SIGINT information relating to the incident. The Chief, B205 was

4

immediately dispatched to the Pentagon where he briefed the Director, DIA and his staff and later assisted in drafting a memorandum for the Secretary of Defense. From there he went to CIA where he briefed General Carter on his activities at the Pentagon.

Throughout the period of 18-20 September the B2 Operations Center was in almost constant telephone contact with both DIA, JCS, JRC and the SECDEF Watch officer, responding to queries and apprising them of all SIGINT developments as they occurred. All requirements which necessitated written responses were prepared in the most expeditious manner possible and disseminated to the requestor by message or by courier. Where practicable, these responses were immediately followed-up with serialized product to the community.

In addition, throughout 18-20 September B2 maintained senior analysts and linguists on board at all times to monitor field translations, technical data, etc. with an eye toward accuracy and presentation and to ensure further dissemination to appropriate consumers if required.

The prompt NSA reaction that this effort permitted is well evidenced in the following example. On 20 September, USN-27 issued a CRITIC to the effect that an attack by DRV naval elements upon the Desoto patrol was possible that evening. Within two hours of the time of intercept, the B2 Operations Center had received the relevant technical data, retranslated and interpreted it and issued an amplifying product to the intelligence community which clarified the original CRITIC pointing out that the DRV concern pointed equally as well to the possibility of an attack on South Vietnamese "raiders" as it did to an attack on the Desoto patrol.

IV. OPERATIONAL DEVELOPMENTS ENCOUNTERED

A. Communications Outages

SIGINT Readiness Bravo Outboard was implemented during a period when CRITICOM circuits were overloaded and a backlog existed at several stations. The additional load of high precedence traffic, equipment failure, and poor atmospheric conditions resulted in unusually difficult communications problems.

Throughout the period of the Readiness, B2 was plauged with non-receipt of or excessive delays in the arrival of badly needed product and technical material. Washington Consumers were also

concerned about the lack of timely SIGINT input. In some instances IMMEDIATE items took as long as 27 hours to reach Washington and FLASH items took 6-7 hours.

In exploring the problem, B2 contacted the T1 Duty Officer and was informed of the general deterioration of communications. With the details then available, B2 was in a position to advise local consumers on the matter on a continuing basis. In addition, B2 brought the situation to the attention of the Director and ADP. Subsequent action resulted in the declaration of a "minimize" condition in an attempt to alleviate the situation.

B. <u>Distribution of USN-467P Input</u>

The manner in which USN-467P reported significant intelligence gleaned from their intercept has caused considerable concern. The problem lies in the fact that while the platform had no SIGINT reporting responsibilities per se it did forward certain intelligence items to selected consumers, i. e., DIA, JCS and Naval commands. While the items reported were relevant to the platform's role of direct support of the patrol vessel, and were therefore of direct interest to the addressees selected, it prompted CIA and the White House to form the opinion that DIA was getting information they weren't.

Fortunately the case in point was explainable because of the communications difficulties, however, future platforms must have more definitive reporting instructions and the necessary mechanics clearly established to avoid any further instances of this nature.

INTRODUCTION

The following report presents a chronological summary of the events surrounding the 18-20 September Desoto Patrol incident involving two U. S. destroyers, the U.S.S. Edwards and the U.S.S. Morton, on patrol in the Gulf of Tonkin.

Desoto Patrols, accomplished to assert the right of U. S. vessels to patrol in international waters and for the purpose of collecting intelligence, were established in April 1962 and have operated since in waters off the China and North Vietnam coastlines.

In this instance, the U.S.S. Morton had a SIGINT collection team aboard
designated USN-467P. The team included one manual Morse position, one radio-
telephone position, and one combined manual Morse/radio-telephone
position. The personnel complement included both Chinese and Vietnamese linguists.
The team's primary mission was to provide immediate support to the patrol itself,
and secondarily to intercept PRV communications in accordance with tasking
provided by DIRNSA.
NSA25X3
DIDNICA mlang for summert of the Degete Detrol years in two manages. One makes

DIRNSA plans for support of the Desoto Patrol were in two phases. One phase delt with the patrol under routine circumstances, provided relevant SIGINT tasking instructions and necessary procedures for continued technical support for the period when the patrol would be in progress. The other phase regarded the patrol as a potential target for hostile North Vietnamese or actions. To cover that contingency, instructions were issued which specified the intercept, forwarding and reporting procedures to be implemented in the event of an incident.

In reading the following report it may be helpful to bear in mind that messages originated by CTF 77 were from the task force commander of the Seventh Fleet; those messages from the patrol were designated CTG 77.6.6. USN-414T, indicated as the originator on some messages, was a Marine contingent at USM-626J (Phu Bai, South Vietnam) charged, in conjunction with USM-626J, with the collection, processing and reporting of North Vietnamese naval communications. It should also be borne in mind that, aside from the SIGINT information which is as complete as the purpose of this report appeared to require, this report is based solely on that information available to NSA and does not purport to contain all relevant non-SIGINT information.

HANDLE VIA COMINT CHANNELS ONLY

CHRONOLOGY - SEPTEMBER 1964 DESOTO PATROL IN THE GULF OF TONKIN

Ø9Ø429Z CINCPACFLT submitted a proposal to CINCPAC for a two-destroyer Descto Patrol in the Gulf of Tonkin. (Tab 1) Ø922Ø9Z CINCPAC concurred with JCS proposal to resume Desoto Patrol. (Tab 2) JCS authorized a three day patrol, giving rules of engagement . (Tab 3) 1Ø2339Z 11ø354Z DIRNAVSECGRUPAC informed DIRNSA that a SIGINT support element, designated as USN-467P, would embark aboard the USS Morton and gave navigational reference points for the patrol. (Tab 4) DIRNSA informed appropriate field stations of the forthcoming patrol. 112117Z (Tab 5) 121733Z DIRNSA sent a message to JCS (JRC) requesting QUEEN BEE DELTA collection from Gulf of Tonkin orbit stressing the importance of VHF communications from airfields in and the DRV. (Tab 6) NSA25X3 1219452 DIRNSA passed collection guidance for USN-467P. (Tab 7) 121951Z DIRNSA issued reporting guidance to the appropriate field stations to be implemented in the event of hostile reactions to the Desoto Patrol. (Tab 8) 122020Z DIRNSA requested CINCPAC to provide periodic position reports of the Desoto vessels to enhance SIGINT support to the patrol itself as well as to the intelligence community. (Tab 9) 1312Ø3Z DIRNSA informed appropriate field stations, of revised track, for the patrol. (Tab 10) 131836Z Chairman, JCS implemented positive control over the patrol to ensure immediate withdrawal if required due to political unrest in South Viet-(Tab 11) 14ø623Z CINCPAC informed DIRNSA that hourly position reports for the vessels was not feasible since the patrol would be under EMCOM (a mode of radio silence). (Tab 12) 141952Z JCS advised of decision to proceed with Desoto Patrol with a 24 hour delay in execution. (Tab 13) USS Morton advised that the Desoto Patrol was virtually ready and that 151155Z she intended to cross Latitude 17 at 160600H. (Tab 14)

191121Z	DIRNSA summarizes current movement of fighter aircraft
	(Tab 67)
191131Z	DIRNSA published a recap of SIGINT observations relating to 2/4 August and 18 September, Gulf of Tonkin Naval engagement. (Tab 68)
191412Z	Morton issued a further recap of events. (Tab 69)
191522Z	USN-27J reported that an element of DRV Navy to change from Grade-One to Grade-Three alert. (Tab $7\emptyset$)
191528Z 191548Z	USN-27 issued a CRITIC, "the Desoto will be attacked tonight". (Tab 71)
1916øøZ	DIRNSA issued a message to DIA updating the info passed the day before in reponse to the Chairman JCS requirement, see Tab 53. (Tab 72)
1916ø8z	DIRNSA issued a further report clarifying information of a reported increase in volume of messages (Tab 73)
1917ø4Z	DIRNSA issued a follow-up to USN-27 CRITIC concluding that DRV concern apt to be over South Vietnamese vessels as well as U. S. destroyers see Tab 71. (Tab 74)
191821Z	JCS deferred Desoto Patrol. (Tab 75)
192000Z	DIRNSA advised appropriate field stations of suspension of the Descto Patrol. (Tab 76)
2ØØ225Z	Desoto Patrol and strike posture cancelled. (Tab 77)
SØ15ØØZ	USN-27J reported a message that all DRV stations were to beware of the Seventh Fleet south of the Demarcation Line. (Tab 78)
2018ø5Z	DIRNSA terminated SIGINT READINESS BRAVO OUTBOARD. (Tab 79)
2¢1819Z	DIRNSA issued report to all relevant field stations terminating SIGINT READINESS BRAVO OUTBOARD. (Tab $8\emptyset$)
23ø436Z	USN-27 relayed a message originated by USN-467P in reply to a DIRNSA query providing a list of the SIGINT products received by the USS Morton prior to 18 September. (Tab 81)
25ø326Z	USN-27 advised that USN-467P was deactivated as of 232359Z. (Tab 82)

1518Ø8Z DIRNSA provided additional guidance to USN-467P and appropriate field stations. (Tab 15) 1522ØØZ DIRNSA provided second day Patrol schedule to appropriate field stations. (Tab 16) 1617**02Z** DIRNSA passed additional evaluation instructions to appropriate field stations. (Tab 17) 16181øZ DIRNSA furnished technical aid to USN-467P and appropriate field stations. (Tab 18) 161917Z DIRNSA provided further technical support. (Tab 19) USN-27J reported possible alert of DRV Naval Forces. (Tab 20) 17Ø315Z 17ø336Z USN-27 reported that the Desoto Patrol had commenced at 170736H. (Tab 21) 17Ø515Z USN-27J reported DRV establishment of "alert rank 1". (Tab 22) A DRV Naval message reported the movement of the Descto Patrol. (Tab 23) 17Ø722Z 17Ø83ØZ USN-27J reported on further details of DRV alert. (Tab 24) 17ø845Z USN-467P reported that DRV Naval Sub-Unit Six received orders "to postpone the Battle". (Tab 25) 17111øZ USN-27 reported that DRV radar placed the patrol at 1732N-105E (near point Bravo). (Tab 26) 17152**1**Z Upon receipt of the message from USN-467P (Tab 25), DIRNSA asked USN-27 and USN-27J to confirm or deny the report from their own sources. (Tab 27) 17153ØZ USN-27 and USN-27J responded to DIRNSA's query (Tab 27). Intercept 171648Z indicated DRV maintaining defensive vice offensive posture. (Tab 28) 1716552 DIRNSA advised appropriate field stations to assure technical back-up on all serialized products. (Tab 29) USN-27 reported a DRV Naval Unit in vicinity of point Delta. (Tab 30) 17175ØZ 18ø247Z USN-467P reported that a DRV Naval vessel was preparing for "Battle". (Tab 31) USN-27 reported that DRV radar detected the presence of two (enemy) 18ø35øZ destroyers. (Tab 32)

18ø356Z USN-27 reported that DRV Naval vessels and shore stations were ordered to effect alert condition One. (Tab 33) USN-27 published a further resume of DRV message activity. (Tab 34) 18ø646Z 18ø92øZ USN-27J reported that the DRV Navy was to take precautions against South Vietnamese vessels attacking the shore. (Tab 35) 181256Z The Morton reported the situation well in hand, no need for additional aircraft overhead. (Tab 36) 1813Ø1Z COMNAVFORJAPAN released a CRITIC stating that "at 181233Z, USS Morton commenced firing on closing targets, request cover". (Tab 37) USN-27 reported that DRV shore stations were to increase the strength of 181338Z their areas, and be able to distinguish between American ships. DIRNSA declated SIGINT READINESS BRAVO, and provided reporting guidance 1813472 for appropriate field stations. (Tab 39) 1814ø8Z DIRNSA gave further translation on "Battle Postponement" -- see Tab 25. (Tab 40) 181426Z The Morton reported possibility of 3 hostile surface targets sunk. (Tab 41) 18144øZ USN-27J reported that radio stations are to promote dispersion, camouflage, and prepare the surface preparations. (Tab 42) 181542Z USS Morton recaps events of attack. (Tab 43) JCS queries CINCPAC for specific details of the attack. (Tab 44) 18155ØZ 181614Z USN-27 reported that DRV shipping communications reflected the presence of the Desoto Patrol. (Tab 45) DIRNSA asked NSAPAC REP VIETNAM (0) and USN-27 for specific details of 1817482 the attack. (Tab 46) 181749Z DIRNSA set forth procedures for field stations to follow in event of NSA25X3 weather reporting suggested a deployment of Vietnamese forces. (Tab 47) 181945Z USN-27J reported the presence of Desoto Patrol in vicinity of Hon Matt. (Tab 48) 181948Z DIRNSA reported the possibility that DRV Naval authorities fear actions by South Vietnamese vessels. (Tab 49)

18195øZ DIRNSA issued a Gulf of Tonkin report, gisting significant messages that preceded the attack on the U. S. Destroyers. (Tab 50) DIRNSA requested AFSSO SAC to forward daily forecasts of weather condi-182ø34Z tions for the Gulf of Tonkin. (Tab 51) 182ø38Z DIRNSA instituted a partial "minimize" on CRITICOM circuits in the European and Meditteranean Areas. (Tab 52) DIRNSA responded to a DIA request for SIGINT reflection of DRV surveil-182133Z lance of Desoto Patrol. (Tab 53) 182343Z USS Morton fired warning shots. (Tab 54) DIRNSA implemented CRITICOM "minimize" in Pacific Area. (Tab 55) 19Ø134Z 19Ø152Z CINCPAC, in a message to CINCPACFLT, requested more concrete evidence that the Desoto destroyers were actually under attack. (Tab 56) 19Ø154Z CINCPAC advised the Patrol to be prepared to initiate or repeat patrol in accordance with original three day itinerary. (Tab 57) 19Ø227Z USN-27J reported that a message intercepted from a shore station stated that the enemy fired on the ship. (Tab 58) 1.9ø238Z DIRNSA requested NSAPAC REP VIETNAM (G) to establish communications with Phu Bai by CRITICOM or whatever means available. (Tab 59) NSA25X3 19ø3ø6Z DIRNSA released a report on communications anomalies noted on 18 and 19 September. NSAPAC REP VIETNAM (C) advised of continuing circuit outage between 19Ø41ØZ Saigon and Phu Bai. (Tab 61) 19Ø438Z The Morton advised she could find no evidence of debris to support the attack. (Tab 62) USN-27J reported that a DRV message stated that they (DRV) must execute 1905252 correctly alert grade ONE. (Tab 63) 1905422 DIRNSA published a report that the 18 September engagement in the Gulf of Tonkin revealed no preparation for initiation of an attack on U. S. destroyers. (Tab 64) DIRNSA published a report of the DRV Navy on Alert Conition ONE. (Tab 65) 1.9ø8ø3Z (Tab 66) 1910052 DIRNSA extends SIGINT READINESS BRAVO OUTBOARD.

PP RUEPCR

DE RUEPCR 185 11/18172

P 111816Z

FM JCS

INFO RUEPWW/WHITE HOUSE

RUEPCR/DIRNSA

0 9994292

FM CINCPACELT

TO RUHPA/CINCPAC

INFO RUMFUL/COMSEVENTHFLT

BT

TOPSECRET

GULF OF TONKIN DESOTO PATROL (8)

- A. DISCUSSIONS YOUR CAPT O'CONNELL MY CAPT GIBSON PM 8 SEP.
- B. CINCPAC Ø62317Z FEB 63
- C. CINCPAC 152334Z AUG 64
- 1. AS DISCUSSED IN REF A, A PROPOSAL IS HEREBY SUBMITTED TO CONDUCT A TWO DESTROYER DESOTO PATROL INTO THE GULF OF TONKIN IN THE LATTER PART OF SEP OR EARLY OCT FOR ABOUT A FIVE DAY PERIOD. INFO HERE CONFORMS TO THE FORMAT PRESCRIBED BY REF B.

PAGE 2 RUEPCR 185 TOPSECKET

- A. COMDESDIV 52 IN MORTON (DD 948) WITH ADDITIONAL DD TO BE DESIGNATED. MORTON WILL BE CONFIGURED WITH COMM BAN SIMILAR TO THAT PREVIOUSLY INSTALLED IN MADDOX.
- B. SHIPS ASSIGNED WILL DEPART EITHER SOUTH CHINA
 SEA OPERATION AREA, SUBIC OR KAOHSIUNG DEPENDENT ON THEIR LOCATION

WHEN PATROL IS ORDERED TO COMMENCE. PATROL CAN COMMENCE
ANYTIME DURING THE PERIOD 17 OCT--? OCT. 72 HOURS NOTIFICATION
REQUIRED.

C. PROPOSED ITINERARY IS AS FOLLOWS:

D DAY MINUS MAXIMUM THREE DAYS - DEPART FOR POINT ALFA.

D MINUS ONE - UNREP VICINITY 16N 11ØE.

D DAY - COMMENCE PATROL. PATROL BETWEEN POINTS

ALFA BRAVO, CHARLIE AND DELTA.

D DAY PLUS ONE - PATROL BETWEEN POINTS DELTA, ECHOE, FOXTROT AND GOLF.

D DAY PLUS TWO - PATROL BETWEEN POINTS FOXTROT,
GOLF AND HOTEL.

D DAY PLUS THREE - PATROL BETWEEN POINTS GOLF, FOXTROT, ECHO AND DELTA.

PAGE 3 RUEPCR 185 TOPSECRET

D DAY PLUS FOUR - PATROL BETWEEN POINTS DELTA, CHARLIE BRAVO AND ALFA. WITHDRAW FROM GULF OF TONKIN AND TERMINATE PATROL ON COMPLETION.

D. TO BE DETERMINED.

FOXTROT

2. NAVIGATION REFERENCE POINTS:

ALFA 17-10N 107-43E

BRAVO 17-54N 106-54E

CHARLIE 18-10N 106-43E

DELTA 18-42N 106-11E

ECHO 19-23N 106-10E

TOP SECRET

19-5ØN 1Ø6-3ØE

GOLF

2Ø-Ø8N 1Ø7-ØØE

HOTEL

2Ø-26N 1Ø7-3ØE

3. IN ORDER TO PROVIDE OPERATIONAL FLEXIBILITY FOR CARRYING OUT THE MARITIME AND INTELLIGENCE OBJECTIVE OF THE PATROL, THE DESOTO COMMANDER WILL BE AUTHORIZED TO CONDUCT RANDOM PATROL AT MODERATE SPEEDS ALONG THE DESIGNATED SEGMENT OF THE TRACK EACH DAY. THE PATROL GROUP WILL COMMENCE THE COASTAL PATROL DAILY ONE HOUR AFTER SUNRISE, RETIRING TO SEAWARD ONE HOUR BEFORE

PAGE 4 RUEPCR 185 TOPSECRET

SUNSET AND DURING PERIODS OF REDUCED VISIBILITY.

- 4. THE PATROL GROUP WILL REMAIN AT LEAST TWENTY MILES

 OFF THE NVN MAINLAND AND TWELVE MILES OFF NVN ISLANDS THROUGH
 OUT THE PATROL EXCEPT AS DISCUSSED IN PARA SEVEN FOLLOWING.
- 5. AIR COVER WILL BE PROVIDED BY THE YANKEE TEAM CVA.
 A SUBMARINE CAN BE STATIONED IN THE GULF OF TONKIN FOR
 SAR IF NECESSARY.
- 6. THE DESOTO COMMANDER WILL BE UNDER THE OPCON OF CTG 77.X IN THE CVA FOR THIS PATROL.
- 7. IN THE EVENT OF HOSTILE ATTACK, PATROL SHIPS AND AIRCRAFT WILL COMPLY WITH RULES OF ENGAGEMENT CONTAINED IN REF (C).

 GP-ONE

BT

ZCZCTCC379ZKZK PP ZLA ZSL AOH HII DE

SFS781

EUH54Ø

PP RUEPCR

DE RUEPCR 184 11/18152

P 1118142

FM JCS

INFO RUEPWW/WHITE HOUSE

RUEPCR/DIRNSA

P (1922/192

FM CINCPAC

TO JCS/ZEN

INFO CINCPACELT

ADMINO CINCPAC

COMSEVENTREELT

CUMUSMACV

BT

TANGO THREE FOR ADMINO CINCPAC

DESOTO PATROL - GULF OF TONKIN (S)

- A. CINCPAC FLT Ø9Ø429Z PASEP
- 1. IN VIEW OF TIME FACTOR REF (A) IS PASSED DIRECT.
 CINCPAC CONCURS WITH PROPOSAL AS OUTLINED SUBJECT
 TO FOL COMMENTS:
- A, RECOMMEND FOLLOWING RULES OF ENGAGEMENT:

 IN THE EVENT OF HOSTILE ATTACK, THE PATROL

 SHIPS AND AIRCRAFT ARE DIRECTED TO FIRE UPON THE HOSTILE

 ATTACKER WITH THE OBJECTIVE OF INSURING DESTRUCTION.

PAGE 2 RUEPCR 184 TOPSECRET

SHIPS ARE AUTHORIZED TO PURSUE THE ENEMY TO THE RECOGNIZED THREE MILE TERRITORIAL LIMIT: AIRCRAFT ARE AUTHORIZED HOT PURSUIT INSIDE TERRITORIAL WATERS (THREE MILES) AGAINST SURFACE VESSELS AND INTO HOSTILE AIRSPACE (INCLUDES DRV, HAINAN ISLAND AND MAINLAND CHINA) AGAINST ATTACKING AIRCRAFT WHEN NECESSARY TO ACHIEVE DESTRUCTION OF IDENTIFIED ATTACK FORCES. SHIPS AND AIRCRAFT WILL CONFINE THEIR ACTIONS TO THE ATTACKING SHIPS AND/OR AIRCRAFT.

OF REF A, SAR WOULD BE PROVIDED BY OTC OF CVA TG HAVING OPCON OVER DESOTO UNITS. IAW SOP FOR SAR OTC OF NAVAL FORCE MAY CALL ON OTHER SAR FACILITIES IN AREA FOR ASSISTANCE, E.G. 2ND AIR DIV WHICH HAS AMPHIBIAN RESCUE ACFT IN DANANG AREA. ADDITIONALLY CVA TG OPERATING IN VICINITY OF PT YANKEE WOULD HAVE OTHER DE'S AVAILABLE PLUS ONE DD PROBABLY OR WATCH DO STATION APPROX VIC OF 17-20N USE DURING DESOTO OPERATION.

- 2. SUBJ TO FOREGOING RECOMMEND DESOTO PATROL PROPOSAL IN REF (A) BE APPROVED FOR EXECUTION ON D-DAY 17 SEP.
- 3. FOR CINCPACELT, WHEN PATROL APPROVED BY HIGHER AUTHORITY AND IN EVENT 34A MAROPS ARE AUTHORIZED FOR RESUMPTION, DIRLAUTH COMUSMACV TO AVOID MUTUAL INTERFERENCE AND COORDINATE INFORMATION. GP-3

ΒT

ZKZK OO ZLA AOH HII DE

OO RUEPCR

DE RUEPCR 143 11/1509Z

0 1115Ø8Z

FM JCS

INFO RUEPCR/DIRNSA

RUEPIA/CIA

1Ø2339Z

FM JCS

TO CINCPAC

IMFO CNO

CINCPACELT

COMUSMACY

COMSEVENTHFLT

WHITE HOUSE

SECDEF

STATE DEPT

BT

TOPSECRET JCS 8518 J3 SEND

SUBJ: DESOTO PATROL (U)

REF: A: CINCPACFLT MSG DTG Ø9Ø429Z (NOTAL) PASEP

- B. CINCPAC MSG DTG \$922\$9Z (NOTAL)
- 1. YOU ARE AUTHORIZED TO EXECUTE MISSION PROPOSED BY REFERENCE A FOR A PERIOD OF 3 DAYS. D-DAY IS 15 SEPT SAIGON TIME.
- 2. THE FOLLOWING RULES OF ENGAGEMENT ARE APPROVED FOR THIS PATROL:

IN THE EVENT OF HOSTILE ATTACK, THE PATROL SHIPS AND AIRCRAFT ARE DIRECTED TO FIRE UPON THE HOSTILE ATTACKER WITH THE OBJECTIVE OF INSURING DESTRUCTION. SHIPS ARE AUTHORIZED TO PURSUE THE ENEMY TO THE RECOGNIZED THREE ILL TERRITORIAL LIMIT. AIRCRAFT ARE AUTHORIZED HOT PURSUIT INSIDE TERRITORIAL WATERS (THREE MILES) AGAINST SURFACE VESSELS AND INTO HOSTILE AIRSPACE (INCLUDES DRV, HAINAN ISLAND AND MAINLAND CHINA) AGAINST ATTACKING AIRCRAFT WHEN NECESSARY TO ACHIEVE DESTRUCTION OF IDENTIFIED ATTACK FORCES. SHIPS AND AIRCRAFT WILL CONFINE THEIR ACTIONS TO THE ATTACKING SHIPS AND/OR AIRCRAFT. GP. 8

SECURITY CLASSIFICATION SECURITY CLASSIFICATION			COPY NR.
ACTION PRECEDENCE	INFO PRECEDENCE	. SPECIAL HANDLING	
PRIORITY	ROUTINE	COMINT CHANNELS	DISTRIBUTION
DIRNAVSECGRUPA	C	DATE: 11 SEPT 64 ACT: INFO:	B2 B
TO: DIRNSA		-	B22
INFO: DIRNAVSECGRU USN-27 EECRET COMINT CH	HQ NSAPAC USN-27J	NSA25X3	B23 B26 D31 PØ4 PØ5 PØ55
ESOTO PATROL (C)	AMBDO		P2 T1 DRF
A. CINCPACFLT 102103	Z NOTAL GENSERV		ADNSG
B. CINCPACFLT Ø90429	Z NOTAL GENSERV		
l. REF B, AS AMPLIFI	ED BY REF A, PROPOS	SES A TWO DESTROYER DESOTO	
PATROL IN GULF OF TON	KIN, COMMENCING FRO	M POINT ALFA (LISTED BELOW)	
15 SEP AND CONTINUING	FOR ABOUT THREE DA	YS. PATROL SHIPS NOT	
DEFINITELY DESIG TO D	ATE. NAVSECGRUDET	(DESIG USN 467P) WILL BE	
	•	SIGINT DIRECT SUPPORT TO	
PATROL UNITS AND COND	UCT SIGINT COLLECTI	ON OPERATIONS.	
P. REF A PROVIDES FO	L NAVIGATION REFERE	NCE POINTS FOR PATROL:	
LFA 17-1¢N 1¢7	-43E		
BRAVO 17-54N 106	-54E		
CHARLIE 18-29N 196	-42E		
DELTA 18-42N 196	-11E		
echo 19-23N 1¢6	-1¢E		
DRAFTER	RELEA	ASING OFFICER	RELEASED AT (ZULU)
MF/RC/11-3-39			PAGE PAGES
DOCUMENT MARKING			1 of 2
			54434 AGO NR.
REFERS TO MESSAGE	2EGO	RITY CLASSIFICATION	1103542
AGI DTG	l l	COMINT CHANNELS ONLY	
DTG SUSPENSE	1 7	SECRET -	

NSA FORM N2288 REV AUG 63 Superades N2288 REV JUN 61		ECRET	COPY NR.
o be used until exhausted)	SECURIT	Y CLASSIFICATION SPECIAL HANDLING	
ACTION PRECEDENCE	INFO PRESENCE		
		DATE	DISTRIBUTION
to. Foxtrot - 19-50n 106	_		
GOLF 20-08N 107	·		
HOTEL 20-26N 107			
	•		NSA25X3
3. SLM 467P WILL HAV	E ONE EA MM, RT, AN	D MM/RT/	POSIT
AND GRI KWR-37 BCST RI	ECEIVE TERMINAL. P.	ATROL SHIPS' ELINT COL	LECTION
CAPABILITY WILL BE AUG	GMENTED BY USN 467P	ELINT OPER.	WILL
COORDINATE SIGINT COL	LECTION TASKS FOR U	SN 467P AND, UNLEGS OF	nfr-
		TO COLLECTION ASSIGNME	
•		ASKED TO SUPPORT DESCI	j
		ATROL SHOULD BE ADDRES	
ro usn 467P using		UTING INDICATOR AND	P.L. 8
FLAGED "DESOTO SUPPOR			
		•	
	·	ACTIONS TO DESOTO PATR	OL
INCLUDE CINCPACELT, CO	omseventhflt, ctf 7'	7, COMNAVFORJAPAN AND	
COMNAVPHIL AS ADEES.			
		1	
ORAFTER	· I RELEA	SING OFFICER	RELEASED AT (ZUGU)
		_	2
DOCUMENT MARKING			PAGE PAGES
			AGI NR.
			56434

REFERS TO MESSAGE

AG

DTG

SUSPENSE

HANDLE VIA COMINT CHANNELS ONLY
SECRET

SECURITY CLASSIFICATION

1103547

NSA FORM N2288 REV AUG 6: Supersedes N2288 REV JUN 6 o be used until exhausted)	' TOP	SECRET	COPY NR.
CTION PRECEDENCE	INFO PRECEDENCE	SPECIAL HANDLING	
PRIORITY	ROUTINE	COMINT CHANNELS	DISTRIBUTION
Me DIRNSA		TE: 11 SEP 64	P2 NSA252
O1	US	N-27J	P212
USA -32		N-27	P214
			PVL
	and the second s	N-39N N-25	PØ5
			B2
and the second			B21
	 		B22 B23
	Lus	N=407P	B24
			B25
	JUS	м_626Ј	B26 C15
NFO: DIRNAVSECGR	u Ns	APAC REP PHIL	D31
DIRNAVSECGR			D32
ASSTDIRNAVS	ECGRU (COURÍER) SU	SEO (M)	D33 ADNSG
C.C. 1.5 M. 3.4	, Me	APAC REP VIETNAM (C)	AFSS FM
PACSCTYRCN		ASAPAC	ASALNGP
		NCPAC	AUSLO DRF
THE NORTHU	ON CT	NCPACFLT	OP-922¥1
		MSEVENTHFLT	,
USAFSS		F 77	
AFSS FM (CO		MNAVPHIL	
OPSECRET (COMINT CHANNELS		
214/ Ø353			
			The same of the sa
SURFACE SURVEILLAN	CE (DESOTO PATROL)		P.L. 86-36
. THIS MSG TO AD	VISE PLANS FOR SURFACE S	URVEILLANCE OPERATION IN	
FULF OF TONKIN ARE	A. PATROL WILL BE CONDU	CTED BY USS MORTON (DD-94	8)
	and the second s	R DIV 52 EMBARKED. PATRO	i
ONE OTHER DEST	COLDE WITH OHDE DEDIROTE	IL DIV JE BRIDALKED. TATILO	
DRAFTER	RELEASIN	IG OFFICER	RELEASED AT (ZULU)
P214, 468	75	CH P214, 4688s	PAGE PAGES
IXAKING	,-	<u> </u>	1 or 3
			AGI NR.
			AGO NR.
			Ø927Ø/11
REFERS TO MESSAGE	SECURIT	Y CLASSIFICATION	DIG
	THE REST OF THE PARTY.	HTNIP CHANNET C OWY	112117Z
\GI	I DAMANTE ATA CO	MINT CHANNELS ONLY	I

DTG

SUSPENSE

NSA FORM N2288 REV AUG 63 (Sunetsedes N2288 REV JUN 61 to he used until exhausted)

TOP SECRET

COPY NR.

to he used until exhausted)	SECURITY CL	ASSIFICATION	
ACTION PRECEDENCE	INFO PRECEDENCE	SPECIAL HANDLING	
		<u> </u>	DISTRIBUTION
· ROM:	DAT	E ₁	
TO:			
TO BE HELD 15 TO 18 S	EPTEMBER (SAIGON TIME)	. COMINT COLLECTION TEAM	
USN-467P WILL BE EMBA	RKED. 2. AREA OF OPE	RATION. MORTON WILL	
CONDUCT RANDOW PATROL	. ALONG FOLLOWING TRACK	:	
PCINT LOC	ATION		
ALFA 17.	10N 107.43E		
BRAVO 17.	54N 106.54E		
CHARLIE 18.	20N 106.43E		
DELTA 18.	42N 106.11E		
ЕСНО 19.	23N 106.10E		
FOXTROT 19.	50N 106.30E		
GOLF 20.	08N 107.00E		
JTEL 20.	26N 107.30E		
PATROL WILL MOVE INTO	COASTAL TRACK ONE HOU	r after sunrise and returi	ง
TO SEA ONE HOUR BEFOR	E SUNSET AND DURING PE	RIODS OF REDUCED VISIBILIT	ry.
PATROL WILL REMAIN 20	NM OFF NORTH VIETNAME	SE MAINLAND AND 12 NM FROM	4
OFFSHORE ISLANDS. AI	R COVERAGE WILL BE PROV	VIDED BY U.S. CARRIERS.	
3. ANTICIPATE THIS P	ATROL MAY GENERATE	VIETNAMESE COMMUNIST	NSA25X3
REACTIONS. IN THIS R	EGARD, U.S. ACTION ADDI	EES FORWARD: SIGINT	
REPORTS CONTAINING:	A. ALL SIGNIFICANT RE	flections/reactions to	
DRAFTER	RELEASING	OFFICER	RELEASED AT (2ULU)
			PAGE PAGES
DOCUMENT MARKING			2 OF 3
			AGO NR. 27Ø/11
REFERS TO MESSAGE	SECURITY	CLASSIFICATION	DYG
30 Agi	HANDLE UTA COM	INT CHANNELS ONLY	
DTG			
SUSPENSE	TOP	SECRET	1

NSA FORM N2288 REV AUG 63 (Supersedes N2288 REV JUN 61 to be used until exhausted)

TOP SECRET

COPY NR.

ACTION PRECEDENCE IMEO PRECEDENCE 204 DATE NSA25X3 NSA25X6 TOs THIS OPERATION IN ESTABLISHED VEHICLES AT APPROPRIATE PRECEDENCE ENSURING THAT ONI, CINCPAC, CINCPACFLT, COMSEVENTHFLT, USN-467P, CTF 77, COMNAVPHIL. AND COMNAVFOR JAPAN ARE AMONG ADDRES (WILL ADD CTF 77 TO TECHINS 4003 LATER). USE ROUTING INDICATOR FOR USN-467P. B. ANY ROUTINE TECH SUPPORT DATA FOR EMBARKED TEAM (AFTER PATROL HAS COMMENCED), BY APPROPRIATE PREC TO USN-467P USING AS CRITICOMM ROUTING INDICATOR. VOLUME TO ESSENTIAL MINIMUM AND FLAG ALL MSGS QTE DESOTO SUPPORT UNQTE, AND INFOR DIRNSA. AND OTHER ADDRES AS APPROPRIATE. FOR REQUEST FORWARD REFLECTIONS AS ABOVE P.L. 86-36 oncur: SHOWN T B204 **ADNSG** PØ53 P04 **D33** M/R: This message forwards information concerning USS MORTON (DD-948) DESOTO patrol from 15 to 18 September. RELEASED AT (ZULU RELEASING OFFICER DRAFTER PAGES PAGE DOCUMENT MARKING OF AGI NR. AGO NR. 27Ø/11 REFERS TO MESSAGE SECURITY CLASSIFICATION jO. HANDLE VIA COMINT CHANNELS ONLY AGI DTG TOP SECRET SUSPENSE

COPY NR.

	SEC	URITY CLASSIFICATION		<u></u>
ACTION PRECEDENCE	INFO PRECEDENCE	SPECIAL HAN		
PRIORITY	NONE	<u> </u>	COMINT CHAN	NELS DISTRIBUTION
FROM: DIRNSA		DATE: 12 SEP	64	ADN ADP
TO: JCS, JRC				P2 P21
TOPSECRET COM.	INT CHANNELS			PØ4 PØ5
P21/Ø354				B B2
ACRP/DESOTO PATROL				B23 B26
REF MY Ø92Ø4ØZ, P214/	Ø332			D31 DRF
IN VIEW DESOTO PATROL	SCHEDULED IN GU	OLF OF TONKIN 15	TO 18	
SEPTEMBER, SUGGEST JC	S/JRC ACTION TO	PROVIDE QUEEN BE	E DELTA	
COLLECTION FROM (JULF (ORBIT (18TH TO 2	OTH PARALLELS) D	URING	
DESOTO OPERATIONS. J	USTIFICATION CON	TAINED IN REFERE	NCE	
PARTICULARLY PERTINEN	T DURING SCHEDUI	ED NAVAL PATROL.	VHF	NSA25X3
COMMUNICATIONS FROM A	IR ACTIVITIES IN	Г		
ANOI AREAS, AS W	ELL AS FROM	ACTI	VITIES,	X
POTENTIALLY VITAL DUR	ING THAT PERIOD.			
		•		
M/R: Reference contact the Gulf of Tonkin and communications from a	d stresses the i	mportance of VHF		P.L. 86-36
and in North Viet Nam significance during the action concurred in by	he time of the D		e great his	
				<u></u>
DRAFTER		ELEASING OFFICER		RELEASED AT (ZULU)
	1 222/12029		USA/CHIEF, P21	PAGE PAGES
	B23/4793S		OSA/CHIEF PZI	1 or 1
	_			AGI NR.
				440 NR. Ø9ØØ9/12
REFERS TO MESSAGE		SECURITY CLASSIFICATION	sh .	DTG
	***********	HTA CONTINUE OF ASSE	Ero Alan	121733Z
AGI	1	VIA COMINT CHANN		
DTG Suspense	T	'OP SECRE	T	

NSA FORM N2288 REV AUG 63 (Supersedes N2288 REV JUN 6) to be used until exhausted) SECRET KIMBO SECURITY CLASSIFICATION					COPY NR.
ACTION PRE		INFO PRECEDENCE	SPECIAL H	ANDLING	
_IMMEDI/	TE	PRIORITY		NONE	Talestinista
A COM	DIRNSA		DATE: 12 SE	P 64	B
TO:	U3N-467F				B2 B21 B22
	<u>DIRNAVSEC</u> GRU	IPAC			B23 B24 B25
				NSA25X3 NSA25X6	B26 B27 P2
	USM-626 USM-626J				P21 ADNSG AFSS/FM
	DIRNAVSECGRU ASSTDIRNAVSE NSAPAC REP V	CCRU (COURIER)	PACSCTRYR AFSS FM (CUSASAPAC	COURIER)	ADP 14/4 19/5
	HQ NSAPAC NSAPAC REP F		4		AUSLO DRF ASALNGP
F	1011114 1121		USA-32 , USN-27J		ACALINOI
	SUSLO (M)		USAFSS		
P214/Ø3	- E-T-KIMBO - 55	_/_/	<i>(</i>		P.L.
HEREWIT	H IS COLLECT	TION GUIDANCE FOR USN	-467 PAPA DE	SOTO PATROL.	86-36
PART ON	/	TARGETS ETNAMESE VOICE			
1.		150 MC VHF WITH SPEC	IAL EMPHASIS	ON FIGHTER	1
ACTIVIT	Y AND GROUND	CONTROLLERS FROM TH	E FOLLOWING	AIRFIELDS/	
AREAS I		NORTH VIETNAM. THE ABOVE BAND CAN B			
DRAFTER	HAT LICENSED THE		SING OFFICER	I ONE TIME:	RELEASED AT (BULU)
	podu	/12770		Tros fourtes por	PAGE PAGES
DOCUMENT	MANKING	/ <u>4377</u> s		USA/CHIEF P21	1 of 6
					AGO NR.
REFERS TO	MESSAGE	skeul	RITY CLASSIFICAT	ION	#9#14/12 578 121945Z
AGI		SECR			

NSA FORM N2288 REV AUG 63 Superaedes N2288 REV JUN 61 c be used until exhausted)	SECRET	KIMBO	COPY NR.
CTION PRECEDENCE	INFO PRECEDENCE	SPECIAL HANDLING	
-OH-	DATE	is .	DISTRIBUTION
Dı .			
PHUC YEN	NORTH VIETNAM (129.5	MCS)	
			NSA25
SPECIAL EMPHASIS ON	AIRCRAFT OPERATING ON 5	.3, 1 ¢ 1.25, 118.1,	
125, 125 .20, 129, 1 2	9.5, 143.25 AND 143 MC.	PROBABLY ACTIVE	
Between 2300–1500z (vhts 50106 applies in F	PART).	
2. SEARCH FOR V	THN NAVAL R/T (SHIP TO S	HIP, SHIP TO SHORE)	•
VHN PATROL BOATS EMP	PLOY 607 (1.5 - 12 MC A	m) and 609 (100-156	MC AM)
TYPE RADIOS. SPECIA	il Emphasis on drv navai	FAST PATROL BOATS	NOTED
JULY-AUG 64 OPERATIN	IG ON 131.20 AND 131.5 M	C. BOATS WERE USING	G
TACTICAL CALLS COMPE	RISING TWO-PART PLACE NA	MES (E.G., NAM DINH	
CALLING SONG CA). R	EFERENCES TO USE OF 5.8	28 AND 125 MC HAVE	also
BEEN NOTED. FISHING	FLEET TRAVLERS EMPLOY	HF VOICE IN 3 MC RAI	NGB.
RAFTER	RELEASING	OFFICER	RELEASED AT (SULU)
OCUMENT MARKING		· · · · · · · · · · · · · · · · · · ·	PAGE PAGES
			AGI NR.
			AGO NR. Ø9Ø14/12
EPERS TO MESSAGE	JEGURITY'S	LASSIFICATION	·DTG.

AGI

SUSPENSE

SECRET KIMBO

(confidential HVCCO until filled)

NSA FORM N2288 REV AUG 63

(Supersedes N2288 RBV JUN 61 to be used until exhausted)	SECRET KIMBO	OFT IN.
ACTION PRECEDENCE	INFO PRECEDENCE SPECIAL H MOLING	
. ROM:	DATE:	DISTRIBUTION
TO:		/NSA25X3
	•	
4. SEARCH 50 - 1	MM MC FOR GCI, AIR WARNING AND AAA	1 /
COMMUNICATIONS PROBAB	LY ON SINGLE CHANNEL VOICE. POSSIBLE THAT	
SOME MULTICHANNEL ACT	IVITY WILL BE HEARD. CALLSIGNS CAN BE	
CODE WORD OR TWO DIGI	T.	
B. NORTH VIETNAMESE	MANUAL MORSE	1
1. VH NAVY		
VHNB 50109 (NAVAL	TRACKING NET), FREQ RANGE 2400-7700 KC.	
OBJECTIVE IS TO LOCAT	E OUTSTATIONS COPS AND TRACKING STATIONS.	
2. AIR WARNING/D	epense	
AAA - ASSOC (VHZB	50113). SUB-FILTER CENTERS TO MAIN FILTER	
	MIL REGION FOUR (SOUTHERN DRV) RADAR TRACKIN	G
	2), DELTA AREA COUNTERPART (VHZB 50119, 50120	
TROUBLING (Mas)pop	Z/, BEBIR MEDA GOOKIEMITALI (VIII D) PPILI, PPILIP	~
DRAFTER	RELEASING OFFICER	RELEASED AT (SULU)
DOCUMENT MARKING		PAGE PAGES
		AGINR.
		AGO NR.
REPERS TO MESSAGE	SECURITY CLASSIFICATION	Ø9Ø14/12
30 Agi		
DTG SUSPENSE	SECRET KIMBO	

NSA FORM N2288 REV AUG 63 (Supersedes N2288 REV JUN 61 to be used until exhausted)	SECRE	T KIMBO	COPY NR.
CTION PRECEDENCE	INFO PRECEDENCE	SPECIAL H INDLING	
ROM:	D	ATE:	DISTRIBUTION
	VOICE/MULTICHANNEL CES UNITS EMPLOY BOY	TH HV/VHF R/T. SPECIAL SYED BY AAA UNITS IN RED	
PRAFTER	RELEAS	ING OFFICER	RELEASED AT (SULU)
			PAGE PAGE
DOCUMENT MARKING			4 OF 6
			69014/12
REFERS TO MESSAGE	SEGURI	TY CLASSIFICATION	BTG
30 AGI			

(confidential HVCCO until filled)

NSA FORM N2288 REV AUG 63 (Supersedes N2288 REV JUN 61 to be used until exhausted)	SEC	CRET	KIMBO		COPY NR.
ACTION PRECEDENCE	INFO PRECEDENCE	ZCOR, I Y CL	SPECIAL H. MOLING		
ROM		DATE	<u> </u>		DISTRIBUTION
TO: RIVER DELTA (APPROX)	.9:3ØN TO 2Ø:3Ø	N). MAY	USE R1Ø9 (21 – 2	8.5 MC	
FM) WITH MORSE STANDE	Y COMMUNICATIO	NS.			
2. SEARCH FOR LO	W LEVEL DRV AN	D AC AOIG	E 20 - 88 MC (FM).	
3. VH/					NSA25X3
THESE TRANSMISSI	ONS ARE BELIEV	ED TO BE	EMANATING FROM A	T LEAST	
THE SOUTHERN PORTION	OF NORTH VIETN	AM AND PO	SSIBLY VINH LINH	•	
PART THREE: ELINT	NORTH VIE	TNAMESE			
1. CONDUCT GENER	AL SEARCH THRO	UCHOUT FE	EQUENCY RANGE 50	- 10,	
750 MC: RECORD ANY N	NEW OR UNUSUAL	SIGNALS A	T HICHEST SPEED		
AVAILABLE.					
2. SEARCH FOR		TRANSMI	SSIONS 595 - 625	MC.	
BQØ9 TRANSMISSIONS FR	OM PROBABLY		WERE INTERCEP	TED	
BY AN AIRBORNE COMMUN	ICATION RECONN	AISSANCE	PLATFORM ON 8/11		
SEPTEMBER.					
3. REQUEST COMIN	T ALERT ELINT	WHEN COP	S NOTED PASSING		
SIGHTING REPORTS TO D	ETERMINE TYPES	OF RADAR	S UTILIZED TO TR	ACK	
TARGETS OR WHEN VESSE	ls observed in	VICINITY	OF DESOTO.	,	
PART FOUR: TECH SUPP	PORT TO BE SENT	DIRECTLY	TO USN-467P (US	Ē	
DRAFTER		RELEASING (PFICER		RELEASED AT (SULU)
DOCUMENT MARKING					PAGE PAGES
					5 OF 6
				'	ASO NR.
REPERS TO MESSAGE	T	SECURITY C	LABBIFICATION		Ø9Ø14/12
10 401					

DTG

SUSPENSE

-SECRET KIMBO

(confidential HVCCO until filled)

NSA FORM N2288 REV AUG 63 (Supersedes N2288 REV JUN 61 to be used until exhausted)	SECRET SECURITY CL	COPY NR.	
ACTION PRECEDENCE	INFO PRECEDENCE	SPECIAL H. MOLING	
ROM	DAT	Et .	DISTRIBUTION
TO: ROUTINE INDICATOR	AS FOLLOWS:		P.L.
1, FOR	PROVIDE TECH SUPPORT		86-36
2, FOR	PROVIDE TECH SUPPORT O	N VHN TARGETS TO INCLU	DE SON
VHNB TEXTA AND	CRYPTO SYSTE	M DATA. ALSO PASS	
LOCATIONS OF SURFACE	SEARCH RADAR TRACKING	COP'S FOR EMPHASIS ON	NSA25X3
ELINT COLLECTION.			
3. FOR	REQUEST PROVIDE NECESS	ARY TECH SUPPORT	
SPECIFICALLY INCLUDIN	IG VHTS/VHZB/VHAB TEXTA	•	
PART FIVE:	·		
INSTRUCTIONS FOR FORW	VARDING/EVALUATING OF A	BOVE INTERCEPT TO	
FOLLOW.			
DRAFTER	(RELEASING	OFFICE	RELEASED AT (SULU)
warisa	KELEASING	orricen.	3
DOCUMENT MARKING			6 of 6
			AGI NR.
			400 NR.
REFERS TO MESSAGE	SEGURITY	CLASSIFICATION	DYG.
AGI			
DTG	SECRET	KIMBO	İ

(confiden	itial HVCCO until	filled)		
(Supersodes to be used t	N2288 REV AUG 63 N2288 REV JUN 61 until exhausted)	SECRET SECURITY CL	KIMBO ASSIFICATION	COPY NR.
	ecedence DETTY	INFO PRECEDENCE : ROUTINE	SPECIAL HANDLING NONE	
		10001 7.1477	10000	DISTRIBUTION
PRUM	DIRNSA	DAT	E: 12 SEP 64	ADP
TO:	USN -27			PØ5 PØ4
	USN-27J			B
	<u>USA-32</u>			B2
	***************************************	*		B21. B22
	NSAPAC REP VI	ETNAM (8)	***************************************	B23
		•		B24
				B25 B26
				B27 NSA25X3
INPOS	HÚ NSÁPAC MSÁPAC REP PE		ECGRUPAC	DRF ADNSG
	M. IRERIA NOF FR			ADNOG
	DIRNAVSECGRU			
	ASSTDIRNAVSEC PACSECRGN	GRU		4
	USASAPÁC			
SEC	R E T KIMBO			
				P.L. 86-36
B2Ø5/**	304-64			
(B) EX	CY: REPORTING	OF COMMUNIST REACTIONS	TO FORTHCOMING	
GULF (of Tonkin Desot	°O PATROL.		
REF P2	214/Ø353/112117	⁷ Z		
1	CANNOT, OF C	OURSE, PREDICT	PRV REACTION TO	
FORTHO	COMING DESOTO F	PATROL IN GULF OF TONKI	N, BUT, ASSUMING	
SITUAT	TION SIMILAR TO	2-4 AUGUST PATROL COU	LD ARISE, WISH TO	
TAKE A	DVANTAGE OF EX	PERIENCE GAINED DURING	THAT CRISIS.	
DRAFTER		RELEASING	OFFICER	121915
D. C. I	ANG/Lt Col/Ch	B205/5174s DELMAR C	. LANG/Lt Col/ChB2Ø5/5	
DOCUMENT	MARKING			AGINE.
				AGO NR.
REFERS T	O MESSAGE	SECURITY	CLASSIFICATION	Ø9Ø15/12
AGI				1219512
AGI DTG		- CECDET	KIMBO	
SUSPENSE	=	3ECKE	KINDO	

FnoMe TO:	NFO PRECEDENCE	SPECIAL HANDLING	DISTRIBUTION
70: 2. FOR USN-27J: REPORTING IAW ESTABLIS ISSUED MULTITUDE OF		ATE	DISTRIBUTION
70. 2. FOR USN-27J: REPORTING IAW ESTABLIS ISSUED MULTITUDE OF		NIEI	
2. FOR USN-27J: REPORTING IAW ESTABLIS ISSUED MULTITUDE OF			
issued multitude of	REQUEST YOU ACCOMP	Lish comint product	
_	HED PROCEDURES. DU	URING CRISIS USN-414T	
SERVED INTELLIGENCE CO	MESSAGE EXTRA	ACTS WHICH WOULD HAVE	NSA25X
	MMUNITITES NEEDS BI	etter had they been	
REDUCED/CONVERTED TO N	ORMAL PRODUCT. SIG	GINT PRODUCERS NEEDS	
BEST MET THEN BY ELECT	RICAL FORWARDING OF	F ACTUAL MESSAGES AS	
TECHNICAL FOLLOW-UPS T	O SERIALIZED PRODUC	CT REPORTS. NOT	
CERTAIN BUT BELIEVE US	N-414T ACTION MAY H	HAVE BEEN DUE TO	
THEIR BELIEF SUCH FORW	ARDING NECESSARY IN	N SUPPORT OF SSG/SOG	
KITKAT RESPONSIBILITIE	s. Do not believe	REFLECTIONS/REACTIONS	
TO DESOTO PATROL REQUI	,	•	
		EFLECTIONS/REACTIONS CAN	r
BE SATISFIED BY REGULA		•	
NSAPAC REP VIETNAM CON		•	
		RT BE MADE TO PROVIDE	
FASTEST ELECTRICAL FOR	•		
OF RELEVANT INTERCEPT			
EXAMPLE: DURING GENER	-		
BARTIES. DUILING GENERA	AL PERIOD OF LAST C	OLICIAN MIAMOI TO THOU	
DRAFTER	I BPL PAGIN	e officer	RELEASED AT (EVAU)
			3
DOCUMENT MARKING			PAGE PAGES 2 OF 5
			AGI NR.
			AGO NR.
REPERS TO MESSAGE	BEGURIT	Y CLASSIFICATION	Ø9Ø15/12
Agi			
DTG BUSPENSE	SECRE	T KIMBO	

SUSPENSE

NSA FORM N2288 REV AUG 63 (Supersedes N2288 REV JUN 61 to be used until exhausted) COPY NR. ACTION PRECEDENCE Canal Index DATE NSA25X3 QUEEN BEE DELTA HEARD BASED FIGHTERS ACTIVE ON VHF AT SAME TIME RADAR TRACKING REPORTS SUGGESTED FIGHTERS WERE MOVING INTO NORTH VIETNAM. RECEIPT BY SIGINT PRODUCERS OF FULL TEXT TRANSCRIPT THIS FIGHTER VOICE ACTIVITY WITH MINIMUM DELAY WOULD HAVE MATERIALLY ENHANCED OUR CAPABILITY TO ACCURATELY REPORT RAPIDLY DEVELOPING EVENTS. REQUEST ALL TRANSCRIPTS WHEN ELECTRICALLY FORWARDED INCLUDE DIRNSA (DDI IOH AND ZAD), USA-32 AND S ADDEES. PRECEDENCE OF FORWARDING AT YOUR DISCRETION BASED ON CRITICALITY OF SITUATION/ DEVELOPMENTS. IF SIGINT PRODUCT ISSUED BY YOU FORWARD TRANSCRIPTS BY AT LEAST SAME PRECEDENCE AS USED FOR PRODUCT REPORT. 4. FOR USN-27: REQUEST YOU RESUME ISSUANCE OF DAILY CHICOM/DRV DIGEST - DESOTO PATROL (PØ5/1018/131606Z AUG APPLIES). 5. FOR IN THE EVENT OF ADDITIONAL FIGHTER MOVEMENTS FROM CHINA INTO NORTH VIETNAM DRAFTER RELEASING OFFICER RELEASED AT (SULU) DOCUMENT MARKING OF 5 AGI NR. AGO NR. Ø9Ø15/12 REPERS TO MESSAGE SECURITY CLASSIFICATION SECRET KIMBO

NSA FORM N2288 REV AUG 63 (Supercedes N2288 REV JUN 61 to be used until exhausted)

SECRET KIMBO

COPY NR.

to be used until exhausted)	SECRE	CLASSIFICATION	
ACTION PRECEDENCE	INFO PRECEDENCE	SPECIAL HANDLING	
1OM	D.		CISTRIBUTION
TO:			
HOPEFUL MORE RAPID R	esolution of movemen	TS/"FALSE" MOVEMENTS	
POSSIBLE THAN WAS SO	METIMES THE CASE DUR	ing last crisis.	
RAPID MOVEMENTS OF R	ELEVANT TECHNICAL DA	TA TO FOR ALL	NSA25X
INDICATIONS APPARENT	IN VH AIR MATERIAL	AND TO FOR	
ALL INDICATIONS APPA	RENT IN AIR M	ATERIAL IS, OF COURSE,	
ESSENTIAL (REQUEST D	IRNSA DDI IOH, AOH B	E ADDRE ALL	
FORWARDING). DFCAR	FOR VH AIR PROBLEM A	s established my	
B2Ø5/3Ø3-64 SHOULD B	e most helpful in th	IS REGARD BUT IN	
EXTREMELY TENSE AND	FAST MOVING SITUATION	N VIERY TIMELY TECH	
FOLLOW-UP REPORTING	TO SERIALIZED PRODUC	reporting essential	
WITH DFCAR, IN THIS	SITUATION, PROVIDING	ROUTINE DAILY WRAP-UP	
OF TECH DATA AND ACT	Y IN ESTABLISHED, FO	RMATTED REPORT.	
SUGGEST WHERE RESOLU	TION OF ACTY REQUIRE	S TECHNICAL JUDG MENT	
BASED ON BOTH VH AND	AIR ACTIVITY MAX	imum use be made by	
OF TELEC	on exchanges. NSA W	ILL DO ALL POSSIBLE	
TO ASSIST IN THIS RE	GARD.		
6. FOR ALL AD	DEES: IN DISTRIBUTION	ON OF SIGINT PRODUCT	
CONTAINING REFLECTION	ns/reactions to desc	TO PATROL ESSENTIAL	
TO ASSURE THAT FOLLO	wing are included as	ADDEES (WRITING	
DRAFTER	RELEASIN	NS OFFICER	RELEASED AT (BULU)
DOCUMENT MARKING			PAGE PAGES
			AGI NR.
	•		AGO NR.
			69615/12
REFERS TO MESSAGE	BEGURIY	Y CLASSIFICATION	-DY6,
AGI			
DTG SUSPENSE	SECRE	T KIMBO	

(confidential HVCCO until filled) NSA FORM N2288 REV AUG 63 (Supersodes N2288 REV JUN 61 to be used until exhausted) COPY NR. ACTION PRECEDENCE INTO DESCRIPTION DISTRIBUTION . ROM DATE TO: IN WHERE NECESSARY): P.L. USN-467 PAPA (USE ROUTING INDICATOR 86-36 CINCPACELT USN-27 COMSEVENTHELT NSA25X3 CTF 77 **COMNAVFORJAPAN** COMNAVPHIL ALL CVA NSG-DETS WESTPAC REQUEST ADVISE ALL FIELD STATIONS NOT ADDEES OF THIS MSG TO ASSURE INCLUSION THESE ADDRES IN ANY SIGIRT PRODUCT THEY MAY ISSUE RELATING TO DESOTO PATROL. ALL ÆSSAGES SENT IN SUPPORT OF DESOTO PATROL MUST BE SENT TO USN-467 PAPA (ROUTING INDICATOR) FLAGGED "DESOTO INCLUDE, AS INFO ADDEES ALL SUCH SUPPORT USN-27, MESSAGES: M/R: This message provides general reporting guidance to field units for forthcoming DeSoto Patrol in Gulf of Tonkin. RELEASED AT (SULU) DRAFTER RELEASING OFFICER PAGE DOCUMENT MARKING OF AGO NR. **Ø9Ø15/12** REPERS TO MESSAGE SECURITY CLASSIFICATION

AGI
DTG

SUSPENSE

	1
Ų	А
к	J

(Supersodes '	2268 REV AUG 63 N2288 REV JUN 61 til exhausted)	SECRE	F-KIMBO-	COPY NR.	
CTION PRE		INFO PRECEDENCE	SPECIAL H NOLING		
F1-	LIOHITY	PRIORITY	NONE	DISTRIBUTION	
ROM: :	DIRNSA	DA	ATE: 12 SEP 64	ADP	
) INNOR		TZ SEF OH	PØ5	
ro: i	INCPAC			P Ø 4. B	
INFO (INCPACPLT	usn-:	27	B2	
	Q NSAPAC	_US.)_	•	B22	
	SAPAC REP PHI			B23 B26	
	ISAPAC REP VIE	TNAM (C)		DRF P.L.	86-
<u> </u>				AUSLO	
1.	iknav secgrupa	C Sust	O(M)		
SECR	ይ T KIMBO				
				NSA25X3	
B205,139k	n-64			/ NSA25X6	
SUBJECT.	POSITION RE	PORTS FROM DESOTO PA	rrol		
1. OUR	SIGINT SUPPOR	T TO THE DESOTO PATRO	OL ITSELF, AND TO	A .	
THE INTE	CLLIGENCE COMM	UNITY AT LARGE, COUL	D BE SUBSTANTIALLY		
ENH ANCEI	BY RECEIPT O	F PERIODIC POSITION	REPORTS OF DESOTO		
PATROL V	ESSELS. IDEA	L WOULD BE HOURLY PO	SITION REPORTS FOR		
BOTH DES	STROYERS. IF	SELECTED FIELD STATIO	ONS COULD BE IN		
RECEIPT	SUCH REPORTS	ON TIMELY BASIS CORR	ELATION OF THIS		
		TING REPORTS PASSED			
		UNICATIONS COULD THE			
		IBLE TO KNOW WITH VI	•		
TUNI CON	PERMITSI STUTTI	NGS, AND INDICATED I	ATEMITON TO COONIEM		
THE SIGH	TED VESSEL, W	AS A REFERENCE TO TH	E DESOTO PATROL		
RAFTER		RELEASIN	6 OFFICER	RELEASED AT (ZULU)	
D. C. 14	NG/Lt Col/ChB	205/5174s DRIMAR (C. LANG/Lt Col/Ch B2Ø5	122000 Z	
OCUMENT I	ARRING	APP PARTIE	or many no octyon supp	1 of 2	
				AGO NR.	
REFERS TO	MESSAGE	SEGURIT	VCLASSIFICATION	Ø9Ø17/12	
30				122Ø2ØZ	
GI		_			
TG		CECDE	T KIMBO 	Į.	

SUSPENSE

NSA FORM N2288 REV AUG 63 (Supersedes N2288 REV JUN 61 to be used until exhausted)	SECRET	LASSIFICATION	COPY NR.
CTION PRECEDENCE	INFO PRECEDENCE	SPECIAL H NOLING	
AOM	DA*	ſĒ:	DISTRIBUTION
'O:			
VESSELS AS OPPOSED TO	O ANY/ALL OTHER		
VESSELS ON WHICH SIG	HTING REPORTS ARE ROUT	INELY PASSED AND	
interce (TED.			
2. STATIONS/PROCESS	ING CENTERS WITH TIMEL	Y NEED FOR THE	
INFORMATION ARE:	DIRNSA. US	N-27, USN-27J,	
- USA-32,	ALTHO AT LEAST H	-	
	FERRED, REGULAR POSITI		
	•		NSA25X3
LONGER TIME INTERVAL	NSA25X6		
TOO BURDENSOME OR OT	HERWISE NOT POSSIBLE.		
3. IF YOU CONCUR, R	EQUEST NECESSARY ACTIO	N TO PROVIDE	
COMMENCING WITH ARRI	VAL AT BEGINNING OF TR	ACK ON 15 SEP.	
	equests CINCPAC to arr DeSoto Patrol vessels		
			ı
PRAFTER	RELEASIN	G OFFICER	RELEASED AT (EULU)
DRAFTER	RELEASIN	G OFFICER	PAGE PAGE

Ø9Ø17/12 REFERS TO MESSAGE SECURITY CLASSIFICATION 30 ΧGI SECRET KIMBO DTG

(Supersede:	N2288 REV AUG 63 a N2288 REV JUN 61 until exhausted)	T	OP SECRET	COPY NR.
	RECEDENCE	INFO PRECEDENCE	SPECIAL HANDLING	
	BITT	ROUTINE	HANDLE VIA COMINT	CHANNELS ONLY
FROM	DIRNSA		DATE: 13 SEPTEMBER 1964	ADP PØ5
TO:		· · · · · · · · · · · · · · · · · · ·		PØ4
	JSA-32	USM-626 USM-626J	•	P2 P21
		030-0209	·	P212
				P214
				B NSA25X3
	USA-57			B22 NSA25X
Г	USM-9			B23 B26
L	15			ADNSG
INFO:	PACSCRYRGN	SUSLO (M) NSAPAC REP	VIETNAM (CX	ASALNGP OP-922Y1
		NOAT AU TEEF	· Latiner y	AUSLO
	NSAPAC REP	YYAV		DRF
1 0 P	SECRET/	COMINT CHANNELS	•	P.L. 86-36
B2Ø5/	31 0- 64			
SUBJ:	15-18 SEPT	DESOTO PATROL IN	GULF OF TONKIN	
OLLO	WING ALTERS 1	TRACK INDICATED I	N MY P214/Ø353/112117Z:	
PATRO	T WILL BE CON	DUCTED IAW FOLLO	WING ITINERARY (TRACK AS	
STATE	D IN P214/Ø35	3 EXCEPT FOR POI	NTS GOLF AND HOTEL WHICH WILL	
not b	E USED):			
(1)	D DA! - 15 SE	EPT: COMMENCE PA	TROL. PATROL BETWEEN POINTS	Alfa,
BRAVO	, CHARLIE AND	DELTA.		
			EN POINTS DELTA, ECHO AND FOX	
(3)	D DAY PLUS TW	O: PATROL BETWE	EN POINTS DELTA, CHARLIE, BRA	VO
DRAFTER	₹		RELEASING OFFICER	RELEASED AT (ZULU)
D. C.	LANG, LTCOL,	5174S	D. C. LANG, LTCOL USAF/CHB2Ø5	131155 PAGE PAGE
DOCUMEN	T MARKING		, , , , , , , , , , , , , , , , , , , ,	1 of 2
				AGI NR.
				AGO NR.
REFERS	TO MESSAGE		SECURITY CLASSIFICATION	Ø9ØØ7/13
6 ,0	-			1312032
AGI		HANDLE V	IA COMINT CHANNELS ONLY	
DTG			FOP SECRET	

(uncrassified until filled)

NSA FORM N2288 REV AUG 63 (Superandes N2288 REV JUN 61 to be used until exhausted)

TOP SECRET

COPY NR.

DISTRIBUTION

ACTION PRECEDENCE

INFO PRECEDENCE

PECIAL HANDLING

PEDM

DATE

TO:

AND ALFA, WITHDRAW FROM GULF OF TONKIN AND TERMINATE PATROL.

PATROL IS TO BE ADJUSTED AT THE DISCRETION OF THE

PATROL COMMANDER IN ORDER TO EFFECT PATROL AS DESCRIBED ABOVE AND

YET ALLOW FOR MAXIMUM FLEXIBILITY TIMEWISE TOWARDS MAXIMUM ALL

SOURCE INTELLIGENCE COLLECTION.

M/R: Provides information needed by field stations and processing canters regarding track to be used by Gulf of Tonkin Desoto Patrol which is to commence on 15 September Saigon Time.

DRAFTER	RELEASING OFFICER	RELEASED AT (ZULU)
		2
		PAGE PAGES
DOCUMENT MARKING		2 or 2
		AGI NR.
		AGO NR.
		Ø9ØØ7/13
REFERS TO MESSAGE	SECURITY CLASSIFICATION	576
•		
AGI	HANDLE VIA COMINT CHANNELS ONLY	1
DTG	TOP SECRET	
SUSPENSE	I OI OLONGI	

ZSL DESPS139U253Ø

RUEPCR

DE RUEPCR Ø65 13/184ØZ

Z 131836Z ZFF3

FM JCS

TO RUHPA/CINCPAC

INFO ZEM/CNO

RUHPB/CINCPACFLT

RUATUL/COMSEVENTHFLT

RUEHCR/AMEMB SAIGON

RUEMCR/CTF 77

CUMCCR/CTG 77.6

RWEWCR/COMDESDIV P2

RUECCR/USS MORTON

RUECCR/USS RICHARD S EDWARDS

BT

TOPSECRET JCS 8609 CHAIRMAN SENDS

SUBJECT: DESOTO PATROL

REFERENCE: 8518-64 DTG 10/2339Z SEP (NOTAL)

- 1. AS RESULT OF HIGH LEVEL WASHINGTON CONFERENCE ON SITUATION SVN, IT IS DESIRED THAT CAPABILITY TO POST-PONE SCHEDULED DESOTO PATROL BE ESTABLISHED. DECISION TO PROCEED OR POSTPONE WILL BE TAKEN IN WASHINGTON BY 1800 HOURS EASTERN DAYLIGHT TIME 14 SEPTEMBER.
- 2. REQUEST YOU ESTABLISH POSITIVE CONTROL AND ADVISE LATEST TIME YOU MUST HAVE DECISION IN ORDER FOR PATROL TO WITHDRAW PRIOR TO REACHING POINT ALPHA. CP-3

 BT

TOP SECRET

DE YHLANA 14/0625Z SEP

P 140623Z

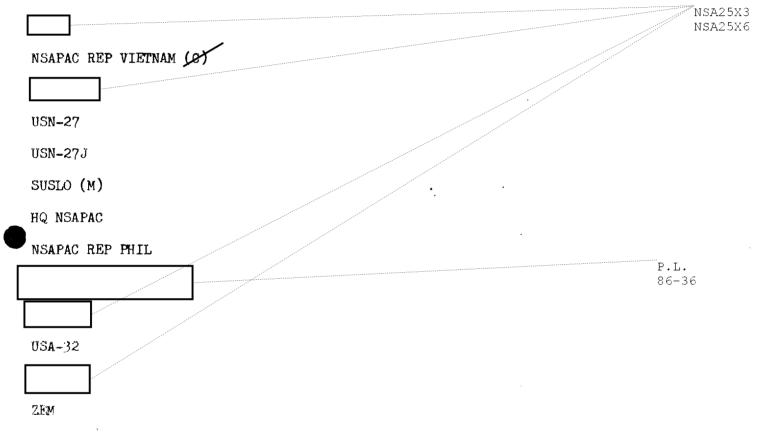
ZKZK PP SOA DE

FM CINCPAC

TO DIRNSA

CINCPACFLT

INFO DIRNAVSECGRUPAC



- SECRET KIMBO DESOTO PATROL GULF OF TONKIN
- A. DIRNSA B2Ø5/Ø6-64 DTG 122Ø2ØZ
- 1. REF A SUGGESTED DESOTO PATROL MAKE HOURLY POSIT REPORTS

 IF POSSIBLE IN ORDER RELATE THEM WITH COMMUNIST SIGHTING REPORTS

 AND INDICATED INTENTIONS TO COUNTER SIGHTED VESSEL.
- 2. DESOTO PATROL WILL OPERATE UNDER EMCON CONDITIONS DURING
 SOME THASES OF PATROL NEGATING TRANSMISSION POSIT REPORTS DURING
 THESE PERIODS.

NSA25X3

3. DESOTO PATROL UNITS EMBARKED COMINT CAPABILITY PERMITS
RECEIPT OR VARIOUS SIGHTING REPORTS AND NVN INTENTIONS.
BASED CT THIS WOULD APPEAR THAT INFO DESIRED BY REF A COULD BE
FULFILLED AS FOLLOWS:
A. DESOTO PATROL UNIT RECEIVES NVI SIGHTING REPORTS
AND EQUATES THEM WITH HER POSIT.
B. IF SIGHTING REPORT AND RELATED ENEMY INTENTION TO
COUNTER MSG JIBES WITH DESOTO PATROL POSIT, DESOTO UNIT
WILL BREAK EMCON AND GIVE POSIT, COURSE, AND SPEED WITH
TIME TO ALCON PATRICULARLY ADDEES PROVIDING SIGINT SUPPORT.
C. IF SIGHTING REPORTS AND/OR NVN INTENTION TO
COUNTER MSGS DO NOT JIBE WITH DESOTO PATROL SHIP POSIT DESOTO
UNIT WILL REMAIN SILENT. FROM THIS SILENCE INTERESTED ADDRES
CAN DEDUCE THAT SIGHTING REPORT AND/OR NVN INTENTION
TO COUNTER DO NOT EQUATE WITH DESOTO.
D. WHENEVER DESOSO UNIT IS REQUIRED TO TRANSMIT SHE WILL
INCLUDE HER POSIT, COURSE, SPEED, AND TIME.
4. BELIEVE PROCEDURE OUTLINED IN PARA WILL MEET REQUIREMENT
IN REF A.
5. FOR CINCPACFLT. REQUEST DESOTO UNIT CARRY OUT INTENT OF PARA

ABOVE.

TOP SECRET

DE RUEPCR Ø96 14/1955Z

Z 141952Z ZFF6

FM JCS

TO RUHPA/CINCPAC

INFO ZEN/CNO

RUHPB/CINCPACFLT

RUMSMA/COMUSMACV

RUATZL/COMSEVENTHFLT

RUEPCR/DIRNSA

RUEPIA/CIA

RUEHCR/AMEMB SAIGON

RUMFUI/CTG 77

RUMGCR/CTG 77.6

RUMGCR/COMDESDIV 52

RUMGCR/USS MORTON

RUMGCR/USS RICHARD S. EDWARDS

RUEPWW/WHITE HOUSE

ZEN/SECDEF

RUEHCR/STATE DEPT

BT

TOPSECRET JCS 8625 JCS SENDS.

SUBJECT: DESOTO PATROL (0) REF: JCS 86Ø9 DTG 131836Z

DECISION IS TO PROCEED WITH EXECUTION OF DESOTO PATROL,
HOWEVER, YOU ARE AUTHORIZED DELAY EXECUTION OF PATROL UP
TO 24 HOURS. REQUEST YOU ADVISE JCS IF LONGER DELAY IS

REQUIRED AND WHEN PATROL COMMENCES. GP3.

BT

TOP SECRET

SECRET

DE RUEPCB 130 15/1855Z

0 151854Z

FM JCS

INFO RUEPWW/WHITE HOUSE

RUEPCR/NSA

RUEHCR/STATE

RUEPIA/CIA

0 151155Z

FM CTU 77.6.6

TO AIG 181

ZEN/CTF 77

ZEN/CTG 77.6

INFO ZEN/TU 77.6.6

ZEN/CTF 76

RUWDAF/MOPHOTO PAC

RUMSMA/COMUSMACV

ZEN/NAVCOMMSTA PHIL

RUMJIR/AMEMB SAIGON

BT

SECRET

DESOTO PATROL OPSUM (8)

- A. JCS 141952Z
- B. CINCPACFLT 132311Z
- C. COMSEVENTHFLT 120633Z
- 1. 1520000 POSIT 16-55N 108-23E. BOTH SHIPS FUELED BY CTG 77.6

 AND NOW HAVE 94 PER CENT ON BOARD. WEATHER AND SEA CONDITIONS

 MUCH IMPROVED.

SECRET

SECRET

2.	INTEND	SET	EMCON	AT	1524ØØН	EXCEPT	FOR	AND	SURFAC	E	 NSA25X3
RADA	AR NAVIO	GATI	ONAL ST	WEPS	5.						
PAGI	E 2 RUM	FCR 1	в se	C I	t E T						

3. UNITED CROSS LAT 17-ØØN AT 16Ø6ØØH AND COMMENCE ASSIGNED PATROL AT 16Ø74ØH IN CONSONANCE WITH REFS ALFA, BRAVO, CHARLIE.

-- OP-3--

BT

SUSPENSE

SUSPENSE

NSA FORM N2288 REV AUG 63 (Supersedes N2288 REV JUN 61 to be used until exhausted)	SECRE	T KIMBO	COPY NR.
ACTION PRECEDENCE	INFO PRECEDENCE	SPECIAL H. MOLING	
	0	PATE:	DISTRIBUTION
TO: 2. WHEN THE INSTALLA	TON OF SURFACE RAD	AR WAS BEING PLANNED IT	SEEMS THAT
			H VIETNAMESE
THE MILEAGE OF THE CO			
BORDER WAS DIVIDED BY	THE RELIABLE EFFECT	TIVE RANGE OF THE SURFAC	E RADAR
TO BE ERECTED. THIS	IS APPARENTLY CONFIR	RMED FROM THE DISTANCES	BETWEEN
KNOWN LOCATIONS OF TH	E SURFACE RADAR, VI	Z., THE DISTANCE BETWEEN	
VINH SON AND A SITE 1	N THE VICINITY OF CA	APE ST ANNE IS 70 MILES,	AND
FROM THIS SITE TO MY	DUC IS 70 MILES, FRO	OM MY DUC TO DO SON PENI	NSULA NSA25X3
IS 70 MILES WITH EACH	STATION OVERLAPPING	G THE ONE ON EITHER SIDE	or /
IT. THE RELIABLE EFF	ECTIVE RANGE FOR THE	IS TYPE OF RADAR IS APPRO	OXIMATELY
35 MILES. THE DISTAN	ICE FROM VINH SON TO	THE 17TH PARALLEL IS 70	MILES
BUT A SURFACE RADAR I	S NOT IN THIS AREA 1	EVEN THOUGH THE PATTERN (OF
- .NOWN SURFACE RADAR S	STATION SITES SUGGEST	I'S THAT ONE SHOULD BE LO	CATED
		HERE MAY HAVE BEEN LEFT	
			Y Y
	·	NERABILITY TO ATTACK FROM	/1
	·	NOTHING IS KNOWN ABOUT	1
NORTH VIETNAMESE SURF	'ACE RADAR	·	ľ l
MOST INTERESTED IN CO	LLECTION OF ANY EMIS	SSIONS FROM ISLE DU KERS	AINT
21-22N 1Ø7-57E AND PE	RHAPS THE ISLAND OF	KAOTO 21-Ø1N 107-50E AND	D
DRAFTER	RELEAS	ING OFFICER	RELEASED AT (ZULU)
DOCUMENT MARKING			PAGE PAGES
			AGINR.
			AGO NR.
REFERS TO MESSAGE	SECURI	TY CLASSIFICATION	Ø82/15
30			
AGI DTG	SECRI	ET KIMBO	

NSA FORM N2288 REV AUG 63 (Supersedes N2288 REV JUN 61 to be used until exhausted)	SECRE	T KIMBO	COPY NR.
ACTION PRECEDENCE	INFO PRECEDENCE	SPECIAL H. UNDLING	
ROM₁		PATE:	DISTRIBUTION
TO:			
Shapak wan 20-57n 10	7 –4 6E.		
3. THERE ARE ADDITION	ONAL RADAR SITES OTH	ER THAN THOSE LISTED WHICH	H ARE
70 MILES APART, AND I	BECAUSE OF LAND MASS	ES BLOCKING THE LINE OF S	IGHT
A SUSPECTED SITE ON I	LONG CHAU (ISLE NORW	AY) IS LOGICAL BECAUSE TH	E
RADAR LINE OF SIGHT 1	from do son penínsul	A IS BLOCKED BY LAND FOR	SOME
SHIPS ENTERING HA LOI	NG BAY.		
		W VISUAL SIGHTING COPS BU	r there do
	•	ATION BY THE NORTH VIETNA	
FOLLOWING ARE TWO PRI	EVIOUSLY UNREPORTED	SURFACE RADAR LOCATIONS A	LONG
WITH THEIR TRANSMITT	ING CALLS:		
SOG1 POSSIBLY ON	N DO SON PENINSULA	2Ø-41N 1Ø6-47E	
ZSLH POSSIBLY OF	N ISLE NORWAY	2Ø-37N 1Ø7 - 1ØE	
5.			
			NSA25x
THE COPS TRA	ACK THEIR OWN PATROL	AND TORPEDO BOATS AS WELL	L A\$
ENEMY SHIPS. IT CAN	BE DETERMINED FROM	THE MESSAGES HOW MAY BOATS	S
	•		
DRAFTER	RELEAS	ING OFFICER	RELEASED AT (ZULU)
			Z

DRAFTER	(RELEASING OFFICER	RELEASED AT (ZULU)
	ALLENING OFFICER	2
		PAGE PAGE
OCCUMENT MARKING		3 0 4
		AGI NR.
		AGO NR.
		Ø82/15
REFERS TO MESSAGE	SECURITY CLASSIFICATION	ъта.
50		
NG!		
OTG .	SECRET KIMBO	
tiienruer !	OFOUR LIMIDO	l

NSA FORM N2288 REV AUG 63 (Supersedes N2288 REV JUN 61 to be used until exhausted)

SECRET KIMBO

COPY NR.

DISTRIBUTION

ACTION PRECEDENCE

INFO PRECEDENCE

SPECIAL H. INDLING

- ROM:

DATE:

TOt

ARE IN A GIVEN TARGET SIGHTING AND IF THE QUANTITY OF PATROL BOATS EXCEEDS THAT WHICH MIGHT BE CONSIDERED AS A ROUTINE SHADOWING OPERATION IT MAY INDICATE AN IMMINENT ATTACK. PRIOR TO THE ATTACK ON 2 AUGUST TRACKING MESSAGES GIVING THE MADDOX'S POSITION WERE IDENTIFIED WITH A DINOME OF 62 IN THE A2AB POSITION, THE DRV PT BOATS WERE IDENTIFIED WITH 58 AS A2AB, A GENERAL CATEGORIZATION OF NON WARSHIPS WAS IDENTIFIED WITH \$\phi\phi\$ AS A2AB

M/R: Support to forthcoming DeSoto Patrol. Priority precedence employed due to need for timeliness in receipt of this information.

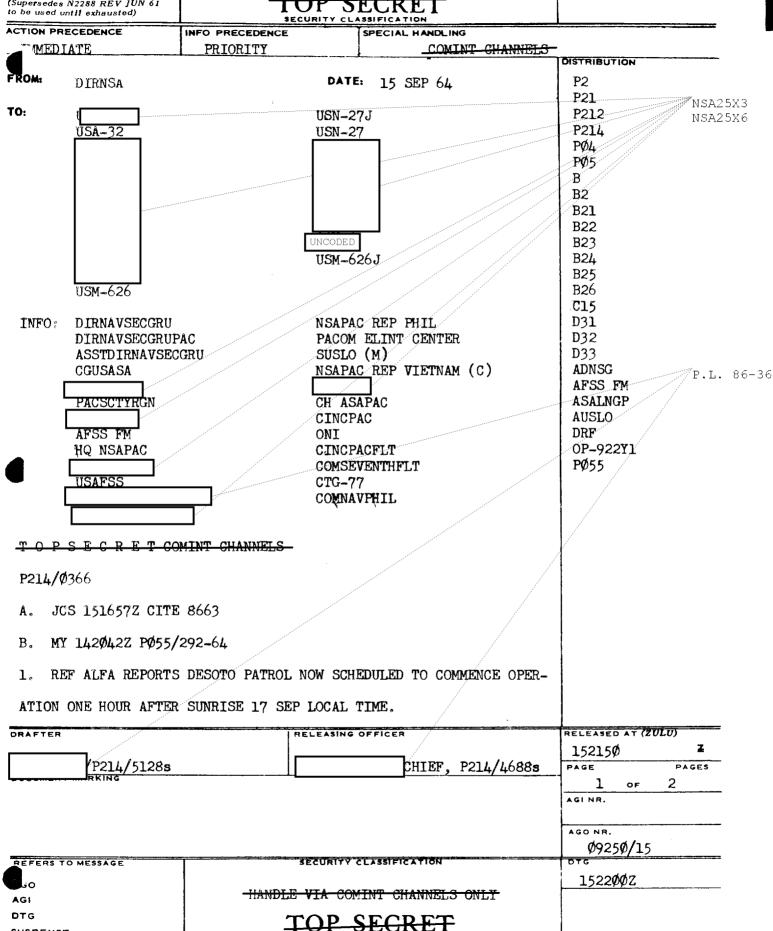
DRAFTER	RELEASING OFFICER	RELEASED AT (2	7
DOCUMENT MARKING		PAGE	PAGES
DOCUMENT MARKING		4 OF	4
		AGO NR.	
REFERS TO MESSAGE	SECURITY CLASSIFICATION	l l	2/15
GO	ageoniii egasarieniin	576.	
AG!			
DTG SUSPENSE	-SECRET KIMBO	j	

NS	A	FORM	N221	8 B	REV	AUG	63
(St	<i>ipe</i>	rsede	s N22	88	REV	JUN	61
to	bө	used	unt i1	e xł	aust	ed)	

SUSPENSE

TOP SECRET

COPY NR.



(uncrassified until filled)

NSA FORM N2288 REV AUG 63 (Supersedes N2288 REV JUN 61 to be used until exhausted)		TOP	SECRET	COPY NR.
ACTION PRECEDENCE		INFO PRECEDENCE	SPECIAL HANDLING	
FROM		1	DATE:	DISTRIBUTION
TO:				
2. PATROL WI	TLL BE CO	ONDUCTED ACCORDING	TO THE FOLLOWING SCHED	ULE:
	ARRIVE	DEPART		
POINT A	162348	Z		
POINT D		17 ¢ 95 7 Z		
Point D	172344	Z		
POINT F		18 ¢ 955Z		
POINT D	182344			
POINT A		19Ø949Z		
DRAFTER		RELEA	SING OFFICER	RELEASED AT (ZULU)
DOCUMENT MARKING				PAGE PAGES
				2 OF 2
				AGO NR.
REFERS TO MESSAGE		SECUE	RITY CLASSIFICATION	25Ø/15

REFERS TO MESSAGE

30

AGI

DTG

SUSPENSE

HANDLE VIA COMINT CHANNELS ONLY

TOP SECRET

NSA FORM N2288 REV AUG 63 (Supersedes N2288 REV JUN 61 to be used until exhausted)		T KIMBO	COPY NR.
ACTION PRECEDENCE ROUTINE	INFO PRECEDENCE ROUTINE	SPECIAL H INDLING NONE	
	HOULINE	INOINE	DISTRIBUTION
ROM: DIRNSA	DA	ATE: 16 SEPT 64	P2 P21
TO: USN-467P			P214
			PØ4 NSA25
INFO: DIRNAVSECGRU		ASAPAC	P05 B
DIRNAVSECGRU	PE	and the second s	B2 B21
ASSTDIRNAVSEONSAPAC REP V	CGRU (COURIER) IETNAM (C) USI	N-27	B22
HO MSAPAC	USI	N=27J	B23
NSAPAC REP P		A-32	B24 B25
WORLAG REP P		A-57	B26
		\mathbf{K}	B27 ADNSG
SUSLO (M)	L USM-		AFSS FM
USAFSS	USI	M-626	ASALNGP ADP
PACSCTYRGN AFSS FM (COU		M-626J	AUSLO
·	<u> </u>		DRF P215
SECRET KIMBO			1 617
P214/Ø371			×
SEPTEMBER DESOTO PA	TROL		
		ATT TRIMEDOEDIN PERCE	
r ORWARDING/EVALUATI	ON INSTRUCTIONS. FLAG	ALL INTERCEPT DESOTO.	P.L. 86-36
A. MM DISTRIBUTION	•		1.11. 00-30
(1) UNCODED COPIE	S 1 AND 2 TO NSA, ATTN	: B22.	
			A
	3 TOUNCODED		
COPY	4 TO UNCODED		
COPY	5 TO USN-27.		
RETAI	N REMAINDER.		
		10 0001000	
DRAFTER	RELEASI	NG OFFICER	RELEASED AT (ZULU)
P214, 4687	8	CH., P214, 4688s	PAGE PAGES
MAKKING			1 of 4
			450 NR.
REFERS TO MESSAGE	SECURIT	V CLASSIFICATION	Ø9Ø78/16
so N			161 7ø 2Z
(GI)	_		
TG N Uspense E	SECRE	T KIMBO	

NSA FORM N2288 REV AUG 63 (Supersedes N2288 REV JUN 61 to be used until exhausted)	SECRE	T KIMBO	COPY NR.
ACTION PRECEDENCE	INFO PRECEDENCE	SPECIAL H INDLING	
ROM:	D	ATE:	DISTRIBUTION
ΓO:	_		
(2) WH: COPIES 1 AND	2 TO NSA, ATTN: B26	,) _a	
COPY 3 TO US	M-626J		
COPI 4 TO US	M-9		NSA25
COPY 5 (VHS/	n) to usn-27		
	and the second		
COPT 6 TO US	N-414		* /
B. R/T MULTICHANNEL	new construction and the construction of the c		
(1) ALL TAP			
(2) VH: ALL	TO USM-626J,		4
`	L TO PACOM ELINT CEN		
		, REQUEST ANY ELECTRICAL	
1		LU LIMA ALFA, ALFA OSCAR	
HOTEL AND HOTEL INDIA		DIE ALIK ALIK, ALIKA OOORK	
E. EVALUATION INSTRU		T TANDED OF THE	
· ·	QUEST YOU PROCESS AI		
		ALUATION ELECTRICALLY TO	
-		ON TRANSCRIBING, FORWARD 2	
COPIES OF TRANSCRIPTS	TO DIRNSA, ATTN: I	322, ONE COPY TRANSCRIPT TO	
PRAFTER		NG OFFICER	RELEASED AT (ZULU)
	RELEASI		2
OCUMENT MARKING			PAGE PAGES 2 OF 4
			AGI NR.
			AGO NR.

REFERS TO MESSAGE

JO

AGI

DTG

SUSPENSE

SECURITY CLASSIFICATION

BYG

COPY NR.

ACTION PRECEDENCE

INFO PRECEDENCE

SPECIAL H. WIDLING

		DISTRIBUTION
. ROM:	DATE:	
TO:		
(2) FOR USM-626J/USA	-32. UPON COMPLETION TRANSCRIBING, FORWARD	
GIST ELECTRICALLY AND	HARD COPIES OF TRANSCRIPTS TO DIRNSA, ATTN:	
B26; ONE COPY TO	ONE COPY TO USM-9; ONE COPY VHN/S TO	NSA25X3
USN-27; ONE COPY VHA/	T/V/Z TO USA-57. HOLD TAPES MINIMUM 90 DAYS	NSA25X6
BEFORE ERASURE.		
(3) FOR USM-626J: R.	EQUEST YOU PROVIDE EVALUATION VHM INTERCEPT	AS AS
	IBLE AFTER RECEIPT AND FORWARD ELECTRICALLY	A
	6 AND NSAPAC REP VIETNAM (C).	*
	UEST YOU PROVIDE EVALUATION VHA/T/V/Z INTERC	EPT
	OSSIBLE AFTER RECEIPT AND FORWARD ELECTRICAL	
	B26 AND NSAPAC REP VIETNAM (C).	
(5) FOR USN-27: REQ	UEST YOU PROVIDE EVALUATION VHN/S INTERCEPT	AS
EXPEDITIOUSLY AS POSS	IBLE AFTER RECEIPT AND FORWARD ELECTRICALLY	ro
DIRNSA, ATTN: P21, B2	6 AND NSAPAC REP VIETNAM (C).	
(6) FOR PACOM ELINT	CENTER: REQUEST EVALUATION DESOTO PATROL TAI	(E
UPON COMPLETION ANALY		
nsapac rep vietnam 🕊		'
DRAFTER	RELEASING OFFICER	RELEASED AT (SULU)
DOCUMENT MARKING		PAGE PAGES
		AGI NR.
		78/16
REFERS TO MESSAGE	SECURITY CLASSIFICATION	DT6.
~ 30	,	
AGI DTG	SECRET KIMBO	
SUSPENSE	SECRET KINIDO	

(confidential HVCCO until filled) NSA FORM N2288 REV AUG 63 (Supersedes N2288 REV JUN 61 to be used until exhausted) COPY NR. ACTION PRECEDENCE INFO PRECEDENCE SPECIAL H INDLING DISTRIBUTION DATE: TO: (7) FOR DIRNAVSECGRUPAC: REQUEST DIRNSA (P21, B22 AND B26) BE PROVIDED A COPY OF NAVSECGRUDET SIGINT OPERATIONS REPORT UPON COMPLETION OF PATROL P.L. 86-36 P215 B2Ø4 CONCUR: Tll (DDI's only) ADNSG SHOWN TO: This message provides forwarding and evaluation instruction for September DESOTO Patrol to units concerned. DRAFTER RELEASING OFFICER RELEASED AT (ZULU) PAGES PAGE DOCUMENT MARKING AGI NR.

78/16

REFERS TO MESSAGE

SECURITY CLASSIFICATION

DTG

AGI

DTG

SUSPENSE

(Supersede	N N2288 REV AUG 63 ss N2288 REV JUN 61 until exhausted)		ET KIMBO	COPY NR.
	recedence ORITY	INFO PRECEDENCE PRIORITY	SPECIAL H. INDLING	
YOM:	DIRNSA		DATE: 16 SEPTEMBER 1964	DISTRIBUTION
ro:	USN-467P			B2 B22
INFO:	USN-27 USN-27J USM-626J			B26 PØ4 PØ5 NSA2
	HQ NSAPAC NSAPAC REP PH NSAPAC REP VII DIRNAVSECGRUP	ETNAM (C)		
S B C -	R E T KIMBO			
B261 / 5	- 64\$/64			
SUBJ:	DESOTO SUPPOR'	Tr.		
				P.I 86-
COMEN	/B2Ø3/5214		CH/B261/5158s	161735 Z PAGE PAGES 1 of 3
			*	AGI NR.
FFFD4 T	O MESSAGE		RITY CLASSIFICATION	Ø9117/16
		SECUR	COLASSIFICATION	16181ØZ
so N	0	1		

(Supersedes N2288 REV JUN 61 to be used until exhausted)	SECR	COPY NR.	
ACTION PRECEDENCE	INFO PRECEDENCE	SPECIAL H. INDLING	
			DISTRIBUTION
⁴ ROM:		DATE:	
'O _t			big 7 O F v O
			NSA25X3
AFTER		SING OFFICER	RELEASED AT (ZULU)
	RELEA	SING OFFICER	
		SING OFFICER	PAGE PAG 2 OF 3
		SING OFFICER	PAGE PAG
		SING OFFICER	PAGE PAG 2 OF 3 AGI NR.
CUMENT MARKING			PAGE PAG 2 OF 3 AGI NR. AGO NR. 117/16
CUMENT MARKING		SING OFFICER	PAGE PAG 2 OF 3 AGI NR.
COMENT MARKING EFERS TO MESSAGE 30 G1			PAGE PAGE 2 OF 3 AGI NR. AGO NR. 117/16

NSA FORM N2288 REV AUG 63 (Supersedes N2288 REV JUN 61 to be used until exhausted)	SECRET	_KIMBO	COPY NR.
ACTION PRECEDENCE	SECURITY CL	ASSIFICATION SPECIAL H. NOLING	
⁴ ROM:	DATI	F.	DISTRIBUTION
		-	
្រែ: 			
REQ YOU INCLU	DE DATE-TIMES IN YOUR E	LINT REPORT WHEN RAI	OAR
	NTERCEPTED AND TIME OF		NSA25X
SIGNALS WERE FIRST I	NIERCEPIED AND TIME OF	SHUTDOWN. THIS INFO	MMATION
WILL FACILITATE THE	PLACEMENT OF PRESENTLY	UNLOCATED NAVAL SURF	ACE
RADAR SITES			
W/D: Funnishes time	In support to support D		
	ly support to current D due to imminent commenc		ity
	e = e		
RAFTER	RELEASING	OFFICER	RELEASED AT (ZULU)
	· ·		2
			· · · · · · · · · · · · · · · · · · ·
OCUMENT MARKING			PAGE PAGES
OCUMENT MARKING			PAGE PAGES 3 OF 3 AGI NR.
OCUMENT MARKING	1		3 of 3
OCUMENT MARKING	<u> </u>		3 of 3 AGI NR. AGO NR.
REFERS TO MESSAGE	SECURITY	LASSIFICATION	3 of 3
	SECURITY C	LASSIFIC ATION	3 of 3 AGI NR. AGO NR. 117/16

SUSPENSE

NSA FORM N2288 REV AUG 63 (Supersedes N2288 REV JUN 61 to be used until exhausted)	SECRE	T KIMBO	COPY NR.
ACTION PRECEDENCE	INFO PRECEDENCE	SPECIAL H INDLING	
PRIORITY	PRIORITY .	NONE	DISTRIBUTION
ROM: DIRNSA	D	DATE: 16 SEPT 64	P2 P21
TO: USA-32 USN-467P USA-37			P21 P214 B2 B22 NSA25
INFO:	DIRNAVSECGRUPAC		AFSS FM NSA25 ADNSG
PACSCTYRGN S E C R E T KIMBO			
S E C R E T KIMBO DESOTO SUPPORT	, and the second		
P214/Ø376 (USA-37 PA)	ASS TO FOR ACT	rion)	*/
RECENT VHF INTERCEPT		TORPEDO BOATS	
USING USING			
		MONTERO TOTAL	c
·		MONITOR THESE FREQUENCIES	io
DURING FORTHCOMING DI	DESOTO PATROL FOR POSS	SIBLE NAVAL	
		· · · · · · · · · · · · · · · · · · ·	
ACTIVITY			
,			
SHOWN THE			n in the state of
SHOWN TO: AFSS FM, ADNSG,			P.L. 86-36
´ L			4/
M/R. This message pr	rovides appropriate i	field stations with furth	er
technical support for in the Gulf of Tonkin	or the DESOTO Patrol b n. No concurrence ne	beginning on 17 September ecessary. Submitted by	A
B2Ø5		, James of Dy	
		•	
DRAFTER	RELEASI	SING OFFICER	RELEASED AT (ZULU)
		/ <u>~</u>	16191Ø Z
P214/4687s		Ch., P214/4688s	PAGE PAGES
			1 of 1
			AGO NR. Ø9178/16
REFERS TO MESSAGE	SECURÎ	ITY CLASSIFICATION	БТС
			1619172
IN .	1		
GI () TG N	-0505	ET KIMBO	A 4 / A / B

ZZ	P.L.	86-36
DE 17 17/Ø3152 SEP		
R 17Ø315Z		
FM USN-27J		
TO QUEBEC ONE/CHARLIE		
AFSSO SAC		
AFSSO CONAD		
YAFSSO TAC		20
COMNAVFORJAPAN		
/USN 467P		
COMNAVPHIL		
COMTAIWANDEFCOM/US		
CTG 77		
ZEM		
SECRETKIMBO		
DESOTO SUPPORT		

2/Q1/VHN/RØ7-64 RPT 2/Q1/VHN/RØ7-64. ST 22Ø SPOT REPORT POSS ALERT OF DRV NAVAL FORCES

MESSAGES PASSED BY NORTHERN FLEET ACTY POSS BAI CHAY TO ALL STATIONS AND SHIPS FROM U/I ENTITY/PERSONALITY INTERCEPTED 170212Z, ALERTED AGAINST SHORELINE PROVOCATION AND CAUTIONED AGAINST ENEMY ATTACH BY AIR OR SEA.

Supersede	A N2288 REV AUG 63 es N2288 REV JUN 61 until exhausted)		SECRET	-	COPY NR.
CTION P	RECEDENCE	INFO PRECEDENCE	SPECIAL	HANDLING	
1MM!	EDIATE	NONE		NONE	DISTRIBUTION
ROM:	USN-27		DATE: 17-SE		1
O:	DIRNSA	//ADVANCE CO	PY TO SNOO//	INFO); B
					B23
	<u> </u>				B26 NSA2
	USA-32				PØ4
	USA-57				PØ5 PØ55
a ila dan a	COLDINA COLD / /				P2
TROM:	CTU 77.6.6				DRF
ro:	A1G 181				
	CTF 77 CTG 77,6				
era sare ar					
INFO	CTU 77.6.6 CTF 76				
	MOPHOTOUPAC				
	COMUSMACV	T-9			
	NAVCOMMSTA PH	111.			
: F C	R-E-P-				
	-				
3010	PATROL OPSUM	(S)			
. cc	MSEVENTHFLT 12	Ø633 Z			
CC	MMENCED PATROI	. IN ACCORD PER	A. PASSED THRO	IICU DOTNIM ATEA	
		IN ACCOUNT ILLY	A, IAODED IIIIO	OGH TOTAL ALFA	
7 0 736	ъН.				
p.					
.23 NO	OTE: DTG 12Ø63	3Z IS NOT LOCAT	ED L23 OR T1		
RAFTE	R		RELEASING OFFICER		RELEASED AT (ZULU)
					2
EM/CA	E/ 17-2-27				PAGE PAGES
					AGINR.
	DOW	NGRADED AT 12 Y	EAR INTERVALS;	NOT -	55641
	<u> Tua</u>	OMATICALLY DECL	ASSIFIED.		AGO NR.
EFERS	TO MESSAGE		SECURITY CLASSIFIC	AYION	DTG
°					17Ø336Z
ĀGI Dtg			-SECRE	r	
SUSPENS	¢F	1	SECKE	Ļ	

•
DE
ZKZK ZZ HHA NRL DE
Z 17Ø515Z ZYH
FM USN 27J
TO QUEBEC NE/CHARLIE
AFSSO SAC
AFSSO CONAD
AFSSO TAC
COMNAVFOR JAPAN
/USN 467P
COMN PHIL
COMTAIWANDEFCOM/US
CTF 77
ZEM
S E C R E T KIMBO
DESOTO SUPPORT
2/Q1/VHN/R1Ø-64 RPT 2/Q1/VHN/R1Ø-64 ST22Ø
FOLLOWUP NR Ø2 TO 2/Q1/VHN/RØ7-64, SPOT REPORT DTG 17Ø315Z
POSS ALERT OF DRV NAVAL FORCES
1. BADLY GARBLED MSG PASSED BY PORT GIANH AT 170403Z TO
SWATOW PGM-259 AND DET 2 (SOUTHERN FLEET ENTITIES) MAKES
REFERENCES TO:
OTE DIRECTION 99 ((DEGREES)) UNOTE OTE SPEED 18 UNOTE OTE

SECRET KIMBO

ALERT RANK 1 UNQTE, QTE THAN LE (U/I, UNLOCATED) TO MOBILIZE AND

WAIT IN THE AREA UNQTE.

A MSG INTERCEPTED 170420Z TO NORTHERN FLEET SWATOW PGM, POSS
T-142, FROM NORTHERN FLEET ACTY, PBNSHZR CHAZ MYMZTVTFD QTE
AQIT IN AREA, CAMOUFLAGE AND MUCFLNRE.I,153. ADDTL GARBLED EXTRACTS
AS FOLLOWS: THE ENEMY HAS ((1GRU)) PROVOKED LF ATTACK US BY SEA
AND AIR. ((1GRU)) DURING 17 AND 18 SEP

Ø722Z 17 SEP 64

NR 29 CK 62 17 SEP 1355G

TO SUB-UNIT 2, 253, (2grG), 259. AT PRESENT THERE ARE TWO DESTROYERS AT A DISTANCE OF 25 NAUTICAL MILES GOING VERY SLOW XGM HAVE 1 AIRCRAFT CARRIER.

NSA25X3

9AXZ/S2CI DE JI2U 3684M Ø722Z 17SEP

S2CI DE JI2U 3685M Ø724Z 17 SEP

SECRET KINDS
DE48_17/Ø832Z_SEP
ZKZK OO HHA DE
O 17Ø8ØZ ZYH 17Ø83ØZ
FM USN-27J
TO QUEBEC ONE/CHARLIE
/AFSSO SAC
'AFSSO CONAD
/AFSSO TAC
COMNAVFORJAPAN
USN 467P
COMTAIWANDEFCOM/US
CTF 77
ZEM
SECRET KIMBO
DESOTO SUPPORT
2/Q1/VNH/R12-64 RPT 2/Q1VHN/R12-64, ST22Ø
FOLLOWUP NR ONE TO 2/Q1/VHN/RØ7-64. StPT REtPRT DTG-17Ø315Z
POSS ALERT OF DRV NAVAL FORCES
1. MSG PASSED BY SOUTHERN FLEET NAVAL ACTY PORT GIANH TO
DET 2, YP T-25 AND SWATOW PGM 259 AT Ø714Z, DIRECTED ALL
STATIONS TO QTE SET GRADE 1 ALERT UNQTE.
2. DRV SOUTHERN FLEET DET 6 AND 7 WERE ADVISED BY SOUTHERN
FLEET ACTY, POSS BEN THUY, THAT 2 ENEMY DESTROYERS QTE

APPEARED UNQTE 22NM OFF SON ZWONG ISLAND (18.06N 106.27E) AT \$\phi452Z\$. ADDRESSEES WERE DIRECTED TO QTE REENFORCE ((1GR U)) -BE ALERT-FIERCELY STABLE. COMMUNICATE WITH K (U/I COMMAND AUTHORITY, PORT WALLUT) UNQTE. GARBLED PORTION SAME MSG CONTAINED QTE NORTH THERE ARE MANY SUPPORT AIRCRAFT UNQTE.

COMMENT: THE IDENTITY OF THE AIRCRAFT WAS NOT GIVEN.

25Ø

ZZ		P.L.	86-36
DE6- 17/12142 SEP			
ZKZK ZZ NRL SOA DE			
Z 17 0 845Z			
FM USN-467P			
TO DIA			
CNO			
CINCPAC			
CINCPACFLT			
COMUSTDC			
COMSEVENTHFLT			
COMNAVFORJAPAN			
CTF 72			
DIRNAVSECGRU			
DIRNAVSECGRUPAC			
DIRNSA	NSA25X3		
JCS	NSA25X6		
USN-27			
USN-27J			2
			Œ
ZEM			
S E C R E T KIMBO			

SPOT INTELLIGENCE ITEM

1. FOL PARTIALLY GARBLED MSG PASSED AT Ø81ØZ FROM VINH SON TO BEN THUY: QUOTE TO SUB UNIT SIX (ONE GRU GARBLED) RECEIVED ORDERS TO POSTPONE THE BATTLE UNQUOTE.

		P.L.
		86-36
DE 🗀	1.25B 17/11097 SEP	

ZKZK OO HHA NNN NRL DE

0 17111ØZ ZYH

FM USN 27

TO DIST QUEBEC/MIKE

PLUS

NSA25X3

USN 27

USN 467P

ZEM

SECRETKIMBO

2/Q/VHN/R1ØØ-64 ST22Ø RPT 2/Q/VHN/R1ØØ-64 ST22Ø
FOLLOW-UP NR Ø1 TO USN 27 2/Q/VHN/RØ7-64 SPOT REPORT
POSSIBLE ALERT OF DRV NAVAL FORCES
SUBSEQUENT RELAY (TOI 17Ø923Z) OF PREVIOUSLY REPORTED MSG IDENTS
THE OBJECTS UNDER DRV SURVEILLANCE AS QTE TWO
DESTROYERS UNQTE AND INDICATES THE TIME OF SIGHTING AS
1Ø2ØG (Ø32ØZ). ALTHOUGH UNIDENTIFIED, THE OBSERVATION WAS
PROBABLY TAKEN BY VINH SON THUS LOCATING THE PATROL AT
APPROXIMATELY 17-52N 1Ø5-5 (NEAR POINT BRAVO) AT
THE TIME OF SIGHTING.

COMMENTS: CURRENTLY AVAILABLE DRV NAVAL COMMUNICATIONS INTERCEPT HAS REFLECTED KNOWLEDGE OF THE PATROL'S PRESENCE OFF THE VIETNAMESE COAST. HOWEVER, EXCEPT FOR THE MESSAGE REPORTED ABOVE WHICH WAS RELAYED ON NAVAL TRACKING FACILITIES, THE TRACKING NET CONTINUES TO BE PRACTICALLY NIL HEARD. COMINT TENDS TO INDICATE THAT THE DRV HAS ADOPTED A DEFENSIVE RATHER THAN OFFENSIVE POSTURE BUT ARE "PREPARED FOR COMBAT" (B).

SECRET KIMBO

<u>2</u>6

USN-27

USN-27J

SSO DIA

CINCPAC

COPY NR.

PØ4

B23

В B2

(Supersedes N2288 REV JUN 61 to be used until exhausted)	3ECKE	SECRET KIMBO SECURITY CLASSIFICATION			
ACTION PRECEDENCE	INFO PRECEDENCE	SPECIAL H INDLING			
<u>FLASH</u>	IMMEDIATE	NONE	1 Biomaio e e e		
ROM: DIRNSA	ŧ	DATE: 17 SEPTEMBER 1964	ADP PØ5		

NSAPAC REP VIETNAM

NSA25X3

B26 DRF PØ55

SECRET KIMBO

INFO: USN-467P

CNO

B2Ø5/318-64

TO:

REF USN-467P SPOT INTELLIGENCE ITEM DTG 170845Z. REQUEST IMMEDIATE ACTION TO CONFIRM/DENY Ø81ØZ INTERCEPT REPORTED CITED ITEM, FROM INTERCEPT ACCOMPLISHED YOUR STATION. ALSO REQUEST THOROUGH SEARCH ALL INTERCEPT FOR ANY RELATED/RELEVANT ITEMS. REPLY BY FLASH PRECEDENCE TO ADDEES USN-467P SPOT INTELL ITEM US COMUSMACV AND NSAREPVIETNAM. NEGATIVE REPLY REQUIRED.

COMUSMACV

	RELEASING OFFICER	RELEASED AT (ZULU)
D. C. LANG, LT. COL., U		1715Ø5 2 PAGE PAGES
•		AGI NR.
REFERS TO MESSAGE	SECURITY CLASSIFICATION	<u> </u>
DTG	SECRET KIMBO	171521Z
SUSPENSE		

ZKZK ZZ HHS DEZPC451	
ZZ]
DE87 17/163ØZ SEP	
ZKZK ZZ NRL SOA DE	
Z 17163ØZ ZYH	
FM USN 27J	P.L. 86-36
TO /USN 467P	
DIA	
CNO	
CINCPAC	
CINCPACFLT	
COMUSTDC	
COMSEVENTHFLT	
COMNAVFORJAPAN	
CTF 72	
DIRNAVSECGRU	
DIRNAVSECGRUPAC	MICA OF VO
DIRNSA	NSA25X3
JCS	
	r.
USN 27	
COMUSMACV	
NSAPAC REP VIETNAM (C)	
ZEM	
SECRET KIMBO	

A. USN-467P SPOT INTEL ITEM 170845Z

- B. USN 27J FOLLOW-UP NR Ø5 TO 2/Q1/VHN/R DTG 17Ø853Z NOTAL
- C. DIRNSA B2Ø5/318-64 DTG 171521Z
- 1. MSG REPORTED INTERCEPTED REF ALFA WAS VERSION REF BRAVO INTERCEPTED THIS STA AT 170832Z.
- 2. REF BRAVO USES QTE INH UNQTE AS SIGNATURE. SEARCH CONFIRMED THIS PERSONALITY TO BE LINKED WITH SOUTHERN FLEET ACTIVITY IN THE PAST. BELIEVE USE OF QTE DINH UNQTE TO MEAN POSTPONE AS REPORTED REF ALFA INCORRECT IN THIS INSTANCE, DUE TO LOCATION IN SENTENCE STRUCTURE.
- 3. FOL IS USN 27J VERSION REPORTED REF BRAVO QTE: TO DETACHMENT 6 ((1GR U)) RECEIVE ORDER ((POSS TO FIGHT)) DINH ((U/I PERSONALITY)) COMMENT: UNRECOVERED GRP BELIEVED TO MEAN QTE HAVE NOT YET UNQTE.
- UNQTE.
- 4. NO RELATED ITEMS NOTED THIS MSG. 22Ø

SECRET

Z
DE 178B 17/1646Z P.L. 86-36
ZKZK ZZ AOH RNI NRL DE
Z 171648Z ZYH
FM USN 27
TO DIRNSA
USN 27J
INFO DIA
CNO
CINCPAC
CINCPACFLT
COMUSTDC
COMSEVENTHFLT
COMNAVFORJAPAN
CTF 72
DIRNAVSECGRU
DIRNAVSECGRUPAC
JCS NSA25X3
NOAZJAS
USM 9
NSAPAC REP VIETNAM (C)
COMUSMACV
ZIM
SECRET COMINT CHANNELS
A. DIRNSA B2Ø5/318-64 DTG 171521Z

1. RAW TFC INTERCEPT JUST RECEIVED USN-27J TOI 170832Z

SECRET

SECRET

REAFFIRMS USN-467P SPOT INTELL ITEM WHEN AN UNIDENT SOUTHERN FLEET ENTITY STATED QTE SUB-UNIT 6 ACKNOWLEDGED THE ORDER TO POSTPONE THE BATTLE UNQTE.

- 2. ONLY OTHER RELATED ITEM MAKING MENTION OF BATTLE WAS INTERCEPTED ON SHIPPING COMMS REPORTED MY 2/Q/VHS/R44-64 DTG 17Ø938Z RE-QUOTED FYI: AIR DEFENSE HQS SENDS ((2GR G)) ESPECIALLY REINFORCE THE BORDER IN ORDER TO DEFEND AGAINST ENEMY ACTIVITIES IN THE AIR AND ON THE OCEAN. BE PREPARED FOR COMBAT.
- 3. REMAINING INTERCEPT INDICATES DRV MAINTAINING DEFENSIVE VICE OFFENSIVE POSTURE.

unclass	ified until filled)			
Supers ede	N N N N N N N N N N N N N N N N N N N	Si	ECRET	COPY NR.
ACTION P	PRECEDENCE	INFO PRECEDENCE	SPECIAL HANDLING	
	IMMED	PRIORITY	— COMINT CHAN	VRT-S
6				DISTRIBUTION
MCOM:	DIRNSA		DATE: 17 SEPT 64	ADP
TO:	USN-27J			PØ5 B
	USA-32			B2
	USA-57		NSA25	D~0
	USM-626J			B23 B22
		***************************************		B21
				DRF
INFO:	HQ NSAPAC	CGUSAS	SA.	ADNSG AFSS FM
1111 0 8	Ne Nem Ao	PACSEC		ASALNGP
	NSAPAC REP VIE		***************************************	
	DIRNAVSECGRU USAFSS	DIRNA	/SECGRUPAC	P.L.
	OBATOD			86-36
SEC	R E T COMINT CH	ANNELS		
B2Ø5/3	819_6 <i>L</i>			}
22000	· 1 / ···			
SUBJ:	TECH BACK-UP T	O REPORTING ON DESC	OTO PATROL	
FURTHE	TR MY B2Ø5/3 Ø4- 6	4/121951Z AND REF (USN-467P SPOT INTELL ITEM	r
DT G 17	Ø845Z NOTAL.			
I. MU	IST AGAIN EMPHAS	IZE NEED FOR REPORT	ING, VIA TECH SUPPLEMENT	' TO
SERIAL	IZED PRODUCT, T	HE BASIS ON WHICH F	PRODUCT WAS FORMED.	
2. FO	R EXAMPLE: ALT	HO CANNOT ASK U.S.S	6. MORTON TO TRANSMIT TEC	н
BACK-U	P MATERIAL THE	DESIRABILITY OF US	SN-27J/USN-27/NSA POSSESS	SION,
on Mos	T TIMELY BASIS,	OF ACTUAL RAW TRAF	FIC FORMING BASIS FOR US	N-467P
SPOT I	NTELL ITEM IS O	BVIOUS, BY SAME TO	KEN USN-27/NSA POSSESSIO	n of
RAW TR	AFFIC (ACTUAL M	SGS ETC) FORMING BA	SIS FOR THE TWO USN-27J	SPOT
			UED ON CURRENT DESOTO PA	TROI.
DRAFTE	•	RELEA	ISING OFFICER	171630
D. C.	LANG, LTCOL, USAF	, CH_B2Ø5/5174D.C.L	ANG, LTCOL, USAF, CH B2Ø5/5	174s PAGE PAGE

SECURITY CLASSIFICATION

HANDLE VIA COMINT CHANNELS ONLY

REFERS TO MESSAGE

DTG SUSPENSE AGO NR.

Ø9Ø77/17

171655Z

(unclassified until filled)

NSA FORM N2288 REV AUG 63 (Supersedes N2288 REV JUN 61 to be used until exhausted)

SECRET

COPY NR.

DISTRIBUTION

ACTION PRECEDENCE

INFO PRECEDENCE

SPECIAL HANDLING



DATE:

TO:

SUSPENSE

IS ALSO OBVIOUS.

- 3. AGAIN URGENTLY RESTATE REQUIREMENTS FOR ALL PRODUCERS OF SIGINT PRODUCT RELATING TO CURRENT DESOTO PATROL TO FORWARD VIA SAME PRECEDENCE AS PRODUCT REPORT ITSELF THE REQUIRED TECHNICAL INFORMATION IN FORM OF TECH SUPPLEMENTS IAW SECTION IV, PARA 5 BRAVO OF TECHINS 4014.
- 4. FOR USN-27J: REQUEST YOU IMMEDIATELY FORWARD TECH SUPPLEMENTS
 FOR YOUR TWO SPOT REPORTS (AND SUPPLEMENTS) VIA IMMEDIATE PRECEDENCE
 IAW TECHINS 4014

M/R: Field stations have not been, and are not now, adhereing to e requirements of TECHINS 4014 in the forwarding of technical back-up reports to their serialized product.

DRAFTER	RELEASING OFFICER	RELEASED AT (ZULU)
		2
		PAGE PAGES
DOCUMENT MARKING		2 of 2
		AGI NR.
		AGO NR.
		Ø77/17
REFERS TO MESSAGE	SECURITY CLASSIFICATION	DIG
•	HANDLE VIA COMINT CHANNELS ONLY	
AGI DTG		{
513	SECRET	

00 P.L. 19ØB 17/1748Z SEP 86-36

ZKZK OO HHA NNN NRL DE

0 17175ØZ ZYHH

FM USN 27

TO DIST QUEBEC/MIKE

NSA25X3

USN 467P

ZEM

SECRET KIMBO

2/Q/VHN/R1Ø1-64 ST22Ø RPT 2/Q/VHN/R1Ø1-64 ST22Ø FOLLOW UP NR Ø2 TO USN-27J 2/Q1/VHN/RØ7-64 SPOT REPORT POSS ALERT OF DRV NAVAL FORCES.

THERE ARE INDICATIONS OF A DRV NAVAL UNIT IN THE VICINITY OF 18-53N 105-34E. AT 170955Z AN UNIDENT STATION INFORMED A COMRADE THU AND SUB-UNIT SEVEN TO ALLOW THE UNIT TO GO UP TO YUAN ZUONG (18-53N 105-34E). THIS POSITION WAS POINTED OUT TO BE ALONG THE SOUTHERN BANK AND 2.7 NAUTICAL MILES FROM THE UNIT'S PRESENT POSITION.

COMMENT: THIS POSITION IS APPROX 30 MILES WNW OF ENTRY POINT DELTA (18-42N 106-11E) OF DESOTO VESSEL AT 172344Z.

2ØØ

zz
DE 77B 18/Ø533Z SEP P.L.
ZKZK ZZ SOA NRL DE
Z 18Ø534Z TI H
FM USN 27
TO DIA
CNO
CINCPAC
CINCPACFLT
COMUSTDC
COMSEVENTHFLT
COMNAVFORJAPAN
CTF 72
DIRNAVSECGRU
DIRNAVSECGRUPAC
DIRNSA
JCS
USN 27
USN 27J NSA25X3
NSA25X6
COMUSTDC
CTG 77.6
CTG 77.7
CTF 77
ZEM
Z 18 Ø24 7Z ZYH

FM USN 467P

TO USN 27

ZEM

SECRET KIMBO

TITLE SPOT INTELLIGENCE

ITEM P1. FUP FOL PARTIALLY GARBLED MSG PASSED AT \$\psi_2472\$ FROM UNIDENT VESSEL TO UNIDENT SHORE BASED SHIPPING NET CONTROL STATION ("CAN SEE CLEARLY NR 946) AND (95\$\phi\$. PREPARING FOR BATTLE. MET ANOTHER (X GRPS MISSED)1 -/975 1\$\phi\$\$ METERS) AWAY (CAN SEE CLEARLY 946) AND (59\$\phi\$ PRESENTLY PREPARING TO (GARBLED) PLEASE INFORM THE DISTRICT OSCAR OSCAR PLEASE INFORM THE DISTRICT AND OSCAR OSCAR. DISTRICT 228\$\phi\$\$."

PARA 2. USS EDWARDS DELTA DELTA 905 AND USS MORTON DELTA DELTA 948
AT TIME OF INTERCEPT PASSED TWO FISHING VESSELS DISTANCE TWO THOUSAND
YARDS. NO CRS CHANGES OR OVERT ACTIONS MADE.

OO YDRKDA YDRKDO YDRLDN YEKAXA YEKHDH

DE YMZDAH 55B 18/0348Z SEP

ZKZK OO HHA NNN NRL DE

0 18Ø35ØZ ZYH

FM USN 27

TO DIST QUEBEC/MIKE

NSA25X3

PLUS USN 467P

ZEM

SECRET KIMBO

2/Q/VHN/R1Ø2-64 ST 22Ø RPT 2/Q/VHN/R1Ø2-64

FOLLOWUP NR Ø3 TO USN-27J 2/Q1/VHN/RØ7-64 SPOT REPORT

POSS ALERT OF DRV NAVAL FORCES

AT 18Ø254Z, HAIPHONG INFORMED THE RADAR SITE AT MY DUC

AND/94 THE SITE IN THE VICINITY OF HON NGU

OF THE PRESENCE OF TWO (ENEMY) DESTROYERS AT Ø83ØG AND

ORDERED THE STATION(S) TO REPORT CONTINUOUSLY BACK TO ((K)).

(HAIPHONG). THE VESSELS WERE REPORTED AT A RANGE OF 18 NM

FROM AN UNDETERMINED POINT.

THIS IS THE INITIAL REFLECTION OF THE DESOTO PATROL THUS

FAR NOTED ON DRV NAVAL NETS ON 18 SEPT.

33

SECRET KIMBO

ZKZK PP HHS HII NRL DE

P 18Ø356Z

FM USN-27

TO QUEBEC/TANGO

0 1 Pin 1 / 10 Pin

USN 467P

CINCPAC

ZEM

NSA25X3

SECRET KIMBO

DRV ST 161, 229 RPT ST 161, 229

DRV FOR PERIOD 161700Z - 171659Z SEPT 64

I. HIGHLIGHT:

A. AT 170203Z PORT WALLUT INFORMED ALL STATIONS AND SHIPS THAT THE 7TH FLEET WAS ACTIVE FROM ZOI ((2 GR G)) TO KHANG NGAI (UNLOCATED). ALL STATIONS AND SHIPS WERE FURTHER INFORMED THAT HQS REALIZED THAT THE ENEMY COULD ENTER THE GULF AND STEAM CLOSE TO THE SHORELINE THEREBY PROVOKING THE DRV. ALL WERE ORDERED TO GUARD AGAINST A POSSIBLE ENEMY ATTACK FROM THE AIR OR THE SEA AND OTHER POSSIBLE PROVOCATIONS. AT 170714Z BEN THUY INFORMED THE T-259, T-253 AND SUB-UNIT 2 THAT AT 1000G 17 SEPTEMBER, THERE WERE TWO DESTROYERS BEARING 99 DEGREES, RANGE 28.

NAUTICAL MILES, COURSE 309 DEGREES,

SPEED 18 KNOTS. ALTHOUGH NO POINT OF REFERENCE WAS MENTIONED
OBSERVING SITE WAS PROBABLY VINH SON. ALL SHIPS WERE ORDERED TO EFFECT
ALERT CONDITION 1 AND COMMENCE PATROLS, GUARDING AGAINST A POSSIBLE
ATTACK.

II. DRV NAVY, FLEET OPERATIONS:

A. LEVEL OF ACTIVITY:

1. DRV NAVAL COMMUNICATIONS WERE NORMAL DURING THE REPORTING PERIOD WITH TEN VESSELS ACTIVE, INCLUDING: SO-1 CLASS SUBCHASERS T-227, T-231, SWATOW CLASS PGMS T-12Ø, T-134, T-142, T-146, ¢-259, YARD PATROL VESSEL T-253, UNIDENTIFIED T-31 UNIDENTIFIED T-26.

B. MAINLINE NETS:

- 1. COMMAND NET UNOBSERVED. ON THE ADMIN NEES, DRV NAVAL HQS HAIPHONG WAS ACTIVE WITH NORTHERN FLEET HQS PORT WALLUT, SOUTHERN FLEET HQS BEN THUY, AND SUBORDINATE ACTIVITY QUANG KHE. REMAINING COMMAND/ADMIN NETS CONSIDERED NORMAL.
- 2. ROUTINE PREFLICHT MESSAGE WAS PASSED TO NORTHERN FLEET ELEMENTS.
 - C. NORTHERN FLEET AREA, PORT WALLUT:
- 1. NORTHERN FLEET MOBILE ACTIVITY INCLUDED: SO-1 SUBCHASERS T-227, T-231, SWATOWS T-120, T-134, T-142, T-146, SUB-UNITS 1, 2, AND 3.
- 2. AT 170014Z THE T-142 WAS ORDERED QTE NOT TO FIRE UNQTE.
 ALTHOUGH NOT SPECIFIED, THIS ORDER PROBABLY REFERS TO GUNNERY
 EXERCISES (SEE FOLLOWING).
- 3. AT 170046Z THE T-227 WAS INFORMED THAT ON THE MORNING OF 17 SEPTEMBER SHE WOULD TEST FIRE HER 20MM GUNS AT HANG DUAB (UNLOCATED).
- 4. AT 170231Z THE T-120 WAS INFORMED THAT SHE WOULD RETURN TO PORT AT 1 ((5G 18 SEPTEMBER TO TAKE ON WATER.
- 5. AT 17Ø3Ø5Z THE T-231 ANCHORED UNSPECIFIED AREA, AFTERNOON AND EVENING OF 17 SEPTEMBER.

- 6. AT 170420Z THE T-146 WAS INFORMED THAT THE "ENEMY HAS THE INTENTIONS OF PROVOKING AND POSSIBLY ATTACKING BY MEANS OF THE SEA AND AIR ROUTES" SHE WAS ORDERED TO CAMOUFLAGE, PREPARE FOR A POSSIBLE ATTACK AND AWAIT FURTHER ORDERS.
 - D. SOUTHERN FLEET AREA, BEN THUY:
- SOUTHERN FLEET MOBILE ACTIVITY INCLUDED: SWATOW T-1ØN
 YARD PATROL VESSEL T-253, UNIDENTIFIED T-326, UNIDENTIFIED T-26,
 SUB-UNITS 2, 6 AND 7.
- 2. AT 170830Z, UNIDENTIFIED SOUTHERN FLEET ACTIVITY
 REPORTED THAT SUB-UNIT 6 ACKNOWLEDGED THE ORDERS WHICH POSTPONED
 THE BATTLE. SIGNIFICANCE THIS ORDER UNDETERMINED, NO OTHER OFFENSIVE
 ACTIONS INDICATED DRY NAVY COMMS.
- 3. AT 1709552 AN UNIDENTIFIED ACTIVITY INFORMED COMRADE THU AND SUB-UNIT 7 THAT THE SUB-UNIT WAS TO GO AND REMAIN AT YUAN ZOUNG (18-53H 105-34E) (See 2/Q/VHN/R101-64).
- 4. 3-5 171213Z SUB-UNIT 2 WAS INFORMED THAT THE T-326 HAD A SMALL ENGINE FITTING OUT OF ORDER.

E. TRACKING:

	1.	HAIPH	ONE, P	ORT WA	LLUT,	BEN	THUY	TRAC	KING	CONT	ROLS V	WERE	
ACTIVE	WITH	BACH	LONG V	I, DO	SON,	HON 1	TTAN	HONG	NGU	LN M	Y DUCI	H, VIN	H
SON, AN	ID FI	Æ UNI	DENTIF	TED OR	TSTAT	ONS	. FO	RTY T	HREE	MESS	ages i	WERE	
OBSERVE	D. I	DESOTO	PATRO	L PROB	ABLY	REFL	ECTED	IN O	NLY F	IVE	OF TR	ACKING	,
MESSAGE	s.			· •								NSA25	5X3
III. [ACTIV	ITY:							
A.	NO F	REFLEC	TIONS	DESOTO	PATR	OL N	OTED :	IN AV	AILAF	BLE_		j	
INI	ERCE	PT.											

PP /		
DE 94B 18/Ø6432 SEP	P.L.	
ZKZK PP HHA NNN NRL DE	86-36	
P 18Ø646Z		
FM USN 27		
TO DIST QUEBEC/MIKE		
PLUS		
USN 27J	NSA	A25X3
USN 467P	NSF	
ZEM		

SECRETKIMBO

2/Q/VHN/R1Ø3-64 ST 22Ø RPT 2/Q/VHN/R1Ø3-64 ST 22Ø FOLLOW UP NR Ø1 AND FINAL TO 2/Q/VHN/R99-64 SPOT REPORT.

- I. PROBABLE DRV REACTIONS TO PRESENCE OF DESOTO PATROL.
- 1. THROUGHOUT THE DAY OF 17 SEPTEMBER DRV NAVAL ENTITIES WERE AWARE OF THE PRESENCE OF THE DESOTO VESSELS. ALL INTERCEPT TENDS TO IMPLY THAT THE DRV NAVY ASSUMED A DEFENSIVE POSTURE AND WAS NOT PREPARING TO REACT OVERTLY AS EXPERIENCED ON 2 AND 4 AUGUST. THERE IS BUT ONE MSG OF UNDETERMINED SIGNIFICANCE WHICH STATED THAT SUB-UNIT 6 (A SOUTHERN FLEET ENTITY) ACKNOWLEDGED ORDERS WHICH POSSIBLY STATED THE BATTLE HAD BEEN POSTPONED.
- 2. AT 170054Z PORT WALLUT REPORTED THE PRESENCE OF THE QTE SEVENTH FLEET UNQTE TO ALL SHIPS AND STATIONS ((A)). THEY WERE DIRECTED TO DEFEND FORCIBLY IN THE GENERAL SOUTHERN AREA AND GUARD AGAINST ENEMY ATTACK BY SEA OR AIR. AT 170429Z PORT WALLUT INFORMED THE SWATOW T-146 THAT THE ENEMY HAD INTENTIONS

OF PROVOKING AND ATTACKING THE DRV ON 17 AND 18 SEPTEMBER. ((B))
PORT WALLUT AGAIN AT 170514Z ADMONISHED AN UNIDENT STATION TO
CAMOUFLAGE AND PREPARE FOR POSSIBLE ATTACKS. AT 170714Z BEN THUY
INFORMED THE SWATOW T-259, YP T-253, AND SUB-UNIT 2 THAT THE
1000C OBSERVATION FROM AN UNSPECIFIED LOCATION CONSISTED OF TWO
DESTROYERS BEARING 99 DEGREES, RANGE 28 NAUTICAL MILES, COURSE
309 DEGREES, SPEED 18 KNOTS. ((C)) ALL STATIONS WERE DIRECTED TO
ASSUME ALERT CONDITION ONE. THIS OBSERVATION WAS PROBABLY TAKEN
BY VINH SON RADAR SITE THUS LOCATING PATROL IN VICINITY 17-52N

E (NEAR POINT BRAVO) AT TIME OF SIGHTING. AGAIN AT 170920Z UNSPECIFIED (PROB VINH SON) STATION REPORTED THE SAME INFORMATION WITH A TIME OR SIGHTING OF 1020G. AT 170955Z COMRADE THU OF SUB-UNIT 7 WAS PERFITTED TO TAKE HIS UNIT TO XUAN ZUONG (18-53N 105-34E). THIS POSITION IS APPROX 30 MILES WNW OF DESOTO VESSELS ENTRY TO POINT DELTA (18-42N 106-11E). ((D)) PORT WALLUT REPORTED THE DESTROYERS POSITION AS 46 DECREES APPROX RANGE 26 MILES. COURSE 328 DEGREES, SPEED 15 KNOTS FROM AN UNSPECIFIED POSITION. TIME OF OBSERVATION REPORTED AT 1430G AND ONCE AGAIN PROBABLY REPORTED FROM VINH SON.

3. DRV TRACKING FACILITIES OPERATED AT A NORMAL LEVEL ON 17 SEPTEMBER, PASSING APPROXIMATELY 75 MESSAGES, ONLY FIVE OF WHICH REFLECTED THE MOVEMENTS OF THE DESOTO PATROL. ALTHOUGH NOT OBSERVED ON THE TRACKING NET, THE RADAR SITE AT VINH SON (17-57N 106-30E) PROBABLY TRACKED THE VESSELS IN THE VICINITY OF POINT BRAVO AT APPROXIMATELY 170320Z. AT 170604Z, VINH SON REPORTED THE VESSELS TO BE AT 18-06N 106-53E. THE PATROL WAS SUBSEQUENTLY TRACKED BY HON MATT (18-47N 105-58E) FROM 170945Z AT 19-39N 106-22E ON A NORTHWESTERLY COURSE TO 18-43N 106-20E AT 171000Z,

THENCE NORTHEASTERLY TO 18-53N 106-32E AT 171135Z WHERE TRACKING CEASED.

- 4. THIS WILL BE A FINAL REPORT IN THIS SPOT REPORT SERIES.

 SUBSEQUENT REFLECTIONS OF DRV REACTION WILL BE PUBLISHED IN A

 NEW SPOT SERIES OR OTHER APPROPRIATE VEHICLE.
- ((A)) 2/Q/VHN/R99-64
- ((B)) 2/Q1/VHN/R1Ø-64
- ((C)) 2/Q1/VHN/R11-64
- ((D)) 2/Q1/VHN/R1Ø1-64

6Ø3

NNNN

DE 51 18/Ø935Z
ZKZK OO HHA NRL DR
O 18Ø92ØZ ZYH
FM USN 27J P.L. 86-36
TO QUEBEC ONE/CHARLIE
/AFSSO SAC
/AFSSO CONAD
/AFSSO TAC
COMNAVFORJAPAN
1/USN 467P
COMNAVPHIL 35
COMTAIWANDEFCOM/US
NSA25X3
NSAZ SAS
USN 39
USN 39 :
USN 39 :
USN 39 ZEM SECRET-KIMBO
USN 39 ZEM SECRET-KIMBO DESOTO SUPPORT
USN 39 ZEM SECRET KIMBO DESOTO SUPPORT 2/Q1/VHN/R18-64 RPT 2/Q1/VHN/R18-64, ST 22\$
USN 39 ZEM S E C R E T KIMBO DESOTO SUPPORT 2/Q1/VHN/R18-64 RFT 2/Q1/VHN/R18-64, ST 22Ø FOLLOWUP NR 1Ø TO 2/Q1/VHN/RØ7-64, SPOT REPORT DTG 17Ø315Z
USN 39 ZEM SECRET KIMBO DESOTO SUPPORT 2/Q1/VHN/R18-64 RFT 2/Q1/VHN/R18-64, ST 22¢ FOLLOWUP NR 1¢ TO 2/Q1/VHN/R¢7-64, SPOT REPORT DTG 17¢315Z POSS ALERT OF DRV NAVAL FORCES
USN 39 ZEM SECRET KIMBO DESOTO SUPPORT 2/Q1/VHN/R18-64 RFT 2/Q1/VHN/R18-64, ST 22¢ FOLLOWUP NR 1¢ TO 2/Q1/VHN/R¢7-64, SPOT REPORT DTG 17¢315Z POSS ALERT OF DRV NAVAL FORCES 1. MSG INTERCEPTED DIRECTING TO TAKE PRECAUTIONS
ZEM SECRET KIMBO DESOTO SUPPORT 2/Q1/VHN/R18-64 RFT 2/Q1/VHN/R18-64, ST 22Ø FOLLOWUP NR 1Ø TO 2/Q1/VHN/RØ7-64, SPOT REPORT DTG 17Ø315Z POSS ALERT OF DRV NAVAL FORCES 1. MSG INTERCEPTED DIRECTING TO TAKE PRECAUTIONS AGAINST SOUTH VIETNAMESE VESSELS TAKING ADVANTAGE OF AMERICAN

REFERENCE TO QTE AVOID PROVOCATION UNQTE AND QTE PROMOTE DISPERSION AND CAMOUFLAGE UNQTE.

2. FOL VESSEL MOVEMENTS DIRECTED:

200

SWATOW PGM T-255 AND T-259 RETURN PORT AT 181200Z AND REPORT SITUATION OF BACH ((1GR G)) TO GIANH RIVER AREA.

SWATOW PGM T-253 REMAIN QUANG LOC (U/L).

T-326 (UXI) RETURN PORT TONIGHT (18 SEP), FOSS PORT GIANH.

TOP SECRET

ZKZK OO ZAD

ZKZK OO ZSL ZLA AOH HII DE

00 RUEPCR 378

DE RUMGUN 289 18/1256Z

Z 0 181256Z

FM CTG SEVEN SEVEN PT SIX

TO RUATUL/BVKG/COMSEVENTHFLT

RUHLHL/CINCPACFLT

INFO RUEKDA/JCS

RUECW/CNO

RUHLHQ/CINCPUCN

RUMFUI/ULKT/CTF SEVEN SEVEN

RUEPCR/WHITE HOUSE

RUEPCR/STATE DEPARTMENT

RUEKDA/SEC DEF

RUEPIA/CIA

RUEPCR/DIRNSA

RUMJIR/AMEMB SAIGON

RUMSMA/COMUSMACV

RUMFS/COMNAVPHIL

RUMFCR/CTU SEVEN SEVEN PT SIX PT SIX

RUMFKB/CTU SEVEN ZERO PT TWO PT ONE

RUEAHQ/DIA

BT

TOPSECRET

TONKIN GULF DESOTO PATROL (S)

SITREP TWO

TOP SECRET

—TOP SECRET

A. COMSEVENTHFLT 120633Z

PT BOATS. FLARES INCLUDED

- B. MY 180001Z
- 1. 18123ØZ NAVY PEON POSIT IARRN OPERATE,
 REQUESTING AIR IMVER REPORTS FIRING ON CLOSING TGTS.
 BHR LAUNCHED 2 F8 18124ØZ. CONSTEL 2 F4B CTLD I.
 BOTH CVA HAVE 4A4/2 AIH COND I LOADED FOR
- 2. 181145Z WAVY PEON REPORTS QUOTE BELIEVE
 SITUATION IN HAND AT PRESENT. DO NOT
 REPEAT NOT REQUIRE ADDITIONAL ACFT. OVERHEAD UNQUOTE.
 GP-1

ΒT

CONFIDENTIAL

... IC CRIVIS CRIVIC CRIMIC CRIMIC CRIMIC CRIMIC CRIVIC CRIMIC CR

ZZ YEKAAH

DE YADLKR

ZKZK ZZ ZZZ DE

ZYH

FM COMNAVFORJAPAN

TO DIRNSA

ZEM

CONFIDENTIAL

FOLLOWING RECEIVED FROM CTG 77.6.6 OVER LIGON NET.

AT 181233Z AM FIRING ON CLOSING TARGET. REQUEST COVER

MSG WAS SENT TO USTDC FOR RELAY.

C FM 18/1301Z SEP DTG 181301Z

38

SECRET KIMBO

DE 174B 18/1337Z SEP P.L. 86-36

ZKZK ZZ SOA NNN NRL DE

Z 181338Z ZYH

FM USN 27

TO DIST QUEBEC/MIKE

ZEN USN 467P

ZEM

SECRET KIMBO

2/Q/VHN/R1Ø5-64 ST 22Ø RPT 2/Q/VHN/R1Ø5-64 ST 22Ø
FOLLOWING MESSAGE PASSED FROM PORT WALLUT TO UNIDENTIFIED
ENTITY AT 181Ø38Z: //2 PART MESSAGE COMPLETE//
NR 32. TO ALL STATIONS. THE ENEMY IS CARRYING OUT PROVOCATIONS: ALL STATIONS WILL INCREASE THE STRENGTH OF ((THEIR))
AREAS; ((BE ABLE TO)) DISTINGUISH AMERICAN SHIPS; SOUTHERN
AREA. TRY YOUR BEST TO AVOID PROVOCATIONS; HOLD AGAIN THE
PROPOSAL OF NEW OPERATIONS OF KH 1ØØ ((A)); WARD OFF ENEMY
AIRCRAFT ATTACKS. ALL STATIONS PROMOTE DISPERSING ((1GRU))
PREPARE ALL TO BE READY. SUGGEST SHIPS IN THE SOUTHERN
AREA ((BEWARE)) U.S. ATTACK RAIDER SHIPS ENTERING INTO
SHORE. THANK
((A)) AS IN TEXT, MEANING UNKNOWN

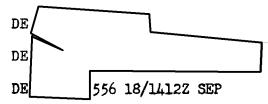
(Supersedes N2288 REV JUN 61 to be used until exhausted)	SECURITY CLASSIFICATION		
ACTION PRECEDENCE FLASH	IMMED SPECIAL HANDLING NONE		
PROM: DIRNSA To: USN-27 USN-27J	USM-626J USM-9	ADN ADP PØ5 PØ4 D31 D32	
INFO: USAFSS CUSASA SUSLO (M) HQ NSAPAC ASSTDIRNAVSECGR	NSAPAC REP VIETNAM (Ø) NSAPAC REP PHIL CUSASAPAC PACSECROM DIRNAVSECGRUPAC DIRNAVSECGRU	B B2 B22 B21 B23 B24 B26 AUSLO PØ55 ADNSG DRF	P. 86
TOPSECRET DINA	P.	N.S.	SA25X3
B2Ø5/316-64			SA25X6
SUBJECT: SIGINT READI	NESS		
1, IN VIEW OF RECENT	ACTIONS AGAINST THE DESOTO PATROL IN THE GULF		
TONKIN, SIGINT READ	DINESS BRAVO IS DECLARED AT ACTION		
ADDRESSEES THIS MESSAG	E. 2. REPORTING TO BE ACCOMPLISHED IAW		
FOLLOWING: A. ALL FI	ELD STATIONS REPORT DRV UNCODED REFLECTIONS/		
REACTIONS TO DESOTO PA	TROL AS OBSERVED IAW TECHTÜS 4014 AND 4019 AT		
PRECEDENCE APPROPRIATE	TO SIGNIFICANCE OF ACTY. ASSURE THAT USN-467	YP /	
(ROUTING DESIGNATOR	, CINCPAC, CINCPACFLT, COMSEVENTHFLT,	 	P.L 86-1
`	JAPAN, NSAPAC REP VIETNAM (27, USN-27,	$\sqrt{}$	00.
	ETS WESTPAC ARE INCLUDED AS RECIPIENTS ALL	4	
DRAFTER	RELEASING OFFICER	RELEASED AT (ZULU)	
P. W. TRITSCHLER, B205	51, 5174s D.C.LANG, LTCOL, USAF, CH B2Ø5, 5174	181335 PAGE F 1 OF AGO NR.	Z PAGES 2
REFERS TO MESSAGE	SECURITY CLASSIFICATION	Ø9Ø18/	18
,		181347Z	·
AGI DTG	TOP SECRET DINAR		

(confidential HVCCO until filled) NSA FORM N2288 REV AUG 63 (Supersede's N2288 REV JUN 61 COPY NR. SECRET to be used until exhausted) ACTION PRECEDENCE SPECIAL HANDLING DISTRIBUTION ROM: DATE: TO: REPORTS, WRITING IN TO ESTABLISHED DISTRIBUTIONS AS REQUIRED. HOUR REPORTING NOT RPT NOT REQUIRED. IMPORTANT THAT TECH DATA FORMING BASIS ALL REPORTS BE FORWARDED SOONEST POSSIBLE TO DIRNSA AND FLAG ALL REPORTS SIGINT READINESS BRAVO OUTBOARD. NSA25X3 WILL PROVIDE TIMELY WRAP-UP REPORTING AS REQUIRED OF ALL В. NSA25X6 REFLECTIONS/REACTIONS. 3. FOR APPREC YOU ARRANGE SUCH PARTICIPATION AS YOU DEEM APPROPRIATE COMCUR: PØ5, Dr. Shinn PROPOSED BY: NSA25X6 B Group, ADP, R: Instructions to field units for reporting developments under SIGINT READINESS BRAVO OUTBOARD. This action approved by Chief, B2 and Chief, PØ5.

DRAFTER	RELEASING OFFICER	RELEASED AT (ZULU)	
		2	
		PAGE PAGES	
DOCUMENT MARKING		2 _{0F} 2	
		AGINR.	
		AGO NR. Ø18/18	
REFERS TO MESSAGE	SECURITY CLASSIFICATION	DTG	

30 AGI DTG SUSPENSE

TOP SECRET DINAR



P.L. 86-36

ZKZK RR RNI DE

0 1814Ø8Z ZYH

FM DIRNSA

TO OSCAR/VICTOR XRAY

USN 467P

ALL CVA NSG DETS WESTPAC

ZEM

SECRET KIMBO CHANGE 2 2/Q/VHN/R12-64

CHANGE 2

DRV NAVAL MESSAGE POSSIBLY REFERS TO "BATTLE POSTPONMENT"

1. CONTINUED ANALYSIS OF A DRV NAVAL MESSAGE RASSED AT 17Ø834Z BY UNIDENTIFIED CORRESPONDENTS INDICATES THE MESSAGE SHOULD READ:

"SUB-UNIT 6((1)), (C VAL LET US KNOW) IF YOU HAVE RECEIVED ORDERS TO FIGHT. ((SIGNED)) DINH((2))

2. CHANGE TITLE TO READ: "DRV NAVAL MESSAGE POSSIBLY REFERS
TO "BATTLE ORDERS."

- ((1)) AN ELEMENT OF SOUTHERN FLEET AND PROBABLY COMPRISED OF THREE VESSELS.
- ((2)) PROBABLY THE INDIVIDUAL PREVIOUSLY IDENTIFIED AS DEPUTY COMMANDER OF SUB-UNIT AND SKIPPER OF SWATOW 495.

TOP SECRET

ZKZK OO ZAD ZHA DECA837

ZKZK OO ONN ZSL DEDZB13Ø

CDA 435VV KCG489VV PHAHØ52B327VH068ØTFC681UN16Ø

OO RUEPCR RUEPIA

DE RUMGUN 315 18/1426Z

0 181426Z

FM CTG SEVEN SEVEN PT SIX

TO RUATUL/COMSEVENTHFLT

RUHLHL/CINCPACFLT

INFO RUEKA/JCS

RUECW/CNO

RUHLHQ/CINCPAC

RUMFUKDZU5KT/CTF SEVEN SEVEN

RUEPCR/WHITE HOUSE

RUEPCR/STATE DEPT

RUEKDA/SEC DEF

RUEPIA/CIA

RUEPCR/DIRNSA

RUMJIR/AMEMB SAIGON

RUMSMA/COMUSMACV

RUMFS/COMNAVPHIL

RUMFCR/-ØEV/CTU SEVEN SEVEN PT SIX PT SIX

RUAGFL/M3TC/CTU SEVEN ZERO PT TWO PT ONE

RUEAHQ/JCS

TOPSECRET

TONKIN GULF DESOTO PATROL (S)

SITREP FOUR

A. COMSEVENTHFLT 12Ø633Z

TOP SECRET

TOP SECRET

- B. MY 181337Z
- 1. 181355Z WAVY PEON REPORTS HE HAS
 HELD TOTAL OF FIVE HOSTILE SURF TGTS AND HAS XARED ON ALL GR
 REPORTS BELIEVE THREE TGTS SUNK.
- 2. NEGATIVE DAMAGE TO DESOTO SHIPS 181408Z.
- 3. 1814Ø8Z. WAVY PEON REPORTS PROCEEDING TO POINT NORTHEAST OF POINT ALFA GUND WILL AMPLIFY INFO SENT PREVIOUSLY. ALL QUIET AT PRESENT. GP-1

ZZ			
DE	77 18	3/4412	SEP

P.L. 86-36

ZKZK ZZ HHA DE

Z 18144ØZ ZYH

FM USN 27J

TO USN 27

INFO DIRNSA

ZEM

SECRETKIMBO

DESOTO SUPPORT

- A. USN-27 181338Z
- 1. MESSAGE REPORTED REF A INTERCEPTED THIS STA AND REPORTED AS FOL:

RADIO STATIONS PROMOTE DISPERSION AND CAMOUFLAGE AND PREPARE THE SURFACE PREPARATIONS. TAKE PRECAUTIONS AGAINST THE SVN SHIPS TAKING ADVANTAGE OF THE AMERICAN SHIPS TO ATTACK AND RAID THE COAST. THANH NVN

2. CACS DAIR SUCQ TIDENSIPHAAF HANS NGUYJ TRANG CHUAANR BIJ
CACS MAWTJ SAWNR SANGF. DEEF PHOCGF TAUF MIEENF NAM LOWIJ
ZUNGJ TAUF MYX TAANS COONG BIEETJ KICHS VWOF BOWF. THANH
3. MSG INTERCEPTED AT 1001Z. TEXT ESSENTIALLY SAME AS MSG
INTERCEPTED AT 1004Z WITH ADD AS FOL: TAKE PRECAUTIONS AGAINST
ENEMY AIR ATTACK. DEEF PHONGF MAYS BUY DICHJ TAANS COONG

SECRET

DE RUEPCR 194 18/2053Z

Z 182Ø52Z

INFO RUEPWW/WHITE HOUSE

RUEHCR/STATE DEPT

RUEPIA/CIA

RUEPCR/NSA

Z 181542Z

FM CTU 77.6.6

TO AIG 181

RUMSSA/COMUSMACV

ZEN/CTF 77

RUMFUAO/C70G/CTF 76

ZEN/CTG 77.7

ZEN/CTG 77.6

RUWDAF/MOPHOTOUPAC

ZEN/NAVCOMMSSA PHIL

BT

SECRET

AMPLIFYING REPORT ON DESOTO 181327Z SITREP

- 1. SITREP FOLLOWS IN TWO PARTS FACTS AND OPINIONS .
- A. AT 181992H MORTON AND EDWARDS STEAMING IN COLUMN DISTANCE $2\phi\phi\phi$ YDS COURSE 13 ϕ SPEED 2 ϕ KTS CONDITION OF READINESS THREE, AT LAT 15-48N LONG 1 ϕ 6-48.6E.
- B. MADE SURFACE RADAR CONTACT AT 181943H BRG 118 RANGE 2ϕ , $5\phi\phi$ YDS TRACKED ON COURSE 213 AT 17 KTS NO LIGHTS SHOWING. WATCHED CONTACT CLOSING UNTIL A 11,5 $\phi\phi$ YDS WITH A 15 ϕ -34 $\phi\phi$ YD CPA.

PAGE 2 RUMFCR 417 S E C R E T

SECRET

- SECRET

- C. AT 181950H WITH TARGET AT APPROX 9500 YDS TURNED RIGHT 30 DEGREES AND INCREASED SPEED TO 25 KTS TO CLEAR CONTACT MORE. AT 2014 TURNED RIGHT 60 MORE DEGREES WHEN RANGE CONTINUED TO CLOSE CONTACT SIT TO 2 CONTACTS CAME RIGHT AND INCREASED SP TO 23 KNOTS. HEARD HYDROPHONE EFFECTS ON SAME BEARING. (NOTE: TRAINING OF SNARMEN CONDUCTED YESTERDAY.)
- D. 182000H SSS COND OF READINESS ONE BOTH SHIPS TURNED 60 DEGREES FURTHER RIGHT TO EVADE TORPEDOES IN CASE FIRED.
- E. 182006H MADE SURFACE CONTACT BRG 292 RANGE 11,200.
- F. 182008H CHANGED COURSE TO 160. AND SPEED TO 15 KNOTS TO PASS BETWEEN CONTACTS IN CASE FRIENDLY.
- G. NO CONTACTS SHOWED ANY LIGHTS.
- H. 1820154H DECIDED TO MOVE BETWEEN AND AWAY FROM TARGETS RAPIDLY.
- I. 182018H CONTACTS ON BOTH BOWS CLOSING TRACKED AT SPEEDS FROM 22-35 KNOTS.
- J. 182019H AT BEARING 7 RANGE MILES DIRECTED MORTON FIRED ONE WARNING SHOT AHEAD OF CONTACTS ON PORT BOW.
- K. 182020H WHEN TARGETS CONTINUED TO CLOSE RAPIDLY ORDERED MORTON TO OPEN FIRE.
- L. AT 182022H DIRECTED EDWARDS TO FIRE WARNING SHOT AHEAD OF CLOSING PAGE 3 RMFCR 417B S E C R E T TARGET ON HIS SIDE.
- M. 182023H MORTON CRASED FIRE, HITS OBSERVED, ONE TARGET DISAPPEARED OTHER OPENED RAPIDLY TO SOUTHWEST.
- N. AT 182025Z DIRECTED EDWARDS TO OPEN FIRE ON TARGET CLOSING ON HIS SIDE. FOUR HITS OBSERVED BY EDWARD TARGET APPEARED AND CEASED FIRE AT 182032H.

SECRET

SECRET

- O. 182028H MORTON FIRED WARNING SHOT AT TARGET BEARING 145-45000 WITH HYDROPHONE EFFECTS OPENED FIRE AT 2026H. THREE HITS OBSERVED TARGET FADED.
- P. BOTH SHIPS FIRED ON TARGET AT \$679-85\$\$\$\$ AT 2136 ONE DIRECT HIT BY MORTON AND FIVE HITS OBSERVED BY EDWARD. TARGET DISAPPEARED.
- Q. 182137H CEASED ALL FIRING.
- R. NO TARGETS VISUALLY SIGHTED. NO DESCRIPTION POSSIBLE.

 TOTAL ROUNDS FIRED BY MORTON 56-5 INCH 128-3 INCH. BY EDWARDS

 205 INCH 6005 INCH NO KNOWN ROUNDS FIRED AT EITHER MORTON OR EDWARDS.
- S. NO KNOWN TORPEDOES FIRED AT EITHER SHIP.
- T. ALL CONTACTS RADAR
- 3. OPINIONS TYPE SHIP NOT KNOWN COULD BE SWATOWS OUTSIDE OF GUN RANGE. IF SWATOWS ONLY EXPLANATION FOR NOT USING ALL OF SPEED IS UNSURE OF DESTROYER POSITIONS.

GP-3

TOP SECRET

Z 18155ØZ

FM JCS

TO UHPA/CINCPAC

INFO RUPB/CINCPACFLT

BT

TOPSECRET JCS 8790

1. ANSWERS TO FOLLOWING QUESTIONS REQUIRED ASAP

AT HIGHEST LEVELS:

- A. WAS IT INTENTIONAL ATTACK?
- B. WAS TARGET FIRING?
- C. WHAT WAS THE TARGET?
- D. WHAT MANEUVERS DID THEY MAKE?
- 2. REQUEST REPLY IN PARTS IF NECESSARY. OP-3

ZKZK OO DZI ZHA DELAA545LDA824ZDA327AHL6Ø5

DE 199B

ZKZK OO NOL NNN NSD NRL DE

P.L. 86-36

0 181614Z ZYH

FM USN 27

TO DIST QUEBEC/INDIA

PLUS ALL CVA NSG DETS WESTPAC

UNITS PREPARE FOR BATTLE UNQTE.

USN 467P

USN 27J

ZEM

SECRET KIMBO

2/Q/VHS/R46-64 ST22Ø FOR EVALUATION SIGINT READINESS BRAVO, OUTBOARD, REPORT NUMBER 2.

DRV SHIPPING COMMS REFLECT PRESENCE OF DESOTO PATROL.

AT 181419Z THE CARGO VESSEL THONG NHAT INFORMED HAIPHONG IN

A MULTI-SUBJECT MESSAGE THAT QTE THE ENEMY SHIP WAS SOUTHEAST

OF HON MATT AND AT 21Ø55 ((SIC)) ADDITIONAL ENEMY ((1GR U)).

DISTRIBUTION

(Supersed	M N2288 REV AUG 68 es N2288 REV JUN 6 d until exhausted)
	Precedence DIATE
ROM:	DTRNSA

INFO PRECEDENCE **IMMEDIATE**

NONE

DATE: 18 SEPTEMBER 1964

В B2

NSAPAC REP VIETNAM (2) TO: USN-27

ADP DRF

PØ5

INFO: USN-27J

B26 NSACC

TOPSECRETDINAR

B26/405/64

SUSPENSE E

WS 53Ø

HAVE URGENT REQUIREMENT HIGH LEVEL SOURCE FOR ANY SIGINT

ANSWERS TO FOLLOWING QUESTIONS RELATING TO CURRENT DESOTO INCIDENT:

- A. WAS IT INTENTIONAL ATTACK?
- B. WAS TARGET FIRING?
- C. WHAT WAS THE TARGET?
- D, WHAT MANEUVERS DID THEY MAKE?

This action directed by Gen. Blake.

DRAFTER	RELEASING OFFICER	RELEASED AT (ZULU)
Pol de luga	8 (CH/B26/324¢	18173Ø Z
/B26 Ø 5/ 47 1) of 1	
	AGI NR.	
P.L. 86-36		
		AGO NR.
<u> </u>		Ø9Ø96/18
REFERS TO MESSAGE	SECURITY CLASSIFICATION	DTG
o N		1817482
AGI 0		
ртс N	TOP SECRET DINAR	

NSA FORM N2288 REV AUG 63 (Supersedes N2288 REV JUN 61 to be used until exhausted)	SECKI		COPY NR.
ACTION PRECEDENCE	INFO PRECEDENCE	SPECIAL H INDLING	
PRIORITY	PRIORITY	NONE (LIZ) (IOH	DISTRIBUTION
ROM: DIRNSA		DATE: 18 SEP 64	ADP A
TO:			DRF A2 2
USA32			A232 P. L. 5 86-36
			B2 B231
			PØ5 PØ55
INFO:			Til
NSAPACREP PH.		NSA25	х3
NSAPAC REP V			
AFSS/FM (COU	RIER)		
SECRET KIMBO			
A2/ 3283			
1. DURING PERIOD OF	F SIGINT READINESS BR.	AVO OUTBOARD REQUIRE FOLI	.ow-
ING ACTIONS: REPORT	r (PRIORITY PRECEDENC	E) TO AND DIRNSA	
(DDI LIZ AND IOH) A	NY WEATHER REPORTING	THAT WOULD SUGGEST MOVEME	TVT
DEPLOYMENT OF VIETNA	AMESE/CHICOM FORCES.	GENERAL GUIDANCE PROVIDE	ZD
TECHINS 7002.	•		
• • • • • • • • • • • • • • • • • • • •	OUEST THE FOLLOWING F	ROM NORTH VIETNAMESE COMM	IINT
CATION ENTITIES:	gonor inn romowing in	TOTAL WOLLD VIDINGEDOUS COMME	NONE -
	EARING ON DRV AIR DEF	ENSE (VHZ) AND VHA/VHV	
COMMUNICATIONS.			
B. ALL HALF-HOURLY	WEATHER APPEARING ON	ANY VHT ENTITIES AND ON	
CSTG 50201.	RELEA	SING OFFICER	RELEASED AT (ZULU)
T T IISN	, CH A232,5196s	CAPT USN, CH A2	181715 Z
NG ADI OCK	, on A2)2, 11708	ORIT ODN, OH RE	1 or 2
	P.L. 86-36		AGI NR.
			AGO NR. Ø9Ø97/18
REFERS TO MESSAGE	SECUR	HTY CLASSIFICATION	181749Z
GO AGI			
DTG SUSPENSE	SECR	ET KIMBO	

(Supersedes N2288 REV JUN 61 to be used until exhausted)	SECRET KIMBO	COPY NR.
CTION PRECEDENCE	SECURITY CLASSIFICATION INFO PRECEDENCE SPECIAL H INDLING	
		DISTRIBUTION
ROM:	DATE: 18 SEP 64	
°O:		
. OTHER THAN NORMAL	Ly transmitted terminal air forecasts on vht	
INTITIES AND CSTB 502	Ø1,	
. OUT OF AREA/COUNT	THY WEATHER DATA REQUEST.	
. NORTH VIETNAMESE	WEATHER APPEARING ON ANY ENTITY.	
F. INTRODUCTION OF A	NY ENCRYPTION SYSTEMS	
ള് ആ കുന്നു പ്രധാനം നായ് ആ വരന്ത്ര വേണ്ടത്ത് അന്ത്രത്ത്വ	5 THE SERVICE HIS DIES OF THE HIS SERVICE TO SERVICE TO SERVICE THE HIS DIES OF THE HIS DIES O	
CONCUR: B23a	USAF	NSA25X3
B231,		P.L. 86-3
)	CAPT, USAF/A2321/4207s	
	CAPT, USAF/A2321/42Ø7s	
	CAPT, USAF/A2321/4207s	
	CAPT, USAF/A2321/4207s	
	CAPT, USAF/A2321/4207s	
RAFTER	CAPT, USAF/A2321/4207s	RELEASED AT (ZULU)
RAFTER		2
		PAGE PAGES 2 OF 2
		PAGE PAGES
		PAGE PAGES 2 OF 2 AGI NR. AGO NR.
REFERS TO MESSAGE		PAGE PAGES 2 OF 2 AGINR.
DRAFTER DOCUMENT MARKING REFERS TO MESSAGE GO	RELEASING OFFICER	PAGE PAGES 2 OF 2 AGINR. AGONR. Ø97/18

DE L	
ZKZK ZZ HHA NRL DE	
H/W CORRECTED COPY DESTROY ALL OTHERS	
DE1Ø1	
ZKZK ZZ HHA BRL DE	
Z 181945Z ZYH	
	\int
FN USN-27J	NSA25X3 P.L. 86-36
TO QUEBEC ONE/CHARLIE	1.11. 00 30
/AFSSO SAC	
AFSSO CONAD	
AFSSO TAC	
COMNAVFORJAPAN	
(USN 467P	
	
COMNAVPHIL	
COMTAIWANDEFCOM/US	

-SECRET-KIMBO-

ZEM

SECRETKIMBO

DESOTO SUPPORT

2/Q1/VHN/R2Ø-64 RPT 2/Q1/VHN/R2Ø-64 ST22Ø SPOT REPORT DRV PREPARATIONS AGAINST ATTACK.

1. IN A MESSAGE INTERCEPTED IN FOUR PARTS FROM 181719Z TO
181826Z FROM POSS BAI CHAY ADDRESSED TO ALL STATIONS AND THE
SWATOW PGM-S T-12Ø, T-134 AND THE SO-1 SUBCHASER T-227, TWO
AMERICAN DESTROYERS WERE REPORTED 4Ø NAUT MILES EAST OF HON MAT
(18-43N 1Ø5-57E). AN AREA DIRECTIVE WITHIN THE MESSAGE INDICATED
IT WAS PRIMARILY FOR NAVY AND AIR DEFENSE AND ALL STATIONS SHOULD
QUOTE COMPLETELY DISPERSE ((1GR U)) - REINFORCE AREAS - PREPARE MAINTAIN EXACTLY INTENTIONS ((1GR U)) ((MINHS-SIC)) ((1GR U)) HAS
JUST BEEN PUBLISIZED ((2GR U)) EXTERMINATE ENEMY UNQUOTE. THE
MESSAGE CONTINUED WITH A TONE THAT INDICATED FEAR ON AN ATTACK
AND INSTRUCTED THAT COMMUNICATIONS BE MAINTAINED IN THE AREA.
IT ENDED WITH QUOTE THE WARSHIP IS DOING EXACTLY WHAT ((1GR U))
SAID THAT IT WOULD UNQUOTE.

6\$4 18/1956Z SEP

P.L. 86-36

ZKZK OO RNI DE

0 181948Z ZYH

FM DIRNSA

TO OSCAR/VICTOR XRAY

USN-467P

ALL CVA NSG DETS WESTPAC

ZEM

SECRET KIMBO

2/0/VHN/R14-64 ST 22Ø

DRV ANTICIPATES ATTACK BY SOUTH VIETNAMESE VESSELS

FURTHER STUDY OF THE DRV NAVAL MESSAGE REPORTED IN 2/0/VHN/

B1Ø5-64 INDICATES THAT DRV NAVAL AUTHORITIES FEAR SOUTH VIETNAMESE

SHIPS MIGHT TAKE ADVANTAGE OF THE SITUATION IN THE GULF OF

TONKIN:

"NUMBER 32. TO ALL STATIONS: THE ENEMY IS ADVANCING TO PROVOKE ((US)). ALL STATIONS STRENGTHEN YOUR AREAS AND DISTINGUISH BETWEEN AMERICAN AND SOUTH VIETNAMESE SHIPS.

AVOID PROVOKING ((THEM)). ADOPT THE NEW OPERATIONAL GUIDELINES OF K-1 ((UNIDENTIFIED COMMAND AUTHORITY, NORTHERN FLEET AREA)). ALL STATIONS DISPERSE ((1 GR U)).

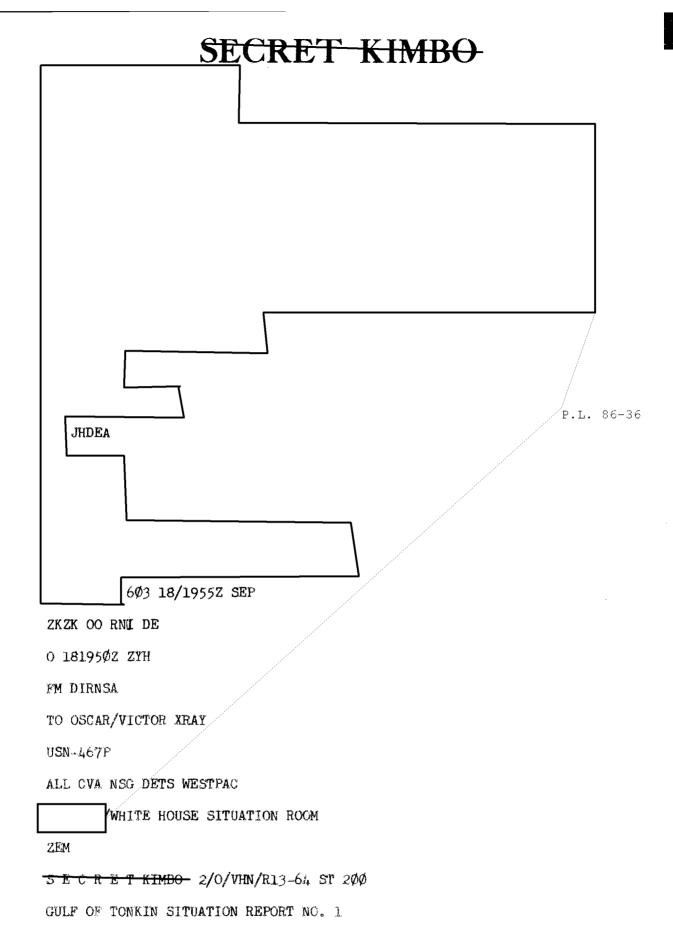
MAKE PREPARATIONS FOR EVERY POSSIBILITY AND BE READY TO DEFEND AGAINST SOUTH VIETNAMESE SHIPS TAKING ADVANTAGE OF THE ((PRESENCE OF)) U.S. SHIPS TO ATTACK THE SHORE.

((SIGNED))

THANH

COMMENT:

IN LIGHT OF THE ABOVE, IT APPEARS THAT THE DRV IS NOT ONLY APPREHENSIVE OF U.S. ACTIVITIES IN THE GULF OF TONKIN, BUT IS CONCERNED THAT THE SOUTH VIETNAMESE MAY LAUNCH RAIDS ALONG THE COAST OF THE DRV UNDER COVER OF ANY CONFUSION CAUSED BY THE PRESENCE OF U.S. SHIPS.



THROUGHOUT THE DAY OF 17 SEPTEMBER 1964, DRV NAVY MESSAGES INDICATED THAT THEY WERE AWARE OF THE PRESENCE OF U.S. DESTROYERS IN THE GULF OF TONKIN. THOUGH ONE MESSAGE ON THAT DAY ASKED A NAVAL ELEMENT IF IT HAD RECEIVED ORDERS TO FIGHT, THERE WERE NO FIRST INDICATIONS OF HOSTILE INTENT. MOST MESSAGES ALERTED FLEET ELEMENTS TO THE PRESENCE OF HOSTILE SHIPS AND ADVISED THEM TO GUARD AGAINST POSSIBLE ATTACK.

THE U.S. DESTROYERS BEGAN THE PATROL AT 2336Z, 16 SEPTEMBER. THEY FIRST CAME UNDER RADAR SURVEILLANCE AT \$\phi6\phi4\text{2}\$, 17 SEPTEMBER WHEN AN INDENTIFIED STATION PASSED A TRACKING ORIGINATED BY THE RADAR FACILITY AT WINH SON (17-57N 1\$\phi6-3\$\phie). NO FURTHER TRACKINGS WERE OBSERVED UNTIL \$\phi945Z\$, 17 SEPTEMBER WHEN HON MATT (18-48N 1\$\phi5-58E) BEGAN TO CONTINUOUSLY TRACK THE DESTROYERS THROUGH 1133Z; A SINGLE TRACKING WAS LATER OBSERVED AT 233\$\phiZ\$. VINH SON, WHICH ORIGINATED THE FIRST TRACKING AT \$\phi6\phi4Z\$, 17 SEPTEMBER DID NOT COMMENCE CONTINUOUS TRACKING UNTIL 2116Z\$, THAT DAY; ITS LAST TRACKING WAS NOTED AT 2227Z\$.

THE USS MORTON REPORTED THAT IT WAS FIRING ON A CLOSING TARGET AT 1233Z, 18 SEPTEMBER.

FOLLOWING ARE GISTS OF THE MORE SIGNIFICANT MESSAGES WHICH PRECEDED THE ATTACK ON THE U.S. DESTROYERS:

1702032: PORT WALLUT INFORMED ALL STATIONS AND SHIPS THAT THE SEVENTH FLEET WAS ACTIVE. ALL STATIONS AND SHIPS WERE FURTHER INFORMED THAT HEADQUARTERS REALIZED THAT THE ENEMY COULD ENTER THE GULF AND STEAM CLOSE TO THE SHORELINE THEREBY PROVOKING THE DRV. ALL SHIPS AND STATIONS WERE ORDERED TO GUARD AGAINST A POSSIBLE ENEMY ATTACK FROM THE AIR OR THE SEA AND OTHER

POSSIBLE PROVOCATIONS.

170418-

1710252: MESSAGE INTERCEPTED REPORTED TWO ENEMY DESTROYERS UNDER
OBSERVATION. DESTROYERS WERE THEN SHADOWED BY T-520
UNTIL 171550Z.

1704202: THE T-146 WAS INFORMED THAT THE "ENEMY HAS THE INTENTIONS
OF PROVOKING AND POSSIBLY ATTACKING BY MEANS OF THE
SEA AND AIR ROUTE." SHE WAS ORDERED TO CAMOUFLAGE,
PREPARE FOR A POSSIBLE ATTACK AND AWAIT FURTHER ORDERS.

170526Z: MESSAGE TO ALL STATIONS AND ALL VESSELS STATED THAT RADAR CONTACT HAD BEEN MADE WITH THE TWO (DESTROYERS).

1707142: BEN THUY INFORMED THE T-259, T-253 AND SUB-UNIT 2 THAT,
AT 1000G ON 17 SEPTEMBER THERE WERE TWO DESTROYERS
BEARING 99 DEGREES, RANGE 28 NAUTICAL MILES, COURSE
390 DEGREES, SPEED 18 KNOTS. THE OBSERVING SITE WAS
POSSIBLY VINH SON. ALL SHIPS WERE ORDERED TO EFFECT
ALERT CONDITION 1 AND COMMENCE PATROLS, GUARDING
AGAINST A POSSIBLE ATTACK.

1707222: MESSAGE TO DET 2, 253 AND 259: "AT PRESENT HAVE TWO
DESTROYERS TO THE NORTHWEST 25 NAUTICAL MILES GOING
SLOWLY TO THE SOUTH. 90 MILES FROM DONG HOI ((THERE IS))
ONE AIRCRAFT CARRIER.

170830Z: AN UNIDENTIFIED FLEET ACTIVITY ASKED SUB-UNIT 6 IF IT

HAS RECEIVED ORDERS TO FIGHT. THE SIGNIFICANCE OF

THIS ORDER IS UNDETERMINED.

172115Z: TRACKING REPORTS FROM VINH SON PLACED TARGET(S) AT APPROXIMATE POSITION OF 18-33N 106-46E, COURSE 299.

172338Z: MESSAGE STATED THAT "TWO ENEMY DESTROYERS OBSERVED AT

1118 AT 1725. LOST THE TARGET - TURNED OVER SHADOWING RESPONSIBILITY TO THE 520."

1802472: A MESSAGE PASSED FROM AN UNIDENTIFIED VESSEL TO AN UNIDENTIFIED SHORE BASED SHIPPING NET CONTROL STATION STATED: "CAN SEE CLEARLY NUMBER 946 AND 950. PREPARING FOR BATTLE." THE NUMBER OF THE USS EDWARDS DD IS 950 AND THE USS MORTON DD IS 948. AT THE TIME OF INTERCEPT THE TWO U.S. DESTROYERS PASSED TWO FISHING VESSELS AT A DISTANCE OF 2,000 YDS.

180255Z: MESSAGE STATED POSITION OF TWO DESTROYERS.

180418Z: THE CARGO VESSEL THONG-NNAT INFORMED HAIPHONG THAT THE ENEMY SHIP WAS HEADING FROM THE SOUTH ON A NORTHERLY COURSE.

1810382: MESSAGE TO ALL STATIONS WARNING THEM OF THE ENEMY
ADVANCING TO PROVOKE THEM. STATIONS ARE ORDERED TO
STRENGTHEN THEIR AREAS, DISTINGUISH BETWEEN U.S. AND
SOUTH VIETNAMESE SHIPS, AND AVOID PROVOKING THEM.
MESSAGE ALSO WARNED AGAINST SOUTH VIETNAMESE SHIPS
TAKING ADVANTAGE OF THE PRESENCE OF U.S. SHIPS TO
ATTACK THE SHORE.

(Supersec	RM N2288 REV AUG 63 des N2288 REV JUN 61 ed until exhausted)	SECRE	CLASSIFICATION	COPY NR.
	PRECEDENCE	INFO PRECEDENCE PRIORITY	SPECIAL H. INDLING NONE	
	PRICEITY	FRIORIII.	NONE	DISTRIBUTION
₩0M1	DIRNSA	DA	ATE: 18 SEP 64	A A2 2
O:	AFSSO SAC			A234 5
NFO	AESSO AWS			AFNICC(FM)
Mr.C	AFNICC (COURTER	(1)		PØ5
	NSA REP SAC			ADP DRF
E U	H E T KIMBO			B2 B23
2/328	37			Disc)
FSSO	SAC PASS TO SIO	DET 1, 3WW		
FSSO	AWS PASS TO STO	AWS		
			NAME OF THE PARTY	
التالك فكالتار	or charact rundomo.	C OF APPROXITENCE COMPACTOR	ONS FOR GULF OF TONKIN	
		1. 234/4933s	Alert Readiness BRAVO Outb	
			<u> </u>	
RAFTE	R	RELEASI	NG OFFICER	181955 2
	MAJ. USA	F, CH A234 4933s	CAPT, USN, CHA2, 47	PAGE PAGE
, o c o m e	OF CHARRIES			aginr.
				AGO NR.
				Ø9234/18
REFERS	TO MESSAGE N	\$ E CURT	TY CLASSIFICATION	182Ø34Z
AGI	0			COS DE LOS DE L'ANGLES
OTG	N.	SECRE	T KIMBO	
SUSPEN	ISE ¹ / ₂			

DTG SUSPENSE

NA FORM N2288 REV AUG 63 (Supersede's N2288 REV JUN 61 to be used until exhausted)	TOP SECRET DINAR	COPY NR.	
			maginamik Madin (n. 15.) pomodel artista (h. 15.) pomodel artista (h. 15.)
		PA	Z AGES
		AGO NR.	
REFERS TO MESSAGE	SECURITY CLASSIFICATION	Ø9238/18 BTS 182Ø38Z	
AGI		τοκήλου	

ISA FORM N2288 REV AUG. 63 Supersedes N2288 REV JUN 61 o be used until exhausted)		CRET DIN	IAR	COPY NR.	
ACTION PRECEDENCE	INFO PRECEDENCE	SPECIAL HANDL	ING		
				DISTRIBUTION	
- <u>404</u> .		DATE.	\	DISTRIBUTION	
DRAFTER	RELE	ASING OFFICER		RELEASED AT (ZUL	
DRAFTER	RELE	ASING OFFICER			2
	RELE	ASING OFFICER		PAGE	PAGE
	RELE	ASING OFFICER			2
	RELE	ASING OFFICER		PAGE 2 OF	PAGE
	RELE	ASING OFFICER		PAGE 2 OF AGI NR. AGO NR.	PAGE 4
DOCUMENT MARKING				2 of Agi NR. AGO NR. 238/1	PAGE 4
DOCUMENT MARKING		ASING OFFICER		PAGE 2 OF AGI NR. AGO NR.	PAGE 4
REFERS TO MESSAGE				2 of Agi NR. AGO NR. 238/1	PAGE 4
DRAFTER DOCUMENT MARKING REFERS TO MESSAGE J AGI DTG	secu		KT A D	2 of Agi NR. AGO NR. 238/1	PAGE

NSA FORM N2288 REV AUG 63 (Supersede s N2288 REV JUN 61 to be used until exhausted)

TOP SECRET DINAR

COPY NR.

to be used until exhausted)	SECURITY CLASSIFICATION	
ACTION PRECEDENCE	INFO PRECEDENCE SPECIAL HANDLING	
	L	DISTRIBUTION
FROM:	DATE:	
r ROM2	VATE	i
		기
		1 1
		1 1
		1 1
		RELEASED AT (ZULU)
		-
		PAGE PAGES
DOCUMENT MARKING		3 of 4
		AGI NR.
		AGO NR.
		238/18
REFERS TO MESSAGE	SECURITY CLASSIFICATION	DYG
3		
AGI		
DTG	TOP SECRET DINAR	
SUSPENSE	ì	I

NSA FORM N2288 REV AUG 63 (Supersede s N2288 REV JUN 61 to be used until exhausted) COPY NR. ACTION PRECEDENCE INFO PRECEDENCE SPECIAL HANDLING Non - Responsive DISTRIBUTION FROM: DATE: TO: DRAFTER RELEASING OFFICER RELEASED AT (ZULU) Z PAGE PAGES DOCUMENT MARKING 4 OF AGI NR. AGO NR. 238/18 REFERS TO MESSAGE SECURITY CLASSIFICATION 0 AGI TOP SECRET DINAR DTG SUSPENSE

NSA FORM N2288 REV AUG 63 (Supersedes N2288 REV JUN 61 to be used until exhausted)

SECRET KIMBO

COPY NR.

ACTION PRECEDENCE
IMMEDIATE

INFO PRECEDENCE NONE SPECIAL H. INDLING

NONE

ROM: DIRNSA

DATE: 18 SEPTEMBER 1964

DRF ADP

DISTRIBUTION

To: DIA/

DIA/ISIC (CIIC) ATTN COL GASPARD JCS J3 (JRC CDE FITZWATER)

B2 B26

В

SECRET KIMBO

B21

B2Ø5/323/64

B22 B23

SUBJECT: DESOTO SURVEILLANCE

PØ5 NSACC

- 1. PURSUANT TO TELEPHONIC REQUIREMENT THIS DATE FOLLOWING INFORMATION IS SUPPLIED. INFORMATION ALSO RELEASED AS 2/0/VHN/R13-64 18195ØZ.
- 2. THROUGHOUT THE DAY OF 17 SEPTEMBER 1964, DRV NAVY MESSAGES INDI-CATED THAT THEY WERE AWARE OF THE PRESENCE OF U.S. DESTROYERS IN THE GULF OF TONKIN. THOUGH ONE MESSAGE ON THAT DAY ASKED A NAVAL ELEMENT IF IT HAD RECEIVED ORDERS TO FIGHT, THERE WERE NO FIRM INDICATIONS OF HOSTILE INTENT. MOST MESSAGES ALERTED FLEET ELEMENTS TO THE PRESENCE

THE U.S. DESTROYERS BEGAN THE PATROL AT 2336Z, 16 SEPTEMBER.

THEY FIRST CAME UNDER RADAR SURVEILLANCE AT Ø6Ø4Z, 17 SEPTEMBER WHEN AN UNIDENTIFIED STATION PASSED A TRACKING ORIGINATED BY THE RADAR FACILITY AT VINH SON (17-57N 1Ø6-3ØE). NO FURTHER TRACKINGS WERE OBSERVED UNTIL Ø945Z, 17 SEPTEMBER WHEN HON MATT (18-48N 1Ø5-58E)

BEGAN TO CONTINUOUSLY TRACK THE DESTROYERS THROUGH 1135Z;

F HOSTILE SHIPS AND ADVISED THEM TO GUARD AGAINST POSSIBLE ATTACK.

DRAFTER	RELEASIN	G OFFICER	RELEASED AT (ZULU)	
CH B2Ø51/5174s CH B2Ø51/5174s		18213Ø Z PAGE PAGES 1 of 5 AGINR.		
REFERS TO MESSAGE	SECURITY	Y CLASSIFICATION	Ø9294/18	
a io		. •	182133Z	
DTG SUSPENSE	SECRE	T KIMBO		

NSA FORM N2288 REV AUG 63 (Supersedes N2288 REV JUN 61 to be used until exhausted)

SECRET KIMBO

COPY NR.

DISTRIBUTION

ACTION PRECEDENCE

INFO PRECEDENCE

SPECIAL H. WIDLING

ROM

DATE:

TO

A SINGLE TRACKING WAS LATER OBSERVED AT 233\(\phi\)Z. VINH SON, WHICH ORIGINATED THE FIRST TRACKING AT \(\phi\)6\(\phi\)4Z, 17 SEPTEMBER DID NOT COMMENCE CONTINUOUS TRACKING UNTIL 2116Z, THAT DAY; ITS LAST TRACKING WAS NOTED AT 2227Z.

THE USS MORTON REPORTED THAT IT WAS FIRING ON A CLOSING TARGET AT 1233Z, 18 SEPTEMBER.

FOLLOWING ARE GISTS OF THE MORE SIGNIFICANT MESSAGES WHICH PRECEDED THE ATTACK ON THE U.S. DESTROYERS:

170203Z: PORT WALLUT INFORMED ALL STATIONS AND SHIPS THAT THE SEVENTH FLEET WAS ACTIVE. ALL STATIONS AND SHIPS WERE FURTHER INFORMED THAT HEADQUARTERS REALIZED THAT THE ENEMY COULD ENTER THE GULF AND STEAM CLOSE TO THE SHORELINE THEREBY PROVOKING THE DRV. ALL SHIPS AND STATIONS WERE ORDERED TO GUARD AGAINST A POSSIBLE ENEMY ATTACK FROM THE AIR OR THE SEA AND OTHER POSSIBLE PROVOCATIONS.

170418-

171Ø25Z: MESSAGE INTERCEPTED REPORTED TWO ENEMY DESTROYERS UNDER
OBSERVATION. DESTROYERS WERE THEN SHADOWED BY T-52Ø

		j
DRAFTER	RELEASING OFFICER	RELEASED AT (ZULU)
DOCUMENT MARKING		PAGE PAGES
		2 of 5
		AGI NR.
		AGO NR.
		294/18
REFERS TO MESSAGE	SECURITY CLASSIFICATION	BYG.
10		
AGI		
DTG	SECRET KIMBO	}
SUSPENSE	SECRET KIMBO	

NSA FORM N2288 REV AUG 63 (Supersedes N2288 REV JUN 61 COPY NR. to be used until exhausted) ACTION PRECEDENCE INFO PRECEDENCE DISTRIBUTION .cOMe DATE TO UNTIL 17155ØZ. THE T-146 WAS INFORMED THAT THE QTE ENEMY HAS THE INTENTIONS 17Ø42ØZ: OF PROVOKING AND POSSIBLY ATTACKING BY MEANS OF THE SEA AND AIR ROUTE. UNQTE SHE WAS ORDERED TO CAMOUFLAGE. PREPARE FOR A POSSIBLE ATTACK AND AWAIT FURTHER ORDERS. 1705262: MESSAGE TO ALL STATIONS AND ALL VESSELS STATED THAT RADAR CONTACT HAS BEEN MADE WITH THE TWO (DESTROYERS). 1707142: BEN THUY INFORMED THE T-259, T-253 AND SUB-UNIT 2 THAT, AT 1000G ON 17 SEPTEMBER THERE WERE TWO DESTROYERS BEARING A 99 DEGREES, RANGE 28 NAUTICAL MILES, COURSE 390 DEGREES, SPEED 18 KNOTS. THE OBSERVING SITE WAS POSSIBLY VINH SON. ALL SHIPS WERE ORDERED TO EFFECT ALERT CONDITION 1 AND COMMENCE PATROLS, GUARDING AGAINST A POSSIBLE ATTACK. MESSAGE TO DET 2, 253 AND 259: QTE AT PRESENT HAVE TWO DESTROYERS TO THE NORTHWEST 25 NAUTICAL MILES GOING SLOWLY TO THE SOUTH. 90 MILES FROM DONG HOI (THERE IS) ONE AIRCRAFT CARRIER UNQUOTE. 170830Z: AN UNIDENTIFIED FLEET ACTIVITY ASKED SUB-UNIT 6 IF IT HAD

DRAFTER	RELEASING OFFICER	RELEASED AT (ZULU)
		2
		PAGE PAGES
DOCUMENT MARKING		3 0 = 5
		AGI NR.
		AGO NR.
		294/18
REFERS TO MESSAGE	SECURITY CLASSIFICATION	ъта.
AGI		
DTG	SECRET KIMBO	
SUSPENSE	ODORDI KIMBO	İ

NSA FORM N2288 REV AUG 63 (Supersedes N2288 REV JUN 61 to be used until exhausted)

SECRET

COPY NR.

INFO PRECEDENCE

SPECIAL HANDLING

ACTION PRECEDENCE DISTRIBUTION . ..OM: DATE TO: RECEIVED ORDERS TO FIGHT. THE SIGNIFICANCE OF THIS ORDER IS UNDETERMINED. 172115Z: TRACKING REPORTS FROM VINH SON PLACED TARGET(S) AT APPROXIMATE POSITION OF 18-33N 106-46E, COURSE 299. 172338Z: MESSAGE STATED THAT QTE TWO ENEMY DESTROYERS OBSERVED AT 1118 AT 1725. LOST THE TARGET-TURNED OVER SHADOWING RESPONSIBILITY TO THE 520 UNQUOTE. 1802472: A MESSAGE PASSED FROM AN UNIDENTIFIED VESSEL TO AN UNIDENTIFIED SHORE BASED SHIPPING NET CONTROL STATION STATED: QTE CAN SEE CLEARLY NUMBER 946 AND 950. PREPARING FOR BATTLE UNQTE. THE NUMBER OF THE USS EDWARDS DD IS 950 AND THE USS MORTON DD IS 948. AT THE TIME OF INTERCEPT THE TWO U.S. DESTROYERS PASSED TWO FISHING VESSELS AT A DISTANCE OF 2.000 YDS. 1802552: MESSAGE STATED POSITION OF TWO DESTROYERS. 18**9**418Z: THE CARGO VESSEL THONG-NHAT INFORMED HAIPHONG THAT THE ENEMY SHIP WAS HEADING FROM THE SOUTH ON A NORTHERLY COURSE.

DRAFTER	RELEASING OFFICER	RELEASED AT (SULU)	
DOCUMENT MARKING		PAGE PAGES	
		AGI NR.	
		AGO NR. 294/18	
REFERS TO MESSAGE	SECURITY CLASSIFICATION	DTG.	
2			
AGI		1	
DTG	SECRET KIMBO	}	
SUSPENSE	OLCIALI KIMDO		

NSA FORM N2288 REV AUG 63 (Supersedes N2288 REV JUN 61 to be used until exhausted)

SECRET KIMBO

COPY NR.

DISTRIBUTION

ACTION PRECEDENCE

INFO PRECEDENCE

SPECIAL HANDLING

. AOM

DATE:

TO:

181Ø38Z: MESSAGE TO ALL STATIONS WARNING THEM OF THE ENEMY
ADVANCING TO PROVOKE THEM. STATIONS ARE ORDERED TO
STRENGTHEN THEIR AREAS, DISTINGUISH BETWEEN U.S. AND
SOUTH VIETNAMESE SHIPS, AND AVOID PROVOKING THEM.
MESSAGE ALSO WARNED AGAINST SOUTH VIETNAMESE SHIPS
TAKING ADVANTAGE OF THE PRESENCE OF U.S. SHIPS TO ATTACK
THE SHORE.

M/R: Response to DIA request for SIGINT reflections of DRV surveillance of Desoto Patrol. This satisfied PROD Requirement 562-64.

DRAFTER	RELEASING OFFICER	RELEASED AT (ZULU)
		3
		PAGE PAGES
DOCUMENT MARKING		5 05 5
		AGI NR.
		AGO NR.
		294/18
REFERS TO MESSAGE	SECURITY CLASSIFICATION	ътв.
D		
AGI		
DTG	-SECRET KIMBO	ł
SUSPENSE	ODCINET KINDO	

TOP SECRET

ZKZK MO ZSL ZLA AOH HII DE

SPS 497

OO RUEPCR

DE RUEPCR 8Ø 18/Ø31ØZ

0 1903092

FM JCS

RUEPCR/WHITE WHITE

RUEHCR/STATE DEPT

RUEPIA/CIA

RUEPCR/NSA

P 182343Z

FM CINCPAC

TO AIG 929

INFO RUHPHR/CINCUSARPAC

RUHPM/CINCPACFLT

RUHLKM/CINCPACAF

RUMSMA/COMUSMACV

RUAMC/COMUSKOREA

RUAGFL/COMUSTDC

RUAUAZ/COMUSJAPAN

RUMFS/CINCPACREP PHIL

RUKDAG/CINCAL

RUWGALB/CINCNORAD

RUFLC/USCINCEUR

RUAPAL/USCINCSO

RUCJHK/CINCSTRIKE

RUECBAC/CINCLANT

RUHPCR/CINCSAC

TOP SECRET

54

TOP SECRET

RUHPHK/CINCPAC ADV RUMGO/CINCPAC ACC

BT

TOPSECRET

TONKIN GULF (U)

SITREP 1 THROUGH 181200Z

1. AT 181143Z GULF OF TONKIN DESOTO PATROL CONSISTING OF DD'S MORTON AND EDWARDS MADE RADAR CONTACT WITH SURFACE TARGETS CLOSING AT SPEEDS FROOM 22-35 KNOTS. WARNING SHOTS FIRED, TARGETS CONTINUED CLOSING. TARGETS ENGAGED DURING PERIOD 18112ØZ TO 181337Z. ESTIMATED FOUR TO FIVE TARGETS TAKEN UNDER FIRE.

NO TARGETS VISUALLY SIGHTED. NO KNOWN ROUND OR

PAGE REPCR 80 TOPSECRET

TORPEDOES FIRED AT EITHER DD.

- 2. AREA TO BE SEARCHED AT DAYLIGHT FOR EVIDENCE. PREPARATIONS
 BEING MADE FOR POSSIBLE RETALIATORY ACTION BY PACFLT AND
 PACAF UNITS.
- 3. RESUMPTION OF DESOTO PATROL AWAITING JCS APPROVAL.
- 4. 20 F-100'S DIRECTED PROCEED CLARK AND DANANG.
- 5. NO OTHER ACTIONS ORDERED. GP 3

BT

TOP SECRET

(unclassified until filled)

NSA FORM N2288 REV AUG 63 (Supersedes N2288 REV JUN 61 to be used until exhausted)

SECRET

COPY NR.

to be used until exhausted) SECURITY CLASSIFICATION			
ACTION PRECEDENCE	INFO PRECEDENCE SPECIAL HANDLING		
IMMEDIATE	IMMEDIATE	-COMENT CHAI	ANTELS :
		Y Y2464 Y Y114N	INCLS IDISTRIBUTION
			•
			7 <u>LU)</u>
			<u> </u>
			PAGES
			<u>1</u>
			AGI NR.
			AGO NR.
REFERS TO MESSAGE	6871161	TY CLASSIFICATION	Ø9ØØ2/19
	Jecon	Candor ton tron	1
5 0			19Ø134Z
AGI	FANDLE VIA CO	OMINT CHANNELS ONLY	
DTG	- S	ECRET	
SUSPENSE	1		

ZIZI PP ZLA HII AOH ZAD DE

PP RUEPCR

DE RUEPCR 95 19/0537Z

P 19Ø536Z

FM JCS

INFO RUEPWW/WHITE HOUSE

RUEHCR/STATE DEPT

RUEPIA/CIA

RUEPCR/NSA

1901522

FM CINCPAC

TO TUHLHL/CINCPACFLT

INFO RUMFCR/COMSEVENTHFLT

RUMFCR/CTF 77

RUMFCR/CTG 77.6

RUMFCR/CTG 77.6

RUMFCR/CTU 77.6.6

RUEKDA/JCS

BT

SECRET

DESOTO INCIDENT (U)

1. I APPRECIATE THE EFFORTS OF ALL COMMANDS CONCERNED IN THEIR EFFORTS TO KEEP ME AND HIGHER AUTHORITY INFORMED AS EVENTS UNFOLDED IN THE LATEST TONKIN GULF INCIDENT OF 18 SEP. NEVERTHELESS, THE INFORMATION RECEIVED WAS NEITHER SUFFICIENTLY COMPLETE NOR SUFFICIENTLY TIMELY TO MAKE A RAPID AND FACTUAL ANALYSIS OF THE OCCURRENCE IN ORDER TO DETERMINE THE PROPER COURSE OF ACTION. IN THIS INSTANT, THROUGH POSSIBLY NO FAULT OF YOUR OWN, THERE IS STILL NO CONCRETE EVIDENCE THAT

SECRET

THE DESOTO PATROL DESTROYERS WERE ACTUALLY UNDER ATTACK. THIS IS

PAGE 2 RUHLHQ 3202 SECRET

A VITAL PIECE OF INFORMATION DIRECTLY BEARING ON FUTURE ACTIONS. THE POSITIVE TO NEGATIVE VERIFICATION OF THIS INFORMATION IS STILL LACKING SOME 13 HOURS AFTER THE INCIDENT.

2. I WANT TO FULLY IMPRESS UPON ALL CONCERNED THE VERY GREAT
NEED FOR MINUTELY DETAILED INFORMATION TO BE TRANSMITTED TO ME AND
HIGHER AUTHORITY BY THE FASTEST MEANS POSSIBLE. EACH AND EVERY
OFFICER IN COMMAND AUTHORITY IS RESPONSIBLE FOR ENSURING THAT
THE FLOW OF INFO FROM ON-THE-SCENE IS PROMPT, CONTINUOUS AND DETAILED.



ZKZK PP ZAD DEAN

ZKZK PP ZSL ZLA AOH HII DE

PP RUEPCR

DE RUEPCR 104 19/06412

P 19Ø64ØZ

FM JCS

INFO RUEPWW/WHITE HOUSE

RUEHCR/STATE

RUEPIA/CIA

RUEPCR/NSA

19Ø1542

FM CINCPAC

TO RUHLHL/CINCPACFLT

INFO RUMSMA/COMUSMACV

RUEKDA/JCS

RUMFSS/COMSEVENTHFLT

BT

SECRET

DESOSO (U)

- A. MY QOPPRUZ
- B. JCS 8838 DTG 182358Z
- 1. REF A DIRECTED COMPLIANCE REF B FOR COMPLETION THIRD DAY DESOTO PATROL 19 SEPT HOTEL.
- 2. BE PREPARED ON 20 SEPT HOTEL TIME TO INITIATE OR REPEAT PATROL IN ACCORDANCE WITH ORIGINAL THREE DAY ITINERARY.

 DO NOT INITIATE UNTIL DIRECTED BY GINCPAC.

SECRET

3. OPLAN 34A MAROPS WILL NOT BE INITIATED UNTIL COMPLETION DESOTO PLUS 24 HOURS. GP

SECRET

ZKZK OO NRL HOL HHA DE

DE YADNHV 1Ø 19/Ø23ØZ SEP
ZKZK OO RNI NRT NOL HHA DE
0 19Ø227Z ZYH
FM USN 27J
TO QUEBEC ONE ALFA
AFSSO CONAD
AFSSO SAC
AFSSO TAC
PLUS USN 467P
COMNAVPHIL
ALL CVA DETS WESTPAC

SECRET KIMBO

ZEM

2/Q1/VHN/R22-64 ST22Ø SIGINT READINESS BRAVO, OUTBOARD REPORT NUMBER 1

INITIAL REFLECTION THIS STA NAVAL ACTION/ENGAGEMENT NOTED DRV COMMS FROM SOUTHERN FLEET ACTY, POSS BEN THUY, INTCPTD $19\phi\phi5\phi$ Z STATING QTE THE ENEMY FIRED AT THE SHIP AND ONLY THEN WAS ABLE TO FIRE AGAIN UNQTE.

COMMENT: THE STATEMENT PROBREFERS TO THE FIRING OF WARNING SHOTS
BY THE US SHIPS AND WHEN NO ATTEMPT TO ALTER COURSE TAKEN THEM
THE US SHIPS JUSTIFIED IN FIRING FOR EFFECT

(uncrassified until filled)

19Ø238Z

(Supersedes N2288 REV JUN 61 to be used until exhausted)	-C	ONFIDENTIAL SECURITY CLASSIFICATION	COPY NR.		
action precedence FLASH	INFO PRECEDENCE		CHANNELS ONLY		
T DADIT	THUBLATE	THAIDE VIA COMINI	DISTRIBUTION		
ROM: DIRNSA	,	DATE: 19 SEPTEMBER 1964	DIR ADN		
TO: NSAPAC REP VIE	ADP PØ5				
INFO: HQ NSAPAC	PØ55 D31				
CONFIDENTIAL COMINT CHANNELS D32 B					
B2Ø5/324	B2 B26				
ACUTELY AWARE HERE OF COMPLETE BREAKDOWN CRITICOM CIRCUIT BETWEEN T1					
SAIGON AND PHU BAI AND ELSEWHERE IN YOUR GENERAL AREA. IN VIEW					
PRESENT SIGINT READINESS BRAVO OUTBOARD THE DIRECTOR REQUESTS YOU					
IMMEDIATELY TAKE ALL NECESSARY STEPS TO ESTABLISH COMMUNICATIONS					
WITH PHU BAI BY CRITICOM OR WHATEVER OTHER MEANS AVAILABLE.					
CANNOT OVER EMPHASIZE URGENCY OF THIS MATTER. IF ALL EFFORTS TO					
ESTABLISH ELECTRONIC COMMUNICATIONS FAIL, SUGGEST COURIER BY					
UOTROD AIRCRAFT. RESPONSE REQUESTED BY THE DIRECTOR					
CONCUR: GEN DAVIS					
M/R: In addition to steps being taken locally to correct communications deficiencies, subject message intended to obtain all possible help from Saigon.					
DRAFTER	·	RELEASING OFFICER	RELEASED AT (ZULU)		
WATCH	OFFICER B2	LTCOL USAF, CHB2Ø5	190233 Z PAGE PAGES		
			1 OF 1		
	P.L. 86-3	36	AGO NR.		
REFERS TO MESSAGE	1	SECURITY CLASSIFICATION	Ø9ØØ6/19		

N AGI 0 DTG SUSPENSE E

HANDLE VIA COMINT CHANNELS ONLY

SPOT REPORT 19 SEPTEMBER 1964 DIST: O/VX PLUS NSA25X3 ALL CVA NSG DETS WESTPAC ST 16Ø 18 AND 19 SEPTEMBER

SECRET KIMBO

ලිට

CONFIDENTIAL

DE

ZKZK ZZ RNI DE

P.L. 86-36

ZEL

EE

17 19/Ø411Z SEP

ZKZK ZZ RNI DE

Z 19Ø41ØZ ZYH

FM NSAPAC REP VIETNAM (C)

TO DIRNSA (ATTN DIRECTOR AND T1)

INFO HQ NSAPAC

ZEM

CONFIDENTIAL COMINT CHANNELS

CITE: F46/2954 SW 6Ø3 SH 2Ø26

PRESENT STATUS OF COMMUNICATIONS CRS SAIGON

- 1. PRESENTLY ONE CIRCUIT IS OPERATIONAL FROM CRS SAIGON. ALFA
 CIRCUIT BECAME OPERATIONAL AT Ø8ØØ LOCAL. CIRCUIT WAS IN AND OUT

 BROM 133Ø LOCAL 18 SEP TO Ø8ØØ LOCAL 19 SEP. BRAVO CIRCUIT STILL OUT.
- A. BACKLOG AT PHU BAI FOR CRS SAIGON:

IMMEDIATE - NONE

PRIORITY - Ø FOR 626 AND 4Ø FOR USM-9

B. BACKLOG CRS SAIGON TO PHU BAI:

IMMEDIATE - 20

PRIORITY - 20

- C. ZVA BACKLOG IMMED 40 PRIORITY 20
- 2. CIRCUIT OUTAGE DDNC 1962 AND 1H16.

AT \$\phi 53 \phi Z\$ 18 SEPT 1964 CRITICOMM CIRCUITS DDNC 1962 AND 1H16 WERE LOGGED OUT THIS STATION BECAUSE OF EQUIPMENT TROUBLES BETWEEN HUE AND PHU BAI (BIRD DOG VHF) AT \$\phi 8 \phi \phi Z\$ 18 SEPT 1964 THIS STATION NOTIFIED HAT VOA WAS \$\phi VER RIDING THE FREQUENCY USED ON DDNC 1962 AND 1H16.

CONFIDENTIAL

CONFIDENTIAL

THIS PROBLEM WAS ELIMINATED AT 1215Z 18 SEPT 1964. AT THIS IMX FREQUENCIES WERE AVAILABLE BUT THE TCC~2Ø'S WERE STILL INOPERABLE. THE CONDITIONS EXISTING WERE PASSED ON TO ADVON OLL TEST FOR CORRECTION. 39TH SIGNAL BN. (ADVON TOL TEST) IS THE RESPONSIBLE AGENCY FOR THESE TWO UP COUNTRY CIRCUITS.

BY 2372Z 18 SEPT 1964, THE CONFIGURATION OF DDNC 1962 WAS CHANGED TO ONE USING TH-5'S AND THE AN/GRC-10.

2358Z 18 SEPTEMBER 1964. DDNC 1962 WAS FULLY OPERATIONAL AND AVAILABLE FOR TRAFFIC.

THIS STATION NOTIFIED THAT REPAIRS WERE ON THEIR WAY TO HUE TO

ATTEMPT REPAIRS ON TCCAWP'S. UNTIL SUCH REPAIRS ARE ACCOMPLISHED THIS

STATION HAS ONLY ONE (1) CIRCUIT AVAILABLE. AN RVN CIRCUIT HAS BEEN

PRE-EMPTED FOR DDN: 1962.

OUTAGES ON DDNC 1962 AND 1H16

180530 - 180800Z - TCC-20

180800 - 181215Z - TCC-20 AND VOA

18125 - 182312Z - CCAWP

182312 - 182358Z - RESTATED SSNCH CIRCUIT ALIGNMENT.

- 3. MACV STAFF, J6, 39TH SIGNAL, 3RD RRU PROVIDING EVERY EFFORT AVAILABLE TO RESTORE COMM.
- 4. STANDING BY FOR APPROVAL OF ALRERAGE PLAN CO. MOVE LEASTED

 AS SUGGESTED IF SITUATION DOES NOT IMPROVE.

CONFIDENTIAL

TOP SECRET

ZKZK OO ZAD DE

ZKZK OO ZSL ZLA AOH HII DE

OO RUEPCR

TO NSA

RUMGUN 116 19/Ø438Z

Z 19Ø438Z

FM CTG SEVEN SEVEN PT SIX

TO RUATUD/BVKG/COMSEVENTHFLT

-RUHLHL/CINCPACFLT

INFO RUEKDA/JCS

RUECW/CNO

RUHLHQ/CINCPAC

RUMFUI/74KT/CTF SEVEN SEVEN

RUEPCR/WHITE HOUSE

RUEPCR/STATE DEPT

RUEKDA/SEC DEF

RUEPIA/CIA

RUEPCR/DIRNSA

RUMJIR/AMEMB SAIGON

RUMSMA/COMUSMACV

RUMFS/COMNAVPHIL

RUMFCR/CTU SEVEN SEVEN PT SIX PT SIX

RUMSJB/M3TC/CTU SEVEN ZERO PT TWO PT ONE

RUEAHQ/DIA

BT

TOPSECRET __

TONKIN GULF DESOTO PATROL (S)

SITREP EIGHT

TOP SECRET

TOP SECRET

- A. COMSEVENTHELT 120633Z
- B. MY 182110Z

QMV AIR SEARCH IN PROGRESS CONTINUOUSLY FOR ATTACK

EVIDENCE SINCE LAST REPORT. ALH AND ELB SEARCH ACFT

AUGMENTED BY A3B ACFT FIRST LIGHT SEARCH CONCENTRATED AREA BOUNDED

BY FOL COORDINATES:

PAGE TWO RGUN 116 TOPSECRET

19-ØØN, 1Ø6-ØØE/19-ØØN, 1Ø6-15E

19-Ø5N, 1Ø6-53E/18-35N, 1Ø7-2ØE

- 2. VISUAL SEARCH SOMEWHAT HAMPERED BY 5-600 FT CEILINGS
 3NM (EST) VISIBILITY: HOWEVEROTS EST COMPLETE
 VISUAL AND RADAR COVERAGE, NO, RPT NO SURE CONTACTS AND NO
 DEBRIS OR OTHER ATTACK EVIDENCE LOCATED OR DETECTED.
- 3. GAST TWO SEARCH AlH DUE LAND CONSTEL 190630Z.

 NEGATIVE SEARCH RESULTS REPORTED WHILE AIRBORNE.
- 4. USS COLUMBUS PROCEEDING RDVU WITH AND REFUEL USS MORTON/EDWARDS POSIT 17N, 108E ABT 191100Z.
- 5, STRIKE PREPARATIONS IN PROGRESS.

GF-1

63

SECRET KIMBO

DE22 19/Ø53ØZ	
ZKZK OO RNI NRL NOL HHA DE	
O 19Ø525Z ZYH	
FM USN 27J	
TO QUEBEC ONE/ALFA	P.L. 86-36
ZMDOZKC/AFSSO CONAD	
/AFSSO SAC	
AFSSO TAC	
JSN 467P	
COMNAVPHIL	
ALL CVA DETS WESTPAC	
ZEM	1

SECRETKIMBO

2/Q1/VHN/R3-64 ST22Ø SIGINT READINESS BRAVO, OUTBOARD, REPORT NUMBER 2

- 1. HEADQUARTERS ((ADVISORY)) FROM PORT GIANH TO DETACHMENT 2
 AND TWO U/I VESSELS T-253 AND T-259 RELATED THAT AT \$\phi\phi_52G\$ THE
 AMERICAN DEPARTMENT OF STATE MET AND MADE PUBLIC THAT AMERICAN
 SHIPS WERE ATTACKED ON NIGHT OF 18 SEPT. ALL STATIONS ARE TO
 QUOTE EXECUTE CORRECTLY ALERT GRADE ONE UNQUOTE. GARBLED
 PORTION OF TEXT STATED QUOTE ((2GR U)) HAVE ORDERED AN ALERT
 OF ((2 GR U)) IN THE PHILIPPINES. HONOLULU IYWF PREPARING.
 UNQUOTE.
- 2. COMMENT: FROM APPEARANCE THEN THE STATEMENT OF ALERT IN THE PHILIPPINES POSSIBLY WAS USED TO REFER TO THE STATUS OF UCVS. MILITARY PERSONNEL STATIONED THERE.

P.L. 86-36

SECRET KIMBO

ZKZK ZZ RNI DE

Z 19Ø542Z ZYH

FM DIRNSA

TO OSCAR/VICTOR XRAY

ALL CVA NSG DETS WESTPAC

USN-467P

ZEM

S E C R E T KIMBO 2/0/VHN/R15-64

DRV NAVY APPEARS TO BE TAKING DEFENSIVE ACTIONS.

A PRELIMINTARY FIELD STATION REPORT INDICATES THAT THE COMMUNICATIONS OF THE NORTH VIETNAMESE NAVAL FORCES PASSED SUBSEQUENT TO THE 18 SEPTEMBER ENGAGEMENT IN THE GULF OF TONKIN REVEALS NO PREPARATIONS FOR INITIATION OF AN ATTACK ON THE U.S. DESTROYERS MORTON AND EDWARDS.

AS OF 19 ϕ 145Z SIGINT GLEANED FROM A SPARSE AMOUNT OF INTERCEPT SUGGESTS THAT DEFENSIVE PREPARATIONS ONLY ARE BEING MADE.

රීව්

NSA25X3 P.L. 86-36

SECRET KIMBO

(B VAL)

MS 27,

19 SEP 1964 ØØ5ØZ

ZKZK OO RNI DE	
0 19100 52 ZY H	
FM DIRNSA	
TO USM-626	
-	NSA25X3 P.L. 86-36
HQ NSAPAC	. //
NSAPAC REP VIETNAM	(C)
NSAPAC REP JAPAN	
NSAPAC REP PHIL	
USN-27	
USN-27J	

	USAFSS
	CGUSASA
Γ	
L	
	SUSLO (M)
	USA-32
	USM-626J
	USM-9
	ASSTDIRNAVSECGRU
	CUSASAPAC
	PACSECRGN NSA25X3
	DIRNAVSECGRU NSA25X6 P.L. 86-36
	DIRNAVSECGRUPAC
	ZEM
-	TOPSECRET DINAR B2Ø5/326-64
	SUBJECT: READINESS OUTBOARD EXTENDED
	A. IN VIEW OF REACTIONS/REFLECTIONS TO RECENT DESOTO INCI-
	DENT IN GULF OF TONKIN ACTION (BRAVO) READINESS OUTBOARD IS EXTEND-
	ED TO INCLUDE ACTION ADDEES THIS MESSAGE. ALL FIELD STATIONS REPORT
	DRV REFLECTIONS/REACTIONS TO DESOTO PATROL AS OBSERVED IAW
	TECHINS 4014 AND 4019 AT PRECEDENCE APPROPRIATE TO SIGNIFICANCE.
	USN-467P (ROUTINE DESIGNATOR , CINCPAC, CINCPACFLT,
	COMSEVENTHELT, COMNAVPHIL, COMNAVFORJAPAN, NSAPAC REP VIETNAM (6),
	USN-27, AND ALL CVA DETS WESTPAC TO BE INCLUDED AS
	RECIPIENTS OF ALL REPORTS. WRITE IN TO ESTABLISHED DISTRIBUTION
	AS REQUIRED. SIX HOUR REPORTING NOT RPT NOT REQUIRED. URGENT NEED

FOR	ALL	TECH	DATA	ON	WHICH	REPORT	IS	BASED	ASAP	TO	DIRNSA,	 NSA25X3
AND	_	FL	AG ALI	L RI	EPORTS	SIGINT	RE	ADINES:	BRAY	70 (OUTBOARD.	NSA25X6

	1
ZKZK OO RNI DE	
0 191121Z ZYH	
FM DIRNSA	
TO OSCAR/VICTOR XRAY	
ALL CVA NSG DETS WESTPAC	
USN-467P	
SSO FT RICHIE	NSA25X3 P.L. 86-36
ADDEUR	
ZEM	
SECRET KIMBO	ST 175, 225
EXTENSION OF SIGINT READINESS BRA	AVO "OUTBOARD":
IN VIEW OF	ACTIVITIES BEING REFLECTED
IN SIGINT, THE SIGINT READINESS I	BRAVO "OUTBOARD" DECLARED BY
DIRNSA AT 181348Z SEPT IS EXTENDE	ED TO INCLUDE THE FOLLOWING
STATIONS:	
THE CURRENT MOVEMENT OF FIGHT	ER AIRCRAFT FROM
/	DUPLED WITH FIFTEEN MINUTE
WEATHER REPORTING BEING OBSERVED	ON FIGHTER
OPERATIONS COMMUNICATIONS, SUGGES	STS THE POSSIBILITY THAT THESE
PICUMEDS ARE RETING TO AN SEPTEMENT	AT TUOTICU

SECRET KIMBO

ا ق

NSA25X3

A RELATIONSHIP BETWEEN THIS ACTIVITY, AS WITH

ACTIVITY PREVIOUSLY REPORTED, AND THE EVENTS IN

THE GULF OF TONKIN IS NOT YET EVIDENT IN SIGINT THE COINCIDENCE
IN TIMING DOES NOT ALLOW THIS POSSIBILITY TO BE OVERLOOKED.

ADDITIONAL REPORTING ON THESE, AND ALL OTHER DEVELOPMENTS,

WILL BE ACCOMPLISHED AS THE EVENTS ARE OBSERVED.

ZKZK OO RNI DE

0 191131Z ZYH

FM DIRNSA

TO OSCAR/VICTOR XRAY

ALL NSG DETS WESTPAC

USN-467P

ZEM

S E C R E T KIMBO SECTION ONE OF THREE 2/0/VHN/R16-64 ST 22Ø

RECAP OF SIGINT OBSERVATIONS RELATING TO 2/4 AUGUST AND 18

SEPTEMBER GULF OF TONKIN NAVAL ENGAGEMENTS

THIS REPORT REVIEWS DRV NAVAL CORRESPONDENCE SINCE SHORTLY BEFORE THE USS MORTON AND USS EDWARDS COMMENCED THEIR DESOTO PATROL AND THROUGH 181130EDT. FOR PURPOSES OF COMPARISON AND/

SECRET KIMBO

86-36

රිපි

OR CONTRAST, A BRIEF RESUME OF DRV NAVAL COMMUNICATIONS WHICH PRECEDED THE 2 AND 4 AUGUST ATTACK ON THE USS MADDOX IS INCLUDED (SEE PART II). ADDITIONALLY, THE DISPOSITION OF DRV NAVAL VESSELS ON 17 SEP, AS CAN BE DETERMINED IN SIGINT, IS COVERED (SEE PART III).

PART ONE: DRV NAVAL COMMUNICATIONS, 16-18 SEP

DRV NAVAL COMMUNICATIONS FROM 161244Z THROUGH 181844Z
INDICATED NO EVIDENCE OF DRV PREPARATIONS TO LAUNCH AN ATTACK
AGAINST THE TWO U.S. DESTROYERS ON PATROL IN THE GULF OF TONKIN.

THE PATROL BY MORTON AND EDWARDS COMMENCED AT 162336Z. AT 170054Z VAN HOA (PORT WALLUT) ALERTED ALL STATIONS TO "SEVENTH FLEET" ACTIVITY AND INSTRUCTED THEM TO TAKE PRECAUTIONS AGAINST ENEMY ATTACKS. AT 170418Z TWO ENEMY DESTROYERS WERE REPORTED UNDER SURVEILLANCE AND FROM AT LEAST THIS TIME ONWARD DRV AUTHORITIES APPARENTLY KEPT CLOSE TRACK OF THE PATROL. OVER THE NEXT FEW HOURS NAVAL ELEMENTS AND PATROL BOATS WERE ALERTED TO THE PRESENCE AND MOVEMENTS OF THE PATROL AND TOLD TO TAKE PRECAUTIONARY MEASURES. REFERENCES TO "BATTLE PREPARATION" OR "BATTLE ORDERS" AND "CLASS ONE ((ALERT))" WERE NOTED, BUT IT IS PROBABLE THAT THESE REFERENCES REFLECT SIMPLY "BATTLE STATION" PROCEDURES.

TRACKING CONTINUED THROUGH THE NIGHT AND ON THE MORNING OF

18 SEPTEMBER AN UNIDENTIFIED VESSEL REPORTED VISUAL SIGHTING OF

DD 946 ((SIC: USS MORTON IS DD 948 AND DD 95Ø USS EDWARDS)).

AT 181Ø38Z "ALL STATIONS" WERE TOLD THAT THE ENEMY WAS "ADVANCING

TO PROVOKE" THE DRV AND ORDERED ACTIONS TO STRENGTHEN ALL AREAS AND

"AVOID AGAINST PROVOKING THEM." THE STATIONS WERE ALSO WARNED

AGAINST "RAIDER" ATTACKS AGAINST THE DRV COASTLINE TAKING AD-VANTAGE OF THE PRESENCE OF THE US SHIPS.

AT 181233Z THE US SHIPS REPORTED OPENING FIRE ON THREE ENEMY TARGETS WHICH HAD BEEN CLOSING IN ON THEM. (WHILE NO COMINT EVIDENCE OF THE PRESENCE OF THESE THREE BOATS IS AS YET AVAILABLE, IT IS PROBABLE THAT COMMUNICATION AMONG THESE BOATS WOULD HAVE BEEN CONDUCTED BY RADIO-TELEPHONE.

THE FIRST DRV REACTION TO THIS INCIDENT AVAILABLE AT THIS WRITING WAS TRANSMITTED "TO ALL STATIONS" AT 181719Z. IT STATES THAT "AT 193ØG (123ØZ) 2 US DESTROYERS ((WERE LOCATED)) 4Ø NM EAST OF HON MATT. IN THE GIANH RIVER WE HEARD GUN FIRE." THIS MESSAGE SPECULATES POSSIBLE ENEMY ACTIONS, SUCH AS ATTACKS ON "OUR MILITARY, POLITICAL AND ECONOMIC TARGETS, MAINLY NAVAL AND AIR DEFENSE," AND ORDERS PREPAREDNESS, ALERTNESS AND MAINTENANCE OF CLOSE COMMUNICATIONS AND REPORTING.

THE FOLLOWING IS A SELECTED CHRONOLOGY OF EVENTS AS

REFLECTED IN DRV NAVAL CORRESPONDENCE AVAILABLE THROUGH 181844Z.

161244Z VAN HOA (FORT WALLUT) TO SUB-UNITS 1, 2, 3 AND BOATS

122, 124, 130, 132, 134, 144 AND 146 ORDERING EACH

TO SEND ONE MANY WHO HAD PERFORMED OUTSTANDINGLY IN

COMBAT TO RECEIVE "A FLAG" ON 18 SEP.

162236Z DESOTO COMMENCES PATROL

170054Z VAN HOA (PORT WALLUT), DRV NAVY BASE, ALLERTS ALL
STATIONS AND SHIPS TO FACE "SEVENTH FLEET IS ACTIVE"
AND COULD ENTER GULF AND PROVOKE THE DRV. ALL ELEMENTS
TO GUARD AGAINST POSSIBLE ENEMY ATTACK FROM AIR OR SEA
AND OTHER POSSIBLE PROVOCATIONS.

- 170204Z MESSAGE FROM BOAT TO GIANH RIVER REGION. ROUTINE
 "TODAY WE'RE TO STUDY ON BOARD SHIP."
- 170231Z T120 ORDERED TO RETURN TO PORT AT 181800G TO TAKE ON WATER.
- 170418Z MESSAGE REPORTED TWO ENEMY DESTROYERS UNDER
 OBSERVATION. SHADOWED ((TRACKED)) BY 520 UNTIL
 171550Z.
- 170420Z T146 ALERTED, TOLD TO CAMOUFLAGE, PREPARE FOR
- SECTION TWO OF THREE 2/0/VHN/T16-64

 POSSIBLE ATTACK, AWAIT FURTHER ORDERS.
- 170430Z TO SUB-UNIT 7. ROUTINE MESSAGE. HAVE THREE

 NAMED INDIVIDUALS PRESENT ON NIGHT OF 18 SEP.

 ARE TO REPORT ON 19 SEP FOR A "RECAPITULATION."
- 170526Z MESSAGES TO ALL STATIONS AND BOATS STATED THAT

 VINH SON RADAR CONTACT HAD BEEN MADE WITH THE

 TWO ((DESTROYERS)).
- 170604Z COMINT REFLECTS RADAR SURVEILLANCE OF DESOTO BY VINH SON (17-57 106-30E) RADAR STATION.
- 170640Z SUB-UNITS 6 AND 7 ALERTED. INFORMED OF THE TWO
 ENEMY DESTROYERS AND GIVEN LOCATION AS OR 1152G

 ((0452Z)). TOLD THAT "((1U)) NORTH HAS MANY SUPPORTING AIRCRAFT" SPECULATES THAT ENEMY MAY COORDINATE THIS OPERATION WITH ACTIVITIES IN LAOS,
 SHELLING OF THE COAST, OR SUPPORT OF ((SOUTH
 VIETNAMESE)) RAIDERS/BOATS TOLD TO BE ALERT,
 MAINTAIN COMMUNICATIONS.

170714Z BEN THUY NOTIFIED T259, T253 AND SUB-UNIT 2 THAT AT 171000G (170300Z) THERE WERE TWO DESTROYERS AT BEAR-ING OF 99 DEGREES, RANGE 28 NM, COURSE 390 DEGREES, SPEED 18 KNOTS. ALL SHIPS PLACED ON A CLASS ONE ALERT, TOLD TO COMMENCE PATROLS, GUARD AGAINST POSSIBLE ATTACK.

170722Z MESSAGE TO T259, T253 AND SUB-UNIT 2 GIVING LOCATION

DATA ON TWO DESTROYERS. ADDS THAT THERE IS ONE AIR
CRAFT CARRIER 90 MILES OFF DONG HOI.

170830Z SUB-UNIT SIX RECEIVED MESSAGE ASKING IF IT HAB

RECEIVED COMBAT ORDERS ((OR "ORDERS TO FIGHT")).

170920Z "TO ALL STATIONS," ADDRESSED TO T120, 134, 142,

170940

171004 227 GIVING LOCATIONS, ETC. ON THE TARGETS

171029

171038 ACCORDING TO VINH SON RADAR.

171126

170939 SIGNAL INSTRUCTIONS TO T134, 120, 142 CONCERNING

171039

171044 SUB-UNITS 1. 2 AND 3.

170945Z HON MATT (18-48 105-58) TRACKED DESOTO CONTINUOUSLY UNTIL 1135Z.

170955Z SUB-UNIT 7 ORDERED TO STOP AT XUAN ZUONG (18-44-105-44) FOR THE NIGHT

171046Z T227 INFORMED THAT CARGO SHIP DOAN KET WOULD TEST HER 20MM GUN(S) "THIS MORNING".

171213Z SUB-ELEMENT 2 RECEIVED QUERY: WHICH ENGINE ON T326 BROKE DOWN?

172115Z VINH SON TRACKING LOCATED TARGET(S) AT 18 DEGREES 33' 106 DEGREES 46'. COURSE 249.

172116Z- VINH SON CONTINUES TRACKING

172227Z

17233ØZ SINGLE TRACK OBSERVED (HON MATT?)

172338Z LOCATION REPORT ON TWO ENEMY DESTROYERS. TARGET LOST; SHADOWING (TRACKING) RESPONSIBILITY TURNED OVER TO 520.

18\$\psi_247Z UNIDENTIFIED VESSEL REPORTS TO UNIDENTIFIED SHORE-BASED SHIPPING NET CONTROL THAT "CAN CLEARLY SEE NUMBER 946 AND 95\$\phi\$. PREPARING FOR BATTLE."

((USS EDWARDS IS DD 95\$\phi\$; MORTON IS DD 948. AT TIME OF INTERCEPT OF THIS MESSAGE DESOTO PASSED TWO FISHING VESSELS AT 2\$\phi\$\phi\$\phi\$ YARDS DISTANCE.

180255Z LOCATION OF THE TWO DESTROYERS REPORTED.

180418Z DRV CARGO SHIP "THONG NHAT" INFORMED HAIPHONG OF HEADING
OF ENEMY SHIP STATED UNITS PREPARED FOR COMBAT. (CONTAINED
IN MESSAGE OF ROUTINE REPORTING

NSA25X3

FORMAT CONCERNING CARGO OF THONG NHAT)

181Ø38Z ALERT TO ALL STATIONS WARNING THEM OF ENEMY ADVANCING TO PROVOKE THEM. STATIONS ORDERED TO STRENGTHEN THEIR AREAS, DISTINGUISH BETWEEN US AND SOUTH VIETNAMESE SHIPS AND AVOID PROVOKING THEM. ALSO WARNED AGAINST SOUTH VIETNAMESE SHIPS TAKING ADVANTAGE OF THE PRESENCE OF US SHIPS TO ATTACK THE ((DRV)) SHORE.

181233Z MORTON OPENS FIRE

181402Z TO SUB-UNIT 7 AND ALL STATIONS. ROUTINE PRE-FLIGHT MERCHANT SHIPPING MOVEMENTS INFORMATION.

181719Z 4-PART MESSAGE TO ALL STATIONS ADDRESSED TO 120,

181844Z (1U) 134,227. "AT 193ØG (123ØZ) 2 USS DESTROYERS 4Ø

NM EAST OF HON MATT. IN THE GIANH RIVER WE HEARD

GUNFIRE. SPECULATES AT POSSIBLE ENEMY ACTIONS SUCH AS

ATTACKS ON "OUR MILITARY, POLITICAL AND ECONOMIC TARGETS,

MAINLY NAVAL AND AIR DEFENSE." ORDERS PREPAREDNESS,

STRESSES NEED TO MAINTAIN COMMUNICATIONS, KEEP UP WITH

EVENTS AND REPORT THEM.

FINAL SECTION OF THREE 2/0/VHN/T16-64 ST 22Ø

PART TWO: DRV NAVAL COMMUNICATIONS PRECEDING DRV ATTACKS OF 2 AND 4 AUGUST ON THE USS MADDOX

THE FOLLOWING IS A RESUME OF DRV NAVAL ACTIVITIES OBSERVED IN SIGINT WHICH PRECEDED THE ATTACKS ON THE USS MADDOX ON Ø2 AND Ø4 AUGUST. THIS REPORT IS DIVIDED INTO TWO PARTS, Å AND B, TO COVER THE FIRST AND SECOND ATTACKS RESPECTIVELY.

- A. THE FIRST ATTACK, Ø2 AUGUST
- 1. BEGINNING AT Ø11Ø18Z AUG, DRV NAVAL AND RADAR FACILITIES BEGAN REPORTING ON POSITION OF WHAT APPEARED TO BE THE DESOTO PATROL. (2/G11/VHN/RØ1-64, Ø11635Z; AND 2/Q/VHN/R27-64, Ø12152Z).
- 2. AT Ø11627Z, A MESSAGE WAS SENT FROM BEN THUY NOTING THAT IT HAD BEEN "DECIDED" TO FIGHT THE ENEMY TONIGHT-WHEN YOU RECEIVE DIRECTING ORDER. "2/Q/VHF/R26-64, Ø11924Z)"

- 3. AT Ø11652Z, THE OBSERVATION POST AT HON ME ISLAND AND A PCM BOAT WERE INFORMED OF THE DESOTO PATROL'S POSITION. (2/Q/VHN/T27-64 Ø12152Z)
- 4. BETWEEN Ø12213Z AND Ø2ØØØ7Z, INTERCEPTED TRAFFIC INDICATING CONTINUING DRV REPORTING ON THE POSITION OF THE DESOTO PATROL. (2/Q/VHN/R28-64, Ø2Ø414Z).
- 5. AT \$2\$612Z, AN UNIDENTIFIED SHORE STATION ORDERED THE T-146 TO "TURN BACK TO THE PATH OF THE ENEMY TO ATTACK."

 (2/Q/VHN/R29-64, \$21232Z).
- 6. AT APPROXIMATELY \$2\$716Z, USN-27 ISSUED A CRITIC

 MESSAGE, BASED ON A DRV WHICH INDICATED THAT DRV

 CRAFT WERE ON CLOSE WITH THE "ENEMY" AND TO USE TORPEDOES.

NSA25X3

- 7. BETWEEN \$2\$3\$9\$Z AND \$2\$732Z, DRV NAVAL COMMUNICATIONS CONTINUED TO KEEP THE DESOTO UNDER CLOSE SURVEILLANCE.

 DURING THIS PERIOD, DRV NAVAL VESSELS WERE APPARENTLY

 GROUPING TO ATTACK. (2/Q/VHN/R29-64, \$21232Z).
- 8. AT \$2\$8\$7Z, THE MADDOX REPORTED SHE WAS UNDER ATTACK BY THREE DRV PT BOATS.

FOLLOWING THE ACTION ON Ø2 AUGUST, COMINT REFLECTED

THE NORTH VIETNAMESE ENGAGING PRIMARILY IN "MOP-UP" ACTIONS, PRINCIPALLY CONCERNED WITH LOCATING THEIR DAMAGED PT BOATS AND
TOWING THEM BACK TO PORTS. MEANWHILE, THEY CONTINUED TO
TRACK AND REPORT ON THE U.S. VESSELS IN THE GULF OF TONKIN.

- B. THE SECOND ATTACK, Ø4 AUGUST
- 1. Ø4Ø927Z: INTERCEPTED DRV NAVAL MESSAGES INDICATED
 FURTHER MILITARY ACTIONS AGAINST THE U.S. MIGHT BE CARRIED
 OUT. (USN-414T DTG Ø4114ØZ AUG).

- 2. AT Ø4114ØZ USM-626J REPORTED EVIDENCE OF "IMMINENT PLANS OF DRV NAVAL ACTION POSSIBLY AGAINST DESOTO MISSION."

 (2/G11/VHN/R11-64, Ø4114ØZ AUG).
- 3. AT Ø414ØØZ, THE TICONDEROGA REPORTED THAT THE MADDOX OPENED FIRE AGAINST A PT BOAT.

PART THREE: DISPOSITION OF DRV NAVAL FORCES AS EVIDENCED IN SIGINT ON 17 SPETEMBER

A STUDY OF ALL AVAILABLE MESSAGES INDICATES THE FOLLOWING DISPOSITION OF DRV NAVAL FORCES ON THE DAY (17 SEPTEMBER 1964) PRECEDING THE 18 SEPTEMBER ENGAGEMENT IN THE GULF OF TONKIN.

SOUTHERN FLEET:

AT 170955Z SUB-UNIT 7 WAS TO ANCHOR AT XUYAN DUONG (18-44/105-44). SUB-UNIT 7 IS TENTATIVELY HELD BY NSA AS CONSISTING OF UNIDENTIFIED TYPE VESSELS T253, T255, T257.

DURING 17 SEPTEMBER SUB-UNIT 6 WAS NOTED ON SOUTHERN FLEET COMMUNICATIONS AND HENCE PRESUMED TO BE IN SOUTHERN FLEET WATERS. SUB-UNIT 6 IS TENTATIVELY HELD TO CONSIST OF UNIDENTIFIED TYPE VESSELS T377 AND PROBABLY TWO OTHERS WHOSE VESSEL NUMBERS ARE UNKNOWN.

ALTHOUGH THE VESSELS COMPRISING SUB-UNITS 6 AND 7 ARE UNIDENTIFIED AS TO TYPE IT IS THOUGHT THAT THEY ARE PROBABLY SWATOWS.

NORTHERN FLEET:

THE FOLLOWING UNITS/VESSELS WERE OBSERVED ACTIVE ON DRV NORTHERN FLEET COMMUNICATIONS ON 17 SEPTEMBER AND HENCE THROUGHT TO BE IN NORTHERN FLEET WATERS:

SUB-UNIT 1, SUB-UNIT 2 AND SUB-UNIT 3, ALL OF WHICH ARE UNIDENTIFIED AS TO NUMBER OR TYPE OF VESSEL.

VESSEL T120 - UNIDENTIFIED AS TO TYPE

VESSEL T134 - PROBABLE SWATOW

VESSEL T142 - PROBABLE SWATOW

T227 - UNIDENTIFIED AS TO TYPE

SECRET

ZKZK ZZ ZAD DE

ZKZK ZZ ZSL ZLA AOH HII DE

RUEPCR

DE RUEPCR 223 19/1917Z

Z 191916Z

FM JCS

INFO RUEPWW/WHITE HOUSE

RUEHCR/STATE DEPT

RUEPIA/CIA

RUEPCR/NSA

191412Z

FM CTU 77.6.6

TO RUHLHL/CINCPACFLT

RUECW/CNO

INFO RUATUL/BBKG/COMSEVENTHFLT

RUMFUI/U4KT/CTF 77

RUMFUN/H3WX/CTU 77.6

BT

SECRET

DESOTO (U)

- (A) CINCPACELT 19Ø234Z
- 1. THIS IS SECTION ONE THREE , A STATEMENT MAIN BATTERY OFFICER, USS MORTON (DD 948) SUBJ: SURFACE ENGAGEMENT, NIGHT OF 18 SEPTEMBER

AT CONDITION 3 WATCH. FIRST TARGET PICKED UP APPROXIMATELY 1940.

LOCKED ON AND TRACKING 1945. RANGE 7,000 YARDS. TARGET CLOSING

AT HIGH SPEEDS 11500000 DEES AT 20 KNOTS. 1950 GENERAL QUARTERS SET.

ONE ROUND FIRED ACROSS TARGET'S BOW. TARGET CONTINUED TO CLOSE

SECRET

SECRET

PAGE TWO RUMFUAO 701 SECRET

AT HIGH SPEED. 1921 COMMENCED RAPID CONTINUOUS FIRE. FIRST FEW ROUNDS NOTED TO BE SHORT OF TARGET. RECEIVED PLUS 500 YARDS SPOT FROM GUN CONTROL. SHOT THEN APPEARED TO BE DIRECTLY ON TARGET. AFTER SEVERAL ROUNDS APPEARED DIRECTLY ON TARGET, RANGED CEASED CLOSING AND TARGET DISAPPEARED FROM SCOPE. CEASED FIRING 2023. 2. TRACK SEVERAL TARGETS AT APPROXIMATELY 13,000 YARDS INTO 11,000 YARDS. AT THIS TIME TARGETS APPEARED TO SPLIT, ONE CLOSING, ONE STAYING AT APPROXIMATELY 11,000 YARDS. TRACK CLOSING TARGET INTO APPROXIMATELY 5,000 YARDS AT WHICH TIME TARGET OPENED IN RANGE, WHILE SECOND TARGET CLOSED AT HIGH RATE OF SPEED. THIS SEEMED TO BE THEIR DESIGNED METHOD OF ATTACK. EXPERIENCED DIFFICULTY IN TRACKING CLOSING TARGETS BECAUSE OF SMALL RADAR RETURN AND JAMMING. JAMMING WAS IN THE FORM OF RADAR INTERFERENCE, TO WIT: SINE WAVE EFFECTS ON B AND SWEEPS, SPIKE EFFECTS AND BLOT OUT EFFECTS ON A AND R SWEEP. ALL INCOMING TARGETS WERE TRACKED AND EITHER LOCKED ON GAITED. THROUGHOUT ENGAGEMENT ENCOUNTERED BLOT OUT EFFECTS ON ALL SWEEPS SIMILAR TO WEATHER OR JAMMING. UPON MANY OCCASIONS TRAGETS SEEMED TO HEAD FOR THESE AREAS OF COVER. CHANGING FREQUENCIES AND PULSE REPETITION RATE ELIMINATED MOST OF THE ELECTRONIC EFFECTS (JAMMING). TARGETS WERE TAKEN UNDER FIRE

PAGE THREE RUMFUA 701 SECRET

DURING THIS TIE TWICE. AT TIMES 2026 COMMENCED FIRING, 2027 CEASED FIRING: TIE 2032 COMMENCED FIRING, 2935 CEASED FIRING.

3. RECEIVED DESIGNATION OF TARGET AT 8,000 YARDS CLOSING AT HIGH SPEEDS, 22 KNOTS. 2039 TAKEN UNDER FIRE, SHOT APPEARED TO BE DIRECTLY

SECRET

-SECRET

ON TARGET IN RADAR SCOPE. TARGET OBSCURED BY SPLASHES AND DISAPPEARED FROM SCOPE. CEASED FIRING 2043 AT RANGE 4,000 YARDS.

- 4. RECEIVED DESIGNATION OF TARGET CLOSING HIGH SPEED. 2114 FIRED ROUND ACROSS ITS BOW. TARGET OBSERVED TO TURN AWAY AND OPEN RANGE.
- 5. RECEIVED DESIGNATION OF TARGET AT 15,000 YARDS. LOCKED ON AND OBSERVED TWO SMALL TARGETS. TARGET SPLIT, ONE MAINTAINING ITS RANGE, THE OTHER CLOSING. LOCKED ON CLOSING TARGET AT 11,000 YARDS. 2126 FIRED WARNING SHOT ACROSS THE BOW. TARGET CONTINUED TO CLOSE IF RANGE. TIME 2131 COMMENCED FIRING AT RANGE 9,000 YARDS. TARGET COMPLETELY OBSCURED BY SHOT. ESTIMATED 20 ROUNDS. NO TARGET VISIBLE ON SCOPE WHEN SHOT SPLASH CLEARED AWAY. CEASED FIRING 2132.
- 6. SEVERAL MORE TARGETS TRACKED BUT NOT TAKEN UNDER FIRE WHEN RAGE OPENING.

7. NOTES:

- 1. HEAVY ELECTRONIC JAMMING OR INTERFERENCE NOTED DURING FIRST PART OF ENGAGEMENT.
- 2. TARGETS THROUGHOUT APPEARED EXTREMELY SMALL, VERY DIFFICULT TO LOCK ON AND TRACK.
- 3. ONE TARGET TRACKED AT PLUS 30 KNOTS, THE REST TRACKING APPROXIMATELY 20 TO 23.

O 1412555 51H
FM USN 27J
TO QUEBEC ONE/ALFA
/AFSSO CONAD
/AFSSO SAC
AFSSO TAC
PLUS USN 467P
COMNAVPHIL
YXDLXH/ALL CVA DETS WESTPAC
ZEM
S E C R E T KIMBO
2/Q1/VHN/R26-64 ST 22Ø SIGINT READINESS BRAVO, OUTBOARD, REPORT
NUMBER 5
HAVE INDICATION THAT ELEMENT DRV NAVAL FORCE SOUTHERN
FLEET AREA TO CHANGE FROM ALERT GRADE ONE TO GRADE THREE AT
1922ØØZ。



CRITIC CRITIC CRITIC CRITIC CRITIC CRITIC CRITIC CRITIC CRITIC CRITIC

.

NSA25X3

ZK ZK

ZCZC

ZYH

FM USN 27

TO DIRNSA

ZEM

SECRET KIMBO QUEBEC/GOLD

CRITIC-2-64

INTERCEPT RECEIVED 191513Z INDICATES DESOTO WILL BE ATTACKED BY VHN ENTITIES TONIGHT. SPECIFIC TIME UNDETERMINED

CFT. 1199//115527Z SEPT DTG 191528Z

ZZ YEKAAH

DE YMZDAH 93B 19/1547Z SEP

ZKZK ZZ ZZZ DE

Z 191548Z ZYH

FM USN 27

TO DIRNSA

ZEM

SECRET KIMBO

SPECIAL TECHNICAL SUPPLEMENT TO CRITIC MESSAGE 2-64

GWIR 253, 259, PHAAN DOOIJ ((1GRU)). ((1GRU)) BAOS DOONG

TINHF HUONGS. NGAY S BAOS CAOS TANS PHONG KHOONG.

DEEM DANHS BIETTJ KICHS. TRACKS

VHNB 5050/97INJ DE JI2U/3684M/1513 DDA:

191513Z/USN-27:

NR 47 CK 35 1909 2120 BT

TO 253, 259, SUB UNIT ((1GRU)). ((1GRU)) ALERT CONDITION SIT-

UATION L IMMEDIATELY ((2CRG)) AIR DEFENSE NIGHT STRIKE

RAIDERS. TRACK.

(confidential HVCCO until filled)

DIA/CIIC ATTN: COL GASPARD

JCS J3 (JRC CDR FITZWATER)

NSA FORM N2288 REV AUG 63 (Supersedes N2288 REV JUN 61 to be used until exhausted)

SECRET KIMBO

COPY NR.

ACTION PRECEDENCE IMMEDIATE

INFO PRECEDENCE NONE

SPECIAL HANDLING NONE

FROM DIRNSA

DATE: 19 SEPTEMBER 1964

DRF ADP

DISTRIBUTION

AD B

> B2 B21

> B22

B23 B26

PØ5 NSASCC

SECRET KIMBO

B2Ø5/327

TO:

DESOTO SURVEILLANCE

REF: B2Ø5/323/64

1. THIS MESSAGE UPDATES INFO CONTAINED REFERENCE MESSAGE. AT 181233Z THE USS MORTON REPORTED OPENING FIRE ON THREE (LATER CORRECTED TO FIVE) ENEMY TARGETS WHICH WERE CLOSING IN ON HER. 181719Z - A MESSAGE TO ALL STATIONS STATED QUOTE AT 193ØG (123ØZ) 2 US DESTROYERS ((WERE LOCATED)) 4Ø NM EAST OF HON MAT. IN THE GIANH RIVER WE HEARD GUN FIRE UNQUOTE. THE MSG CONSIDERS POSSIBLE ENEMY

ACTIONS SUCH AS ATTACKS ON MILITARY, POLITICAL AND ECONOMIC TARGETS,
MAINLY NAVAL AND AIR DEFENSE. CALLS FOR ALERTNESS, PREPAREDNESS,
AND CLOSE COMMUNICATIONS AND REPORTING.

19Ø12ØZ - HAIPHONG INFORMED A CARGO VESSEL, DOAN KET, THAT QUOTE
THE ENEMY WAS AT PRESENT STRONGLY ACTIVE, TO PREPARE FOR BATTLE
AND NOT TO AWAIT ORDERS UNQUOTE. COMMENT: USN-27 (THE INTERCEPT
SITE) STATED FELT THIS WAS A DEFENSIVE REACTION.

DRAFTER	RELEASING OFFICER	RELEASED AT (ZULU)
	5174s DELMAR C. LANG, LT COL, USAF CH B2Ø5, 5174s	19154Ø Z PAGE PAGES 1 OF 3 AGINR.
REFERS TO MESSAGE	P.L. 86-36 SECURITY CLASSIFICATION	## ## ## ## ## ## ## ## ## ## ## ## ##
AGO AGI DTG	SECRET KIMBO	1916ØØZ
SUSPENSE	SECRET KIMBO	

NSA FORM N2288 REV AUG 63 (Supersedes N2288 REV JUN 61 to be used until exhausted) COPY NR. SECURITY CLASSIFICATION ACTION PRECEDENCE SPECIAL HANDLING DISTRIBUTION FROM DATE: TO: 190309Z - A BADLY GARBLED MSG FM AN UNID MOBILE UNIT IN NORTHERN FLEET INFORMED HAIPHONG THAT THEY WERE PREPARING IMMEDIATELY. MSG MENTIONS INDIVIDUALS WHO, FROM INFO DERIVED FROM MSGS NOTED IN LATE NSA25X3 AUGUST, MAY REFER TO DRV NAVAL VESSEL COMMANDERS ACTIVE IN THE NORTHERN FLEET AREA. THE ABOVE MSGS ARE THE ONLY REFLECTIONS WHICH HAVE BEEN RECEIVED HERE RELATIVE TO THE GULF OF TONKIN INCIDENT. TO DATE, NONÉ OF THEM APPEAR TO BE OFFENSIVE IN NATURE. IN ADDITION, THERE HAVE BEEN CERTAIN REFLECTIONS OF ACTIVITY IN COMM FACILITIES DRAFTER RELEASING OFFICER RELEASED AT (ZULU) PAGE PAGES DOCUMENT MARKING OF

AGO
AGI
DTG
SUSPENSE

SECRET KIMBO

SECURITY CLASSIFICATION

AGI NR.

AGO NR.

Ø16/19

to be used until exhausted)	SE	CRET KIMBO	
ACTION PRECEDENCE	INFO PRECEDENCE	SPECIAL HANDLING	
			DISTRIBUTION
FROM		DATE:	
TO:			
			NSA
			li
2. ADDITIONAL RELE	VANT MESSAGES AR	E INCLUDED IN 2/0/VHN/R	16-64,
191138Z QUOTE RECAP	OF SIGINT OBSER	vations relating to 2/4	AND 18
SEPTEMBER GULF OF T			
SET THE GOLD OF T	OHLIN HAVALI LIIGA	CLEDITO DINGOODS	
			Į.
M/R: Message updat response to PROD Re	es info sent to quirement NR 562	JCS and DIA on 18 Septem-64.	nber in
M/R: Message updat response to PROD Re	es info sent to quirement NR 562	JCS and DIA on 18 Septem-64.	nber in
M/R: Message updat response to PROD Re	es info sent to quirement NR 562	JCS and DIA on 18 Septem-64.	RELEASED AT (ZULU)
CRAFTER	es info sent to quirement NR 562	-64.	RELEASED AT (ZULU) Z PAGE PAGES
response to PROD Re	es info sent to quirement NR 562	-64.	RELEASED AT (ZULU)
DRAFTER	es info sent to quirement NR 562	-64.	PAGE PAGES 3 OF 3 AGI NR.
CRAFTER	es info sent to quirement NR 562	RELEASING OFFICER	PAGE PAGES 3 OF 3 AGI NR. 406/19
DRAFTER	es info sent to quirement NR 562	-64.	PAGE PAGES 3 OF 3 AGO NR.
DOCUMENT MARKING	es info sent to quirement NR 562	RELEASING OFFICER	PAGE PAGES 3 OF 3 AGI NR. 406/19

DE YEKAAH 53Ø 19/1612Z SEP ZKZK OO AZS DE 0 1916Ø8Z ZYH NSA25X3 FM DIRNSA TO OSCAR/VICTOR XRAY ALL CVA NSG DETS WESTPAC ZEM S E C R E T KIMBO 2/0/CCN/R14-64 ST 160 FOLLOW-UP NR ONE TO DIRNSA 2/0/ R13-64 SPOT REPORT, DTG 190306Z THE TRANSMISSION OF THREE MESSAGES DURING A TWO-HOUR PERIOD VIS-A-VIS AN OCCASIONAL MAXIMUM OF TWO FOR AN ENTIRE DAY CONTINUES TO BE INEXPLICABLE. HOWEVER, THIS ACTIVITY IS NOT CONSIDERED SIGNIFICANT SINCE ALL AVAILABLE DATA DOES NOT REVEAL A RESUMPTION OF THIS ACTIVITY THROUGHOUT THE REMAINDER OF THE DAY, AND THE ROUTINE TRANSMISSION OF PRACTICE MESSAGES CONTINUES. FINALLY, IT IS PRESUMED THAT COMMUNICATIONS BETWEEN / WERE ESTABLISHED SINCE NO FURTHER INSTRUCTIONS WERE OBSERVED BEING TRANSMITTED BETWEEN FURTHER, THERE HAS BEEN NO MANIFESTA-TION OF UNUSUAL SHIP ACTIVITY IN THE AREA. SHIPS ARE BELIEVED TO BE ENGAGED IN ROUTINE PATROL AND COASTAL SURVEY OPERATIONS AND ARE SUFFICIENTLY DISPERSED WITH NO OSTENSIBLE CONCENTRATIONS OR EVIDENCE OF IMMINENT BUILDUPS.

CONSEQUENTLY, DATA CURRENTLY AVAILABLE FROM COMINT REVEALS NO APPARENT ASSOCIATIONS OF THE FOREGOING ACTIVITY WITH THE 18 SEPTEMBER INCIDENT INVOLVING THE USS MORTON AND USS EDWARDS.

ACCORDINGLY, THIS WILL BE A FINAL REPORT OF THIS ACTIVITY UNLESS FURTHER DEVELOPMENTS ARE OBSERVED WHICH HAVE ANY POTENTIAL SIGNIFICANCE.

KZK ZZ RNI DE

Z 1917Ø4Z ZYH

FM DIRNSA

TO OSCAR/VICTOR XRAY

ALL CVA NSG DETS WESTPAC

USN-467P

SECRET KIMBO 2/0/VHN/R17-64

NSA FOLLOW-UP TO USN-27 CRITIC NR 2-64:

A TRANSLATION ACCOMPLISHED AT NSA OF THE MESSAGE ON WHICH
THE USN-27 CRITIC REPORT WAS BASED INDICATES THAT THE MESSAGE
READS AS FOLLOWS: QUOTE FROM: (POSSIBLY) BEN THUY TO T253 AND
T259 AND SUB UNIT (ONE GROUP UNRECOVERED). (ONE GROUP UNRECOVERED)
ALERT CONDITION SITUATION ONE. BY DAY (POSSIBLY DISPERSE FOR)
AIR DEFENSE. BY NIGHT STRIKE THE RAIDERS. (SIGHED) TRACH UNQUOTE.
COMMENT: BEN THUY IS THE LOCATION OF THE HEADQUARTERS OF THE
SOUTHERN FLEET. THE VESSELS T253 AND T259 ARE TENTATIVELY THOUGHT
TO BE MOTOR TORPEDO BOATS. THE SIZE OF THE SUB-UNIT, IN TERMS OF
NUMBER OF VESSELS, IS UNKNOWN. IN LIGHT OF CONCERN PREVIOUSLY
EXPRESSED BY NORTH VIETNAMESE NAVAL AUTHORITIES OVER GUARDING
AGAINST THE SOUTH VIETNAMESE RAIDERS THE POSSIBILITY EXISTS THAT
THEIR CONCERN AS EXPRESSED IN THIS MESSAGE IS AS APT TO BE FOR
SOUTH VIETNAMESE VESSELS AS IT IS FOR THE U.S. DESTROYERS.

TOP SECRET

191821Z

FM JCS

TO RUHPA/CINCPAC

INFO ZEN/CSA

ZEN/CNO

ZEN/CUSAF

RUECEM/XMX

RUHPB/CINCPACFLT

RUMSMA/COMUSMACV

RUATUL/COMSEVENTHFLT

RUEPCR/NSA

RUMFUI/CTF 77

RUMGUN/CTG 77.6

RUMFCR/CTU 77.6.6

RUMGCR/USS MORTON

RUMGCR/USS RICHARD & EDWARDS

RUEHCR/AMEMB SAIGON

RUEPIA/CIA

RUEPWW/WHITE HOUSE

RUEHCR/STATE DEPT

ZEN/SECDEF

TOPSECRETUCS 8869-64 JCS SENDS.

SUBJECT: DESOTO PATROL (U)

REFERENCE: A. JCS 8838 DTG 182358Z

1. DEFER DESOTO PATROL UNTIL FURTHER INSTRUCTED.



(unciass	ified until filled)					
(Supersede	N2288 REV AUG 63 s N2288 REV JUN 61 until exhausted)	Ţ.	OP SI	CCRET	c	OPY NR.
	recedence ŒDIATE	PRIORITY		SPECIAL HANDLING COMINT CHANNI	यद	
FROM	DIRNSA	TRIORITI	DATE:		10	ADN
TO:	USM-626		USN-27J USA-57 USA-32 USM-626J			ADP PØ5 D32 B B2 B21
INFO:	USN-86 USAFSS CGUSASA SUSLO (M) HQ NSAPAC		NSAPAC RE NSAPAC DE CGUSASAPA PACSECTYR DIRNAVSEC	2 RN		B22 B23 B26 NSASCC AFSS FM ASALNGP ADNSG DRF
B2Ø5/3 SIGINT	READINESS BRAV	O OUTBOARD		SPENDED FOR AT LEAS	ST	NSA25X3 NSA25X6
M/R: is awa	Notification of re of this acti	decision with	regard to	o DESOTO Patrol. S	SNOO	P.L. 86-36
DRAFTE	R		RELEASING	FFICER		RELEASED AT (ZULU)
	CH B2Ø51	/5174s		CH B2Ø51/5174s		191945 Z PAGE PAGES
			gPAIIG14V A	LASSIFICATION		AGO NR. ### ### ### ### ### ################
GO AGI	N O	HANDLE		VT CHANNELS ONLY		192ØØØZ
DTG SUSPEN	N_	_	TOP S	ECRET		

TOP SECRET

OO RUEKDA RUECW RUEPCR RUEPIA RUEAHQ

DE RUMFUN 52 20/0225Z

Z 0 200225Z

FM CTG SEVEN SEVEN PT SIX

TO RUATUL/COMSEVENTHFLT

RUXHIHL/CINCPACFLT

INFOR ELDA/JCS

RUECW/CNO

RUHLHQ/CINCPAC

RUMGUI/U4L5/CTF SEVEN SEVEN

RUEPCR/WHITE HOUSE

RUEPCR/STATE DEPT

RUEKDA/SEC DEF

RUEPIA/CIA

KEPCR/DIRNSA

RUMJIR/AMEMB SAIGON

RUMSMA/COMUSMACV

RUMFS/COMNAVPHIL

RUWPCR/AP3V/CTU SEVEN SEVEN PT SIX PT SIX

RUMSBJ/M3TC/CTU SEVEN ZERO PT TWO PT ONE

RUEAHQ/DIA

BT

TOPSECRET

TONKIN GULF DESOTO PATROL (S)

SITREP ELEVEN AND FINAL

- A. COMSEVENTHFLT 12Ø633Z
- B. MY 192135Z

TOP SECRET

TOP SECRET

- 1. IAW DIRECTIVES FROM HIGHER AUTHORITIES,
 DESOTO PATROL TERMINATED AND STRIKE
 POSTURE CANCELLED.
- 2. USS MORTON WITH COMDESCIV 52 EMBARKED/
 USSR EDWARDS ENROUTE JOIN TG 77.6. USS SABALO
 ORDERED WITHDRAW GULF OF TONKIN LIFEGUARD STA
 AND HONORED JOIN CTG 77.7.

PAGE TWO RUMXMMFUN 52 T O P S E C R E T

- 3. CTG 77.6 INS CONSTEL WITH MORTON/EDWARDS
 WILL PROCEED SUBIC FOLL TRANS YANKEE TEAM DUTY TO
 CTG 77.7 2Ø SEP IAW COMSEVENTHFLT 2ØØØ26Z.
 NOTAL.
- 4. THIS IS FINAL SITREP.

GP-1

20120	bφz	
	/AFSSO CONAD	
	AFSSO SAC	
	PHIL VALL CVA DETS WESTPAC	86-36
COMNAVP	PHIL	
	ALL CVA DETS WESTPAC	
ZEM		
	. W. C	

SECRET KIMBO

2/Q1/VHN/R28-64 ST22Ø SIGINT READINESS BRAVO, OUTBOARD, REPORT NUMBER 7

MSG INTERCEPTED AT 200945Z STATES THAT SEVENTH FLEET STILL SOUTH OF DEMARCATION LINE AND THAT GOIN XON ISSUED ORDERS TO CARRY OUT GULF PATROL.

COMMENT: IDENTITY GION XON NOT KNOWN THIS STA. MSG ADDRESSED TO ALL STATIONS AND POSS REFERS TO ENTIRE GULF TONKIN.

/P.L. 86-36

SECRET KIMBO

ZKZK OO NRL HHA NOL DE

ZKZK OO RNI DE
O 2Ø18Ø5Z ZYH
FM DIRNSA
TO OSCAR/VICTOR XRAY
USN-467P
ALL CVA NSG DET WESTPAC
SSO FORT RITCHIE
ADDEUR
ZEM
SECRET KIMBO 2/0/ R11-64 ST 175,220
SIGINT READINESS BRAVO OUTBOARD TERMINATED
IN VIEW OF THE POSTPONEMENT OF FURTHER PATROLLING BY
US SHIPS IN THE GULF OF TONKIN AND THE LACK OF EXTENSIVE
OR DRV REACTION, SIGINT READINESS BRAVO OUTBOARD IS HEREBY
TERMINATED. NORMAL REPORTING PROCEDURES HAVE BEEN RESUMED.

to be use	les N2288 REV JUN 61 d until exhausted)	TOP SI	ECRET DINAR	COPY NR.
	PRECEDENCE	INFO PRECEDENCE	SPECIAL HANDLING	
TM	MEDIATE	PRICRITY	NONE	
				DISTRIBUTION
FROM:	DIRNSA		DATE: 20 SEPT 1964	ADN
				ADP
TO:	USN-27		USA-68	PØ5
	USN-27J	***************************************		PØ4
	***************************************		The state of the s	D31
	USM-626			D32
		USM-626J		B
		USM-9 US	A57	B2
				B21 NSA25X3
INFO:	HQ NSAPAC	··················	CUSASAPAC	B22 NSAZSAS
	NSAPAC REP VIE	TI'NAM 187	PACSCTYRGN	B23
			DIRNAVSECTRUPAC	B24
			ASSTDIRNAVSECGRUPAC	B26
			UNCODED	C3 P1
	NSAPAC KEP PHI	<u> </u>		AUSLO
	USAFSS		CHOIC (M)	NSASCC
	CGUSASA		SUSLO (M)	ASALNGP
	DIRNAVSECGRU			AFSS/FM
	SECRET DIN	r A Th		DRF
		Å.	1SA25X6	
B2 Ø 5/3	31/64	and the second s		
		profes		
SRB OU	TBOARD TERMINAT	'ION		
			CHOLD DEDUCA DOGE (20/1/	
			SMCIN B. DIRNSA B2Ø5/326/6	4,5
EF:	A. DIRNSA B2Ø5	5/319-64, 17 1 655Z	SMCIN B. DIRNSA B2Ø5/326/6. OTO PATROL AND LACK OF EXTE	
EF:	A. DIRNSA B2Ø5	5/319-64, 171655Z SUSPENSION OF DES		nsive
REF: 191ØØ5	A. DIRNSA B205 Z. IN VIEW OF DRV REACTIONS,	5/319-64, 171655Z SUSPENSION OF DES SIGINT READINESS	OTO PATROL AND LACK OF EXTE	nsive F
REF: 191ØØ5 ALFA A	A. DIRNSA B205 Z. IN VIEW OF DRV REACTIONS,	5/319-64, 171655Z SUSPENSION OF DES SIGINT READINESS BRAVO HEREBY TER	OTO PATROL AND LACK OF EXTE	nsive F
REF: 191ØØ5 ALFA A	A. DIRNSA B205 Z. IN VIEW OF DRV REACTIONS, AND EXTENDED REF	S/319-64, 171655Z SUSPENSION OF DES SIGINT READINESS F BRAVO HEREBY TER	OTO PATROL AND LACK OF EXTE BRAVO OUTBOARD DECLARED RE MINATED, ACTION ADDEES WIL	nsive F L
REF: 191ØØ5 ALFA A RESUME	A. DIRNSA B205 Z. IN VIEW OF DRV REACTIONS, AND EXTENDED REF E NORMAL REPORTI	SUSPENSION OF DES SUSPENSION OF DES SIGINT READINESS F BRAVO HEREBY TER ING POSTURE	OTO PATROL AND LACK OF EXTE	nsive F L
REF: 191ØØ5 ALFA A RESUME	A. DIRNSA B205 Z. IN VIEW OF DRV REACTIONS, AND EXTENDED REF E NORMAL REPORTI	SUSPENSION OF DES SUSPENSION OF DES SIGINT READINESS F BRAVO HEREBY TER ING POSTURE	OTO PATROL AND LACK OF EXTE BRAVO OUTBOARD DECLARED REMINATED. ACTION ADDEES WIL	nsive F L
REF: 191ØØ5 ALFA A RESUME	A. DIRNSA B205 Z. IN VIEW OF DRV REACTIONS, AND EXTENDED REF E NORMAL REPORTI	SUSPENSION OF DES SUSPENSION OF DES SIGINT READINESS F BRAVO HEREBY TER ING POSTURE	OTO PATROL AND LACK OF EXTE BRAVO OUTBOARD DECLARED REMINATED. ACTION ADDEES WIL	nsive F L
REF: 191ØØ5 ALFA A RESUME	A. DIRNSA B205 Z. IN VIEW OF DRV REACTIONS, AND EXTENDED REF E NORMAL REPORTI	SUSPENSION OF DES SUSPENSION OF DES SIGINT READINESS F BRAVO HEREBY TER ING POSTURE SIGINT Readiness B2, ADP, and DIR	OTO PATROL AND LACK OF EXTE BRAVO OUTBOARD DECLARED REMINATED. ACTION ADDEES WIL	nsive F L
REF: 191005 ALFA A RESUME M/R; dispus	A. DIRNSA B205 Z. IN VIEW OF DRV REACTIONS, AND EXTENDED REF E NORMAL REPORTI	SUSPENSION OF DES SUSPENSION OF DES SIGINT READINESS F BRAVO HEREBY TER ING POSTURE SIGINT Readiness B2, ADP, and DIR	OTO PATROL AND LACK OF EXTE BRAVO OUTBOARD DECLARED RE MINATED, ACTION ADDRES WIL condition. This action was, SNOO aware of this action	RELEASED AT (2010) 201745
REF: 191005 ALFA A RESUME M/R; dispus	A. DIRNSA B205 Z. IN VIEW OF DRV REACTIONS, AND EXTENDED REF E NORMAL REPORTI	SUSPENSION OF DES SUSPENSION OF DES SIGINT READINESS F BRAVO HEREBY TER ING POSTURE SIGINT Readiness B2, ADP, and DIR	OTO PATROL AND LACK OF EXTE BRAVO OUTBOARD DECLARED REMINATED, ACTION ADDEES WIL condition. This action was, SNOO aware of this actio	RELEASED AT (2010) 201745
REF: 191005 ALFA A RESUME M/R; dispus	A. DIRNSA B205 Z. IN VIEW OF DRV REACTIONS, AND EXTENDED REF E NORMAL REPORTI	SUSPENSION OF DES SUSPENSION OF DES SIGINT READINESS F BRAVO HEREBY TER ING POSTURE SIGINT Readiness B2, ADP, and DIR	OTO PATROL AND LACK OF EXTE BRAVO OUTBOARD DECLARED RE MINATED, ACTION ADDRES WIL condition. This action was, SNOO aware of this action	NSIVE F L n. RELEASED AT (20L0) 201745 PAGE PAGE 1 OF 1
REF: 191005 ALFA A RESUME M/R; dispus	A. DIRNSA B205 Z. IN VIEW OF DRV REACTIONS, AND EXTENDED REF E NORMAL REPORTI	SUSPENSION OF DES SUSPENSION OF DES SIGINT READINESS F BRAVO HEREBY TER ING POSTURE SIGINT Readiness B2, ADP, and DIR	OTO PATROL AND LACK OF EXTE BRAVO OUTBOARD DECLARED REMINATED, ACTION ADDEES WIL condition. This action was, SNOO aware of this action.	RELEASED AT (2010) 201745 PAGE PAGE
REF: 191005 ALFA A RESUME M/R; dispus	A. DIRNSA B205 Z. IN VIEW OF DRV REACTIONS, AND EXTENDED REF E NORMAL REPORTI	SUSPENSION OF DES SUSPENSION OF DES SIGINT READINESS F BRAVO HEREBY TER ING POSTURE SIGINT Readiness B2, ADP, and DIR	OTO PATROL AND LACK OF EXTE BRAVO OUTBOARD DECLARED REMINATED, ACTION ADDEES WIL condition. This action was, SNOO aware of this action.	RELEASED AT (ZULU) 201745 PAGE PAG 1 OF 1 AGINR.
REF: 191005 ALFA A RESUME M/R; dispus	A. DIRNSA B205 Z. IN VIEW OF DRV REACTIONS, AND EXTENDED REF E NORMAL REPORTI	SUSPENSION OF DES SUSPENSION OF DES SIGINT READINESS F BRAVO HEREBY TER ING POSTURE SIGINT Readiness B2, ADP, and DIR	OTO PATROL AND LACK OF EXTE BRAVO OUTBOARD DECLARED REMINATED, ACTION ADDEES WIL condition. This action was, SNOO aware of this action.	RELEASED AT (20LU) 201745 PAGE PAG 1 OF 1 AGINR.
REF: 191005 ALFA A RESUME M/R; dispus	A. DIRNSA B205 Z. IN VIEW OF DRV REACTIONS, AND EXTENDED REF E NORMAL PEPORTI Termination of seed with Chief,	SUSPENSION OF DES SUSPENSION OF DES SIGINT READINESS BRAVO HEREBY TER ING POSTURE SIGINT Readiness B2, ADP, and DIR P.L. 86-36	OTO PATROL AND LACK OF EXTE BRAVO OUTBOARD DECLARED REMINATED, ACTION ADDEES WIL condition. This action was, SNOO aware of this action. CH B2Ø51/5174s	RELEASED AT (2010) 201745 PAGE PAG 1 OF 1 AGO NR. 09007/20
REF: 191005 ALFA A RESUME M/R; dispus	A. DIRNSA B205 Z. IN VIEW OF DRV REACTIONS, AND EXTENDED REF E NORMAL REPORTI	SUSPENSION OF DES SUSPENSION OF DES SIGINT READINESS BRAVO HEREBY TER ING POSTURE SIGINT Readiness B2, ADP, and DIR P.L. 86-36	OTO PATROL AND LACK OF EXTE BRAVO OUTBOARD DECLARED REMINATED, ACTION ADDEES WIL condition. This action was, SNOO aware of this action.	RELEASED AT (ZULU) 201745 PAGE PAG 1 OF 1 AGO NR. 09007/20 DTG
REF: 191005 ALFA A RESUME M/R; dispus	A. DIRNSA B205 Z. IN VIEW OF DRV REACTIONS, AND EXTENDED REF E NORMAL PEPORTI Termination of seed with Chief,	SUSPENSION OF DES SUSPENSION OF DES SIGINT READINESS BRAVO HEREBY TER ING POSTURE SIGINT Readiness B2, ADP, and DIR P.L. 86-36	OTO PATROL AND LACK OF EXTE BRAVO OUTBOARD DECLARED REMINATED, ACTION ADDEES WIL condition. This action was, SNOO aware of this action. CH B2Ø51/5174s	RELEASED AT (2010) 201745 PAGE PAG 1 OF 1 AGO NR. 09007/20
REF: 191005 ALFA A RESUME M/R; dispus	A. DIRNSA B205 Z. IN VIEW OF DRV REACTIONS, AND EXTENDED REF E NORMAL PEPORTI Termination of seed with Chief,	SUSPENSION OF DES SUSPENSION OF DES SIGINT READINESS F BRAVO HEREBY TER ING POSTURE SIGINT Readiness B2, ADP, and DIR	OTO PATROL AND LACK OF EXTE BRAVO OUTBOARD DECLARED REMINATED, ACTION ADDEES WIL condition. This action was, SNOO aware of this action. CH B2Ø51/5174s	RELEASED AT (2010) 201745 PAGE PAG 1 OF 1 AGINR. AGONR. 09007/20 DTG 201819Z

8

TOP SECRET DINAR



P.L. 86-36

ZKZK PP ZLA AOH HII NRL DE

P 230436Z

FM USN 27

TO DIRNSA

INFO CNO

HQ NSAPAC

CINCPAC

DIRNAVSECGRU

DIRNAVSECGRUPAC

ZFM

TOPSECRET DINAR SECTION ONE OF TWO

OTC USN 467P ORIGINATES

SIGINT SUPPORT TO DESOTO PATROL

- A. DIRNSA B2Ø5/328-64 DTG 19144ØZ
- B. DIRNSA B2Ø5/334-64 DTG 221629Z (PASEP)
- 1. REF ALFA NOT HELD USN 27 OF USN 467P FILES.
- 2. AS REQ REF BRAVO HEREWITH BY TOI/TOR DESOTO REFLECTIONS

REACTIONS AND POSS RELATED SIGINT INFO RECD ABOARD USS MORTON

PRIOR 181233Z:

TOI 170015Z MSG FM PORT WALLUT TO UNIDENTIFIED "//IN HERE!// DO NOT FIRE PROBABLY RELATED TO FIRING TRAINING. TOI 170238Z MSG FM PORT WALLUT TO T120 "NR 15. TO ALL STATIONS AND ALL SHIPS. ((GRM)) ARRIVE KHANG ((QRM)). RECOGNITION OF THE ENEMY BY HEADQUARTERS ((1GRG)) POSIBILITIES: ((2GRG)) ENTER ((2GRU)) PROVIDE ((XGM)) WITH FORCE THE SOUTHERN AREA ((4GRG)). ALL STATIONS WAIT ((2GRU)) TAKE PRECAUTIONS (AGAINST) THE ENEMY ATTACK (WHETHER) BY SEA OR AIR ((2GRG)) PROVOKE. TOR 170258Z USN 27 PASSED FOL MSG: "1. FOLLOWING GIST FURNISHED FYI: A. 170554Z/27: THE SEVENTH FLEET'S INTENTIONS NSA25X3 ARE POSSIBLY TO MOVE IN AND TO PROVOKE. ALL STATIONS ARE NOTIFIED THE ENEMY COURSE IS CLOSE TO SHORE PLANNING TO PROVOKE US. B. BASED ON CORRUPT TEXT -DE NGL2 ((PORT WALLUT))" TOI 170410Z USN 27J 2/Q1/VHN/R07-64. DTG 170315Z TOI 170411Z USN 27 2/Q/VHN/R99-64 DTG 170258Z TOI 170420Z FM PORT WALLUT TO UNIDENTIFIED "NR 18. (YOU) MUST WAIT ((2GRU)); PREPARE TO CAMOUFLAGE; THE ENEMY (WILL) POSSIBLY PROVOKE AND ATTACK US BY SEA (AND/OR) BY AIR: ((2GRU)) INSIDE THE 17TH AND 18TH OF SEP." TOR 17055Z USN 27J 2/Q1/VHN/R06-64, DTG 170120Z TOI 170528Z FM PORT WALLUT TO UNIDENTIFIED "NR ((SHIP BLKS)) ALL SHIPS RELAY STATION R2D ((2GRG)) ((2GRG)) OBSERVED AT 1020 HRS 2 DESTROYERS AT BEARING OF 99//SHIP BLSK//SPEED 18 KNOTS." TOR 170618Z USN 27J 2/Q1/VHN/R10-64 DTG 170515Z TOI 170725Z FM BEN THUY TO UNIDENTIFIED "//IN HERE// COAST; ALSO POSSIBLE ((22GRU)) TO RAID ((2GRU)). "K" ((XGRM)) GUARD ((3GRU)) REMAINING

COMMUNICATION WITH "K".

TOI 170745Z FM BEN THUY TO UNIDENTIFIED "ENEMY POSSIBLE ((2CRU)) WITH ACTIVITY AT LAOS; POSSIBLE SHELL THE COAST LINE; ALSO COULD POSSIBLE ((2CRU)) RAID ((2CRU)). "A'S" DIRECTIVES ((2CRU)) MUST STRENGTHEN ((2CRU)); GUARD; MAINTAIN COMMUNICATIONS WITH "K". TOI 170810Z FM VINHSON TO BEN THUY "TO SUBUNIT 6 ((1CRU)) RECEIVED ORDERS TO POSTPONE THE BATTLE.

TOI 170919Z FM PORT WALLUT TO T231 "NR 22. TO ALL STATIONS, T120, 134, 142, T227. ((2GRU)) REPORTS 1430G AT A BEARING OF 45 DEGREES, RANGE 26HCM, COURSE 328 DEGREES, SPEED 15 KNOTS; 2 DESTROYERS THREATENING."

TOR 170938Z USN 27J 2/Q1/VHN/R13-64 DTG 170853Z TOR 171000Z WUN 27J 2/Q1/VHN/R08-64 DTG 170335Z

TOI 171045Z FM CORT WALLUT TO UNIDENTIFIED SHORE STATION NORTH FLEET "NR 2. TO T134, 120, 142. WITHIN THE RADIO NET, THE ORDER IN WHICH TO COME UP (IS AS FOLLOWS): SUB-UNIT ONE, THEN SUB-UNIT TWO, THEN SUB-UNIT 3 ((4GRU)) REPEATEDLY DISORDERLY BY NITE ((REMAINDER OF HINT GRBLED)).

TOR 171253Z USN 27J 2/Q1/VHN/R12-64 DTG 17Ø83ØZ TOR 171845Z USN 27J PASSED FOL MSG

"1. MSG REPOERTED INTERCEPTED REF

ALFA (170810Z ENTRY) VERSION REF BRAVO INTERCEPTED THIS STA AT 170823Z.

2. REF BRAVO (171000Z ENTRY) USES QTE DINH UNQTE AS SIGNATURE.

SEARCH CONFIRMED IN VERSION REPORTED REF BRAVO QTE: TO DETACHMENT 6 "(GARBLED)"

TOR 17191ØZ USN 27 2/Q/VHN/R1Ø1-64 DTG 17175ØZ TOR 172Ø12Z DIRNSA 2/O/VHN/R12-64 DTG 171652Z

TOR 180037Z USN 27J PASSED FOL MSG: "A. USN 467P SPOT INTEL ITEM 170845Z

- B. USN 27J FOLLOW-UP NR Ø5 TO 2/Q1/VHN/2Ø7-64 DTG 17Ø853Z NOTAL
- 1. MSG REPORTED INTERCEPTED REF C. DIRNSA B205-318-64 DTG ALFA WAS VERSION REF BRAVO INTERCEPTED THIS STA AT 170832Z. 2. REF BRAVO USES QTE DINH UNQTE AS SIGNATURE. SEARCH CONFIRMED THIS PERSONALITY TO BE LINKED WITH SOUTHERN FLEET ACTIVITY IN THE PAST. BELIEVE USE OF QTE DINH UNQTE TO MEAN POSTPONE AS REPORTED REF ALFA INCORRECT IN THIS INSTANCE, DUE TO LOCATION IN SENTENCE STRUCTURE. 3. FOL IS USN 27J VERSION REPORTED REF BRAVO QTE: TO RECEIVED ORDERS ((POSS TO FIGHT)) DIN. ((U/I DETACHMENT PERSONALITY)) COMMENT: UNRECOVERED GRP BELIEVED TO MEAN QTE HAVE NOT YET UNCTE. NO RELATED ITEMS NOTED THIS STA." TOR 180217Z USN 27J 2/Q1/VHN/R11-64 DTG 170700Z TOR 18Ø219Z USN 27 2/Q/VHN/R1ØØ-64 DTG 17111ØZ TOI 180247Z FM: U/I (ON SHIPPING/FISHING FREQ) TO. VOU2 (SHORE STA CONTROL):

"CAN SEE CLEARLY 946, 950. PREPARING FOR BATTLE. MET ANOTHER

//QRM// ABOUT 100 METERS AWAY CAN SEE CLEARLY NR 946, NR 950 PRESENTLY

PREPARING((GRBL)) PLEASE INFORM DISTRICT AND OO DISTRICT 22800."

NOTE: ANTENNA RIGGED FISHING CRAFT PASSED BY DESOTO (DISTANCE 2000

YARDS)).

TOPSECRET DINAR FINAL SECTION OF TWO

TOI 180305Z FM PORT WALLUT TO: U/I

NR YM GO 142, 134, 120, AT 1930L 18 SEP THE T142 RETURN TO

PORT ((2GRU)). T 1830G 19 SEP THE T132 (SWATOW) RETURN TO PORT

((2GRU)) TO ADMINISTER ((2GRU)) FIRING AND ((2GRU)) AFTERWARDS

RETURN TO BAI CHAY TO TAKE ON ((2CRU)) Ø33ØG 2Ø SEP ((2CRU))
ANCHORAGE AREA ((CEM)) CONTINUED

TOI 180324Z FM: PORT WALLUT TO: T146, T120

TO ((2GRG)) \$\phi955G; NR 28. TO T12\$\phi\$ TRANSMIT (TO) COMRADE KIM.

((GRG)) 17 SEP 2 DESTROYERS WERE OUT A SEE. AT \$\phi63\$\phiG\$ 18 SEP

(THE TWO DESTROYERS) WERE ((1GRG)) NAUTICAL MILES NORTHEAST OF HON MATT. T \$\phi83\$\phiG\$ (THE DESTROYERS) WERE 18 NAUTICAL MILES FROM HON MATT.

TOI 180329Z FM: PORT WALLUT TO: U/I

193ØG 18 SEP THE T142 (SWATOW) RETURN TO PORT ((2GRU)). A
183ØG 19 SEP T132 RETURN TO PORT ((2GRU)) TO ADMINISTER ((2GRU))
FIRING AND ((1GRU)) AFTERWARDS RETURN TO BAI CHAY TO TAKE ON
((2GRU)) ..3ØG 2Ø SEP RETURN TO ANCHORAGE AREA ((2GRU))

TOI 180435Z FM: U/I VES TO: CONTRO

PULLING IN NETS NOW THE ENEMY SHIPS ARE DOING ((GBLD)). AGAIN ALMOST ((1GRU)) HERE TO RELEASE //SHIP BLKS// FLY DOWN. IN ORDER TO PREPARE FOR BATTLE ((1GM)) RUN AND BE SEPARATED FROM THE NET ((GARBLED)) VIEWPOINT IN ORDER TO PULL IN THE NET URGENTLY//SHIP BLK// FLY DOWN. (I M) RETURNING TO THUONG RIVER, PRESENTLY AWAITING NEWS.

TIO 180435Z FM: CONTROL TO: U/I VES

(YOU) CONTINUE TILL 163ϕ . THE NET WILL HAVE PLANS (OR STRITGEY) AFTER ((1GRG)).

TOI 180445Z FM: U/I TO: U/I

NR 2. TO 49. COMRADE NHAN (IS) RETURNING (FOR) THE NETTING:

COMRADE CAN GO OVER TO THE BOAT (TO MEET) COMRADE NHAN. IN

TOI 18\(\phi\)62\(\phi\)Z MSG FM PORT WALLUT TO IDENTIFIED: NR 3\(\phi\). TO T12\(\phi\), T227

TRANSMIT TO COMRADE KIM. AT 1\(\phi\)13G 2 DESTROYERS ARRIVED 3\(\phi\) NM NORTHEAST

NSA25X3

OF LACH CHAO, HEADQUARTERS REMINDS ALL STATIONS TO REINFORCE (OR STRENGTHEN) THEIR DOMMINS AND EXECUTE EXACTLY THE DIRECTIVE NR 6Ø3 OF AUG 22, 1964. TOR 180640Z USN 27 DTG 17112 Z TOR 180720Z USN 27 2/Q/VHN/R104-64 DTG 180656Z TOI 180813Z FM T120 TO PORT WALLUT: //IN HERE// SPEED TO ATTACK (OR AMBUS) IN THE BORDER ((2GRU)) HIGHEST DEGREE //QRM// ALREADY ((2GRU)) FIRM SITUATION. TOI 180817Z FM T120 TO PORT WALLUT: THE ENEMY IS CONTINUING TO PROVOKE ((2GRU)) HAVE ORDERS FOR ALL STATIONS. STRENGTHEN (YOUR) AREAS; DISTINGUISH AMERICAN SHIPS; SOUTHERN REGION. DO YOUR BEST TO AVOID PROVACATIONS: TO GRSP (ND) TO ADVOCATE K QJS NEW WAR. TAKE PRECAUTIONS (AGAINST) AN AIRCRAFT ATTACK, ALL STATIONS ((2GRU)) NANCE, DISPERSE (AND) CAMOUFLAGE; ALL PRESENT ((2GRU)) BATTLE (KIM IS NOW BOARD THE T120, WHICH EXPLAINS WHY A SWATOW CLASS PGM IS ISSUING ORDERS SUCH AS THESE) TOI 181002 FM PORT WALLUT TO UNIDENTIFIED: //IN HERE// STRENGTHEN THE AREAS: DISTINGUISH AMERICAN SHIPS: SOUTHERN AREA: DO YOUR BEST TO AVOID PROVOCATIONS; GRISP (AND) ADVOCATE K-1'S NEW WAR; TAKE PRECAUTIONS (AGAINST) AN ENEMY AIRCRAFT ATTACK ((2GRU)) CONT-INUED ALL STATIONS RISE FORWARD PREPARE EVERYONE TO BE READY. TAKE PRECAUTIONS (AGAINST) AN ATTACK WITHIN (OUR) LIMITS BY THE AMERICAN SHIPS IN THE SOUTHERN AREA. TOI 181145Z USN 27J 2/Q1/VHN/R15-64 DTG 18

NSA FORM N2288 REV AUG 63 (Supersedes N2288 REV JUN 61 to be used until exhausted) ACTION PRECEDENCE ROUTINE		SECRET SECURITY CLASSIFICATION		COPY NR.	
		ROUTINE	SPECIAL HANDLING	THUT CHANNET C	OU A NINET C
100	30.1.1.WE	TOOLING		INT CHANNELS DISTRIBUTION	
FROM:	USN-27	DA	TE: 25 SEP 64	В	
				B2	
TO:	DIRNAVSECGRU			B26	
INFO.	DIRNAVSECGRUPA	A C		D32 PØ4	
INFO	Dittha Discortory	4.O		PØ5	NSA
				P2	11011
				ADP	
				T1 DRF	
	COMUSIDO			ADNSG	
	COMNAVFORJAPAN	1			
	COMSEVENTHELT			ļ	
	CTF 72 CINCPACFLT				
	CNO				
	DIRNSA				
	ASST DIRNAVSEO	CGRU			
SEC	RET COMINT C	HANNELS			
SEPT D	DESCTO (C)				
A. CI	ENCPACFLT 23Ø4Ø6	SZ NOTAL			
				ł	
	ΝΙ ΛΑΌΡ ΒΕΔΟΎΤΙΛΑ	1916D 2323592 FAW RIGH	ለኘ ፑል		
	SN 467P DEACTIVA	TED 232359Z IAW REF	ALFA.		
	SN 467P DEACTIVA	TED 232359Z IAW REF .	ALFA.		
	SN 467P DEACTIVA	TED 2323592 IAW REF .	ALFA.		
	SN 467P DEACTIVA	TED 2323592 IAW REF .	ALFA.		
	SN 467P DEACTIVA	TED 2323592 IAW REF .	ALFA.		
	SN 467P DEACTIVA	TED 2323592 IAW REF .	ALFA.		
	SN 467P DEACTIVA	TED 2323592 IAW REF .	ALFA.		
	SN 467P DEACTIVA	TED 2323592 IAW REF	ALFA.		
l. US					
l. US		OZ UNABLE TO LOCATE L			
l. US	TE: DTG 23 0 4 0 6	oZ UNABLE TO LOCATE L:		RELEASED AT (ŽULU)	
1. US	TE: DTG 23 0 4 0 6	oZ UNABLE TO LOCATE L:	23.	RELEASED AT (ŽULU)	
L23 NO	TE: DTG 23 Ø 4 Ø 6	oZ UNABLE TO LOCATE L:	23.	PAGE PAGE	GES
1. US	TE: DTG 23 0 4 0 6	oZ UNABLE TO LOCATE L:	23.		GES

AGO NR. REFERS TO MESSAGE SECURITY CLASSIFICATION 2**5**Ø326Z AGO HANDLE VIA COMENT CHANNELS ONLY AGI DTG SUSPENSE

\$