National Register of Historic Places Inventory—Nomination Form

received JAN 2 7 1984 date entered

See instructions in *How to Complete National Register Forms*Type all entries—complete applicable sections

1. Name		.7 .7 - 5. 1993	re terps,
historic NA			
and or common West Mou	untain Historic Distr	ict	
2. Location			
street & number See conf	/Ollinuation sheet	NA	not for publication
city, town Ridgefield Vie	NA vicinity of		. ,
state Connecticut		"'Fairfield	code 009
3. Classification	1		
Category X district building(s) structure site object MA Ownership public public Public Acquisiti in process being consider	_x yes: restricted	Present Use X agriculture Commercial educational entertainment government industrial military	museum park private residence religious scientific transportation other:
4. Owner of Pro	perty	s we stopping to some single sign	. 111
name See continua	ation sheet	,	
્રકા કે ભરાસકાર કુલ street & number		, the second	m ex
city, town	NA vicinity of	state	
5. Location of L	egal Description	on	
courthouse, registry of deeds, etc.	Ridgefield Land Rec	cords, Town Hall	
street & number	400 Main Street		
city, town	Ridgefield	state	Connecticut
6. Representati	on in Existing S	Surveys	
title See continuation	n sheet has this prop	perty been determined elig	jible?yes ∑n
date		federal state	county loc
depository for survey records			

7. Description

Condition		Check one	Check one
excellent ood fair	deteriorated ruins unexposed	_X_ unaltered _X_ altered	x_ original site moved date

Describe the present and original (if known) physical appearance

Overview

The West Mountain Historic District is located about two miles northwest of the center of Ridgefield along West Mountain Road and two streets that intersect it, Old West Mountain Road and Oreneca Road. The largest property in the district was "West Mountain Farm," a working farm of close to 200 acres, now separated into several parcels. The grandest house in the district is "Oreneca," a 1932 Georgian Revival style stone structure of considerable pretension, situated beyond "West Mountain Farm" to the northwest. The Neligan estate, southeast of West Mountain Farm, and the Bulkley family houses are other principal properties.

The amount of land in the district, 425 acres, is large in comparison with the small number of principal structures, 15. This relationship is indicative of the character of the district, which is made up principally of large estates and gentlemen's working farms. The large houses are sited on West Mountain to take advantage of the long vistas of lakes and woodlands leading into Westchester County, New York. This topography is a prime consideration in location of the sites and is a common denominator to the delineation of the district. All but three of the principal structures are considered to contribute to the historic and architectural character of the district.

Boundary Justification

The district boundary is drawn to encompass five estates and intervening properties. The five estates are "West Mountain Farm," the Neligan estate, property associated with "Oreneca" and the two Bulkley family properties. All have Georgian Revival country houses built after 1895 and sited on West Mountain to enjoy views provided by Round Pond and the vista to the southwest into Westchester County. The intervening properties are 253-267 West Mountain Road and 162 and 180 Old West Mountain Road. Parcel C of "West Mountain Farm," Sketch Map 2, has been omitted because it has been developed.

"West Mountain Farm," 233 West Mountain Road

The house at "West Mountain Farm" was built in 1914 by John H. Lynch, to the design of an unknown architect, in the Colonial Revival style. It was purchased in 1962 by Congregation de Notre Dame. The house is a long, thin building, only one room deep in most places, with a central section and two flanking canted wings, the whole forming the shape of a crescent 160 feet long. The first story is stone to the eaves of the slate gambrel roof which are at first-story level. Each of the three sections of the house has a gambrel cross gable with Palladian window flanked by dormers. The gable ends are covered with shingles stained green. The second floor is lighted by dormers in the lower slope of the gambrel.

National Register of Historic Places Inventory—Nomination Form

West Mountain Historic District, Ridgefield, CT Continuation sheet Surveys Item number 6

For NPS use only received date entered

Page 1

Ridgefield Architectural Resources Survey

1979

x local

Connecticut Historical Commission 59 South Prospect Street Hartford

Connecticut

State Register of Historic Places

1983

x state

Connecticut Historical Commission 59 South Prospect Street Hartford

Connecticut

National Register of Historic Places Inventory—Nomination Form

West Mountain Historic District, Ridgefield, CT

Continuation sheet Location, Owners, Item number 2, 4, 7

Inventory

For NPS use only received date entered

Page

Oreneca Road - Continued

(B12008)
Horblitt, Harrison D.
50 Oreneca Road

Vacant land, 26 acres.

(B12009)

Randolph, Sarah B. F. c/o J. W. Seligman Co. 1 Bankers Trust Plaza New York, N. Y. 10036 Vacant land. 1 acre.

50

Horblitt, Harrison D. and Jean M.

1932. "Oreneca." J. Robertson Ward. 2½-story, Georgian Revival, stone, gable-roofed, (slate), 44 x 150-foot house. Smaller house. Garage. 12 acres.

Oscaleta Road

(B13017)
Alkiewicz, Andrezej W.
211 West Mountain Road

Vacant land. 2.5 acres.

Rippowam Road

155

Randolph, Sarah B. F. c/o J. W. Seligman Co. l Bankers Trust Plaza New York, N. Y. 10036 c. 1892/1903. "Rippowam." Jonathan Bulkley House. 3-story, Shingle Style/Georgian Revival house with dormers and recessed porch. Cottage, barn and other outbuildings. 55 acres.

West Mountain Road

(C13004)
Town of Ridgefield
400 Main Street

Vacant land. This is Parcel D of the Lynch estate. See Sketch Map 2.

153
Neligan, Patrick &
Veronica C.

c. 1895. 2½-story, Colonial Revival, brick, gable-roofed house of two canted wings 89 feet and 68 feet long, with Corinthian porch. Farm buildings. 88 acres.

Melk, Suzanna

185

NC 1968. 1-story, contemporary, frame, flatroofed, 8-room house, with vertical siding. 2 acres.

National Register of Historic Places Inventory—Nomination Form

West Mountain Historic District, Ridgefield, CT Continuation sheet Location, Owners, Invendment 2, 4, 7

NC

For NPS use only received date entered

Page 3

tory

West Mountain Road - Continued

206

Wittman, Emeline Lynch

c. 1730. 1½-story, Colonial, steeply-pitched gable-roofed house, covered with shingles, with additions. Was the farmer's house on 19.5 acres.

211

Alkiewicz, Andrezej W.

1939. 2½-story, Colonial Revival, gable-roofed, brick house with slate roof. 28 acres.

223

Congregation de Notre Dame

1914. "West Mountain Farm" 2½-story, Colonial Revival, stone-and-shingled, gambrel-roofed, long, thin house of 77-foot central section flanked by 84-foot wings. Slate roof. 1963 masonry addition. 51 acres.

c. 1914. Frame cottage patterned after main house.

NC 1968. 1-story, masonry school.

253

Weinberg, Marian K.

257

Vallez, Pierce L. & Eliza P.

c. 1920. 2½-story, Colonial Revival, frame, gable-roofed (slate), 14-room, L-shaped house, covered with stucco. 13 acres.

c. 1930. 2-story, vernacular, frame, gable and hipped roof (slate), 22x72-foot house, covered with stucco. Converted from a carriage house. 2 acres.

c. 1920. 1½-story, frame, vernacular, gable-roofed (slate), 10-room house with wood shingled siding. Converted from a laboratory. 3 acres.

Vacant land. 11 acres.

267

MacManus, Frank A. & Geraldine B.

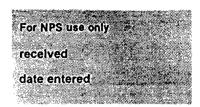
(Bl2012)
Horblitt, Harrison D.
50 Oreneca Road

424

Bulkley, Mary Boyd c/o J. W. Seligman & Co. 1 Bankers Trust Plaza New York, NY 10006 1927. James Gamble Rogers. 2½-story, Colonial Revival, frame, gable-roofed (slate), 5-bay, house with wings to left and right. Cottage and barn. 61 acres.

National Register of Historic Places Inventory—Nomination Form

West Mountain Historic District, Ridgefield, CT Continuation sheet Description Item number



7

Page

In the central section the dormers are gambrel-roofed and in the flanking sections gable-roofed. The same arrangement of gables and dormers appears on the rear elevation as on the front. In the windows the upper sash have many small panes and the lower sash a single pane. brownstone sills, and bronze panels with raised sunburst pattern over the first-floor windows that flank the central entrance. The front entrance is formed by a projecting, 1-story portico that has stone piers at its corners and wooden columns between the piers to support a cornice with balustrade. Central, double, glazed front doors under semi-elliptical fanlight are flanked by paired windows under fanlights. this fenestration echo the central arch of the Palladian window in the second floor and the round arch of the attic window. (Photograph 1) volume and plasticity of the roof and the use of shingles to cover the gable ends reflect influence from the Shingle Style.

Interior detail continues the Colonial Revival theme. A gracious stairway rises against one wall of the hall to a landing over the front door and below the Palladian window before returning against the other wall to the second floor. A reception room with beamed ceiling and the dining room are located to the right of the central hall. Fluted pilasters flank the doorways of these rooms and the dining room fireplace and the rooms have cornices supported by modillions.

The living room, now used as a chapel, is to the left of the front hall. It is a large room with paneled dado, pilasters, and coved ceiling. capitals of the pilasters are formed by an egg-and-dart molding. coved ceiling is lighted indirectly from light sources, original equipment, that are placed inconspicuously over the cornices at the foot of the cove.

The classically detailed millwork, of good quality, is an important component of the interior. The staircase, pilasters, paneling and cornice moldings are painted an off white, as are the plastered walls and ceilings.

A long, enclosed porch runs along the back of the central section of the (Photograph 2) It enjoys a view of perhaps 30 miles to the southwest down West Mountain into Westchester County.

In 1963 Congregation de Notre Dame built a substantial masonry addition to the house, to the southeast, as a noviate. (Photograph 3) In 1968 the congregation built a 1-story, day, grade school, now no longer used. Other outbuildings on the remaining 50 acres of the property include a pool house, garage, caretaker's house and a barn. The caretaker's house has gambrel roof, cross gambrel roof and Palladian window. after the main house, and behind it is a whimsical, smaller structure, about the size of a play house, again repeating the same architectural features. The barn has a gabled roof with eaves returns, cupola, a semi-elliptical window in the gable end and shingled siding, in the Colonial Revival style.

2

United States Department of the InteriorNational Park Service

National Register of Historic Places Inventory—Nomination Form

West Mountain Historic District, Ridgefield, CT

Continuation sheet Description Item number

For NPS use only received date entered

Page

7

The complex of farm buildings, essential to the Lynch estate as a working farm, is located across the road at 217 Old West Mountain Road. (Sketch Map 3) The principal structure is 25 x 226 feet, running east/west with two 25 x 56-foot wings to the south, mostly one story high and built of stone. The hay barn, the tallest part of the building, is at the west end. (Photograph 4) It is notable for its uninterrupted interior space, made possible by a free-standing roof support system near the walls. (Photograph 5) The balance of the building, now a residence, housed horses, cows, sheep, chickens and related storage areas. A small frame structure to the north was used for re-cycling animal wastes. Wastes were brought to it by an overhead monorail system for dumping. Liquids were drained off and solids aged into fertilizer. (Photograph 6)

A small, frame structure near Old West Mountain Road was the herdsman's cottage. Other Mountain Farm buildings included the farmer's house at 206 West Mountain Road. This structure, originally a $1\frac{1}{2}$ -story house with steeply pitched gable roof, is thought locally to date from ca. 1730. It has been altered and added onto.

"Oreneca," 3 50 Oreneca Road

The site for the house of the 65-acre estate, "Oreneca," is the top of a ridge between Oreneca Road and Round Pond. The drive curves upward from the road through wide wrought-iron gates to the stone, 3-story, 45 x 150foot house, built to the design of J. Robertson Ward (b. 1900). From the back of the house the change in elevation affords a fine, unemcumbered view down to the pond and its surrounding woodlands. The house was built of locally-quarried stone and extensively trimmed with limestone imported from Caen, France. The construction is reinforced concrete, with roof The front south elevation has a central, 2-story, framing of steel beams. pedimented portico supported by four colossal, Ionic columns on a high base that is the porch floor. On either side are three bays of shuttered 6-over-6 windows leading to end pavilions that are slightly recessed. the second floor of the end pavilions is a Palladian window with wroughtiron balcony over a tripartite window at the first floor. This 2-story window treatment is repeated three times on the west end elevation. There is a service wing at the east end, while the north elevation, toward the lake, is similar to the facade.

The roof cornice is coved, with acanthus leaf decoration. The molded cornice is the front of the gutter, the whole being of Caen stone. The hipped roof is covered with slate that diminishes in size toward the ridge line. There are several tall, rectangular, stone chimneys, with chimney pots.

National Register of Historic Places Inventory—Nomination Form

West Mountain Historic District, Ridgefield, Ct. Continuation sheet Item number Description

For NPS use only received date entered

è

7

Page

3

The front door opens to a large central hall that is paved with black and white marble in a checkerboard pattern. A wide stairway ascends at low pitch against the left wall to a landing in front of a Palladian window, and then returns on the right to the second floor. The Palladian window is set in a shallow recess that has a three-centered arch. of the stairs has spindles of three different profiles. first and second floors the cornice in the hall is coved with acanthus leaves, repeating the motif of the exterior roof line cornice. of the hall are covered with raised, wooden paneling, as are the walls of all principal first-floor rooms. (Photograph 8)

The living room, to the left, is a large room occupying the full depth of the house. The fireplace on its west wall has a classical marble mantel. Its engaged, fluted, Ionic columns, with entasis, support an embellished frieze and shelf that breaks out over the pilasters. The moldings of the living room wall panels are gilt. (Photograph 9) Beyond the living room is a sun room, in the end pavilion pictured in Photograph 7. floor is marble.

To the right of the central hall are the library, in front, and the dining room at the back. The dominant feature of the library is its elaborate, carved woodwork of deal to drawings by the architect. The north doorway (toward the dining room), for example, is flanked by fluted Ionic pilasters (each with a single volute) that support an embellished pulvinated frieze, dentil course, and broken, segmental pediment with central cartouche. (Photograph 10) The panelling of the dining room is Adamesque with nearly flat but semi-elliptical pilasters and elliptical and triangular recessed panels in the friezes over the doors and under the ceiling cornice. A lateral hall runs between the library and the dining room from the front hall to the kitchen; its walls are paneled and its ceiling is vaulted. There is a small elevator at the east end of the lateral hall; it is paneled in natural wood, like the library.

At the east end of the library, one large paneled section of the wall is false, being in fact a door, leading to the breakfast room. The breakfast room has a corner cupboard with butterfly shelves. Near the breakfast room is a flower room, or potting room, 5 with its own exterior door. The floor is blue and white tile, the cupboards are blue and white, and there are blue flowers in the frieze of the white tiled wall. The serving pantry and kitchen have blue and white floors and walls tiled to the ceiling. Equipment is original, including refrigerator, marble-topped table, and gas range. (Photograph 11) The cupboards, blue and white with glazing, and shelving are original.

In the second-floor hall at the top of the front stairs, the doorways are round headed, in contrast to the rectilinear treatment on the first floor.

National Register of Historic Places Inventory—Nomination Form

West Mountain Historic District, Ridgefield, CT.
Continuation sheet Description Item number

For NPS use only received date entered

7

Page 4

Several bedrooms have fireplaces, their mantels displaying classical detail. Bathrooms on this floor have hardware fixtures that are either gold-plated or silver-plated.

The house is in its original condition, unaltered throughout, with original equipment. The interior has never been painted.

There is a second, smaller house on the "Oreneca" grounds, in the front, near the road. It is a 2½-story, Georgian Revival, stone, gable-roofed, 5-bay, central doorway structure of ten rooms. (Photograph 12)

Neligan Estate, 153 West Mountain Road

The Neligan estate, of 88 acres, offers, on the one hand, an element of integrity, in that its extensive group of farm buildings are still under common ownership with the main house, while, on the other hand, the house itself, large and imposing has undergone alterations difficult to understand.

The farm buildings are clustered close to West Mountain Road. (See Sketch Map 4.) Sited next to them is an early-19th-century school house, a residence since 1969. It is a 1-story, vernacular, frame, gable-roofed structure that in 1849 had 48 pupils drawn from the West Mountain area. 6

Beyond the schoolhouse are the garage/greenhouse, horse barn, chicken coop, and kennels, the last two now vacant. These frame buildings are of substantial size, the greenhouse 66 feet long and the chicken coop 90 feet long and two stories high. The horse barn is a 2½-story, gable-roofed structure with its hay door in a projecting gable. Above the hay door is a round arch with its tympanum divided into two quarter-round windows. (Photograph 13) Behind the barn is an animal waste recycling building quite similar to the one found on "Mountain Farm" but in a deteriorated condition.

The main house is further along the drive to the southwest. It consists of two principal wings, canted at an angle of 140 degrees, with different ridge line heights. According to local knowledge, the house and the farm buildings were built at the same time, c. 1895, but the house was substantially altered and renovated, c. 1940. Its original appearance is uncertain. At present the dominant architectural feature of the house is a 2-story rectangular portico along the front of the west wing. is supported by a cluster of three Corinthian columns at each corner with two single columns between them. Above the entablature there is a balustrade of alternate sections of balusters and parapet. The porch is atothe left side of the front elevation of the west wing and the front door is at the left end of the porch. The doorway enframement is Colonial Revival in style. The paneled door and side lights are framed by four attached Ionic columns that support a full entablature, half-round fanlight and gabled pediment. (Photograph 14)

National Register of Historic Places Inventory—Nomination Form

West Mountain Historic District, Ridgefield, CT

Continuation sheet Description Item number 7

For NPS use only received date entered

Page 5

The east wing has a slightly lower ridge line than the west wing. The front elevation of the east wing has a projecting chimney whose tall top section is clustered in the manner of the Jacobean style. Yet the windows flanking it have broken pediments, of brick. According to one local account, the exterior of the house was faced with new brick in the renovations, c. 1940, perhaps after a fire; the mixture of stylistic elements may have been introduced at that time.

A broad lawn slopes down at the rear of the house toward a magnificent view to the southwest of lakes and woodlands on into New York State.

James Gamble Rogers House

In the southwest corner of the district, at 424 West Mountain Road, stands a 1927 Colonial Revival, frame house designed by James Gamble Rogers (1867-1947), 7 consisting of a 31 x 45-foot central block with flanking wings. (Photograph /5) The main block has five bays and central doorway under a gable roof that is covered with slate. To the right is a 25 x 42-foot service wing while a one-story wing was added to the left in 1948, to provide a first floor bedroom. A central hall runs through the house with doorway on the back with leaded fanlight and sidelights similar to the front doorway. (Photograph 16) The rear doorway opens on to a terrace positioned to take advantage of the long view to the southwest.

The classical detailing of the interior is extensive and elegant. central hall, living room to the left and dining room to the right, have molded corninces with two-tiered dentil courses. room and dining room the fireplaces have surrounds and hearths of green marble, rooms.9 Semi-circular panels surmount the doorways connecting these In the dining room the round-headed windows have interlacing The window to the left of the fireplace is also a door; the upper glazed section slides upward into a pocket while the halves of the divided panel below are hinged. (Photograph 17) The corners of the other end of the dining room each has a built-in cupboard with shell at the top and butterfly shelves. In the hall a stairway with ramped handrail rises to a landing before the front Palladian window and then returns to the second floor. On the second floor the doors are round headed; one is 3½ feet wide. More fireplaces are found in the bedrooms.

NPS Form 10-900-a OMB No. 1024-0018 (3-82) Exp. 10-31-84

United States Department of the InteriorNational Park Service

National Register of Historic Places Inventory—Nomination Form

West Mountain Historic District, Ridgefield, CT Continuation sheet Description Item number

For NPS use only received date entered

7

Page 6

"Rippowam"

The house furthest west in the district, almost to the New York State line, is the 3-story, frame structure at 177 Rippowam Road, c. 1895, acquired by the Bulkley family soon after the turn of the century. (Photograph 18) A generation later, a son purchased the James Gamble Rogers House next door while a daughter continued living in the first structure.

The plastic quality of the enveloping roof, the bands of windows and the weathered shingles of the siding of the Bulkley House all reflect the influence of the Shingle Style. The house is as good an example of the Shingle Style as can be found in Ridgefield. On the other hand, its recessed porch with Ionic columns in antis, doorway with side lights and fanlight and hipped roof dormers are in step with the currently fashionable Colonial Revival.

The house has been altered; a ballroom and wing have been removed. The property, in several parcels, approximates 160 acres in Ridgefield, now the largest estate in the district. 11

Other Properties

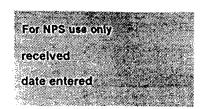
The 21-room house at 162 Old West Mountain Road is an example of a different version of the Colonial Revival as its tile roof is hipped and the sides are covered with stucco. Stucco and tile were not unusual building materials in the first decades of the 20th century. The house at 180 Old West Mountain Road, originally on the same property, is a smaller version of the larger house. 253 West Mountain Road, another large, frame Colonial Revival house has undergone alterations, as have the houses at 257 and 267 West Mountain Road, which originally were outbuildings for 253 West Mountain Road. (Photograph 19)

^{1.} Congregation de Notre Dame was founded in Montreal in 1698, the first such group to be formed in North America. The Ridgefield facility is the Congregation's headquarters for administration in the United States.

² This type of barn is known as a James Way barn. There are perhaps three or four others in Ridgefield. A similar free-standing interior roof support scheme was used in England in the Arts and Crafts movement. See Mary Comino, Gimson and the Barnsleys, New York: Van Norstrand Reinhold Company 1982, p. 143, fig. 111.

National Register of Historic Places Inventory—Nomination Form

West Mountain Historic District, Ridgefield, CT Continuation sheet Description Item number



Page

- ³·Oreneca was the name of an Indian who sold land to early Ridgefield settlers.
- 4. Caen stone is soft when quarried, permitting sharp carving, and hardens with exposure.
- ⁵·Flower gardens were planted in front of the house. They have not been maintained for some years.
- 6. Date on the school is taken from the Ridgefield Architectural Resources Survey. The school is now part of the Neligan property.
 - $^{7}\cdot$ Copies of the signed drawings are in possession of the owner.
 - 8. Architect for the new wing was Ellery Husted.
 - 9. Wall paneling was removed from the living room in 1948.
- 10. See RLR 112/773 and maps (on file with Town Clerk) 1074, 1089, 1344. This property was the country estate of William Bunker of New Mork. 257 West Mountain Road was a garage and dwelling; 267 West Mountain Road was a laboratory.
- 11. The land for "Rippowam" was assembled in a series of transactions (see RLR 38/373-376) in 1891 by Thomas Hoe Mead, of the Hoe printing press manufacturing family, who presumably built the house. His estate sold the property to Irving T. Bush, proprietor of the Bush Terminal Co. in Brooklyn (125 warehouses on 200 acres with 8 piers). Conjecture suggests an acquaintanship between Bush and John H. Lynch of "West Mountain Farm" who was in the terminal and warehouse business in Manhattan. "Rippowam" consisted of 486 acres (see map at RLR 38/377) about half of it in New York State (not included in the district). Bush sold to Jonathan Bulkley (1857-1939), a paper merchant of New York City, in 1903 (see RLR 38/474) who was responsible for the present appearance of the house. The property has remained in the Bulkley family since 1903.

8. Significance

Period prehistoric 1400–1499 1500–1599 1600–1699 1700–1799 1800–1899 1900–	Areas of Significance—C archeology-prehistoric archeology-historic agricultureX architecture art commerce communications	• •	landscape architecture law literature military music philosophy politics/government	religion science sculpture social/ humanitarian theater transportation other (specify)
Specific dates	See Item 7	Builder/Architect	See Item 7	

Statement of Significance (in one paragraph)

Criterion C (Architecture)

The buildings of the West Mountain Historic District provide a record in architecture from the early part of the 20th century of gracious living in a rural setting. In style the fine mansions, constructed of the best of materials, are Colonial and Georgian Revival, with a suggestion of Shingle Style influence. The associated outbuildings give a sense of farm life on these gentlemen's working farms that were established on the slopes of Ridgefield's West Mountain to take advantage of the magnificent views to the southwest.

Discussion

The easy accessibility of Ridgefield from New York City combined with the attractive landscape of West Mountain probably explains why the area became the location for gentlemen's farms. Once established, it grew by reputation and by one friend telling another. The Lynch family of "West Mountain Farm," for example, was introduced to the area by their friends the Doubledays of the publishing house. John Hampton Lynch (1859-1929) operated the Terminal Warehouse Company in New York whose property adjoined Pennsylvania Station.

In another case of personal relationship, a son in the Bulkley family purchased the house desgined by James Gamble Rogers at 424 West Mountain Road in order to be next door to his family's estate on Rippowam Road. The houses in the district were the key structures around which revolved the rural life, the growing of crops on the farm acreage, and the relationships of friends and families. In combination, these components created a life style, now far less prevalent than it was, for which the Colonial and Georgian Revival mansions are now the chief artifacts.

The last of the big houses to be built in the district, "Oreneca," was the home of a prominent business executive, Philip Dakin Wagoner (1876-1972). An 1896 graduate of Stevens Institute of Technology, Wagoner began his career with the General Electric Company. By 1910 he was president of General Vehicle Co., a General Electric subsidiary that produced airplane engines for Great Britain in World War I. After the war he became president of Elliott-Fisher Co. and in 1927 he reorganized the company and its subsidiaries, including the Underwood Typewriter Company and the Sundstrand Corporation, into Underwood-Elliott-Fisher, later the Underwood Corporation. Mr. Wagoner was chairman of the board.

9.	Major Bib	oliograph	ical	Refe	rences		
Re	Comino, Mary, inhold Co., 19		the B	arnsley	s, New YOr	k: Von Norstrand	đ
	Wagoner, Phil	ip D., obitu	ary,	New Yor	k Times, N	ovember 26, 196	2, 29:2.
				Chicag	o: Marquis	-Who's Who, Inc	. 1968
10	. Geogra	onical Da	ta				
Quad	nge of nominated prop rangle name <u>Pea</u> References See co	ich Lake			Q	uadrangle scale 1:2	4000
C E G	ne Easting	Northing Lilia		rd 58,6 D F L J H,L	one Easting	Northing Northing	+ho
do	tted line on t undary justifi	the accompany cation, see	ing m Item	nap draw 7.	n at scale	ary is shown by of 1" = 1000'.	For
state	all states and count NA	code	NA	county	NA	code	NA
state	NA	code	NA	county	NA	code	NA
11	. Form Pr	epared B	V				
name	D			ıltant -		John Herzan, N Register Coordin	
organ	ization Conne	ecticut Histo	rical	Comm.	date	July 15, 198	3
street	& number 59 Sc	outh Prospect	Stre	eet	telephone	(203) 566-30	05
city o	rtown Hart:	ford,			state	Connecticut	
12	. State H	istoric Pr	ese	rvatio	n Offic	er Certifica	tion
The e	valuated significance	of this property withi	n the sta	ate is:			
	national			local			
665),		property for inclusion	on in the	National Re	gister and certify	vation Act of 1966 (Public that it has been evaluate	
State	Historic Preservation	Officer signature		ny i	n fl	lonn	
title	Director, Connec	ticut Historica	1 Comn	nission		date January 17, 1	984
Fo	r MPS use only I hereby certify that th	nis property is includ	ed in the	National Re	gister	1922 - 10. 1938 - yes	
	Melous Bye	us!		n was new	្នា នេក្ខឈឺ	date $2/23$	184
v K	oper of the National	Register	y 5° 29° -17°			/	
M		kanagaga an				date	
Ø	and of Remistration	e de la companya de l			•		

National Register of Historic Places Inventory—Nomination Form

West Mountain Historic District, Ridgefield, CT Continuation sheet Significance Item number

For NPS use only received date entered

Page

1

In building the houses, cost was not a major concern. Professional architects and the best of materials were used, in the case of "Oreneca" to the extent of importing Caen stone for extensive use as trim. "Oreneca" and "West Mountain Farm" had the advantage of being cohesive units planned at one time. The Neligan House, on the other hand, has experienced at least two major building campaigns. The alterations and improvements carried out c. 1940 certainly had the benefit of a large budget, witness the Corinthian portico, but the house does not have the unity of the other two. Instead, it shows the development of an older house when its owners sought to bring it up to date with current fashion. The house designed by Rogers shows a later addition sensitively done.

The houses demonstrate unanimity in perception of what the current fashion was -- Colonial and Georgian Revival. The persistence of the popularity of this idiom from the turn of the century to World War II is clearly demonstrated. Classical columns, entablatures, pediments and Palladian windows in balanced, symmetrical plan and mass, were the order of the day for both exterior and interior. The front halls of "Oreneca" and "West Mountain Farm," built 15 years apart, use the same design of stairs rising against one wall to a landing under a Palladian window and then returning against the opposite wall to the second floor, with ample use of panels, pilasters and cornices.

James Gamble Rogers used a similar basic design for the house that he designed in the district. The relatively simple exterior of this house belies the exquisite classical detailing of the interior. Rogers worked in the same idiomatic program as the others, but perhaps with greater success in scale and detail. It is interesting to note that in both his house and "Oreneca" the doors of the second floor hall are round-headed, and one is extra wide, 3½ feet.

"Oreneca" is especially valuable for study of its type because it is in original condition. Six months after the Wagoners moved in, they decided, for reasons not recorded, not to live in the house, and moved out. Several years later they built the smaller house close to the road and lived there until Mr. Wagoner died in 1962, all the time meticulously maintaining the empty, large house. The present owners acquired the property in the mid-1960s and have been equally meticulous in refraining from making any changes of any kind. Consequently, "Oreneca" presents the rare circumstance of a house in precisely the condition of a just completed 1932 house. The absence of any deterioration is also a striking testimonial to the capability of the building contractor.

The Lynch farm buildings, now well maintained through adaptive use, and the Neligan farm buildings, now deteriorating through lack of use, accurately suggest the intensive agricultural activity that made the estates working farms. The farm buildings are useful in portraying a

National Register of Historic Places Inventory—Nomination Form

West Mountain Historic District, Ridgefield, CT Continuation sheet Significance Item number

For NPS use only
received
date entered

Page 2

chapter in Ridgefield's history that once was important to the town. The early-19th-century schoolhouse on the Neligan property is a reminder of the community that existed on West Mountain before the estate houses were built.

With the exception of James Gamble Rogers, little is known, unfortunately, about the architects. Rogers was one of the great practitioners of the first part of the 20th century. In Connecticut he is known for the Federal Courthouse and Post Office (1913) and the Harkness Memorial Quadrangle, including Sterling Memorial Library (1927), in New Haven, and in Hartford for buildings for Aetna Insurance Co. (1924-26) and Aetna Life and Casualty Co. (1929-31). Little is known of J. Robertson Ward, the architect of "Oreneca," while the identities of the architects for "Mountain Farm" and other houses in the district have not yet come to liight.

^{1.} Drawings for "Oreneca" and photographs taken from time to time during construction are in the possession of the owners.

²·J. Robertson Ward is thought to be living in England, although a letter of inquiry dispatched through the New York Chapter of the American Institute of Architects brought no response.

National Register of Historic Places Inventory—Nomination Form

West Mountain Historic District, Ridgefield, CT Continuation sheet Geographical Data Item number 10

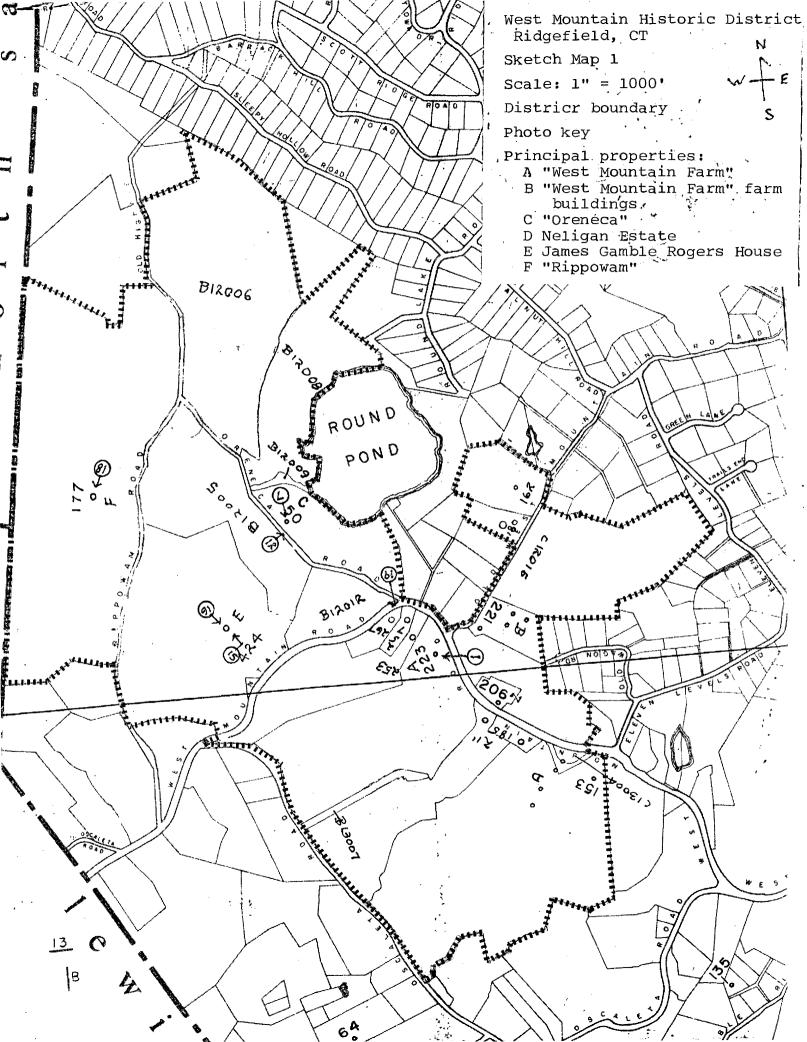
For NPS use only received date entered

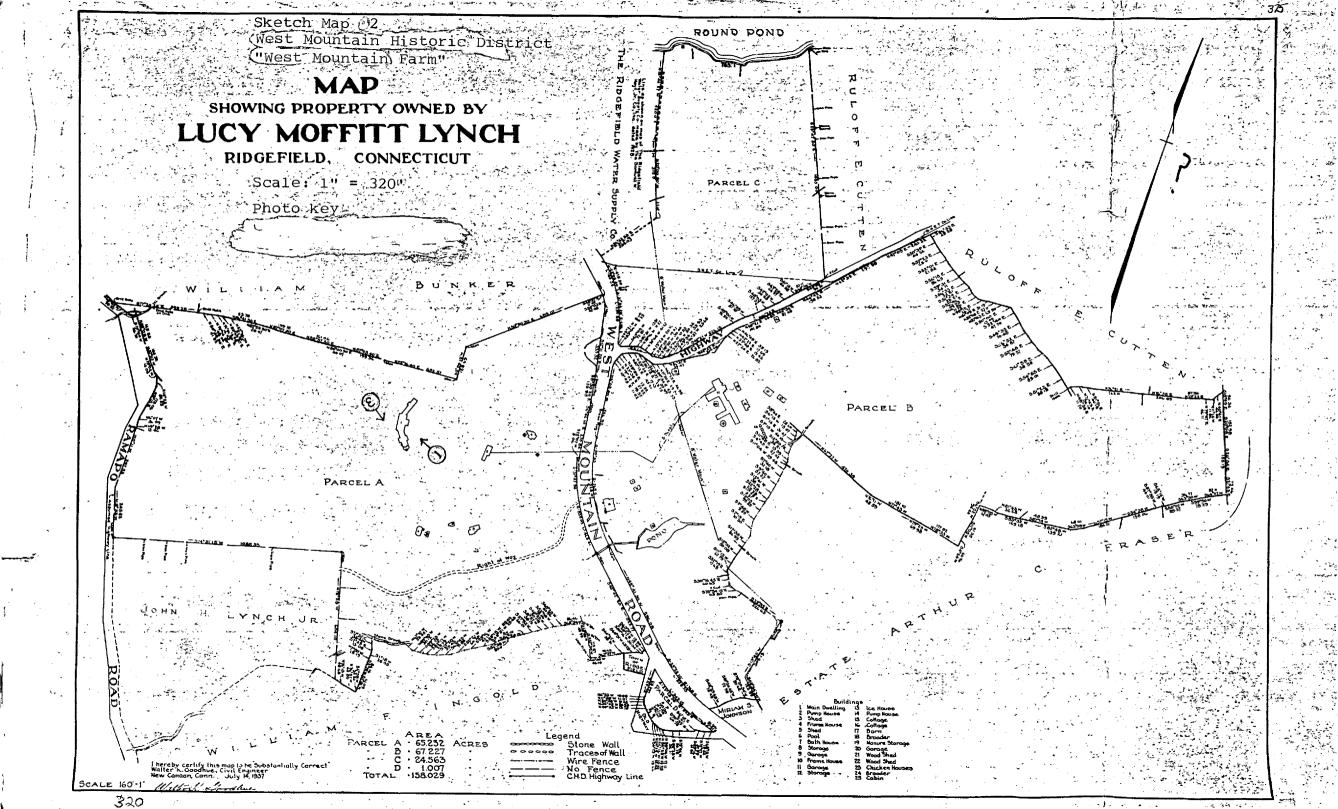
Page 1

UTM References

- A 18/623530/4572900 3 18/623270/4572740 C 18/623120/4572710 18/623120/4572650 18/622940/4572620 18/622960/4572420 18/623040/4572440 H 18/623080/4572400 I 18/623100/4572300 18/623130/4572300 18/623140/4571800
- 18/622520/4571600 18/622150/4572120
- L 18/623050/4571780 M 18/622960/4571810 P 18/622040/4572310 18/621900/4572340 R 18/621960/4572370 S 18/621940/45**7**2400 18/621840/4572430 U 18/621640/4572450 V 18/621600/4572510 N 18/621640/4572610 X 18/621520/4572640 Y 18/621440/4572600 Z 18/621280/4572600 Al 18/621380/4573680 31 18/621740/4573460 C1 18/621780/4573460 D1 18/621800/4573650 E1 18/621940/4573640 13/621860/4573950 18/622100/4574100 18/622100/4574290
- 18/622420/4573780 18/622560/4573900 J118/622600/4573870 KLL1 18/622470/4573700 Ml 18/622590/4573520 N1 18/622320/45**73**360 18/622280/4573120 P1 18/622400/4573030 18/622480/4573060 R1 18/622520/45**7**2780

18/622690/4572670 18/622740/4572680 18/622930/4572970 18/622780/4573100 18/622900/4573240 X1 18/623040/4573130 Y1 18/623000/45**7**3060 Z1 18/623070/4573010 A2 18/623260/4572960 32 18/623460/4573030

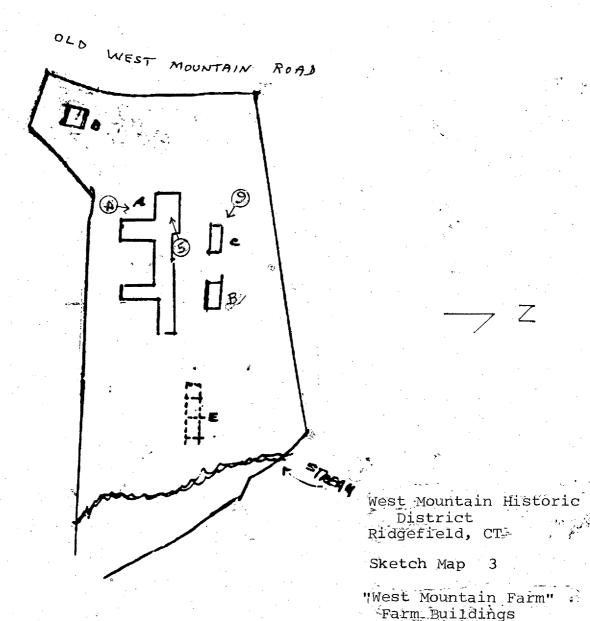




Key to buildings:

- A Stable/barn complex, now a residence
- B Herdsman's cottage
- C Waste recycling building
- D Cart barn
- E Stone terrace descending toward brook, formerly location of pig sty

Photo key



STONE WALL



- A. Residence
- B. Bar n, now a garage
- C. Small pony barn, now a store room
- D. Horse barn, etc.
- E. Mamure processing house (unused, deteriorating seriously)
- F. Chicken coop (now unused)
- G. Dog kennels
- H. Old school house for west mountain area, now a residence
- I. Garage & greenhouseJ. Prefab house (rented)

West Mountain Historic District Ridgefield, CT

Sketch Map

Photo key