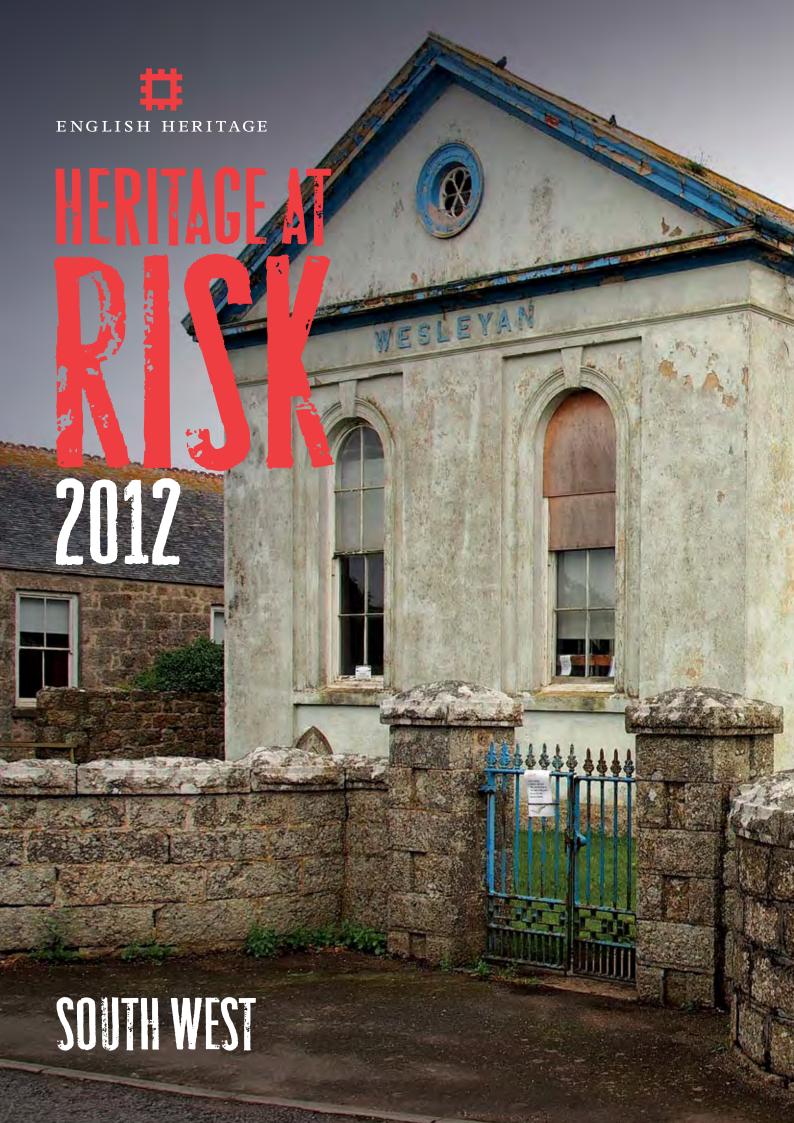


SOUTH WEST

# Contents





Despite the challenges of recession, the number of sites on the Heritage at Risk Register continues to fall. Excluding listed places of worship, for which the survey is still incomplete, 1,150 assets have been removed for positive reasons since the Register was launched in 2008. The sites that remain at risk tend to be the more intractable ones where solutions are taking longer to implement.

While the overall number of buildings at risk has fallen, the average conservation deficit for each property has increased from £260k (1999)

to £370k (2012). We are also seeing a steady increase in the proportion of buildings that are capable of beneficial re-use – those that have become redundant not because of any fundamental lack of potential, but simply as the temporary victims of the current economic climate.

The South West headlines for 2012 reveal a mixed picture. It is good news that 8 buildings at risk have been removed from the Register; less good that another 15 have had to be added. Similarly, while 2 conservation areas have been removed for positive reasons, 5 others have taken their place. There has been no net change in the number of scheduled monuments at risk – 45 have been secured but an equal number is now at risk. This year, every case solved has been replaced by at least one new future challenge.

In May, English Heritage set the target of removing 25% of the entries from the 2010 baseline Register for positive reasons by April 2015. This objective has since been embedded in the National Heritage Protection Plan so that resources can be focused on achieving this goal.

Partnerships will be crucial to success. An important new collaboration between English Heritage and the Architectural Heritage Fund is funding a number of Heritage at Risk Support Officers. Working on shared priorities, the South West Officer is now providing valuable advice to trusts who own buildings at risk. Funds have already been secured, for example, for the repair of Bridport Literary and Scientific Institute and Wolfeton Riding House, both in Dorset.

We need to nurture such relationships for the benefit of other asset types. Natural England's agri-environment schemes have long supported the conservation and enhancement of scheduled monuments — as well as designed landscapes and traditional farm buildings — in agricultural holdings. However, the programme ends in 2013, which means uncertainty about the future funding for such assets, most of which rely on public subsidy to remain in good condition.

We will continue to fund Monument Management Schemes which, with match-funding from local authorities, offer a cost-effective, locally led approach to tackling vulnerable scheduled monuments. But with 43% of England's scheduled monuments at risk lying in the South West, and with the 2015 target in mind, alternative and additional funding sources need to be identified as a priority.

Our cover story reminds us that places of worship in the South West are also facing many challenges, not least in small rural communities where repair costs can be a major financial burden or lead to proposals for closure. Seventeen churches and chapels have been added to this year's Register, but happily almost all have been offered Heritage Lottery Fund grants to help fund repairs.

We begin work towards meeting the 2015 target in testing times. With no immediate prospect of recovery in the South West's economy, developer-led solutions are unlikely to play a significant part in securing the future of threatened buildings in the short to medium term. However, English Heritage will foster links with the private sector wherever possible, and strengthen relationships with partners in the public and community and voluntary sectors to secure a sustainable future for our most vulnerable heritage assets.

Andrew Vines

Planning and Conservation Director, South West

#### LITTLE TRETHEWY, CORNWALL

Cornwall's Nonconformist chapels are of national significance, but the number still being used for worship continues to decline. Built in 1868, this grade II\* Wesleyan wayside example is one of the most important of them all, but at risk of decay and eventual collapse without further help and funds. Rural chapels have experienced the highest levels of dereliction, loss and change, with small communities often struggling to maintain them. English Heritage, Cornwall Council and the Methodist Church have collaborated on the production of guidance to inform sensitive changes to these important buildings. © Eric Berry

#### **BUILDINGS AT RISK**

- Nationally, 3.0% of grade I and II\* listed buildings are at risk. In the South West this falls to 2.2% (159 buildings).
- 8 buildings at risk were removed from the 2011 South West Register, but 15 have been added.

#### PLACES OF WORSHIP AT RISK

• Of the 314 listed places of worship surveyed in the South West, 38 are at risk. 17 have been added this year:

#### SCHEDULED MONUMENTS

- 3,286 (16.6%) of England's 19,759 scheduled monuments are at risk, of which 1,412 are in the South West.
- In the South West, 45 scheduled monuments have been removed from the 2011 Register for positive reasons, and 45 have been added.
- 11% of scheduled monuments (156) on the South West's baseline 2009 Register have been removed for positive reasons, compared to the national figure of 15.8%.
- Nationally, damage from arable cultivation is the greatest risk factor for scheduled monuments, accounting for 44% of those at risk. In the South West the proportion is 37%.

#### REGISTERED PARKS AND GARDENS

- 99 (6.1%) of England's 1,617 registered parks and gardens are at risk, a decrease from 103 (6.4%) in 2011. In the South West, 18 (6.1%) of our 294 sites are at risk.
- Nationally, 5 sites were removed from the 2011 Register and 1 has been added. There has been no change in the South West.

#### REGISTERED BATTLEFIELDS

• Of the 43 registered battlefields in England, 6 are at risk, 2 fewer than the 2008 baseline. None of the 8 registered battlefields in the South West are at risk.

#### PROTECTED WRECK SITES

Of the 46 protected wreck sites off England's coast,
4 are at risk. Of the I0 sites on the 2008 baseline,
9 have been removed. None of the 23 protected
wreck sites off the coast of the South West are at risk.

#### **CONSERVATION AREAS**

- We now have information on the condition of 7,976 of England's 9,770 conservation areas; 524 (6.6%) are at risk. Of the 1,125 conservation areas surveyed in the South West, 83 (7.4%) are at risk.
- 2 conservation areas were removed from the 2011 South West Register for positive reasons, but 5 have been added.



#### SOUTHGATE STREET, GLOUCESTER

Although one of the main entrances into the city, the Southgate Street conservation area remains isolated and in decline. On the Heritage at Risk Register since 2009, it is now the subject of a Townscape Heritage Initiative scheme to help owners put their buildings into sound external repair.

© Gloucester City Council



CONSERVATION AREAS RISK

202%
SCHEDULED
MONUMENTS
ARE AT RISK



#### PRIORITY HAR SITES

- Academy Theatre and Great Western Hotel (Palace Theatre), Union Street, Stonehouse, Plymouth
- Birnbeck Pier, Weston-Super-Mare, North Somerset
- Carriage Works, 104 Stokes Croft, Bristol
- Cloth finishing works at Tone Mills, north range, Langford Budville, Somerset
- Former Saxon church to west of Priory House, Leonard Stanley, Stroud, Gloucestershire
- Grenville Battery 550yds (500m) SSW of Maker Farm, Maker-with-Rame, Cornwall
- Guns Mill Barn, Littledean, Gloucestershire
- Medieval moated site and Romano-British settlement at White Walls Wood, Easton Grey, Wiltshire
- The Mechanics Institute, Emlyn Square, Swindon
- Torbay Cinema, Torbay Road, Paignton, Torbay

#### **GRADE II PILOT PROJECTS**

English Heritage is looking for people to take part in pilot projects that will explore options for expanding the Heritage at Risk programme to include all grade II listed buildings.

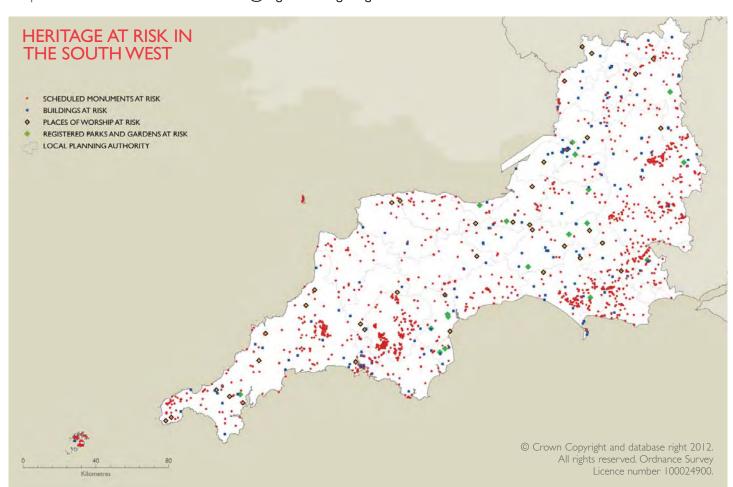
A maximum of I5 pilot projects are required to explore, cost and test various options for undertaking surveys of grade II listed buildings.

For more information and details on how to apply visit:

www.english-heritage. org.uk/risk

#### FOR MORE INFORMATION CONTACT:

Principal Heritage at Risk Adviser, English Heritage South West, 29 Queen Square, Bristol, BS1 4ND. Telephone: 0117 975 0700 Email: southwest@english-heritage.org.uk



Find out what's at risk by searching or downloading the online Heritage at Risk Register at www.english-heritage.org.uk/har

If you would like this document in a different format, please contact our customer services department on telephone: 0870 333 1181 fax: 01793 414926 textphone: 01793 414878 email: customers@english-heritage.org.uk

# Reducing the risks

English Heritage is committed to securing a year-on-year reduction in the number of heritage sites at risk as part of our National Heritage Protection Plan (2011-2015). We have set ourselves a target to remove 25% of entries (1,137) published on the 2010 Register by 2015. This will be challenging given the number of assets on the Register and the different kinds of risk they face.

To help address this challenge we have published our National Heritage at Risk Strategy which will be supported by nine local strategies. Key objectives of the strategy are to understand why assets are at risk and what most influences their removal from the Register and to find solutions for heritage at risk through partnership, stimulating economic regeneration and growth and maximising the benefit of our expertise and resources.

Whilst each asset type and individual site will require its own approach and solution, there are some general approaches that are relevant to all assets at risk. Resolving cases requires working in close partnership with owners, local planning authorities and other relevant organisations and partners. Advice and understanding are essential. Historic Environment Records, maintained by local authorities, are repositories of information on local historic assets. They underpin the work of local authority historic environment services and can help improve the protection, conservation and management of heritage assets.

Maintenance of heritage assets is essential to prevent them becoming at risk, and those that are already at risk from decaying further and the cost of their repair and consolidation from escalating. Buildings, for instance, decay rapidly when left empty. Avoiding vacancy through short-term lets or schemes that provide protection through residential occupation are low-cost ways of maintaining buildings until permanent solutions can be found. English Heritage has published guidance for owners on options for maintaining vacant buildings (Vacant Historic Buildings: An Owner's Guide to Temporary Uses, Maintenance and Mothballing).

English Heritage provides on-line advice and guidance to local authorities, owners and managers of sites through the Historic Environment Local Management (HELM) website, www.helm.org.uk

### LISTED BUILDINGS Buildings at risk

English Heritage's role in securing the future of buildings at risk is primarily to provide practical advice, guidance and resources to local authorities, owners and developers. Our involvement in cases is determined by the importance of the building and the complexity of the issues. We can help with analysis of the issues, investigation of the feasibility of options and brokering solutions. Although buildings at risk will continue to be a priority for English Heritage repair grants, grant aid is limited in relation to demand. Grants from other public sources, notably the Heritage Lottery Fund, continue to be essential in helping secure the future of buildings at risk.

In very exceptional cases, English Heritage may acquire and repair a particularly important building at risk, where it is clear that the scale and complexity of problems are such that direct involvement is the best way of securing the building's long-term future.

Local authorities have a primary role in protecting the historic environment. The creation of a local heritage at risk register is the first step in tackling neglected buildings in order to assess and monitor the scale of the problem and prioritise resources and action. Local authorities can also take action to secure the preservation of historic buildings through the use of statutory notices. Some local authorities have a successful track record, but generally these powers are under-used. It is essential that local authorities make best use of their powers to secure buildings at risk, to 'stop the rot' and prevent the costs escalating beyond the point where it is economic to repair. For this reason, English Heritage has published revised guidance (Stopping the Rot) for local planning authorities on taking action to save historic buildings.

To help local authorities make more frequent and timely use of their statutory powers, English Heritage runs grant schemes to underwrite a significant proportion of the irrecoverable costs involved in serving Urgent Works Notices and Repairs Notices.

Building preservation trusts can be the key to saving many buildings at risk. Some trusts cover geographical areas; others specialise in particular types of building or are formed to save just one building. Determined individuals and trusts have saved numerous buildings at risk, working in partnership with other organisations such as local and national amenity societies, including SAVE Britain's Heritage, the Society for the Protection of Ancient Buildings, the Georgian Group, The Victorian Society, The Twentieth Century Society, the Council for British Archaeology and the Ancient Monuments Society. In 2012 English Heritage joined forces with the Architectural Heritage Fund to employ four Heritage at Risk officers to help not-for-profit organisations take building at risk projects forward.

#### Places of worship at risk

Regular maintenance helps to keep all buildings in good condition but those suffering major problems need repairs to minimise the risks to both the structure and the contents. Keeping drains and gutters clear so that water is taken away from the building efficiently is the most important thing congregations can do as it stops small problems developing into unnecessary crises. The overflowing gutter soon soaks the wall beneath, rots the roof timbers behind it and makes the whole building vulnerable.

In some areas congregations group together to engage reputable contractors at competitive rates to clear gutters and rainwater goods. Such co-operation enables them to get good quality work carried out at reasonable prices by firms that understand historic buildings. It also means volunteers do not take unnecessary risks balancing on ladders.

The Repair Grants for Places of Worship scheme helped under-resourced congregations do urgent works to make buildings wind and watertight. From 2013 the Heritage Lottery Fund will fund a new scheme for places of worship. The Government's Listed Places of Worship scheme, enabling the reclaiming of VAT on eligible repairs, maintenance and authorised alterations, is available to all listed places of worship, whether they have obtained grants or are funding work themselves. Local and national charities also offer grants.

English Heritage supports the congregations wanting to keep their places of worship in use and recognises the need for appropriate new facilities such as kitchens and toilets that are sensitive to the building's special character. New Work in Historic Places of Worship (published 2012) helps congregations understand how changes can be achieved.

A network of support officers, employed locally but part-funded by English Heritage, offer advice and encouragement to congregations. Projects to effect repairs, develop necessary new facilities, provide community facilities, and welcome visitors are all transforming buildings that were once thought to be unfit for purpose.

#### SCHEDULED MONUMENTS

The continuing success in reducing the number of monuments at risk, even in difficult economic times, demonstrates the value which owners and land managers place upon the monuments in their care, and more and more are addressing their long-term care on a regular basis. Over half of all scheduled monuments are now on land subject to an agreement under Natural England's Environmental Stewardship agri-environment scheme, administered on behalf of Defra. Continuing partnership with Defra and Natural England over the last year has seen the introduction of much more effective information sharing so that resources whether Environmental Stewardship or English Heritage - can be more closely targeted where they will have the greatest impact. Over the next year we will also work more closely with the Heritage Lottery Fund to help identify those important monuments deserving of grant aid for major stabilisation or repair work.

Continued progress is also reliant upon better understanding. As a result, as part of the National Heritage Protection Plan – which sets out English Heritage's commitment to safeguarding heritage for the period 2011 to 2015 – the Conservation of Scheduled Monuments in Cultivation project has begun across England. The project, which started with a questionnaire to all farmers and landowners with a scheduled monument that is being cultivated, will look at ways in which further damage can be avoided whilst enabling cultivation to continue wherever possible. Some causes of risk are neither so obvious nor dramatic in their effects however. Heritage at risk still shows that unmanaged tree, scrub and bracken growth is one of the most widespread causes of long term damage to both urban and rural monuments, even if the effects are not as visible or immediately destructive as other processes. In most cases simple, low cost but regular maintenance is the key, the delivery of which will always be reliant upon the help and goodwill of landowners.

In all cases, however — whether for rural or urban monuments — close co-operation with owners and land managers will remain the key to making further progress in ever more challenging circumstances.

#### REGISTERED PARKS AND GARDENS

Inclusion on the Register of Historic Parks and Gardens of Special Historic Interest confers no additional statutory controls but the Government's new National Planning Policy Framework stresses the desirability of sustaining and enhancing the significance of all heritage assets and finding viable uses consistent with their conservation. Registered parks and gardens carry the same weight as listed buildings in the National Planning Policy Framework and substantial harm or loss can only be justified in exceptional cases.

English Heritage's landscape architects can help tailor plans and funding packages for individual landscape features as well as strategies for the whole site. We encourage the development of conservation management plans for registered historic parks and gardens, especially those in multiple ownership. We will continue to tackle the skills crisis facing historic parks and gardens through sector-wide initiatives.

Further information and conservation guidance for parks, gardens and designed landscapes is available at: www.english-heritage.org.uk/professional/advice/advice-by-topic/parks-and-gardens

#### REGISTERED BATTLEFIELDS

As with registered parks and gardens, this designation brings no additional statutory controls, but there is a presumption in favour of conservation of registered battlefields in the *National Planning Policy Framework*.

English Heritage will continue to work with owners to develop management plans for registered sites and, in appropriate cases, contribute towards the cost of management plans. We will develop positive landscape strategies with owners and partners such as Defra. In some circumstances, we may encourage the conversion from arable to pasture of especially sensitive locations to protect battlefield archaeology from the effects of ploughing and as part of a wider drive to prevent unauthorised or damaging metal-detecting.

English Heritage will also continue to encourage greater access to battlefields and improve their amenity value and visitors' appreciation of the impact these historic events had on our development as a nation.

Local authorities can also invite comments from the Battlefields Trust on planning applications affecting the setting of registered sites.

#### PROTECTED WRECK SITES

At the strategic level, the major sources of risk to designated wreck sites have been identified. In terms of high-priority sites, practical requirements have also been implemented through conservation management plans.

Risks to protected wreck sites can often be reduced through education, provision of marker buoys, or planning policies that take full account of their national importance. However, some sites require significant resources to stabilise their condition or to carry out detailed archaeological assessments of their conservation requirements. Although English Heritage has statutory

power to allocate funds to promote the preservation and maintenance of protected wreck sites, its financial resources can solve only a small proportion of the problems.

In spite of the inherent difficulties with caring for this type of site, careful management must be maintained if we are to avoid the loss of wreck sites. It is therefore close co-operation between the owners of protected wreck sites (where known), authorised divers and all organisations charged with care for the marine and coastal environment, that will make the real difference to their long-term survival.

Practical advice on the management of historic wreck sites, whether at the coast-edge or under water, is available from English Heritage (maritime@english-heritage.org.uk) and from www.helm.org.uk

#### **CONSERVATION AREAS**

The risks to conservation areas are difficult to address as they cover large areas of land: they include the spaces between buildings and trees as well as buildings and structures and therefore involve many different owners and methods of management. Looking after them is a responsibility shared by those of us who own homes and businesses in them as well as those of us whose job it is to manage the spaces between the buildings or make decisions about their future.

The Conservation Areas Survey, completed by local authorities, provides us with an understanding of what is particularly affecting the character and appearance of our conservation areas: what is working well or what is putting them at risk. Strong planning policies, guidance and a clear management strategy for individual conservation areas, backed up by effective enforcement, are all critical in managing change in these areas. However, this is extremely difficult at a time when local authorities across the country are reducing their staff numbers. Armed with the information provided by conservation area surveys, we, local authorities and other partners will have the evidence to direct resources much more accurately towards those conservation areas at greatest risk.

There are opportunities for members of the local community to get involved as well, either individually or through groups. Some local groups have helped to prepare character Appraisals and Management Plans for conservation areas whilst others have carried out their own assessments to identify management issues. Further information on how you can get involved is available at: www.english-heritage.org.uk/caring/get-involved/improving-your-neighbourhood

# Publications and guidance

English Heritage has produced the following publications relating to heritage at risk, including:

Buildings at Risk: a New Strategy (1998)

Caring for Places of Worship 2010 (2010) — a report on the condition of England's listed places of worship and the needs of the congregations

Heritage at Risk 2010 - report (2010)

Heritage at Risk: Conservation Areas (2009)

Heritage at Risk 2012 – national report and summary leaflets for: East Midlands, East of England, London, North East, North West, South East, South West, West Midlands, Yorkshire and the Humber

Heritage at Risk Register 2012 – detailed listings for: East Midlands, East of England, London, North East, North West, South East, South West, West Midlands, Yorkshire and the Humber can be downloaded from our website or viewed as an interactive database: www.english-heritage.org.uk/risk

Monuments at Risk (2008) – summary of scheduled monuments at risk for: East Midlands, East of England, London, North East, North West, South East, South West, West Midlands, Yorkshire and the Humber

The Monuments at Risk initiative 2003-08 (2010)

Protected Wreck Sites at Risk: A Risk Management Handbook (2007)

Saving London: 20 Years of Heritage at Risk in the Capital (2010)

Stopping the Rot: A Guide to Enforcement Action to Save Historic Buildings (2011)

Vacant Historic Buildings: An Owner's Guide to Temporary Uses, Maintenance and Mothballing (2011)

#### HERITAGE AT RISK ON THE WEB

To find out more about the Heritage at Risk programme visit www.english-heritage.org.uk/risk where you will find an interactive database providing detailed information on all heritage sites at risk nationally.

For further information about the different classes of designated heritage assets, including listed buildings, scheduled monuments, registered parks and gardens, registered battlefields and protected wreck sites visit the Heritage Protection section of our website www.english-heritage.org.uk/heritageprotection

Details of all nationally designated historic places in England are available in one place on the National Heritage List for England online database: http://list.english-heritage.org.uk

### CONSERVATION POLICIES AND GUIDANCE

The following publications are among the numerous guidance documents available on our website: www.english-heritage.org.uk/publications or www.english-heritage.org.uk/helm

Caring for Historic Graveyard and Cemetery Monuments (2011)

Caring for Our Shipwreck Heritage: Guidelines on the First Aid Treatment and Conservation Management of Finds Recovered from Designated Wreck Sites Resulting from Licensed Investigations (2012)

Caring for Places of Worship (2010) — a practical booklet for everyone involved in caring for England's listed places of worship

Constructive Conservation in Practice (2008)

Conservation Principles, Policies and Guidance for the Sustainable Management of the Historic Environment (2008)

Creativity and Care: New Works in English Cathedrals (2009)

The Disposal of Historic Buildings: Guidance Note for Government Departments and Non-Departmental Public Bodies (2010)

Enabling Development and the Conservation of Significant Places (2008)

Farming the Historic Landscape: Caring for Archaeological sites on Arable Land (2004)

Farming the Historic Landscape: Caring for Archaeological Sites in Grassland (2004)

Guidance on the Management of Conservation Areas (2006)

Guidance on Conservation Area Appraisals (2006)

Guidance Notes and Application Forms for Grants to Local Authorities:

- Grants to Local Authorities to Underwrite Urgent Works Notices (1998)
- Acquisition Grants to Local Authorities to Underwrite Repairs Notices (1998)
- Grants for Historic Buildings, Monuments and Designed Landscapes (2004)

Heritage at Risk: Conservation Areas (2009) — guidance for local authorities on conservation area management

Heritage Works: the use of Historic Buildings in Regeneration (2006)

Managing Local Authority Heritage Assets: Some Guiding Principles for Decision Makers (2003)

New Uses for Former Places of Worship (2010)

New Work in Historic Places of Worship (2012)

Options for the Disposal of Redundant Churches and Other Places of Worship (2010)

Paradise Preserved: An Introduction to the Assessment, Evaluation, Conservation and Management of Historic Cemeteries (2002)

Pillars of the Community: the Transfer of Local Heritage Assets (2011)

Scheduled Monument Consent: a Guide for Owners and Occupiers (2009)

Shared Interest: Celebrating Investment in the Historic Environment (2006)

Theft of Metal from Church Buildings (2011)

Valuing Places: Good Practice in Conservation Areas (2011)

If you would like further information about any of these publications, please contact:

English Heritage Customer Services Department PO Box 569, Swindon SN2 2YP Telephone: 0870 333 | 181

Fax: 01793 414926

Email: customers@english-heritage.org.uk

# THE REGISTER Content and criteria

#### **DESIGNATION**

All the historic environment matters but there are some elements which warrant extra protection through the planning system. Since I 882, when the first Act protecting ancient monuments and archaeological remains was passed, government has been developing the designation system. Listing emerged from the post-blitz I 940s Planning Acts, and is now applied to about half a million buildings ranging from palaces to street lamps. Almost 20,000 archaeological sites are scheduled, which introduces tight management controls. Some I,617 designed landscapes are registered, as are 43 battlefields, and 46 wreck sites are protected.

English Heritage, as the government's expert adviser, is responsible for making recommendations — but it is still the Secretary of State at the Department for Culture Media and Sport who makes the decisions on whether a site is designated. Understanding and appreciation develop constantly, which makes keeping the designation base up-to-date a never-ending challenge. While responding to threat-driven cases, we also seek to work strategically. Recent developments have seen a greater striving for openness and transparency in the process of designating a site, and better communication of what makes something special.

Conservation areas are designated locally by local planning authorities. They are areas of special architectural or historic interest the character or appearance of which it is desirable to preserve or enhance.

### LISTED BUILDINGS Definition

A listed building is a building (or structure) that has been designated as being of 'special architectural or historic interest'. The older and rarer a building is, the more likely it is to be listed. Buildings less than 30 years old are listed only if they are of outstanding quality and under threat.

Listed buildings are graded I, II\* and II. Grade I and II\* are particularly important buildings of outstanding interest; together they amount to 8% of all listed buildings. The remaining 92% are of special interest and are listed grade II.

Entries on the statutory list of buildings of special architectural or historic interest may comprise a number of separate buildings. Formal residential

terraces are the most obvious example. Entries on this Register reflect how buildings are grouped and recorded on the statutory list.

Structures can occasionally be both listed as buildings and scheduled as monuments.

#### Criteria for inclusion on this Register

Buildings (not in use as a public place of worship) considered for inclusion on this Register must be listed grade I or II\*, (or grade II in London) or be a structural scheduled monument. Buildings are assessed for inclusion on the basis of condition and, where applicable, occupancy (or use). The condition of buildings on the Register ranges from 'very bad' to 'poor', 'fair' and (occasionally) 'good'. The Register also includes buildings that are vulnerable to becoming at risk because they are empty, under-used or face redundancy without a new use to secure their future.

Occupancy (or use) is noted as 'vacant', 'part occupied', 'occupied', or occasionally, 'unknown'; for many structural monuments, occupancy is not applicable.

Assessing vulnerability in the case of a building in fair condition necessarily involves judgement and discretion. A few buildings on the Register are in good condition, having been repaired or mothballed, but a new use or owner is still to be secured.

Buildings are removed from the Register when they are fully repaired/consolidated, their future secured, and where appropriate, occupied or in use.

### Listed places of worship

Places of worship are the largest single group of non-domestic historic buildings still in use primarily for the purpose for which they were built. Their complex development over centuries is a testament to the changes in social, political and liturgical attitudes over time. This reflects the developing mission of congregations and means that they protect a wide range of fittings and furnishings of national and international, importance. Their architectural, archaeological, aesthetic and historic significance is outstanding but so too is their value as the record of the endeavours and experiences of individuals and communities.

To date English Heritage has assessed a proportion of the I4,500 listed places of worship. In the coming years an increasing number of places of worship will be assessed to identify those that are at risk. Future registers will provide stronger evidence which will help us build upon our understanding of the challenges.

#### Criteria for inclusion on this Register

Places of worship considered for inclusion on this Register must be listed grade I, II\* or II and be used as a public place of worship at least six times a year.

Places of worship are assessed on the basis of condition only. If the place of worship is in 'very bad' or 'poor' condition it is added to the Register Places of worship previously included on the Register may be in any condition category.

Once on the Register, all places of worship can move through the condition categories (e.g. from very bad to poor, to fair, even good) as repairs are implemented and the condition improves, until they are fully repaired and can be removed from the Register.

#### Priority for action

Once a building is identified as at risk or vulnerable and included on the Register, priority for action is assessed on a scale of A to F, where 'A' is the highest priority for a building which is deteriorating rapidly with no solution to secure its future, and 'F' is the lowest priority where a repair scheme is in progress and an end use has been secured.

## SCHEDULED MONUMENTS Definition

Scheduled monuments include archaeological sites and landscapes, and 19,759 examples have been designated because of their national importance. Scheduled monuments are not graded, and most have limited potential for beneficial use. They cover human activity from the prehistoric era, such as burial mounds, to 20th century military and industrial remains. For the millennia before written history, archaeology is the only testament to innumerable generations of people of whom there is no other record.

The later 20th century saw unprecedented changes to the landscape. As a result, types of historic site that once were commonplace began to become rare. Those that survive often represent just small islands of what once characterised broad sweeps of our towns and countryside. Although protected by law, scheduled monuments are still at risk from a wide range of processes. In particular, they can frequently be exposed to intense pressures beyond the reach of the planning system. These include damage from cultivation, forestry and — often most seriously of all — wholly natural processes such as scrub growth, animal burrowing and erosion.

#### Criteria for inclusion on this Register

Scheduled monuments included on this Register have been identified as being at risk because of their condition and vulnerability, the trend in their condition, and their likely future vulnerability. A site's condition is expressed in terms of the scale and severity of adverse effects on it, ranging from those with 'extensive significant problems' to others that have only 'minor localised problems'.

Monuments are removed from the Register once sufficient progress has been made to address identified issues, demonstrating a significant reduction in the level of risk.

## REGISTERED PARKS AND GARDENS Definition

There are 1,617 designed landscapes on the current English Heritage Register of Historic Parks and Gardens of Special Historic Interest. These registered landscapes are graded I, II\* or II, and include private gardens, public parks and other green spaces, country estates and cemeteries. They are valued for their design, diversity and historical importance and in contrast to the number of listed buildings and scheduled monuments, registered parks and gardens is a very small group of assets.

Inclusion on the English Heritage Register of Historic Parks and Gardens brings no additional statutory controls, but there is a presumption in favour of conservation of the designated site. Local authorities are required to consult English Heritage on applications affecting sites registered as grade I or II\* and the Garden History Society on sites of all grades.

### Criteria for inclusion on this Register

The identification of registered parks and gardens at risk begins with an appraisal of the condition and vulnerability of each registered landscape. Steps being taken by owners to address problems are also taken into consideration.

Landscapes assessed as being at risk are typically affected by development and neglect. They have frequently been altered by development or are faced with major change. The original function of these landscapes has often changed; and divided ownership often results in the loss of the cohesive conservation of the historic designs.

Landscapes are removed from the Register once plans are put in place to address issues and positive progress is being made.

### REGISTERED BATTLEFIELDS Definition

English Heritage's Register of Historic Battlefields has identified 43 nationally significant sites ranging in date from 991 to 1685. These are places where people risked their lives fighting for a cause and where history was made. The outcome of these battles was influenced by where they were fought and traces of the events will have been left across the landscape. Battlefields are cherished for many reasons, as a commemoration of the event and those who died, as a resource for understanding the course of the battle, and for the light they can shed on the times in which the battle was fought. They are vulnerable to insensitive development and to poorly managed investigation such as large-scale metal-detecting. While this designation introduces no additional statutory controls, one of its primary objectives is to encourage policies and other mechanisms that ensure that change and development affecting battlefields is sensitive and appropriate.

#### Criteria for inclusion on this Register

Battlefields deemed to be at risk of loss of historic significance are included on this Register.

The identified risks and threats come from development pressure – for example, because they lie on urban fringes or are subject to development pressures within the site; arable cultivation, and unregulated metal-detecting. One major impact or a combination of several factors can be enough to raise the risk at a particular site.

Battlefields are removed from the Register when either actual damaging activities are reversed or managed, or threats recede due to effective management planning.

# PROTECTED WRECK SITES Definition

England's 46 protected wreck sites represent a tiny proportion of the 32,476 pre-1945 wrecks and recorded casualties that are known to lie in the territorial sea. Wreck sites can be of importance for different reasons: the distinctive design or construction of a ship, the story it can tell about its past, its association with notable people or events, its cargo, flora and fauna or its role as a focus for the local community. The Protection of Wrecks Act 1973 empowers the appropriate Secretary of State to designate a restricted area around a vessel to protect it or its contents from unauthorised interference.

Local authorities are able to react to foreshore infrastructure projects through the planning process, thereby securing the preservation of important remains in this intertidal zone.

#### Criteria for inclusion on this Register

English Heritage has audited all designated wreck sites to identify those most at risk based on their current condition, vulnerability and the way they are being managed. Wrecks are vulnerable to both environmental and human impacts. Risks that contribute to the inclusion on the Register range from unauthorised access to erosion and fishing damage.

The monitoring process ensures that the significance of the site is identified and maintained.

In spite of the inherent difficulties in caring for this type of site, careful management must be maintained.

Wrecks are removed from the Register once an appropriate management and monitoring regime is operational.

### CONSERVATION AREAS Definition

Conservation areas are designated by local authorities and are areas of special architectural or historic interest the character or appearance of which it is desirable to preserve or enhance. For more than 40 years conservation areas have proved a highly effective mechanism for managing change on an area-wide basis. There are currently some 9,700 conservation areas in England including town and city centres, suburbs, industrial areas, rural landscapes, cemeteries and residential areas. They form the historic backcloth to national and local life and are a crucial component of local identity and community cohesion.

### Criteria for inclusion on this Register

English Heritage has asked every local authority in England to complete (and update as appropriate) a survey of its conservation areas, highlighting current condition, threats and trends, identifying those that are deteriorating, or are in very bad or poor condition and are not expected to change significantly in the next three years, as being defined as at risk.

The methodology for assessing conservation areas at risk has been refined since the first survey in 2008/2009. The information collated provides a detailed assessment of each conservation area and an overall category for condition, vulnerability and trend is included for each conservation area on this Register. Conservation areas identified as at risk in 2009, but not reassessed since using the revised methodology, are included on the Register but with limited information.

Conservation areas are removed from the Register once plans have been put in place to address the issues that led to the conservation area being at risk, and once positive progress is being made.

# Key to the entries

### This Register includes the following heritage assets at risk:

- grade I and II\* listed buildings and structural scheduled monuments
- grade I, II\* and II listed places of worship
- scheduled monuments
- · registered parks and gardens
- registered battlefields (if applicable)
- protected wreck sites (if applicable)
- · conservation areas

#### **ORDER**

Entries are grouped and ordered alphabetically first by County or Unitary Authority, and then by Local Planning Authority (National Park/Unitary Authority/District or Borough).

Sites that straddle more than one local planning authority are included under the lead authority.

Asset types are grouped within the relevant planning authority in the following order:

- · listed buildings and structural scheduled monuments
- places of worship
- scheduled monuments
- · registered parks and gardens
- conservation areas

Within each asset type, sites are ordered alphabetically by district for sites in National Parks, otherwise by parish and street/site name. Conservation areas are ordered by site name only.

#### **DESIGNATION**

The principal designation is noted for each entry and includes:

- Listed Building (LB) Grade I, II\* or II
- Listed Place of Worship Grade I, II\* or II
- Scheduled Monument (SM)
- Registered Park and Garden (RPG) Grade I, II\* or II
- Registered Battlefield
- Conservation Area (CA)

Other designations that apply to buildings at risk and registered parks and gardens at risk, including their location within a World Heritage Site (WHS), are also noted where applicable.

The National Heritage List for England reference number is noted for scheduled monuments.

#### CONDITION

For buildings (including places of worship) at risk, condition is graded as: 'very bad', 'poor', 'fair' and 'good'.

For sites that cover areas (scheduled monuments, registered parks and gardens, registered battlefields and protected wreck sites) one overall condition category is recorded. The category may relate only to the part of the site or monument that is at risk and not the whole site:

- extensive significant problems
- generally unsatisfactory with major localised problems
- generally satisfactory but with significant localised problems
- generally satisfactory but with minor localised problems
- optimal
- unknown (is noted for a number of scheduled monuments that are below-ground and where their condition cannot be established).

For conservation areas, condition is categorised as: 'very bad', 'poor', 'fair' and 'optimal'.

If a site has suffered from heritage crime it is noted in the summary. Heritage crime is defined as any offence which harms the heritage asset or its setting and includes arson, graffiti, lead theft and vandalism.

#### OCCUPANCY / USE

For buildings (excluding places of worship) that can be occupied or have a use, the main vulnerability is vacancy, or under-use. Occupancy (or use) is noted as follows:

- vacant
- part occupied
- occupied
- unknown
- not applicable

#### **VULNERABILITY**

Principal vulnerability is noted for scheduled monuments and may relate only to the part of the monument which is at risk, and include:

- · animal burrowing
- · arable ploughing
- · coastal erosion
- collapse
- deterioration in need of management
- scrub/tree growth
- · visitor erosion.

For registered parks and gardens, registered battlefields, protected wreck sites and conservation areas, vulnerability is noted as high, medium or low.

#### **PRIORITY**

For buildings at risk, the following priority categories are used as an indication of trend and as a means of prioritising action:

- A Immediate risk of further rapid deterioration or loss of fabric; no solution agreed.
- **B** Immediate risk of further rapid deterioration or loss of fabric; solution agreed but not yet implemented.
- C Slow decay; no solution agreed.
- **D** Slow decay; solution agreed but not yet implemented.
- E Under repair or in fair to good repair, but no user identified; or under threat of vacancy with no obvious new user (applicable only to buildings capable of beneficial use).
- F Repair scheme in progress and (where applicable) end use or user identified; functionally redundant buildings with new use agreed but not yet implemented.

2011 priority categories are given in brackets.

#### **TREND**

Trend for scheduled monuments, registered parks and gardens, registered battlefields and protected wreck sites may relate only to the part of the site that is at risk and is categorised as:

- declining
- stable
- improving
- unknown

For conservation areas trend is categorised as:

- deteriorating
- deteriorating significantly
- no significant change
- improving
- improving significantly
- unknown

#### **OWNERSHIP**

A principal ownership category is given for each entry, although many scheduled monuments, registered parks and gardens, and registered battlefields are in divided ownership. For registered parks and gardens, single or multiple ownership is noted.

#### CONTACT

This is the member of the English Heritage regional team who acts as a first point of contact for the case, and to whom enquiries should be addressed.

For conservation areas, the contact is the conservation/planning officer at the relevant local planning authority (indicated by 'LPA').

We are not in any sense agents for the owners of the sites included, but we will endeavour to put people in touch with them where appropriate.

#### **ABBREVIATIONS**

CA	Conservation Area
EH	English Heritage
HLF	Heritage Lottery Fund
LPA	Local Planning Authority
LB	Listed Building
NP	National Park
RPG	Registered Park and Garden

SM Scheduled Monument
UA Unitary Authority
WHS World Heritage Site

# Heritage at risk entries by local planning authority

Bath and North East SOMERSET (UA)		Buildings at risk	Places of worship at risk	Scheduled monuments at risk	Registered parks and gardens at risk	Registered battlefields at risk	Protected wreck sites at risk	Conservation areas at risk
Somerset (UA)	BATH AND NORTH EA	ST SOMERSET	Γ (UA)					
BOURNEMOUTH (UA)			, ,					
Bournemouth (UA)	, ,	4	2	8	0	0	0	10
Bristol, City of (UA)	. ,							
Bristol, City of (UA)			0	1	0	0	0	0
Bristol, Crty of (UA) / Bath and North East         0         1         0         0         0         1         0         0         1         0         0         1         0         0         1         0         2         1         0         248         0         0         0         1         1         2         248         0         0         0         1         1         2         248         0         0         0         3         3         2         248         0         0         0         3         3         2         248         0         0         0         3         3         0         0         2         1         1         1         1         1         0         0         0         3         3         0         0         0         0         0         0         0         0         0         0         0         0         0         0	` ,							
Bath and North East		11	I	3	0	0	0	I
Somerset (UA)*	Bristol, City of (UA) / Bath and North Fast							
Devon   Devon   Section		0	0	0	1	0	0	0
Devon   Devon   Section	CORNWALL (UA)							
Dartmoor (NP)	` ,	29	10	214	I	0	0	1
East Devon 3 0 58 0 0 0 0 3 Exeter I I I I I 0 0 0 0 3 Exeter I I I I I 0 0 0 0 3 Exmoor (NP) 0 2 112 0 0 0 0 0 3 Morth Devon I I I 177 0 0 0 0 3 North Devon 2 0 14 0 0 0 0 1 South Hams 7 0 34 0 0 0 0 0 Teignbridge 2 1 I 9 3 0 0 0 3 Torridge 2 0 43 0 0 0 0 2 West Devon 5 3 8 0 0 0 0 0 4  DORSET  Christchurch 0 0 0 2 0 0 0 0 0 4  DORSET  Christchurch 0 0 0 2 0 0 0 0 0 0 North Dorset 3 0 4I I 0 0 0 0 0 3  Purbeck I 0 64 0 0 0 0 3  Rurbeck I 0 64 0 0 0 0 3  Rurbeck I 0 0 64 0 0 0 0 0 1  GLOUCESTERSHIRE  Cheltenham 0 0 0 0 0 0 0 0 0 0 0  Gloucester 7 0 0 0 0 0 0 0 Gloucester 7 0 0 0 0 0 0 0 0  Gloucester 7 0 0 0 0 0 0 0  Stroud 5 0 8 0 0 0 0 0 0  Rorkh Somerset (UA) Bles of Scilly (UA)  I 0 0 0 0 0 0 0 0 0 0 0 0  NORTH SOMERSET (UA)  North Somerset (UA) 4 0 0 0 0 0 0 0 0  Plymouth, City of (UA)	DEVON							
Exeter                 0 0 0 0 3 3   Exmoor (NP)   0 2 12 0 0 0 0 0 0 0   Mid Devon   1         177 0 0 0 0 3   North Devon   2 0 14 0 0 0 0 0   South Hams   7 0 34 0 0 0 0 0 0   Teignbridge   2 1   9 3 0 0 0 0 3   Torridge   2 0 43 0 0 0 0 0 2   West Devon   5 3 8 0 0 0 0 0 4    DORSET  Christchurch   0 0 0 2 0 0 0 0 0   East Dorset   3 0 41   1 0 0 0 0 0   North Dorset   3 2 46 0 0 0 0 3   West Dorset   1 0 64 0 0 0 0 3   Weymouth and Portland   4 0 4 0 0 0 0 0    GLOUCESTERSHIRE  Cheltenham   0 0 0 0 0 0 0 0 0 0 0   Forest of Dean   5 3 11 0 0 0 0 0   Stroud   6 2 38 1 0 0 0 0 0   Stroud   5 0 8 0 0 0 0 0   Stroud   5 0 8 0 0 0 0 0   Stroud   5 0 8 0 0 0 0 0   Stroud   5 0 8 0 0 0 0 0   Stroud   5 0 8 0 0 0 0 0   Stroud   5 0 8 0 0 0 0 0 0   Stroud   5 0 8 0 0 0 0 0 0   Stroud   5 0 8 0 0 0 0 0 0   Stroud   5 0 8 0 0 0 0 0 0 0   Stroud   5 0 8 0 0 0 0 0 0 0   Stroud   5 0 8 0 0 0 0 0 0 0 0   Stroud   5 0 8 0 0 0 0 0 0 0 0   Stroud   5 0 8 0 0 0 0 0 0 0 0   Stroud   5 0 8 0 0 0 0 0 0 0 0 0   Stroud   5 0 0 8 0 0 0 0 0 0 0 0 0 0 0   Stroud   5 0 0 8 0 0 0 0 0 0 0 0 0 0 0 0 0 0 0 0	Dartmoor (NP)	1	0	248	0	0	0	1
Exmoor (NP)	East Devon	3	0	58	0	0	0	3
Mid Devon		I	I	I	0	0	0	3
North Devon		0	2		0	0	0	
South Hams		1	1		0	0		3
Teignbridge 2 1 9 3 0 0 3 Torridge 2 0 43 0 0 0 0 2 West Devon 5 3 8 0 0 0 0 4  DORSET  Christchurch 0 0 0 2 0 0 0 0 0 East Dorset 3 0 41 1 0 0 0 0 NORTH SOMERSET (UA)  North Somerset (UA) Plymouth, City of					0	0		I
Torridge		·	0					
Nest Devon			1					
DORSET   Christchurch								
Christchurch		5	3	8	0	0	0	4
East Dorset				2				
North Dorset								
Purbeck         I         0         64         0         0         0         6           West Dorset         I0         2         108         I         0         0         23           Weymouth and Portland         4         0         4         0					'			
West Dorset         10         2         108         1         0         0         23           Weymouth and Portland         4         0         4         0		3						
Weymouth and Portland         4         0         4         0         0         0         I           GLOUCESTERSHIRE           Cheltenham         0		10			J			
Cheltenham		-			0			
Cheltenham         0		,	0	'	0	0	0	
Cotswold         6         2         38         I         0         0         0           Forest of Dean         5         3         II         0         0         0         0         0           Gloucester         7         0         0         0         0         0         0         I           Stroud         5         0         8         0         0         0         0         0           Tewkesbury         5         0         12         0		0	0	0	0	0	0	0
Forest of Dean 5 3 11 0 0 0 0 0 0 0 0 0 0 0 0 0 0 0 0 0								
Gloucester 7 0 0 0 0 0 0 0 1 Stroud 5 0 8 0 0 0 0 0 Tewkesbury 5 0 12 0 0 0 1  ISLES OF SCILLY (UA) Isles of Scilly (UA) 1 0 29 0 0 0 0 0  NORTH SOMERSET (UA) North Somerset (UA) 4 0 0 0 0 0 4  PLYMOUTH, CITY OF (UA) Plymouth, City of (UA) 12 0 12 0 0 0 1  POOLE (UA)					0	0	0	
Tewkesbury 5 0 12 0 0 0 1  ISLES OF SCILLY (UA)  Isles of Scilly (UA) 1 0 29 0 0 0 0 0  NORTH SOMERSET (UA)  North Somerset (UA) 4 0 0 0 0 0 0 4  PLYMOUTH, CITY OF (UA)  Plymouth, City of (UA) 12 0 12 0 0 1  POOLE (UA)	Gloucester	7		0	0	0	0	Ι
ISLES OF SCILLY (UA)	Stroud	5	0	8	0	0	0	0
Isles of Scilly (UA)	Tewkesbury	5	0	12	0	0	0	T
NORTH SOMERSET (UA)         North Somerset (UA)       4       0       0       0       0       0       4         PLYMOUTH, CITY OF (UA)         Plymouth, City of (UA)       12       0       12       0       0       0       1         POOLE (UA)	ISLES OF SCILLY (UA)							
North Somerset (UA) 4 0 0 0 0 0 0 4  PLYMOUTH, CITY OF (UA)  Plymouth, City of (UA) 12 0 12 0 0 1  POOLE (UA)	Isles of Scilly (UA)	I	0	29	0	0	0	0
PLYMOUTH, CITY OF (UA)           Plymouth, City of (UA)         12         0         12         0         0         1           POOLE (UA)         12         0         0         0         0         0         0	NORTH SOMERSET (UA	A)						
Plymouth, City of (UA)			0	0	0	0	0	4
POOLE (UA)								
		12	0	12	0	0	0	
Poole (LIA)								
	Poole (UA)	0	0		0	0	0	5

SOMERSET							
Exmoor (NP)	0	0	17	0	0	0	0
Mendip	3	0	25	1	0	0	0
Sedgemoor	2	3	11	[	0	0	0
South Somerset	9	2	9	3	0	0	1
Taunton Deane	5	0	10	0	0	0	0
West Somerset	I	I	7	[	0	0	0
SOUTH GLOUCESTERS	HIRE (UA)						
South Gloucestershire (UA)	6	I	5	I	0	0	2
SWINDON (UA)							
Swindon (UA)	2	1	15	0	0	0	0
TORBAY (UA)							
Torbay (UA)	3	0	3	2	0	0	2
WILTSHIRE (UA)							
Wiltshire (UA)	16	0	241	1	0	0	1
Wiltshire (UA) / New Forest (NP)	0	0	I	0	0	0	0
TOTAL	181	38	1390	18	0	0	83

<sup>\*</sup>Sites that cross local planning authority boundaries

#### BATH AND NORTH EAST SOMERSET (UA)



SITE NAME: King Edwards School, Broad Street,

Rath

DESIGNATION: Listed Building Grade II\*, WHS, CA

Fair CONDITION: OCCUPANCY: Vacant E (E) PRIORITY-OWNERTYPE: Company School, 1752. A scheme for use as a hotel was submitted but withdrawn in 2006. Works to repair the roof have been successfully completed. The threat of decay has therefore diminished but the building remains vacant. Permission granted 2010 for hotel use.

Contact: Principal Heritage at Risk Adviser 0117 975 0700



Cleveland Baths, SITE NAME: Hampton Row,

Bath

Listed Building Grade II\*, WHS, CA DESIGNATION:

Very bad CONDITION: Vacant OCCUPANCY: D(D)PRIORITY:

OWNERTYPE: Local authority

Dating from 1815, Cleveland Baths are believed to be the oldest surviving public outdoor swimming pools in England. A diminutive Georgian crescent houses the changing rooms and Caretakers Cottage. The Cleveland Pool Trust has recently completed a business plan, condition survey and scheme design with English Heritage grant aid and are now seeking capital funding for the works.

Contact: Principal Heritage at Risk Adviser 0117 975 0700




SITE NAME: Victoria Bridge, Victoria Bridge Road,

Listed Building Grade II\*, WHS, CA DESIGNATION:

Poor CONDITION: N/A OCCUPANCY: PRIORITY: C(C)

Local authority OWNER TYPE:

Suspension bridge by Dredge cl836. Due to structural instability a temporary Mabey girder has been installed. The council has commissioned reports on the steps needed to repair the structure.



Hinton Priory, SITE NAME: Hinton Charterhouse

DESIGNATION: Listed Building Grade I, SM Poor OCCUPANCY: N/A C (C) PRIORITY

Contact: Principal Heritage at Risk Adviser 0117 975 0700

Early C13 Carthusian monastery, chapter house and refectory still standing. Later stables, coachhouse and garden buildings incorporate earlier material and follow original complex layout of cloister and cells. All structures in use except chapterhouse. Some parts in need of condition assessment.



Church of St Andrew, SITE NAME:

Private

Aller

DESIGNATION: Listed Place of Worship Grade II\*

CONDITION: Poor PRIORITY: F (B)

OWNER TYPE:

Religious organisation OWNER TYPE:

Very significant small church. Saxon origins with CI2/CI3, CI5 and major restoration 1861-1862 by H John Norton. The church has recently undertaken patch repair to the nave roof which is sufféring from nail sickness and this will need proper repair in the near future. The church was visited in 1997 and again in 2010 to assess the issue of cracking through tower parapet stonework and to the staircase turret. Repair of the tower stonework is ongoing.

Contact: Principal Heritage at Risk Adviser 0117 975 0700

Contact: Principal Heritage at Risk Adviser 0117 975 0700



Holy Trinity, SITE NAME: Main Road, Cleeve

Listed Place of Worship Grade II\* DESIGNATION:

Very bad CONDITION: PRIORITY: F (B)

Religious organisation

1840 church by Manners of Bath. Large belfry openings have iron ferrumenta bars running through central stone columns. The rusting of these bars has caused large vertical splits in the columns which have had to be strapped to stop pieces of stone falling. A Repair Grant for Places of Worship has been offered for repairs. Repair work to the Tower Belfry openings is ongoing.

Contact: Principal Heritage at Risk Adviser 0117 975 0700

#### PRIORITY (FOR BUILDINGS)

- Immediate risk of further rapid deterioration or loss of fabric; no solution agreed.
- Immediate risk of further rapid deterioration or loss of fabric; solution agreed but not yet implemented.
- C Slow decay; no solution agreed.
- Slow decay; solution agreed but not yet implemented.
- Under repair or in fair to good repair, but no user identified; or under threat of vacancy with no obvious new user (applicable only to buildings capable of beneficial use).
- Repair scheme in progress Repair scheme in progress and (where applicable) end use or user identified; functionally redundant buildings with new use agreed but not yet implemented.

NOTE: 2011 priority categories are given in brackets

**ABBREVIATIONS** 

SITE NAME:	Wansdyke: section 1230yds (1120m) eastwa	rds from Burnt H	ouse Inn
DESIGNATION:	Scheduled Monument (No.1007003)	CONDITION:	Generally unsatisfactory with major localised problems
PRINCIPAL VULNERABILITY:	Gardening	TREND:	Declining
OWNER TYPE:	Private	CONTACT:	Principal Heritage at Risk Adviser 0117 975 0700
SITE NAME:	Camerton Romano-British town and assoc	iated Prehistoric a	and early medieval monuments, Camerton
DESIGNATION:	Scheduled Monument (No.1013881)	CONDITION:	Extensive significant problems
PRINCIPAL VULNERABILITY:	Arable ploughing	TREND:	Stable
OWNER TYPE:	Private	CONTACT:	Principal Heritage at Risk Adviser 0117 975 0700
SITE NAME:	Roman road 720yds (660m) long, north of	Abbey Farm, Hinto	on Charterhouse
DESIGNATION:	Scheduled Monument (No.1005421)	CONDITION:	Extensive significant problems
PRINCIPAL VULNERABILITY:	Arable ploughing	TREND:	Declining
OWNER TYPE:	Private	CONTACT:	Principal Heritage at Risk Adviser 0117 975 0700
SITE NAME:	Stantonbury camp and adjacent sections of	· Wansdyke, Marks	sbury
DESIGNATION:	Scheduled Monument (No.1002487)	CONDITION:	Generally unsatisfactory
	, , , ,		with major localised problems
PRINCIPAL VULNERABILITY:	Extensive animal burrowing	TREND:	Declining
OWNER TYPE:	Other	CONTACT:	Principal Heritage at Risk Adviser 0117 975 0700
SITE NAME:	Lansdown Roman camp, North Stoke		
DESIGNATION:	Scheduled Monument (No.1005422)	CONDITION:	Generally satisfactory but with significant localised problems
PRINCIPAL VULNERABILITY:	Arable ploughing	TREND:	Declining
OWNER TYPE:	Private	CONTACT:	Principal Heritage at Risk Adviser 0117 975 0700
SITE NAME:	Little Down camp, North Stoke		
DESIGNATION:	Scheduled Monument (No.1004677)	CONDITION:	Extensive significant problems
PRINCIPAL VULNERABILITY:	Arable ploughing	TREND:	Declining
OWNER TYPE:	Private	CONTACT:	Principal Heritage at Risk Adviser 0117 975 0700
SITE NAME:	Wansdyke: south east of Newbarn Farm, N	lorton Malreward	
DESIGNATION:	Scheduled Monument (No.1003066)	CONDITION:	Generally satisfactory but with significant localised problems
PRINCIPAL VULNERABILITY:	Arable clipping	TREND:	Declining
OWNER TYPE:	Private	CONTACT:	Principal Heritage at Risk Adviser 0117 975 0700
SITE NAME:	Roman villa at Upper Hayes, Wellow		
DESIGNATION:	Scheduled Monument (No.1007002)	CONDITION:	Generally satisfactory but with minor localised problems
PRINCIPAL VULNERABILITY:	Arable clipping	TREND:	Declining
OWNER TYPE:	Private	CONTACT:	Principal Heritage at Risk Adviser 0117 975 0700
PRIORITY (FOR BUILDINGS)  A Immediate risk of further rapid	D Slow decay; solution agreed F Repair scheme	in progress NOT	ABBREVIATIONS E: CA Conservation Area

- PRIORITY (FOR BUILDINGS)

  A Immediate risk of further rapid deterioration or loss of fabric; no solution agreed.

  B Immediate risk of further rapid deterioration or loss of fabric; solution agreed but not yet implemented.
- C Slow decay; no solution agreed.
- D Slow decay; solution agreed but not yet implemented.
- E Under repair or in fair to good repair, but no user identified; or under threat of vacancy with no obvious new user (applicable only to buildings capable of beneficial use).
- F Repair scheme in progress and (where applicable) end use or user identified; functionally redundant buildings with new use agreed but not yet implemented.

#### NOTE: 2011 priority categories are given in brackets.

# CA LB LPA NP RPG SM UA WHS

Batheaston		
Conservation Area	CONDITION:	Poor
High	TREND:	No significant change
lan Lund (LPA) 01225 477687	NEW ENTRY?:	No
Chew Magna		
	CONDITION	Poor
		No significant change
-	NEW ENTRY?:	No No
. ,		
Corston		
Conservation Area	CONDITION:	Fair
Medium	TREND:	Deteriorating
lan Lund (LPA) 01225 477687	NEW ENTRY?:	No
Keynsham Dapps Hill, Keynsham		
Conservation Area	CONDITION:	Poor
High	TREND:	Deteriorating
lan Lund (LPA) 01225 477687	NEW ENTRY?:	Yes
Keynsham High Street, Keynsham		
Conservation Area	CONDITION:	Very bad
Medium	TREND:	Deteriorating significantly
lan Lund (LPA) 01225 477687	NEW ENTRY?:	No
Midsomer Norton and Welton		
Conservation Area	CONDITION:	Very bad
Medium	TREND:	Improving
lan Lund (LPA) 01225 477687	NEW ENTRY?:	No
Paulton (including Paulton Basin)		
· · · · · · · · · · · · · · · · · · ·	CONDITION	Very bad
Medium	TREND:	Deteriorating Deteriorating
i icaiaiii		
lan Lund (LPA) 01225 477687		-
lan Lund (LPA) 01225 477687	NEW ENTRY?:	No
lan Lund (LPA) 01225 477687  Radstock (including Braysdown and Clando	NEW ENTRY?:	-
	NEW ENTRY?:	-
Radstock (including Braysdown and Clando	NEW ENTRY?:	No
Radstock (including Braysdown and Clando	NEW ENTRY?:  DWN)  CONDITION:	No Very bad
Radstock (including Braysdown and Clando Conservation Area Medium	NEW ENTRY?:  OWN)  CONDITION:  TREND:	No  Very bad  Deteriorating
Radstock (including Braysdown and Clando Conservation Area Medium Ian Lund (LPA) 01225 477687	NEW ENTRY?:  OWN)  CONDITION:  TREND:	No  Very bad  Deteriorating
Radstock (including Braysdown and Clando Conservation Area Medium Ian Lund (LPA) 01225 477687	NEW ENTRY?:  CONDITION: TREND: NEW ENTRY?:	Very bad Deteriorating No
Radstock (including Braysdown and Clando Conservation Area Medium Ian Lund (LPA) 01225 477687 South Stoke	NEW ENTRY?:  CONDITION:  TREND:  NEW ENTRY?:	Very bad Deteriorating No Poor
Radstock (including Braysdown and Clando Conservation Area Medium lan Lund (LPA) 01225 477687  South Stoke Conservation Area Medium	NEW ENTRY?:  CONDITION: TREND: NEW ENTRY?:  CONDITION: TREND:	Very bad Deteriorating No  Poor Deteriorating
Radstock (including Braysdown and Clando Conservation Area Medium Ian Lund (LPA) 01225 477687  South Stoke  Conservation Area Medium Ian Lund (LPA) 01225 477687	NEW ENTRY?:  CONDITION: TREND: NEW ENTRY?:  CONDITION: TREND:	Very bad Deteriorating No  Poor Deteriorating No
Radstock (including Braysdown and Clando Conservation Area Medium lan Lund (LPA) 01225 477687  South Stoke Conservation Area Medium lan Lund (LPA) 01225 477687  Wellow	NEW ENTRY?:  CONDITION: TREND: NEW ENTRY?:  CONDITION: TREND: NEW ENTRY?:	Very bad Deteriorating No  Poor Deteriorating
	High Ian Lund (LPA) 01225 477687  Chew Magna Conservation Area High Ian Lund (LPA) 01225 477687  Corston Conservation Area Medium Ian Lund (LPA) 01225 477687  Keynsham Dapps Hill, Keynsham Conservation Area High Ian Lund (LPA) 01225 477687  Keynsham High Street, Keynsham Conservation Area Medium Ian Lund (LPA) 01225 477687  Midsomer Norton and Welton Conservation Area Medium Ian Lund (LPA) 01225 477687  Paulton (including Paulton Basin) Conservation Area	High Ian Lund (LPA) 01225 477687  Chew Magna  Conservation Area CONDITION: High TREND: NEW ENTRY?:  Lan Lund (LPA) 01225 477687  Corston  Conservation Area CONDITION: TREND: NEW ENTRY?:  Lan Lund (LPA) 01225 477687  Keynsham Dapps Hill, Keynsham  Conservation Area CONDITION: High TREND: NEW ENTRY?:  Keynsham High Street, Keynsham  Conservation Area CONDITION: NEW ENTRY?:  Keynsham High Street, Keynsham  Conservation Area CONDITION: NEW ENTRY?:  Keynsham High Street, Keynsham  Conservation Area CONDITION: TREND: NEW ENTRY?:  Midsomer Norton and Welton  Conservation Area CONDITION: TREND: NEW ENTRY?:  Paulton (including Paulton Basin)  Conservation Area CONDITION: NEW ENTRY?:

#### PRIORITY (FOR BUILDINGS)

- A Immediate risk of further rapid deterioration or loss of fabric; no solution agreed.

  B Immediate risk of further rapid deterioration or loss of fabric; solution agreed but not yet implemented.
- C Slow decay; no solution agreed.
- D Slow decay; solution agreed but not yet implemented.
- E Under repair or in fair to good repair, but no user identified; or under threat of vacancy with no obvious new user (applicable only to buildings capable of beneficial use).
- F Repair scheme in progress and (where applicable) end use or user identified; functionally redundant buildings with new use agreed but not yet implemented.

#### ABBREVIATIONS

CA LB LPA NP RPG SM UA WHS

#### **BOURNEMOUTH (UA)**

SITE NAME:	Two round barrows 300yds (270m) north	west of Double D	wkes Hengisthury Head Bournemouth
SHE INAME:	Two round barrows 300yds (27011) florur	west of Double D	ykes, i lengistbui y i lead, bodi lieliloddi
DESIGNATION:	Scheduled Monument (No.1002397)	CONDITION:	Generally unsatisfactory
			with major localised problems
PRINCIPAL VULNERABILITY:	Scrub/tree growth	TREND:	Declining
OWNER TYPE:	Local authority	CONTACT:	Principal Heritage at Risk Adviser
			0117 975 0700

#### BRISTOL, CITY OF (UA)



Lower Lodge to Ashton Court, Ashton Road. **Bristol** 

DESIGNATION: Listed Building Grade II\*, CA, RPG II CONDITION: Very bad Vacant OCCUPANCY: B (A) PRIORITY: OWNERTYPE: Local authority

Picturesque Gothic style entrance lodge built 1805 by Henry Wood. Limestone ashlar, two storeys with wrought iron gates. Vacant with hole in main roof and signs of structural distress in ashlar. Doors and windows blocked on ground floor but upper storey open to weather. A scheme of repair and alteration has been agreed.

Contact: Principal Heritage at Risk Adviser 0117 975 0700



SITE NAME: Mortimer House, Clifton Down Road, **Bristol** 

DESIGNATION: Listed Building Grade II\*, CA Poor CONDITION:

Vacant OCCUPANCY: PRIORITY: D(C)Private OWNER TYPE:

Imposing mid CI8 palladian suburban villa, until recently in hospital use, now vacant. Roofs are deteriorating and there has been significant water ingress. A scheme of repair and conversion has been granted consent.

Contact: Principal Heritage at Risk Adviser 0117 975 0700



Swing Bridge over SITE NAME: North Entrance Lock, Cumberland Basin, Bristol

DESIGNATION: Listed Building Grade II\*, CA Very bad CONDITION: OCCUPANCY: N/A D (D) PRIORITY-

Wrought iron bridge cl844 by IK Brunel with tubular supporting members. Moved to current location in 1873. It has been redundant and decaying on dock since construction of Plimpsoll Bridge in C20. English Heritage grant offered for repair of the bridge.

Contact: Principal Heritage at Risk Adviser 0117 975 0700



Church of St Michael SITE NAME: and attached railings, St Michaels Hill, Bristol

OWNER TYPE: Local authority

DESIGNATION: Listed Building Grade II\*, CA Poor CONDITION:

Vacant OCCUPANCY: B (B)

OWNER TYPE: Religious organisation

Church, rebuilt in 1775-77 in a Gothick style, but retaining the mid CI5 tower; the interior is divided in three aisles by classical colonnades and has some late CI9 fittings. The church has been vacant for over six years. A scheme has been proposed for new denominational church use and negotiations are ongoing.

Contact: Principal Heritage at Risk Adviser 0117 975 0700



Carriage Works, SITE NAME: 104 Stokes Croft, **Bristol** 

DESIGNATION: Listed Building Grade II\*, CA Very bad CONDITION:

OCCUPANCY: Vacant PRIORITY: A(A)OWNERTYPE: Private

Carriage works, 1862. A notable building in a manner recognised as particular to the city. Large and complex site including 4 Ashley Road (grade II) also in very bad condition. Local Planning Authority are proactively pursuing a solution for the site in parallel to an application that has been submitted for its redevelopment.

Contact: Principal Heritage at Risk Adviser 0117 975 0700

#### PRIORITY (FOR BUILDINGS)

- Immediate risk of further rapid deterioration or loss of fabric; no solution agreed.
- Immediate risk of further rapid deterioration or loss of fabric; solution agreed but not yet implemented.
- C Slow decay; no solution agreed.
- D Slow decay; solution agreed but not yet implemented.
- Under repair or in fair to good repair, but no user identified; or under threat of vacancy with no obvious new user (applicable only to buildings capable of beneficial use).
- Repair scheme in progress Repair scheme in progress and (where applicable) end use or user identified; functionally redundant buildings with new use agreed but not yet implemented.

NOTE: 2011 priority categories are given in brackets.

ABBREVIATIONS CA LB LPA NP RPG SM



SITE NAME:	The Trinity Centre,
	Holy Trinity Church,
	Trinity Road, Bristol

DESIGNATION: Listed Building Grade II\*

occupancy: Occupied priority: D (D)

CONDITION:

OWNERTYPE: Local authority

Poor

Large perpendicular gothic revival Commissioners church circa 1829. Trinity Community Arts Ltd lease building for use as arts venue. English Heritage grant aided condition survey in 2008. Lead roof of south aisle is corroding. English Heritage grant offered in 2011 for repair of south aisle roof and feasibility study for whole building, which is underway.

Contact: Principal Heritage at Risk Adviser 0117 975 0700



SITE NAME: Clifton Observatory, Clifton,

Bristol

DESIGNATION: Listed Building Grade II\*, CA

condition: Fair

occupancy: Part occupied

PRIORITY: F (F)

OWNER TYPE: Private

Former windmill, now camera obscura. Built C18, camera obscura early C19. Interior winding stair leads up to obscura and down to a tunnel leading to Ghyston's Cave on the side of the Avon Gorge. Following extensive negotiations, a scheme of repair and conversion is advanced and consent has been given to restore the observatory dome in conjunction with restaurant use.

Contact: Principal Heritage at Risk Adviser 0117 975 0700



SITE NAME: Stair turret (Holy Cross)
Inns Court Vicarage,
Inns Court Green, Knowle, Bristol

DESIGNATION: Listed Building Grade II\*

condition: Fair
occupancy: Vacant
priority: D (D)

OWNER TYPE: Religious organisation

CI5 stair turret attached to C20 building. Situated in middle of a housing estate. The roof has recently been repaired but a long term use is still being sought for the building.



SITE NAME: 28 Portland Square, St Paul, Bristol

 ${\scriptsize \mbox{DESIGNATION: Listed Building Grade I, CA}}$ 

CONDITION: Poor
OCCUPANCY: Vacant
PRIORITY: C (C)
OWNER TYPE: Company

One of a terrace of seven houses located in a largely complete Georgian square, c1789-1820. Limestone ashlar, brick stacks, slate mansard roofs, double-depth plan. Late Georgian style, four storeys with attic and basement. Consent for conversion to mixed use granted 2009 has not been implemented and ownership has subsequently changed.

Contact: Principal Heritage at Risk Adviser 0117 975 0700

Contact: Principal Heritage at Risk Adviser 0117 975 0700



SITE NAME: 31 and 32 Portland Square,

St Paul, Bristol

DESIGNATION: Listed Building Grade I, CA

CONDITION: Very bad OCCUPANCY: Vacant PRIORITY: D (D)
OWNER TYPE: Private

Terraced houses, 1789-1820. Emergency repairs carried out with English Heritage grant aid. Wind and weathertight, but masonry continues to decay. There has been a partial collapse of the facade. Consent has been given for repair and residential conversion but has not been implemented.

Contact: Principal Heritage at Risk Adviser 0117 975 0700



SITE NAME: Timber Lodge,

Blaise Castle Estate, Henbury Road, Henbury

DESIGNATION: Listed Building Grade II\*, CA, RPG II

CONDITION: Poor
OCCUPANCY: Vacant
PRIORITY: C (C)

OWNERTYPE: Local authority

Early CI9 cottage ornée, finely detailed and of uncommon design. Repairs were grant-aided by English Heritage but the building has subsequently been vandalised. Roof now covered with metal sheeting. Options for use are being explored by Bristol City Council.

Contact: Principal Heritage at Risk Adviser 0117 975 0700

#### PRIORITY (FOR BUILDINGS)

- A Immediate risk of further rapid deterioration or loss of fabric; no solution agreed.
- B Immediate risk of further rapid deterioration or loss of fabric; solution agreed but not yet implemented.
- C Slow decay; no solution agreed.
- D Slow decay; solution agreed but not yet implemented.
- E Under repair or in fair to good repair, but no user identified, or under threat of vacancy with no obvious new user (applicable only to buildings capable of beneficial use).
- F Repair scheme in progress and (where applicable) end use or user identified; functionally redundant buildings with new use agreed but not yet implemented.

NOTE: 2011 priority categories are given in brackets.

#### ABBREVIATIONS

CA Conservation Area
LB Listed Building
LPA Local Planning Authority
NP National Park
RPG Registered Park and Garden
SM Scheduled Monument
UA Unitary Authority
WHS World Heritage Site



SITE NAME: Church of St Paul, St Pauls Road, Bristol

DESIGNATION: Listed Place of Worship Grade I
CONDITION: POOR
PRIORITY: B (New entry)

OWNERTYPE: Religious organisation

Church built in 1853 to designs by Manners and Gill, but rebuilt by Charles Hansom 14 years later after fire destroyed all but the tower and spire. The roofs are covered with even coursed slating probably Welsh, dating from the 1867 build. The roof coverings are all in poor condition with many slipped and deteriorating slates and frequent repairs are at present carried out by steeplejacks. The valley gutters have received many patch repairs to splits. The roof coverings are now all in need of replacement. A Repair Grant for Places of Worship was successfully applied for in 2011.

Contact: Principal Heritage at Risk Adviser 0117 975 0700

SITE NAME:	Anti-aircraft gun site, Purdown, Bristol		
DESIGNATION:	Scheduled Monument (No.1004531)	CONDITION:	Generally unsatisfactory with major localised problems
PRINCIPAL VULNERABILITY:	Deterioration – in need of management	TREND:	Declining
OWNER TYPE:	Private	CONTACT:	Principal Heritage at Risk Adviser 0117 975 0700
SITE NAME:	Civil War earthworks on Brandon Hill, Bristo	ol	
DESIGNATION:	Scheduled Monument (No.1006989)	CONDITION:	Generally unsatisfactory with major localised problems
PRINCIPAL VULNERABILITY:	Deterioration – in need of management	TREND:	Declining
OWNER TYPE:	Local authority	CONTACT:	Principal Heritage at Risk Adviser 0117 975 0700
SITE NAME:	Heavy Anti-aircraft battery 520m east of Hol	es Mouth, Bristo	ol
DESIGNATION:	Scheduled Monument (No.1021291)	CONDITION:	Generally unsatisfactory with major localised problems
			,

#### BRISTOL, CITY OF (UA) / BATH AND NORTH EAST SOMERSET (UA)

Vandalism

Local authority



PRINCIPAL VULNERABILITY:

OWNER TYPE:

SITE NAME: Brislington House, Bristol, Keynsham

DESIGNATION: Registered Park and Garden Grade II\*, also CA, 5 LBs

CONDITION: Extensive significant problems

VULNERABILITY: High

TREND: Declining
OWNERTYPE: Mixed, multiple owners

One of the first and most influential asylum landscapes in Britain. Now subdivided between a sixth form college, private residential development, commercial sports facilities, industrial units and a management training centre. Despite this, some components of the designed landscape survive. Its designation is being re-evaluated by English Heritage. Part of the park is in Bath and North East Somerset Unitary Authority.

Principal Heritage at Risk Adviser

Declining

0117 975 0700

TREND:

CONTACT:

Contact: Principal Heritage at Risk Adviser 0117 975 0700

#### BRISTOL, CITY OF (UA)

SITE NAME:	Stokes Croft		
DESIGNATION:	Conservation Area	CONDITION:	Very bad
VULNERABILITY:	Low	TREND:	Deteriorating
CONTACT:	Kingsley Fulbrook (LPA) 0117 922 2966	NEW ENTRY?:	No

#### PRIORITY (FOR BUILDINGS)

- A Immediate risk of further rapid deterioration or loss of fabric; no solution agreed.

   B Immediate risk of further rapid
- deterioration or loss of fabric; solution agreed but not yet implemented.
- C Slow decay; no solution agreed.
- D Slow decay; solution agreed but not yet implemented.
- E Under repair or in fair to good repair, but no user identified; or under threat of vacancy with no obvious new user (applicable only to buildings capable of beneficial use).
- F Repair scheme in progress and (where applicable) end use or user identified; functionally redundant buildings with new use agreed but not yet implemented.

NOTE: 2011 priority categories are given in brackets.

#### ABBREVIATIONS

CA Conservation Area
LB Listed Building
LPA Local Planning Authority
NP National Park
RPG Registered Park and Garden
SM Scheduled Monument
UA Unitary Authority
WHS World Heritage Site

#### CORNWALL (UA)



SITE NAME: Codda Farmhouse, Bolventor,

Altarnun

DESIGNATION: Listed Building Grade II\*

Poor CONDITION:

OCCUPANCY: Part occupied

F (F) PRIORITY Private OWNER TYPE:

Contact: Principal Heritage at Risk Adviser 0117 975 0700

Farmhouse. CI7 or earlier. Partly collapsed. Although

some repairs to the habitable part of the house have been

undertaken, the shippon and ancillary buildings are in poor

condition. The temporary roof has been renewed and listed building consent granted for repair of the collapsing gable

end and conversion of associated sheds to ancillary uses.



Scraesdon Fort, SITE NAME: Antony

DESIGNATION: Listed Building Grade II, SM

CONDITION: Vacant OCCUPANCY: C (F) PRIORITY-

Government OWNER TYPE:

Built 1868, used for military training purposes. Vegetation is kept under control to an agreed conservation management plan but works are still outstanding to stop water ingress to the range west of the entrance, and further repairs are required to the main gates and to metalwork throughout the site. In January 2012 the bridge was declared unsafe; there is a commitment to renew it to an historic design.

Contact: Principal Heritage at Risk Adviser 0117 975 0700



SITE NAME: Tregantle Fort, Antony

DESIGNATION: Listed Building Grade II, SM

Fair CONDITION: Vacant OCCUPANCY:

PRIORITY

C(F) Government OWNER TYPE:

Fort, built 1858-1865. The Keep is vacant, with no end use identified. The interior is in poor condition and is still drying out following repairs. New doors and windows have been fitted. Elsewhere in the fort, the barracks accommodation is no longer used and the interiors are deteriorating due to outstanding roof repairs. A section of the counterscarp wall has collapsed.

Contact: Principal Heritage at Risk Adviser 0117 975 0700



Barn about 40 metres SITE NAME: south east of Tremaer. Maer, Bude Stratton

Listed Building Grade II\* DESIGNATION:

Poor OCCUPANCY: Vacant

C (C) PRIORITY OWNERTYPE: Private Rare example of late medieval barn in Cornwall in a hamlet now dominated by a popular caravan site not far from Bude. Approximately one third of the historic roof of cruck type (rare in Cornwall) survived late C20 fire. Historic element not in use and in poor condition. Small cob-built rear wing roofless and collapsing. Remainder reroofed in corrugated iron and last used as riding stables.

Contact: Principal Heritage at Risk Adviser 0117 975 0700



SITE NAME: Rosewarne House (Gladys Holman House), Tehidy Road, Camborne

DESIGNATION: Listed Building Grade II\*, CA

Very bad CONDITION: OCCUPANCY: Vacant

A (New entry)

Private OWNER TYPE:

Large early CI9 H-plan granite town house in its own grounds. Latterly a residential home but vacant for some time. Lack of maintenance and vandalism have resulted in rapidly increasing deterioration. Repairs and a viable use are urgently needed.

Contact: Principal Heritage at Risk Adviser 0117 975 0700



SITE NAME at King Edward Mine,

Troon, Camborne

DESIGNATION: Listed Building Grade II\*, WHS

CONDITION: Poor

**Vacant** OCCUPANCY:

PRIORITY: C (New entry) OWNER TYPE: Local authority

Boiler house to winding engine house Boiler House to winding engine house, built 1904. at King Edward Mine, Part of the King Edward Mine complex, the most complete surviving mine-head complex in the Cornish Mining World Heritage Site. One of the very few boiler houses for an engine house in the World Heritage Site with an original roof. The roof urgently needs replacing to match existing and repairs are required to the windows, doors and brick lintel.

Contact: Principal Heritage at Risk Adviser 0117 975 0700

#### PRIORITY (FOR BUILDINGS)

- Immediate risk of further rapid deterioration or loss of fabric; no solution agreed.
- Immediate risk of further rapid deterioration or loss of fabric; solution agreed but not yet implemented.
- C Slow decay; no solution agreed.
- D Slow decay; solution agreed but not yet implemented.
- Under repair or in fair to good repair, but no user identified; or under threat of vacancy with no obvious new user (applicable only to buildings capable of beneficial use).
- Repair scheme in progress Repair scheme in progress and (where applicable) end use or user identified; functionally redundant buildings with new use agreed but not yet implemented.

NOTE: 2011 priority categories are given in brackets

#### **ABBREVIATIONS**



Count House, blacksmiths' shop SITE NAME: and miners' dry, Kings Edward Mine, Troon, Camborne

DESIGNATION: Listed Building Grade II\*, WHS

Poor CONDITION: Vacant OCCUPANCY:

C (New entry) PRIORITY: OWNER TYPE: Local authority

Count house, blacksmiths' shop and miners' dry. Mainly built cl870. Part of the King Edward Mine complex, the most complete surviving mine-head complex in the Cornish Mining World Heritage Site.

Contact: Principal Heritage at Risk Adviser 0117 975 0700



Weighbridge stores, assay office SITE NAME: and brass machining shop at King Edward Mine, Troon, Camborne

DESIGNATION: Listed Building Grade II\*, WHS

Very bad CONDITION: Vacant OCCUPANCY:

C (New entry) PRIORITY: OWNERTYPE: Local authority

Weighbridge stores, assay office and brass machining shop built in 1870s. Part of the King Edward Mine complex, the most complete surviving mine-head complex in the Cornish Mining World Heritage Site.

Contact: Principal Heritage at Risk Adviser 0117 975 0700



Church of St Rumon, SITE NAME: Ruan Major, Grade Ruan

Listed Building Grade I DESIGNATION:

CONDITION: Vacant OCCUPANCY: PRIORITY: C(C)

OWNER TYPE: Religious organisation

Medieval former parish church, now chapel of ease in picturesque churchyard. Roof removed shortly afterwards. The Diocese has undertaken consolidation to the low walls but not to the tower which has a tree growing out of it at high level.

Contact: Principal Heritage at Risk Adviser 0117 975 0700



SITE NAME: 13 High Street, Launceston

DESIGNATION: Listed Building Grade II\*

CONDITION: Poor

Part occupied

A(A)PRIORITY Company OWNER TYPE:

Jettied and timber-framed corner house, prominent on town's market square. Roof structure is in very poor condition and upper level party wall also in very poor condition. Some of the structural work undertaken but condition of building remains serious.

Contact: Principal Heritage at Risk Adviser 0117 975 0700



Freemasons Hall, SITE NAME: Quay Street, Lostwithiel

DESIGNATION: Listed Building Grade I, CA

CONDITION: Vacant OCCUPANCY: F (E) PRIORITY-OWNER TYPE: Trust

CI3 former hall of the Duchy Palace, a masonic hall since 1878. A building preservation trust has acquired the building; an options appraisal has been carried out and proposals for its re-use are being developed. English Heritage has offered grant for investigation and repairs which are due to be completed Autumn 2012.

Contact: Principal Heritage at Risk Adviser 0117 975 0700



SITE NAME: Treffry Viaduct, Luxulyan

DESIGNATION: Scheduled Monument, WHS

Poor CONDITION: N/A

B (New entry) PRIORITY:

OWNERTYPE: Charity

Combined viaduct and aqueduct. Granite built tenarched bridge with a span approximately 200 metres and which stands up to 27 metres above the valley floor. Water gushes from the leat within the structure. Leaks are evident at the abutments and at locations within the main spans of the structure. The main leaks have to be stopped to prevent progressive damage to the mortar joints in the masonry.

Contact: Principal Heritage at Risk Adviser 0117 975 0700

#### PRIORITY (FOR BUILDINGS)

- Immediate risk of further rapid deterioration or loss of fabric; no solution agreed.
- Immediate risk of further rapid deterioration or loss of fabric; solution agreed but not yet implemented.
- C Slow decay; no solution agreed.
- D Slow decay; solution agreed but not yet implemented.
- Under repair or in fair to good repair, but no user identified; or under threat of vacancy with no obvious new user (applicable only to buildings capable of beneficial use).
- Repair scheme in progress Repair scheme in progress and (where applicable) end use or user identified; functionally redundant buildings with new use agreed but not yet implemented.

NOTE: 2011 priority categories are given in brackets

### **ABBREVIATIONS**



SITE NAME:	Maker	Heights	Barracks	Block,
	Maker	with Rai	me	

DESIGNATION: Listed Building Grade II\* Very bad

Part occupied OCCUPANCY: A(A)PRIORITY

Trust OWNER TYPE:

CONDITION:

Built in 1804-1808 as a barracks for a line of earlier redoubts built to protect Devonport Dockyard in 1782. It is the most complete and unaltered small garrison barracks from this significant period. The two storey block was altered in the mid CI9 when the formerly tile-hung first floor was rebuilt in brick.

Contact: Principal Heritage at Risk Adviser 0117 975 0700



Maker Heights Guard House, SITE NAME: boundary wall and attached ancillary buildings, Maker with Rame

DESIGNATION: Listed Building Grade II\*

Very bad CONDITION: OCCUPANCY: Part occupied

A(A)PRIORITY-OWNER TYPE: Trust

Built in 1804-1808 as Barracks for a line of earlier redoubts built to protect Devonport Dockyard in 1782. Altered in mid Cl9. Guard House in good condition and used as offices but several of other buildings are in poor to bad condition, in particular the Straw Store, Wash House and Caponier.

Contact: Principal Heritage at Risk Adviser 0117 975 0700



Boundary wall to Lanherne SITE NAME: Carmelite Convent, Mawgan in Pydar

Listed Building Grade II\*, CA DESIGNATION:

CONDITION: N/A OCCUPANCY: A(A)PRIORITY:

OWNER TYPE: Religious organisation

CI6 or CI7 boundary park wall. Substantial loam bonded random rubble masonry wall almost 3ft thick standing up to 12ft in places. Neglected, heavily overgrown with ivy and partially collapsed in places. EH working with agent to encourage urgent remedial repairs but so far only fencing off and clearance of collapses taken place. Condition survey needed to understand and monitor decay and to prioritise repairs.

Contact: Principal Heritage at Risk Adviser 0117 975 0700



SITE NAME: Dry sand and green sand shop, Perran Foundry, Perran Wharf, Mylor

DESIGNATION: Listed Building Grade II\*

Very bad CONDITION: N/A OCCUPANCY: PRIORITY: F (B) Private OWNER TYPE:

Early to mid CI9 mould and casting buildings. This is the main furnace building. Impressive and surprisingly intact. Urgent repairs carried out early 2005. Listed building consent and planning permission for repair and conversion granted 2008 and now starting to be implemented in a phased manner, with an expected completion date of 2016.

Contact: Principal Heritage at Risk Adviser 0117 975 0700



Engineers Shop, SITE NAME: Perran Foundry, Perran Wharf, Mylor

DESIGNATION: Listed Building Grade II\*

Very bad CONDITION: N/A OCCUPANCY: F (B) PRIORITY-

OWNERTYPE: Private

Engineers shop, boring mill and pattern shop circa early/ mid C18. Listed building consent and planning permission for repair and conversion granted 2008 and now starting to be implemented in a phased manner, with an expected completion date of 2016.

Contact: Principal Heritage at Risk Adviser 0117 975 0700



SITE NAME: New Pattern Shop, Perran Foundry, Perran Wharf, Mylor

DESIGNATION: Listed Building Grade II\*

Very bad CONDITION: N/A

PRIORITY: F (B) OWNERTYPE: Private Early CI9 pattern shop. It is one of the most visually exciting buildings on site and despite serious problems retains most of its original structural fabric. Urgent repairs carried out early 2005. Permissions for repair and conversion granted 2008 and now starting to be implemented in a phased manner, with an expected completion date of 2016.

Contact: Principal Heritage at Risk Adviser 0117 975 0700

#### PRIORITY (FOR BUILDINGS)

- Immediate risk of further rapid deterioration or loss of fabric; no solution agreed.
- Immediate risk of further rapid deterioration or loss of fabric; solution agreed but not yet implemented.
- C Slow decay; no solution agreed.
- D Slow decay; solution agreed but not yet implemented.
- Under repair or in fair to good repair, but no user identified; or under threat of vacancy with no obvious new user (applicable only to buildings capable of beneficial use).
- Repair scheme in progress Repair scheme in progress and (where applicable) end use or user identified; functionally redundant buildings with new use agreed but not yet implemented.

NOTE: 2011 priority categories are given in brackets.

### **ABBREVIATIONS**



SITE NAME:	Warehouse (formerly listed as office)
	Perran Foundry,
	Perran Wharf, Mylor

DESIGNATION: Listed Building Grade II Very bad CONDITION:

N/A OCCUPANCY: F (B) PRIORITY Private OWNER TYPE:

, Mid CI9 warehouse serving the former iron foundry, subsequently used as offices. It forms part of the Perran Foundry sité which was established in 1791. Urgent repairs were carried out early 2005. Permissions for repair and conversion granted 2008 and now starting to be implemented in a phased manner, with an expected completion date of 2016.

Contact: Principal Heritage at Risk Adviser 0117 975 0700



Trinity Methodist Chapel, SITE NAME: Chywoone Hill. Newlyn, Penzance

DESIGNATION: Listed Building Grade II\*, CA

Poor CONDITION: N/A OCCUPANCY: C(C)PRIORITY:

OWNER TYPE: Religious organisation

Former Nonconformist Wesleyan chapel circa 1834, enlarged 1866. One of the best and most complete early CI9 chapels in Cornwall. No longer used for religious worship. English Heritage grant for investigation and repairs offered 2010. Heritage Lottery Fund bid for multi-purpose community use under review.

Contact: Principal Heritage at Risk Adviser 0117 975 0700



Tolgus Calciner, SITE NAME: New Portreath Road, Redruth

Listed Building Grade II, WHS, SM DESIGNATION:

CONDITION: Poor Vacant OCCUPANCY:

A (New entry) PRIORITY:

OWNERTYPE: Private

Remains of a calciner used in the production of arsenic. It has been vacant for many years and is vulnerable with a damaged main roof and a collapsed adjoining tin roofed extension. The main hipped slate roof of the building has been damaged through vandalism and there is an urgent need for weather proofing.

Contact: Principal Heritage at Risk Adviser 0117 975 0700



Sara's Foundry, SITE NAME: Tolgus Place, Redruth

DESIGNATION: Listed Building Grade II\*

Very bad CONDITION: N/A A(A)PRIORITY-

CI9 and C20 iron foundry and engineering works, containing a large quantity of tools and associated machinery. Buildings continue to deteriorate and are now in a very vulnerable condition. Discussions are in train with Cornwall Council to identify an appropriate strategy to secure the building and prevent further deterioration.

Contact: Principal Heritage at Risk Adviser 0117 975 0700



Charlestown Methodist Church, SITE NAME: Charlestown Road,

St Austell

Private

DESIGNATION: Listed Building Grade II\*, WHS, CA

Very bad CONDITION: Vacant OCCUPANCY: B (B) PRIORITY-

Former Wesleyan chapel (1827) and attached schoolroom (mid CI9). No longer used for worship. Building weathertight. Listed building consent granted for conversion of rear school block and stabilisation of chapel agreed.

Contact: Principal Heritage at Risk Adviser 0117 975 0700



Hockings House Bible SITE NAME: Christian Chapel, St Cleer

DESIGNATION: Listed Building Grade II\*

Very bad CONDITION: N/A PRIORITY: B (B) OWNERTYPE: Private

Chapel dated 1846. Exceptionally well-preserved interior with gallery and good quality original fittings including leaders' pew. Now separated from the small Sunday school. Plans for modest conversion agreed.

Contact: Principal Heritage at Risk Adviser 0117 975 0700

#### PRIORITY (FOR BUILDINGS)

- Immediate risk of further rapid deterioration or loss of fabric; no solution agreed.
- Immediate risk of further rapid deterioration or loss of fabric; solution agreed but not yet implemented.
- C Slow decay; no solution agreed.
- D Slow decay; solution agreed but not yet implemented.
- Under repair or in fair to good repair, but no user identified; or under threat of vacancy with no obvious new user (applicable only to buildings capable of beneficial use).
- Repair scheme in progress Repair scheme in progress and (where applicable) end use or user identified; functionally redundant buildings with new use agreed but not yet implemented.

NOTE: 2011 priority categories are given in brackets

**ABBREVIATIONS** 

CA LB LPA NP RPG SM Conservation Area UA WHS



Flanking walls and gateway SITE NAME: to the bridge over moat about 8 metres east of Old Rectory,

Old Rectory Drive, St Columb Major

DESIGNATION: Listed Building Grade II\* Poor

CONDITION: OCCUPANCY: N/A

C (New entry)

OWNERTYPE: Private

Mid-Cl9, part of William White's layout for the Bishop's Palace which became a Rectory and latterly a hotel. Obscured and threatened by dense vegetation. White's wrought iron gate, referred to in the List is not at present hung.

Contact: Principal Heritage at Risk Adviser 0117 975 0700



Old Bishops Palace, SITE NAME: Old Rectory Drive, St Columb Major

DESIGNATION: Listed Building Grade II\*

Very bad CONDITION: Vacant OCCUPANCY: A (New entry) PRIORITY:

OWNERTYPE: Company

1851 by William White. Picturesque Gothic Revival country gentleman's rectory, a classic of the type. In very poor state of repair caused by lack of maintenance, vandalism, vegetation, inappropriate finishes and unlived-in state. Water ingress has resulted in dry rot and damage to historic fabric.

Contact: Principal Heritage at Risk Adviser 0117 975 0700



Calf House at Lithiack and stable SITE NAME: adjacent to north, Port Eliot Estate, St Germans

DESIGNATION: Listed Building Grade II\*

Poor CONDITION: Occupied OCCUPANCY: C(C)PRIORITY OWNER TYPE: Private

Late C18/early C19 Estate agricultural building. Attributed to Soane for the Port Eliot Estate. Low key use but condition remains very poor.



Porthmeor Pilchard Cellars SITE NAME: and Studios, 13, 15 and 17 Back Road West, St Ives

DESIGNATION: Listed Building Grade II\*, CA

Fair CONDITION: Occupied F (F) PRIORITY Trust OWNER TYPE:

Built in the CI9 and extended around 1900, the Studios were home to many important artists of the internationally known St Ives School. The net lofts below retain rare pilchard processing tanks. The building is still in use today, and the Trust who own the building have started an intensive programme of repairs with funding from the Heritage Lottery Fund, English Heritage and others.

Contact: Principal Heritage at Risk Adviser 0117 975 0700

Contact: Principal Heritage at Risk Adviser 0117 975 0700



Wesleyan Chapel, SITE NAME: Porkellis,

Wendron

DESIGNATION: Listed Building Grade II\* Poor

CONDITION: Part occupied OCCUPANCY:

C(C)OWNER TYPE: Private Former Wesleyan Methodist chapel, built 1866. The congregation has moved into the Sunday school and the chapel was sold to a private buyer. New owner has addressed the most serious roof leaks and is negotiating potential for conversion to residential use with Cornwall County Council and English Heritage.

Contact: Principal Heritage at Risk Adviser 0117 975 0700



Church of All Saints, SITE NAME: Pendarves Street, Tuckingmill, Camborne

DESIGNATION: Listed Place of Worship Grade II, WHS Poor CONDITION:

PRIORITY: B (New entry)

OWNERTYPE: Religious organisation

Church built for the new parish of Tuckingmill in 1845. The external walls are of mass wall construction with rubble infill, the external face of coursed red sandstone, with granite quoins, piers and dressings. The sandstone is suffering from severe erosion on all elevations, particularly on the south aisle walls and the middle stage to the tower. There have been recent high level losses with pieces of stone shearing off, causing safety concerns. The condition of the valley gutter is poor, with very many patch repairs. A Repair Grant for Places of Worship was successfully applied for in 2011.

Contact: Principal Heritage at Risk Adviser 0117 975 0700

#### PRIORITY (FOR BUILDINGS)

- Immediate risk of further rapid deterioration or loss of fabric; no solution agreed.
- Immediate risk of further rapid deterioration or loss of fabric; solution agreed but not yet implemented.
- C Slow decay; no solution agreed.
- D Slow decay; solution agreed but not yet implemented.
- Under repair or in fair to good repair, but no user identified; or under threat of vacancy with no obvious new user (applicable only to buildings capable of beneficial use).
- Repair scheme in progress Repair scheme in progress and (where applicable) end use or user identified; functionally redundant buildings with new use agreed but not yet implemented.

NOTE: 2011 priority categories are given in brackets

**ABBREVIATIONS** 



SITE NAME: Church of St David,
Davidstow

DESIGNATION: Listed Place of Worship Grade II\*
CONDITION: POOR
PRIORITY: B (New entry)

Religious organisation

Typical Cornish three aisle church with a tall west tower mostly CI5, but with an extensive late Victorian restoration. The roofs were all repaired about I5 years ago including the tower. The tower walls are now showing structural problems at high level and bits are falling from the bell opening louvres. A repair grant was offered in 2011.

Contact: Principal Heritage at Risk Adviser 0117 975 0700



SITE NAME: Church of St Michael, Stratton Terrace, Falmouth

DESIGNATION: Listed Place of Worship Grade II, CA
CONDITION: PRORITY: F (B)
OWNER TYPE: Religious organisation

A large suburban Anglican parish church fronting the estuary north of Falmouth. It was built in 1827 to the design of R Grout and has remained substantially unaltered since. There are major roof leaks in several places that have caused internal decay. A Repair Grant for Places of Worship has been offered for the repairs which will be completed during 2012.

Contact: Principal Heritage at Risk Adviser 0117 975 0700



SITE NAME: Church of St James, Jacobstow

DESIGNATION: Listed Place of Worship Grade I
CONDITION: Very bad
PRIORITY: F (B)
OWNER TYPE: Religious organisation

A three aisled church with a tall west tower in the centre of a tiny village. The tower roof and the north valley gutter are leaking, the latter very badly due to a temporary repair long overdue for replacement. A grant offer for repairs to the roofs and gutters has been made, and work will start in 2012.

Contact: Principal Heritage at Risk Adviser 0117 975 0700



Church of St Philip and St James, Maryfield, St Antony

DESIGNATION: Listed Place of Worship Grade II\*

CONDITION: Very bad

PRIORITY: F (B)

OWNERTYPE: Religious organisation

A mid C19 church near to Antony House (National Trust) overlooking the estuary of the river Tamar in Cornwall. The stone spire has structural problems with damp ingress and loose pinnacles and spire apex. There is a very real danger of falls of stonework. A repair grant has been offered to restore the stonework. Repair work will be undertaken in 2012.

Contact: Principal Heritage at Risk Adviser 0117 975 0700



STE NAME: St Buryan Church, St Buryan

SITE NAME:

DESIGNATION: Listed Place of Worship Grade I, CA
CONDITION: Very bad
PRIORITY: F (B)
OWNER TYPE: Religious organisation

A large three aisled church with a tall tower that is a famous maritime landmark. The valley gutters are leaking, causing active decay to the wall heads above the internal arcades. A repair grant has been offered to renew the valley gutters and repair the inner slate roof slopes, and repair works will start 2012.

Contact: Principal Heritage at Risk Adviser 0117 975 0700



SITE NAME: Church of St Enoder, St Enoder

OWNERTYPE: Religious organisation

DESIGNATION: Listed Place of Worship Grade I
CONDITION: POOR
PRIORITY: B (New entry)

A large three aisled church near to the A30 in mid Cornwall. The six main large roof pitches need relaying because the C19 nails holding the slates on are rusting away. The valleys have split and although patched frequently, still let in water which is causing internal damage. A grant for repairs to the roof has been offered.

Contact: Principal Heritage at Risk Adviser 0117 975 0700

#### PRIORITY (FOR BUILDINGS)

- A Immediate risk of further rapid deterioration or loss of fabric; no solution agreed.
- B Immediate risk of further rapid deterioration or loss of fabric; solution agreed but not yet implemented.
- C Slow decay; no solution agreed.
- D Slow decay; solution agreed but not yet implemented.
- E Under repair or in fair to good repair, but no user identified, or under threat of vacancy with no obvious new user (applicable only to buildings capable of beneficial use).
- Repair scheme in progress and (where applicable) end use or user identified; functionally redundant buildings with new use agreed but not yet implemented.

NOTE: 2011 priority categories are given in brackets. ABBREVIATIONS
CA Conser
LB Listed |
LPA Local F
NP Nation
RPG Registe
SM Schedu

UA WHS



SITE NAME: Church of St Ida, St Issey

DESIGNATION: Listed Place of Worship Grade II

CONDITION: Poor

PRIORITY: B (New entry)

OWNERTYPE: Religious organisation

The church has C14 and C15 origins evidenced in the north and south aisle arcades. Rebuilt in 1872 to designs by JP St Aubyn, following collapse of tower and part of the nave. The ring beams were inserted at two levels in the tower walls to address structural weaknesses probably when the bells were lowered in the 1950s. The damp environment of the tower and the inadequate cover to the concrete means the reinforcement is corroding and therefore presenting a structural weakness which will only deteriorate if left unrepaired. A repair grant was successfully applied for in 2011. Contact: Principal Heritage at Risk Adviser 0117 975 0700



SITE NAME: Little Trethewey Methodist Chapel, Little Trethewey, St Levan

DESIGNATION: Listed Place of Worship Grade II\*

CONDITION: Very Bad

PRIORITY: A (New entry)

OWNER TYPE: Religious organisation

Built as Wesleyan Chapel in 1868. Small chapel with stuccoed Italianate front. Modest and complete interior with closed box pews. Raked seating under gallery, stand and communion rail in front of raised choir with organ and open benching. The church is in a bad condition with holes in the roof. The downpipes are blocked and external render is failing. Front gable is unstable and resulted in damage to the interior.

Contact: Principal Heritage at Risk Adviser 0117 975 0700



SITE NAME: St Stithians Church, Stithians

DESIGNATION: Listed Place of Worship Grade II\*

CONDITION: Very bad

PRIORITY: F (D)

OWNER TYPE: Religious organisation

A large three aisled church on the edge of a large former mining village. The tall granite west tower is exceptionally wet internally as it lets in and retains rainwater. The beam ends are starting to decay where they are embedded in the tower walls. A grant for the repair of the tower walls has been offered, and repairs will be completed during 2012.

Contact: Principal Heritage at Risk Adviser 0117 975 0700

SITE NAME:	Two hut circles 400m WSW of Furhouse, A	Advent	
DESIGNATION:	Scheduled Monument (No.1004657)	CONDITION:	Generally unsatisfactory
			with major localised problems
PRINCIPAL VULNERABILITY:	Extensive vehicle damage/erosion	TREND:	Declining
OWNER TYPE:	Private	CONTACT:	Principal Heritage at Risk Adviser
			0117 975 0700
SITE NAME:	Co-axial field system, hut circle settlements	s, cairnfield and lar	nd boundaries on Carne Down, Altarnun
SITE NAME: DESIGNATION:	Co-axial field system, hut circle settlements Scheduled Monument (No.1011726)	s, cairnfield and lar	nd boundaries on Carne Down, Altarnun  Generally unsatisfactory
	, .		
	, .		Generally unsatisfactory
DESIGNATION:	Scheduled Monument (No.1011726)	CONDITION:	Generally unsatisfactory with major localised problems

SITE NAME:	Cross on Halvana Moor, Altarnun		
DESIGNATION:	Scheduled Monument (No.1004399)	CONDITION:	Extensive significant problems
PRINCIPAL VULNERABILITY:	Forestry	TREND:	Unknown
OWNER TYPE:	Government or Agency	CONTACT:	Principal Heritage at Risk Adviser
			0117 975 0700

	and field system and post-medieval farmho	use north west of	Tresibbet Farm, Altarnun
DESIGNATION:	Scheduled Monument (No.1007775)	CONDITION:	Generally unsatisfactory
			with major localised problems
PRINCIPAL VULNERABILITY:	Scrub/tree growth	TREND:	Improving
OWNER TYPE:	Private	CONTACT:	Principal Heritage at Risk Adviser
			0117 975 0700

Deserted medieval settlement and field system with incorporated prehistoric settlement

#### PRIORITY (FOR BUILDINGS)

SITE NAME:

- A Immediate risk of further rapid deterioration or loss of fabric; no solution agreed.
- B Immediate risk of further rapid deterioration or loss of fabric; solution agreed but not yet implemented.
- C Slow decay; no solution agreed.
- D Slow decay; solution agreed but not yet implemented.
- E Under repair or in fair to good repair, but no user identified; or under threat of vacancy with no obvious new user (applicable only to buildings capable of beneficial use).
- F Repair scheme in progress and (where applicable) end use or user identified; functionally redundant buildings with new use agreed but not yet implemented.

NOTE: 2011 priority categories are given in brackets.

#### ABBREVIATIONS

CA Conservation Area
LB Listed Building
LPA Local Planning Authority
NP National Park
RPG Registered Park and Garden
SM Scheduled Monument
UA Unitary Authority
WHS World Heritage Site

With major localised problems  Moderate stock erosion  Private  Private  Private  Prehistoric coaxial field system, incorporated and adjacent hut circles, stone setting, linear boundaries and medieval settlement on Fox Tor and Treburland Farm, Altarnun  DESIGNATION:  Scheduled Monument (No.1008245)  Schubtree growth  Private  Private  Private  Private  Private  Private  Private  Private  Prehistoric irregular field system and hut circle settlement with adjacent medieval regular field system and deserted settlement south east of Tresibbet Farm, Altarnun  DESIGNATION  Scheduled Monument (No.1007776)  SCHUBTITIE  Private  Privat	SITE NAME:	Nine Stones stone circle I.03km NNW of I	Bowhayland Farm,	Altarnun
Extensive stock erosion Private Private Private Private Consist Principal Heritage at Risk Adviser 0117 975 0700  Principal Heritage at Risk Adviser 0117 975 0700  Principal Heritage at Risk Adviser 0117 975 0700  Private Private Private Scheduled Monument (No.101781) Construct Private	DESIGNATION:	Scheduled Monument (No.1008631)	CONDITION:	· · · · · · · · · · · · · · · · · · ·
Platform cairn with rim bank and central cairn, and a secondary cairn, on the summit of Carne Down, Altarnun  Scheduled Monument (No.1011781)  CONDINION  Scheduled Monument (No.1011781)  CONDINION  Moderate stock erosion  TIEND  Declining  CONDINION  Moderate stock erosion  TIEND  Declining  CONDINION  Moderate stock erosion  TIEND  Declining  CONDINION  Private  CONDINION  Private  Prehistoric coaxial field system, incorporated and adjacent hut circles, stone setting, linear boundaries and medieval settlement on Fox Tor and Treburland Farm, Altarnun  DESONATION  Scheduled Monument (No.1008245)  CONDINION  Scheduled Monument (No.1008245)  CONDINION  Scheduled Monument (No.1008245)  CONDINION  Scheduled Monument (No.1008245)  CONDINION  Scheduled Monument (No.1007776)  CONDINION  Scheduled Monument (No.1008248)  CONDINION  Scheduled Monument (No.1008248)  CONDINION  Generally unsatisfactory with major localised problems  Improving  CONDINION  C	PRINCIPAL VULNERABILITY:	Extensive stock erosion	TREND:	
On the summit of Carne Down, Altarnun  Scheduled Monument (No.1011781)  CONDITION  Scheduled Monument (No.1011781)  CONDITION  Moderate stock erosion  Private  Private  Private  Prehistoric coaxial field system, incorporated and adjacent hut circles, stone setting, linear boundaries and medieval settlement on Fox Tor and Treburland Farm, Altarnun  BESIGNATION  Scheduled Monument (No.1008245)  CONDITION  Scheduled Monument (No.1008245)  CONDITION  Generally unsatisfactory with major localised problems  Private  CONDITION  Generally unsatisfactory with major localised problems  Private  CONDITION  Prehistoric irregular field system and hut circle settlement with adjacent medieval regular field system and deserted settlement south east of Tresibbet Farm, Altarnun  DESIGNATION  Prehistoric irregular field system and hut circle settlement with adjacent medieval regular field system and deserted settlement south east of Tresibbet Farm, Altarnun  DESIGNATION  Scheduled Monument (No.1007776)  CONDITION  Scheduled Monument (No.1007776)  CONDITION  Scheduled Monument (No.1007776)  CONDITION  Scheduled Monument (No.1007776)  CONDITION  Scheduled Monument (No.1002228)  CONDITION  Scheduled Monument (No.10012228)  CONDITION  Scheduled Monument (No.10012228)  CONDITION  With major localised problems  Private  CONDITION  Generally unsatisfactory with major localised problems  Moderate stock erosion  TRADE:  Stable  Private  CONDITION  TWO adjacent prehistoric coaxial field systems incorporating regular field systems, stone hut circles, cairns and medieval fields on East Moor and Ridge, Altarnun  DESIGNATION  Scheduled Monument (No.1008439)  CONDITION  TWO adjacent prehistoric coaxial field systems incorporating regular field systems, stone hut circles, cairns and medieval fields on East Moor and Ridge, Altarnun  DESIGNATION  Scheduled Monument (No.1008439)  CONDITION  TWO Adjacent private  CONDIT	OWNER TYPE:	Private	CONTACT:	
With major localised problems  Moderate stock erosion  Private  Private  Probleman Declining  OWNERTIFE  Probleman Declining  Prehistoric coaxial field system, incorporated and adjacent hut circles, stone setting, linear boundaries and medieval settlement on Fox Tor and Treburfand Farm, Altarnun  Description  Scheduled Monument (No.1008245)  Scheduled Monument (No.1008245)  Scheduled Monument (No.1008245)  Scheduled Monument (No.1008245)  Private  ONTIFICE  Private  ONTIFICE  Private  Private  Prehistoric irregular field system and but circle settlement with adjacent medieval regular field system and deserted settlement south east of Tresibbet Farm, Altarnun  Description  Scheduled Monument (No.1007776)  Scheduled Monument (No.1007776)  CONTINCE  Private  Private  Private  Scheduled Monument (No.1007776)  CONTINCE  Private  Private  CONTINCE  Private  Private  CONTINCE  Private  Private  CONTINCE  Private  CONTINCE  Private  Private  CONTINCE  Private  CONTINCE  Private  CONTINCE  Private  CONTINCE  Private  CONTINCE  Principal Heritage at Risk Adviser 0117 975 0700  Sits Nave:  Prehistoric stone alignment Ikm SSE of Eastmoorgate, Altarnun  Description  Scheduled Monument (No.1012228)  CONTINCE  Principal Heritage at Risk Adviser 0117 975 0700  Sits Nave:  Private  CONTINCE  Private  CONTINCE  Private  CONTINCE  Principal Heritage at Risk Adviser 0117 975 0700  Stable  CONTINCE  Principal Heritage at Risk Adviser 0117 975 0700  Stable  CONTINCE  Private  CONTINCE  Principal Heritage at Risk Adviser 0117 975 0700  Stable  CONTINCE  Principal Heritage at Risk Adviser 0117 975 0700  Stable  CONTINCE  Private  CONTINCE  Private  CONTINCE  Private  CONTINCE  Private  Private  Private  CONTINCE  Private  Private  CONTINCE  Private  Private	SITE NAME:			
Private Private CONTACT: Principal Heritage at Risk Adviser 0117 975 0700  Prehistoric coaxial field system, incorporated and adjacent hut circles, stone setting, linear boundaries and medieval settlement on Fox Tor and Treburland Farm, Altarnun  DEGONATION: Scheduled Monument (No.1008245) CONDITION Generally unsatisfactory with major localised problems  Private CONTACT: Principal Heritage at Risk Adviser 0117 975 0700  Prehistoric irregular field system and hut circle settlement with adjacent medieval regular field system and deserted settlement south east of Tresibbet Farm, Altarnun  DEGONATION: Scheduled Monument (No.1007776) CONDITION Generally unsatisfactory with major localised problems  Private Private CONTACT: Principal Heritage at Risk Adviser 0117 975 0700  PRIVATE PRIV	DESIGNATION:	Scheduled Monument (No.1011781)	CONDITION:	
Prehistoric coaxial field system, incorporated and adjacent hut circles, stone setting, linear boundaries and medieval settlement on Fox Tor and Treburland Farm, Altarnun  DESCAMION:  Scheduled Monument (No.1008245)  SCHUDITER:  SCHUDITER:  Private  Private  Private  Prehistoric irregular field system and hut circle settlement with adjacent medieval regular field system and deserted settlement south east of Tresibbet Farm, Altarnun  DESCAMION:  Scheduled Monument (No.1007776)  CONDININE  Private  Private  Private  Private  Private  Private  CONTACT:  Principal Heritage at Risk Adviser 0117 975 0700  STENAME:  Prehistoric stone alignment Ikm SSE of Eastmoorgate, Altarnun  DESCAMION:  Scheduled Monument (No.1012228)  CONDININE  Private  Priva	PRINCIPAL VULNERABILITY:	Moderate stock erosion	TREND:	Declining
Ilinear boundaries and medieval settlement on Fox Tor and Treburland Farm, Altarnun	OWNER TYPE:	Private	CONTACT:	
With major localised problems  Perinter Private Private Contact: Principal Heritage at Risk Adviser 0117 975 0700  STEENAND: Prehistoric irregular field system and hut circle settlement with adjacent medieval regular field system and deserted settlement south east of Tresibbet Farm, Altarnun  DESIGNATION: Scheduled Monument (No.1007776) CONDITION: Generally unsatisfactory with major localised problems  PRINCIPAL VALINIPABILITY: Scrub/tree growth TREND: Improving  OWNERTIYE Private CONTACT: Principal Heritage at Risk Adviser 0117 975 0700  STEENAND: Prehistoric stone alignment Ikm SSE of Eastmoorgate, Altarnun  DESIGNATION: Scheduled Monument (No.1012228) CONDITION: Generally unsatisfactory with major localised problems  PRINCIPAL VALINIPABILITY: Moderate stock erosion TREND: Stable  OWNERTIYE Private CONTACT: Principal Heritage at Risk Adviser 0117 975 0700  STEENAND: Stable  OWNERTIYE Private CONTACT: Principal Heritage at Risk Adviser 0117 975 0700  STEENAND: Scheduled Monument (No.1008439) CONDITION: Generally unsatisfactory with major localised problems stone hut circles, cairns and medieval fields on East Moor and Ridge, Altarnun  DESIGNATION: Scheduled Monument (No.1008439) CONDITION: Generally unsatisfactory with major localised problems  PRINCIPAL VALINIPABILITY: Principal Heritage at Risk Adviser 0117 975 0700  STEENAND: Declining  OWNERTIYE Private CONTACT: Principal Heritage at Risk Adviser 0117 975 0700  STEENAND: Extensive significant problems  PRINCIPAL VALINIPABILITY: CONTACT: Principal Heritage at Risk Adviser 0117 975 0700  STEENAND: Scheduled Monument (No.1004659) CONTACT: Principal Heritage at Risk Adviser 0117 975 0700  STEENAND: Scheduled Monument (No.1004659) CONTACT: Principal Heritage at Risk Adviser 0117 975 0700  STEENAND: Scheduled Monument (No.1004659) CONTACT: Principal Heritage at Risk Adviser 0117 975 0700	SITE NAME:			
Prehistoric irregular field system and hut circle settlement with adjacent medieval regular field system and deserted settlement south east of Tresibbet Farm, Altarnun  DESIGNATION:  Scheduled Monument (No.1007776)  SCHERNME:  Prehistoric stone alignment Ikm SSE of Eastmoorgate, Altarnun  DESIGNATION:  Scheduled Monument (No.1012228)  SCHERNME:  Prehistoric stone alignment Ikm SSE of Eastmoorgate, Altarnun  DESIGNATION:  Scheduled Monument (No.1012228)  SCHERNME:  Private  Pr	DESIGNATION:	Scheduled Monument (No.1008245)	CONDITION:	Generally unsatisfactory
Private Private CONTACT: Principal Heritage at Risk Adviser 0117 975 0700  SITE NAME: Prehistoric irregular field system and hut circle settlement with adjacent medieval regular field system and deserted settlement south east of Tresibbet Farm, Altarnun  DESIGNATION: Scheduled Monument (No.1007776) CONDITION: Generally unsatisfactory with major localised problems  PRINCIPAL VULNERABIUTY: Scrub/tree growth TREND: Improving  OWNERTYPE: Private CONTACT: Principal Heritage at Risk Adviser  0117 975 0700  SITE NAME: Prehistoric stone alignment Ikm SSE of Eastmoorgate, Altarnun  DESIGNATION: Scheduled Monument (No.1012228) CONDITION: With major localised problems  PRINCIPAL VULNERABILITY: Moderate stock erosion TREND: Stable  OWNERTYPE: Private CONTACT: Principal Heritage at Risk Adviser  0117 975 0700  SITE NAME: Two adjacent prehistoric coaxial field systems incorporating regular field systems, stone hut circles, cairns and medieval fields on East Moor and Ridge, Altarnun  DESIGNATION: Scheduled Monument (No.1008439) CONDITION: Generally unsatisfactory with major localised problems  PRINCIPAL VULNERABILITY: Plant growth TREND: Declining  Private CONTACT: Principal Heritage at Risk Adviser  0117 975 0700  SITE NAME: Hut circle group and enclosure north east of Carwen, Blisland  DESIGNATION: Scheduled Monument (No.1004659) CONDITION: Extensive significant problems  DESIGNATION: Scheduled Monument (No.1004659) CONDITION: Declining  DESIGNATION: Scheduled Monument (No.1004659) CONDITION: Extensive significant problems  DESIGNATION: Scheduled Monument (No.1004659) CONDITION: Declining  DESIGNATION: Scheduled Monument (No.1004659) CONDITION: Declining  DESIGNATION: Scheduled Monument (No.1004659) CONDITION: Extensive significant problems  DESIGNATION: Scheduled Monument (No.1004659) CONDITION: Declining  DESIGNATION: Scheduled Monument (No.1004659) CONDITION: Declining  DESIGNATION: Scheduled Monument (No.1004659) CONDITION: Declining				with major localised problems
STIE NAME:  Prehistoric irregular field system and hut circle settlement with adjacent medieval regular field system and deserted settlement south east of Tresibbet Farm, Altarnun  DESCRATION: Scheduled Monument (No.1007776) CONDITION: Generally unsatisfactory with major localised problems  PRINCIPAL WULNERABUTY: Scrub/tree growth TIREND: Improving OWNER TYPE: Private Prehistoric stone alignment Ikm SSE of Eastmoorgate, Altarnun  DESCRATION: Scheduled Monument (No.1012228) CONDITION: Generally unsatisfactory with major localised problems  PRINCIPAL WULNERABUTY: Moderate stock erosion TIREND: Stable CONTACT: Principal Heritage at Risk Adviser  0117 975 0700  SITE NAME: Private Two adjacent prehistoric coaxial field systems incorporating regular field systems, stone hut circles, cairns and medieval fields on East Moor and Ridge, Altarnun  DESCRATION: Scheduled Monument (No.1008439) CONDITION: With major localised problems  PRINCIPAL WULNERABUTY: Plant growth TREND: Declining OWNER TYPE: Private  Hut circle group and enclosure north east of Carwen, Blisland  DESCRATION: Scheduled Monument (No.1004659) CONDITION: Extensive significant problems  PRINCIPAL WULNERABUTY: Scheduled Monument (No.1004659) CONDITION: Extensive significant problems  PRINCIPAL WULNERABUTY: Scheduled Monument (No.1004659) CONDITION: Extensive significant problems  PRINCIPAL WULNERABUTY: Scheduled Monument (No.1004659) CONDITION: Extensive significant problems  PRINCIPAL WULNERABUTY: Scheduled Monument (No.1004659) CONDITION: Extensive significant problems  PRINCIPAL WULNERABUTY: Scheduled Monument (No.1004659) PRINCIPAL WULNERABUTY: Scheduled Monument (No.1004659) PRINCIPAL WULNERABUTY: Private CONTACT: Principal Heritage at Risk Adviser	PRINCIPAL VULNERABILITY:	-	TREND:	9
And deserted settlement south east of Tresibbet Farm, Altarnum  Scheduled Monument (No.1007776)  CONDITION: Generally unsatisfactory with major localised problems  PRINCIPAL VULNERABILITY: Scrub/tree growth  Private  Private  Private  Prehistoric stone alignment Ikm SSE of Eastmoorgate, Altarnum  DESIGNATION: Scheduled Monument (No.1012228)  CONDITION: Generally unsatisfactory with major localised problems  PRINCIPAL VULNERABILITY: Moderate stock erosion  TREND: Stable  OWNERTYPE  Private  Two adjacent prehistoric coaxial field systems incorporating regular field systems, stone hut circles, cairns and medieval fields on East Moor and Ridge, Altarnun  DESIGNATION: Scheduled Monument (No.1008439)  CONDITION: Generally unsatisfactory with major localised problems  PRINCIPAL VULNERABILITY: Descination  DESIGNATION: Scheduled Monument (No.1008439)  CONDITION: Generally unsatisfactory with major localised problems  PRINCIPAL VULNERABILITY: Descination  PRINCIPAL VULNERABILITY: Plant growth  TREND: Declining  OWNERTYPE  Hut circle group and enclosure north east of Carwen, Blisland  DESIGNATION: Scheduled Monument (No.1004659)  CONDITION: Extensive significant problems  PRINCIPAL VULNERABILITY: Scrub/tree growth  TREND: Declining  DESIGNATION: Scheduled Monument (No.1004659)  CONTACT: Principal Heritage at Risk Adviser  OTTEND: Declining  DESIGNATION: Scheduled Monument (No.1004659)  CONTACT: Principal Heritage at Risk Adviser  OTTEND: Declining  DESIGNATION: Scheduled Monument (No.1004659)  CONTACT: Principal Heritage at Risk Adviser  OTTEND: Declining  DESIGNATION: Scheduled Monument (No.1004659)  CONTACT: Principal Heritage at Risk Adviser  OTTEND: Declining  DESIGNATION: Scheduled Reliable Private  OTTEND: Declining  DESIGNATION: Scheduled Reliable Private  DESIGNATION: Principal Heritage at Risk Adviser  OTTEND: Declining  DESIGNATION: Principal Heritage at Risk Adviser	OWNER TYPE:	Private	CONTACT:	
With major localised problems PRINCIPAL VULNERABLITY: Scrub/tree growth TREND: Improving OWNERTYPE Private CONTACT: Principal Heritage at Risk Adviser 0117 975 0700  STIE NAME: Prehistoric stone alignment Ikm SSE of Eastmoorgate, Altarnun  DESIGNATION: Scheduled Monument (No.1012228) CONDITION: Generally unsatisfactory with major localised problems  PRINCIPAL VULNERABLITY: Moderate stock erosion TREND: Stable  OWNERTYPE Private CONTACT: Principal Heritage at Risk Adviser 0117 975 0700  STIE NAME: Two adjacent prehistoric coaxial field systems incorporating regular field systems, stone hut circles, cairns and medieval fields on East Moor and Ridge, Altarnun  DESIGNATION: Scheduled Monument (No.1008439) CONDITION: Generally unsatisfactory with major localised problems  PRINCIPAL VULNERABLITY: Plant growth TREND: Declining  OWNERTYPE Private CONTACT: Principal Heritage at Risk Adviser 0117 975 0700  STIE NAME: Hut circle group and enclosure north east of Carwen, Blisland  DESIGNATION: Scheduled Monument (No.1004659) CONDITION: Extensive significant problems  DESIGNATION: Private Private CONTACT: Principal Heritage at Risk Adviser	SITE NAME:	Prehistoric irregular field system and hut circle settlement with adjacent medieval regular field system and deserted settlement south east of Tresibbet Farm, Altarnun		
Private Private Private Prehistoric stone alignment Ikm SSE of Eastmoorgate, Altarnun  DESIGNATION: DESIGNATION: Scheduled Monument (No.1012228) Scheduled Monument (No.1012228) CONDITION: DESIGNATION: Scheduled Monument (No.1012228) Stable CONTACT: Principal Heritage at Risk Adviser O117 975 0700  SITE NAME: Two adjacent prehistoric coaxial field systems incorporating regular field systems, stone hut circles, cairns and medieval fields on East Moor and Ridge, Altarnun  DESIGNATION: Scheduled Monument (No.1008439) CONDITION: Scheduled Monument (No.1008439) CONDITION: Declining OWNERTYPE Private Private CONTACT: Principal Heritage at Risk Adviser O117 975 0700  SITE NAME: Declining OWNERTYPE Private CONTACT: Principal Heritage at Risk Adviser O117 975 0700  SITE NAME: Hut circle group and enclosure north east of Carwen, Blisland  DESIGNATION: DESIGNATION: Scheduled Monument (No.1004659) CONDITION: Extensive significant problems PRINCIPAL VULNERABILITY: DESIGNATION: Scheduled Monument (No.1004659) CONDITION: DESIGNATION: DESIGNATION: SCHEDULE GROUP and enclosure north east of Carwen, Blisland  DESIGNATION: DESIGNATION: DESIGNATION: SCHEDULE GROUP and enclosure north east of Carwen, Blisland  DESIGNATION: DESIGNATION: DESIGNATION: SCHEDULE GROUP AND Extensive significant problems  PRINCIPAL VULNERABILITY: DECLINING  OWNERTYPE Private ONTACT: Principal Heritage at Risk Adviser O117 975 0700	DESIGNATION:		CONDITION:	· · · · · · · · · · · · · · · · · · ·
STIE NAME:  Prehistoric stone alignment Ikm SSE of Eastmoorgate, Altarnun  DESIGNATION:  Scheduled Monument (No.1012228)  CONDITION:  Generally unsatisfactory with major localised problems  PRINCIPAL VULNERABILITY:  Moderate stock erosion  TREND:  Stable  CONTACT:  Principal Heritage at Risk Adviser  0117 975 0700   STIE NAME:  Two adjacent prehistoric coaxial field systems incorporating regular field systems, stone hut circles, cairns and medieval fields on East Moor and Ridge, Altarnun  DESIGNATION:  Scheduled Monument (No.1008439)  CONDITION:  Generally unsatisfactory with major localised problems  PRINCIPAL VULNERABILITY:  Plant growth  TREND:  Declining  OWNERTYPE:  Private  Hut circle group and enclosure north east of Carwen, Blisland  DESIGNATION:  Scheduled Monument (No.1004659)  STIE NAME:  Hut circle group and enclosure north east of Carwen, Blisland  DESIGNATION:  Scheduled Monument (No.1004659)  CONDITION:  Strename:  Scheduled Monument (No.1004659)  CONDITION:  Strename:  Declining  OWNERTYPE:  Principal Heritage at Risk Adviser  0117 975 0700	PRINCIPAL VULNERABILITY:		TREND:	. •
DESIGNATION:  Scheduled Monument (No.1012228)  CONDITION: Generally unsatisfactory with major localised problems  PRINCIPAL VULNERABILITY: Moderate stock erosion  TREND: Stable  CONTACT: Principal Heritage at Risk Adviser  0117 975 0700  SITE NAME: Two adjacent prehistoric coaxial field systems incorporating regular field systems, stone hut circles, cairns and medieval fields on East Moor and Ridge, Altarnun  DESIGNATION: Scheduled Monument (No.1008439)  CONDITION: Generally unsatisfactory with major localised problems  PRINCIPAL VULNERABILITY: Plant growth TREND: Declining OWNER TYPE: Private  Hut circle group and enclosure north east of Carwen, Blisland  DESIGNATION: Scheduled Monument (No.1004659)  CONDITION: Extensive significant problems  PRINCIPAL VULNERABILITY: Scrub/tree growth TREND: Declining OWNER TYPE: Private  Private  CONTACT: Principal Heritage at Risk Adviser  OHACT: Principal Heritage at Risk Adviser	OWNER TYPE:	Private	CONTACT:	
PRINCIPAL VULNERABILITY: Moderate stock erosion TREND: Stable  OWNERTYPE: Private CONTACT: Principal Heritage at Risk Adviser 0117 975 0700  SITE NAME: Two adjacent prehistoric coaxial field systems incorporating regular field systems, stone hut circles, cairns and medieval fields on East Moor and Ridge, Altarnun  DESIGNATION: Scheduled Monument (No.1008439) CONDITION: Generally unsatisfactory with major localised problems  PRINCIPAL VULNERABILITY: Plant growth TREND: Declining  OWNERTYPE: Private CONTACT: Principal Heritage at Risk Adviser 0117 975 0700  SITE NAME: Hut circle group and enclosure north east of Carwen, Blisland  DESIGNATION: Scheduled Monument (No.1004659) CONDITION: Extensive significant problems  PRINCIPAL VULNERABILITY: Scrub/tree growth TREND: Declining  OWNERTYPE: Private CONTACT: Principal Heritage at Risk Adviser	SITE NAME:	Prehistoric stone alignment Ikm SSE of Eas	tmoorgate, Altarn	un
OWNER TYPE:  Private  Two adjacent prehistoric coaxial field systems incorporating regular field systems, stone hut circles, cairns and medieval fields on East Moor and Ridge, Altarnun  DESIGNATION:  Scheduled Monument (No.1008439)  CONDITION:  Generally unsatisfactory with major localised problems  PRINCIPAL VULNERABILITY:  Plant growth  TREND:  Declining  OWNER TYPE:  Private  CONTACT:  Principal Heritage at Risk Adviser  0117 975 0700  SITE NAME:  Hut circle group and enclosure north east of Carwen, Blisland  DESIGNATION:  Scheduled Monument (No.1004659)  CONDITION:  Extensive significant problems  PRINCIPAL VULNERABILITY:  DECLINING  OWNER TYPE:  Private  CONTACT:  Principal Heritage at Risk Adviser  Declining  OWNER TYPE:  Private  Private  CONTACT:  Principal Heritage at Risk Adviser	DESIGNATION:	Scheduled Monument (No.1012228)	CONDITION:	· · · · · · · · · · · · · · · · · · ·
SITE NAME: Two adjacent prehistoric coaxial field systems incorporating regular field systems, stone hut circles, cairns and medieval fields on East Moor and Ridge, Altarnun  DESIGNATION: Scheduled Monument (No.1008439)  CONDITION: Generally unsatisfactory with major localised problems  PRINCIPAL VULNERABILITY: Plant growth  TREND: Declining  OWNER TYPE: Private  CONTACT: Principal Heritage at Risk Adviser  0117 975 0700  SITE NAME: Hut circle group and enclosure north east of Carwen, Blisland  DESIGNATION: Scheduled Monument (No.1004659)  CONDITION: Extensive significant problems  PRINCIPAL VULNERABILITY: Occidence of the private of the priva	PRINCIPAL VULNERABILITY:	Moderate stock erosion	TREND:	
Scheduled Monument (No.1008439)  PRINCIPAL VULNERABILITY:  Private  Private  Hut circle group and enclosure north east of Carwen, Blisland  DESIGNATION:  Scheduled Monument (No.1008439)  TREND:  Declining  CONTACT:  Principal Heritage at Risk Adviser  01 17 975 0700  SITE NAME:  Hut circle group and enclosure north east of Carwen, Blisland  DESIGNATION:  Scheduled Monument (No.1004659)  CONDITION:  Extensive significant problems  PRINCIPAL VULNERABILITY:  OWNER TYPE:  Private  CONTACT:  Principal Heritage at Risk Adviser  OLONDITION:  Extensive significant problems  PRINCIPAL VULNERABILITY:  OWNER TYPE:  Private  CONTACT:  Principal Heritage at Risk Adviser	OWNER TYPE:	Private	CONTACT:	
With major localised problems  PRINCIPAL VULNERABILITY: Plant growth TREND: Declining  OWNER TYPE: Private CONTACT: Principal Heritage at Risk Adviser  01 17 975 0700  SITE NAME: Hut circle group and enclosure north east of Carwen, Blisland  DESIGNATION: Scheduled Monument (No.1004659) CONDITION: Extensive significant problems  PRINCIPAL VULNERABILITY: Scrub/tree growth TREND: Declining  OWNER TYPE: Private CONTACT: Principal Heritage at Risk Adviser	SITE NAME:			
OWNERTYPE:  Private  Private  CONTACT:  Principal Heritage at Risk Adviser 0117 975 0700  SITE NAME:  Hut circle group and enclosure north east of Carwen, Blisland  DESIGNATION:  Scheduled Monument (No.1004659)  CONDITION:  Extensive significant problems  PRINCIPAL VULNERABILITY:  OWNERTYPE:  Private  CONTACT:  Principal Heritage at Risk Adviser	DESIGNATION:	Scheduled Monument (No.1008439)	CONDITION:	·
SITE NAME: Hut circle group and enclosure north east of Carwen, Blisland  DESIGNATION: Scheduled Monument (No.1004659) CONDITION: Extensive significant problems  PRINCIPAL VULNERABILITY: Scrub/tree growth TREND: Declining  OWNER TYPE: Private CONTACT: Principal Heritage at Risk Adviser	PRINCIPAL VULNERABILITY:	Plant growth	TREND:	·
DESIGNATION: Scheduled Monument (No.1004659) CONDITION: Extensive significant problems PRINCIPAL VULNERABILITY: Scrub/tree growth TREND: Declining OWNERTYPE: Private CONTACT: Principal Heritage at Risk Adviser	OWNER TYPE:	Private	CONTACT:	
PRINCIPAL VULNERABILITY: Scrub/tree growth TREND: Declining owner type: Private contact: Principal Heritage at Risk Adviser	SITE NAME:	Hut circle group and enclosure north east of Carwen, Blisland		
PRINCIPAL VULNERABILITY: Scrub/tree growth TREND: Declining owner type: Private contact: Principal Heritage at Risk Adviser	DESIGNATION:	Scheduled Monument (No.1004659)	CONDITION:	Extensive significant problems
	PRINCIPAL VULNERABILITY:		TREND:	Declining
	OWNERTYPE:	Private	CONTACT:	

#### PRIORITY (FOR BUILDINGS)

- A Immediate risk of further rapid deterioration or loss of fabric; no solution agreed.

  B Immediate risk of further rapid deterioration or loss of fabric; solution agreed but not yet implemented.
- C Slow decay; no solution agreed.
- D Slow decay; solution agreed but not yet implemented.
- E Under repair or in fair to good repair, but no user identified; or under threat of vacancy with no obvious new user (applicable only to buildings capable of beneficial use).
- F Repair scheme in progress and (where applicable) end use or user identified; functionally redundant buildings with new use agreed but not yet implemented.

SITE NAME:	Castle Pencaire hillfort, two rounds and a field system, Tregonning Hill, Breage			
DESIGNATION:	Scheduled Monument (No.1007293)	CONDITION:	Generally unsatisfactory with major localised problems	
PRINCIPAL VULNERABILITY:	Scrub/tree growth	TREND:	Declining	
OWNER TYPE:	Private	CONTACT:	Principal Heritage at Risk Adviser 0117 975 0700	
SITE NAME:	Group of round barrows south east of Mid	Idle Taphouse, Bro	adoak	
DESIGNATION:	Scheduled Monument (No.1004433)	CONDITION:	Extensive significant problems	
PRINCIPAL VULNERABILITY:	Arable ploughing	TREND:	Declining	
OWNER TYPE:	Private	CONTACT:	Principal Heritage at Risk Adviser 0117 975 0700	
SITE NAME:	Group of round barrows south of Penadlak	ke, Broadoak		
DESIGNATION:	Scheduled Monument (No.1004436)	CONDITION:	Generally satisfactory	
	Amble dispire		but with significant localised problems	
PRINCIPAL VULNERABILITY:	Arable clipping Private	TREND:	Declining Principal Heritage at Risk Adviser	
OWNER TYPE:	Tivate	CONTACT:	0117 975 0700	
SITE NAME:	Round barrow 310yds (280m) south of Kilr	mansag, Broadoak		
DESIGNATION:	Scheduled Monument (No.1004434)	CONDITION:	Generally satisfactory but with significant localised problems	
PRINCIPAL VULNERABILITY:	Scrub/tree growth	TREND:	Declining	
OWNER TYPE:	Private	CONTACT:	Principal Heritage at Risk Adviser	
			0117 975 0700	
SITE NAME:	Round barrows west of West Taphouse, Br	oadoak		
DESIGNATION:	Scheduled Monument (No.1004617)	CONDITION:	Generally satisfactory but with significant localised problems	
PRINCIPAL VULNERABILITY:	Arable clipping	TREND:	Declining	
OWNER TYPE:	Private	CONTACT:	Principal Heritage at Risk Adviser 0117 975 0700	
SITE NAME:	Two round barrows north west of Middle 7	Taphouse, Broadoa	k	
DESIGNATION:	Scheduled Monument (No.1003077)	CONDITION:	Extensive significant problems	
PRINCIPAL VULNERABILITY:	Arable ploughing	TREND:	Declining .	
OWNER TYPE:	Private	CONTACT:	Principal Heritage at Risk Adviser 0117 975 0700	
SITE NAME:	Okeltor 19th century arsenic, copper and t	in mine, Calstock		
DESIGNATION:	Scheduled Monument (No.1019440)	CONDITION:	Generally satisfactory but with significant localised problems	
PRINCIPAL VULNERABILITY:	Permitted development	TREND:	Unknown	
OWNER TYPE:	Private	CONTACT:	Principal Heritage at Risk Adviser 0117 975 0700	
SITE NAME:	Prince of Wales Mine at Harrowbarrow, Ca	alstock		
DESIGNATION:	Scheduled Monument (No.1021411)	CONDITION:	Extensive significant problems	
PRINCIPAL VULNERABILITY:	Scrub/tree growth	TREND:	Declining	
OWNER TYPE:	Private	CONTACT:	Principal Heritage at Risk Adviser 0117 975 0700	
RIORITY (FOR BUILDINGS)			ABBREVIATIONS	

- PRIORITY (FOR BUILDINGS)

  A Immediate risk of further rapid deterioration or loss of fabric; no solution agreed.

  B Immediate risk of further rapid deterioration or loss of fabric; solution agreed but not yet implemented.
- C Slow decay; no solution agreed.
- D Slow decay; solution agreed but not yet implemented.
- E Under repair or in fair to good repair, but no user identified; or under threat of vacancy with no obvious new user (applicable only to buildings capable of beneficial use).
- F Repair scheme in progress and (where applicable) end use or user identified; functionally redundant buildings with new use agreed but not yet implemented.

#### NOTE: 2011 priority categories are given in brackets.

ABBREVIATIONS
CA Conserv
LB Listed B
LPA Local PI
NP Nationa
RPG Register
SM Schedul
UA Unitary
WHS World I ATIONS
Conservation Area
Listed Building
Local Planning Authority
National Park
Registered Park and Garden
Scheduled Monument
Unitary Authority
World Heritage Site

SITE NAME:	Tamar Canal, Gunnislake, Calstock		
DESIGNATION:	Scheduled Monument (No.1007302)	CONDITION:	Generally satisfactory but with significant localised problems
PRINCIPAL VULNERABILITY:	Deterioration – in need of management	TREND:	Improving
OWNER TYPE:	Private	CONTACT:	Principal Heritage at Risk Adviser 0117 975 0700
SITE NAME:	Carvannel cliff castle, Camborne		
DESIGNATION:	Scheduled Monument (No.1004390)	CONDITION:	Generally unsatisfactory with major localised problems
PRINCIPAL VULNERABILITY:	Coastal erosion	TREND:	Declining
OWNER TYPE:	Private	CONTACT:	Principal Heritage at Risk Adviser 0117 975 0700
SITE NAME:	Group of round barrows north of Grey Mar	e Lodge, Cardinl	nam
DESIGNATION:	Scheduled Monument (No.1003080)	CONDITION:	Generally satisfactory but with significant localised problems
PRINCIPAL VULNERABILITY:	Arable clipping	TREND:	Declining
OWNER TYPE:	Private	CONTACT:	Principal Heritage at Risk Adviser 0117 975 0700
SITE NAME:	St Bellarmin's Chapel, Cardinham		
DESIGNATION:	Scheduled Monument (No.1004442)	CONDITION:	Generally satisfactory but with significant localised problems
PRINCIPAL VULNERABILITY:	Plant growth	TREND:	Declining
OWNER TYPE:	Private	CONTACT:	Principal Heritage at Risk Adviser 0117 975 0700
SITE NAME:	Trezance Holy Well and chapel enclosure, Ca	ardinham	
DESIGNATION:	Scheduled Monument (No.1018494)	CONDITION:	Generally satisfactory but with significant localised problems
PRINCIPAL VULNERABILITY:	Scrub/tree growth	TREND:	Declining
OWNER TYPE:	Private	CONTACT:	Principal Heritage at Risk Adviser 0117 975 0700
SITE NAME:	Carn Brea Castle, Carn Brea		
DESIGNATION:	Scheduled Monument (No.1006704)	CONDITION:	Generally unsatisfactory with major localised problems
PRINCIPAL VULNERABILITY:	Scrub/tree growth	TREND:	Stable
OWNER TYPE:	Local authority	CONTACT:	Principal Heritage at Risk Adviser 0117 975 0700
SITE NAME:	Wheal Busy, Chacewater		
DESIGNATION:	Scheduled Monument (No.1021392)	CONDITION:	Generally unsatisfactory with major localised problems
PRINCIPAL VULNERABILITY:	Deterioration – in need of management	TREND:	Declining
OWNER TYPE:	Private	CONTACT:	Principal Heritage at Risk Adviser 0117 975 0700

#### PRIORITY (FOR BUILDINGS)

- A Immediate risk of further rapid deterioration or loss of fabric; no solution agreed.

  B Immediate risk of further rapid deterioration or loss of fabric; solution agreed but not yet implemented.
- C Slow decay; no solution agreed.
- D Slow decay; solution agreed but not yet implemented.
- E Under repair or in fair to good repair, but no user identified; or under threat of vacancy with no obvious new user (applicable only to buildings capable of beneficial use).
- F Repair scheme in progress and (where applicable) end use or user identified; functionally redundant buildings with new use agreed but not yet implemented.

SITE NAME:	Melangoose camp, Colan		
DESIGNATION:	Scheduled Monument (No.1004426)	CONDITION:	Generally unsatisfactory
			with major localised problems
PRINCIPAL VULNERABILITY:	Scrub/tree growth	TREND:	Declining
OWNER TYPE:	Private	CONTACT:	Principal Heritage at Risk Adviser 0117 975 0700
SITE NAME:	Round 300yds (270m) WSW of High Cross,	Constantine	
DESIGNATION:	Scheduled Monument (No.1004270)	CONDITION:	Extensive significant problems
PRINCIPAL VULNERABILITY:	Arable ploughing	TREND:	Declining
OWNER TYPE:	Private	CONTACT:	Principal Heritage at Risk Adviser 0117 975 0700
SITE NAME:	Killibury Castle later Prehistoric hillfort, Eglo	oshayle	
DESIGNATION:	Scheduled Monument (No.1010439)	CONDITION:	Extensive significant problems
PRINCIPAL VULNERABILITY:	Deterioration – in need of management	TREND:	Declining
OWNER TYPE:	Private	CONTACT:	Principal Heritage at Risk Adviser 0117 975 0700
SITE NAME:	Tregeare camp, Egloskerry		
DESIGNATION:	Scheduled Monument (No.1006711)	CONDITION:	Generally unsatisfactory
			with major localised problems
PRINCIPAL VULNERABILITY:	Scrub/tree growth	TREND:	Declining
OWNER TYPE:	Private	CONTACT:	Principal Heritage at Risk Adviser 0117 975 0700
SITE NAME:	Jewish and Congregationalist cemeteries at I	Ponsharden, Falm	outh
DESIGNATION:	Scheduled Monument (No.1020815)	CONDITION:	Generally unsatisfactory with major localised problems
PRINCIPAL VULNERABILITY:	Vandalism	TREND:	Declining
OWNER TYPE:	Private	CONTACT:	Principal Heritage at Risk Adviser 0117 975 0700
SITE NAME:	Round barrow I20m south east of Parkwood	d Hill, Feock	
DESIGNATION:	Scheduled Monument (No.1019087)	CONDITION:	Generally satisfactory but with significant localised problems
PRINCIPAL VULNERABILITY:	Arable ploughing	TREND:	Declining
OWNER TYPE:	Private	CONTACT:	Principal Heritage at Risk Adviser 0117 975 0700
SITE NAME:	Cliff castle west of Gunwalloe Church, Gunv	valloe	
DESIGNATION:	Scheduled Monument (No.1004265)	CONDITION:	Generally satisfactory
			but with significant localised problems
PRINCIPAL VULNERABILITY:	Coastal erosion	TREND:	Declining
OWNER TYPE:	Private	CONTACT:	Principal Heritage at Risk Adviser
			0117 975 0700

#### PRIORITY (FOR BUILDINGS)

- A Immediate risk of further rapid deterioration or loss of fabric; no solution agreed.

  B Immediate risk of further rapid deterioration or loss of fabric; solution agreed but not yet implemented.
- C Slow decay; no solution agreed.
- D Slow decay; solution agreed but not yet implemented.
- E Under repair or in fair to good repair, but no user identified; or under threat of vacancy with no obvious new user (applicable only to buildings capable of beneficial use).

SITE NAME:	Rectangular camp south west of Trevarnon Round, Gwinear-Gwithian		
DESIGNATION:	Scheduled Monument (No.1004468)	CONDITION:	Generally unsatisfactory with major localised problems
PRINCIPAL VULNERABILITY:	Arable ploughing	TREND:	Declining
OWNER TYPE:	Private	CONTACT:	Principal Heritage at Risk Adviser 0117 975 0700
SITE NAME:	Roseworthy Arsenic Works, 700m west of C	ornhill Farm, Gw	vinear-Gwithian
DESIGNATION:	Scheduled Monument (No.1021418)	CONDITION:	Generally unsatisfactory with major localised problems
PRINCIPAL VULNERABILITY:	Collapse	TREND:	Declining
OWNER TYPE:	Private	CONTACT:	Principal Heritage at Risk Adviser 0117 975 0700
SITE NAME:	Round near Lower Nanterrow, Gwinear-Gwi	thian	
DESIGNATION:	Scheduled Monument (No.1007303)	CONDITION:	Extensive significant problems
PRINCIPAL VULNERABILITY:	Arable ploughing	TREND:	Declining
OWNER TYPE:	Private	CONTACT:	Principal Heritage at Risk Adviser 0117 975 0700
SITE NAME:	Trevarnon Round, Gwithian, Gwinear-Gwithia	an	
DESIGNATION:	Scheduled Monument (No.1006696)	CONDITION:	Extensive significant problems
PRINCIPAL VULNERABILITY:	Arable ploughing	TREND:	Declining
OWNER TYPE:	Private	CONTACT:	Principal Heritage at Risk Adviser 0117 975 0700
SITE NAME:	Castle Kayle (earthwork), Phillack, Hayle		
DESIGNATION:	Scheduled Monument (No.1006688)	CONDITION:	Extensive significant problems
PRINCIPAL VULNERABILITY:	Permitted development	TREND:	Declining
OWNER TYPE:	Private	CONTACT:	Principal Heritage at Risk Adviser 0117 975 0700
SITE NAME:	'Headon Barrow' near Headon Cross, Jacobs	tow	
DESIGNATION:	Scheduled Monument (No.1005434)	CONDITION:	Generally unsatisfactory with major localised problems
PRINCIPAL VULNERABILITY:	Scrub/tree growth	TREND:	Declining
OWNER TYPE:	Private	CONTACT:	Principal Heritage at Risk Adviser 0117 975 0700
SITE NAME:	Round 200m north west of Penventinnie, Ke	nwyn	
DESIGNATION:	Scheduled Monument (No.1016063)	CONDITION:	Generally unsatisfactory with major localised problems
PRINCIPAL VULNERABILITY:	Extensive animal burrowing	TREND:	Declining
OWNER TYPE:	Private	CONTACT:	Principal Heritage at Risk Adviser 0117 975 0700
SITE NAME:	Camp north east of Northcott Park Quarry,	Kilkhampton	
DESIGNATION:	Scheduled Monument (No.1004382)	CONDITION:	Generally unsatisfactory with major localised problems
PRINCIPAL VULNERABILITY:	Plant growth	TREND:	Declining
OWNER TYPE:	Local authority	CONTACT:	Principal Heritage at Risk Adviser 0117 975 0700
PRIORITY (FOR BUILDINGS)	D. Slow decay solution agreed F. Renair scheme in	omaress NOT	ABBREVIATIONS F: CA Conservation Are

- PRIORITY (FOR BUILDINGS)

  A Immediate risk of further rapid deterioration or loss of fabric; no solution agreed.

  B Immediate risk of further rapid deterioration or loss of fabric; solution agreed but not yet implemented.
- C Slow decay; no solution agreed.
- D Slow decay; solution agreed but not yet implemented.
- E Under repair or in fair to good repair, but no user identified; or under threat of vacancy with no obvious new user (applicable only to buildings capable of beneficial use).
- F Repair scheme in progress and (where applicable) end use or user identified; functionally redundant buildings with new use agreed but not yet implemented.

#### NOTE: 2011 priority categories are given in brackets.

ABBRE CA LB LPA NP RPG SM UA WHS

SITE NAME: Group of four round barrows east of Bottaborough, Kilkhampton			
DESIGNATION:	Scheduled Monument (No.1004402)	CONDITION:	Generally satisfactory but with significant localised problems
PRINCIPAL VULNERABILITY:	Arable ploughing	TREND:	Stable
OWNER TYPE:	Private	CONTACT:	Principal Heritage at Risk Adviser 0117 975 0700
SITE NAME:	Five bowl barrows 480m and 510m north o	of Hendra Farm, La	adock
DESIGNATION:	Scheduled Monument (No.1019021)	CONDITION:	Generally satisfactory but with significant localised problems
PRINCIPAL VULNERABILITY:	Scrub/tree growth	TREND:	Stable
OWNER TYPE:	Private	CONTACT:	Principal Heritage at Risk Adviser 0117 975 0700
SITE NAME:	Round 390m south west of Trethurffe, Lado	ock	
DESIGNATION:	Scheduled Monument (No.1020797)	CONDITION:	Generally unsatisfactory with major localised problems
PRINCIPAL VULNERABILITY:	Arable ploughing	TREND:	Declining
OWNER TYPE:	Private	CONTACT:	Principal Heritage at Risk Adviser 0117 975 0700
SITE NAME:	Round and annexe 720m WSW of Tregear,	Ladock	
	<u> </u>		C
DESIGNATION:	Scheduled Monument (No.1020179)	CONDITION:	Generally unsatisfactory with major localised problems
PRINCIPAL VULNERABILITY:	Arable ploughing	TREND:	Declining
OWNER TYPE:	Private	CONTACT:	Principal Heritage at Risk Adviser 0117 975 0700
SITE NAME:	Neolithic settlement and hut circle on Helman Tor, Lanlivery		
DESIGNATION:	Scheduled Monument (No.1007306)	CONDITION:	Generally unsatisfactory with major localised problems
PRINCIPAL VULNERABILITY:	Scrub/tree growth	TREND:	Improving
OWNER TYPE:	Private	CONTACT:	Principal Heritage at Risk Adviser 0117 975 0700
SITE NAME:	Giants Hedge, Lerryn to Lanreath, Lanreath	1	
DESIGNATION:	Scheduled Monument (No.1006681)	CONDITION:	Generally satisfactory but with significant localised problems
PRINCIPAL VULNERABILITY:	Other	TREND:	Declining
OWNER TYPE:	Private	CONTACT:	Principal Heritage at Risk Adviser 0117 975 0700
SITE NAME:	Mabel Barrow, Lansallos		
DESIGNATION:	Scheduled Monument (No.1006683)	CONDITION:	Extensive significant problems
PRINCIPAL VULNERABILITY:	Arable ploughing	TREND:	Declining
OWNER TYPE:	Private	CONTACT:	Principal Heritage at Risk Adviser 0117 975 0700

- A Immediate risk of further rapid deterioration or loss of fabric; no solution agreed.

  B Immediate risk of further rapid deterioration or loss of fabric; solution agreed but not yet implemented.
- C Slow decay; no solution agreed.
- D Slow decay; solution agreed but not yet implemented.
- E Under repair or in fair to good repair, but no user identified; or under threat of vacancy with no obvious new user (applicable only to buildings capable of beneficial use).
- F Repair scheme in progress and (where applicable) end use or user identified; functionally redundant buildings with new use agreed but not yet implemented.

SITE NAME:	Earlier Prehistoric hillfort, two cairns, medi hut circles and transhumance huts on Stow			
DESIGNATION:	Scheduled Monument (No.1012352)	CONDITION:	Generally satisfactory	
			but with significant localised problems	
PRINCIPAL VULNERABILITY:	Plant growth	TREND:	Declining	
OWNER TYPE:	Private	CONTACT:	Principal Heritage at Risk Adviser 0117 975 0700	
SITE NAME:	Early medieval transhumance hut 740m we	st of Blackcoombe	e Farm, Linkinhorne	
DESIGNATION:	Scheduled Monument (No.1011899)	CONDITION:	Generally unsatisfactory with major localised problems	
PRINCIPAL VULNERABILITY:	Plant growth	TREND:	Declining	
OWNER TYPE:	Private	CONTACT:	Principal Heritage at Risk Adviser 0117 975 0700	
SITE NAME:	Medieval and post-medieval tin and copper on the middle and lower northern slopes or			
DESIGNATION:	Scheduled Monument (No.1020942)	CONDITION:	Generally satisfactory but with significant localised problems	
PRINCIPAL VULNERABILITY:	Plant growth	TREND:	Declining	
OWNER TYPE:	Private	CONTACT:	Principal Heritage at Risk Adviser 0117 975 0700	
SITE NAME:	Neolithic long cairn, Prehistoric regular and linear boundaries and medieval enclosure 6			
DESIGNATION:	Scheduled Monument (No.1010221)	CONDITION:	Generally unsatisfactory with major localised problems	
PRINCIPAL VULNERABILITY:	Plant growth	TREND:	Declining	
OWNER TYPE:	Private	CONTACT:	Principal Heritage at Risk Adviser 0117 975 0700	
SITE NAME:	Prehistoric funerary cist I.275km north west of Wardbrook Farm, Linkinhorne			
DESIGNATION:	Scheduled Monument (No.1012043)	CONDITION:	Generally unsatisfactory with major localised problems	
PRINCIPAL VULNERABILITY:	Flooding	TREND:	Declining	
OWNER TYPE:	Private	CONTACT:	Principal Heritage at Risk Adviser 0117 975 0700	
SITE NAME:	Prehistoric linear boundaries, cairn and enc	closure I.225km no	orth west of Wardbrook Farm, Linkinhorn	
DESIGNATION:	Scheduled Monument (No.1008982)	CONDITION:	Generally satisfactory but with significant localised problems	
PRINCIPAL VULNERABILITY:	Moderate stock erosion	TREND:	Declining	
OWNER TYPE:	Private	CONTACT:	Principal Heritage at Risk Adviser 0117 975 0700	
SITE NAME:	Prehistoric linear boundary and field syster 1.06km north west of Wardbrook Farm, Lir		ure and tin miners' caches	
DESIGNATION:	Scheduled Monument (No.1015975)	CONDITION:	Generally satisfactory but with significant localised problems	
PRINCIPAL VULNERABILITY:	Scrub/tree growth	TREND:	Declining	
OWNER TYPE:	Private	CONTACT:	Principal Heritage at Risk Adviser 0117 975 0700	

- A Immediate risk of further rapid deterioration or loss of fabric; no solution agreed.

  B Immediate risk of further rapid deterioration or loss of fabric; solution agreed but not yet implemented.
- C Slow decay; no solution agreed.
- D Slow decay; solution agreed but not yet implemented.
- E Under repair or in fair to good repair, but no user identified; or under threat of vacancy with no obvious new user (applicable only to buildings capable of beneficial use).
- F Repair scheme in progress and (where applicable) end use or user identified; functionally redundant buildings with new use agreed but not yet implemented.

SITE NAME:	Prehistoric round cairn on Caradon Hill, 310m west of Heather House, Linkinhorne				
DESIGNATION:	Scheduled Monument (No.1020939)	CONDITION:	Generally satisfactory		
			but with significant localised problems		
PRINCIPAL VULNERABILITY:	Plant growth	TREND:	Declining		
OWNER TYPE:	Private	CONTACT:	Principal Heritage at Risk Adviser 0117 975 0700		
SITE NAME:	Prehistoric unenclosed hut circle settlement incorporating a medieval tin miners' cache and medieval shelter 1.285km north west of Wardbrook Farm, Linkinhorne				
DESIGNATION:	Scheduled Monument (No.1008848)	CONDITION:	Generally satisfactory		
	,		but with minor localised problems		
PRINCIPAL VULNERABILITY:	Plant growth	TREND:	Stable		
OWNER TYPE:	Private	CONTACT:	Principal Heritage at Risk Adviser 0117 975 0700		
SITE NAME:	Round cairn 580m north west of Wardbro	ok Farm, Linkinho	rne		
DESIGNATION:	Scheduled Monument (No.1009737)	CONDITION:	Generally satisfactory but with minor localised problems		
PRINCIPAL VULNERABILITY:	Plant growth	TREND:	Improving		
OWNER TYPE:	Private	CONTACT:	Principal Heritage at Risk Adviser		
OVVINCIATITÉ.	Tivaco	CONTROL.	0117 975 0700		
SITE NAME:	Round cairn 775m north west of Wardbrook Farm, Linkinhorne				
DESIGNATION:	Scheduled Monument (No.1010308)	CONDITION:	Generally satisfactory		
525,6, 0, 11,0,11.	(1 (0) (0) (0)	COND.IIICH	but with minor localised problems		
PRINCIPAL VULNERABILITY:	Plant growth	TREND:	Declining		
OWNER TYPE:	Private	CONTACT:	Principal Heritage at Risk Adviser 0117 975 0700		
SITE NAME:	Round cairn with central cist on Bearah Co	ommon, I.106km n	orth of Wardbrook Farm. Linkinhorne		
DESIGNATION:	Scheduled Monument (No.1010411)	CONDITION:	Generally satisfactory		
	Plant grouth	TOTALD	but with significant localised problems Stable		
PRINCIPAL VULNERABILITY:  OWNER TYPE:	Plant growth Private	TREND: CONTACT:	Principal Heritage at Risk Adviser		
OWINER TIPE.	Tivace	CONTACT.	0117 975 0700		
SITE NAME:	Stone hut circle 8I2m north west of Ward	brook Farm, Linkir	nhorne		
DESIGNATION:	Scheduled Monument (No.1009739)	CONDITION:	Generally satisfactory		
			but with significant localised problems		
DDINICIDAL VILLA IEDA DE ETC	Plant growth	TREND:	Declining		
FRINCIPAL VULNERABILITY:		CONTACT:	Principal Heritage at Risk Adviser		
	Private		0117.075.0700		
PRINCIPAL VULNERABILITY:  OWNER TYPE:	Private		0117 975 0700		
	Private  Two adjacent transhumance huts on Carad	on Hill, 450m nor			
OWNER TYPE: SITE NAME:		on Hill, 450m nor			
OWNER TYPE:	Two adjacent transhumance huts on Carad		th of East Caradon Farm, Linkinhorne Generally unsatisfactory		
OWNER TYPE: SITE NAME: DESIGNATION:	Two adjacent transhumance huts on Caradon Scheduled Monument (No.1011900)	CONDITION:	th of East Caradon Farm, Linkinhorne  Generally unsatisfactory  with major localised problems		

- A Immediate risk of further rapid deterioration or loss of fabric; no solution agreed.

  B Immediate risk of further rapid deterioration or loss of fabric; solution agreed but not yet implemented.
- C Slow decay; no solution agreed.
- D Slow decay; solution agreed but not yet implemented.
- E Under repair or in fair to good repair, but no user identified; or under threat of vacancy with no obvious new user (applicable only to buildings capable of beneficial use).
- F Repair scheme in progress and (where applicable) end use or user identified; functionally redundant buildings with new use agreed but not yet implemented.

SITE NAME:	Stone cross in the garden of Pendean House	se, Liskeard	
DESIGNATION:	Scheduled Monument (No.1003046)	CONDITION:	Extensive significant problems
PRINCIPAL VULNERABILITY:	Other	TREND:	Declining
OWNER TYPE:	Private	CONTACT:	Principal Heritage at Risk Adviser 0117 975 0700
SITE NAME:	Round 450yds (405m) north west of Lowe	r Chellew Farm, L	udgvan
DESIGNATION:	Scheduled Monument (No.1004262)	CONDITION:	Extensive significant problems
PRINCIPAL VULNERABILITY:	Arable ploughing	TREND:	Declining
OWNER TYPE:	Private	CONTACT:	Principal Heritage at Risk Adviser 0117 975 0700
SITE NAME:	Trencrom Castle, Ludgvan		
DESIGNATION:	Scheduled Monument (No.1006721)	CONDITION:	Generally unsatisfactory with major localised problems
PRINCIPAL VULNERABILITY:	Scrub/tree growth	TREND:	Declining
OWNER TYPE:	Private	CONTACT:	Principal Heritage at Risk Adviser 0117 975 0700
SITE NAME:	Innis Downs earthwork, Luxulyan		
DESIGNATION:	Scheduled Monument (No.1006684)	CONDITION:	Generally satisfactory but with significant localised problems
PRINCIPAL VULNERABILITY:	Scrub/tree growth	TREND:	Declining
OWNER TYPE:	Private	CONTACT:	Principal Heritage at Risk Adviser 0117 975 0700
SITE NAME:	Ancient village and fields at Boswarva Carr	ı, Madron	
DESIGNATION:	Scheduled Monument (No.1004466)	CONDITION:	Generally unsatisfactory with major localised problems
PRINCIPAL VULNERABILITY:	Scrub/tree growth	TREND:	Declining
OWNER TYPE:	Private	CONTACT:	Principal Heritage at Risk Adviser 0117 975 0700
SITE NAME:	Barrow 800yds (730m) WNW of Boswens	Farm, Madron	
DESIGNATION:	Scheduled Monument (No.1004286)	CONDITION:	Generally satisfactory but with significant localised problems
PRINCIPAL VULNERABILITY:	Moderate visitor erosion	TREND:	Declining
OWNER TYPE:	Private	CONTACT:	Principal Heritage at Risk Adviser 0117 975 0700
SITE NAME:	Bosullow Trehyllys (hut circles), Madron		
DESIGNATION:	Scheduled Monument (No.1006697)	CONDITION:	Generally unsatisfactory with major localised problems
PRINCIPAL VULNERABILITY:	Scrub/tree growth	TREND:	Declining
OWNER TYPE:	Private	CONTACT:	Principal Heritage at Risk Adviser 0117 975 0700

- A Immediate risk of further rapid deterioration or loss of fabric; no solution agreed.

  B Immediate risk of further rapid deterioration or loss of fabric; solution agreed but not yet implemented.
- C Slow decay; no solution agreed.
- D Slow decay; solution agreed but not yet implemented.
- E Under repair or in fair to good repair, but no user identified; or under threat of vacancy with no obvious new user (applicable only to buildings capable of beneficial use).
- F Repair scheme in progress and (where applicable) end use or user identified; functionally redundant buildings with new use agreed but not yet implemented.

SITE NAME:	Chun Downs prehistoric landscape comple Chun Castle, and barrow 200yds (180m) so		
DESIGNATION:	Scheduled Monument (No.1007264)	CONDITION:	Generally unsatisfactory with major localised problems
PRINCIPAL VULNERABILITY:	Scrub/tree growth	TREND:	Declining
OWNER TYPE:	Private	CONTACT:	Principal Heritage at Risk Adviser 0117 975 0700
SITE NAME:	Courtyard house 200yds (I80m) NNE of T	ry Farm, Madron	
DESIGNATION:	Scheduled Monument (No.1004352)	CONDITION:	Generally unsatisfactory with major localised problems
PRINCIPAL VULNERABILITY:	Extensive stock erosion	TREND:	Declining
OWNER TYPE:	Private	CONTACT:	Principal Heritage at Risk Adviser 0117 975 0700
SITE NAME:	Courtyard house 300yds (270m) north west of Middle Carnaquidden, Madron		
DESIGNATION:	Scheduled Monument (No.1004353)	CONDITION:	Generally unsatisfactory with major localised problems
PRINCIPAL VULNERABILITY:	Scrub/tree growth	TREND:	Declining
OWNER TYPE:	Private	CONTACT:	Principal Heritage at Risk Adviser 0117 975 0700
SITE NAME:	Courtyard houses north east of Newmill, Madron		
DESIGNATION:	Scheduled Monument (No.1004356)	CONDITION:	Generally unsatisfactory with major localised problems
PRINCIPAL VULNERABILITY:	Scrub/tree growth	TREND:	Declining
OWNER TYPE:	Private	CONTACT:	Principal Heritage at Risk Adviser 0117 975 0700
SITE NAME:	Hut circles with associated field system 400yds (360m) south west of Little Higher Bosullow, Madro		
DESIGNATION:	Scheduled Monument (No.1004316)	CONDITION:	Generally unsatisfactory with major localised problems
PRINCIPAL VULNERABILITY:	Scrub/tree growth	TREND:	Declining
OWNER TYPE:	Private	CONTACT:	Principal Heritage at Risk Adviser 0117 975 0700
SITE NAME:	Round 300yds (270m) north east of Newn	nill, Madron	
DESIGNATION:	Scheduled Monument (No.1004627)	CONDITION:	Generally unsatisfactory with major localised problems
PRINCIPAL VULNERABILITY:	Scrub/tree growth	TREND:	Declining
OWNER TYPE:	Private	CONTACT:	Principal Heritage at Risk Adviser 0117 975 0700
SITE NAME:	Round barrow 530yds (480m) north west	of Nancothan Cot	tages, Madron
DESIGNATION:	Scheduled Monument (No.1004311)	CONDITION:	Extensive significant problems
PRINCIPAL VULNERABILITY:	Arable ploughing	TREND:	Declining
OWNER TYPE:	Private	CONTACT:	Principal Heritage at Risk Adviser 0117 975 0700

- A Immediate risk of further rapid deterioration or loss of fabric; no solution agreed.

  B Immediate risk of further rapid deterioration or loss of fabric; solution agreed but not yet implemented.
- C Slow decay; no solution agreed.
- D Slow decay; solution agreed but not yet implemented.
- E Under repair or in fair to good repair, but no user identified; or under threat of vacancy with no obvious new user (applicable only to buildings capable of beneficial use).
- F Repair scheme in progress and (where applicable) end use or user identified; functionally redundant buildings with new use agreed but not yet implemented.

	Settlement 450yds (400m) north west of Midd	lle Carnaquidd	en, Madron
DESIGNATION:	Scheduled Monument (No.1003100)	CONDITION:	Generally unsatisfactory with major localised problems
PRINCIPAL VULNERABILITY:	Scrub/tree growth	TREND:	Stable
OWNER TYPE:	Private	CONTACT:	Principal Heritage at Risk Adviser 0117 975 0700
	Cawsand Fort, Maker-with-Rame		
SITE NAME:	,		
DESIGNATION:	Scheduled Monument (No.1016102)	CONDITION:	Generally satisfactory but with significant localised problems
PRINCIPAL VULNERABILITY:	Development requiring planning permission	TREND:	Declining
OWNER TYPE:	Private	CONTACT:	Principal Heritage at Risk Adviser 0117 975 0700
SITE NAME:	Earthwork redoubts Nos. I, 2 and 3, Maker-wit	h-Rame	
DESIGNATION:	Scheduled Monument (No.1004254)	CONDITION:	Generally satisfactory
DDINICIDAL VILLA IEDA DI ITA	Development maujiring planning permission	TREATS	but with significant localised problems  Declining
PRINCIPAL VULNERABILITY:  OWNER TYPE:	Development requiring planning permission Private	TREND: CONTACT:	Principal Heritage at Risk Adviser
OTTINEIX I II E.	Tivaco	CONTACT.	0117 975 0700
SITE NAME:	Grenville Battery 550yds (500m) SSW of Make	er Farm, Maker	-with-Rame
DESIGNATION:	Scheduled Monument (No.1003114)	CONDITION:	Generally satisfactory
			but with significant localised problems
PRINCIPAL VULNERABILITY:	Development requiring planning permission	TREND:	Declining
OWNER TYPE:	Private	CONTACT:	Principal Heritage at Risk Adviser 0117 975 0700
SITE NAME:	Incomplete Palmerstonian fort 650yds (600m)	west of Forde	r, Maker-with-Rame
DESIGNATION:	Scheduled Monument (No.1007299)	CONDITION:	Generally satisfactory but with significant localised problems
PRINCIPAL VULNERABILITY:	Localised/limited stock erosion	TREND:	Declining
OWNER TYPE:	Private	CONTACT:	Principal Heritage at Risk Adviser 0117 975 0700
	Mount Edgcumbe round barrow, Maker-with-Rame		
SITE NAME:	Mount Edgcumbe round barrow, Maker-with-R	ame	
	Mount Edgcumbe round barrow, Maker-with-R Scheduled Monument (No.1004496)	condition:	Generally unsatisfactory with major localised problems
designation:	-		
SITE NAME:  DESIGNATION:  PRINCIPAL VULNERABILITY:  OWNER TYPE:	Scheduled Monument (No.1004496)	CONDITION:	with major localised problems
DESIGNATION: PRINCIPAL VULNERABILITY:	Scheduled Monument (No.1004496)  Extensive stock erosion	CONDITION:  TREND:  CONTACT:	with major localised problems  Declining  Principal Heritage at Risk Adviser  0117 975 0700
DESIGNATION: PRINCIPAL VULNERABILITY: OWNER TYPE:	Scheduled Monument (No.1004496)  Extensive stock erosion  Local authority	CONDITION:  TREND:  CONTACT:	with major localised problems  Declining  Principal Heritage at Risk Adviser  0117 975 0700  ker-with-Rame  Generally satisfactory
DESIGNATION:  PRINCIPAL VULNERABILITY:  DWNER TYPE:  SITE NAME:	Scheduled Monument (No.1004496)  Extensive stock erosion Local authority  No. 5 redoubt 450yds (410m) north west of M	CONDITION:  TREND: CONTACT:  aker Farm, Ma	with major localised problems Declining Principal Heritage at Risk Adviser 0117 975 0700  ker-with-Rame

- A Immediate risk of further rapid deterioration or loss of fabric; no solution agreed.

  B Immediate risk of further rapid deterioration or loss of fabric; solution agreed but not yet implemented.
- C Slow decay; no solution agreed.
- D Slow decay; solution agreed but not yet implemented.
- E Under repair or in fair to good repair, but no user identified; or under threat of vacancy with no obvious new user (applicable only to buildings capable of beneficial use).
- F Repair scheme in progress and (where applicable) end use or user identified; functionally redundant buildings with new use agreed but not yet implemented.

SITE NAME:	Mawgan Cross early Christian memorial stone	and wayside o	ross shaft, Mawgan-in-Meneage
designation:	Scheduled Monument (No.1010852)	CONDITION:	Generally satisfactory but with minor localised problems
PRINCIPAL VULNERABILITY:	Moderate vehicle damage/erosion	TREND:	Stable
OWNER TYPE:	Local authority	CONTACT:	Principal Heritage at Risk Adviser 0117 975 0700
SITE NAME:	Round barrow 500yds (460m) west of Trevass	ack, Mawgan-ir	n-Meneage
DESIGNATION:	Scheduled Monument (No.1004499)	CONDITION:	Generally unsatisfactory with major localised problems
PRINCIPAL VULNERABILITY:	Permitted development	TREND:	Declining
OWNER TYPE:	Private	CONTACT:	Principal Heritage at Risk Adviser 0117 975 0700
SITE NAME:	Hillfort at Blacketon Farm, Menheniot		
DESIGNATION:	Scheduled Monument (No.1007296)	CONDITION:	Generally satisfactory but with significant localised problems
PRINCIPAL VULNERABILITY:	Other	TREND:	Declining
OWNER TYPE:	Private	CONTACT:	Principal Heritage at Risk Adviser 0117 975 0700
SITE NAME:	Inswork Chapel, Millbrook		
DESIGNATION:	Scheduled Monument (No.1003095)	CONDITION:	Generally satisfactory but with significant localised problems
PRINCIPAL VULNERABILITY:	Development requiring planning permission	TREND:	Declining
OWNER TYPE:	Private	CONTACT:	Principal Heritage at Risk Adviser 0117 975 0700
SITE NAME:	Croftoe British village, Morvah		
DESIGNATION:	Scheduled Monument (No.1006740)	CONDITION:	Generally unsatisfactory with major localised problems
PRINCIPAL VULNERABILITY:	Scrub/tree growth	TREND:	Declining
OWNER TYPE:	Private	CONTACT:	Principal Heritage at Risk Adviser 0117 975 0700
SITE NAME:	Round barrow on Bin Down, Morval		
DESIGNATION:	Scheduled Monument (No.1006651)	CONDITION:	Generally satisfactory but with significant localised problems
PRINCIPAL VULNERABILITY:	Other	TREND:	Declining
OWNER TYPE:	Private	CONTACT:	Principal Heritage at Risk Adviser 0117 975 0700
SITE NAME:	Trevelgue promontory camp and two barrows	s, Newquay	
DESIGNATION:	Scheduled Monument (No.1006712)	CONDITION:	Generally satisfactory but with significant localised problems
PRINCIPAL VULNERABILITY:	Extensive visitor erosion	TREND:	Declining
OWNER TYPE:	Local authority	CONTACT:	Principal Heritage at Risk Adviser
			0117 975 0700

- A Immediate risk of further rapid deterioration or loss of fabric; no solution agreed.

  B Immediate risk of further rapid deterioration or loss of fabric; solution agreed but not yet implemented.
- C Slow decay; no solution agreed.
- D Slow decay; solution agreed but not yet implemented.
- E Under repair or in fair to good repair, but no user identified; or under threat of vacancy with no obvious new user (applicable only to buildings capable of beneficial use).
- F Repair scheme in progress and (where applicable) end use or user identified; functionally redundant buildings with new use agreed but not yet implemented.

SITE NAME:	Hut circle settlement 975m north east of Trewortha Farm, North Hill			
DESIGNATION:	Scheduled Monument (No.1009806)	CONDITION:	Generally unsatisfactory with major localised problems	
PRINCIPAL VULNERABILITY:	Scrub/tree growth	TREND:	Declining	
OWNER TYPE:	Private	CONTACT:	Principal Heritage at Risk Adviser 0117 975 0700	
ITE NAME:	Platform cairn 667m ENE of Trewortha Far	m, North Hill		
DESIGNATION:	Scheduled Monument (No.1017846)	CONDITION:	Generally unsatisfactory with major localised problems	
PRINCIPAL VULNERABILITY:	Scrub/tree growth	TREND:	Declining	
OWNER TYPE:	Private	CONTACT:	Principal Heritage at Risk Adviser 0117 975 0700	
SITE NAME:	Prehistoric co-axial and regular aggregate fi and adjacent hut circle settlements on Bast			
DESIGNATION:	Scheduled Monument (No.1011558)	CONDITION:	Generally unsatisfactory with major localised problems	
PRINCIPAL VULNERABILITY:	Scrub/tree growth	TREND:	Declining	
OWNER TYPE:	Private	CONTACT:	Principal Heritage at Risk Adviser 0117 975 0700	
SITE NAME:	Round cairn 1.175km WSW of East Castick	Farm, North Hill		
designation:	Scheduled Monument (No.1010412)	CONDITION:	Generally unsatisfactory with major localised problems	
PRINCIPAL VULNERABILITY:	Scrub/tree growth	TREND:	Declining	
OWNER TYPE:	Private	CONTACT:	Principal Heritage at Risk Adviser 0117 975 0700	
SITE NAME:	Round cairn 617m ENE of Trewortha Farm	, North Hill		
DESIGNATION:	Scheduled Monument (No.1009780)	CONDITION:	Generally unsatisfactory with major localised problems	
PRINCIPAL VULNERABILITY:	Scrub/tree growth	TREND:	Declining	
OWNER TYPE:	Private	CONTACT:	Principal Heritage at Risk Adviser 0117 975 0700	
SITE NAME:	Round cairn 800m WSW of Tolcarne Farm,	, North Hill		
DESIGNATION:	Scheduled Monument (No.1011507)	CONDITION:	Generally unsatisfactory with major localised problems	
PRINCIPAL VULNERABILITY:	Scrub/tree growth	TREND:	Declining	
OWNER TYPE:	Private	CONTACT:	Principal Heritage at Risk Adviser 0117 975 0700	
SITE NAME:	Round cairn 910m WSW of Tolcarne Farm,	North Hill		
DESIGNATION:	Scheduled Monument (No.1011508)	CONDITION:	Generally unsatisfactory with major localised problems	
PRINCIPAL VULNERABILITY:	Scrub/tree growth	TREND:	Declining	
OWNER TYPE:	Private	CONTACT:	Principal Heritage at Risk Adviser 0117 975 0700	

- A Immediate risk of further rapid deterioration or loss of fabric; no solution agreed.

  B Immediate risk of further rapid deterioration or loss of fabric; solution agreed but not yet implemented.
- C Slow decay; no solution agreed.
- D Slow decay; solution agreed but not yet implemented.
- E Under repair or in fair to good repair, but no user identified; or under threat of vacancy with no obvious new user (applicable only to buildings capable of beneficial use).
- F Repair scheme in progress and (where applicable) end use or user identified; functionally redundant buildings with new use agreed but not yet implemented.

# ABBREVIATIONS

SITE NAME:	Round cairn with central cist I.05km east o	f Trewortha Farm	, North Hill
DESIGNATION:	Scheduled Monument (No.1009735)	CONDITION:	Generally satisfactory but with significant localised problems
PRINCIPAL VULNERABILITY:	Scrub/tree growth	TREND:	Declining
OWNER TYPE:	Private	CONTACT:	Principal Heritage at Risk Adviser 0117 975 0700
SITE NAME:	Round cairn with central cist 970m ENE of	Trewortha Farm,	North Hill
DESIGNATION:	Scheduled Monument (No.1009734)	CONDITION:	Generally satisfactory but with significant localised problems
PRINCIPAL VULNERABILITY:	Scrub/tree growth	TREND:	Declining
OWNER TYPE:	Private	CONTACT:	Principal Heritage at Risk Adviser 0117 975 0700
SITE NAME:	Round cairn with double orthostatic kerb a	and cist 497m sou	th east of Trewortha Farm, North Hill
DESIGNATION:	Scheduled Monument (No.1009688)	CONDITION:	Generally satisfactory but with significant localised problems
PRINCIPAL VULNERABILITY:	Scrub/tree growth	TREND:	Declining
OWNER TYPE:	Private	CONTACT:	Principal Heritage at Risk Adviser 0117 975 0700
SITE NAME:	Stone hut circle I.225km WSW of East Castick Farm, North Hill		
DESIGNATION:	Scheduled Monument (No.1010414)	CONDITION:	Generally satisfactory
			but with significant localised problems
PRINCIPAL VULNERABILITY:	Scrub/tree growth	TREND:	Declining
OWNER TYPE:	Private	CONTACT:	Principal Heritage at Risk Adviser 0117 975 0700
SITE NAME:	Three adjoining Prehistoric linear boundaries on Bearah Tor, 687m south west of Nodmans Bowda Farm, North Hill		
DESIGNATION:	Scheduled Monument (No.1010220)	CONDITION:	Generally unsatisfactory with major localised problems
PRINCIPAL VULNERABILITY:	Scrub/tree growth	TREND:	Declining
OWNER TYPE:	Private	CONTACT:	Principal Heritage at Risk Adviser 0117 975 0700
SITE NAME:	Three stone hut circles 1.06km north east	of Trewortha Farn	n, North Hill
DESIGNATION:	Scheduled Monument (No.1009807)	CONDITION:	Generally unsatisfactory with major localised problems
PRINCIPAL VULNERABILITY:	Scrub/tree growth	TREND:	Declining
OWNER TYPE:	Private	CONTACT:	Principal Heritage at Risk Adviser 0117 975 0700
SITE NAME:	Two stone hut circles and adjacent Prehisto	oric boundary wall	1 575m west of West Berriow Farm, No
DESIGNATION:	Scheduled Monument (No.1010218)	CONDITION:	Generally unsatisfactory with major localised problems
PRINCIPAL VULNERABILITY:	Scrub/tree growth	TREND:	Declining
OWNER TYPE:	Private	CONTACT:	Principal Heritage at Risk Adviser 0117 975 0700

- A Immediate risk of further rapid deterioration or loss of fabric; no solution agreed.

  B Immediate risk of further rapid deterioration or loss of fabric; solution agreed but not yet implemented.
- C Slow decay; no solution agreed.
- D Slow decay; solution agreed but not yet implemented.
- E Under repair or in fair to good repair, but no user identified; or under threat of vacancy with no obvious new user (applicable only to buildings capable of beneficial use).
- F Repair scheme in progress and (where applicable) end use or user identified; functionally redundant buildings with new use agreed but not yet implemented.

SITE NAME:	Unenclosed hut circle settlement and adjace 800m SSE of Trewortha Farm, North Hill	ent Prehistoric lin	ear boundary	
DESIGNATION:	Scheduled Monument (No.1008958)	CONDITION:	Generally unsatisfactory with major localised problems	
PRINCIPAL VULNERABILITY:	Scrub/tree growth	TREND:	Declining	
OWNER TYPE:	Private	CONTACT:	Principal Heritage at Risk Adviser 0117 975 0700	
SITE NAME:	Unenclosed hut circle settlement with incor		re	
DESIGNATION:	Scheduled Monument (No.1008954)	CONDITION:	Generally unsatisfactory with major localised problems	
PRINCIPAL VULNERABILITY:	Scrub/tree growth	TREND:	Declining	
OWNER TYPE:	Private	CONTACT:	Principal Heritage at Risk Adviser 0117 975 0700	
SITE NAME:	Three barrows 550m ENE of Cansford, Otto	erham		
DESIGNATION:	Scheduled Monument (No.1005463)	CONDITION:	Generally satisfactory but with significant localised problems	
PRINCIPAL VULNERABILITY:	Plant growth	TREND:	Stable	
OWNER TYPE:	Private	CONTACT:	Principal Heritage at Risk Adviser 0117 975 0700	
SITE NAME:	Roundago, hut circle and field system on Castallack Carn, Paul			
DESIGNATION:	Scheduled Monument (No.1004654)	CONDITION:	Generally satisfactory but with significant localised problems	
PRINCIPAL VULNERABILITY:	Scrub/tree growth	TREND:	Stable	
OWNER TYPE:	Private	CONTACT:	Principal Heritage at Risk Adviser 0117 975 0700	
SITE NAME:	Bake Rings later prehistoric-Roman round v	vith attached enc	osure and outwork, Pelynt	
DESIGNATION:	Scheduled Monument (No.1017682)	CONDITION:	Extensive significant problems	
PRINCIPAL VULNERABILITY:	Arable ploughing	TREND:	Declining	
OWNER TYPE:	Private	CONTACT:	Principal Heritage at Risk Adviser 0117 975 0700	
SITE NAME:	Group of three round barrows north of Hendra, Pelynt			
DESIGNATION:	Scheduled Monument (No.1004621)	CONDITION:	Generally satisfactory but with significant localised problems	
PRINCIPAL VULNERABILITY:	Arable ploughing	TREND:	Declining	
OWNER TYPE:	Private	CONTACT:	Principal Heritage at Risk Adviser 0117 975 0700	
SITE NAME:	Hall Rings, Pelynt			
DESIGNATION:	Scheduled Monument (No.1006682)	CONDITION:	Extensive significant problems	
PRINCIPAL VULNERABILITY:	Arable ploughing	TREND:	Declining	
OWNER TYPE:	Private	CONTACT:	Principal Heritage at Risk Adviser 0117 975 0700	

- A Immediate risk of further rapid deterioration or loss of fabric; no solution agreed.

  B Immediate risk of further rapid deterioration or loss of fabric; solution agreed but not yet implemented.
- C Slow decay; no solution agreed.
- D Slow decay; solution agreed but not yet implemented.
- E Under repair or in fair to good repair, but no user identified; or under threat of vacancy with no obvious new user (applicable only to buildings capable of beneficial use).
- F Repair scheme in progress and (where applicable) end use or user identified; functionally redundant buildings with new use agreed but not yet implemented.

SITE NAME:	Ten barrows south of Wilton Mill, Pelynt		
DESIGNATION:	Scheduled Monument (No.1004465)	CONDITION:	Generally unsatisfactory
			with major localised problems
PRINCIPAL VULNERABILITY:	Arable ploughing	TREND:	Declining
OWNER TYPE:	Private	CONTACT:	Principal Heritage at Risk Adviser 0117 975 0700
SITE NAME:	St Piran's Oratory and associated early medi	eval cemetery, P	erranzabuloe
DESIGNATION:	Scheduled Monument (No.1018955)	CONDITION:	Generally unsatisfactory with major localised problems
PRINCIPAL VULNERABILITY:	Flooding	TREND:	Declining
OWNER TYPE:	Local authority	CONTACT:	Principal Heritage at Risk Adviser 0117 975 0700
SITE NAME:	Clapper Bridge, Quethiock		
DESIGNATION:	Scheduled Monument (No.1004482)	CONDITION:	Generally satisfactory but with significant localised problems
PRINCIPAL VULNERABILITY:	Extensive vehicle damage/erosion	TREND:	Declining
OWNER TYPE:	Local authority	CONTACT:	Principal Heritage at Risk Adviser 0117 975 0700
SITE NAME:	The Tolgus arsenic works 80m south east of	East Tolgus Hou	se, Redruth
DESIGNATION:	Scheduled Monument (No.1021240)	CONDITION:	Generally unsatisfactory with major localised problems
PRINCIPAL VULNERABILITY:	Other	TREND:	Declining
OWNER TYPE:	Private	CONTACT:	Principal Heritage at Risk Adviser 0117 975 0700
SITE NAME:	D-Day landing craft maintenance site, I70m r	orth of Saltash l	Pier, Saltash
DESIGNATION:	Scheduled Monument (No.1020053)	CONDITION:	Generally satisfactory but with significant localised problems
PRINCIPAL VULNERABILITY:	Moderate visitor erosion	TREND:	Declining
OWNER TYPE:	Local authority	CONTACT:	Principal Heritage at Risk Adviser 0117 975 0700
SITE NAME:	Field system on Boswens Common, Sancreed	i	
DESIGNATION:	Scheduled Monument (No.1007268)	CONDITION:	Generally unsatisfactory with major localised problems
PRINCIPAL VULNERABILITY:	Scrub/tree growth	TREND:	Declining
OWNER TYPE:	Private	CONTACT:	Principal Heritage at Risk Adviser 0117 975 0700
SITE NAME:	Goldherring British village, Sancreed		
DESIGNATION:	Scheduled Monument (No.1004651)	CONDITION:	Extensive significant problems
PRINCIPAL VULNERABILITY:	Scrub/tree growth	TREND:	Improving
OWNER TYPE:	Private	CONTACT:	Principal Heritage at Risk Adviser 0117 975 0700

- A Immediate risk of further rapid deterioration or loss of fabric; no solution agreed.

  B Immediate risk of further rapid deterioration or loss of fabric; solution agreed but not yet implemented.
- C Slow decay; no solution agreed.
- D Slow decay; solution agreed but not yet implemented.
- E Under repair or in fair to good repair, but no user identified; or under threat of vacancy with no obvious new user (applicable only to buildings capable of beneficial use).
- F Repair scheme in progress and (where applicable) end use or user identified; functionally redundant buildings with new use agreed but not yet implemented.

Scheduled Monument (No.1003072) constros. Generally unsatisfactory with major localised problems stable coveres in the private growth transport of the problems stable.  Bolster Bank, St Agnes  DESONATION  Bolster Bank, St Agnes  DESONATION  Scheduled Monument (No.1016444) control  Arabie clipping transport stable with minor localised problems stable.  Private Control  Private Control  Private Control  Private Control  Private Control  Private Control  Wheal Kitty 20th century tin processing works, St Agnes  Desonations  Scheduled Monument (No.1021164) control  Private Control  Private Control  Deterioration – in need of management rand  Private Control  Private	SITE NAME:	Hut circle north of Botrea, Sancreed		
Serulative growth Read Stable Private Corrust: Principal Heritage at Risk Adviser 0117 975 0700  Bolscowtron Scheduled Monument (No.1016444) COHOMON Generally satisfactory but with minor localised problems Private Private Control Private Private Private Private Private Control Private	DESIGNATION:	Scheduled Monument (No.1003072)	CONDITION:	the state of the s
Bolster Bank, St Agnes  Balanterian  Scheduled Monument (No.1016444)  Description  Arable clipping  TREND  Stable  Description  Private  Wheal Kitty 20th century tin processing works, St Agnes  Stable  Description  Wheal Kitty 20th century tin processing works, St Agnes  Description  Scheduled Monument (No.1021164)  Description  Scheduled Monument (No.1021164)  Description  Description  Description  Scheduled Monument (No.1021164)  Description  Description  Private  Description  Description  Private  Description  Private  Promontory fort and Civil War battery, Little Dennis Head, St Anthony-in-Meneage  Description  Description  Scheduled Monument (No.1004431)  Description  Description  Scheduled Monument (No.1004391)  Description  Des	PRINCIPAL VULNERABILITY:	Scrub/tree growth	TREND:	
Scheduled Monument (No.1016444)  Scheduled Monument (No.1016444)  Scheduled Monument (No.1016444)  Stable  Private  Private  Wheal Kitty 20th century tin processing works, St Agnes  Scheduled Monument (No.1021164)  Scheduled Monument (No.1004181)  Scheduled Monument (No.1004431)  Scheduled Monument (No.1004391)  Scheduled Monume	OWNER TYPE:		CONTACT:	
but with minor localised problems Stable Private  Wheal Kitty 20th century tin processing works, St Agnes  Scheduled Monument (No.1021164)  Deterioration — in need of management Private  Private  Private  Private  Private  Deterioration — in need of management Private  Private  Private  Promontory fort and Civil War battery, Little Dennis Head, St Anthony-in-Meneage Scheduled Monument (No.100431)  Scheduled Monument (No.1004391)  Schedul	SITE NAME:	Bolster Bank, St Agnes		
Private Vheal Kitty 20th century tin processing works, St Agnes  Steeduled Monument (No.1021164) CONDITION  Steeduled Monument (No.1004131) CONDITION  Steeduled Monument (No.10041311) CONDITION  Steeduled Monument (No.1004131) CONDITION  St	DESIGNATION:	Scheduled Monument (No.1016444)	CONDITION:	
Description of the private of the processing works, St Agnes  Set NAME: Wheal Kitty 20th century tin processing works, St Agnes  Description of the processing works and the processing works and the processing works and the processing works and south of Roughtor, St Agnessing at Risk Adviser on the middle and lower slopes west and south of Roughtor, St Breward  Description of Rough	PRINCIPAL VULNERABILITY:	Arable clipping	TREND:	
Scheduled Monument (No.1021164)  Scheduled Monument (No.1021164)  Deterioration — in need of management  TRINDID  Detering Heritage at Risk Adviser  OWNRITTIFE  Private  Promontory fort and Civil War battery, Little Dennis Head, St. Anthony-in-Meneage  DESCRIPTION  Scheduled Monument (No.1004431)  Scheduled Monument (No.1004431)  Scheduled Monument (No.1004431)  SCHUBATTIFE  Private  Deterioration  Scheduled Monument (No.1004431)  SCHUBATTIFE  Private  Deterioration  Scheduled Monument (No.1004431)  Deterioration  Deterioration  Deterioration  Scheduled Monument (No.1004431)  SCHUBATTIFE  DESCRIPTION  DETERMINENTIFE  Black Head promontory fort, St Austell Bay  DESCRIPTION  Scheduled Monument (No.1004391)  CONDITION  Scheduled Monument (No.1004391)  Scheduled Monument (No.1004391)  Scheduled Monument (No.1004391)  DESCRIPTION  SCHUBATTIFE  Private  Description  Scheduled Monument (No.1004391)  Description  D	OWNER TYPE:	· · · -	CONTACT:	
With major localised problems Deterioration — in need of management Deterioration — in need of the set of the principal Heritage at Risk Adviser Deterioration — in need of management in need to near principal Heritage at Risk Adviser Deterioration — in need of management in need to near principal Heritage at Risk Adviser On NERTORE Deterioration — in need of management in need to near principal Heritage at Risk Adviser On NERTORE Deterioration — in need of management in need to near principal Heritage at Risk Adviser On NERTORE Deterioration — in need of management in need to near principal Heritage at Risk Adviser On NERTORE Deterioration — in need of management in need to need the need t	SITE NAME:	Wheal Kitty 20th century tin processing wo	orks, St Agnes	
Private Private CONTACT: Principal Heritage at Risk Adviser 0117 975 0700  STEINAMIE: Promontory fort and Civil War battery, Little Dennis Head, St Anthony-in-Meneage DESIGNATION: Scheduled Monument (No.1004431) CONDITION: Generally unsatisfactory with major localised problems Private CONTACT: Principal Heritage at Risk Adviser 0117 975 0700  STEINAMIE: Black Head promontory fort, St Austell Bay  DESIGNATION: Scrub/tree growth TRIND: Stable  Private CONTACT: Principal Heritage at Risk Adviser 0117 975 0700  STEINAMIE: Private Private CONTACT: Principal Heritage at Risk Adviser 0117 975 0700  STEINAMIE: Private CONTACT: Principal Heritage at Risk Adviser 0117 975 0700  STEINAMIE: Designation: Scrub/tree growth TRIND: Stable CONTACT: Principal Heritage at Risk Adviser 0117 975 0700  STEINAMIE: Designation: Scrub/tree growth TRIND: Generally unsatisfactory with major localised problems Private CONTACT: Principal Heritage at Risk Adviser 0117 975 0700  STEINAMIE: Designation: Scrub/tree growth TRIND: Improving Private Private CONTACT: Principal Heritage at Risk Adviser 0117 975 0700  STEINAMIE: Private CONTACT: Principal Heritage at Risk Adviser 0117 975 0700  STEINAMIE: Private CONTACT: Principal Heritage at Risk Adviser 0117 975 0700  STEINAMIE: Private CONTACT: Principal Heritage at Risk Adviser 0117 975 0700  STEINAMIE: Private CONTACT: Principal Heritage at Risk Adviser 0117 975 0700  STEINAMIE: Private CONTACT: Principal Heritage at Risk Adviser 0117 975 0700  STEINAMIE: Private CONTACT: Principal Heritage at Risk Adviser 0117 975 0700  STEINAMIE: Private CONTACT: Principal Heritage at Risk Adviser 0117 975 0700  STEINAMIE: Private CONTACT: Principal Heritage at Risk Adviser 0117 975 0700	DESIGNATION:	Scheduled Monument (No.1021164)	CONDITION:	
STEENAME Promontory fort and Civil War battery, Little Dennis Head, St Anthony-in-Meneage  DESIGNATION: Scheduled Monument (No.1004431) CONDITION: Generally unsatisfactory with major localised problems  PRINCIPAL WULNERABUTY: Scrub/tree growth TREND: Declining  OWNER TYPE: Private CONTACT: Principal Heritage at Risk Adviser  0117 975 0700  STEENAME: Black Head promontory fort, St Austell Bay  Scheduled Monument (No.1004391) CONDITION: Generally unsatisfactory with major localised problems  PRINCIPAL WULNERABUTY: Scrub/tree growth TREND: Stable  OWNERTYPE: Private CONTACT: Principal Heritage at Risk Adviser  0117 975 0700  STEENAME: Described Village of Garrow, St Breward  DESCRIATION: Scheduled Monument (No.1021445) CONDITION: Generally unsatisfactory with major localised problems  PRINCIPAL WULNERABUTY: Scrub/tree growth TREND: Improving  OWNERTYPE: Private CONTACT: Principal Heritage at Risk Adviser  0117 975 0700  STEENAME: Described Village of Garrow, St Breward  DESCRIATION: Scrub/tree growth TREND: Improving  OWNERTYPE: Private CONTACT: Principal Heritage at Risk Adviser  0117 975 0700  STEENAME: Prehistoric to post-medieval settlement, and religious and funerary remains on the middle and lower slopes west and south of Roughtor, St Breward  DESCRIATION: Scheduled Monument (No.1019172) CONDITION: Generally satisfactory but with significant localised problems  PRINCIPAL WULNERABUTY: Scrub/tree growth TREND: Declining  OWNERTYPE: Private CONTACT: Principal Heritage at Risk Adviser	PRINCIPAL VULNERABILITY:	Deterioration – in need of management	TREND:	9
Scheduled Monument (No.1004431)  Scheduled Monument (No.1004431)  Scheduled Monument (No.1004431)  Scrub/tree growth  TREND:  Declining  Declining  Declining  Devinate  Private  Private  Black Head promontory fort, St Austell Bay  Description:  Scheduled Monument (No.1004391)  Stable  Description:  Scheduled Monument (No.1004391)  Scheduled Monument (No.1004391	OWNER TYPE:	Private	CONTACT:	
With major localised problems  Private Private CONTACT: Principal Heritage at Risk Adviser 0117 975 0700  STEINAME: Black Head promontory fort, St Austell Bay  Scheduled Monument (No.1004391) CONDITION: Generally unsatisfactory with major localised problems  Private Private CONTACT: Principal Heritage at Risk Adviser 0117 975 0700  STEINAME: Deserted village of Garrow, St Breward  Deserted village of Garrow, St Breward  Scheduled Monument (No.1021445) CONDITION: Generally unsatisfactory with major localised problems  Private Deserted village of Garrow, St Breward  Scheduled Monument (No.1021445) CONDITION: Generally unsatisfactory with major localised problems  Private Private Private CONTACT: Principal Heritage at Risk Adviser 0117 975 0700  Private Private CONTACT: Principal Heritage at Risk Adviser 0117 975 0700  STEINAME: Private CONTACT: Principal Heritage at Risk Adviser 0117 975 0700  STEINAME: Private CONTACT: Principal Heritage at Risk Adviser 0117 975 0700  STEINAME: Private CONTACT: Principal Heritage at Risk Adviser 0117 975 0700  STEINAME: Private Private CONTACT: Principal Heritage at Risk Adviser 0117 975 0700  STEINAME: Private Priv	SITE NAME:	Promontory fort and Civil War battery, Little Dennis Head, St Anthony-in-Meneage		
PRINCIPAL VULNERABILITY:  Scrub/tree growth Private  Black Head promontory fort, St Austell Bay  DESIGNATION:  Scheduled Monument (No.1004391)  CONTACT: Principal Heritage at Risk Adviser O117 975 0700  STENAME:  Black Head promontory fort, St Austell Bay  DESIGNATION: Scheduled Monument (No.1004391)  CONDITION: Stable Private  Private  Private  Designation:  Designation: Scrub/tree growth  TREND: DESIGNATION: Scheduled Monument (No.1021445)  DESIGNATION: Scheduled Monument (No.1021445)  DESIGNATION: Scheduled Monument (No.1021445)  DESIGNATION: Scrub/tree growth  TREND: Improving OWNERTYPE  Private  Private	DESIGNATION:	Scheduled Monument (No.1004431)	CONDITION:	Generally unsatisfactory
Private CONTACT: Principal Heritage at Risk Adviser 0117 975 0700  Black Head promontory fort, St Austell Bay  DESIGNATION: Scheduled Monument (No.1004391) CONDITION: Generally unsatisfactory with major localised problems  Private Private CONTACT: Principal Heritage at Risk Adviser 0117 975 0700  BITE NAME: Deserted village of Garrow, St Breward  DESIGNATION: Scheduled Monument (No.1021445) CONDITION: Generally unsatisfactory with major localised problems  PRINCIPAL VULNERABILITY: Scrub/tree growth TREND: Improving  DESIGNATION: Scrub/tree growth TREND: Improving  DOWNER TYPE: Private CONTACT: Principal Heritage at Risk Adviser 0117 975 0700  BITE NAME: Private CONTACT: Principal Heritage at Risk Adviser 0117 975 0700  BITE NAME: Private CONTACT: Principal Heritage at Risk Adviser 0117 975 0700  BITE NAME: Private CONDITION: Generally satisfactory but with significant localised problems  DESIGNATION: Scheduled Monument (No.1019172) CONDITION: Generally satisfactory but with significant localised problems  PRINCIPAL VULNERABILITY: Scrub/tree growth TREND: Declining  DOWNER TYPE: Private CONTACT: Principal Heritage at Risk Adviser				with major localised problems
Black Head promontory fort, St Austell Bay  Scheduled Monument (No.1004391)  Stable  CONTACT: Principal Heritage at Risk Adviser 0117 975 0700  STENAME: Deserted village of Garrow, St Breward  Scheduled Monument (No.1021445)  Scheduled Monument (No.1021445)  Scheduled Monument (No.1021445)  Scheduled Monument (No.1019172)  STENAME: Prehistoric to post-medieval settlement, and religious and funerary remains on the middle and lower slopes west and south of Roughtor, St Breward  Scheduled Monument (No.1019172)  Scheduled Monu	PRINCIPAL VULNERABILITY:	Scrub/tree growth	TREND:	
DESIGNATION:  Scheduled Monument (No.1004391)  CONDITION: Generally unsatisfactory with major localised problems  PRINCIPAL VULNERABILITY: Scrub/tree growth  TREND: Stable  CONTACT: Principal Heritage at Risk Adviser 0117 975 0700  SITE NAME: Designation: Scheduled Monument (No.1021445)  CONDITION: Generally unsatisfactory with major localised problems  PRINCIPAL VULNERABILITY: Scrub/tree growth TREND: Improving OWNER TYPE: Private CONTACT: Principal Heritage at Risk Adviser 0117 975 0700  SITE NAME: Designation: Scheduled Monument (No.1019172)  CONDITION: Generally unsatisfactory with major localised problems  Improving OWNER TYPE: Private CONTACT: Principal Heritage at Risk Adviser  CONDITION: Generally satisfactory but with significant localised problems  PRINCIPAL VULNERABILITY: Scrub/tree growth TREND: Declining OWNER TYPE: Private CONTACT: Principal Heritage at Risk Adviser	OWNER TYPE:	Private	CONTACT:	,
With major localised problems  Scrub/tree growth  TREND: Stable  CONTACT: Principal Heritage at Risk Adviser 0117 975 0700  SITE NAME: Deserted village of Garrow, St Breward  DESIGNATION: Scheduled Monument (No.1021445)  DESIGNATION: Scrub/tree growth  TREND: Generally unsatisfactory with major localised problems  PRINCIPAL VULNERABILITY: Scrub/tree growth  TREND: Improving  OWNERTYPE: Private  CONTACT: Principal Heritage at Risk Adviser 0117 975 0700  SITE NAME: Prehistoric to post-medieval settlement, and religious and funerary remains on the middle and lower slopes west and south of Roughtor, St Breward  DESIGNATION: Scheduled Monument (No.1019172)  CONDITION: Generally satisfactory but with significant localised problems  PRINCIPAL VULNERABILITY: Scrub/tree growth  TREND: Declining  OWNERTYPE: Private  ONTACT: Principal Heritage at Risk Adviser	SITE NAME:	Black Head promontory fort, St Austell Bay		
Deserted village of Garrow, St Breward  Scheduled Monument (No.1021445)  Scheduled Monument (No.1021445)  Scrub/tree growth  Private  Private  Prehistoric to post-medieval settlement, and religious and funerary remains on the middle and lower slopes west and south of Roughtor, St Breward  Designation:  Scheduled Monument (No.1019172)  Scrub/tree growth  TREND:  Prehistoric to post-medieval settlement, and religious and funerary remains on the middle and lower slopes west and south of Roughtor, St Breward  Designation:  Scheduled Monument (No.1019172)  Scheduled Monument (No.1019172)  CONDITION:  Generally unsatisfactory principal Heritage at Risk Adviser  0117 975 0700  SITE NAME:  Prehistoric to post-medieval settlement, and religious and funerary remains on the middle and lower slopes west and south of Roughtor, St Breward  Designation:  Scheduled Monument (No.1019172)  CONDITION:  Generally satisfactory but with significant localised problems  PRINCIPAL VULNERABILITY:  Scrub/tree growth  TREND:  Declining  OWNER TYPE:  Private	DESIGNATION:	Scheduled Monument (No.1004391)	CONDITION:	
Described village of Garrow, St Breward  Designation:  Scheduled Monument (No.1021445)  Designation:  Scrub/tree growth  Private  Private  Private  Prehistoric to post-medieval settlement, and religious and funerary remains on the middle and lower slopes west and south of Roughtor, St Breward  Designation:  Scheduled Monument (No.1019172)  Designation:  Scrub/tree growth  TREND:  Generally unsatisfactory with major localised problems  Improving  CONTACT:  Principal Heritage at Risk Adviser  0117 975 0700  STE NAME:  Prehistoric to post-medieval settlement, and religious and funerary remains on the middle and lower slopes west and south of Roughtor, St Breward  Designation:  Scheduled Monument (No.1019172)  CONDITION:  Generally satisfactory but with significant localised problems  PRINCIPAL VULNERABILITY:  Scrub/tree growth  TREND:  Declining  OWNER TYPE:  Private	PRINCIPAL VULNERABILITY:	Scrub/tree growth	TREND:	Stable
DESIGNATION:  Scheduled Monument (No.1021445)  Scrub/tree growth  Private  Private  Prehistoric to post-medieval settlement, and religious and funerary remains on the middle and lower slopes west and south of Roughtor, St Breward  DESIGNATION:  Scheduled Monument (No.1019172)  Scheduled Monument (No.1019172)  Scheduled Monument (No.1019172)  Scheduled Monument (No.1019172)  Scrub/tree growth  TREND:  Declining  OWNER TYPE:  Private  Generally unsatisfactory with major localised problems  Principal Heritage at Risk Adviser  O117 975 0700  Generally satisfactory but with significant localised problems  PRINCIPAL VULNERABILITY:  Scrub/tree growth  TREND:  Declining  OWNER TYPE:  Principal Heritage at Risk Adviser	OWNER TYPE:	Private	CONTACT:	
with major localised problems  PRINCIPAL VULNERABILITY: Scrub/tree growth TREND: Improving OWNERTYPE: Private CONTACT: Principal Heritage at Risk Adviser 0117 975 0700  Prehistoric to post-medieval settlement, and religious and funerary remains on the middle and lower slopes west and south of Roughtor, St Breward  DESIGNATION: Scheduled Monument (No.1019172) CONDITION: Generally satisfactory but with significant localised problems  PRINCIPAL VULNERABILITY: Scrub/tree growth TREND: Declining  OWNER TYPE: Private CONTACT: Principal Heritage at Risk Adviser	SITE NAME:	Deserted village of Garrow, St Breward		
Private  Private  Private  CONTACT:  Principal Heritage at Risk Adviser 0117 975 0700  Prehistoric to post-medieval settlement, and religious and funerary remains on the middle and lower slopes west and south of Roughtor, St Breward  DESIGNATION:  Scheduled Monument (No.1019172)  CONDITION:  Generally satisfactory but with significant localised problems PRINCIPAL VULNERABILITY:  Scrub/tree growth  TREND:  Declining  OWNER TYPE:  Private  CONTACT:  Principal Heritage at Risk Adviser	DESIGNATION:	Scheduled Monument (No.1021445)	CONDITION:	
Prehistoric to post-medieval settlement, and religious and funerary remains on the middle and lower slopes west and south of Roughtor, St Breward  DESIGNATION: Scheduled Monument (No.1019172) CONDITION: Generally satisfactory but with significant localised problems  PRINCIPAL VULNERABILITY: Scrub/tree growth TREND: Declining  OWNER TYPE: Private CONTACT: Principal Heritage at Risk Adviser	PRINCIPAL VULNERABILITY:	Scrub/tree growth	TREND:	
on the middle and lower slopes west and south of Roughtor, St Breward  DESIGNATION: Scheduled Monument (No.1019172) CONDITION: Generally satisfactory but with significant localised problems  PRINCIPAL VULNERABILITY: Scrub/tree growth TREND: Declining  Declining  OWNER TYPE: Private CONTACT: Principal Heritage at Risk Adviser	OWNER TYPE:	Private	CONTACT:	
but with significant localised problems PRINCIPAL VULNERABILITY: Scrub/tree growth TREND: Declining OWNER TYPE: Private CONTACT: Principal Heritage at Risk Adviser	SITE NAME:			
OWNERTYPE: Private CONTACT: Principal Heritage at Risk Adviser	DESIGNATION:	Scheduled Monument (No.1019172)	CONDITION:	but with significant localised problems
	PRINCIPAL VULNERABILITY:	Scrub/tree growth	TREND:	Declining
	OWNER TYPE:	Private	CONTACT:	

- A Immediate risk of further rapid deterioration or loss of fabric; no solution agreed.

  B Immediate risk of further rapid deterioration or loss of fabric; solution agreed but not yet implemented.
- C Slow decay; no solution agreed.
- D Slow decay; solution agreed but not yet implemented.
- E Under repair or in fair to good repair, but no user identified; or under threat of vacancy with no obvious new user (applicable only to buildings capable of beneficial use).
- F Repair scheme in progress and (where applicable) end use or user identified; functionally redundant buildings with new use agreed but not yet implemented.

SITE NAME:	Stannon Stone Circle, prehistoric field syst linear boundaries and medieval building no		
DESIGNATION:	Scheduled Monument (No.1007764)	CONDITION:	Generally satisfactory
			but with significant localised problems
PRINCIPAL VULNERABILITY:	Scrub/tree growth	TREND:	Declining
OWNER TYPE:	Private	CONTACT:	Principal Heritage at Risk Adviser 0117 975 0700
SITE NAME:	Stone circle on Emblance Common, St Bre	ward	
DESIGNATION:	Scheduled Monument (No.1004459)	CONDITION:	Generally satisfactory but with significant localised problems
PRINCIPAL VULNERABILITY:	Extensive stock erosion	TREND:	Stable
OWNER TYPE:	Private	CONTACT:	Principal Heritage at Risk Adviser 0117 975 0700
SITE NAME:	Camp 900yds (820m) south east of St Bury	yan village, St Bury	an
DESIGNATION:	Scheduled Monument (No.1004483)	CONDITION:	Extensive significant problems
PRINCIPAL VULNERABILITY:	Arable ploughing	TREND:	Declining
OWNER TYPE:	Private	CONTACT:	Principal Heritage at Risk Adviser 0117 975 0700
SITE NAME:	Round barrow 200yds (I80m) north of the Merry Maidens, St Buryan		
DESIGNATION:	Scheduled Monument (No.1004358)	CONDITION:	Generally unsatisfactory with major localised problems
PRINCIPAL VULNERABILITY: OWNER TYPE:	Scrub/tree growth Private	TREND: CONTACT:	Declining Principal Heritage at Risk Adviser 0117 975 0700
SITE NAME:	Earlier Prehistoric hillfort, adjacent round of and tor cairn on Tregarrick Tor, St Cleer	cairn with incorpo	rated shelter,
DESIGNATION:	Scheduled Monument (No.1009698)	CONDITION:	Generally satisfactory but with significant localised problems
PRINCIPAL VULNERABILITY:	Plant growth	TREND:	Improving
OWNER TYPE:	Private	CONTACT:	Principal Heritage at Risk Adviser 0117 975 0700
SITE NAME:	Embanked platform cairn with central mou	nd 375m north w	est of Trewalla Farm, St Cleer
DESIGNATION:	Scheduled Monument (No.1015976)	CONDITION:	Generally satisfactory but with minor localised problems
PRINCIPAL VULNERABILITY:	Scrub/tree growth	TREND:	Declining
OWNER TYPE:	Private	CONTACT:	Principal Heritage at Risk Adviser 0117 975 0700
SITE NAME:	Kerbed platform cairn with kerbed central	mound and outer	bank 600m east of Trewalla Farm, St Cler
DESIGNATION:	Scheduled Monument (No.1010323)	CONDITION:	Generally satisfactory but with significant localised problems
PRINCIPAL VULNERABILITY:	Vandalism	TREND:	Stable
OWNER TYPE:	Private	CONTACT:	Principal Heritage at Risk Adviser 0117 975 0700

- A Immediate risk of further rapid deterioration or loss of fabric; no solution agreed.

  B Immediate risk of further rapid deterioration or loss of fabric; solution agreed but not yet implemented.
- C Slow decay; no solution agreed.
- D Slow decay; solution agreed but not yet implemented.
- E Under repair or in fair to good repair, but no user identified; or under threat of vacancy with no obvious new user (applicable only to buildings capable of beneficial use).
- F Repair scheme in progress and (where applicable) end use or user identified; functionally redundant buildings with new use agreed but not yet implemented.

SITE NAME:	Platform cairn with central mound 760m ESE of Lambadla Farm, St Cleer				
DESIGNATION:	Scheduled Monument (No.1010327)	CONDITION:	Generally satisfactory but with significant localised problems		
PRINCIPAL VULNERABILITY:	Plant growth	TREND:	Stable		
OWNER TYPE:	Private	CONTACT:	Principal Heritage at Risk Adviser 0117 975 0700		
SITE NAME:	Platform cairn with central mound 900m E	SE of Lambadla Fa	rm, St Cleer		
designation:	Scheduled Monument (No.1010328)	CONDITION:	Generally satisfactory		
			but with minor localised problems		
PRINCIPAL VULNERABILITY:	Plant growth	TREND:	Stable		
OWNER TYPE:	Private	CONTACT:	Principal Heritage at Risk Adviser 0117 975 0700		
SITE NAME:	Prehistoric cist, cairns and cairnfield on not 570m north west of Smallacoombe Tor, St (		mbe Downs,		
DESIGNATION:	Scheduled Monument (No.1018630)	CONDITION:	Generally satisfactory		
	,		but with significant localised problems		
PRINCIPAL VULNERABILITY:	Plant growth	TREND:	Stable		
OWNER TYPE:	Private	CONTACT:	Principal Heritage at Risk Adviser 0117 975 0700		
SITE NAME:	Prehistoric enclosure 325m west of Trewalla Farm, St Cleer				
DESIGNATION:	Scheduled Monument (No.1010434)	CONDITION:	Generally unsatisfactory		
			with major localised problems		
PRINCIPAL VULNERABILITY:	Plant growth	TREND:	Declining		
OWNER TYPE:	Private	CONTACT:	Principal Heritage at Risk Adviser 0117 975 0700		
SITE NAME:	Prehistoric enclosure and field system, two 350m south east of Sparretts Farm, St Clee		arts of a medieval field system		
DESIGNATION:	Scheduled Monument (No.1013216)	CONDITION:	Generally unsatisfactory		
	,		with major localised problems		
PRINCIPAL VULNERABILITY:	Plant growth	TREND:	Declining		
OWNER TYPE:	Private	CONTACT:	Principal Heritage at Risk Adviser 0117 975 0700		
SITE NAME:	Prehistoric enclosure containing a stone hu 500m south east of Sparretts Farm, St Clee		of a medieval field system,		
DESIGNATION:	Scheduled Monument (No.1013199)	CONDITION:	Generally satisfactory but with significant localised problems		
PRINCIPAL VULNERABILITY:	Plant growth	TREND:	Stable		
OWNER TYPE:	Private	CONTACT:	Principal Heritage at Risk Adviser		
			0117 975 0700		
SITE NAME:	Prehistoric irregular and regular aggregate 750m ENE of Siblyback Farm, St Cleer	field systems with	incorporated stone hut circles		
DESIGNATION:	Scheduled Monument (No.1011315)	CONDITION:	Generally unsatisfactory with major localised problems		
PRINCIPAL VULNERABILITY:	Plant growth	TREND:	Declining		
OWNER TYPE:	Private	CONTACT:	Principal Heritage at Risk Adviser		
			0117 975 0700		

- A Immediate risk of further rapid deterioration or loss of fabric; no solution agreed.

  B Immediate risk of further rapid deterioration or loss of fabric; solution agreed but not yet implemented.
- C Slow decay; no solution agreed.
- D Slow decay; solution agreed but not yet implemented.
- E Under repair or in fair to good repair, but no user identified; or under threat of vacancy with no obvious new user (applicable only to buildings capable of beneficial use).
- F Repair scheme in progress and (where applicable) end use or user identified; functionally redundant buildings with new use agreed but not yet implemented.

And north eastern Siblyback Moor, St Cleer  Scheduled Monument (No.1018631)  Scheduled Monument (No.1018631)  Scheduled Monument (No.1018631)  Scheduled Monument (No.1018631)  Stable  Private  Private  Round cairn 450m east of Sparretts Farm, St Cleer  DESIGNATION  Scheduled Monument (No.1009838)  STENAME  Round cairn 472m SSW of Caradon Hill summit, St Cleer  DESIGNATION  Scheduled Monument (No.1011824)  Scheduled Monument (No.1011825)	SITE NAME:	Prehistoric irregular and regular aggregate cairnfield and kerbed boulder 750m ESE of		
Principle (No. 1009) Principle	DESIGNATION:	Scheduled Monument (No.1010060)	CONDITION:	Generally unsatisfactory
Private Privat				with major localised problems
Prehistoric regular aggregate field system with incorporated and adjacent stone hut circles and an adjacent enclosure \$50m W3W of Trewalla Farm, \$C Cleer  Scheduled Monument (No.1009731)  Description  Part growth  Private  Private  Private  Prehistoric to medieval settlements, field systems, enclosures and caims, with post-medieval boundary and railway on north east \$mallacoombe Down, \$C Cleer  Scheduled Monument (No.1018629)  CONDUCTOR WITH MARKED CONTROL WITH	PRINCIPAL VULNERABILITY:	Plant growth	TREND:	
and an adjacent enclosure \$50m WSW of Trewalla Farm, \$C Cleer  Scheduled Monument (No.1009731)  CONTINUED Scheduled Monument (No.1009731)  Plant growth  Plant growth  Private  Private  Prehistoric to medieval settlements, field systems, enclosures and cairns, with post-medieval boundary and railway on north east Smallaccombe Down, \$t Cleer  Prescription with post-medieval boundary and railway on north east Smallaccombe Down, \$t Cleer  Prescription with post-medieval boundary and railway on north east Smallaccombe Down, \$t Cleer  Prescription with post-medieval boundary and railway on north east Smallaccombe Down, \$t Cleer  Prescription with post-medieval boundary and railway on north east Smallaccombe Down, \$t Cleer  Prescription with post-medieval field systems, boundaries, settlements and railway at Smallaccombe Parl and north eastern Siblyback Moor, \$t Cleer  Prescription with significant localised problems in the post-medieval field systems, boundaries, settlements and railway at Smallaccombe Parl and north eastern Siblyback Moor, \$t Cleer  Prescription with significant localised problems in the post-medieval field systems, boundaries, settlements and railway at Smallaccombe Parl and north eastern Siblyback Moor, \$t Cleer  Prescription with significant localised problems  Prescription with significant localised problems  Prescription with significant localised problems  Scheduled Monument (No.1018631)  Prescription with significant localised problems  Prescription wit	OWNER TYPE:	Private	CONTACT:	
Scheduled Monument (No.1009731) canalisms Generally satisfactory but with significant localised problems PRINCING ALABRABULTY.  Plant growth TIRKS Defining Private CONSECT Principal Heritage at Risk Advisor 0117 975 0700  STEINAME. Prehistoric to medieval settlements, field systems, enclosures and cairns, with post-medieval boundary and railway on north east Smallacoombe Down, St. Cleer  DESIGNATION Scheduled Monument (No.1018629) consmission of Generally unsatisfactory with major localised problems Improving Private CONSECT Principal Heritage at Risk Advisor 0117 975 0700  STEINAME Private CONSECT Principal Heritage at Risk Advisor 0117 975 0700  STEINAME Private CONSECT Principal Heritage at Risk Advisor 0117 975 0700  STEINAME Private CONSECT Principal Heritage at Risk Advisor 0117 975 0700  STEINAME Private CONSECT Principal Heritage at Risk Advisor 0117 975 0700  STEINAME CONSECT Principal Heritage at Risk Advisor 0117 975 0700  STEINAME Round cairn 450m east of Sparretts Farm, St Cleer  DESIGNATION Scheduled Monument (No.109838) CONSECT Principal Heritage at Risk Advisor 0117 975 0700  STEINAME Round cairn 450m east of Sparretts Farm, St Cleer  DESIGNATION Scheduled Monument (No.109838) CONSECT Principal Heritage at Risk Advisor 0117 975 0700  STEINAME Round cairn 472m SSW of Caradon Hill summit, St Cleer  DESIGNATION Scheduled Monument (No.101824) CONSECT Principal Heritage at Risk Advisor 0117 975 0700  STEINAME Round cairn 472m SSW of Caradon Hill summit, St Cleer  DESIGNATION Scheduled Monument (No.101824) CONSECT Principal Heritage at Risk Advisor 0117 975 0700  STEINAME Round cairn 480m SSW of Caradon Hill summit, St Cleer  DESIGNATION Scheduled Monument (No.101825) CENSECT Principal Heritage at Risk Advisor 0117 975 0700  STEINAME ROUND Scheduled Monument (No.101825) CENSECT Principal Heritage at Risk Advisor 0117 975 0700  STEINAME ROUND Scheduled Monument (No.101825) CENSECT Principal Heritage at Risk Advisor 0117 975 0700  STEINAME ROUND SCHEDULE PRINCIPAL PRINCIPAL PRINCIPAL PRINCIPAL PRINCIPAL	SITE NAME:			
Dut, with significant localised problems Private CONTACT Principal Heritage at Risk Adviser 0117-975-0700  STEINME Prehistoric to medieval settlements, field systems, enclosures and cairns, with post-medieval boundary and railway on north east Smallacoombe Down, St Cleer DESOLATION Scheduled Monument (No.1018629)  STEINME Private CONTACT Principal Heritage at Risk Adviser 0117-975-0700  STEINME Prehistoric to post-medieval field systems, boundaries, settlements and railway at Smallacoombe Parl and north eastern Siblyback Moor, St Cleer  DESOLATION Scheduled Monument (No.1018631)  STEINME Prehistoric to post-medieval field systems, boundaries, settlements and railway at Smallacoombe Parl and north eastern Siblyback Moor, St Cleer  DESOLATION Scheduled Monument (No.1018631)  STEINME Private CONTACT: Principal Heritage at Risk Adviser 0117-975-0700  STEINME ROUND CAIRMENTY FORSTLY  TREND Stable  Private CONTACT: Principal Heritage at Risk Adviser 0117-975-0700  STEINME ROUND CAIRMENTY Private CONTACT: Principal Heritage at Risk Adviser 0117-975-0700  STEINME ROUND CAIRMENTY Private CONTACT: Principal Heritage at Risk Adviser 0117-975-0700  STEINME ROUND CAIRMENTY Private CONTACT: Principal Heritage at Risk Adviser 0117-975-0700  STEINME ROUND CAIRMENTY Private CONTACT: Principal Heritage at Risk Adviser 0117-975-0700  STEINME ROUND CAIRMENTY Private CONTACT: Principal Heritage at Risk Adviser 0117-975-0700  STEINME ROUND CAIRMENTY Private CONTACT: Principal Heritage at Risk Adviser 0117-975-0700  STEINME ROUND CAIRMENTY Private CONTACT: Principal Heritage at Risk Adviser 0117-975-0700  STEINME ROUND CAIRMENTY Private CONTACT: Principal Heritage at Risk Adviser 0117-975-0700  STEINME ROUND CAIRMENTY Private CONTACT: Principal Heritage at Risk Adviser 0117-975-0700  STEINME ROUND CAIRMENTY Private CONTACT: Principal Heritage at Risk Adviser 0117-975-0700  STEINME ROUND CAIRMENTY Private CONTACT: Principal Heritage at Risk Adviser 0117-975-0700  STEINME ROUND CAIRMENTY Private CONTACT: Principal Heritage at Risk Advi	DESIGNATION:	•		
Plant growth THEND Declining Private CONTACT: Principal Heritage at Risk Adviser OI 17 975 0700  Private Private CONTACT: Principal Heritage at Risk Adviser OI 17 975 0700  Private Prehistoric to medieval settlements, field systems, enclosures and cairns, with post-medieval boundary and railway on north east Smallacoombe Down, St Cleer CHECKALATION Scheduled Monument (No.1018629) CONTACT: THEND Improving Private CONTACT: Private Private Private Private CONTACT: Principal Heritage at Risk Adviser OI 17 975 0700  Private Private CONTACT: Principal Heritage at Risk Adviser OI 17 975 0700  Private CONTACT: Principal Heritage at Risk Adviser OI 17 975 0700  Private CONTACT: Principal Heritage at Risk Adviser OI 17 975 0700  Private CONTACT: Principal Heritage at Risk Adviser OI 17 975 0700  Private CONTACT: Principal Heritage at Risk Adviser OI 17 975 0700  Private CONTACT: Principal Heritage at Risk Adviser OI 17 975 0700  Private CONTACT: Principal Heritage at Risk Adviser OI 17 975 0700  Private CONTACT: Principal Heritage at Risk Adviser OI 17 975 0700  Private CONTACT: Principal Heritage at Risk Adviser OI 17 975 0700  Private CONTACT: Principal Heritage at Risk Adviser OI 17 975 0700  Private CONTACT: Principal Heritage at Risk Adviser OI 17 975 0700  Private CONTACT: Principal Heritage at Risk Adviser OI 17 975 0700  Private CONTACT: Principal Heritage at Risk Adviser OI 17 975 0700  Private CONTACT: Principal Heritage at Risk Adviser OI 17 975 0700  Private CONTACT: Principal Heritage at Risk Adviser OI 17 975 0700  Private CONTACT: Principal Heritage at Risk Adviser OI 17 975 0700  Private CONTACT: Principal Heritage at Risk Adviser OI 17 975 0700  Private CONTACT: Principal Heritage at Risk Adviser OI 17 975 0700  Private CONTACT: Principal Heritage at Risk Adviser OI 17 975 0700  Private CONTACT: Principal Heritage at Risk Adviser OI 17 975 0700  Private CONTACT: Principal Heritage at Risk Adviser OI 17 975 0700  Private CONTACT: Principal Heritage at Risk Adviser OI 17 975 0700  Private CONTACT: Principa		,		· · · · · · · · · · · · · · · · · · ·
Devision values and cairs	PRINCIPAL VULNERABILITY:	Plant growth	TREND:	
with post-medieval boundary and railway on north east Smallacoombe Down, St Cleer Scheduled Monument (No.1018629) Scheduled Monument (No.1018629) Scheduled Monument (No.1018629) Scheduled Monument (No.1018629) Scheduled Monument (No.1018639) Sommutive Private Private Prehistoric to post-medieval field systems, boundaries, settlements and railway at Smallacoombe Parl and north eastern Siblyback Moor, St Cleer Scheduled Monument (No.1018631) Scheduled Monument (No.1018631) Scheduled Monument (No.1018631) Scheduled Monument (No.1018631) Stable Private Private Scheduled Monument (No.100838) Scheduled Monument (No.1009838) Scheduled Monument (No.1009838) Scheduled Monument (No.1009838) Scheduled Monument (No.1009838) Scheduled Monument (No.101824) Scheduled Monument (No.101825) Scheduled Monument (No	OWNER TYPE:		CONTACT:	
With major localised problems Improving Improving Private Private Contact: Principal Heritage at Risk Adviser 0117 975 0700  STE NAME: Prehistoric to post-medieval field systems, boundaries, settlements and railway at Smallacoombe Parl and north eastern Siblyback Moor, St Cleer  DESIGNATION: Scheduled Monument (No.1018631) CONDITION: Generally satisfactory but with significant localised problems Stable  Private Private CONTACT: Principal Heritage at Risk Adviser 0117 975 0700  STE NAME: Round cairn 450m east of Sparretts Farm, St Cleer  DESIGNATION: Scheduled Monument (No.1009838) CONDITION: Generally unsatisfactory with major localised problems  Private CONTACT: Principal Heritage at Risk Adviser 0117 975 0700  STE NAME: Round cairn 472m SSW of Caradon Hill summit, St Cleer  DESIGNATION: Scheduled Monument (No.101824) CONDITION: Generally unsatisfactory with major localised problems  With major localised problems  Designation: Scheduled Monument (No.101824) CONDITION: Generally unsatisfactory with major localised problems  With major localised problems  Designation: Scheduled Monument (No.101824) CONDITION: Generally unsatisfactory with major localised problems  Designation: Scheduled Monument (No.101824) CONDITION: Generally unsatisfactory with major localised problems  Designation: Scheduled Monument (No.101825) CONDITION: Generally unsatisfactory with major localised problems  Designation: Scheduled Monument (No.101825) CONDITION: Generally unsatisfactory with major localised problems  DESIGNATION: Scheduled Monument (No.101825) CONDITION: Generally unsatisfactory with major localised problems  DESIGNATION: Scheduled Monument (No.101825) CONDITION: Generally unsatisfactory with major localised problems  DESIGNATION: Scheduled Monument (No.101825) CONDITION: Generally unsatisfactory with major localised problems  DESIGNATION: Scheduled Monument (No.101825) CONDITION: Generally unsatisfactory with major localised problems  DESIGNATION: Vandalism Private CONTACT: Principal Heritage at Risk Adviser	SITE NAME:			
FORESTRY OWNERTHE:  Private  P	DESIGNATION:	Scheduled Monument (No.1018629)	CONDITION:	· · · · · · · · · · · · · · · · · · ·
Private Private CONTACT: Principal Heritage at Risk Adviser 0117 975 0700  THE NAME: Prehistoric to post-medieval field systems, boundaries, settlements and railway at Smallacoombe Parl and north eastern Siblyback Moor, St Cleer  DESIGNATION: Scheduled Monument (No.1018631) CONDITION: Generally satisfactory but with significant localised problems of the NAME: Private CONTACT: Principal Heritage at Risk Adviser 0117 975 0700  THE NAME: Round cairn 450m east of Sparretts Farm, St Cleer  DESIGNATION: Scheduled Monument (No.1009838) CONDITION: Generally unsatisfactory with major localised problems of the NAME: Private CONTACT: Principal Heritage at Risk Adviser 0117 975 0700  THE NAME: Round cairn 472m SSW of Caradon Hill summit, St Cleer  DESIGNATION: Scheduled Monument (No.1011824) CONDITION: Generally unsatisfactory with major localised problems  THE NAME: Round cairn 472m SSW of Caradon Hill summit, St Cleer  DESIGNATION: Scheduled Monument (No.1011824) CONDITION: Generally unsatisfactory with major localised problems  THE NAME: Round cairn 480m SSW of Caradon Hill summit, St Cleer  DESIGNATION: Scheduled Monument (No.1011825) CONDITION: Generally unsatisfactory with major localised problems  THE NAME: Round cairn 480m SSW of Caradon Hill summit, St Cleer  DESIGNATION: Scheduled Monument (No.1011825) CONDITION: Generally unsatisfactory with major localised problems  THE NAME: Round cairn 480m SSW of Caradon Hill summit, St Cleer  DESIGNATION: Scheduled Monument (No.1011825) CONDITION: Generally unsatisfactory with major localised problems  THE NAME: Round cairn 480m SSW of Caradon Hill summit, St Cleer  DESIGNATION: Scheduled Monument (No.1011825) CONDITION: Generally unsatisfactory with major localised problems  THE NAME: Round cairn 480m SSW of Caradon Hill summit, St Cleer  DESIGNATION: THE NAME: Round cairn 480m SSW of Caradon Hill summit, St Cleer  DESIGNATION: THE NAME: ROUND cairned at Risk Adviser				
Prehistoric to post-medieval field systems, boundaries, settlements and railway at Smallacoombe Parl and north eastern Siblyback Moor, St Cleer  Scheduled Monument (No.1018631)  Settemance  Round cairn 450m east of Sparretts Farm, St Cleer  Settemance  Scheduled Monument (No.1009838)  Scheduled Monument (No.1009838)  Scheduled Monument (No.1009838)  Scheduled Monument (No.1009838)  Scheduled Monument (No.101824)  Settemance  Round cairn 472m SSW of Caradon Hill summit, St Cleer  Settemance  Scheduled Monument (No.1011824)  Scheduled Monument (No.1011825)	PRINCIPAL VULNERABILITY:	·	TREND:	. •
and north eastern Siblyback Moor, St Cleer  Scheduled Monument (No.1018631)  Scheduled Monument (No.1018631)  Scheduled Monument (No.1018631)  FRINCIPAL VULNERABILITY:  Forestry  Frivate  Round cairn 450m east of Sparretts Farm, St Cleer  DESIGNATION:  Scheduled Monument (No.1009838)  Scheduled Monument (No.1009838)  CONDITION:  Generally unsatisfactory with major localised problems  PRINCIPAL VULNERABILITY:  Plant growth  TREND:  Unknown  Private  Private  Round cairn 472m SSW of Caradon Hill summit, St Cleer  DESIGNATION:  Scheduled Monument (No.1011824)  Scheduled Monument (No.1011824)  CONDITION:  Generally unsatisfactory with major localised problems  PRINCIPAL VULNERABILITY:  Moderate vehicle damage/erosion  TREND:  Declining  Deviner Private  Round cairn 480m SSW of Caradon Hill summit, St Cleer  Scheduled Monument (No.1011825)  CONDITION:  Generally unsatisfactory with major localised problems  Declining  Private  Round cairn 480m SSW of Caradon Hill summit, St Cleer  Scheduled Monument (No.1011825)  CONDITION:  Generally unsatisfactory with major localised problems  CONTACT:  Principal Heritage at Risk Adviser  0117 975 0700  TREND:  Scheduled Monument (No.1011825)  CONDITION:  Generally unsatisfactory with major localised problems  TREND:  Scheduled Monument (No.1011825)  CONDITION:  Generally unsatisfactory with major localised problems  TREND:  Scheduled Monument (No.1011825)  CONDITION:  Generally unsatisfactory with major localised problems  TREND:  Scheduled Monument (No.1011825)  CONDITION:  Generally unsatisfactory with major localised problems  TREND:  Scheduled Monument (No.1011825)  CONDITION:  FRINCIPAL VULNERABILITY:  Vandalism  TREND:  Private  CONTACT:  Principal Heritage at Risk Adviser	OWNER TYPE:	Private	CONTACT:	
BULT WITH Significant localised problems  FRINCIPAL VULNERABILITY:  Forestry  Forestry  Private  Private  Round cairn 450m east of Sparretts Farm, St Cleer  DESIGNATION:  Scheduled Monument (No.1009838)  CONDITION:  Generally unsatisfactory with major localised problems  Private  Private  Round cairn 472m SSW of Caradon Hill summit, St Cleer  DESIGNATION:  Scheduled Monument (No.1011824)  DESIGNATION:  Scheduled Monument (No.1011824)  CONDITION:  Generally unsatisfactory with major localised problems  Private  Round cairn 472m SSW of Caradon Hill summit, St Cleer  DESIGNATION:  Scheduled Monument (No.1011824)  CONDITION:  Generally unsatisfactory with major localised problems  Private  Private  CONTACT:  Principal Heritage at Risk Adviser  0117 975 0700  STE NAME:  Round cairn 480m SSW of Caradon Hill summit, St Cleer  DESIGNATION:  Scheduled Monument (No.1011825)  CONTACT:  Private  Round cairn 480m SSW of Caradon Hill summit, St Cleer  DESIGNATION:  Scheduled Monument (No.1011825)  Scheduled Monument (No.1011825)  CONDITION:  Generally unsatisfactory with major localised problems  PRINCIPAL VULNERABILITY:  Vandalism  TREND:  Stable  OWNERTYPE  Private	SITE NAME:	Prehistoric to post-medieval field systems, boundaries, settlements and railway at Smallacoombe Park and north eastern Siblyback Moor, St Cleer		
Private  Round cairn 450m east of Sparretts Farm, St Cleer  DESIGNATION:  Scheduled Monument (No.1009838)  CONDITION:  Generally unsatisfactory with major localised problems  Private  Round cairn 472m SSW of Caradon Hill summit, St Cleer  DESIGNATION:  Scheduled Monument (No.1011824)  DESIGNATION:  Scheduled Monument (No.1011825)	DESIGNATION:	Scheduled Monument (No.1018631)	CONDITION:	· · · · · · · · · · · · · · · · · · ·
ROUND CAIRT NAME:  ROUND CAIR ASSON East of Sparretts Farm, St Cleer  DESIGNATION:  Scheduled Monument (No.1009838)  CONDITION:  Generally unsatisfactory with major localised problems  Unknown  OWNERTYPE  Plant growth  Private  CONTACT:  Principal Heritage at Risk Adviser  0117 975 0700  STIE NAME:  ROUND CAIRD MODERABULTY:  DESIGNATION:  Scheduled Monument (No.1011824)  CONDITION:  Generally unsatisfactory with major localised problems  PRINCIPAL VULNERABULTY:  Moderate vehicle damage/erosion  TREND:  Declining  OWNERTYPE  Private  ROUND CAIRD MODERABULTY:  Principal Heritage at Risk Adviser  0117 975 0700  STIE NAME:  ROUND CAIRD MODERABULTY:  Private  CONTACT:  Principal Heritage at Risk Adviser  0117 975 0700  STIE NAME:  ROUND CAIRD MODERABULTY:  Scheduled Monument (No.1011825)  CONDITION:  Generally unsatisfactory with major localised problems  PRINCIPAL VULNERABULTY:  Vandalism  TREND:  Stable  OWNERTYPE  Private  CONTACT:  Principal Heritage at Risk Adviser  OWNERTYPE  Private  CONTACT:  Principal Heritage at Risk Adviser	PRINCIPAL VULNERABILITY:	·	TREND:	
DESIGNATION: Scheduled Monument (No.1009838) CONDITION: Generally unsatisfactory with major localised problems  PRINCIPAL VULNERABILITY: Plant growth TREND: Unknown  OWNER TYPE: Private CONTACT: Principal Heritage at Risk Adviser  0117 975 0700  STEENAME: Round cairn 472m SSW of Caradon Hill summit, St Cleer  DESIGNATION: Scheduled Monument (No.1011824) CONDITION: Generally unsatisfactory with major localised problems  PRINCIPAL VULNERABILITY: Moderate vehicle damage/erosion TREND: Declining  OWNER TYPE: Private CONTACT: Principal Heritage at Risk Adviser  0117 975 0700  STEENAME: Round cairn 480m SSW of Caradon Hill summit, St Cleer  DESIGNATION: Scheduled Monument (No.1011825) CONDITION: Generally unsatisfactory with major localised problems  PRINCIPAL VULNERABILITY: Vandalism TREND: Stable  OWNER TYPE: Private CONTACT: Principal Heritage at Risk Adviser	OWNER TYPE:	Private	CONTACT:	
PRINCIPAL VULNERABILITY: Plant growth TREND: Unknown OWNERTYPE: Private CONTACT: Principal Heritage at Risk Adviser 0117 975 0700  SITE NAME: Round cairn 472m SSW of Caradon Hill summit, St Cleer  DESIGNATION: Scheduled Monument (No.1011824) CONDITION: Generally unsatisfactory with major localised problems PRINCIPAL VULNERABILITY: Moderate vehicle damage/erosion TREND: Declining OWNERTYPE: Private CONTACT: Principal Heritage at Risk Adviser 0117 975 0700  SITE NAME: Round cairn 480m SSW of Caradon Hill summit, St Cleer  BESIGNATION: Scheduled Monument (No.1011825) CONDITION: Generally unsatisfactory with major localised problems PRINCIPAL VULNERABILITY: OSCIPLATION: Scheduled Monument (No.1011825) CONDITION: Generally unsatisfactory with major localised problems PRINCIPAL VULNERABILITY: Vandalism TREND: Stable OWNER TYPE: Private CONTACT: Principal Heritage at Risk Adviser	SITE NAME:	Round cairn 450m east of Sparretts Farm,	St Cleer	
OWNERTYPE Private Private  CONTACT: Principal Heritage at Risk Adviser 0117 975 0700  SITE NAME: Round cairn 472m SSW of Caradon Hill summit, St Cleer  DESIGNATION: Scheduled Monument (No.1011824) CONDITION: Generally unsatisfactory with major localised problems  PRINCIPAL VULNERABILITY: Moderate vehicle damage/erosion TREND: Declining OWNERTYPE Private CONTACT: Principal Heritage at Risk Adviser 0117 975 0700  SITE NAME: Round cairn 480m SSW of Caradon Hill summit, St Cleer  DESIGNATION: Scheduled Monument (No.1011825) CONDITION: Generally unsatisfactory with major localised problems  PRINCIPAL VULNERABILITY: Vandalism TREND: Stable OWNERTYPE: Private CONTACT: Principal Heritage at Risk Adviser	DESIGNATION:	Scheduled Monument (No.1009838)	CONDITION:	· · · · · · · · · · · · · · · · · · ·
Round cairn 472m SSW of Caradon Hill summit, St Cleer  DESIGNATION: Scheduled Monument (No.1011824) CONDITION: Generally unsatisfactory with major localised problems  PRINCIPAL VULNERABILITY: Moderate vehicle damage/erosion TREND: Declining  OWNER TYPE: Private CONTACT: Principal Heritage at Risk Adviser  0117 975 0700  ROUND CARADON HILL SUMMIT, St Cleer  DESIGNATION: Scheduled Monument (No.1011825) CONDITION: Generally unsatisfactory with major localised problems  PRINCIPAL VULNERABILITY: Vandalism TREND: Stable  OWNER TYPE: Private CONTACT: Principal Heritage at Risk Adviser	PRINCIPAL VULNERABILITY:	Plant growth	TREND:	Unknown
DESIGNATION:  Scheduled Monument (No.1011824)  CONDITION:  Generally unsatisfactory with major localised problems  PRINCIPAL VULNERABILITY:  Moderate vehicle damage/erosion  TREND:  Declining  CONTACT:  Principal Heritage at Risk Adviser  0117 975 0700  SITE NAME:  Round cairn 480m SSW of Caradon Hill summit, St Cleer  DESIGNATION:  Scheduled Monument (No.1011825)  CONDITION:  Generally unsatisfactory with major localised problems  PRINCIPAL VULNERABILITY:  Vandalism  TREND:  Stable  OWNER TYPE:  Principal Heritage at Risk Adviser	OWNER TYPE:	Private	CONTACT:	
with major localised problems  PRINCIPAL VULNERABILITY: Moderate vehicle damage/erosion TREND: Declining  OWNER TYPE: Private CONTACT: Principal Heritage at Risk Adviser  0117 975 0700  SITE NAME: Round cairn 480m SSW of Caradon Hill summit, St Cleer  DESIGNATION: Scheduled Monument (No.1011825) CONDITION: Generally unsatisfactory with major localised problems  PRINCIPAL VULNERABILITY: Vandalism TREND: Stable  OWNER TYPE: Private CONTACT: Principal Heritage at Risk Adviser	SITE NAME:	Round cairn 472m SSW of Caradon Hill su	mmit, St Cleer	
with major localised problems  PRINCIPAL VULNERABILITY: Moderate vehicle damage/erosion TREND: Declining  OWNER TYPE: Private CONTACT: Principal Heritage at Risk Adviser  0117 975 0700  SITE NAME: Round cairn 480m SSW of Caradon Hill summit, St Cleer  DESIGNATION: Scheduled Monument (No.1011825) CONDITION: Generally unsatisfactory with major localised problems  PRINCIPAL VULNERABILITY: Vandalism TREND: Stable  OWNER TYPE: Private CONTACT: Principal Heritage at Risk Adviser	DESIGNATION:	Scheduled Monument (No.1011824)	CONDITION:	Generally unsatisfactory
Private  CONTACT: Principal Heritage at Risk Adviser 0117 975 0700  Round cairn 480m SSW of Caradon Hill summit, St Cleer  DESIGNATION: Scheduled Monument (No.1011825)  CONDITION: Generally unsatisfactory with major localised problems  PRINCIPAL VULNERABILITY: Vandalism  TREND: Stable  OWNER TYPE: Private  CONTACT: Principal Heritage at Risk Adviser				·
Round cairn 480m SSW of Caradon Hill summit, St Cleer  DESIGNATION: Scheduled Monument (No.1011825) CONDITION: Generally unsatisfactory with major localised problems  PRINCIPAL VULNERABILITY: Vandalism TREND: Stable  DOWNER TYPE: Private CONTACT: Principal Heritage at Risk Adviser	PRINCIPAL VULNERABILITY:	Moderate vehicle damage/erosion	TREND:	e e e e e e e e e e e e e e e e e e e
DESIGNATION:  Scheduled Monument (No.1011825)  CONDITION:  Generally unsatisfactory with major localised problems  PRINCIPAL VULNERABILITY:  Vandalism  TREND:  Stable  OWNER TYPE:  Private  CONTACT:  Principal Heritage at Risk Adviser	OWNER TYPE:	Private	CONTACT:	
with major localised problems  PRINCIPAL VULNERABILITY: Vandalism TREND: Stable  OWNER TYPE: Private CONTACT: Principal Heritage at Risk Adviser	SITE NAME:	Round cairn 480m SSW of Caradon Hill su	mmit, St Cleer	
OWNERTYPE: Private CONTACT: Principal Heritage at Risk Adviser	DESIGNATION:	Scheduled Monument (No.1011825)	CONDITION:	•
·	PRINCIPAL VULNERABILITY:	Vandalism	TREND:	
	OWNER TYPE:	Private	CONTACT:	

- A Immediate risk of further rapid deterioration or loss of fabric; no solution agreed.

  B Immediate risk of further rapid deterioration or loss of fabric; solution agreed but not yet implemented.
- C Slow decay; no solution agreed.
- D Slow decay; solution agreed but not yet implemented.
- E Under repair or in fair to good repair, but no user identified; or under threat of vacancy with no obvious new user (applicable only to buildings capable of beneficial use).
- F Repair scheme in progress and (where applicable) end use or user identified; functionally redundant buildings with new use agreed but not yet implemented.

SITE NAME:	Round cairn 525m east of Trewalla Farm, St	t Cleer	
DESIGNATION:	Scheduled Monument (No.1012041)	CONDITION:	Generally satisfactory but with significant localised problems
PRINCIPAL VULNERABILITY:	Plant growth	TREND:	Declining
OWNER TYPE:	Private	CONTACT:	Principal Heritage at Risk Adviser 0117 975 0700
SITE NAME:	Round cairn 527m SSW of Caradon Hill su	mmit, St Cleer	
DESIGNATION:	Scheduled Monument (No.1011840)	CONDITION:	Generally satisfactory but with minor localised problems
PRINCIPAL VULNERABILITY:	Plant growth	TREND:	Declining
OWNER TYPE:	Private	CONTACT:	Principal Heritage at Risk Adviser 0117 975 0700
SITE NAME:	Round cairn 557m SSW of Caradon Hill su	mmit, St Cleer	
DESIGNATION:	Scheduled Monument (No.1011844)	CONDITION:	Generally satisfactory but with significant localised problems
PRINCIPAL VULNERABILITY:	Moderate vehicle damage/erosion	TREND:	Declining
OWNER TYPE:	Private	CONTACT:	Principal Heritage at Risk Adviser 0117 975 0700
SITE NAME:	Round cairn 725m ESE of Trewalla Farm, St	Cleer	
DESIGNATION:	Scheduled Monument (No.1011992)	CONDITION:	Generally satisfactory but with significant localised problems
PRINCIPAL VULNERABILITY:	Plant growth	TREND:	Declining
OWNER TYPE:	Private	CONTACT:	Principal Heritage at Risk Adviser 0117 975 0700
SITE NAME:	Round cairn 740m SSW of Caradon Hill su	mmit, St Cleer	
DESIGNATION:	Scheduled Monument (No.1011774)	CONDITION:	Generally satisfactory but with minor localised problems
PRINCIPAL VULNERABILITY:	Plant growth	TREND:	Declining
OWNER TYPE:	Private	CONTACT:	Principal Heritage at Risk Adviser 0117 975 0700
SITE NAME:	Round cairn 800m ESE of Lambadla Farm, S	St Cleer	
DESIGNATION:	Scheduled Monument (No.1010326)	CONDITION:	Generally satisfactory but with significant localised problems
PRINCIPAL VULNERABILITY:	Plant growth	TREND:	Improving
OWNER TYPE:	Private	CONTACT:	Principal Heritage at Risk Adviser 0117 975 0700
SITE NAME:	Round cairn 812m ESE of Trewalla Farm, St	Cleer	
DESIGNATION:	Scheduled Monument (No.1011991)	CONDITION:	Generally satisfactory but with significant localised problems
PRINCIPAL VULNERABILITY:	Plant growth	TREND:	Declining
OWNER TYPE:	Private	CONTACT:	Principal Heritage at Risk Adviser 0117 975 0700

- A Immediate risk of further rapid deterioration or loss of fabric; no solution agreed.

  B Immediate risk of further rapid deterioration or loss of fabric; solution agreed but not yet implemented.
- C Slow decay; no solution agreed.
- D Slow decay; solution agreed but not yet implemented.
- E Under repair or in fair to good repair, but no user identified; or under threat of vacancy with no obvious new user (applicable only to buildings capable of beneficial use).
- F Repair scheme in progress and (where applicable) end use or user identified; functionally redundant buildings with new use agreed but not yet implemented.

SITE NAME:	Round cairn 840m south east of Trewalla F	arm, St Cleer	
DESIGNATION:	Scheduled Monument (No.1011995)	CONDITION:	Generally satisfactory but with significant localised problems
PRINCIPAL VULNERABILITY:	Plant growth	TREND:	Declining
OWNER TYPE:	Private	CONTACT:	Principal Heritage at Risk Adviser 0117 975 0700
SITE NAME:	Round cairn and shelters 812m SSW of Cai	radon Hill summit	St Cleer
DESIGNATION:	Scheduled Monument (No.1011784)	CONDITION:	Generally satisfactory but with significant localised problems
PRINCIPAL VULNERABILITY:	Public utilities	TREND:	Declining
OWNER TYPE:	Private	CONTACT:	Principal Heritage at Risk Adviser 0117 975 0700
SITE NAME:	Round cairn with peripheral berm 402m S	SW of Caradon H	ill summit, St Cleer
DESIGNATION:	Scheduled Monument (No.1011822)	CONDITION:	Generally satisfactory but with significant localised problems
PRINCIPAL VULNERABILITY:	Moderate vehicle damage/erosion	TREND:	Declining
OWNER TYPE:	Private	CONTACT:	Principal Heritage at Risk Adviser 0117 975 0700
SITE NAME:	South Caradon 19th century copper mine,	St Cleer	
DESIGNATION:	Scheduled Monument (No.1020614)	CONDITION:	Generally unsatisfactory with major localised problems
PRINCIPAL VULNERABILITY:	Collapse	TREND:	Declining
OWNER TYPE:	Private	CONTACT:	Principal Heritage at Risk Adviser 0117 975 0700
SITE NAME:	Stone hut circle 425m south east of Sparre	etts Farm, St Cleer	
DESIGNATION:	Scheduled Monument (No.1013211)	CONDITION:	Generally satisfactory but with minor localised problems
PRINCIPAL VULNERABILITY:	Plant growth	TREND:	Improving
OWNER TYPE:	Private	CONTACT:	Principal Heritage at Risk Adviser 0117 975 0700
SITE NAME:	Stone hut circle 685m south east of Trewa	lla Farm, St Cleer	
DESIGNATION:	Scheduled Monument (No.1011907)	CONDITION:	Generally satisfactory but with significant localised problems
PRINCIPAL VULNERABILITY:	Plant growth	TREND:	Declining
OWNER TYPE:	Private	CONTACT:	Principal Heritage at Risk Adviser 0117 975 0700
SITE NAME:	Stone hut circle 750m ESE of Trewalla Farr	n, St Cleer	
DESIGNATION:	Scheduled Monument (No.1011909)	CONDITION:	Generally satisfactory but with significant localised problems
PRINCIPAL VULNERABILITY:	Plant growth	TREND:	Declining
OWNER TYPE:	Private	CONTACT:	Principal Heritage at Risk Adviser
			0117 975 0700

- A Immediate risk of further rapid deterioration or loss of fabric; no solution agreed.

  B Immediate risk of further rapid deterioration or loss of fabric; solution agreed but not yet implemented.
- C Slow decay; no solution agreed.
- D Slow decay; solution agreed but not yet implemented.
- E Under repair or in fair to good repair, but no user identified; or under threat of vacancy with no obvious new user (applicable only to buildings capable of beneficial use).
- F Repair scheme in progress and (where applicable) end use or user identified; functionally redundant buildings with new use agreed but not yet implemented.

# ABBREVIATIONS

CA LB LPA NP RPG SM UA WHS

SITE NAME:	Stone hut circle 800m ESE of Trewalla Farm	n, St Cleer	
DESIGNATION:	Scheduled Monument (No.1011989)	CONDITION:	Generally satisfactory but with significant localised problems
PRINCIPAL VULNERABILITY:	Plant growth	TREND:	Declining
OWNER TYPE:	Private	CONTACT:	Principal Heritage at Risk Adviser 0117 975 0700
SITE NAME:	Stone hut circle centred 460m ESE of Spar	retts Farm, St Cle	er
DESIGNATION:	Scheduled Monument (No.1009839)	CONDITION:	Generally satisfactory but with minor localised problems
PRINCIPAL VULNERABILITY:	Plant growth	TREND:	Improving
OWNER TYPE:	Private	CONTACT:	Principal Heritage at Risk Adviser 0117 975 0700
SITE NAME:	The Tinners' Dyke 160yds (150m) in length	south of Henderg	rove Wood, St Cleer
DESIGNATION:	Scheduled Monument (No.1004364)	CONDITION:	Generally satisfactory but with significant localised problems
PRINCIPAL VULNERABILITY:	Arable ploughing	TREND:	Declining
OWNER TYPE:	Private	CONTACT:	Principal Heritage at Risk Adviser 0117 975 0700
SITE NAME:	Tor cairn with adjacent sub-rectangular hu	t 650m SSW of Ca	uradon Hill summit, St Cleer
DESIGNATION:	Scheduled Monument (No.1011793)	CONDITION:	Generally satisfactory
			but with minor localised problems
PRINCIPAL VULNERABILITY:	Plant growth	TREND:	Stable
OWNER TYPE:	Private	CONTACT:	Principal Heritage at Risk Adviser 0117 975 0700
SITE NAME:	Two adjacent stone hut circles 265m WNV	V of Trewalla Farn	n, St Cleer
DESIGNATION:	Scheduled Monument (No.1009738)	CONDITION:	Generally unsatisfactory with major localised problems
PRINCIPAL VULNERABILITY:	Plant growth	TREND:	Declining
OWNER TYPE:	Private	CONTACT:	Principal Heritage at Risk Adviser 0117 975 0700
SITE NAME:	Two adjacent stone hut circles 290m west	of Trewalla Farm,	St Cleer
DESIGNATION:	Scheduled Monument (No.1009703)	CONDITION:	Generally unsatisfactory with major localised problems
PRINCIPAL VULNERABILITY:	Plant growth	TREND:	Declining
OWNER TYPE:	Private	CONTACT:	Principal Heritage at Risk Adviser 0117 975 0700
SITE NAME:	Two cairns 550m and 587m ENE of Trewal	la Farm and two a	djacent small clearance cairns, St Cleer
DESIGNATION:	Scheduled Monument (No.1010311)	CONDITION:	Generally satisfactory but with significant localised problems
PRINCIPAL VULNERABILITY:	Vandalism	TREND:	Declining
OWNER TYPE:	Private	CONTACT:	Principal Heritage at Risk Adviser 0117 975 0700

- A Immediate risk of further rapid deterioration or loss of fabric; no solution agreed.

  B Immediate risk of further rapid deterioration or loss of fabric; solution agreed but not yet implemented.
- C Slow decay; no solution agreed.
- D Slow decay; solution agreed but not yet implemented.
- E Under repair or in fair to good repair, but no user identified; or under threat of vacancy with no obvious new user (applicable only to buildings capable of beneficial use).
- F Repair scheme in progress and (where applicable) end use or user identified; functionally redundant buildings with new use agreed but not yet implemented.

SITE NAME:	Two platform cairns 750m and 785m east of	of Sparretts Farm,	St Cleer
DESIGNATION:	Scheduled Monument (No.1010325)	CONDITION:	Generally satisfactory but with significant localised problems
PRINCIPAL VULNERABILITY:	Moderate vehicle damage/erosion	TREND:	Improving
OWNER TYPE:	Private	CONTACT:	Principal Heritage at Risk Adviser
			0117 975 0700
ITE NAME:	Two round cairns 455m and 475m north w	vest of Trewalla Fa	rm, St Cleer
DESIGNATION:	Scheduled Monument (No.1010324)	CONDITION:	Generally satisfactory
	C 1/1		but with minor localised problems
RINCIPAL VULNERABILITY:	Scrub/tree growth	TREND:	Declining
DWNER TYPE:	Private	CONTACT:	Principal Heritage at Risk Adviser 0117 975 0700
ITE NAME:	Two stone hut circles and an adjoining Prel	nistoric boundary	wall 470m east of Trewalla Farm, St Clee
DESIGNATION:	Scheduled Monument (No.1012000)	CONDITION:	Generally unsatisfactory
			with major localised problems
PRINCIPAL VULNERABILITY:	Plant growth	TREND:	Declining
OWNER TYPE:	Private	CONTACT:	Principal Heritage at Risk Adviser
			0117 975 0700
SITE NAME:	Round 340m north west of Tresawle Farm,	St Columb Major	
DESIGNATION:	Scheduled Monument (No.1020864)	CONDITION:	Extensive significant problems
RINCIPAL VULNERABILITY:	Arable ploughing	TREND:	Declining
OWNER TYPE:	Private	CONTACT:	Principal Heritage at Risk Adviser
			0117 975 0700
ITE NAME:	Bury camp, St Dominick		
DESIGNATION:	Scheduled Monument (No.1004393)	CONDITION:	Generally satisfactory
			but with significant localised problems
RINCIPAL VULNERABILITY:	Localised/limited stock erosion	TREND:	Declining
OWNER TYPE:	Private	CONTACT:	Principal Heritage at Risk Adviser
			0117 975 0700
SITE NAME:	Westcott Cross, 480m south east of West	cott Lodge, St Doi	minick
DESIGNATION:	Scheduled Monument (No.1018019)	CONDITION:	Generally satisfactory but with significant localised problems
PRINCIPAL VULNERABILITY:	Other	TREND:	Declining
OWNER TYPE:	Local authority	CONTACT:	Principal Heritage at Risk Adviser
	,		0117 975 0700
SITE NAME:	Warren's Barrow, St Erme		
DESIGNATION:	Scheduled Monument (No.1016888)	CONDITION:	Generally satisfactory
			but with significant localised problems
RINCIPAL VULNERABILITY:	Scrub/tree growth	TREND:	Improving
OWNER TYPE:	Private	CONTACT:	Principal Heritage at Risk Adviser
			0117 975 0700

- A Immediate risk of further rapid deterioration or loss of fabric; no solution agreed.

  B Immediate risk of further rapid deterioration or loss of fabric; solution agreed but not yet implemented.
- C Slow decay; no solution agreed.
- D Slow decay; solution agreed but not yet implemented.
- E Under repair or in fair to good repair, but no user identified; or under threat of vacancy with no obvious new user (applicable only to buildings capable of beneficial use).

SITE NAME:	Enclosures east of Gurlyn, St Erth		
DESIGNATION:	Scheduled Monument (No.1007282)	CONDITION:	Extensive significant problems
PRINCIPAL VULNERABILITY:	Arable ploughing	TREND:	Declining
OWNER TYPE:	Private	CONTACT:	Principal Heritage at Risk Adviser 0117 975 0700
SITE NAME:	Promontory fort north of village, St Gennys		
DESIGNATION:	Scheduled Monument (No.1003097)	CONDITION:	Generally unsatisfactory with major localised problems
PRINCIPAL VULNERABILITY:	Scrub/tree growth	TREND:	Declining
OWNER TYPE:	Private	CONTACT:	Principal Heritage at Risk Adviser 0117 975 0700
SITE NAME:	Gunpowder storage complex at Kennall Vale	, St Gluvias	
DESIGNATION:	Scheduled Monument (No.1020441)	CONDITION:	Generally unsatisfactory with major localised problems
PRINCIPAL VULNERABILITY:	Deterioration – in need of management	TREND:	Declining
OWNER TYPE:	Private	CONTACT:	Principal Heritage at Risk Adviser 0117 975 0700
SITE NAME:	Gunpowder works at Kennall Vale, St Gluvias	;	
DESIGNATION:	Scheduled Monument (No.1020143)	CONDITION:	Generally satisfactory but with significant localised problems
PRINCIPAL VULNERABILITY:	Scrub/tree growth	TREND:	Declining
OWNER TYPE:	Private	CONTACT:	Principal Heritage at Risk Adviser 0117 975 0700
SITE NAME:	Later prehistoric cliff castle, two prehistoric and associated remains on Dodman Point, St		medieval field system,
DESIGNATION:	Scheduled Monument (No.1020865)	CONDITION:	Generally satisfactory but with significant localised problems
PRINCIPAL VULNERABILITY:	Scrub/tree growth	TREND:	Declining
OWNER TYPE:	Private	CONTACT:	Principal Heritage at Risk Adviser 0117 975 0700
SITE NAME:	Camp 500yds (460m) west of Trenance, St Is	sey	
DESIGNATION:	Scheduled Monument (No.1004235)	CONDITION:	Generally satisfactory but with significant localised problems
PRINCIPAL VULNERABILITY:	Permitted development	TREND:	Declining
OWNER TYPE:	Private	CONTACT:	Principal Heritage at Risk Adviser 0117 975 0700
SITE NAME:	Tokenbury camp, St Ive		
DESIGNATION:	Scheduled Monument (No.1004469)	CONDITION:	Generally unsatisfactory with major localised problems
PRINCIPAL VULNERABILITY:	Extensive animal burrowing	TREND:	Declining
OWNER TYPE:	Private	CONTACT:	Principal Heritage at Risk Adviser

- A Immediate risk of further rapid deterioration or loss of fabric; no solution agreed.

  B Immediate risk of further rapid deterioration or loss of fabric; solution agreed but not yet implemented.
- C Slow decay; no solution agreed.
- D Slow decay; solution agreed but not yet implemented.
- E Under repair or in fair to good repair, but no user identified; or under threat of vacancy with no obvious new user (applicable only to buildings capable of beneficial use).
- F Repair scheme in progress and (where applicable) end use or user identified; functionally redundant buildings with new use agreed but not yet implemented.

SITE NAME:	Hut circles, Higher Bussow, St Ives		
DESIGNATION:	Scheduled Monument (No.1006689)	CONDITION:	Generally unsatisfactory
PRINCIPAL VULNERABILITY:	Scrub/tree growth	TRENID.	with major localised problems  Declining
OWNER TYPE:	Private	TREND: CONTACT:	Principal Heritage at Risk Adviser
OVVINER LIFE.	Tivate	CONTACT.	0117 975 0700
ITE NAME:	Whitesand Bay (or Tregonhawke) battery, S	t John	
DESIGNATION:	Scheduled Monument (No.1004664)	CONDITION:	Generally unsatisfactory with major localised problems
PRINCIPAL VULNERABILITY:	Permitted development	TREND:	Declining
OWNER TYPE:	Private	CONTACT:	Principal Heritage at Risk Adviser 0117 975 0700
SITE NAME:	Chambered barrow 100yds (90m) east of K	Čerrow Farm, St Ju	st
DESIGNATION:	Scheduled Monument (No.1004637)	CONDITION:	Generally unsatisfactory with major localised problems
PRINCIPAL VULNERABILITY:	Scrub/tree growth	TREND:	Declining
OWNER TYPE:	Private	CONTACT:	Principal Heritage at Risk Adviser 0117 975 0700
SITE NAME:	Holed stones on Kenidjack Common, St Jus	st	
DESIGNATION:	Scheduled Monument (No.1006755)	CONDITION:	Generally unsatisfactory with major localised problems
PRINCIPAL VULNERABILITY:	Other	TREND:	Declining
OWNER TYPE:	Private	CONTACT:	Principal Heritage at Risk Adviser 0117 975 0700
SITE NAME:	Hut circles 50yds (45m) west of Carnyorth	Farm, St Just	
DESIGNATION:	Scheduled Monument (No.1004277)	CONDITION:	Generally unsatisfactory with major localised problems
PRINCIPAL VULNERABILITY:	Scrub/tree growth	TREND:	Declining
OWNER TYPE:	Private	CONTACT:	Principal Heritage at Risk Adviser 0117 975 0700
SITE NAME:	Round barrow 550yds (500m) north of Ch	ycarne, St Just	
DESIGNATION:	Scheduled Monument (No.1004245)	CONDITION:	Extensive significant problems
RINCIPAL VULNERABILITY:	Arable ploughing	TREND:	Unknown
OWNER TYPE:	Private	CONTACT:	Principal Heritage at Risk Adviser 0117 975 0700
SITE NAME:	Standing stone 200yds (180m) west of Chyd	carne, St Just	
DESIGNATION:	Scheduled Monument (No.1003116)	CONDITION:	Unknown
PRINCIPAL VULNERABILITY:	Arable ploughing	TREND:	Unknown
OWNER TYPE:	Private	CONTACT:	Principal Heritage at Risk Adviser
			0117 975 0700
			0117 773 0700

- A Immediate risk of further rapid deterioration or loss of fabric; no solution agreed.

  B Immediate risk of further rapid deterioration or loss of fabric; solution agreed but not yet implemented.
- C Slow decay; no solution agreed.
- D Slow decay; solution agreed but not yet implemented.
- E Under repair or in fair to good repair, but no user identified; or under threat of vacancy with no obvious new user (applicable only to buildings capable of beneficial use).
- F Repair scheme in progress and (where applicable) end use or user identified; functionally redundant buildings with new use agreed but not yet implemented.

SITE NAME:	Two barrows on Carn Bean 300yds (270m)	NNE of Higher I	Botallack, St Just
DESIGNATION:	Scheduled Monument (No.1004279)	CONDITION:	Generally unsatisfactory with major localised problems
PRINCIPAL VULNERABILITY:	Scrub/tree growth	TREND:	Stable
OWNER TYPE:	Private	CONTACT:	Principal Heritage at Risk Adviser 0117 975 0700
SITE NAME:	Two barrows on Woon Gumpus Common	700yds (640m) N	NW of Boslow Farm, St Just
DESIGNATION:	Scheduled Monument (No.1004287)	CONDITION:	Generally unsatisfactory with major localised problems
PRINCIPAL VULNERABILITY:	Scrub/tree growth	TREND:	Stable
OWNER TYPE:	Private	CONTACT:	Principal Heritage at Risk Adviser 0117 975 0700
SITE NAME:	Chapel enclosure 150yds (140m) south of T	release Farm, St K	Zeverne
DESIGNATION:	Scheduled Monument (No.1004334)	CONDITION:	Extensive significant problems
PRINCIPAL VULNERABILITY:	Other	TREND:	Declining
OWNER TYPE:	Private	CONTACT:	Principal Heritage at Risk Adviser 0117 975 0700
SITE NAME:	Cliff castle at Winecove Point, St Merryn		
DESIGNATION:	Scheduled Monument (No.1004234)	CONDITION:	Generally satisfactory but with significant localised problems
PRINCIPAL VULNERABILITY:	Coastal erosion	TREND:	Declining
OWNER TYPE:	Private	CONTACT:	Principal Heritage at Risk Adviser 0117 975 0700
SITE NAME:	St Constantine's chapel and holy well, St Me	erryn	
DESIGNATION:	Scheduled Monument (No.1018569)	CONDITION:	Generally unsatisfactory with major localised problems
PRINCIPAL VULNERABILITY:	Plant growth	TREND:	Declining
OWNER TYPE:	Private	CONTACT:	Principal Heritage at Risk Adviser 0117 975 0700
SITE NAME:	Hobbs Hill tin mine, openwork and lodebace 530m east and 160m north east of Chysege		
DESIGNATION:	Scheduled Monument (No.1021410)	CONDITION:	Extensive significant problems
PRINCIPAL VULNERABILITY:	Scrub/tree growth	TREND:	Declining
OWNER TYPE:	Private	CONTACT:	Principal Heritage at Risk Adviser 0117 975 0700
SITE NAME:	Hut circle village 330yds (300m) west of W	est Northwood F	arm, St Neot
DESIGNATION:	Scheduled Monument (No.1004662)	CONDITION:	Generally unsatisfactory with major localised problems
PRINCIPAL VULNERABILITY:	Scrub/tree growth	TREND:	Declining
OWNER TYPE:	Private	CONTACT:	Principal Heritage at Risk Adviser 0117 975 0700

- A Immediate risk of further rapid deterioration or loss of fabric; no solution agreed.

  B Immediate risk of further rapid deterioration or loss of fabric; solution agreed but not yet implemented.
- C Slow decay; no solution agreed.
- D Slow decay; solution agreed but not yet implemented.
- E Under repair or in fair to good repair, but no user identified; or under threat of vacancy with no obvious new user (applicable only to buildings capable of beneficial use).
- F Repair scheme in progress and (where applicable) end use or user identified; functionally redundant buildings with new use agreed but not yet implemented.

SITE NAME:	Medieval homestead and fields on Redhill D	owns, St Neot			
DESIGNATION:	Scheduled Monument (No.1003074)	CONDITION:	Generally unsatisfactory with major localised problems		
PRINCIPAL VULNERABILITY:	Plant growth	TREND:	Declining		
OWNER TYPE:	Private	CONTACT:	Principal Heritage at Risk Adviser 0117 975 0700		
SITE NAME:	Prehistoric field systems, enclosure, hut circles and rounds, with adjacent medieval settlement, longhouse and field system on Higher Langdon Farm, St Neot				
designation:	Scheduled Monument (No.1007475)	CONDITION:	Generally satisfactory but with significant localised problems		
PRINCIPAL VULNERABILITY:	Scrub/tree growth	TREND:	Improving		
OWNER TYPE:	Private	CONTACT:	Principal Heritage at Risk Adviser 0117 975 0700		
SITE NAME:	Prehistoric settlements and field system wit boundaries and tin streamworks on the Bro				
DESIGNATION:	Scheduled Monument (No.1007770)	CONDITION:	Generally unsatisfactory		
			with major localised problems		
PRINCIPAL VULNERABILITY:	Scrub/tree growth	TREND:	Declining		
OWNER TYPE:	Private	CONTACT:	Principal Heritage at Risk Adviser 0117 975 0700		
SITE NAME:	Round cairn 1.062km south west of Higher Langdon Farm, St Neot				
DESIGNATION:	Scheduled Monument (No.1007476)	CONDITION:	Generally satisfactory but with minor localised problems		
PRINCIPAL VULNERABILITY:	Other	TREND:	Unknown		
OWNER TYPE:	Private	CONTACT:	Principal Heritage at Risk Adviser 0117 975 0700		
SITE NAME:	Round cairn I.17km south west of Higher La	angdon Farm, St N	Neot		
DESIGNATION:	Scheduled Monument (No.1007477)	CONDITION:	Generally satisfactory but with minor localised problems		
PRINCIPAL VULNERABILITY:	Other	TREND:	Unknown		
OWNER TYPE:	Private	CONTACT:	Principal Heritage at Risk Adviser 0117 975 0700		
SITE NAME:	Bofarnel Downs round barrows, St Winnow	,			
DESIGNATION:	Scheduled Monument (No.1004437)	CONDITION:	Generally satisfactory but with significant localised problems		
PRINCIPAL VULNERABILITY:	Extensive stock erosion	TREND:	Declining		
OWNER TYPE:	Private	CONTACT:	Principal Heritage at Risk Adviser 0117 975 0700		
SITE NAME:	Respryn Bridge, St Winnow				
DESIGNATION:	Scheduled Monument (No.1006701)	CONDITION:	Generally satisfactory but with significant localised problems		
PRINCIPAL VULNERABILITY:	Limited/localised vehicle damage/erosion	TREND:	Declining		
OWNER TYPE:	Local authority	CONTACT:	Principal Heritage at Risk Adviser 0117 975 0700		

- A Immediate risk of further rapid deterioration or loss of fabric; no solution agreed.

  B Immediate risk of further rapid deterioration or loss of fabric; solution agreed but not yet implemented.
- C Slow decay; no solution agreed.
- D Slow decay; solution agreed but not yet implemented.
- E Under repair or in fair to good repair, but no user identified; or under threat of vacancy with no obvious new user (applicable only to buildings capable of beneficial use).
- F Repair scheme in progress and (where applicable) end use or user identified; functionally redundant buildings with new use agreed but not yet implemented.

# ABBREVIATIONS

SITE NAME:	Two round barrows north east of Fairy Cross	, St Winnow	
DESIGNATION:	Scheduled Monument (No.1004439)	CONDITION:	Generally unsatisfactory with major localised problems
PRINCIPAL VULNERABILITY:	Arable ploughing	TREND:	Declining
OWNER TYPE:	Private	CONTACT:	Principal Heritage at Risk Adviser 0117 975 0700
SITE NAME:	Condolden Barrow, Tintagel		
DESIGNATION:	Scheduled Monument (No.1004652)	CONDITION:	Generally satisfactory but with significant localised problems
PRINCIPAL VULNERABILITY:	Localised/limited stock erosion	TREND:	Declining
OWNER TYPE:	Private	CONTACT:	Principal Heritage at Risk Adviser 0117 975 0700
SITE NAME:	The Ballast Pond, Torpoint		
DESIGNATION:	Scheduled Monument (No.1007261)	CONDITION:	Generally satisfactory but with significant localised problems
PRINCIPAL VULNERABILITY:	Coastal erosion	TREND:	Unknown
OWNER TYPE:	Private	CONTACT:	Principal Heritage at Risk Adviser 0117 975 0700
SITE NAME:	Wheal Martyn china clay works,Treverbyn		
DESIGNATION:	Scheduled Monument (No.1003265)	CONDITION:	Generally satisfactory but with significant localised problems
PRINCIPAL VULNERABILITY:	Development requiring planning permission	TREND:	Stable
OWNER TYPE:	Private	CONTACT:	Principal Heritage at Risk Adviser 0117 975 0700
SITE NAME:	Carne Beacon round barrow 320m north of C	Carne Farm,Ve	ryan
DESIGNATION:	Scheduled Monument (No.1019745)	CONDITION:	Generally satisfactory but with significant localised problems
PRINCIPAL VULNERABILITY:	Extensive animal burrowing	TREND:	Declining
OWNER TYPE:	Private	CONTACT:	Principal Heritage at Risk Adviser 0117 975 0700
SITE NAME:	Warbstow Bury camp, Warbstow		
DESIGNATION:	Scheduled Monument (No.1006710)	CONDITION:	Generally unsatisfactory with major localised problems
PRINCIPAL VULNERABILITY:	Scrub/tree growth	TREND:	Declining
OWNER TYPE:	Local authority	CONTACT:	Principal Heritage at Risk Adviser 0117 975 0700
SITE NAME:	Ancient village south of Carburrow Tor, Warle	ggan	
DESIGNATION:	Scheduled Monument (No.1003073)	CONDITION:	Generally satisfactory but with significant localised problems
PRINCIPAL VULNERABILITY:	Plant growth	TREND:	Stable
OWNER TYPE:	Private	CONTACT:	Principal Heritage at Risk Adviser 0117 975 0700

- A Immediate risk of further rapid deterioration or loss of fabric; no solution agreed.

  B Immediate risk of further rapid deterioration or loss of fabric; solution agreed but not yet implemented.
- C Slow decay; no solution agreed.
- D Slow decay; solution agreed but not yet implemented.
- E Under repair or in fair to good repair, but no user identified; or under threat of vacancy with no obvious new user (applicable only to buildings capable of beneficial use).
- F Repair scheme in progress and (where applicable) end use or user identified; functionally redundant buildings with new use agreed but not yet implemented.

# ABBREVIATIONS

SITE NAME:	Grambla Roman camp, Wendron		
DESIGNATION:	Scheduled Monument (No.1003078)	CONDITION:	Generally unsatisfactory with major localised problems
PRINCIPAL VULNERABILITY:	Moderate stock erosion	TREND:	Declining
OWNER TYPE:	Private	CONTACT:	Principal Heritage at Risk Adviser 0117 975 0700
SITE NAME:	Trelill Well Chapel, near Helston, Wendron		
DESIGNATION:	Scheduled Monument (No.1006743)	CONDITION:	Generally unsatisfactory with major localised problems
PRINCIPAL VULNERABILITY:	Scrub/tree growth	TREND:	Improving
OWNER TYPE:	Private	CONTACT:	Principal Heritage at Risk Adviser 0117 975 0700
SITE NAME:	Bosigran Castle 900yds (820m) west of Bosigran	n, Zennor	
DESIGNATION:	Scheduled Monument (No.1003106)	CONDITION:	Generally unsatisfactory with major localised problems
PRINCIPAL VULNERABILITY:	Scrub/tree growth	TREND:	Stable
OWNER TYPE:	Private	CONTACT:	Principal Heritage at Risk Adviser 0117 975 0700
SITE NAME:	Porthmeor ancient village, Zennor		
DESIGNATION:	Scheduled Monument (No.1003071)	CONDITION:	Generally unsatisfactory with major localised problems
PRINCIPAL VULNERABILITY:	Scrub/tree growth	TREND:	Declining
OWNER TYPE:	Private	CONTACT:	Principal Heritage at Risk Adviser 0117 975 0700
SITE NAME:	Treen Common barrows, Zennor		
DESIGNATION:	Scheduled Monument (No.1004473)	CONDITION:	Generally satisfactory but with significant localised problems
PRINCIPAL VULNERABILITY:	Plant growth	TREND:	Declining
OWNER TYPE:	Private	CONTACT:	Principal Heritage at Risk Adviser 0117 975 0700
	SITE NAME: Carclew, Mylor	with an CI8	mal terraced and water gardens, together Blandscape park.The main house burned
	DESIGNATION: Registered Park and Garden Grade II, also CA, 5 LBs	Infill resider belts, substa	34 and the site is now in divided ownership.  Itial development has taken place in the park  Intial areas of woodland have been cleared
	condition: Extensive significant problems	and many ir	ndividual parkland trees have been lost.
	VULNERABILITY: Medium		
	TREND: Stable		
	OWNERTYPE: Private, multiple owners	Contact: Pri	incipal Heritage at Risk Adviser 0117 975 0700
SITE NAME:	Bodmin		
DESIGNATION:	Conservation Area	CONDITION:	Poor
VULNERABILITY:	Low	TREND:	Deteriorating
CONTACT:	Alyson Cooper (LPA) 01872 323603	NEW ENTRY?:	No

- A Immediate risk of further rapid deterioration or loss of fabric; no solution agreed.

  B Immediate risk of further rapid deterioration or loss of fabric; solution agreed but not yet implemented.
- C Slow decay; no solution agreed.
- D Slow decay; solution agreed but not yet implemented.
- E Under repair or in fair to good repair, but no user identified; or under threat of vacancy with no obvious new user (applicable only to buildings capable of beneficial use).
- F Repair scheme in progress and (where applicable) end use or user identified; functionally redundant buildings with new use agreed but not yet implemented.

#### **DEVON**

# DARTMOOR (NP)



SITE NAME: Higher Sigford, Sweet's Sigford, Ilsington, Teignbridge

DESIGNATION: Listed Building Grade II\* CONDITION: Vacant OCCUPANCY: D (D) PRIORITY: OWNERTYPE: Private

A rare example of a longhouse derivative in a farmstead context which has been used for agricultural storage in more recent years. Some internal and external stabilisation works have been carried out though further works are needed. Conditional consents for re-occupation of the house have been granted. New owner is negotiating the consent.

Contact: Principal Heritage at Risk Adviser 0117 975 0700

SITE NAME:	Medieval farmstead 340m south east of Cold East Cross, Ashburton, Teignbridge		
DESIGNATION:	Scheduled Monument (No.1019604)	CONDITION:	Generally satisfactory but with significant localised problems
PRINCIPAL VULNERABILITY:	Plant growth	TREND:	Declining
OWNER TYPE:	Private	CONTACT:	Principal Heritage at Risk Adviser 0117 975 0700

SITE NAME:	Taw River tin blowing mill, 840m south of Tawcroft, Belstone, West Devon		
DESIGNATION:	Scheduled Monument (No.1019228)	CONDITION:	Generally satisfactory
			but with minor localised problems
PRINCIPAL VULNERABILITY:	Plant growth	TREND:	Declining
OWNER TYPE:	Private	CONTACT:	Principal Heritage at Risk Adviser
			0117 975 0700

SITE NAME:	Enclosure, two stone hut circles and an alignment of upright stones 780m north west of Little Links Tor, Bridestowe, West Devon		
DESIGNATION:	Scheduled Monument (No.1007648)	CONDITION:	Generally satisfactory
			but with significant localised problems
PRINCIPAL VULNERABILITY:	Plant growth	TREND:	Declining
OWNER TYPE:	Private	CONTACT:	Principal Heritage at Risk Adviser
			0117 975 0700

SITE NAME:	Hut circles and a length of enclosure wall, forming part of a stone hut circle settlement 600m east of Nodden Gate, Bridestowe, West Devon		
DESIGNATION:	Scheduled Monument (No.1008638)	CONDITION:	Generally satisfactory
			but with significant localised problems
PRINCIPAL VULNERABILITY:	Plant growth	TREND:	Declining
OWNER TYPE:	Private	CONTACT:	Principal Heritage at Risk Adviser
			0117 975 0700

SITE NAME:	Hut circles and fields on Buckland Common, Buckland in the Moor, Teignbridge		
DESIGNATION:	Scheduled Monument (No.1004589)	CONDITION:	Generally unsatisfactory
			with major localised problems
PRINCIPAL VULNERABILITY:	Plant growth	TREND:	Declining
OWNER TYPE:	Private	CONTACT:	Principal Heritage at Risk Adviser
			0117 975 0700

SITE NAME:	Lizwell Bridge, Buckland in the Moor, Teign	bridge	
DESIGNATION:	Scheduled Monument (No.1003294)	CONDITION:	Generally unsatisfactory
			with major localised problems
PRINCIPAL VULNERABILITY:	Extensive natural erosion	TREND:	Declining
OWNER TYPE:	Private	CONTACT:	Principal Heritage at Risk Adviser
			0117 975 0700

#### PRIORITY (FOR BUILDINGS)

- A Immediate risk of further rapid deterioration or loss of fabric; no solution agreed.

  Immediate risk of further rapid deterioration or loss of fabric; solution agreed but not yet implemented.
- C Slow decay; no solution agreed.
- D Slow decay; solution agreed but not yet implemented.
- E Under repair or in fair to good repair, but no user identified; or under threat of vacancy with no obvious new user (applicable only to buildings capable of beneficial use).
- F Repair scheme in progress and (where applicable) end use or user identified; functionally redundant buildings with new use agreed but not yet implemented.

# NOTE: 2011 priority categories are given in brackets.

#### **ABBREVIATIONS**

CA LB LPA NP RPG SM UA WHS Conservation Area
Listed Building
Local Planning Authority
National Park
Registered Park and Garden
Scheduled Monument
Unitary Authority
World Heritage Site

SITE NAME:	Hut circles west of Higher Shapley, Chagfor	rd,West Devon	
designation:	Scheduled Monument (No.1002651)	CONDITION:	Generally satisfactory but with significant localised problems
PRINCIPAL VULNERABILITY:	Plant growth	TREND:	Declining
DWNER TYPE:	Private	CONTACT:	Principal Heritage at Risk Adviser 0117 975 0700
SITE NAME:	Agglomerated enclosure on the west side of	of the Erme Valley	below Stalldown, Cornwood, South Hams
DESIGNATION:	Scheduled Monument (No.1012740)	CONDITION:	Generally unsatisfactory with major localised problems
PRINCIPAL VULNERABILITY:	Plant growth	TREND:	Declining
OWNER TYPE:	Private	CONTACT:	Principal Heritage at Risk Adviser 0117 975 0700
SITE NAME:	Blowing house north of Yealm Steps, Corn	wood, South Hams	S
DESIGNATION:	Scheduled Monument (No.1002628)	CONDITION:	Generally satisfactory but with significant localised problems
PRINCIPAL VULNERABILITY:	Plant growth	TREND:	Declining
OWNER TYPE:	Private	CONTACT:	Principal Heritage at Risk Adviser 0117 975 0700
SITE NAME:	Enclosure on the west side of the Erme val	lley below Stalldov	wn, Cornwood, South Hams
DESIGNATION:	Scheduled Monument (No.1012767)	CONDITION:	Generally satisfactory but with significant localised problems
PRINCIPAL VULNERABILITY:	Plant growth	TREND:	Declining
OWNER TYPE:	Private	CONTACT:	Principal Heritage at Risk Adviser 0117 975 0700
SITE NAME:	Medieval settlement on Ford Waste, Cornv	vood, South Hams	
DESIGNATION:	Scheduled Monument (No.1002627)	CONDITION:	Generally satisfactory but with minor localised problems
PRINCIPAL VULNERABILITY:	Scrub/tree growth	TREND:	Declining
OWNER TYPE:	Private	CONTACT:	Principal Heritage at Risk Adviser 0117 975 0700
SITE NAME:	The southern of three enclosures north of	Ford Waste, Corr	nwood, South Hams
DESIGNATION:	Scheduled Monument (No.1012700)	CONDITION:	Generally satisfactory but with minor localised problems
PRINCIPAL VULNERABILITY:	Plant growth	TREND:	Declining
OWNER TYPE:	Private	CONTACT:	Principal Heritage at Risk Adviser 0117 975 0700
SITE NAME:	Three unenclosed stone hut circles on the north of Lower Piles, Cornwood, South Ha		Erme Valley,
DESIGNATION:	Scheduled Monument (No.1012768)	CONDITION:	Generally unsatisfactory with major localised problems
PRINCIPAL VULNERABILITY:	Plant growth	TREND:	Declining
OWNER TYPE:	Private	CONTACT:	Principal Heritage at Risk Adviser 0117 975 0700
			0.17 770 0700

- A Immediate risk of further rapid deterioration or loss of fabric; no solution agreed.

  B Immediate risk of further rapid deterioration or loss of fabric; solution agreed but not yet implemented.
- C Slow decay; no solution agreed.
- D Slow decay; solution agreed but not yet implemented.
- E Under repair or in fair to good repair, but no user identified; or under threat of vacancy with no obvious new user (applicable only to buildings capable of beneficial use).
- F Repair scheme in progress and (where applicable) end use or user identified; functionally redundant buildings with new use agreed but not yet implemented.

SITE NAME:	Two hut circles on the south east slope of Stalldown, Cornwood, South Hams			
designation:	Scheduled Monument (No.1012766)	CONDITION:	Generally satisfactory but with significant localised problems	
PRINCIPAL VULNERABILITY:	Plant growth	TREND:	Declining	
OWNER TYPE:	Private	CONTACT:	Principal Heritage at Risk Adviser	
			0117 975 0700	
SITE NAME:	Unenclosed stone hut settlement north ea	st of Yadsworthy.	Cornwood. South Hams	
DESIGNATION:	Scheduled Monument (No.1012771)	CONDITION:	Generally unsatisfactory	
DESIGNATION.	Scheduled Floridificht (100.1012771)	CONDITION.	with major localised problems	
PRINCIPAL VULNERABILITY:	Plant growth	TREND:	Declining	
OWNER TYPE:	Private	CONTACT:	Principal Heritage at Risk Adviser	
			0117 975 0700	
SITE NAME:	A double stone hut circle and enclosure 28	30m south of Dead	dlake Foot, Dartmoor Forest, West Devo	
DESIGNATION:	Scheduled Monument (No.1011569)	CONDITION:	Generally satisfactory	
			but with significant localised problems	
PRINCIPAL VULNERABILITY:	Plant growth	TREND:	Declining	
OWNER TYPE:	Private	CONTACT:	Principal Heritage at Risk Adviser	
			0117 975 0700	
SITE NAME:	Camp 325yds (300m) south east of Archerton, Dartmoor Forest, West Devon			
DESIGNATION:	Scheduled Monument (No.1002636)	CONDITION:	Generally unsatisfactory	
			with major localised problems	
PRINCIPAL VULNERABILITY:	Forestry	TREND:	Declining	
OWNER TYPE:	Private	CONTACT:	Principal Heritage at Risk Adviser 0117 975 0700	
			0117 973 0700	
SITE NAME:	Coaxial fields, prehistoric settlement, two of 900m south east of Stannon Tor, Dartmoor			
DESIGNATION:	Scheduled Monument (No.1021339)	CONDITION:	Generally satisfactory	
			but with significant localised problems	
PRINCIPAL VULNERABILITY:	Plant growth	TREND:	Declining	
OWNER TYPE:	Private	CONTACT:	Principal Heritage at Risk Adviser	
			0117 975 0700	
SITE NAME:	Hut circle and field system north west of S	Saddle Bridge, Dar	tmoor Forest, West Devon	
DESIGNATION:	Scheduled Monument (No.1002601)	CONDITION:	Generally unsatisfactory	
			with major localised problems	
PRINCIPAL VULNERABILITY:	Plant growth	TREND:	Stable	
OWNER TYPE:	Private	CONTACT:	Principal Heritage at Risk Adviser	
			0117 975 0700	
SITE NAME:	Medieval settlement 470m east of Hartylan	ıd, Dartmoor Fore	est, West Devon	
DESIGNATION:	Scheduled Monument (No.1021338)	CONDITION:	Generally satisfactory	
			but with significant localised problems	
PRINCIPAL VULNERABILITY:	Plant growth	TREND:	Stable	
OWNER TYPE:	Private	CONTACT:	Principal Heritage at Risk Adviser	
			0117 975 0700	

- A Immediate risk of further rapid deterioration or loss of fabric; no solution agreed.

  B Immediate risk of further rapid deterioration or loss of fabric; solution agreed but not yet implemented.
- C Slow decay; no solution agreed.
- D Slow decay; solution agreed but not yet implemented.
- E Under repair or in fair to good repair, but no user identified; or under threat of vacancy with no obvious new user (applicable only to buildings capable of beneficial use).
- F Repair scheme in progress and (where applicable) end use or user identified; functionally redundant buildings with new use agreed but not yet implemented.

	Prehistoric enclosed settlement 740m north west of Hartland Tor, Dartmoor Forest, West Devon			
DESIGNATION:	Scheduled Monument (No.1021335)	CONDITION:	Generally unsatisfactory with major localised problems	
PRINCIPAL VULNERABILITY:	Plant growth	TREND:	Declining	
OWNER TYPE:	Private	CONTACT:	Principal Heritage at Risk Adviser	
			0117 975 0700	
SITE NAME:	Two irregular aggregate field systems with a boundary stones and historic fields on Rido			
DESIGNATION:	Scheduled Monument (No.1018930)	CONDITION:	Generally satisfactory	
DESIGNATION.	Scheduled Floridifient (140.1010750)	CONDITION.	but with significant localised problems	
PRINCIPAL VULNERABILITY:	Plant growth	TREND:	Declining	
OWNER TYPE:	Private.	CONTACT:	Principal Heritage at Risk Adviser	
		22.1	0117 975 0700	
SITE NAME:	Enclosure and hut circles east of Huntingdo	on Ford, Dean Pric	or, South Hams	
DESIGNATION:	Scheduled Monument (No.1002536)	CONDITION:	Generally satisfactory	
	,		but with significant localised problems	
PRINCIPAL VULNERABILITY:	Plant growth	TREND:	Declining	
OWNER TYPE:	Private	CONTACT:	Principal Heritage at Risk Adviser	
			0117 975 0700	
SITE NAME:	Hut circles and two enclosures on Dean M	oor, near River Av	on. Dean Prior. South Hams	
DESIGNATION:	Scheduled Monument (No.1003828)	CONDITION:	Generally satisfactory	
	Diagram and the		but with significant localised problems	
PRINCIPAL VULNERABILITY:	Plant growth Private	TREND:	Declining	
OWNER TYPE:	Frivate	CONTACT:	Principal Heritage at Risk Adviser 0117 975 0700	
SITE NAME:	Prestonbury Castle (hillfort), Drewsteignto	n,West Devon		
DESIGNATION:	Scheduled Monument (No.1003861)	CONDITION:	Generally satisfactory	
			but with significant localised problems	
PRINCIPAL VULNERABILITY:	Moderate animal burrowing	TREND:	Declining	
	Private	CONTACT:	Principal Heritage at Risk Adviser	
OWNER TYPE:				
OWNER TYPE:		201111	0117 975 0700	
	Chambered cairn 430m south of Buttern, C			
SITE NAME:	Chambered cairn 430m south of Buttern, C		on	
SITE NAME:		Sidleigh,West Dev		
SITE NAME: DESIGNATION:	Chambered cairn 430m south of Buttern, C	Sidleigh,West Dev	on Generally unsatisfactory	
SITE NAME:  DESIGNATION:  PRINCIPAL VULNERABILITY:	Chambered cairn 430m south of Buttern, C Scheduled Monument (No.1021217)	Gidleigh, West Dev	on  Generally unsatisfactory  with major localised problems	
OWNER TYPE:  SITE NAME:  DESIGNATION:  PRINCIPAL VULNERABILITY:  OWNER TYPE:	Chambered cairn 430m south of Buttern, C Scheduled Monument (No.1021217)	Gidleigh, West Dev  CONDITION:  TREND:	on  Generally unsatisfactory  with major localised problems  Declining	
SITE NAME:  DESIGNATION:  PRINCIPAL VULNERABILITY:	Chambered cairn 430m south of Buttern, C Scheduled Monument (No.1021217)	CONDITION:  TREND:  CONTACT:	on  Generally unsatisfactory with major localised problems Declining Principal Heritage at Risk Adviser 0117 975 0700	
SITE NAME:  DESIGNATION:  PRINCIPAL VULNERABILITY:  OWNER TYPE:  SITE NAME:	Chambered cairn 430m south of Buttern, Country Scheduled Monument (No.1021217)  Plant growth Private  Chambered cairn 830m south of Buttern, Country States	CONDITION:  TREND:  CONTACT:  Gidleigh, West Dev	on  Generally unsatisfactory with major localised problems Declining Principal Heritage at Risk Adviser 0117 975 0700  on	
SITE NAME:  DESIGNATION:  PRINCIPAL VULNERABILITY:  OWNER TYPE:	Chambered cairn 430m south of Buttern, C Scheduled Monument (No.1021217) Plant growth Private	CONDITION:  TREND:  CONTACT:	on  Generally unsatisfactory with major localised problems Declining Principal Heritage at Risk Adviser 0117 975 0700  on Generally satisfactory	
SITE NAME:  DESIGNATION:  PRINCIPAL VULNERABILITY:  OWNER TYPE:  SITE NAME:  DESIGNATION:	Chambered cairn 430m south of Buttern, Country Scheduled Monument (No.1021217)  Plant growth Private  Chambered cairn 830m south of Buttern, Country Scheduled Monument (No.1021216)	CONDITION:  TREND: CONTACT:  Gidleigh, West Dev	on  Generally unsatisfactory with major localised problems Declining Principal Heritage at Risk Adviser 0117 975 0700  on  Generally satisfactory but with significant localised problems	
SITE NAME:  DESIGNATION:  PRINCIPAL VULNERABILITY:  OWNER TYPE:  SITE NAME:	Chambered cairn 430m south of Buttern, Country Scheduled Monument (No.1021217)  Plant growth Private  Chambered cairn 830m south of Buttern, Country States	CONDITION:  TREND:  CONTACT:  Gidleigh, West Dev	on  Generally unsatisfactory with major localised problems Declining Principal Heritage at Risk Adviser 0117 975 0700  on	

- A Immediate risk of further rapid deterioration or loss of fabric; no solution agreed.

  B Immediate risk of further rapid deterioration or loss of fabric; solution agreed but not yet implemented.
- C Slow decay; no solution agreed.
- D Slow decay; solution agreed but not yet implemented.
- E Under repair or in fair to good repair, but no user identified; or under threat of vacancy with no obvious new user (applicable only to buildings capable of beneficial use).
- F Repair scheme in progress and (where applicable) end use or user identified; functionally redundant buildings with new use agreed but not yet implemented.

SITE NAME:	Coaxial field system, associated and later re Gidleigh, West Devon	emains at Throwle	igh Common and Kennon Hill,	
DESIGNATION:	Scheduled Monument (No.1018916)	CONDITION:	Generally unsatisfactory	
			with major localised problems	
PRINCIPAL VULNERABILITY:	Plant growth	TREND:	Declining	
OWNER TYPE:	Private	CONTACT:	Principal Heritage at Risk Adviser 0117 975 0700	
SITE NAME:	Part of a coaxial field system, prehistoric se	ettlements and cai	ns on Buttern Hill, Gidleigh, West Devo	
DESIGNATION:	Scheduled Monument (No.1021215)	CONDITION:	Generally satisfactory but with significant localised problems	
PRINCIPAL VULNERABILITY:	Plant growth	TREND:	Declining	
OWNER TYPE:	Private	CONTACT:	Principal Heritage at Risk Adviser 0117 975 0700	
SITE NAME:	Stone hut circle 380m north west of North	h Creaber, Gidleigl	n,West Devon	
DESIGNATION:	Scheduled Monument (No.1021220)	CONDITION:	Generally satisfactory	
	· · ·		but with significant localised problems	
PRINCIPAL VULNERABILITY:	Plant growth	TREND:	Declining	
OWNER TYPE:	Private	CONTACT:	Principal Heritage at Risk Adviser 0117 975 0700	
SITE NAME:	Stone hut circle and field system 580m nor forming part of a coaxial field system on B			
DESIGNATION:	Scheduled Monument (No.1021219)	CONDITION:	Generally satisfactory	
			but with significant localised problems	
PRINCIPAL VULNERABILITY:	Plant growth	TREND:	Declining	
OWNER TYPE:	Private	CONTACT:	Principal Heritage at Risk Adviser 0117 975 0700	
SITE NAME:	Two stone hut circles and field system, 590m south of Buttern, forming part of a coaxial field system on Buttern Hill, Gidleigh, West Devon			
DESIGNATION:	Scheduled Monument (No.1021218)	CONDITION:	Generally unsatisfactory with major localised problems	
PRINCIPAL VULNERABILITY:	Plant growth	TREND:	Declining	
OWNER TYPE:	Private	CONTACT:	Principal Heritage at Risk Adviser	
			0117 975 0700	
SITE NAME:	Agglomerated enclosure with hut circles, so	outh of Lower Pile	s, Harford, South Hams	
designation:	Scheduled Monument (No.1009578)	CONDITION:	Generally unsatisfactory with major localised problems	
PRINCIPAL VULNERABILITY:	Plant growth	TREND:	Declining	
OWNER TYPE:	Private	CONTACT:	Principal Heritage at Risk Adviser	
			0117 975 0700	
SITE NAME:	Blowing house at junction of Hook Lake ar	nd River Erme, Ha	ford, South Hams	
DESIGNATION:	Scheduled Monument (No.1002605)	CONDITION:	Generally satisfactory but with significant localised problems	
PRINCIPAL VULNERABILITY:	Plant growth	TREND:	Declining	
OWNER TYPE:	Private	CONTACT:	Principal Heritage at Risk Adviser	
			0117 975 0700	

- A Immediate risk of further rapid deterioration or loss of fabric; no solution agreed.

  B Immediate risk of further rapid deterioration or loss of fabric; solution agreed but not yet implemented.
- C Slow decay; no solution agreed.
- D Slow decay; solution agreed but not yet implemented.
- E Under repair or in fair to good repair, but no user identified; or under threat of vacancy with no obvious new user (applicable only to buildings capable of beneficial use).
- F Repair scheme in progress and (where applicable) end use or user identified; functionally redundant buildings with new use agreed but not yet implemented.

# ABBREVIATIONS

SITE NAME:	Blowing house north of Dry Lake, Harford	South Hams	
DESIGNATION:	Scheduled Monument (No.1002609)	CONDITION:	Generally unsatisfactory with major localised problems
PRINCIPAL VULNERABILITY:	Plant growth	TREND:	Stable
OWNER TYPE:	Private	CONTACT:	Principal Heritage at Risk Adviser 0117 975 0700
SITE NAME:	Cairn in north east corner of Lower Piles,	Harford, South Ha	nms
DESIGNATION:	Scheduled Monument (No.1009575)	CONDITION:	Generally satisfactory but with significant localised problems
PRINCIPAL VULNERABILITY:	Plant growth	TREND:	Declining
OWNER TYPE:	Private	CONTACT:	Principal Heritage at Risk Adviser 0117 975 0700
SITE NAME:	Enclosure and hut circles at Piles Corner, H	Harford, South Hai	ns
DESIGNATION:	Scheduled Monument (No.1013108)	CONDITION:	Generally unsatisfactory with major localised problems
PRINCIPAL VULNERABILITY:	Plant growth	TREND:	Declining
OWNER TYPE:	Private	CONTACT:	Principal Heritage at Risk Adviser 0117 975 0700
SITE NAME:	Enclosure with hut circles east of Addicom	be, Harford, South	ı Hams
DESIGNATION:	Scheduled Monument (No.1017609)	CONDITION:	Generally unsatisfactory
			with major localised problems
PRINCIPAL VULNERABILITY:	Plant growth	TREND:	Declining
OWNER TYPE:	Private	CONTACT:	Principal Heritage at Risk Adviser 0117 975 0700
SITE NAME:	Enclosure with hut circles east of Addicom	be, Harford, South	ı Hams
DESIGNATION:	Scheduled Monument (No.1012484)	CONDITION:	Generally satisfactory but with significant localised problems
PRINCIPAL VULNERABILITY:	Plant growth	TREND:	Declining
OWNER TYPE:	Private	CONTACT:	Principal Heritage at Risk Adviser 0117 975 0700
SITE NAME:	Enclosure with hut circles in Higher Piles n	ewtake, Harford, S	South Hams
DESIGNATION:	Scheduled Monument (No.1013110)	CONDITION:	Generally unsatisfactory with major localised problems
PRINCIPAL VULNERABILITY:	Plant growth	TREND:	Declining
OWNER TYPE:	Private	CONTACT:	Principal Heritage at Risk Adviser 0117 975 0700
SITE NAME:	Enclosure with hut circles to the north eas	t of Piles Copse, I	Harford, South Hams
DESIGNATION:	Scheduled Monument (No.1013106)	CONDITION:	Generally satisfactory but with significant localised problems
	Plant growth	TREND:	Declining
PRINCIPAL VULNERABILITY:	Thank growth		Principal Heritage at Risk Adviser

- A Immediate risk of further rapid deterioration or loss of fabric; no solution agreed.

  B Immediate risk of further rapid deterioration or loss of fabric; solution agreed but not yet implemented.
- C Slow decay; no solution agreed.
- D Slow decay; solution agreed but not yet implemented.
- E Under repair or in fair to good repair, but no user identified; or under threat of vacancy with no obvious new user (applicable only to buildings capable of beneficial use).
- F Repair scheme in progress and (where applicable) end use or user identified; functionally redundant buildings with new use agreed but not yet implemented.

SITE NAME:	Hut circles and enclosure to south of Left	Lake, Harford, Sou	ith Hams
DESIGNATION:	Scheduled Monument (No.1004574)	CONDITION:	Generally satisfactory but with significant localised problems
PRINCIPAL VULNERABILITY:	Plant growth	TREND:	Declining
OWNER TYPE:	Private	CONTACT:	Principal Heritage at Risk Adviser 0117 975 0700
SITE NAME:	Hut circles in Erme Pound east of River Er	me, Harford, Soutl	h Hams
DESIGNATION:	Scheduled Monument (No.1002604)	CONDITION:	Generally unsatisfactory with major localised problems
PRINCIPAL VULNERABILITY:	Plant growth	TREND:	Declining
OWNER TYPE:	Private	CONTACT:	Principal Heritage at Risk Adviser 0117 975 0700
SITE NAME:	Stone row, cairn and enclosures near Hook Lane, Erme Valley, Harford, South Hams		
DESIGNATION:	Scheduled Monument (No.1002493)	CONDITION:	Generally unsatisfactory with major localised problems
PRINCIPAL VULNERABILITY:	Plant growth	TREND:	Declining
OWNER TYPE:	Private	CONTACT:	Principal Heritage at Risk Adviser 0117 975 0700
SITE NAME:	Unenclosed stone hut settlement on the ea	ast side of the Ern	ne Valley, north Harford Moor,
DESIGNATION:	Scheduled Monument (No.1012747)	CONDITION:	Generally satisfactory but with significant localised problems
PRINCIPAL VULNERABILITY:	Plant growth	TREND:	Declining
OWNER TYPE:	Private	CONTACT:	Principal Heritage at Risk Adviser 0117 975 0700
SITE NAME:	Unenclosed stone hut settlement with encl	osures north of P	iles Copse, Harford, South Hams
DESIGNATION:	Scheduled Monument (No.1012765)	CONDITION:	Generally unsatisfactory with major localised problems
PRINCIPAL VULNERABILITY:	Plant growth	TREND:	Declining
OWNER TYPE:	Private	CONTACT:	Principal Heritage at Risk Adviser 0117 975 0700
SITE NAME:	Eight cairns forming part of a cairn cemetery on Holne Ridge and a stone alignment immediately west of Horn's Cross, Holne, South Hams		
DESIGNATION:	Scheduled Monument (No.1019273)	CONDITION:	Generally satisfactory but with significant localised problems
PRINCIPAL VULNERABILITY:	Plant growth	TREND:	Declining
OWNER TYPE:	Government or Agency	CONTACT:	Principal Heritage at Risk Adviser 0117 975 0700
SITE NAME:	Enclosed prehistoric settlement and round Holne, South Hams	cairn 880m south	west of Venford Reservoir dam,
DESIGNATION:	Scheduled Monument (No.1020095)	CONDITION:	Generally satisfactory but with significant localised problems
PRINCIPAL VULNERABILITY:	Plant growth	TREND:	Declining
OWNER TYPE:	Utility	CONTACT:	Principal Heritage at Risk Adviser 0117 975 0700

- A Immediate risk of further rapid deterioration or loss of fabric; no solution agreed.

  B Immediate risk of further rapid deterioration or loss of fabric; solution agreed but not yet implemented.
- C Slow decay; no solution agreed.
- D Slow decay; solution agreed but not yet implemented.
- E Under repair or in fair to good repair, but no user identified; or under threat of vacancy with no obvious new user (applicable only to buildings capable of beneficial use).
- F Repair scheme in progress and (where applicable) end use or user identified; functionally redundant buildings with new use agreed but not yet implemented.

# ABBREVIATIONS

Plant growth Utility centre.  Plant growth Plant growth Declining Declining Control Principal Heritage at Risk Adviser 0117 975 0700  Plant growth Plant growth Coal authority Control Principal Heritage at Risk Adviser 0117 975 0700  Plant growth Plant growth Coal authority Control Principal Heritage at Risk Adviser 0117 975 0700  Plant growth Plant growth Plant growth Plant growth Plant growth Principal Heritage at Risk Adviser 0117 975 0700  Plant growth Plant growth Plant growth Plant growth Principal Heritage at Risk Adviser 0117 975 0700  Plant growth Pl	SITE NAME:	Enclosed prehistoric settlement and three round cairns 870m south east of Horn's Cross, Holne, South Hams			
Plant growth  Four caims 310m south of Horn's Cross forming part of a caim cemetery on Holne Ridge, Holne, South Hams  Principal Heritage at Risk Activiser 0117 975 0700  Generally satisfactory but with significant localised problems  Principal Heritage at Risk Activiser 0117 975 0700  Generally satisfactory but with significant localised problems  Principal Heritage at Risk Activiser 0117 975 0700  Four caims on Holne Lee I140m north west of Greatcombe, Holne, South Hams  Description  Four caims on Holne Lee I140m north west of Greatcombe, Holne, South Hams  Description  Four caims on Holne Lee I140m north west of Greatcombe, Holne, South Hams  Description  Four caims on Holne Lee I140m north west of Greatcombe, Holne, South Hams  Description  Consider the Scheduled Monument (No.1019268)  Consider the Scheduled Monument (No.1019268)  Consider the Scheduled Monument (No.1019268)  Consider the Scheduled Monument (No.1003842)  Consider the Scheduled Monument (No.100487)  Consider	DESIGNATION:	Scheduled Monument (No.1020096)	CONDITION:	Generally unsatisfactory	
Description   Contract   Contra				·	
Four calms 310m south of Horn's Cross forming part of a calm cemetery on Holne Ridge, Holne, South Hams Scheduled Monument (No.1019272) CONSTRUCT	PRINCIPAL VULNERABILITY:	Plant growth	TREND:	8	
Holne, South Hams Scheduled Monument (No.1019272) CONDITION Scheduled Monument (No.1019272) CONDITION Scheduled Monument (No.1019272) CONDITION PRINCIPAL VALIMATION Local authority CONTINEN Four cairns on Holne Lee 1140m north west of Greatcombe, Holne, South Hams Described Valimation Scheduled Monument (No.1019268) CONDITION PRINCIPAL VALIMATION CONTINEN PRINCIPAL VALIMATION Local authority CONTINEN CONT	OWNER TYPE:	Utility	CONTACT:		
Dut with significant localised problems principal Heritage at Risk Adviser 0117 975 0700  SITE NAME:  FOUR cairns on Holne Lee 1140m north west of Greatcombe, Holne, South Hams  DESIGNATION:  Scheduled Monument (No.1019268)  CONDITION:  Generally satisfactory but with significant localised problems of the principal Heritage at Risk Adviser 0117 975 0700  STEENAGE AND SCHEDULE PRINCIPAL ADVISED STANDERS OF THE P	SITE NAME:				
Dut with significant localised problems principal Heritage at Risk Adviser 0117 975 0700  SITE NAME:  FOUR cairns on Holne Lee 1140m north west of Greatcombe, Holne, South Hams  DESIGNATION:  Scheduled Monument (No.1019268)  CONDITION:  Generally satisfactory but with significant localised problems of the principal Heritage at Risk Adviser 0117 975 0700  STEENAGE AND SCHEDULE PRINCIPAL ADVISED STANDERS OF THE P	DESIGNATION:	Scheduled Monument (No.1019272)	CONDITION:	Generally satisfactory	
Plant growth mentor Contract Contract Principal Heritage at Risk Adviser O117 975 0700  Better NAME  Four cairns on Holne Lee 1140m north west of Greatcombe, Holne, South Hams  Scheduled Monument (No.1019268) Contract Declining  Sentiment Volumentature. Plant growth TREND Declining  Sentential Statistical Principal Heritage at Risk Adviser O117 975 0700  Better NAME  Holne Chase Castle, Holne, South Hams  Sestimation Scheduled Monument (No.1003842) Contract Principal Heritage at Risk Adviser O117 975 0700  Better NAME  Holne Chase Castle, Holne, South Hams  Sestimation Scheduled Monument (No.1003842) Contract Principal Heritage at Risk Adviser O117 975 0700  Better NAME  Holne Chase Castle, Holne, South Hams  Sestimation Scheduled Monument (No.1003842) Contract Principal Heritage at Risk Adviser O117 975 0700  Better NAME  Medieval farmstead and field system, post-medieval tinworks, prehistoric settlements and cairns north and west of Gibby Coombe, Holne, South Hams  Scheduled Monument (No.1019591) Contract Principal Heritage at Risk Adviser O117 975 0700  Better NAME  Medieval farmstead and field system, post-medieval tinworks, prehistoric settlements and cairns north and west of Gibby Coombe, Holne, South Hams  Scheduled Monument (No.1019591) Contract Principal Heritage at Risk Adviser O117 975 0700  Better NAME  Part of the Dartmeet coaxial field system and other archaeological remains on Holne Moor west and north west of Venford Reservoir, Holne, South Hams  Declining  Part of the Dartmeet coaxial field system and other archaeological remains on Holne Moor west and north west of Venford Reservoir, Holne, South Hams  Declining  Part of the Dartmeet coaxial field system and other archaeological remains on Holne Moor west and north west of Venford Reservoir, Holne, South Hams  Declining  Part of the Dartmeet coaxial field system and other archaeological remains on Holne Moor west and north west of Venford Reservoir, Holne, South Hams  Declining  Declining  Part of the Dartmeet coaxial field system of Horne, So		,			
Four cairns on Holne Lee II140m north west of Greatcombe, Holne, South Hams  DESCRAFICE  SCHEDING LABREAGEUTE  Flant growth  Hant growth  Formation  Scheduled Monument (No.1019268)  DECIRING  Principal Heritage at Risk Adviser  DECIRING  DECIRING  Principal Heritage at Risk Adviser  O117 975 0700  DECIRING  Principal Heritage at Risk Adviser  O117 975 0700  DECIRING  DECIRI	PRINCIPAL VULNERABILITY:	Plant growth	TREND:		
Scheduled Monument (No.1019268)  Scheduled Monument (No.1003842)  Stable  Private  Private  Scheduled Monument (No.1019268)  Stable  Medieval farmstead and field system, post-medieval tinworks, prehistoric settlements and cairns north and west of Gibby Coombe, Holne, South Hams  Designation:  Scheduled Monument (No.1019591)  Scheduled Monument (No.1020487)  Scheduled Monument (No.1019274)  Sch	OWNER TYPE:	~	CONTACT:	,	
Brinkbright volkerabelity:  Plant growth  Designation  Scheduled Monument (No.1003842)  Designation  Principal Heritage at Risk Adviser  O117 975 0700  Generally satisfactory but with significant localised problems  Stable  Designation  Principal Heritage at Risk Adviser  O117 975 0700  Generally satisfactory but with significant localised problems  Stable  Designation  Principal Heritage at Risk Adviser  O117 975 0700  Generally satisfactory but with significant localised problems  Stable  Designation  Principal Heritage at Risk Adviser  O117 975 0700  Medieval farmstead and field system, post-medieval tinworks, prehistoric settlements and cairns north and west of Gibby Coombe, Holne, South Hams  Designation  Scheduled Monument (No.1019591)  CONDITION  Generally satisfactory but with significant localised problems  Principal Heritage at Risk Adviser  O117 975 0700  Principal Heritage at Risk Adviser  O117 975 0700  Generally satisfactory with major localised problems  Designation  Scheduled Monument (No.1020487)  Designation  Scheduled Monument (No.1019274)  Designation  Scheduled Monument (No.1019274)  Designation  Scheduled Monument (No.1019274)  Designation  Scheduled Monument (No.1019274)  Designation  Designation  Partially enclosed stone hut circle settlement 350m south west of Horn's Cross, Holne, South Hams  Designation  Designa	SITE NAME:	Four cairns on Holne Lee 1140m north west of Greatcombe, Holne, South Hams			
DESIGNATION:  Local authority  CONTECT:  Principal Heritage at Risk Adviser 0117 975 0700  STEINAME:  Holne Chase Castle, Holne, South Hams  DESIGNATION:  Scheduled Monument (No.1003842)  CONDITION:  Generally satisfactory but with significant localised problems  PRINCIPAL VALNERABILITY:  Plant growth  TREND:  Stable  Private  Private  CONTACT:  Principal Heritage at Risk Adviser 0117 975 0700  STEINAME:  Medieval farmstead and field system, post-medieval tinworks, prehistoric settlements and cairns north and west of Gibby Coombe, Holne, South Hams  DESIGNATION:  Scheduled Monument (No.1019591)  CONDITION:  Generally satisfactory but with significant localised problems  PRINCIPAL VALNERABILITY:  Designation:  Plant growth  TREND:  Designation:  Principal Heritage at Risk Adviser 0117 975 0700  STEINAME:  Part of the Dartmeet coaxial field system and other archaeological remains on Holne Moor  west and north west of Venford Reservoir, Holne, South Hams  DESIGNATION:  SCHEMANIE:  Part of the Dartmeet coaxial field system and other archaeological remains on Holne Moor  west and north west of Venford Reservoir, Holne, South Hams  DESIGNATION:  SCHEMANIE:  Plant growth  TREND:  Declining  Generally satisfactory with major localised problems  Principal Heritage at Risk Adviser 0117 975 0700  STEINAME:  Partially enclosed stone hut circle settlement 350m south west of Horn's Cross, Holne, South Hams  DESIGNATION:  Scheduled Monument (No.1019274)  CONDITION:  Generally satisfactory but with significant localised problems  PRINCIPAL VALNERABILITY:  DESIGNATION:  Principal Heritage at Risk Adviser 0117 975 0700  Declining  DESIGNATION:  Principal Heritage at Risk Adviser 0117 975 0700	DESIGNATION:		CONDITION:	Generally satisfactory but with significant localised problems	
Holne Chase Castle, Holne, South Hams  Scheduled Monument (No.1003842)  STERNAME  PRINCIPAL VALINERABILITY:  Plant growth  Medieval farmstead and field system, post-medieval tinworks, prehistoric settlements and cairns north and west of Gibby Coombe, Holne, South Hams  DESIGNATION  Scheduled Monument (No.1019591)  STERNAME:  Medieval farmstead and field system, post-medieval tinworks, prehistoric settlements and cairns north and west of Gibby Coombe, Holne, South Hams  DESIGNATION  Scheduled Monument (No.1019591)  CONDITION:  Generally satisfactory but with significant localised problems  PRINCIPAL VALNERABILITY:  Plant growth  TREND:  Declining  Declining  PART of the Dartmeet coaxial field system and other archaeological remains on Holne Moor west and north west of Venford Reservoir, Holne, South Hams  DESIGNATION  Scheduled Monument (No.1020487)  DESIGNATION  Scheduled Monument (No.1020487)  DECIDING  PART of the Dartmeet coaxial field system and other archaeological remains on Holne Moor west and north west of Venford Reservoir, Holne, South Hams  DESIGNATION  Scheduled Monument (No.1020487)  DECIDING  PRINCIPAL VALNERABILITY:  Plant growth  TREND:  Declining  DECIDING  STERNAME:  Partially enclosed stone hut circle settlement 350m south west of Horn's Cross, Holne, South Hams  DESIGNATION  Scheduled Monument (No.1019274)  CONDITION:  Generally satisfactory but with significant localised problems  PRINCIPAL VALNERABILITY:  Plant growth  TREND:  Declining  DESIGNATION  Scheduled Monument (No.1019274)  TREND:  Declining  DESIGNATION  Principal Heritage at Risk Adviser	PRINCIPAL VULNERABILITY:	~	TREND:		
DESIGNATION:  Scheduled Monument (No.1003842)  CONDITION:  Generally satisfactory but with significant localised problems stable  Private  Private  Private  Medieval farmstead and field system, post-medieval tinworks, prehistoric settlements and cairns north and west of Gibby Coombe, Holne, South Hams  DESIGNATION:  Scheduled Monument (No.1019591)  CONDITION:  Generally satisfactory but with significant localised problems owner type:  Principal vulnerability:  Plant growth  TREND:  Declining  Devining  Part of the Dartmeet coaxial field system and other archaeological remains on Holne Moor west and north west of Venford Reservoir, Holne, South Hams  DESIGNATION:  Scheduled Monument (No.1020487)  CONDITION:  Generally satisfactory with major localised problems  PRINCIPAL VULNERABILITY:  Plant growth  TREND:  Declining  OWNER TYPE  Part agrowth  TREND:  Declining  OWNER TYPE  Partially enclosed stone hut circle settlement 350m south west of Horn's Cross, Holne, South Hams  DESIGNATION:  Scheduled Monument (No.1019274)  CONDITION:  Generally satisfactory but with significant localised problems  PRINCIPAL VULNERABILITY:  Pincipal Heritage at Risk Adviser  0117 975 0700	OWNER TYPE:	Local authority	CONTACT:	, ,	
Dut with significant localised problems Stable OWNERTYPE Private Priva	SITE NAME:	Holne Chase Castle, Holne, South Hams			
Private  Private  Private  Private  Private  Principal Heritage at Risk Adviser 0117 975 0700  Medieval farmstead and field system, post-medieval tinworks, prehistoric settlements and cairns north and west of Gibby Coombe, Holne, South Hams  DESIGNATION: Scheduled Monument (No.1019591)  CONDITION: Generally satisfactory but with significant localised problems  PRINCIPAL VULNERABILITY: Plant growth  TREND: Declining  OWNER TYPE:  Part of the Dartmeet coaxial field system and other archaeological remains on Holne Moor west and north west of Venford Reservoir, Holne, South Hams  DESIGNATION: Scheduled Monument (No.1020487)  PRINCIPAL VULNERABILITY: Plant growth  TREND: Declining  OWNER TYPE:  Local authority  Partially enclosed stone hut circle settlement 350m south west of Horn's Cross, Holne, South Hams  DESIGNATION: Scheduled Monument (No.1019274)  CONDITION: Generally satisfactory with major localised problems  Principal Heritage at Risk Adviser  0117 975 0700  STIE NAME: Partially enclosed stone hut circle settlement 350m south west of Horn's Cross, Holne, South Hams  DESIGNATION: Scheduled Monument (No.1019274)  CONDITION: Generally satisfactory but with significant localised problems  PRINCIPAL VULNERABILITY: Plant growth  TREND: Declining  OWNER TYPE: Local authority Plant growth  TREND: Declining	DESIGNATION:	Scheduled Monument (No.1003842)	CONDITION:	Generally satisfactory but with significant localised problems	
Medieval farmstead and field system, post-medieval tinworks, prehistoric settlements and cairns north and west of Gibby Coombe, Holne, South Hams  DESIGNATION: Scheduled Monument (No.1019591) CONDITION: Generally satisfactory but with significant localised problems  PRINCIPAL VULNERABILITY: Plant growth TREND: Declining  OWNERTYPE: Local authority CONTACT: Principal Heritage at Risk Adviser  O117 975 0700  STIE NAME: Part of the Dartmeet coaxial field system and other archaeological remains on Holne Moor west and north west of Venford Reservoir, Holne, South Hams  DESIGNATION: Scheduled Monument (No.1020487) CONDITION: Generally unsatisfactory with major localised problems  PRINCIPAL VULNERABILITY: Plant growth TREND: Declining  OWNERTYPE: Local authority CONTACT: Principal Heritage at Risk Adviser  O117 975 0700  STIE NAME: Partially enclosed stone hut circle settlement 350m south west of Horn's Cross, Holne, South Hams  DESIGNATION: Scheduled Monument (No.1019274) CONDITION: Generally satisfactory but with significant localised problems  PRINCIPAL VULNERABILITY: Plant growth TREND: Declining  OWNERTYPE: Local authority CONTACT: Principal Heritage at Risk Adviser	PRINCIPAL VULNERABILITY:	Plant growth	TREND:	Stable	
and cairns north and west of Gibby Coombe, Holne, South Hams  DESIGNATION:  Scheduled Monument (No.1019591)  CONDITION:  Generally satisfactory but with significant localised problems  PRINCIPAL VULNERABILITY:  Plant growth  TREND:  Declining  OWNER TYPE  Local authority  CONTACT:  Principal Heritage at Risk Adviser 0117 975 0700  SITE NAME:  Part of the Dartmeet coaxial field system and other archaeological remains on Holne Moor west and north west of Venford Reservoir, Holne, South Hams  DESIGNATION:  Scheduled Monument (No.1020487)  CONDITION:  Generally unsatisfactory with major localised problems  PRINCIPAL VULNERABILITY:  Plant growth  TREND:  Declining  OWNER TYPE:  Partially enclosed stone hut circle settlement 350m south west of Horn's Cross, Holne, South Hams  DESIGNATION:  Scheduled Monument (No.1019274)  CONDITION:  Generally satisfactory but with significant localised problems  PRINCIPAL VULNERABILITY:  Plant growth  TREND:  Declining  OWNER TYPE:  Partially enclosed stone hut circle settlement 350m south west of Horn's Cross, Holne, South Hams  DESIGNATION:  Scheduled Monument (No.1019274)  CONDITION:  Generally satisfactory but with significant localised problems  PRINCIPAL VULNERABILITY:  Plant growth  TREND:  Declining  OWNER TYPE:  Local authority  Plant growth  TREND:  Declining  OWNER TYPE:  Principal Heritage at Risk Adviser	OWNER TYPE:	Private	CONTACT:	, ,	
Declining OWNERTYPE  Plant growth  TREND: Declining OWNERTYPE  Local authority  Principal Heritage at Risk Adviser 0117 975 0700  SITE NAME: Part of the Dartmeet coaxial field system and other archaeological remains on Holne Moor west and north west of Venford Reservoir, Holne, South Hams  DESIGNATION: Scheduled Monument (No.1020487)  CONDITION: Generally unsatisfactory with major localised problems  PRINCIPAL VULNERABILITY: Plant growth  TREND: Declining OWNERTYPE:  Partially enclosed stone hut circle settlement 350m south west of Horn's Cross, Holne, South Hams  DESIGNATION: Scheduled Monument (No.1019274)  CONTACT: Principal Heritage at Risk Adviser 0117 975 0700  Partially enclosed stone hut circle settlement 350m south west of Horn's Cross, Holne, South Hams  DESIGNATION: Scheduled Monument (No.1019274)  CONDITION: Generally satisfactory but with significant localised problems  PRINCIPAL VULNERABILITY: Plant growth  TREND: Declining OWNERTYPE: Local authority  CONTACT: Principal Heritage at Risk Adviser	SITE NAME:				
DESIGNATION:  Part ally enclosed stone hut circle settlement 350m south west of Horn's Cross, Holne, South Hams  Partially enclosed stone hut circle settlement 350m south west of Horn's Cross, Holne, South Hams  DESIGNATION:  Partially enclosed stone hut circle settlement 350m south west of Horn's Cross, Holne, South Hams  DESIGNATION:  Partially enclosed stone hut circle settlement 350m south west of Horn's Cross, Holne, South Hams  DESIGNATION:  Partially enclosed stone hut circle settlement 350m south west of Horn's Cross, Holne, South Hams  DESIGNATION:  Partially enclosed stone hut circle settlement 350m south west of Horn's Cross, Holne, South Hams  DESIGNATION:  Partially enclosed stone hut circle settlement 350m south west of Horn's Cross, Holne, South Hams  DESIGNATION:  Partially enclosed stone hut circle settlement 350m south west of Horn's Cross, Holne, South Hams  DESIGNATION:  Partially enclosed stone hut circle settlement 350m south west of Horn's Cross, Holne, South Hams  DESIGNATION:  Partially enclosed stone hut circle settlement 350m south west of Horn's Cross, Holne, South Hams  DESIGNATION:  Partially enclosed stone hut circle settlement 350m south west of Horn's Cross, Holne, South Hams  DESIGNATION:  Partially enclosed stone hut circle settlement 350m south west of Horn's Cross, Holne, South Hams  DESIGNATION:  Partially enclosed stone hut circle settlement 350m south west of Horn's Cross, Holne, South Hams  DESIGNATION:  Partially enclosed stone hut circle settlement 350m south west of Horn's Cross, Holne, South Hams  DESIGNATION:  Partially enclosed stone hut circle settlement 350m south west of Horn's Cross, Holne, South Hams  DESIGNATION:  Partially enclosed stone hut circle settlement 350m south west of Horn's Cross, Holne, South Hams  DESIGNATION:  Partially enclosed stone hut circle settlement 350m south west of Horn's Cross, Holne, South Hams  DESIGNATION:  Partially enclosed stone hut circle settlement 350m south west of Horn's Cross, Holne, South Hams  DESIGNATION:  Partially en	DESIGNATION:	Scheduled Monument (No.1019591)	CONDITION:	Generally satisfactory but with significant localised problems	
Part of the Dartmeet coaxial field system and other archaeological remains on Holne Moor west and north west of Venford Reservoir, Holne, South Hams  DESIGNATION: Scheduled Monument (No.1020487) CONDITION: Generally unsatisfactory with major localised problems  PRINCIPAL VULNERABILITY: Plant growth TREND: Declining  OWNER TYPE Local authority CONTACT: Principal Heritage at Risk Adviser  0117 975 0700  STIE NAME: Partially enclosed stone hut circle settlement 350m south west of Horn's Cross, Holne, South Hams  DESIGNATION: Scheduled Monument (No.1019274) CONDITION: Generally satisfactory  but with significant localised problems  PRINCIPAL VULNERABILITY: Plant growth TREND: Declining  OWNER TYPE Local authority CONTACT: Principal Heritage at Risk Adviser	PRINCIPAL VULNERABILITY:	Plant growth	TREND:	Declining	
west and north west of Venford Reservoir, Holne, South Hams  DESIGNATION:  Scheduled Monument (No.1020487)  Scheduled Monument (No.1020487)  PRINCIPAL VULNERABILITY:  Plant growth  CONTACT:  Principal Heritage at Risk Adviser  O117 975 0700  Partially enclosed stone hut circle settlement 350m south west of Horn's Cross, Holne, South Hams  DESIGNATION:  Scheduled Monument (No.1019274)  CONDITION:  Generally satisfactory  but with significant localised problems  PRINCIPAL VULNERABILITY:  Plant growth  TREND:  Declining  OWNER TYPE:  Local authority  CONTACT:  Principal Heritage at Risk Adviser	OWNER TYPE:	Local authority	CONTACT:		
with major localised problems  PRINCIPAL VULNERABILITY: Plant growth TREND: Declining  OWNERTYPE: Local authority CONTACT: Principal Heritage at Risk Adviser  0117 975 0700  SITE NAME: Partially enclosed stone hut circle settlement 350m south west of Horn's Cross, Holne, South Hams  DESIGNATION: Scheduled Monument (No.1019274) CONDITION: Generally satisfactory  but with significant localised problems  PRINCIPAL VULNERABILITY: Plant growth TREND: Declining  OWNER TYPE: Local authority CONTACT: Principal Heritage at Risk Adviser	SITE NAME:				
PRINCIPAL VULNERABILITY: Plant growth  TREND: Declining  CONTACT: Principal Heritage at Risk Adviser  0117 975 0700  Partially enclosed stone hut circle settlement 350m south west of Horn's Cross, Holne, South Hams  DESIGNATION: Scheduled Monument (No.1019274) CONDITION: Generally satisfactory but with significant localised problems  PRINCIPAL VULNERABILITY: Plant growth TREND: Declining  OWNER TYPE: Local authority CONTACT: Principal Heritage at Risk Adviser	DESIGNATION:	Scheduled Monument (No.1020487)	CONDITION:	Generally unsatisfactory	
DESIGNATION:  CONTACT:  Principal Heritage at Risk Adviser 0117 975 0700  Partially enclosed stone hut circle settlement 350m south west of Horn's Cross, Holne, South Hams DESIGNATION:  Scheduled Monument (No.1019274)  CONDITION:  Generally satisfactory but with significant localised problems PRINCIPAL VULNERABILITY:  Plant growth  TREND:  Declining  Devenerating at Risk Adviser				with major localised problems	
Partially enclosed stone hut circle settlement 350m south west of Horn's Cross, Holne, South Hams DESIGNATION: Scheduled Monument (No.1019274) CONDITION: Generally satisfactory but with significant localised problems PRINCIPAL VULNERABILITY: Plant growth TREND: Declining DOWNER TYPE: Local authority CONTACT: Principal Heritage at Risk Adviser	PRINCIPAL VULNERABILITY:	-	TREND:	9	
DESIGNATION:  Scheduled Monument (No.1019274)  CONDITION:  Generally satisfactory but with significant localised problems PRINCIPAL VULNERABILITY:  Plant growth  TREND:  Declining  OWNER TYPE:  Local authority  CONTACT:  Principal Heritage at Risk Adviser	OWNER TYPE:	Local authority	CONTACT:		
but with significant localised problems  PRINCIPAL VULNERABILITY: Plant growth TREND: Declining  OWNER TYPE: Local authority CONTACT: Principal Heritage at Risk Adviser	SITE NAME:	Partially enclosed stone hut circle settlement 350m south west of Horn's Cross, Holne, South Hams			
OWNERTYPE: Local authority contact: Principal Heritage at Risk Adviser	DESIGNATION:	Scheduled Monument (No.1019274)	CONDITION:	Generally satisfactory but with significant localised problems	
	PRINCIPAL VULNERABILITY:	-	TREND:	9	
	OWNER TYPE:	Local authority	CONTACT:		

- A Immediate risk of further rapid deterioration or loss of fabric; no solution agreed.

  B Immediate risk of further rapid deterioration or loss of fabric; solution agreed but not yet implemented.
- C Slow decay; no solution agreed.
- D Slow decay; solution agreed but not yet implemented.
- E Under repair or in fair to good repair, but no user identified; or under threat of vacancy with no obvious new user (applicable only to buildings capable of beneficial use).
- F Repair scheme in progress and (where applicable) end use or user identified; functionally redundant buildings with new use agreed but not yet implemented.

#### ABBREVIATIONS

WITH MUSIC IDEASING WITH MISSION DECINING MEDICAL MEDI	SITE NAME:	Partially enclosed stone hut circle settleme Holne, South Hams	nt 420m north we	est and 440m west of Horn's Cross,
Plant growth Declary Corex Principal Heritage at Risk Adviser 0117 975 0700  Declary Corex Principal Heritage at Risk Adviser 0117 975 0700  Declary With major localised problems Plant growth Principal Heritage at Risk Adviser 0117 975 0700  Declary With major localised problems Plant growth Principal Heritage at Risk Adviser 0117 975 0700  Declary With major localised problems Plant growth Principal Heritage at Risk Adviser 0117 975 0700  Declary With major localised problems Plant growth Principal Heritage at Risk Adviser 0117 975 0700  Declary With major localised problems Principal Heritage at Risk Adviser 0117 975 0700  Declary With major localised problems Principal Heritage at Risk Adviser 0117 975 0700  Declary With major localised problems Principal Heritage at Risk Adviser 0117 975 0700  Declary With Ministry Consists Principal Heritage at Risk Adviser 0117 975 0700  Declary With Ministry Consists Principal Heritage at Risk Adviser 0117 975 0700  Declary With Ministry Consists Principal Heritage at Risk Adviser 0117 975 0700  Declary With Ministry Consists Principal Heritage at Risk Adviser 0117 975 0700  Declary With Ministry Consists Principal Heritage at Risk Adviser 0117 975 0700  Declary With Ministry Consists Principal Heritage at Risk Adviser 0117 975 0700  Declary With Ministry Consists Principal Heritage at Risk Adviser 0117 975 0700  Declary With Ministry Consists Principal Heritage at Risk Adviser 0117 975 0700  Declary With Ministry Consists Principal Heritage at Risk Adviser 0117 975 0700  Declary With Ministry Consists Principal Heritage at Risk Adviser 0117 975 0700  Declary With Ministry Consists Principal Heritage at Risk Adviser 0117 975 0700  Declary With Ministry Consists Principal Heritage at Risk Adviser 0117 975 0700  Declary Principal Heritage at Risk Adviser 0117 975 0700  Declary With Ministry Consists Principal Heritage at Risk Adviser 0117 975 0700  Declary With Ministry With M	DESIGNATION:	Scheduled Monument (No.1020185)	CONDITION:	
Local authority connect O117 975 0700  Partially enclosed stone hut circle settlement 560m west of Horn's Cross, Holne, South Hams assistations Scheduled Monument (No.1019275) consumor (Scheduled Problems With major localised problems with major localised problems of the Darrimeet coaxial field system, Holne, South Hams  Prehistoric fields and settlements north east of Venford Reservoir forming part of the Darrimeet coaxial field system, Holne, South Hams  Prehistoric fields and settlements north east of Venford Reservoir forming part of the Darrimeet coaxial field system, Holne, South Hams  Prehistoric fields, settlements north east of Venford Reservoir forming part of the Darrimeet coaxial field system, Holne, South Hams  Prehistoric fields, settlements and cairn south east of Venford Reservoir forming part of the Darrimeet coaxial field system, Holne, South Hams  Prehistoric fields, settlements and cairn south east of Venford Reservoir forming part of the Darrimeet coaxial field system, Holne, South Hams  Prehistoric fields, settlements and cairn south east of Venford Reservoir forming part of the Darrimeet coaxial field system, Holne, South Hams  Scheduled Monument (No.1020092) constitution  Prehistoric fields, settlements and cairn south east of Venford Reservoir forming part of the Darrimeet coaxial field system, Holne, South Hams  Constitution  Prehistoric fields, settlements and cairn south east of Venford Reservoir forming part of the Darrimeet coaxial field system, Holne, South Hams  Constitution  Prehistoric fields, settlements and cairn south east of Venford Reservoir forming part of the Darrimeet coaxial field system, Holne, South Hams  Constitution  Prehistoric fields, settlements and cairn south east of Venford Reservoir dam, Holne, South Hams  Constitution  Constitution  Constitution  Prehistoric fields, settlements and cairn south east of Venford Reservoir dam, Holne, South Hams  Constitution  Constitution  Constitution  Constitution  Constitution  Constitution  Constitution  Constitution  Cons				but with significant localised problems
O117 975 0700  Partially enclosed stone hut circle settlement 560m west of Horn's Cross, Holne, South Hams  Scheduled Monument (No.1019275)  Declining  Plant growth  Declining  Pent growth  Declining  Prehistoric fields and settlements north east of Venford Reservoir forming part of the  Darrimeet coaxial field system, Holne, South Hams  Scheduled Monument (No.1020091)  Declining  Plant growth  Declining  Plant growth  Darrimeet coaxial field system, Holne, South Hams  Scheduled Monument (No.1020091)  Declining  Plant growth  Declining  Plant growth  Declining  Plant growth  Declining  Prehistoric fields, settlements and cairn south east of Venford Reservoir forming part of the  Darrimeet coaxial field system, Holne, South Hams  Declining  Declining  Prehistoric fields, settlements and cairn south east of Venford Reservoir forming part of the  Darrimeet coaxial field system, Holne, South Hams  Declining  Declining  Declining  Plant growth  Darrimeet (No.1020092)  Declining	PRINCIPAL VULNERABILITY:	Plant growth	TREND:	8
Scheduled Monument (No.1019275)  CONDITION  Generally unsatisfactory with major localised problems  Plant growth  TROD  Declining  Principal Heritage at Risk Adviser 0117 975 0700  Prehistoric fields and settlements north east of Venford Reservoir forming part of the Dartmeet coaxial field system, Holne, South Hams  Scheduled Monument (No.1020091)  Scheduled Monument (No.1020091)  Scheduled Monument (No.1020091)  Scheduled Monument (No.1020091)  Settlements and cairn south east of Venford Reservoir forming part of the Dartmeet coaxial field system, Holne, South Hams  Scheduled Monument (No.1020091)  Scheduled Monument (No.1020092)  Scheduled Monument (No.1020093)  Scheduled Monument (No.1020098)  Scheduled Monument (	OWNER TYPE:	Local authority	CONTACT:	
With major localised problems Plant growth Declining ONNERTIFE Local authority Declining ONNERTIFE Declining ONNERTIFE Declining ONNERTIFE Declining ONNERTIFE Principal Horitage at Risk Adviser 0117 975 0700  Prehistoric fields and settlements north east of Venford Reservoir forming part of the Dartmeet coaxial field system, Holne, South Hams Description Declining ONNERTIFE Declining ONNERTIFE Declining ONNERTIFE Prehistoric fields, settlements and cairn south east of Venford Reservoir forming part of the Dartmeet Coaxial field system, Holne, South Hams Description Descriptio	SITE NAME:	Partially enclosed stone hut circle settleme	ent 560m west of I	Horn's Cross, Holne, South Hams
CONTRACT  Principal Heritage at Risk Adviser 0117 975 0700  Principal Heritage at Risk Adviser 0117 975 0700  Prehistoric fields and settlements north east of Venford Reservoir forming part of the Dartmeet coaxial field system, Holne, South Hams  DESIGNATION  Plant growth  Plant growth  Prehistoric fields, settlements and cairn south east of Venford Reservoir forming part of the Dartmeet coaxial field system, Holne, South Hams  DESIGNATION  Prehistoric fields, settlements and cairn south east of Venford Reservoir forming part of the Dartmeet coaxial field system, Holne, South Hams  DESIGNATION  Scheduled Monument (No.1020092)  DESIGNATION  Scheduled Monument (No.1020092)  DESIGNATION  Scheduled Monument (No.1020092)  DESIGNATION  Principal Heritage at Risk Adviser 0117 975 0700  DECIDING  White growth  TRING  DECIDING  Principal Heritage at Risk Adviser 0117 975 0700  DECIDING  DECIDING  Principal Heritage at Risk Adviser 0117 975 0700  DECIDING  DECIDING  DECIDING  DECIDING  DECIDING  Principal Heritage at Risk Adviser 0117 975 0700  DECIDING  DECID	DESIGNATION:	Scheduled Monument (No.1019275)	CONDITION:	
Prehistoric fields and settlements north east of Venford Reservoir forming part of the Dartmeet coaxial field system, Holne, South Hams  Descination  Scheduled Monument (No.1020091)  CONDITION  Scheduled Monument (No.1020091)  CONDITION  Declining  OWNEXTYPE  Local authority  Prehistoric fields, settlements and cairn south east of Venford Reservoir forming part of the Dartmeet coaxial field system, Holne, South Hams  Declining  TREND  CONDITION  Scheduled Monument (No.1020092)  CONDITION  Scheduled Monument (No.1020092)  CONDITION  Generally satisfactory but with significant localised problems  Prehistoric fields, settlements and cairn south east of Venford Reservoir forming part of the Dartmeet coaxial field system, Holne, South Hams  Descionance  Scheduled Monument (No.1020092)  CONDITION  Generally satisfactory but with significant localised problems  Prenicted Principal Heritage at Risk Adviser  0117 975 0700  TREND  CONTECT  Principal Heritage at Risk Adviser  0117 975 0700  Generally satisfactory but with significant localised problems  Declining  CONTECT  Declining  CONTECT  Principal Heritage at Risk Adviser  0117 975 0700  Stone hut circle and length of boundary walling 860m south west of Venford Reservoir dam, Holne, South Hams  Deconations  Scheduled Monument (No.1020094)  CONTECT  Stone hut circle and length of boundary walling 860m south west of Venford Reservoir dam, Holne, South Hams  Deconations  Scheduled Monument (No.1020094)  CONTECT  Principal Heritage at Risk Adviser  0117 975 0700  TREADL  CONTECT  Principal Heritage at Risk Adviser  0117 975 0700  Generally unsatisfactory with major localised problems  Declining  CONTECT  Principal Heritage at Risk Adviser  0117 975 0700  TREADL  CONTECT  Principal Heritage at Risk Adviser  0117 975 0700  Generally satisfactory but with significant localised problems  Declining  CONTECT  Principal Heritage at Risk Adviser  0117 975 0700  CONTECT  Principal Heritage at Risk Adviser  0117 975 0700	PRINCIPAL VULNERABILITY:	Plant growth	TREND:	Declining
Dartmeet coaxial field system, Holne, South Hams  Scheduled Monument (No.1020091) condomons. Generally satisfactory but with significant localised problems PRENCIPALMANEMARILY: Plant growth TERRO: Declining  OWNERTHYPE Local authority CONTACT: Principal Heritage at Risk Adviser 0117 975 0700  Prehistoric fields, settlements and cairn south east of Venford Reservoir forming part of the Dartmeet coaxial field system, Holne, South Hams  DESIGNATION: Scheduled Monument (No.1020092) CONDITION: Generally satisfactory but with significant localised problems PRENCIPALMANEMABULY: Declaring  STEENAME: Ringleshutes tinwork, Holne, South Hams  DESIGNATION: Scheduled Monument (No.1020098) CONDITION: Generally satisfactory but with significant localised problems  PRENCIPALMANEMABULY: Scheduled Monument (No.1020098) CONDITION: Generally satisfactory but with significant localised problems  PRENCIPALMANEMABULY: Scheduled Monument (No.1020098) CONDITION: Generally satisfactory but with significant localised problems  PRENCIPALMANEMABULY: Scheduled Monument (No.1020094) CONTACT: Principal Heritage at Risk Adviser 0117 975 0700  STEENAME: Stone hut circle and length of boundary walling 860m south west of Venford Reservoir dam, Holne, South Hams  DESIGNATION: Scheduled Monument (No.1020094) CONTACT: Principal Heritage at Risk Adviser 0117 975 0700  STEENAME: Three stone hut circles 780m SSW of Venford Reservoir dam, Holne, South Hams  DESIGNATION: Scheduled Monument (No.1020093) CONDITION: Generally unsatisfactory with major localised problems  Three stone hut circles 780m SSW of Venford Reservoir dam, Holne, South Hams  DESIGNATION: Scheduled Monument (No.1020093) CONDITION: Generally satisfactory but with significant localised problems  Three stone hut circles 780m SSW of Venford Reservoir dam, Holne, South Hams  DESIGNATION: Scheduled Monument (No.1020093) CONDITION: Generally satisfactory but with significant localised problems  PRENCIPALMANEMABULY: Plant growth PRENCIPALMANEMABULY: Plant growth Principal Heritage at Risk Advi	OWNER TYPE:	Local authority	CONTACT:	
Dut with significant localised problems PREACHEMANULARMABILITY: Plant growth Prehistoric fields, settlements and cairn south east of Venford Reservoir forming part of the Dartmeet coaxial field system, Holne, South Hams DESIGNATION: Scheduled Monument (No.1020092) CONDITION: Generally satisfactory but with significant localised problems PRENCIPIAL WULNEAUGHTY: Plant growth PRENCIPIAL WULNEAUGHTY: DESIGNATION: RETERIAME Ringleshutes tinwork, Holne, South Hams DESIGNATION: Scheduled Monument (No.1020098) CONDITION: Generally satisfactory but with significant localised problems PRENCIPIAL WULNEAUGHTY: OWNERTYPE  Ringleshutes tinwork, Holne, South Hams DESIGNATION: Scheduled Monument (No.1020098) CONDITION: Generally satisfactory but with significant localised problems PRENCIPIAL WULNEAUGHTY: Scheduled Monument (No.1020098) CONDITION: Generally satisfactory but with significant localised problems PRENCIPIAL WULNEAUGHTY: CONTACT: Principal Heritage at Risk Adviser 0117 975 0700  STEENAME  Scheduled Monument (No.1020098) CONTACT: Principal Heritage at Risk Adviser 0117 975 0700  STEENAME  Stone hut circle and length of boundary walling 860m south west of Venford Reservoir dam, Holne, South Hams DESIGNATION: Scheduled Monument (No.1020094) CONTECT: Principal Heritage at Risk Adviser 0117 975 0700  Three stone hut circles 780m SSW of Venford Reservoir dam, Holne, South Hams DESIGNATION Scheduled Monument (No.1020093) CONDITION Generally satisfactory but with significant localised problems PRENCIPLAL WULNEAUGHTY: DESIGNATION Scheduled Monument (No.1020093) CONDITION Generally satisfactory but with significant localised problems PRENCIPLAL WULNEAUGHTY: DESIGNATION Scheduled Monument (No.1020093) CONDITION FIRE NAME: Plant growth Plant growt	SITE NAME:			rvoir forming part of the
Designation   Contract:   Principal Heritage at Risk Adviser 0117 975 0700    Sitename   Prehistoric fields, settlements and cairn south east of Venford Reservoir forming part of the Dartmeet coaxial field system, Holne, South Hams  Designation   Scheduled Monument (No.1020092)   Condition   Generally satisfactory but with significant localised problems    Principal Heritage at Risk Adviser 0117 975 0700    Sitename   Ringleshutes tinwork, Holne, South Hams  Designation   Scheduled Monument (No.1020098)   Condition   Generally satisfactory but with significant localised problems    Principal Heritage at Risk Adviser 0117 975 0700    Sitename   Ringleshutes tinwork, Holne, South Hams  Designation   Scheduled Monument (No.1020098)   Condition   Generally satisfactory but with significant localised problems    Principal Heritage at Risk Adviser 0117 975 0700    Sitename   Scheduled Monument (No.1020098)   Contract:   Principal Heritage at Risk Adviser 0117 975 0700    Sitename   Stone hut circle and length of boundary walling 860m south west of Venford Reservoir dam, Holne, South Hams  Designation   Scheduled Monument (No.1020094)   Contract:   Principal Heritage at Risk Adviser 0117 975 0700    Sitename   Plant growth   Tirend   Declining    Ownerting   Utility   Contract:   Principal Heritage at Risk Adviser 0117 975 0700    Sitename   Three stone hut circles 780m SSW of Venford Reservoir dam, Holne, South Hams    Designation   Generally satisfactory    Utility   Contract:   Principal Heritage at Risk Adviser 0117 975 0700    Sitename   Three stone hut circles 780m SSW of Venford Reservoir dam, Holne, South Hams    Designation   Declining   Declining    Ownertinge   Utility   Contract:   Principal Heritage at Risk Adviser    Ownertinge   Utility   Declining   Declining    Ownertinge   Utility   Declining    Ownertinge   Utility   Declining    Ownertinge   Utility   Declining    Ownertinge   Declining    Ownertinge   Declining    Ownertinge   Declining    Ownertinge   Declining    Ownertinge   Declining    Ownert	DESIGNATION:	Scheduled Monument (No.1020091)	CONDITION:	
STIE NAME:  Prehistoric fields, settlements and cairn south east of Venford Reservoir forming part of the Dartmeet coaxial field system, Holne, South Hams  DESIGNATION: Scheduled Monument (No.1020092) CONDITION: Generally satisfactory but with significant localised problems  PRINCE VALINERABILITY: Plant growth DESIGNATION: Scheduled Monument (No.1020098)  STIE NAME: Ringleshutes tinwork, Holne, South Hams  DESIGNATION: Scheduled Monument (No.1020098)  SCHEDULE Growth SCHEDULE Growth TREND: DESIGNATION: Scrub/tree growth TREND: Declining OWNERT TYPE: Local authority  Scrub/tree growth TREND: DESIGNATION: Stone hut circle and length of boundary walling 860m south west of Venford Reservoir dam, Holne, South Hams  DESIGNATION: Scheduled Monument (No.1020094)  STIE NAME: Scheduled Monument (No.1020094)  Scheduled Monument (No.1020094)  CONTACT: Principal Heritage at Risk Adviser 0117 975 0700  STIE NAME: Scheduled Monument (No.1020094)  CONTACT: Principal Heritage at Risk Adviser 0117 975 0700  STIE NAME: Three stone hut circles 780m SSW of Venford Reservoir dam, Holne, South Hams  DESIGNATION: Scheduled Monument (No.1020093)  CONTACT: Principal Heritage at Risk Adviser 0117 975 0700  STIE NAME: Three stone hut circles 780m SSW of Venford Reservoir dam, Holne, South Hams  DESIGNATION: Scheduled Monument (No.1020093)  CONDITION: Generally satisfactory but with significant localised problems  DESIGNATION: Scheduled Monument (No.1020093)  CONDITION: Principal Heritage at Risk Adviser  OWNERTIPE: Utility CONTACT: Principal Heritage at Risk Adviser	PRINCIPAL VULNERABILITY:	Plant growth	TREND:	9
Dartmeet coaxial field system, Holne, South Hams  Scheduled Monument (No.1020092)  Scheduled Monument (No.1020092)  CONDITION:  Plant growth  Plant growth  Plant growth  Local authority  Principal Heritage at Risk Adviser 0117 975 0700  STE NAME:  Ringleshutes tinwork, Holne, South Hams  DESIGNATION:  Scheduled Monument (No.1020098)  CONDITION:  Scheduled Monument (No.1020098)  CONDITION:  Scheduled Monument (No.1020098)  CONTACT:  Principal Heritage at Risk Adviser 0117 975 0700  STE NAME:  Scheduled Monument (No.1020098)  CONTACT:  Principal Heritage at Risk Adviser 0117 975 0700  STE NAME:  Stone hut circle and length of boundary walling 860m south west of Venford Reservoir dam, Holne, South Hams  DESIGNATION:  Scheduled Monument (No.1020094)  CONDITION:  Generally satisfactory with major localised problems  PRINCIPAL VULNERABILITY:  Plant growth  TREND:  Declining  OWNERTIFIE  Utility  CONTACT:  Principal Heritage at Risk Adviser 0117 975 0700  STE NAME:  Three stone hut circles 780m SSW of Venford Reservoir dam, Holne, South Hams  Scheduled Monument (No.1020093)  CONDITION:  Generally unsatisfactory with major localised problems  PRINCIPAL VULNERABILITY:  Principal Heritage at Risk Adviser 0117 975 0700  STE NAME:  Three stone hut circles 780m SSW of Venford Reservoir dam, Holne, South Hams  Scheduled Monument (No.1020093)  CONDITION:  Generally satisfactory but with significant localised problems  PRINCIPAL VULNERABILITY: Plant growth  TREND: Declining  OWNERTIFIE  OWNERTIFIE  Principal Heritage at Risk Adviser	OWNER TYPE:	Local authority	CONTACT:	
Dut with significant localised problems PRINCIPAL WULBERABUTY: Plant growth TREND: Declining OWNERTYPE Local authority CONTACT: Principal Heritage at Risk Adviser 0117 975 0700  SITE NAME: Ringleshutes tinwork, Holne, South Hams DESIGNATION: Scheduled Monument (No.1020098) CONDITION: Generally satisfactory but with significant localised problems PRINCIPAL WULBERABUTY: Scrub/tree growth TREND: Declining OWNERTYPE Local authority CONTACT: Principal Heritage at Risk Adviser 0117 975 0700  SITE NAME: Stone hut circle and length of boundary walling 860m south west of Venford Reservoir dam, Holne, South Hams DESIGNATION: Scheduled Monument (No.1020094) CONDITION: Generally unsatisfactory with major localised problems PRINCIPAL WULBERABUTY: Plant growth TREND: Declining OWNERTYPE: Utility CONTACT: Principal Heritage at Risk Adviser 0117 975 0700  SITE NAME: Three stone hut circles 780m SSW of Venford Reservoir dam, Holne, South Hams DESIGNATION: Scheduled Monument (No.1020093) CONDITION: Generally satisfactory but with significant localised problems PRINCIPAL WULBERABUTY: Plant growth TREND: Declining OWNERTYPE: Declining OWNERTYPE: Declining OWNERTYPE: Plant growth TREND: Declining	SITE NAME:			l Reservoir forming part of the
DESIGNATION:  Steename:  Scheduled Monument (No.1020098)  STENAME:  Scheduled Monument (No.1020098)  CONTACT:  Principal Heritage at Risk Adviser 0117 975 0700  STEENAME:  Scheduled Monument (No.1020098)  CONTACT:  Principal Heritage at Risk Adviser problems  Principal Heritage at Risk Adviser 0117 975 0700  STEENAME:  Stone hut circle and length of boundary walling 860m south west of Venford Reservoir dam, Holne, South Hams  DESIGNATION:  Scheduled Monument (No.1020094)  CONTACT:  Principal Heritage at Risk Adviser 0117 975 0700  STEENAME:  Scheduled Monument (No.1020094)  CONDITION:  Generally unsatisfactory with major localised problems  PRINCIPAL VULNERABILITY:  Plant growth  TREND:  Declining  OWNERTYPE:  Three stone hut circles 780m SSW of Venford Reservoir dam, Holne, South Hams  DESIGNATION:  Scheduled Monument (No.1020093)  CONTACT:  Principal Heritage at Risk Adviser 0117 975 0700  STEENAME:  Three stone hut circles 780m SSW of Venford Reservoir dam, Holne, South Hams  DESIGNATION:  Scheduled Monument (No.1020093)  CONDITION:  Scheduled Monument (No.1020093)  CONDITION:  Scheduled Monument (No.1020093)  CONTACT:  Principal Heritage at Risk Adviser  OHIONERABILITY:  Declining  OWNERTYPE:  Utility  CONTACT:  Principal Heritage at Risk Adviser	DESIGNATION:	Scheduled Monument (No.1020092)	CONDITION:	
STE NAME  Ringleshutes tinwork, Holne, South Hams  DESIGNATION:  Scheduled Monument (No.1020098)  CONDITION:  Generally satisfactory but with significant localised problems  PRINCIPAL VULNERABILITY:  SCRUD/tree growth  TREND: Declining  OWNERTYPE  Local authority  CONTACT: Principal Heritage at Risk Adviser  0117 975 0700  SITE NAME: Stone hut circle and length of boundary walling 860m south west of Venford Reservoir dam, Holne, South Hams  Scheduled Monument (No.1020094)  CONDITION: Generally unsatisfactory with major localised problems  PRINCIPAL VULNERABILITY: Plant growth  TREND: Declining  OWNERTYPE  Utility  CONTACT: Principal Heritage at Risk Adviser  0117 975 0700  SITE NAME: Three stone hut circles 780m SSW of Venford Reservoir dam, Holne, South Hams  DESIGNATION: Scheduled Monument (No.1020093)  CONDITION: Generally satisfactory but with significant localised problems  PRINCIPAL VULNERABILITY: Plant growth  TREND: Declining  OWNERTYPE  Utility  CONTACT: Principal Heritage at Risk Adviser  OUTION: Generally satisfactory but with significant localised problems  PRINCIPAL VULNERABILITY: Plant growth  TREND: Declining  OWNERTYPE  Utility  CONTACT: Principal Heritage at Risk Adviser	PRINCIPAL VULNERABILITY:	Plant growth	TREND:	,
DESIGNATION: Scheduled Monument (No.1020098) CONDITION: Generally satisfactory but with significant localised problems PRINCIPAL VULNERABILITY: Scrub/tree growth TREND: Declining OWNERTYPE Local authority CONTACT: Principal Heritage at Risk Adviser 0117 975 0700  SITE NAME: Stone hut circle and length of boundary walling 860m south west of Venford Reservoir dam, Holne, South Hams  DESIGNATION: Scheduled Monument (No.1020094) CONDITION: Generally unsatisfactory with major localised problems PRINCIPAL VULNERABILITY: Plant growth TREND: Declining  OWNERTYPE: Utility CONTACT: Principal Heritage at Risk Adviser 0117 975 0700  SITE NAME: Three stone hut circles 780m SSW of Venford Reservoir dam, Holne, South Hams  DESIGNATION: Scheduled Monument (No.1020093) CONDITION: Generally satisfactory but with significant localised problems PRINCIPAL VULNERABILITY: Plant growth TREND: Declining  OWNERTYPE: Utility CONTACT: Principal Heritage at Risk Adviser	OWNER TYPE:	Local authority	CONTACT:	
But with significant localised problems PRINCIPAL VULNERABILITY: Scrub/tree growth  TREND: Declining OWNERTYPE  Local authority  CONTACT: Principal Heritage at Risk Adviser 0117 975 0700  SITE NAME: Stone hut circle and length of boundary walling 860m south west of Venford Reservoir dam, Holne, South Hams  DESIGNATION: Scheduled Monument (No.1020094)  CONDITION: Generally unsatisfactory with major localised problems  PRINCIPAL VULNERABILITY: Plant growth  TREND: Declining OWNERTYPE: Utility  CONTACT: Principal Heritage at Risk Adviser 0117 975 0700  SITE NAME: Three stone hut circles 780m SSW of Venford Reservoir dam, Holne, South Hams  DESIGNATION: Scheduled Monument (No.1020093)  CONDITION: Generally satisfactory but with significant localised problems  PRINCIPAL VULNERABILITY: Plant growth  TREND: Declining OWNERTYPE: Utility  CONTACT: Principal Heritage at Risk Adviser	SITE NAME:	Ringleshutes tinwork, Holne, South Hams		
CONTACT: Principal Heritage at Risk Adviser 0117 975 0700  SITE NAME: Stone hut circle and length of boundary walling 860m south west of Venford Reservoir dam, Holne, South Hams  DESIGNATION: Scheduled Monument (No.1020094) CONDITION: Generally unsatisfactory with major localised problems  PRINCIPAL VULNERABILITY: Plant growth TREND: Declining  OWNER TYPE: Utility CONTACT: Principal Heritage at Risk Adviser 0117 975 0700  SITE NAME: Three stone hut circles 780m SSW of Venford Reservoir dam, Holne, South Hams  DESIGNATION: Scheduled Monument (No.1020093) CONDITION: Generally satisfactory but with significant localised problems  PRINCIPAL VULNERABILITY: Plant growth TREND: Declining  OWNERTYPE: Utility CONTACT: Principal Heritage at Risk Adviser	DESIGNATION:	Scheduled Monument (No.1020098)	CONDITION:	· · · · · · · · · · · · · · · · · · ·
Stone hut circle and length of boundary walling 860m south west of Venford Reservoir dam, Holne, South Hams  DESIGNATION: Scheduled Monument (No.1020094) CONDITION: Generally unsatisfactory with major localised problems  PRINCIPAL VULNERABILITY: Plant growth TREND: Declining OWNER TYPE Utility CONTACT: Principal Heritage at Risk Adviser 0117 975 0700  SITE NAME: Three stone hut circles 780m SSW of Venford Reservoir dam, Holne, South Hams  DESIGNATION: Scheduled Monument (No.1020093) CONDITION: Generally satisfactory but with significant localised problems  PRINCIPAL VULNERABILITY: Plant growth TREND: Declining  OWNER TYPE Utility CONTACT: Principal Heritage at Risk Adviser	PRINCIPAL VULNERABILITY:	Scrub/tree growth	TREND:	Declining
Holne, South Hams  DESIGNATION: Scheduled Monument (No.1020094) CONDITION: Generally unsatisfactory with major localised problems  PRINCIPAL VULNERABILITY: Plant growth TREND: Declining  OWNER TYPE: Utility CONTACT: Principal Heritage at Risk Adviser  0117 975 0700  SITE NAME: Three stone hut circles 780m SSW of Venford Reservoir dam, Holne, South Hams  DESIGNATION: Scheduled Monument (No.1020093) CONDITION: Generally satisfactory but with significant localised problems  PRINCIPAL VULNERABILITY: Plant growth TREND: Declining  OWNER TYPE: Utility CONTACT: Principal Heritage at Risk Adviser	OWNER TYPE:	Local authority	CONTACT:	
With major localised problems  PRINCIPAL VULNERABILITY: Plant growth TREND: Declining  OWNER TYPE: Utility CONTACT: Principal Heritage at Risk Adviser  01 17 975 0700  SITE NAME: Three stone hut circles 780m SSW of Venford Reservoir dam, Holne, South Hams  DESIGNATION: Scheduled Monument (No.1020093) CONDITION: Generally satisfactory but with significant localised problems  PRINCIPAL VULNERABILITY: Plant growth TREND: Declining  OWNER TYPE: Utility CONTACT: Principal Heritage at Risk Adviser	SITE NAME:			
OWNER TYPE:  Utility  CONTACT: Principal Heritage at Risk Adviser 0117 975 0700  Three stone hut circles 780m SSW of Venford Reservoir dam, Holne, South Hams  DESIGNATION: Scheduled Monument (No.1020093)  CONDITION: Generally satisfactory but with significant localised problems  PRINCIPAL VULNERABILITY: Plant growth  TREND: Declining  OWNER TYPE:  Utility  CONTACT: Principal Heritage at Risk Adviser	DESIGNATION:	Scheduled Monument (No.1020094)	CONDITION:	
Three stone hut circles 780m SSW of Venford Reservoir dam, Holne, South Hams  DESIGNATION: Scheduled Monument (No.1020093) CONDITION: Generally satisfactory but with significant localised problems  PRINCIPAL VULNERABILITY: Plant growth TREND: Declining  OWNER TYPE: Utility CONTACT: Principal Heritage at Risk Adviser	PRINCIPAL VULNERABILITY:	Plant growth	TREND:	
DESIGNATION: Scheduled Monument (No.1020093) CONDITION: Generally satisfactory but with significant localised problems PRINCIPAL VULNERABILITY: Plant growth TREND: Declining OWNER TYPE: Utility CONTACT: Principal Heritage at Risk Adviser	OWNER TYPE:	Utility	CONTACT:	
but with significant localised problems PRINCIPAL VULNERABILITY: Plant growth TREND: Declining OWNER TYPE: Utility CONTACT: Principal Heritage at Risk Adviser	SITE NAME:	Three stone hut circles 780m SSW of Venfo	ord Reservoir dan	n, Holne, South Hams
PRINCIPAL VULNERABILITY: Plant growth TREND: Declining OWNER TYPE: Utility CONTACT: Principal Heritage at Risk Adviser	DESIGNATION:	Scheduled Monument (No.1020093)	CONDITION:	
,	PRINCIPAL VULNERABILITY:	Plant growth	TREND:	-
	OWNER TYPE:	Utility	CONTACT:	

- A Immediate risk of further rapid deterioration or loss of fabric; no solution agreed.

  B Immediate risk of further rapid deterioration or loss of fabric; solution agreed but not yet implemented.
- C Slow decay; no solution agreed.
- D Slow decay; solution agreed but not yet implemented.
- E Under repair or in fair to good repair, but no user identified; or under threat of vacancy with no obvious new user (applicable only to buildings capable of beneficial use).
- F Repair scheme in progress and (where applicable) end use or user identified; functionally redundant buildings with new use agreed but not yet implemented.

DESIGNATION: Scheduled Monument (No.1019588) CONDITION: Generally satisfactory but with significant localise principal vulnerability: Scrub/tree growth TREND: Declining Principal Heritage at Risk O117 975 0700  STE NAME: Pound north east of Holwell Tor, Ilsington, Teignbridge  DESIGNATION: Scheduled Monument (No.1002530) CONDITION: Generally unsatisfactory with major localised protoner with major localised protoner Contact: Principal Heritage at Risk O117 975 0700  STE NAME: Settlement on Smallacombe Rocks, Ilsington, Teignbridge  DESIGNATION: Scheduled Monument (No.1002531) CONDITION: Generally satisfactory but with significant localise principal Heritage at Risk O117 975 0700  STE NAME: Settlement on Smallacombe Rocks, Ilsington, Teignbridge  DESIGNATION: Scheduled Monument (No.1002531) CONDITION: Generally satisfactory but with significant localise principal Heritage at Risk O117 975 0700  STE NAME: Settlement west of Holwell Tor, Ilsington, Teignbridge  DESIGNATION: Scheduled Monument (No.1002529) CONDITION: Generally unsatisfactory with major localised protoners. Scheduled Monument (No.1002529) CONDITION: Generally unsatisfactory with major localised protoners. Plant growth TREND: Declining	Adviser  blems Adviser		
PRINCIPAL VULNERABILITY: Scrub/tree growth TREND: Declining OWNERTYPE Private CONTACT: Principal Heritage at Risk 0117 975 0700  SITE NAME: Pound north east of Holwell Tor, Ilsington, Teignbridge  DESIGNATION: Scheduled Monument (No.1002530) CONDITION: Generally unsatisfactory with major localised protection with major localised protection of the principal Heritage at Risk 0117 975 0700  SITE NAME: Settlement on Smallacombe Rocks, Ilsington, Teignbridge  DESIGNATION: Scheduled Monument (No.1002531) CONDITION: Generally satisfactory but with significant localise protection of the principal Heritage at Risk 0117 975 0700  SITE NAME: Settlement on Smallacombe Rocks, Ilsington, Teignbridge  DESIGNATION: CONDITION: Generally satisfactory but with significant localise principal Heritage at Risk 0117 975 0700  SITE NAME: Settlement or Agency CONTACT: Principal Heritage at Risk 0117 975 0700  SITE NAME: Settlement west of Holwell Tor, Ilsington, Teignbridge  DESIGNATION: Scheduled Monument (No.1002529) CONDITION: Generally unsatisfactory with major localised protections.  PRINCIPAL VULNERABILITY: Plant growth TREND: Declining  DESIGNATION: Scheduled Monument (No.1002529) CONDITION: Generally unsatisfactory with major localised protections.	Adviser  blems Adviser		
Pound north east of Holwell Tor, Ilsington, Teignbridge  DESIGNATION: Scheduled Monument (No.1002530) CONDITION: Generally unsatisfactory with major localised protection of the principal Heritage at Risk of 117 975 0700  SITE NAME: Settlement on Smallacombe Rocks, Ilsington, Teignbridge  DESIGNATION: Scheduled Monument (No.1002531) CONDITION: Generally satisfactory but with significant localise protection of the principal Heritage at Risk of 117 975 0700  SITE NAME: Scheduled Monument (No.1002531) CONDITION: Generally satisfactory but with significant localise protection of the principal Heritage at Risk of 117 975 0700  SITE NAME: Settlement west of Holwell Tor, Ilsington, Teignbridge  DESIGNATION: Scheduled Monument (No.1002529) CONDITION: Generally unsatisfactory with major localised protections.  PRINCIPAL VULNERABILITY: Plant growth TREND: Declining  DESIGNATION: Scheduled Monument (No.1002529) CONDITION: Generally unsatisfactory with major localised protections.	olems : Adviser sed problems		
DESIGNATION:  Scheduled Monument (No.1002530)  CONDITION:  Generally unsatisfactory with major localised proteining  PRINCIPAL VULNERABILITY:  Plant growth  Local authority  CONTACT:  Principal Heritage at Risk 0117 975 0700  SITE NAME:  Settlement on Smallacombe Rocks, Ilsington, Teignbridge  DESIGNATION:  Scheduled Monument (No.1002531)  CONDITION:  Generally satisfactory but with significant localise principal Heritage at Risk 0117 975 0700  FRINCIPAL VULNERABILITY:  Plant growth  TREND:  Declining  OWNER TYPE:  Government or Agency  CONTACT:  Principal Heritage at Risk 0117 975 0700  SITE NAME:  Settlement west of Holwell Tor, Ilsington, Teignbridge  DESIGNATION:  Scheduled Monument (No.1002529)  CONDITION:  Generally unsatisfactory with major localised proteining  PRINCIPAL VULNERABILITY:  Plant growth  TREND:  Declining	Adviser  sed problems		
with major localised protograms with major localised protograms and protograms with major localised protograms and protograms with major localised protograms and protograms with major localised protograms with major locali	Adviser  sed problems		
OWNER TYPE:  Local authority  CONTACT:  Principal Heritage at Risk 0117 975 0700  SITE NAME:  Settlement on Smallacombe Rocks, Ilsington, Teignbridge  DESIGNATION:  Scheduled Monument (No.1002531)  CONDITION:  Generally satisfactory but with significant localise principal vulnerability:  Plant growth  TREND:  Declining  OWNER TYPE:  Government or Agency  CONTACT:  Principal Heritage at Risk 0117 975 0700  SITE NAME:  Settlement west of Holwell Tor, Ilsington, Teignbridge  DESIGNATION:  Scheduled Monument (No.1002529)  CONDITION:  Generally unsatisfactory with major localised protein principal vulnerability:  Plant growth  TREND:  Declining	sed problems		
SITE NAME:  Settlement on Smallacombe Rocks, Ilsington, Teignbridge  DESIGNATION:  Scheduled Monument (No.1002531)  CONDITION:  Generally satisfactory but with significant localis PRINCIPAL VULNERABILITY:  Plant growth  TREND:  Declining  OWNERTYPE:  Government or Agency  CONTACT:  Principal Heritage at Risk 0117 975 0700  SITE NAME:  Settlement west of Holwell Tor, Ilsington, Teignbridge  DESIGNATION:  Scheduled Monument (No.1002529)  CONDITION:  Generally unsatisfactory with major localised protesting processing principal vulnerability:  Plant growth  TREND:  Declining	sed problems		
DESIGNATION:  Scheduled Monument (No.1002531)  CONDITION:  Generally satisfactory but with significant localise principal vulnerability:  Plant growth  Government or Agency  TREND:  Declining  CONTACT:  Principal Heritage at Risk 0117 975 0700  SITE NAME:  Settlement west of Holwell Tor, Ilsington, Teignbridge  DESIGNATION:  Scheduled Monument (No.1002529)  CONDITION:  Generally unsatisfactory with major localised probes principal vulnerability:  Plant growth  TREND:  Declining			
but with significant localis  PRINCIPAL VULNERABILITY: Plant growth TREND: Declining  OWNER TYPE: Government or Agency CONTACT: Principal Heritage at Risk  0117 975 0700  SITE NAME: Settlement west of Holwell Tor, Ilsington, Teignbridge  DESIGNATION: Scheduled Monument (No.1002529) CONDITION: Generally unsatisfactory  with major localised prob  PRINCIPAL VULNERABILITY: Plant growth TREND: Declining			
OWNER TYPE: Government or Agency CONTACT: Principal Heritage at Risk 0117 975 0700  SITE NAME: Settlement west of Holwell Tor, Ilsington, Teignbridge  DESIGNATION: Scheduled Monument (No.1002529) CONDITION: Generally unsatisfactory with major localised prober principal yulnerability: Plant growth Trend: Declining	Adviser		
SETTE NAME: Settlement west of Holwell Tor, Ilsington, Teignbridge  DESIGNATION: Scheduled Monument (No.1002529) CONDITION: Generally unsatisfactory with major localised proben principal vulnerability: Plant growth Trend: Declining	Adviser		
DESIGNATION: Scheduled Monument (No.1002529) CONDITION: Generally unsatisfactory with major localised probes principal vulnerability: Plant growth TREND: Declining			
with major localised prob principal vulnerability: Plant growth trend: Declining			
· · · · · · · · · · · · · · · · · · ·	olems		
OWNER TYPE: Local authority contact: Principal Heritage at Risk 0117 975 0700	Adviser		
SITE NAME: Two ring cairns 330m south east of Coldharbour Cross, Loddiswell, South Hams			
DESIGNATION: Scheduled Monument (No.1014244) CONDITION: Generally unsatisfactory with major localised prob	olems		
principal vulnerability: Dumping trend: Declining			
OWNER TYPE: Private CONTACT: Principal Heritage at Risk 0117 975 0700	Adviser		
Stone hut circle 530m ESE of Nodden Gate forming an outlying part of a stone hut circle Lydford, West Devon	Stone hut circle 530m ESE of Nodden Gate forming an outlying part of a stone hut circle settlement, Lydford, West Devon		
DESIGNATION: Scheduled Monument (No.1008639) CONDITION: Generally satisfactory but with significant localism	sed problems		
principal vulnerability: Plant growth trend: Declining			
OWNERTYPE: Private CONTACT: Principal Heritage at Risk 0117 975 0700	Adviser		
Stone hut circle 610m ESE of Nodden Gate forming an outlying part of a stone hut circle Lydford, West Devon	e settlement,		
DESIGNATION: Scheduled Monument (No.1008656) CONDITION: Generally satisfactory but with significant localis	sed problems		
<u> </u>			
PRINCIPAL VULNERABILITY: Plant growth trend: Declining  OWNER TYPE: Private contact: Principal Heritage at Risk			

- A Immediate risk of further rapid deterioration or loss of fabric; no solution agreed.

  B Immediate risk of further rapid deterioration or loss of fabric; solution agreed but not yet implemented.
- C Slow decay; no solution agreed.
- D Slow decay; solution agreed but not yet implemented.
- E Under repair or in fair to good repair, but no user identified; or under threat of vacancy with no obvious new user (applicable only to buildings capable of beneficial use).
- F Repair scheme in progress and (where applicable) end use or user identified; functionally redundant buildings with new use agreed but not yet implemented.

# ABBREVIATIONS

PRINCIPAL VULNERABILITY: Pla.	,	1anaton, Teignbridg	tlement, ge
D :	neduled Monument (No.1021393)	CONDITION:	Generally satisfactory
	nt grounds	TOTALD	but with significant localised problems
JVVINER I TPE:	nt growth	TREND: CONTACT:	Declining Principal Heritage at Risk Adviser
	vale	CONTACT:	0117 975 0700
	edieval strip fields, tinworks, prehistoric s Hamel Down, Manaton, Teignbridge	settlements, and a	cairn on the lower western slopes
designation: Sch	neduled Monument (No.1021394)	CONDITION:	Generally satisfactory but with significant localised problems
PRINCIPAL VULNERABILITY: Pla	nt growth	TREND:	Improving
ownertype: Pri	vate	CONTACT:	Principal Heritage at Risk Adviser 0117 975 0700
SITE NAME: Th	ree hut circles at north end of Vogwell [	Down, Manaton, Te	ignbridge
designation: Sch	neduled Monument (No.1002595)	CONDITION:	Generally unsatisfactory with major localised problems
PRINCIPAL VULNERABILITY: Ext	tensive stock erosion	TREND:	Declining
OWNER TYPE: Priv	vate	CONTACT:	Principal Heritage at Risk Adviser
			0117 975 0700
SITE NAME: FOU	Four round barrows on Wigford Down, Meavy, West Devon		
designation: Sch	neduled Monument (No.1002522)	CONDITION:	Generally satisfactory but with significant localised problems
principal vulnerability: Pla	nt growth	TREND:	Declining
ownertype: Priv	vate	CONTACT:	Principal Heritage at Risk Adviser 0117 975 0700
SITE NAME: Gr	Greenwell Girt socket stone 600m SSW of Lovaton hamlet, Meavy, West Devon		
designation: Sch	neduled Monument (No.1008929)	CONDITION:	Unknown
	her	TREND:	Unknown
ownertype: Priv	vate	CONTACT:	Principal Heritage at Risk Adviser 0117 975 0700
	Hut circle on Wigford Down, Meavy, West Devon		
SITE NAME: Hu	it circle on Wigford Down, Meavy, West	Devon	
	neduled Monument (No.1002551)	Devon  CONDITION:	Generally satisfactory but with significant localised problems
designation: Sch	,		
DESIGNATION: SCH PRINCIPAL VULNERABILITY: Pla.	neduled Monument (No.1002551)	CONDITION:	but with significant localised problems
DESIGNATION: SCh	nt growth	CONDITION: TREND:	but with significant localised problems Declining
designation: Sch principal vulnerability: Pla owner type: Prin	nt growth	CONDITION: TREND: CONTACT:	but with significant localised problems Declining Principal Heritage at Risk Adviser
DESIGNATION: Sch PRINCIPAL VULNERABILITY: Pla. OWNER TYPE: Priv	neduled Monument (No.1002551)  Int growth wate	CONDITION: TREND: CONTACT:	but with significant localised problems Declining Principal Heritage at Risk Adviser
DESIGNATION: Sch	neduled Monument (No.1002551)  Int growth wate   It circles south east of Brisworthy, Meavy	CONDITION:  TREND: CONTACT:	but with significant localised problems Declining Principal Heritage at Risk Adviser 0117 975 0700  Generally unsatisfactory
DESIGNATION: Sch PRINCIPAL VULNERABILITY: Pla DWNER TYPE: Priv SITE NAME: Hu DESIGNATION: Sch PRINCIPAL VULNERABILITY: Pla	neduled Monument (No.1002551)  Int growth wate  It circles south east of Brisworthy, Meavy neduled Monument (No.1004585)	CONDITION:  TREND: CONTACT:  /, West Devon  CONDITION:	but with significant localised problems Declining Principal Heritage at Risk Adviser 0117 975 0700  Generally unsatisfactory with major localised problems

- A Immediate risk of further rapid deterioration or loss of fabric; no solution agreed.

  B Immediate risk of further rapid deterioration or loss of fabric; solution agreed but not yet implemented.
- C Slow decay; no solution agreed.
- D Slow decay; solution agreed but not yet implemented.
- E Under repair or in fair to good repair, but no user identified; or under threat of vacancy with no obvious new user (applicable only to buildings capable of beneficial use).
- F Repair scheme in progress and (where applicable) end use or user identified; functionally redundant buildings with new use agreed but not yet implemented.

Scheduled Monument (No.100041) councils Generally unsatisfactory with major localised problems processing and process and proc	SITE NAME:	Prehistoric enclosures on Dewerstone Hill	500m south east	of Dewerstone Cottage, Meavy, West De
Pant growth Private conversing Private Priva	DESIGNATION:	Scheduled Monument (No.1020241)	CONDITION:	· · · · · · · · · · · · · · · · · · ·
Scheduled Monument (No.1002552)  CONDITION  Generally satisfactory but with significant localised problems  Plant growth  Private  CONTROL  Private  Settlement on Wigford Down south of Durance, Meavy, West Devon  Description  Scheduled Monument (No.1002523)  CONDITION  Generally satisfactory but with significant localised problems  Description  Scheduled Monument (No.1002523)  CONDITION  Generally satisfactory but with significant localised problems  Description  Private  CONDITION  Private  Settlement on Wigford Down, Meavy, West Devon  Financial Learning at Risk Adviser  0.117 975 0700  Three hut circles north west of Cadworthy, Meavy, West Devon  Settlement on Wigford Down, Meavy, West Devon  Financial Learning at Risk Adviser  0.117 975 0700  Three hut circles on south part of Wigford Down, Meavy, West Devon  Description  Plant growth  Three hut circles on south part of Wigford Down, Meavy, West Devon  Description  Financial Learning at Risk Adviser  0.117 975 0700  Three hut circles on south part of Wigford Down, Meavy, West Devon  Description  Financial Learning at Risk Adviser  0.117 975 0700  Three hut circles south of Catstor Down, Meavy, West Devon  Three Downstrine  Private  Two hut circles south of Catstor Down, Meavy, West Devon  Three Downstrine  Private  Three Private  Three Downstrine  Private  Three Private  Three Downstrine  Private  Three Downstrine  Three Private  Three Private  Three Private  Three		_		Declining Principal Heritage at Risk Adviser
Pant growth TREND Decling Private CONNECT Private Private CONN	SITE NAME:	Round barrow north of Cadworthy Wood,	Meavy, West Devo	on
Plant growth TREAD  OWNERTIVE Private CONTACT  Private Private CONTACT  ONTER THE PRIVATE  Settlement on Wigford Down south of Durance, Meavy, West Devon  DESIGNATION  Scheduled Monument (No.1002523)  CONTACT  DESIGNATION  Scheduled Monument (No.1002523)  CONTACT  Private  ONTER THE PRIVATE  OWNERTIVE  Private  Settlement on Wigford Down, Meavy, West Devon  DESIGNATION  Scheduled Monument (No.1002550)  CONTACT  OTHER THE PRIVATE  OWNERTIVE  Private  Settlement on Wigford Down, Meavy, West Devon  DESIGNATION  Scheduled Monument (No.1002550)  CONTACT  OTHER THE PRIVATE  OWNERTY THE PRIVATE  OWNERTY THE CONTACT  OTHER THE PRIVATE  OWNERTY THE OWNER THE PRIVATE  DESIGNATION  Scheduled Monument (No.100357)  CONTINUE  Three hut circles north west of Cadworthy, Meavy, West Devon  DESIGNATION  Scheduled Monument (No.1003057)  CONDITION  DESIGNATION  Scheduled Monument (No.1003057)  CONDITION  DESIGNATION  Scheduled Monument (No.1003057)  CONTINUE  THE PRIVATE  Three hut circles on south part of Wigford Down, Meavy, West Devon  DESIGNATION  Scheduled Monument (No.1002549)  CONTACT  Three hut circles on south part of Wigford Down, Meavy, West Devon  DESIGNATION  Scheduled Monument (No.1002549)  CONTACT  Three hut circles on south part of Wigford Down, Meavy, West Devon  DESIGNATION  Scheduled Monument (No.1002549)  CONTACT  OTHER THE PRIVATE  OWNERTYPE  Private  Three hut circles south of Catstor Down, Meavy, West Devon  DESIGNATION  Scheduled Monument (No.1002548)  CONTACT  Principal Heritage at Risk Adviser  OTH 7 975 0700  OTHER THE PRIVATE  OTHER THE	DESIGNATION:	Scheduled Monument (No.1002552)	CONDITION:	,
Settlement on Wigford Down south of Durance, Meavy, West Devon  DESIGNATION  Scheduled Monument (No.1002523)  CONDITION  Plant growth  Private  Settlement on Wigford Down, Meavy, West Devon  DESIGNATION  Settlement on Wigford Down, Meavy, West Devon  DESIGNATION  Scheduled Monument (No.1002550)  CONDITION  Scheduled Monument (No.1003057)  Declining  CONDITION  Scheduled Monument (No.1003057)  CONDITION  Scheduled Monument (No.1002549)  CONDITION  Scheduled Monument (No.1002548)  CONDITION  Scheduled M	PRINCIPAL VULNERABILITY:	Plant growth	TREND:	
Scheduled Monument (No.1002523)  Generally satisfactory but with significant localised problems Declining Private  Private  Settlement on Wigford Down, Meavy, West Devon  Settlement on Wigford Down, Meavy, West Devon  Settlement on Wigford Down, Meavy, West Devon  Generally satisfactory Dut with significant localised problems Declining Private  Scheduled Monument (No.1002550)  Generally satisfactory Dut with significant localised problems Declining Private  Private  Three hut circles north west of Cadworthy, Meavy, West Devon  Scheduled Monument (No.1003057)  CONDITION  Generally unsatisfactory With major localised problems  Description  Scheduled Monument (No.1003057)  CONDITION  Generally unsatisfactory With major localised problems  Description  Declining  OWNERTIVE  Private  Three hut circles on south part of Wigford Down, Meavy, West Devon  CONTACT:  Three hut circles on south part of Wigford Down, Meavy, West Devon  CONTACT:  Three hut circles on south part of Wigford Down, Meavy, West Devon  CONTACT:  Three hut circles on south part of Wigford Down, Meavy, West Devon  CONTACT:  Three hut circles on south part of Wigford Down, Meavy, West Devon  CONTACT:  Three hut circles on south part of Wigford Down, Meavy, West Devon  CONTACT:  Three hut circles on south part of Wigford Down, Meavy, West Devon  CONTACT:  Three hut circles on south part of Wigford Down, Meavy, West Devon  CONTACT:  Three hut circles south of Catstor Down, Meavy, West Devon  CONTACT:  Two hut circles south of Catstor Down, Meavy, West Devon  CONTACT:  Two hut circles south of Catstor Down, Meavy, West Devon  CONTACT:  Two hut circles south of Catstor Down, Meavy, West Devon  CONTACT:  Two hut circles south of Catstor Down, Meavy, West Devon  CONTACT:  Three hut circles south of Catstor Down, Meavy, West Devon  CONTACT:  Two hut circles south of Catstor Down, Meavy, West Devon  CONTACT:  Two hut circles south of Catstor Down, Meavy, West Devon  CONTACT:  Three hut circles at Risk Adviser  OI 17 975 0700	OWNER TYPE:	Private	CONTACT:	
Declining OWNERTYPE Private Plant growth Private Priva	SITE NAME:	Settlement on Wigford Down south of Durance, Meavy, West Devon		
CONTINCT: Principal Heritage at Risk Adviser 0117 975 0700  STEENAME: Settlement on Wigford Down, Meavy, West Devon  DESCRIPTION: Scheduled Monument (No.1002550)  CONDITION: Generally satisfactory but with significant localised problems owner the content of the	DESIGNATION:	Scheduled Monument (No.1002523)	CONDITION:	
STEENAME Settlement on Wigford Down, Meavy, West Devon  DESCRIPTION Scheduled Monument (No.1002550) CONDITION Dut with significant localised problems  PRINCIPL VALNERABILITY: Plant growth TREND: Declining  OWNER TYPE: Private CONTACT: Principal Heritage at Risk Adviser  O117 975 0700  STEENAME: Three hut circles north west of Cadworthy, Meavy, West Devon  DESCRIPTION: Declining  OWNER TYPE: Private CONTACT: Principal Heritage at Risk Adviser  O117 975 0700  STEENAME: Three hut circles north west of Cadworthy, Meavy, West Devon  DESCRIPTION: Declining  OWNER TYPE: Private CONTACT: Principal Heritage at Risk Adviser  O117 975 0700  STEENAME: Three hut circles on south part of Wigford Down, Meavy, West Devon  DESCRIPTION: Generally satisfactory  DUTY 975 0700  STEENAME: Three hut circles on south part of Wigford Down, Meavy, West Devon  DESCRIPTION: Generally satisfactory  Dut with significant localised problems  PRINCIPAL VALNERABILITY: Plant growth TREND: Declining  OWNER TYPE: Private CONTACT: Principal Heritage at Risk Adviser  O117 975 0700  STEENAME: Two hut circles south of Catstor Down, Meavy, West Devon  DESCRIPTION: Generally satisfactory  DESCRIPTION: Generally satisfactory  DESCRIPTION: Declining  Private CONTACT: Principal Heritage at Risk Adviser  O117 975 0700	PRINCIPAL VULNERABILITY:	Plant growth	TREND:	9
Scheduled Monument (No.1002550)  CONDITION  Generally satisfactory but with significant localised problems  PRINCIPAL VULNERABILITY:  Plant growth  TREND:  Declining  OWNERTYPE  Private  Three hut circles north west of Cadworthy, Meavy, West Devon  DESIGNATION:  Scheduled Monument (No.1003057)  CONDITION:  Generally unsatisfactory with major localised problems  PRINCIPAL VULNERABILITY:  Plant growth  TREND:  Declining  OWNERTYPE  Private  Three hut circles on south part of Wigford Down, Meavy, West Devon  DESIGNATION:  Scheduled Monument (No.1002549)  Scheduled Monument (No.1002548)  Sch	OWNER TYPE:	Private	CONTACT:	
Dut with significant localised problems PRINCIPLE VILLERABBLITY: Plant growth Private  Three hut circles north west of Cadworthy, Meavy, West Devon  Scheduled Monument (No.1003057)  Scheduled Monument (No.1003057)  STENAME Private  Three hut circles north west of Cadworthy, Meavy, West Devon  Scheduled Monument (No.1003057)  SCHERINGPAL WUNERABBLITY: Plant growth  Three hut circles on south part of Wigford Down, Meavy, West Devon  STENAME Three hut circles on south part of Wigford Down, Meavy, West Devon  STENAME Three hut circles on south part of Wigford Down, Meavy, West Devon  STENAME Three hut circles on south part of Wigford Down, Meavy, West Devon  STENAME Three hut circles on south part of Wigford Down, Meavy, West Devon  STENAME Three hut circles on south part of Wigford Down, Meavy, West Devon  STENAME Three hut circles on south part of Wigford Down, Meavy, West Devon  STENAME Three hut circles on south part of Wigford Down, Meavy, West Devon  Three hut circles south of Catstor Down, Meavy, West Devon  STENAME THEND: Scheduled Monument (No.1002548)  Three hut circles south of Catstor Down, Meavy, West Devon  Three hut circles south of Catstor Down, Meavy, West Devon  Three hut circles south of Catstor Down, Meavy, West Devon  Three hut circles south of Catstor Down, Meavy, West Devon  Three hut circles south of Catstor Down, Meavy, West Devon  Three hut circles south of Catstor Down, Meavy, West Devon  Three hut circles south of Catstor Down, Meavy, West Devon  Three hut circles south of Catstor Down, Meavy, West Devon  Three hut circles south of Catstor Down, Meavy, West Devon  Three hut circles south of Catstor Down, Meavy, West Devon  Three hut circles south of Catstor Down, Meavy, West Devon  Three hut circles south of Catstor Down, Meavy, West Devon  Three hut circles south of Catstor Down, Meavy, West Devon  Three hut circles south of	SITE NAME:	Settlement on Wigford Down, Meavy, West	Devon	
Private  Three hut circles north west of Cadworthy, Meavy, West Devon  DESIGNATION:  Scheduled Monument (No.1003057)  DESIGNATION:  Scheduled Monument (No.1003057)  CONDITION:  Generally unsatisfactory with major localised problems  Private  Private  Three hut circles on south part of Wigford Down, Meavy, West Devon  DESIGNATION:  Scheduled Monument (No.1002549)  DESIGNATION:  Scheduled Monument (No.1002549)  DESIGNATION:  Scheduled Monument (No.1002549)  DESIGNATION:  Private  Three hut circles on south part of Wigford Down, Meavy, West Devon  DESIGNATION:  Scheduled Monument (No.1002549)  DESIGNATION:  Private  Trend:  Private  Trend:  Private  Trend:  Private  Trend:  Private  Trend:  Private  Two hut circles south of Catstor Down, Meavy, West Devon  DESIGNATION:  Scheduled Monument (No.1002548)  DESIGNATION:  Scheduled Monument (No.1002548)  DESIGNATION:  Scheduled Monument (No.1002548)  DESIGNATION:  Private  Two hut circles south of Catstor Down, Meavy, West Devon  DESIGNATION:  Private  Two hut circles south of Catstor Down, Meavy, West Devon  DESIGNATION:  DESIGNATION:  Private  Two hut circles south of Catstor Down, Meavy, West Devon  DESIGNATION:  Private  Trend:  Private  Trend:  Private	DESIGNATION:	Scheduled Monument (No.1002550)	CONDITION:	
STIE NAME: Three hut circles north west of Cadworthy, Meavy, West Devon  DESIGNATION: Scheduled Monument (No.1003057)  CONDITION: Generally unsatisfactory with major localised problems  PRINCIPAL VULNERABILITY: Plant growth  TREND: Declining  OWNERTYPE: Private  CONTACT: Principal Heritage at Risk Adviser 0117 975 0700  STIE NAME: Three hut circles on south part of Wigford Down, Meavy, West Devon  DESIGNATION: Scheduled Monument (No.1002549)  CONDITION: Generally satisfactory but with significant localised problems  PRINCIPAL VULNERABILITY: Plant growth  TREND: Declining  OWNERTYPE: Private  CONTACT: Principal Heritage at Risk Adviser 0117 975 0700  STIE NAME: Two hut circles south of Catstor Down, Meavy, West Devon  DESIGNATION: Scheduled Monument (No.1002548)  CONDITION: Generally satisfactory but with significant localised problems  PRINCIPAL VULNERABILITY: Declining  DESIGNATION: Scheduled Monument (No.1002548)  TWO hut circles south of Catstor Down, Meavy, West Devon  DESIGNATION: Scheduled Monument (No.1002548)  CONDITION: Generally satisfactory but with significant localised problems  PRINCIPAL VULNERABILITY: Declining  OWNERTYPE: Plant growth  TREND: Declining  OWNERTYPE: Private  CONTACT: Principal Heritage at Risk Adviser	PRINCIPAL VULNERABILITY:	Plant growth	TREND:	9
DESIGNATION:  Scheduled Monument (No.1003057)  CONDITION:  Generally unsatisfactory with major localised problems  PRINCIPAL VULNERABILITY:  Plant growth  TREND: Declining  CONTACT: Principal Heritage at Risk Adviser 0117 975 0700  STE NAME:  Three hut circles on south part of Wigford Down, Meavy, West Devon  DESIGNATION: Scheduled Monument (No.1002549)  CONDITION: Generally satisfactory but with significant localised problems  PRINCIPAL VULNERABILITY: Plant growth  TREND: Declining  CONTACT: Principal Heritage at Risk Adviser 0117 975 0700  STE NAME:  Two hut circles south of Catstor Down, Meavy, West Devon  DESIGNATION: DESIGNATION: Scheduled Monument (No.1002548)  CONDITION: Generally satisfactory 0117 975 0700  STE NAME:  Two hut circles south of Catstor Down, Meavy, West Devon  DESIGNATION: DESIGNATION: DESIGNATION: Scheduled Monument (No.1002548)  CONDITION: Generally satisfactory but with significant localised problems  PRINCIPAL VULNERABILITY: Plant growth TREND: Declining OWNER TYPE: Private  CONTACT: Principal Heritage at Risk Adviser	OWNER TYPE:	Private	CONTACT:	
PRINCIPAL VULNERABILITY: Plant growth TREND: Declining OWNERTYPE Private Private CONTACT: Principal Heritage at Risk Adviser 0117 975 0700  SITE NAME: Three hut circles on south part of Wigford Down, Meavy, West Devon  DESIGNATION: Scheduled Monument (No.1002549) CONDITION: Generally satisfactory but with significant localised problems  PRINCIPAL VULNERABILITY: Plant growth TREND: Declining OWNERTYPE Private CONTACT: Principal Heritage at Risk Adviser 0117 975 0700  SITE NAME: Two hut circles south of Catstor Down, Meavy, West Devon  DESIGNATION: Scheduled Monument (No.1002548) CONDITION: Generally satisfactory but with significant localised problems  PRINCIPAL VULNERABILITY: Plant growth TREND: Declining OWNERTYPE Private CONTACT: Principal Heritage at Risk Adviser  OLIT 975 0700	SITE NAME:	Three hut circles north west of Cadworthy	, Meavy, West Dev	on
Private Private CONTACT: Principal Heritage at Risk Adviser 0117 975 0700  SITE NAME: Three hut circles on south part of Wigford Down, Meavy, West Devon  DESIGNATION: Scheduled Monument (No.1002549) CONDITION: Generally satisfactory but with significant localised problems  PRINCIPAL VULNERABILITY: Plant growth TREND: Declining  OWNERTYPE Private CONTACT: Principal Heritage at Risk Adviser 0117 975 0700  SITE NAME: Two hut circles south of Catstor Down, Meavy, West Devon  DESIGNATION: Scheduled Monument (No.1002548) CONDITION: Generally satisfactory but with significant localised problems  PRINCIPAL VULNERABILITY: Plant growth TREND: Declining  OWNERTYPE Private CONTACT: Principal Heritage at Risk Adviser	DESIGNATION:	Scheduled Monument (No.1003057)	CONDITION:	· · · · · · · · · · · · · · · · · · ·
SITE NAME:  Three hut circles on south part of Wigford Down, Meavy, West Devon  DESIGNATION:  Scheduled Monument (No.1002549)  PRINCIPAL VULNERABILITY:  Plant growth  Private  Two hut circles south of Catstor Down, Meavy, West Devon  DESIGNATION:  Scheduled Monument (No.1002548)  TREND:  CONTACT:  Principal Heritage at Risk Adviser 0117 975 0700  SITE NAME:  Two hut circles south of Catstor Down, Meavy, West Devon  DESIGNATION:  Scheduled Monument (No.1002548)  CONDITION:  Generally satisfactory but with significant localised problems  PRINCIPAL VULNERABILITY:  Plant growth  TREND:  Declining  OWNER TYPE:  Private  CONTACT:  Principal Heritage at Risk Adviser	PRINCIPAL VULNERABILITY:	Plant growth	TREND:	0
DESIGNATION:  Scheduled Monument (No.1002549)  CONDITION:  Generally satisfactory but with significant localised problems  PRINCIPAL VULNERABILITY:  Plant growth  TREND:  Declining  CONTACT:  Principal Heritage at Risk Adviser  0117 975 0700  SITE NAME:  Two hut circles south of Catstor Down, Meavy, West Devon  DESIGNATION:  Scheduled Monument (No.1002548)  CONDITION:  Generally satisfactory but with significant localised problems  PRINCIPAL VULNERABILITY:  Plant growth  TREND:  Declining  OWNER TYPE:  Private  CONTACT:  Principal Heritage at Risk Adviser	OWNER TYPE:	Private	CONTACT:	
but with significant localised problems PRINCIPAL VULNERABILITY: Plant growth TREND: Declining OWNERTYPE: Private CONTACT: Principal Heritage at Risk Adviser 0117 975 0700  SITE NAME: Two hut circles south of Catstor Down, Meavy, West Devon  DESIGNATION: Scheduled Monument (No.1002548) CONDITION: Generally satisfactory but with significant localised problems PRINCIPAL VULNERABILITY: Plant growth TREND: Declining OWNER TYPE: Private CONTACT: Principal Heritage at Risk Adviser	SITE NAME:	Three hut circles on south part of Wigford	Down, Meavy, We	est Devon
OWNER TYPE:  Private  CONTACT:  Principal Heritage at Risk Adviser 0117 975 0700  SITE NAME:  Two hut circles south of Catstor Down, Meavy, West Devon  DESIGNATION:  Scheduled Monument (No.1002548)  CONDITION:  Generally satisfactory but with significant localised problems  PRINCIPAL VULNERABILITY:  Plant growth  TREND:  Declining  OWNER TYPE:  Principal Heritage at Risk Adviser	DESIGNATION:	Scheduled Monument (No.1002549)	CONDITION:	
Two hut circles south of Catstor Down, Meavy, West Devon  DESIGNATION:  Scheduled Monument (No.1002548)  PRINCIPAL VULNERABILITY:  Plant growth  OWNER TYPE:  Private  ONDITION:  Generally satisfactory but with significant localised problems Declining  OWNER TYPE:  Principal Heritage at Risk Adviser	PRINCIPAL VULNERABILITY:	-	TREND:	9
DESIGNATION: Scheduled Monument (No.1002548) CONDITION: Generally satisfactory but with significant localised problems PRINCIPAL VULNERABILITY: Plant growth TREND: Declining OWNER TYPE: Private CONTACT: Principal Heritage at Risk Adviser	OWNER TYPE:	Private	CONTACT:	
but with significant localised problems PRINCIPAL VULNERABILITY: Plant growth TREND: Declining OWNER TYPE: CONTACT: Principal Heritage at Risk Adviser	SITE NAME:	Two hut circles south of Catstor Down, Mo	eavy,West Devon	
PRINCIPAL VULNERABILITY: Plant growth TREND: Declining OWNER TYPE: CONTACT: Principal Heritage at Risk Adviser	DESIGNATION:	Scheduled Monument (No.1002548)	CONDITION:	
	PRINCIPAL VULNERABILITY:	Plant growth	TREND:	Declining
	OWNER TYPE:	Private	CONTACT:	

- A Immediate risk of further rapid deterioration or loss of fabric; no solution agreed.

  B Immediate risk of further rapid deterioration or loss of fabric; solution agreed but not yet implemented.
- C Slow decay; no solution agreed.
- D Slow decay; solution agreed but not yet implemented.
- E Under repair or in fair to good repair, but no user identified; or under threat of vacancy with no obvious new user (applicable only to buildings capable of beneficial use).
- F Repair scheme in progress and (where applicable) end use or user identified; functionally redundant buildings with new use agreed but not yet implemented.

SITE NAME:	Enclosure south west of Hingston Rocks, N	1oretonhampstead	l, Teignbridge
DESIGNATION:	Scheduled Monument (No.1002496)	CONDITION:	Generally unsatisfactory with major localised problems
PRINCIPAL VULNERABILITY:	Scrub/tree growth	TREND:	Declining
OWNER TYPE:	Private	CONTACT:	Principal Heritage at Risk Adviser 0117 975 0700
SITE NAME:	Wooston Castle, Moretonhampstead, Teign	bridge	
DESIGNATION:	Scheduled Monument (No.1003822)	CONDITION:	Generally satisfactory but with significant localised problems
PRINCIPAL VULNERABILITY:	Scrub/tree growth	TREND:	Declining
OWNER TYPE:	Private	CONTACT:	Principal Heritage at Risk Adviser 0117 975 0700
SITE NAME:	Four hut circles north of Bush Down, North Bovey, Teignbridge		
DESIGNATION:	Scheduled Monument (No.1002646)	CONDITION:	Generally satisfactory but with significant localised problems
PRINCIPAL VULNERABILITY:	Plant growth	TREND:	Declining
OWNER TYPE:	Private	CONTACT:	Principal Heritage at Risk Adviser 0117 975 0700
SITE NAME:	Prehistoric settlement and field system 240	Om east of Challac	ombe Cross, North Bovey, Teignbridge
DESIGNATION:	Scheduled Monument (No.1020097)	CONDITION:	Generally satisfactory
			but with minor localised problems
PRINCIPAL VULNERABILITY:	Plant growth	TREND:	Declining
OWNER TYPE:	Private	CONTACT:	Principal Heritage at Risk Adviser 0117 975 0700
SITE NAME:	Two hut circles north west of Bush Down,	North Bovey, Teig	nbridge
DESIGNATION:	Scheduled Monument (No.1003198)	CONDITION:	Generally unsatisfactory with major localised problems
PRINCIPAL VULNERABILITY:	Plant growth	TREND:	Declining
OWNER TYPE:	Private	CONTACT:	Principal Heritage at Risk Adviser 0117 975 0700
SITE NAME:	Cairnfield 460m south east of Cox Tor, Pet	er Tavy, West Devo	on
DESIGNATION:	Scheduled Monument (No.1020005)	CONDITION:	Generally satisfactory but with significant localised problems
PRINCIPAL VULNERABILITY:	Plant growth	TREND:	Declining
OWNER TYPE:	Private	CONTACT:	Principal Heritage at Risk Adviser 0117 975 0700
SITE NAME:	Cairnfield and two stone hut circles 490m	and 550m south v	vest of Cox Tor, Peter Tavy, West Devon
DESIGNATION:	Scheduled Monument (No.1020004)	CONDITION:	Generally satisfactory but with significant localised problems
PRINCIPAL VULNERABILITY:	Plant growth	TREND:	Declining
OWNER TYPE:	Private	CONTACT:	Principal Heritage at Risk Adviser 0117 975 0700

- A Immediate risk of further rapid deterioration or loss of fabric; no solution agreed.

  B Immediate risk of further rapid deterioration or loss of fabric; solution agreed but not yet implemented.
- C Slow decay; no solution agreed.
- D Slow decay; solution agreed but not yet implemented.
- E Under repair or in fair to good repair, but no user identified; or under threat of vacancy with no obvious new user (applicable only to buildings capable of beneficial use).
- F Repair scheme in progress and (where applicable) end use or user identified; functionally redundant buildings with new use agreed but not yet implemented.

SITE NAME:	Coaxial field system and prehistoric settler	nent 410m west o	f Cox Tor, Peter Tavy, West Devon	
DESIGNATION:	Scheduled Monument (No.1020090)	CONDITION:	Generally satisfactory but with significant localised problems	
PRINCIPAL VULNERABILITY:	Plant growth	TREND:	Declining	
OWNER TYPE:	Private	CONTACT:	Principal Heritage at Risk Adviser 0117 975 0700	
SITE NAME:	Eluvial tin streamworks and prehistoric coa on Whitchurch Common, Peter Tavy, West		ogether with other archaeological remain	
DESIGNATION:	Scheduled Monument (No.1020089)	CONDITION:	Generally satisfactory but with significant localised problems	
PRINCIPAL VULNERABILITY:	Plant growth	TREND:	Unknown	
OWNER TYPE:	Private	CONTACT:	Principal Heritage at Risk Adviser 0117 975 0700	
SITE NAME:	Prehistoric settlement 610m south west of Cox Tor, Peter Tavy, West Devon			
DESIGNATION:	Scheduled Monument (No.1020002)	CONDITION:	Generally satisfactory but with significant localised problems	
PRINCIPAL VULNERABILITY:	Plant growth	TREND:	Declining	
OWNER TYPE:	Private	CONTACT:	Principal Heritage at Risk Adviser 0117 975 0700	
SITE NAME:	Stone hut circle and a short length of bour circle settlement on the north east slope of			
DESIGNATION:	Scheduled Monument (No.1011432)	CONDITION:	Generally satisfactory	
			but with significant localised problems	
PRINCIPAL VULNERABILITY:	Plant growth	TREND:	Declining	
OWNER TYPE:	Private	CONTACT:	Principal Heritage at Risk Adviser 0117 975 0700	
SITE NAME:	A stone alignment, kerbed cairn, prehistoric and animal runs 720m south west of Great			
DESIGNATION:	Scheduled Monument (No.1016147)	CONDITION:	Generally satisfactory but with significant localised problems	
PRINCIPAL VULNERABILITY:	Plant growth	TREND:	Declining	
OWNER TYPE:	Private	CONTACT:	Principal Heritage at Risk Adviser 0117 975 0700	
SITE NAME:	Agglomerated enclosure with hut circles so	outh west of Ditsv	vorthy Clam, Shaugh Prior, South Hams	
DESIGNATION:	Scheduled Monument (No.1009573)	CONDITION:	Generally satisfactory but with significant localised problems	
PRINCIPAL VULNERABILITY:	Plant growth	TREND:	Declining	
OWNER TYPE:	Private	CONTACT:	Principal Heritage at Risk Adviser	
			0117 975 0700	
SITE NAME:	An enclosed settlement, length of reave, tw 770m east of Trowlesworthy Warren Hous			
DESIGNATION:	Scheduled Monument (No.1015748)	CONDITION:	Generally satisfactory but with significant localised problems	
PRINCIPAL VULNERABILITY:	Plant growth	TREND:	Declining	
OWNER TYPE:	Private	CONTACT:	Principal Heritage at Risk Adviser	
			0117 975 0700	

- A Immediate risk of further rapid deterioration or loss of fabric; no solution agreed.

  B Immediate risk of further rapid deterioration or loss of fabric; solution agreed but not yet implemented.
- C Slow decay; no solution agreed.
- D Slow decay; solution agreed but not yet implemented.
- E Under repair or in fair to good repair, but no user identified; or under threat of vacancy with no obvious new user (applicable only to buildings capable of beneficial use).
- F Repair scheme in progress and (where applicable) end use or user identified; functionally redundant buildings with new use agreed but not yet implemented.

	An unenclosed stone hut circle settlement Shaugh Prior, South Hams	760m north east	of Trowlesworthy Warren House,
DESIGNATION:	Scheduled Monument (No.1014656)	CONDITION:	Generally satisfactory but with significant localised problems
PRINCIPAL VULNERABILITY:	Plant growth	TREND:	Declining
OWNER TYPE:	Private	CONTACT:	Principal Heritage at Risk Adviser 0117 975 0700
SITE NAME:	Barrow near Shaugh Cross, Shaugh Prior, So	outh Hams	
DESIGNATION:	Scheduled Monument (No.1003824)	CONDITION:	Generally unsatisfactory with major localised problems
PRINCIPAL VULNERABILITY:	Plant growth	TREND:	Declining
OWNER TYPE:	Private	CONTACT:	Principal Heritage at Risk Adviser 0117 975 0700
SITE NAME:	Cairn south of Mill Corner, Shaugh Prior, South Hams		
DESIGNATION:	Scheduled Monument (No.1013413)	CONDITION:	Generally satisfactory but with significant localised problems
PRINCIPAL VULNERABILITY:	Plant growth	TREND:	Declining
OWNER TYPE:	Private	CONTACT:	Principal Heritage at Risk Adviser 0117 975 0700
SITE NAME:	Cairn with a cist east of Willings Walls Rea	ve, Shaugh Prior, S	outh Hams
DESIGNATION:	Scheduled Monument (No.1012209)	CONDITION:	Generally satisfactory but with significant localised problems
PRINCIPAL VULNERABILITY:	Plant growth	TREND:	Declining
OWNER TYPE:	Private	CONTACT:	Principal Heritage at Risk Adviser 0117 975 0700
SITE NAME:	Cairn with a cist, one of several on the wes	stern edge of Lee	Moor, Shaugh Prior, South Hams
DESIGNATION:	Scheduled Monument (No.1012051)	CONDITION:	Generally satisfactory but with minor localised problems
PRINCIPAL VULNERABILITY:	Plant growth	TREND:	Declining .
OWNER TYPE:	Private	CONTACT:	Principal Heritage at Risk Adviser 0117 975 0700
SITE NAME:	Cross Dyke reave, Shaugh Prior, South Ham	ns	
	Cross Dyke reave, Shaugh Prior, South Ham Scheduled Monument (No.1010811)	CONDITION:	Generally satisfactory but with significant localised problems
designation:	· · · · · · · · · · · · · · · · · · ·		Generally satisfactory but with significant localised problems Declining
SITE NAME:  DESIGNATION:  PRINCIPAL VULNERABILITY:  OWNER TYPE:	Scheduled Monument (No.1010811)	CONDITION:	but with significant localised problems
DESIGNATION: PRINCIPAL VULNERABILITY: OWNER TYPE:	Scheduled Monument (No.1010811)  Plant growth	CONDITION: TREND: CONTACT:	but with significant localised problems Declining Principal Heritage at Risk Adviser 0117 975 0700
DESIGNATION:  PRINCIPAL VULNERABILITY:  OWNER TYPE:  SITE NAME:	Scheduled Monument (No.1010811)  Plant growth  Private  Double stone alignment with a terminal sto	CONDITION: TREND: CONTACT:	but with significant localised problems Declining Principal Heritage at Risk Adviser 0117 975 0700
DESIGNATION: PRINCIPAL VULNERABILITY:	Scheduled Monument (No.1010811)  Plant growth Private  Double stone alignment with a terminal stockhaugh Prior, South Hams	CONDITION:  TREND:  CONTACT:  one setting south of	but with significant localised problems Declining Principal Heritage at Risk Adviser 0117 975 0700  of Great Trowlesworthy Tor, Generally satisfactory

- A Immediate risk of further rapid deterioration or loss of fabric; no solution agreed.

  B Immediate risk of further rapid deterioration or loss of fabric; solution agreed but not yet implemented.
- C Slow decay; no solution agreed.
- D Slow decay; solution agreed but not yet implemented.
- E Under repair or in fair to good repair, but no user identified; or under threat of vacancy with no obvious new user (applicable only to buildings capable of beneficial use).
- F Repair scheme in progress and (where applicable) end use or user identified; functionally redundant buildings with new use agreed but not yet implemented.

# ABBREVIATIONS

SITE NAME:	Eight pillow mounds and a vermin trap on the northern slope of Little Trowlesworthy Tor forming part of Trowlesworthy Warren, Shaugh Prior, South Hams			
DESIGNATION:	Scheduled Monument (No.1015758)	CONDITION:	Generally satisfactory but with significant localised problems	
PRINCIPAL VULNERABILITY:	Plant growth	TREND:	Declining	
OWNER TYPE:	Private	CONTACT:	Principal Heritage at Risk Adviser	
SVVINLIKTITE.	Tivate	CONTACT.	0117 975 0700	
SITE NAME:	Enclosed stone hut circle settlement and the	nree round cairns	on Giant's Hill, Shaugh Prior, South Ham	
DESIGNATION:	Scheduled Monument (No.1019081)	CONDITION:	Generally satisfactory but with significant localised problems	
PRINCIPAL VULNERABILITY:	Plant growth	TREND:	Declining	
OWNER TYPE:	Private	CONTACT:	Principal Heritage at Risk Adviser 0117 975 0700	
SITE NAME:	Enclosure with hut circles west of Plym Steps, Shaugh Prior, South Hams			
DESIGNATION:	Scheduled Monument (No.1012297)	CONDITION:	Generally satisfactory but with significant localised problems	
PRINCIPAL VULNERABILITY:	Plant growth	TREND:	Declining	
OWNER TYPE:	Private	CONTACT:	Principal Heritage at Risk Adviser 0117 975 0700	
SITE NAME:	Hentor Warren boundary stone standing 2	.00m south east o	f Hen Tor, Shaugh Prior, South Hams	
DESIGNATION:	Scheduled Monument (No.1015744)	CONDITION:	Generally satisfactory but with minor localised problems	
PRINCIPAL VULNERABILITY:	Extensive stock erosion	TREND:	Declining	
OWNER TYPE:	Private	CONTACT:	Principal Heritage at Risk Adviser 0117 975 0700	
SITE NAME:	Hut circles west of Saddlesborough, Shaugh	n Prior, South Ham	ns	
DESIGNATION:	Scheduled Monument (No.1002520)	CONDITION:	Generally unsatisfactory with major localised problems	
PRINCIPAL VULNERABILITY:	Plant growth	TREND:	Declining	
OWNER TYPE:	Private	CONTACT:	Principal Heritage at Risk Adviser 0117 975 0700	
SITE NAME:	Medieval farmstead and field system, length and pillow mounds at Willings Walls Warre			
DESIGNATION:	Scheduled Monument (No.1019083)	CONDITION:	Generally unsatisfactory	
			with major localised problems	
PRINCIPAL VULNERABILITY:	Plant growth	TREND:	Declining	
OWNER TYPE:	Private	CONTACT:	Principal Heritage at Risk Adviser 0117 975 0700	
SITE NAME:	Multi-period remains at Hentor Warren, Sh	naugh Prior, South	Hams	
DESIGNATION:	Scheduled Monument (No.1019082)	CONDITION:	Generally satisfactory but with minor localised problems	
PRINCIPAL VULNERABILITY:	Plant growth	TREND:	Declining	
OWNER TYPE:	Private	CONTACT:	Principal Heritage at Risk Adviser 0117 975 0700	

- A Immediate risk of further rapid deterioration or loss of fabric; no solution agreed.

  B Immediate risk of further rapid deterioration or loss of fabric; solution agreed but not yet implemented.
- C Slow decay; no solution agreed.
- D Slow decay; solution agreed but not yet implemented.
- E Under repair or in fair to good repair, but no user identified; or under threat of vacancy with no obvious new user (applicable only to buildings capable of beneficial use).
- F Repair scheme in progress and (where applicable) end use or user identified; functionally redundant buildings with new use agreed but not yet implemented.

SITE NAME:	One of a number of cairns with cists south of Shavercombe Brook, Shaugh Prior, South Hams			
DESIGNATION:	Scheduled Monument (No.1012214)	CONDITION:	Generally satisfactory but with significant localised problems	
PRINCIPAL VULNERABILITY:	Plant growth	TREND:	Declining	
OWNER TYPE:	Private	CONTACT:	Principal Heritage at Risk Adviser 0117 975 0700	
SITE NAME:	One of a number of cairns with cists south	of Shavercombe	Brook, Shaugh Prior, South Hams	
DESIGNATION:	Scheduled Monument (No.1012172)	CONDITION:	Generally satisfactory	
			but with minor localised problems	
PRINCIPAL VULNERABILITY:	Plant growth	TREND:	Declining	
OWNER TYPE:	Private	CONTACT:	Principal Heritage at Risk Adviser 0117 975 0700	
SITE NAME:	One of three stone hut circles 500m SSE o	of Legis Tor, Shaugh	Prior, South Hams	
DESIGNATION:	Scheduled Monument (No.1012631)	CONDITION:	Generally satisfactory but with significant localised problems	
PRINCIPAL VULNERABILITY:	Plant growth	TREND:	Declining	
OWNER TYPE:	Private	CONTACT:	Principal Heritage at Risk Adviser 0117 975 0700	
SITE NAME:	Pillow mound 100m south east of Great Tro Shaugh Prior, South Hams	owlesworthy Tor, f	orming part of Trowlesworthy Warren,	
DESIGNATION:	Scheduled Monument (No.1014666)	CONDITION:	Generally satisfactory	
			but with significant localised problems	
PRINCIPAL VULNERABILITY:	Plant growth	TREND:	Declining	
OWNER TYPE:	Private	CONTACT:	Principal Heritage at Risk Adviser 0117 975 0700	
SITE NAME:	Pillow mound 160m south west of Great Tr Shaugh Prior, South Hams	rowlesworthy Tor,	forming part of Trowlesworthy Warren	
DESIGNATION:	Scheduled Monument (No.1014665)	CONDITION:	Generally unsatisfactory	
	,		with major localised problems	
PRINCIPAL VULNERABILITY:	Plant growth	TREND:	Declining	
OWNER TYPE:	Private	CONTACT:	Principal Heritage at Risk Adviser 0117 975 0700	
SITE NAME:	Pillow mound 270m south east of Ditswor Shaugh Prior, South Hams	thy Warren House	e forming part of Hentor Warren,	
DESIGNATION:	Scheduled Monument (No.1014477)	CONDITION:	Generally unsatisfactory	
			with major localised problems	
PRINCIPAL VULNERABILITY:	Plant growth	TREND:	Declining	
OWNER TYPE:	Private	CONTACT:	Principal Heritage at Risk Adviser 0117 975 0700	
SITE NAME:	Pillow mound 530m ENE of Trowlesworthy Shaugh Prior, South Hams	Warren House fo	orming part of Trowlesworthy Warren,	
DESIGNATION:	Scheduled Monument (No.1014462)	CONDITION:	Generally satisfactory but with significant localised problems	
PRINCIPAL VULNERABILITY:	Plant growth	TREND:	Declining	
OWNER TYPE:	Private	CONTACT:	Principal Heritage at Risk Adviser	
			0117 975 0700	

- A Immediate risk of further rapid deterioration or loss of fabric; no solution agreed.

  B Immediate risk of further rapid deterioration or loss of fabric; solution agreed but not yet implemented.
- C Slow decay; no solution agreed.
- D Slow decay; solution agreed but not yet implemented.
- E Under repair or in fair to good repair, but no user identified; or under threat of vacancy with no obvious new user (applicable only to buildings capable of beneficial use).
- F Repair scheme in progress and (where applicable) end use or user identified; functionally redundant buildings with new use agreed but not yet implemented.

SITE NAME:	Pillow mound 610m SSW of Ditsworthy Wa Shaugh Prior, South Hams	arren House formi	ng part of Willings Walls Warren,
DESIGNATION:	Scheduled Monument (No.1014469)	CONDITION:	Generally unsatisfactory
			with major localised problems
PRINCIPAL VULNERABILITY:	Plant growth	TREND:	Declining
OWNER TYPE:	Private	CONTACT:	Principal Heritage at Risk Adviser 0117 975 0700
SITE NAME:	Pillow mound 620m ESE of Legis Tor formi	ng part of Willings	Walls Warren, Shaugh Prior, South Hams
DESIGNATION:	Scheduled Monument (No.1014457)	CONDITION:	Generally satisfactory but with significant localised problems
PRINCIPAL VULNERABILITY:	Plant growth	TREND:	Declining
OWNER TYPE:	Private	CONTACT:	Principal Heritage at Risk Adviser 0117 975 0700
SITE NAME:	Pillow mound 630m east of Legis Tor forming part of Willings Walls Warren, Shaugh Prio		
DESIGNATION:	Scheduled Monument (No.1015742)	CONDITION:	Generally satisfactory but with significant localised problems
PRINCIPAL VULNERABILITY:	Plant growth	TREND:	Declining
OWNER TYPE:	Private	CONTACT:	Principal Heritage at Risk Adviser 0117 975 0700
SITE NAME:	Pillow mound 760m ENE of Trowlesworthy Shaugh Prior, South Hams	y Warren House, f	orming part of Trowlesworthy Warren,
DESIGNATION:	Scheduled Monument (No.1014611)	CONDITION:	Generally unsatisfactory
			with major localised problems
PRINCIPAL VULNERABILITY:	Plant growth	TREND:	Declining
OWNER TYPE:	Private	CONTACT:	Principal Heritage at Risk Adviser 0117 975 0700
SITE NAME:	Pillow mound 790m NNE of Blackaton Cro Shaugh Prior, South Hams	oss, forming part o	of Trowlesworthy Warren,
DESIGNATION:	Scheduled Monument (No.1014662)	CONDITION:	Generally unsatisfactory
	,		with major localised problems
PRINCIPAL VULNERABILITY:	Plant growth	TREND:	Declining
OWNER TYPE:	Private	CONTACT:	Principal Heritage at Risk Adviser 0117 975 0700
SITE NAME:	Pillow mound 840m north east of Trowless Shaugh Prior, South Hams	worthy Warren Ho	ouse, forming part of Trowlesworthy Warr
DESIGNATION:	Scheduled Monument (No.1014658)	CONDITION:	Generally satisfactory but with minor localised problems
PRINCIPAL VULNERABILITY:	Plant growth	TREND:	Declining
OWNER TYPE:	Private	CONTACT:	Principal Heritage at Risk Adviser
			0117 975 0700
SITE NAME:	Pillow mound 860m NNW of Blackaton Co Shaugh Prior, South Hams	ross, forming part	of Trowlesworthy Warren,
DESIGNATION:	Scheduled Monument (No.1014664)	CONDITION:	Generally unsatisfactory with major localised problems
PRINCIPAL VULNERABILITY:	Plant growth	TREND:	Declining
OWNER TYPE:	Private	CONTACT:	Principal Heritage at Risk Adviser
			0117 975 0700

- A Immediate risk of further rapid deterioration or loss of fabric; no solution agreed.

  B Immediate risk of further rapid deterioration or loss of fabric; solution agreed but not yet implemented.
- C Slow decay; no solution agreed.
- D Slow decay; solution agreed but not yet implemented.
- E Under repair or in fair to good repair, but no user identified; or under threat of vacancy with no obvious new user (applicable only to buildings capable of beneficial use).
- F Repair scheme in progress and (where applicable) end use or user identified; functionally redundant buildings with new use agreed but not yet implemented.

SITE NAME:	Pillow mound 860m SSE of Trowlesworthy Warren House, forming part of Trowlesworthy Warren, Shaugh Prior, South Hams				
DESIGNATION:	Scheduled Monument (No.1014616)	CONDITION:	Generally unsatisfactory		
			with major localised problems		
PRINCIPAL VULNERABILITY:	Plant growth	TREND:	Declining		
OWNER TYPE:	Private	CONTACT:	Principal Heritage at Risk Adviser 0117 975 0700		
SITE NAME:	Pillow mound and animal run 830m north east of Trowlesworthy Warren House, forming part of Trowlesworthy Warren, Shaugh Prior, South Hams				
DESIGNATION:	Scheduled Monument (No.1014657)	CONDITION:	Generally satisfactory but with significant localised problems		
PRINCIPAL VULNERABILITY:	Plant growth	TREND:	Declining		
OWNER TYPE:	Private	CONTACT:	Principal Heritage at Risk Adviser 0117 975 0700		
SITE NAME:	Pound and hut circles north of Hawk's Tor, Shaugh Prior, South Hams				
DESIGNATION:	Scheduled Monument (No.1002516)	CONDITION:	Generally unsatisfactory		
	, ,		with major localised problems		
PRINCIPAL VULNERABILITY:	Plant growth	TREND:	Declining		
OWNER TYPE:	Private	CONTACT:	Principal Heritage at Risk Adviser 0117 975 0700		
SITE NAME:	Pounds and hut circles north of Saddlesbor	rough Shaugh Prio	r South Hams		
SITE IVALLE.		ough, shaugh i i lo			
DESIGNATION:	Scheduled Monument (No.1002517)	CONDITION:	Generally unsatisfactory with major localised problems		
PRINCIPAL VULNERABILITY:	Plant growth	TREND:	Declining		
OWNER TYPE:	Private	CONTACT:	Principal Heritage at Risk Adviser 0117 975 0700		
SITE NAME:	Rectangular building 420m north west of H Shaugh Prior, South Hams	len Tor, forming ar	outlying part of Hentor Farm,		
DESIGNATION:	Scheduled Monument (No.1020011)	CONDITION:	Generally satisfactory but with significant localised problems		
PRINCIPAL VULNERABILITY:	Plant growth	TREND:	Declining		
OWNER TYPE:	Private	CONTACT:	Principal Heritage at Risk Adviser		
			0117 975 0700		
SITE NAME:	Round cairn on Lee Moor 950m south eas	t of Great Trowles	worthy Tor, Shaugh Prior, South Hams		
DESIGNATION:	Scheduled Monument (No.1015753)	CONDITION:	Generally satisfactory but with minor localised problems		
PRINCIPAL VULNERABILITY:	Plant growth	TREND:	Declining		
OWNER TYPE:	Private	CONTACT:	Principal Heritage at Risk Adviser		
			0117 975 0700		
SITE NAME:	Stone hut circle north east of Hentor Broo	ok, Shaugh Prior, So	outh Hams		
DESIGNATION:	Scheduled Monument (No.1012175)	CONDITION:	Generally satisfactory but with significant localised problems		
PRINCIPAL VULNERABILITY:	Plant growth	TREND:	Declining		
OWNER TYPE:	Private	CONTACT:	Principal Heritage at Risk Adviser		
			0117 975 0700		

- A Immediate risk of further rapid deterioration or loss of fabric; no solution agreed.

  B Immediate risk of further rapid deterioration or loss of fabric; solution agreed but not yet implemented.
- C Slow decay; no solution agreed.
- D Slow decay; solution agreed but not yet implemented.
- E Under repair or in fair to good repair, but no user identified; or under threat of vacancy with no obvious new user (applicable only to buildings capable of beneficial use).
- F Repair scheme in progress and (where applicable) end use or user identified; functionally redundant buildings with new use agreed but not yet implemented.

PRINCIPAL VALNERABBUTY: Plant growth TREND: Declining OWNER TIME: Private Private CONTACT: Principal Heritage at Risk Adviser OT 17 975 0700  STE NAME: Three pillow mounds and a linear gully 200m north of Great Trowlesworthy Tor forming part of Trowlesworthy Warren, Shaugh Prior, South Hams  DESIGNATION: Scheduled Monument (No.1014481) CONDITION: Generally satisfactory but with significant localised problems PRINCIPAL VALNERABILITY: Plant growth TREND: Declining OWNER TIME: Private CONTACT: Principal Heritage at Risk Adviser OT 17 975 0700  STEENAME: Two pillow mounds 640m ENE of Trowlesworthy Warren House forming part of Trowlesworthy Wa Shaugh Prior, South Hams  DESIGNATION: Scheduled Monument (No.1015747) CONDITION: Generally satisfactory but with significant localised problems PRINCIPAL VALNERABILITY: Plant growth TREND: Declining  OWNER TIME: Private CONTACT: Principal Heritage at Risk Adviser OT 17 975 0700  STEENAME: Two pillow mounds and a small area of tin streamwork 510m south west of Ditsworthy Warren Houforming part of Willings Walls Warren, Shaugh Prior, South Hams  DESIGNATION: Scheduled Monument (No.1014467) CONDITION: Generally satisfactory but with significant localised problems PRINCIPAL WALNERABILITY: Plant growth TREND: Declining  OWNER TIME: Two pillow mounds and a small area of tin streamwork Earthworks of Ditsworthy Warren Houforming part of Willings Walls Warren, Shaugh Prior, South Hams  DESIGNATION: Scheduled Monument (No.1014467) CONDITION: Generally satisfactory but with significant localised problems Private CONTACT: Principal Heritage at Risk Adviser OT 17 975 0700  STEENAME: Two pillow mounds and a small area of tin streamwork earthworks 770m north of Blackaton Cross, forming part of Trowlesworthy Warren, Shaugh Prior, South Hams  DESIGNATION: Scheduled Monument (No.1014663) CONDITION: Generally satisfactory	SITE NAME:	Stone hut circle north of Hentor Brook, Shaugh Prior, South Hams			
Plant growth private contact Principal Heritage at Risk Adviser 0117 975 0700  Stone hut circle settlement 600m ENE of Great Trowlesworthy Tor, Shaugh Prior, South Hams Contact Principal Heritage at Risk Adviser 0117 975 0700  Scheduled Monument (No.1018356) contact Principal Legislate Cory but, with significant localised problems Declining Private Contact Principal Heritage at Risk Adviser 0117 975 0700  Three pillow mounds and a linear gully 200m north of Great Trowlesworthy Tor forming part of Trowlesworthy Warren, Shaugh Prior, South Hams Contact Private P	DESIGNATION:	Scheduled Monument (No.1012083)	CONDITION:	· · · · · · · · · · · · · · · · · · ·	
Stone hut circle settlement 600m ENE of Great Trowlesworthy Tor, Shaugh Prior, South Hams  Scheduled Monument (No.1018356)  CERETARY  Scheduled Monument (No.1018356)  CERETARY  Principal Heritage at Risk Adviser  Dut with significant localised problems  Principal Heritage at Risk Adviser  Declining  Principal Heritage at Risk Adviser  Declining  Principal Heritage at Risk Adviser  OHTE OFFICE CHIRCH  Principal Heritage	PRINCIPAL VULNERABILITY:	Plant growth	TREND:	· ·	
Scheduled Monument (No.1018356) CONDININI Generally satisfactory but with significant localised problems conversions. Plant growth TREND Declining Private CONVERT TO Forming part of Trowlesworthy Warren, Shaugh Prior, South Hams Scheduled Monument (No.1014481) CONDININI Generally satisfactory but with significant localised problems Private CONVERT TO Forming part of Trowlesworthy Warren, Shaugh Prior, South Hams Declining Private CONVERT TO Private CONVERT TO Forming part of Trowlesworthy Warren House forming part of Willings Walls Warren Shaugh Prior, South Hams Declining Private CONDON Generally satisfactory but with significant localised problems forming part of Willings Walls Warren, Shaugh Prior, South Hams CONDON Generally satisfactory but with significant localised problems forming part of Trowlesworthy Warren, Shaugh Prior, South Hams CONDON Generally satisfactory but with significant localised problems Private CONDON Generally satisfactory but with significant localised problems Declining Private CONDON Generally satisfactory but with significant localised problems Private CONDON Generally satisfactory but with significant localised problems Private CONDON Generally satisfactory but with significant localised problems Private CONDON Generally satisfactory but with minor localised problems Private CONDON Generally satisfactory but with minor localised problems Private CO	OWNER TYPE:	-	CONTACT:	Principal Heritage at Risk Adviser	
Dut, with significant localised problems processor to the processor of the	SITE NAME:	Stone hut circle settlement 600m ENE of C	Great Trowleswort	chy Tor, Shaugh Prior, South Hams	
Private CONTACT: Principal Heritage at Risk Adviser 0117 975 0700  Three pillow mounds and a linear gully 200m north of Great Trowlesworthy Tor forming part of Trowlesworthy Warren, Shaugh Prior, South Hams  DESCRIPTION  Scheduled Monument (No.1014481)  SCHEANSE: Two pillow mounds 640m ENE of Trowlesworthy Warren House forming part of Willings Walls Warren, Shaugh Prior, South Hams  DESCRIPTION WILLIAMS AUTHOR TO CONTACT: Principal Heritage at Risk Adviser 0117 975 0700  WILLIAMS TWO Pillow mounds and a small area of tin streamwork S10m south west of Ditsworthy Warren House forming part of Willings Walls Warren, Shaugh Prior, South Hams  DESCRIPTION Scheduled Monument (No.1014467) CONDITION Generally satisfactory but with significant localised problems forming part of Trowlesworthy Warren, Shaugh Prior, South Hams  DESCRIPTION Scheduled Monument (No.1014663) CONDITION Generally satisfactory but with significant localised problems forming part of Trowlesworthy Warren, Shaugh Prior, South Hams  DESCRIPTION Scheduled Monument (No.1014663) CONDITION Generally satisfactory but with significant localised problems forming part of Trowlesworthy Warren, Shaugh Prior, South Hams  DESCRIPTION Scheduled Monument (No.1014663) CONDITION Generally satisfactory but with significant localised problems forming part of Trowlesworthy Warren, Shaugh Prior, South Hams  DESCRIPTION Scheduled Monument (No.1018357) CONDITION Generally satisfactory but with minor localised problems  Princ	DESIGNATION:	Scheduled Monument (No.1018356)	CONDITION:	Generally satisfactory but with significant localised problems	
Three pillow mounds and a linear gully 200m north of Great Trowlesworthy Tor forming part of Trowlesworthy Warren, Shaugh Prior, South Hams  DESIGNATION Scheduled Monument (No.1014481)  Scheduled Monument (No.1014481)  Pant growth  TIRED Declining  Private  Declining  Private  Two pillow mounds 640m ENE of Trowlesworthy Warren House forming part of Trowlesworthy Warren House forming part of Trowlesworthy Warren Shaugh Prior, South Hams  DECIDINATE  Two pillow mounds 640m ENE of Trowlesworthy Warren House forming part of Willings Walls Warren, Shaugh Prior, South Hams  DECIDINATE  Two pillow mounds and a small area of tin streamwork S10m south west of Ditsworthy Warren House forming part of Willings Walls Warren, Shaugh Prior, South Hams  DECIDINATE  Two pillow mounds and a small area of tin streamwork S10m south west of Ditsworthy Warren House forming part of Willings Walls Warren, Shaugh Prior, South Hams  DECIDINATE  Two pillow mounds and a small area of tin streamwork earthworks 70m north of Blackaton Cross, forming part of Trowlesworthy Warren, Shaugh Prior, South Hams  DECIDINATE  Two pillow mounds and a small area of tin streamwork earthworks 770m north of Blackaton Cross, forming part of Trowlesworthy Warren, Shaugh Prior, South Hams  DECIDINATE  Two pillow mounds and a small area of tin streamwork earthworks 770m north of Blackaton Cross, forming part of Trowlesworthy Warren, Shaugh Prior, South Hams  DECIDINATE  Two pillow mounds and a small area of tin streamwork earthworks 770m north of Blackaton Cross, forming part of Trowlesworthy Warren, Shaugh Prior, South Hams  DECIDINATE P	PRINCIPAL VULNERABILITY:	Plant growth	TREND:	Declining	
FRENCH LAURINAMETAL  TWO pillow mounds and a small area of tin streamwork 510m south west of Ditsworthy Warren Housesonander  Scheduled Monument (No.1014467)  Private  Two pillow mounds 640m ENE of Trowlesworthy Warren House forming part of Willings Walls Warren, Shaugh Prior, South Hams  DESIGNATION  Scheduled Monument (No.1014467)  DESIGNATION  Scheduled Monument (No.1014663)  DESIGNATION  SCHEDULA WARRABIUTY  Plant growth  TREND  DESIGNATION  SCHEDULA WARRABIUTY  Plant growth  TREND  DESIGNATION  SCHEDULA WARRABI	OWNER TYPE:	Private	CONTACT:		
Dut with significant localised problems Described Valuerrability:  Plant growth Private  Two pillow mounds 640m ENE of Trowlesworthy Warren House forming part of Trowlesworthy Washington: Described Monument (No.1015747) Described Monument (No.1014467) Described Monument (No.1014663) De	SITE NAME:				
Private CONTACT: Principal Heritage at Risk Adviser 0117 975 0700  Two pillow mounds 640m ENE of Trowlesworthy Warren House forming part of Trowlesworthy Wa Shaugh Prior, South Hams  DESIGNATION: Scheduled Monument (No.1015747) CONDITION: Generally satisfactory but with significant localised problems  PRENCIPAL VALLARMABILITY: Plant growth TREND: Declining  Private CONTACT: Principal Heritage at Risk Adviser 0117 975 0700  Two pillow mounds and a small area of tin streamwork 510m south west of Ditsworthy Warren House forming part of Willings Walls Warren, Shaugh Prior, South Hams  DESIGNATION: Scheduled Monument (No.1014467) CONDITION: Generally satisfactory but with significant localised problems Principal Heritage at Risk Adviser 0117 975 0700  Two pillow mounds and a small area of tin streamwork earthworks 770m north of Blackaton Cross, forming part of Trowlesworthy Warren, Shaugh Prior, South Hams  DESIGNATION: Trend: Principal Heritage at Risk Adviser 0117 975 0700  Two pillow mounds and a small area of tin streamwork earthworks 770m north of Blackaton Cross, forming part of Trowlesworthy Warren, Shaugh Prior, South Hams  DESIGNATION: Scheduled Monument (No.1014663) CONDITION: Generally satisfactory but with significant localised problems  PRENCIPAL VALNEMBRITY: Plant growth Trend: CONTACT: Principal Heritage at Risk Adviser 0117 975 0700  Two round cairns 600m ENE of Great Trowlesworthy Tor, Shaugh Prior, South Hams  DESIGNATION: Scheduled Monument (No.1018357) CONDITION: Generally satisfactory but with minor localised problems  DESIGNATION: Scheduled Monument (No.1018357) CONDITION: Generally satisfactory but with minor localised problems  DESIGNATION: Principal Heritage at Risk Adviser  DEClining  DEVICE Private CONTACT: Principal Heritage at Risk Adviser	DESIGNATION:	Scheduled Monument (No.1014481)	CONDITION:	Generally satisfactory but with significant localised problems	
Two pillow mounds 640m ENE of Trowlesworthy Warren House forming part of Trowlesworthy Warren House forming part of Trowlesworthy Warren House forming part of Trowlesworthy Warren Shaugh Prior, South Hams  Scheduled Monument (No.1015747)  CONDITION  Generally satisfactory but with significant localised problems  Plant growth  TREND  Declining  Private  CONTACT:  Principal Heritage at Risk Adviser  0117 975 0700  Two pillow mounds and a small area of tin streamwork 510m south west of Ditsworthy Warren House forming part of Willings Walls Warren, Shaugh Prior, South west of Ditsworthy Warren House forming part of Willings Walls Warren, Shaugh Prior, South Hams  Scheduled Monument (No.1014467)  CONDITION  Generally satisfactory but with significant localised problems  Private  Private  CONTACT:  Principal Heritage at Risk Adviser  0117 975 0700  Two pillow mounds and a small area of tin streamwork earthworks 770m north of Blackaton Cross, forming part of Trowlesworthy Warren, Shaugh Prior, South Hams  Declining  Private  Two pillow mounds and a small area of tin streamwork earthworks 770m north of Blackaton Cross, forming part of Trowlesworthy Warren, Shaugh Prior, South Hams  Scheduled Monument (No.1014663)  CONDITION  Generally satisfactory but with significant localised problems  PRINCIPAL VALUERABELITY:  Private  Two round cairns 600m ENE of Great Trowlesworthy Tor, Shaugh Prior, South Hams  Designation  Scheduled Monument (No.1018357)  CONDITION  Generally satisfactory but with minion coalised problems  PRINCIPAL VALUERABELITY:  Private  Private  CONTACT:  Principal Heritage at Risk Adviser	PRINCIPAL VULNERABILITY:	Plant growth	TREND:		
Shaugh Prior, South Hams  Scheduled Monument (No.1015747) CONDITION: Generally satisfactory but with significant localised problems  PRINCIPAL VULNERABULTY: Plant growth TREND: Declining  OWNERTHPE Private CONTACT: Principal Heritage at Risk Adviser  O117 975 0700  STEINAME: Two pillow mounds and a small area of tin streamwork 510m south west of Ditsworthy Warren Houforming part of Willings Walls Warren, Shaugh Prior, South Hams  DESIGNATION: Scheduled Monument (No.1014467) CONDITION: Generally satisfactory but with significant localised problems  PRINCIPAL VULNERABULTY: Plant growth TREND: Declining  OWNERTHPE Private CONTACT: Principal Heritage at Risk Adviser  O117 975 0700  STEINAME: Two pillow mounds and a small area of tin streamwork earthworks 770m north of Blackaton Cross, forming part of Trowlesworthy Warren, Shaugh Prior, South Hams  DESIGNATION: Scheduled Monument (No.1014663) CONDITION: Generally satisfactory but with significant localised problems  PRINCIPAL VULNERABULTY: Plant growth TREND: Declining  OWNERTHPE Private CONTACT: Principal Heritage at Risk Adviser  O117 975 0700  STEINAME: Two round cairns 600m ENE of Great Trowlesworthy Tor, Shaugh Prior, South Hams  DESIGNATION: Scheduled Monument (No.1018357) CONDITION: Generally satisfactory but with minor localised problems  DESIGNATION: Scheduled Monument (No.1018357) CONDITION: Generally satisfactory but with minor localised problems  DESIGNATION: Scheduled Monument (No.1018357) CONDITION: Generally satisfactory but with minor localised problems  DESIGNATION: Principal Heritage at Risk Adviser  OHADITION: Principal Heritage at Risk Adviser  OHADITION: Principal Heritage at Risk Adviser	OWNER TYPE:	Private	CONTACT:		
Dut with significant localised problems PRINCEPALVULNERABILITY: Plant growth Private P	SITE NAME:				
Private  CONTACT: Principal Heritage at Risk Adviser 0117 975 0700  STEENAME: Two pillow mounds and a small area of tin streamwork 510m south west of Ditsworthy Warren Hourstorning part of Willings Walls Warren, Shaugh Prior, South Hams  DESIGNATION: Scheduled Monument (No.1014467) CONDITION: Generally satisfactory but with significant localised problems  PRINCIPAL VULNERABILITY: Plant growth TREND: Declining  OWNER TYPE Private CONTACT: Principal Heritage at Risk Adviser  0117 975 0700  STEENAME: Two pillow mounds and a small area of tin streamwork earthworks 770m north of Blackaton Cross, forming part of Trowlesworthy Warren, Shaugh Prior, South Hams  DESIGNATION: Scheduled Monument (No.1014663) CONDITION: Generally satisfactory but with significant localised problems  PRINCIPAL VULNERABILITY: Plant growth TREND: Declining  DESIGNATION: Scheduled Monument (No.1018357) CONDITION: Generally satisfactory but with minor localised problems  DESIGNATION: Scheduled Monument (No.1018357)  CONDITION: Generally satisfactory but with minor localised problems  DESIGNATION: Scheduled Monument (No.1018357)  PRINCIPAL VULNERABILITY: Declining  DESIGNATION: Principal Heritage at Risk Adviser  OWNERTYPE: Plant growth TREND: Declining  OWNERTYPE: Private CONTACT: Principal Heritage at Risk Adviser	DESIGNATION:	Scheduled Monument (No.1015747)	CONDITION:	Generally satisfactory but with significant localised problems	
Two pillow mounds and a small area of tin streamwork 510m south west of Ditsworthy Warren Hounds and a small area of tin streamwork 510m south west of Ditsworthy Warren Hounds and a small area of tin streamwork 510m south west of Ditsworthy Warren Hounds and a small area of tin streamwork at the special satisfactory but with significant localised problems Declining  Principal Heritage at Risk Adviser O117 975 0700  STIE NAME  Two pillow mounds and a small area of tin streamwork earthworks 770m north of Blackaton Cross, forming part of Trowlesworthy Warren, Shaugh Prior, South Hams  DESIGNATION:  Scheduled Monument (No.1014663)  CONDITION:  Generally satisfactory but with significant localised problems  PRINCIPAL VULNERABILITY:  Plant growth  TREND:  Declining  OWNERTYPE  Two round cairns 600m ENE of Great Trowlesworthy Tor, Shaugh Prior, South Hams  DESIGNATION:  Scheduled Monument (No.1018357)  CONDITION:  Generally satisfactory but with minor localised problems  PRINCIPAL VULNERABILITY:  Plant growth  TREND:  Declining  OWNERTYPE  Private  ONTACT:  Principal Heritage at Risk Adviser  OTHER DECLINING  Declining  OWNERTYPE  Private  ONTACT:  Principal Heritage at Risk Adviser	PRINCIPAL VULNERABILITY:	Plant growth	TREND:	Declining	
forming part of Willings Walls Warren, Shaugh Prior, South Hams  DESIGNATION:  Scheduled Monument (No.1014467)  Scheduled Monument (No.1014467)  CONDITION:  Generally satisfactory but with significant localised problems  PRINCIPAL VULNERABILITY:  Plant growth  TREND:  Declining  OWNER TYPE  Private  Two pillow mounds and a small area of tin streamwork earthworks 770m north of Blackaton Cross, forming part of Trowlesworthy Warren, Shaugh Prior, South Hams  DESIGNATION:  Scheduled Monument (No.1014663)  CONDITION:  Generally satisfactory but with significant localised problems  PRINCIPAL VULNERABILITY:  Plant growth  TREND:  Declining  OWNER TYPE:  Two round cairns 600m ENE of Great Trowlesworthy Tor, Shaugh Prior, South Hams  DESIGNATION:  Scheduled Monument (No.1018357)  CONDITION:  Generally satisfactory but with minor localised problems  PRINCIPAL VULNERABILITY:  Plant growth  TREND:  Declining  OWNER TYPE:  Two round cairns 600m ENE of Great Trowlesworthy Tor, Shaugh Prior, South Hams  DESIGNATION:  Scheduled Monument (No.1018357)  CONDITION:  Generally satisfactory but with minor localised problems  PRINCIPAL VULNERABILITY:  Plant growth  TREND:  Declining  OWNER TYPE:  Principal Heritage at Risk Adviser	OWNER TYPE:	Private	CONTACT:		
Designation:  Principal Vulnerability: Plant growth Private Private Private Private  Two pillow mounds and a small area of tin streamwork earthworks 770m north of Blackaton Cross, forming part of Trowlesworthy Warren, Shaugh Prior, South Hams  Designation: Designation: Designation: Designation: Private Plant growth Designation: Private Private  Two round cairns 600m ENE of Great Trowlesworthy Tor, Shaugh Prior, South Hams  Designation: Designation: Declining OWNERTYPE: Two round cairns 600m ENE of Great Trowlesworthy Tor, Shaugh Prior, South Hams  Designation: Designation: Declining OWNERTYPE: Declining OWNERTYPE: Two round cairns 600m ENE of Great Trowlesworthy Tor, Shaugh Prior, South Hams  Designation: Designation: Designation: Designation: Designation: Declining OWNERTYPE: Plant growth TREND: Declining OWNERTYPE: Private Private Declining OWNERTYPE: Private Private Declining OWNERTYPE: Private Private Private Private Private Private Principal Heritage at Risk Adviser	SITE NAME:				
OWNERTYPE Private CONTACT: Principal Heritage at Risk Adviser 0117 975 0700  Two pillow mounds and a small area of tin streamwork earthworks 770m north of Blackaton Cross, forming part of Trowlesworthy Warren, Shaugh Prior, South Hams  DESIGNATION: Scheduled Monument (No.1014663) CONDITION: Generally satisfactory but with significant localised problems  PRINCIPAL VULNERABILITY: Plant growth TREND: Declining  OWNER TYPE: Private CONTACT: Principal Heritage at Risk Adviser 0117 975 0700  SITE NAME: Two round cairns 600m ENE of Great Trowlesworthy Tor, Shaugh Prior, South Hams  DESIGNATION: Scheduled Monument (No.1018357) CONDITION: Generally satisfactory but with minor localised problems  PRINCIPAL VULNERABILITY: Plant growth TREND: Declining  OWNER TYPE: Private CONTACT: Principal Heritage at Risk Adviser	DESIGNATION:	Scheduled Monument (No.1014467)	CONDITION:	Generally satisfactory but with significant localised problems	
Two pillow mounds and a small area of tin streamwork earthworks 770m north of Blackaton Cross, forming part of Trowlesworthy Warren, Shaugh Prior, South Hams  DESIGNATION: Scheduled Monument (No.1014663) CONDITION: Generally satisfactory but with significant localised problems  PRINCIPAL VULNERABILITY: Plant growth TREND: Declining  OWNER TYPE Private CONTACT: Principal Heritage at Risk Adviser  0117 975 0700  Two round cairns 600m ENE of Great Trowlesworthy Tor, Shaugh Prior, South Hams  DESIGNATION: Scheduled Monument (No.1018357) CONDITION: Generally satisfactory but with minor localised problems  PRINCIPAL VULNERABILITY: Plant growth TREND: Declining  OWNER TYPE Private CONTACT: Principal Heritage at Risk Adviser	PRINCIPAL VULNERABILITY:	Plant growth	TREND:	0	
forming part of Trowlesworthy Warren, Shaugh Prior, South Hams  DESIGNATION:  Scheduled Monument (No.1014663)  Scheduled Monument (No.1014663)  PRINCIPAL VULNERABILITY:  Plant growth  Private  Private  Two round cairns 600m ENE of Great Trowlesworthy Tor, Shaugh Prior, South Hams  DESIGNATION:  Scheduled Monument (No.1018357)  Scheduled Monument (No.1018357)  CONDITION:  Generally satisfactory but with minor localised problems  PRINCIPAL VULNERABILITY:  Plant growth  TREND:  Declining  OWNER TYPE:  Private  Private  Principal Heritage at Risk Adviser	OWNER TYPE:	Private	CONTACT:	. 0	
but with significant localised problems PRINCIPAL VULNERABILITY: Plant growth TREND: Declining OWNERTYPE: Private CONTACT: Principal Heritage at Risk Adviser 0117 975 0700  Two round cairns 600m ENE of Great Trowlesworthy Tor, Shaugh Prior, South Hams DESIGNATION: Scheduled Monument (No.1018357) CONDITION: Generally satisfactory but with minor localised problems PRINCIPAL VULNERABILITY: Plant growth TREND: Declining OWNER TYPE: Private CONTACT: Principal Heritage at Risk Adviser	SITE NAME:				
Private  CONTACT: Principal Heritage at Risk Adviser 0117 975 0700  Two round cairns 600m ENE of Great Trowlesworthy Tor, Shaugh Prior, South Hams  DESIGNATION: Scheduled Monument (No.1018357)  CONDITION: Generally satisfactory but with minor localised problems  PRINCIPAL VULNERABILITY: Plant growth  TREND: Declining  OWNER TYPE: Private  CONTACT: Principal Heritage at Risk Adviser	DESIGNATION:	Scheduled Monument (No.1014663)	CONDITION:	Generally satisfactory but with significant localised problems	
Two round cairns 600m ENE of Great Trowlesworthy Tor, Shaugh Prior, South Hams  DESIGNATION: Scheduled Monument (No.1018357) CONDITION: Generally satisfactory but with minor localised problems  DERINCIPAL VULNERABILITY: Plant growth TREND: Declining  DOWNER TYPE: Private CONTACT: Principal Heritage at Risk Adviser	PRINCIPAL VULNERABILITY:	Plant growth	TREND:		
DESIGNATION:  Scheduled Monument (No.1018357)  CONDITION:  Generally satisfactory but with minor localised problems  PRINCIPAL VULNERABILITY:  Plant growth  TREND:  Declining  OWNER TYPE:  Private  CONTACT:  Principal Heritage at Risk Adviser	OWNER TYPE:	Private	CONTACT:	,	
but with minor localised problems PRINCIPAL VULNERABILITY: Plant growth TREND: Declining OWNER TYPE: CONTACT: Principal Heritage at Risk Adviser	SITE NAME:	Two round cairns 600m ENE of Great Trov	vlesworthy Tor, Sh	augh Prior, South Hams	
OWNERTYPE: Private CONTACT: Principal Heritage at Risk Adviser	DESIGNATION:	, ,	CONDITION:		
· · · ·	PRINCIPAL VULNERABILITY:	-	TREND:	0	
	OWNER TYPE:	Private	CONTACT:		

- A Immediate risk of further rapid deterioration or loss of fabric; no solution agreed.

  B Immediate risk of further rapid deterioration or loss of fabric; solution agreed but not yet implemented.
- C Slow decay; no solution agreed.
- D Slow decay; solution agreed but not yet implemented.
- E Under repair or in fair to good repair, but no user identified; or under threat of vacancy with no obvious new user (applicable only to buildings capable of beneficial use).
- F Repair scheme in progress and (where applicable) end use or user identified; functionally redundant buildings with new use agreed but not yet implemented.

# ABBREVIATIONS

SITE NAME:	Two stone hut circles and an enclosure 680 Shaugh Prior, South Hams	Om ENE of Trowle	sworthy Warren House,	
DESIGNATION:	Scheduled Monument (No.1014615)	CONDITION:	Generally satisfactory	
			but with significant localised problems	
PRINCIPAL VULNERABILITY:	Plant growth	TREND:	Declining	
OWNER TYPE:	Private	CONTACT:	Principal Heritage at Risk Adviser 0117 975 0700	
SITE NAME:	Two stone hut circles north of Spanish Lak	e, Lee Moor, Shauş	gh Prior, South Hams	
designation:	Scheduled Monument (No.1013058)	CONDITION:	Generally satisfactory	
	Pi .		but with significant localised problems	
PRINCIPAL VULNERABILITY:	Plant growth	TREND:	Declining	
OWNER TYPE:	Private	CONTACT:	Principal Heritage at Risk Adviser 0117 975 0700	
SITE NAME:	Unenclosed stone hut circle settlement on the western edge of Lee Moor, Shaugh Prior, South			
DESIGNATION:	Scheduled Monument (No.1012116)	CONDITION:	Generally satisfactory	
			but with minor localised problems	
PRINCIPAL VULNERABILITY:	Plant growth	TREND:	Declining	
OWNER TYPE:	Private	CONTACT:	Principal Heritage at Risk Adviser 0117 975 0700	
SITE NAME:	Vermin trap 350m south west of Great Tro Shaugh Prior, South Hams	wlesworthy Tor fo	orming part of Trowlesworthy Warren,	
DESIGNATION:	Scheduled Monument (No.1014475)	CONDITION:	Generally unsatisfactory	
			with major localised problems	
PRINCIPAL VULNERABILITY:	Plant growth	TREND:	Declining	
OWNER TYPE:	Private	CONTACT:	Principal Heritage at Risk Adviser 0117 975 0700	
SITE NAME:	Vermin trap 520m SSW of Trowlesworthy Shaugh Prior, South Hams	Warren House for	ming part of Trowlesworthy Warren,	
DESIGNATION:	Scheduled Monument (No.1014466)	CONDITION:	Generally satisfactory	
DESIGNATION:	Scheduled Fibriditient (140.1014400)	CONDITION:	but with significant localised problems	
PRINCIPAL VULNERABILITY:	Plant growth	TREND:	Declining	
OWNER TYPE:	Private	CONTACT:	Principal Heritage at Risk Adviser	
SVVINLIX I II L.	Tivate	CONTACT.	0117 975 0700	
SITE NAME:	Vermin trap 700m ENE of Trowlesworthy \ Shaugh Prior, South Hams	Warren House, for	ming part of Trowlesworthy Warren,	
DESIGNATION:	Scheduled Monument (No.1014612)	CONDITION:	Generally unsatisfactory	
	(		with major localised problems	
PRINCIPAL VULNERABILITY:	Plant growth	TREND:	Declining	
OWNER TYPE:	Private	CONTACT:	Principal Heritage at Risk Adviser	
			0117 975 0700	
SITE NAME:	Vermin trap 730m ENE of Trowlesworthy \ Shaugh Prior, South Hams	Warren House, for	rming part of Trowlesworthy Warren,	
DESIGNATION:	Scheduled Monument (No.1014613)	CONDITION:	Generally satisfactory but with significant localised problems	
PRINCIPAL VULNERABILITY:	Plant growth	TREND:	Declining	
OWNER TYPE:	Private	CONTACT:	Principal Heritage at Risk Adviser	
			0117 975 0700	

- A Immediate risk of further rapid deterioration or loss of fabric; no solution agreed.

  B Immediate risk of further rapid deterioration or loss of fabric; solution agreed but not yet implemented.
- C Slow decay; no solution agreed.
- D Slow decay; solution agreed but not yet implemented.
- E Under repair or in fair to good repair, but no user identified; or under threat of vacancy with no obvious new user (applicable only to buildings capable of beneficial use).
- F Repair scheme in progress and (where applicable) end use or user identified; functionally redundant buildings with new use agreed but not yet implemented.

#### ABBREVIATIONS

SITE NAME:	Vermin trap 800m south east of Trowleswo Shaugh Prior, South Hams	orthy Warren Hou	se forming part of Trowlesworthy Warre
DESIGNATION:	Scheduled Monument (No.1014464)	CONDITION:	Generally unsatisfactory
			with major localised problems
PRINCIPAL VULNERABILITY:	Plant growth	TREND:	Declining
OWNER TYPE:	Private	CONTACT:	Principal Heritage at Risk Adviser 0117 975 0700
SITE NAME:	Agglomerated enclosure with hut circles ar Sheepstor, West Devon	nd later farmstead	at Whittenknowles Rocks,
DESIGNATION:	Scheduled Monument (No.1010650)	CONDITION:	Generally unsatisfactory with major localised problems
PRINCIPAL VULNERABILITY:	Plant growth	TREND:	Declining
OWNER TYPE:	Private	CONTACT:	Principal Heritage at Risk Adviser 0117 975 0700
SITE NAME:	Cairn east of Scout Hut, Sheepstor, West Devon		
DESIGNATION:	Scheduled Monument (No.1011993)	CONDITION:	Generally satisfactory but with significant localised problems
PRINCIPAL VULNERABILITY:	Plant growth	TREND:	Stable
OWNER TYPE:	Private	CONTACT:	Principal Heritage at Risk Adviser 0117 975 0700
SITE NAME:	Cairn south west of Lower Hartor Tor, She	epstor,West Devo	on
DESIGNATION:	Scheduled Monument (No.1012293)	CONDITION:	Generally satisfactory but with significant localised problems
PRINCIPAL VULNERABILITY:	Plant growth	TREND:	Stable
OWNER TYPE:	Private	CONTACT:	Principal Heritage at Risk Adviser 0117 975 0700
SITE NAME:	Cairn with a cist north of Drizzlecombe st	one alignments, Sh	neepstor, West Devon
DESIGNATION:	Scheduled Monument (No.1010654)	CONDITION:	Generally satisfactory but with significant localised problems
PRINCIPAL VULNERABILITY:	Plant growth	TREND:	Declining
OWNER TYPE:	Private	CONTACT:	Principal Heritage at Risk Adviser 0117 975 0700
SITE NAME:	Cairn with cist north of Gutter Tor, Sheeps	tor,West Devon	
DESIGNATION:	Scheduled Monument (No.1012473)	CONDITION:	Generally unsatisfactory with major localised problems
PRINCIPAL VULNERABILITY:	Plant growth	TREND:	Declining
OWNER TYPE:	Private	CONTACT:	Principal Heritage at Risk Adviser 0117 975 0700
SITE NAME:	Enclosed stone hut settlement south west	of Gutter Tor, She	epstor, West Devon
DESIGNATION:	Scheduled Monument (No.1012251)	CONDITION:	Generally satisfactory but with significant localised problems
PRINCIPAL VULNERABILITY:	Plant growth	TREND:	Declining
OWNER TYPE:	Private	CONTACT:	Principal Heritage at Risk Adviser 0117 975 0700

- A Immediate risk of further rapid deterioration or loss of fabric; no solution agreed.

  B Immediate risk of further rapid deterioration or loss of fabric; solution agreed but not yet implemented.
- C Slow decay; no solution agreed.
- D Slow decay; solution agreed but not yet implemented.
- E Under repair or in fair to good repair, but no user identified; or under threat of vacancy with no obvious new user (applicable only to buildings capable of beneficial use).
- F Repair scheme in progress and (where applicable) end use or user identified; functionally redundant buildings with new use agreed but not yet implemented.

SITE NAME:	Enclosure north west of Gutter Tor, Sheepstor, West Devon			
DESIGNATION:	Scheduled Monument (No.1012032)	CONDITION:	Generally satisfactory but with significant localised problems	
PRINCIPAL VULNERABILITY: OWNER TYPE:	Plant growth Private	TREND: CONTACT:	Declining Principal Heritage at Risk Adviser 0117 975 0700	
SITE NAME:	Enclosure with hut circles on Eastern Tor, S	heepstor,West Do	evon	
DESIGNATION:	Scheduled Monument (No.1010652)	CONDITION:	Generally unsatisfactory with major localised problems	
PRINCIPAL VULNERABILITY:	Plant growth	TREND:	Declining	
OWNER TYPE:	Private	CONTACT:	Principal Heritage at Risk Adviser 0117 975 0700	
SITE NAME:	Enclosure with hut circles south east of Eastern Tor, Sheepstor, West Devon			
DESIGNATION:	Scheduled Monument (No.1010651)	CONDITION:	Generally unsatisfactory with major localised problems	
PRINCIPAL VULNERABILITY:	Plant growth	TREND:	Declining	
OWNER TYPE:	Private	CONTACT:	Principal Heritage at Risk Adviser 0117 975 0700	
SITE NAME:	Part of Eylesbarrow Reave, Sheepstor, West	: Devon		
DESIGNATION:	Scheduled Monument (No.1011958)	CONDITION:	Generally satisfactory but with significant localised problems	
PRINCIPAL VULNERABILITY:	Plant growth	TREND:	Declining	
OWNER TYPE:	Private	CONTACT:	Principal Heritage at Risk Adviser 0117 975 0700	
SITE NAME:	Part of Eylesbarrow watershed reave, Shee	pstor,West Devor		
DESIGNATION:	Scheduled Monument (No.1010669)	CONDITION:	Generally satisfactory but with significant localised problems	
PRINCIPAL VULNERABILITY:	Plant growth	TREND:	Declining	
OWNER TYPE:	Private	CONTACT:	Principal Heritage at Risk Adviser 0117 975 0700	
	Pillow mound 180m west of Legis Tor forming part of Legistor Warren, Sheepstor, West Devon			
SITE NAME:	Pillow mound 180m west of Legis Tor form	ing part of Legisto	or Warren, Sheepstor, West Devon	
	Pillow mound 180m west of Legis Tor form Scheduled Monument (No.1008714)	ing part of Legisto	Generally unsatisfactory with major localised problems	
designation:			Generally unsatisfactory	
DESIGNATION: PRINCIPAL VULNERABILITY:	Scheduled Monument (No.1008714)	CONDITION:	Generally unsatisfactory with major localised problems	
DESIGNATION: PRINCIPAL VULNERABILITY: OWNER TYPE:	Scheduled Monument (No.1008714)  Plant growth	CONDITION: TREND: CONTACT:	Generally unsatisfactory with major localised problems Stable Principal Heritage at Risk Adviser 0117 975 0700	
SITE NAME:  DESIGNATION:  PRINCIPAL VULNERABILITY:  OWNER TYPE:  SITE NAME:  DESIGNATION:	Scheduled Monument (No.1008714)  Plant growth  Private	CONDITION: TREND: CONTACT:	Generally unsatisfactory with major localised problems Stable Principal Heritage at Risk Adviser 0117 975 0700	
DESIGNATION:  PRINCIPAL VULNERABILITY:  OWNER TYPE:  SITE NAME:	Scheduled Monument (No.1008714)  Plant growth  Private  Pillow mound 220m south west of Legis To	CONDITION:  TREND:  CONTACT:  r forming part of	Generally unsatisfactory with major localised problems Stable Principal Heritage at Risk Adviser 0117 975 0700  Legistor Warren, Sheepstor, West Devor	

- A Immediate risk of further rapid deterioration or loss of fabric; no solution agreed.

  B Immediate risk of further rapid deterioration or loss of fabric; solution agreed but not yet implemented.
- C Slow decay; no solution agreed.
- D Slow decay; solution agreed but not yet implemented.
- E Under repair or in fair to good repair, but no user identified; or under threat of vacancy with no obvious new user (applicable only to buildings capable of beneficial use).
- F Repair scheme in progress and (where applicable) end use or user identified; functionally redundant buildings with new use agreed but not yet implemented.

# ABBREVIATIONS

Debtaining  Plant growth  Private  Round cairn east of Whittenknowles Rocks, 960m ENE of Gutter Tor, Sheepstor, West Devon  Private  Round cairn east of Whittenknowles Rocks, 960m ENE of Gutter Tor, Sheepstor, West Devon  Private  Privat	SITE NAME:	Pillow mound 40m east of Legis Tor forming	g part of Legistor	Warren, Sheepstor, West Devon	
Private Private course.  Private Prehistoric enclosed settlement 950m north east of Ditsworthy Warren House, Sheepstor, West Devo Bascausman.  Scheduled Monument (No.1021058) CENSTIAN Generally satisfactory but with significant localised problems. Plant growth The COHTROL Private COHTR	DESIGNATION:	Scheduled Monument (No.1008715)	CONDITION:	·	
O117 975 0700  Prehistoric enclosed settlement 950m north east of Ditsworthy Warren House, Sheepstor, West Devo DESIGNATION  Scheduled Monument (No.1021058)  DESIGNATION  Scheduled Monument (No.1021058)  DESIGNATION  Private  Decling  Decling  Decling  Decling  Private  Decling  Private  Decling  De	PRINCIPAL VULNERABILITY:	Plant growth	TREND:	Declining	
Scheduled Monument (No.1021058)  CONDITION  Generally satisfactory but with significant localised problems Declining Private  Pri	OWNER TYPE:	Private	CONTACT:		
Declining OWNERTINE Phate Private Priv	SITE NAME:	Prehistoric enclosed settlement 950m nort	h east of Ditswor	thy Warren House, Sheepstor, West Devo	
Private CONTACT: Principal Heritage at Risk Adviser 0117 975 0700  Presistoric settlement, three round cairns and a post-medieval rabbit warren at Legis Tor, Sheepstor, West Devon  Scheduled Monument (No.1019876) CONDACTOR With major localised problems  Private CONTACT: Principal Heritage at Risk Adviser 0117 975 0700  Private CONTACT: Principal Heritage at Risk Adviser 0117 975 0700  Private CONTACT: Principal Heritage at Risk Adviser 0117 975 0700  Private CONTACT: Principal Heritage at Risk Adviser 0117 975 0700  Private CONTACT: Principal Heritage at Risk Adviser 0117 975 0700  Private CONTACT: Principal Heritage at Risk Adviser 0117 975 0700  Private CONTACT: Principal Heritage at Risk Adviser 0117 975 0700  Private CONTACT: Principal Heritage at Risk Adviser 0117 975 0700  Private CONTACT: Principal Heritage at Risk Adviser 0117 975 0700  Private CONTACT: Principal Heritage at Risk Adviser 0117 975 0700  Private CONTACT: Principal Heritage at Risk Adviser 0117 975 0700  Private CONTACT: Principal Heritage at Risk Adviser 0117 975 0700  Private CONTACT: Principal Heritage at Risk Adviser 0117 975 0700  Private CONTACT: Principal Heritage at Risk Adviser 0117 975 0700  Private CONTACT: Principal Heritage at Risk Adviser 0117 975 0700  Private CONTACT: Principal Heritage at Risk Adviser 0117 975 0700  Private CONTACT: Principal Heritage at Risk Adviser 0117 975 0700  Private CONTACT: Principal Heritage at Risk Adviser 0117 975 0700  Private CONTACT: Principal Heritage at Risk Adviser 0117 975 0700  Private CONTACT: Principal Heritage at Risk Adviser 0117 975 0700  Private CONTACT: Principal Heritage at Risk Adviser 0117 975 0700  Private CONTACT: Principal Heritage at Risk Adviser 0117 975 0700  Private CONTACT: Principal Heritage at Risk Adviser 0117 975 0700  Private Declining Private CONTACT: Principal Heritage at Risk Adviser 0117 975 0700  Private Declining Private CONTACT: Principal Heritage at Risk Adviser 0117 975 0700  Private Declining Private CONTACT: Principal Heritage at Risk Adviser 0117 975 07	DESIGNATION:	Scheduled Monument (No.1021058)	CONDITION:		
Prehistoric settlement, three round cairns and a post-medieval rabbit warren at Legis Tor, Sheepstor, West Devon  BESIGNATION Scheduled Monument (No.1019876) CONDITION: Generally unsatisfactory with major localised problems  PRENCIPAL VALIDERABILITY: Plant growth TIRED Declining  DESIGNATION Scheduled Monument (No.1021052) CONDITION: Generally satisfactory but with significant localised problems  Private Round cairn east of Whittenknowles Rocks, 960m ENE of Gutter Tor, Sheepstor, West Devon  DESIGNATION Scheduled Monument (No.1021052) CONDITION: Generally satisfactory but with significant localised problems  PREVIOUS ACCUMENTABILITY: Plant growth TIRED Declining  DESIGNATION Scheduled Monument (No.1014145) CONDITION: Generally satisfactory but with significant localised problems  DESIGNATION Scheduled Monument (No.1014145) CONDITION: Generally satisfactory but with significant localised problems  PREVIOUS ACCUMENTABILITY: Plant growth TIRED Declining  DESIGNATION Scheduled Monument (No.1014145) CONDITION: Generally satisfactory but with significant localised problems  PREVIOUS ACCUMENTABILITY: Plant growth TIRED Declining  DESIGNATION Scheduled Monument (No.101444) CONDITION: Generally satisfactory but with significant localised problems  PREVIOUS ACCUMENTABILITY: Plant growth TIRED Declining  DESIGNATION Scheduled Monument (No.1013474) CONDITION: Generally satisfactory but with significant localised problems  PREVIOUS ACCUMENTABILITY: Plant growth TIRED Declining  OWNER TIPE CONTRACT: Principal Heritage at Risk Adviser  OTTO Private CONTRACT: Principal Heritage at Risk Adviser  OTTO Private CONTRACT: Principal Heritage at Risk Adviser  DESIGNATION Scheduled Monument (No.1012239) CONDITION GENERALITY: Principal Heritage at Risk Adviser  DESIGNATION Scheduled Monument (No.1012239) CONDITION GENERALITY: Principal Heritage at Risk Adviser  DESIGNATION Scheduled Monument (No.1012239) CONDITION GENERALITY: Principal Heritage at Risk Adviser	PRINCIPAL VULNERABILITY:	Plant growth	TREND:	Declining	
Sheepstor, West Devon  Scheduled Monument (No.1019876)  CONDITION:  Scheduled Monument (No.1019876)  CONTINCT:  Principal Heritage at Risk Adviser OTT 975 0700  STENAME:  Round cairn east of Whittenknowles Rocks, 960m ENE of Gutter Tor, Sheepstor, West Devon  DESIGNATION:  Scheduled Monument (No.1021052)  CONDITION:  Private  Round grievant (No.1021052)  CONDITION:  Private  Private  Private  CONTINCT:  Principal Heritage at Risk Adviser OTT 975 0700  Generally satisfactory but with significant localised problems  Declining Private  CONTINCT:  Principal Heritage at Risk Adviser OTT 975 0700  Generally satisfactory but with significant localised problems  Private  Three stone alignments, I5 cairns, a cist, a partially enclosed stone hut circle settlement and a small clapper bridge at Drizzle Combe, Sheepstor, West Devon  DESIGNATION:  Scheduled Monument (No.1014145)  CONDITION:  Generally satisfactory Declining  Generally satisfactory Declining  Private  Two enclosures and a length of the Eylesbarrow watershed reave 800m WSW of Eylesbarrow, Sheepstor, West Devon  DESIGNATION:  Scheduled Monument (No.1013474)  CONTINCT:  Principal Heritage at Risk Adviser OTT 975 0700  DESIGNATION:  Scheduled Monument (No.1013474)  CONDITION:  Generally satisfactory Dut with significant localised problems Private  CONTINCT:  Principal Heritage at Risk Adviser OTT 975 0700  Declining  Private  CONTINCT:  Principal Heritage at Risk Adviser OTT 975 0700  Declining  Private  CONTINCT:  Principal Heritage at Risk Adviser OTT 975 0700  Declining  Private  CONTINCT:  Principal Heritage at Risk Adviser OTT 975 0700  Declining  Private  CONTINCT:  Principal Heritage at Risk Adviser OTT 975 0700  Declining  Private  CONTINCT:  Principal Heritage at Risk Adviser OTT 975 0700  Declining  Private  CONTINCT:  Principal Heritage at Risk Adviser OTT 975 0700  Declining  Private  CONTINCT:  Principal Heritage at Risk Adviser OTT 975 0700	OWNER TYPE:	Private	CONTACT:		
With major localised problems  Plant growth Private Pr	SITE NAME:		and a post-mediev	ral rabbit warren at Legis Tor,	
OWNERTIFIE Private CONTACT: Principal Heritage at Risk Adviser 0117 975 0700  SITE NAME: Round cairn east of Whittenknowles Rocks, 960m ENE of Gutter Tor, Sheepstor, West Devon  DESIGNATION: Scheduled Monument (No.1021052) CONDITION: Generally satisfactory but with significant localised problems  PRINCIPLA VALAREABILITY: Private CONTACT: Principal Heritage at Risk Adviser  0117 975 0700  SITE NAME: Three stone alignments, 15 cairns, a cist, a partially enclosed stone hut circle settlement and a small clapper bridge at Drizzle Combe, Sheepstor, West Devon  DEBICHATION: Scheduled Monument (No.1014145) CONDITION: Generally satisfactory but with significant localised problems  PRINCIPLA VALAREABILITY: Private CONTACT: Principal Heritage at Risk Adviser  0117 975 0700  SITE NAME: Two enclosures and a length of the Eylesbarrow watershed reave 800m WSW of Eylesbarrow, Sheepstor, West Devon  DESIGNATION: Scheduled Monument (No.1013474) CONDITION: Generally satisfactory but with significant localised problems  PRINCIPLA VALAREABILITY: Plant growth TRIND: Declining  OWNER THYE Principal Heritage at Risk Adviser  0117 975 0700  SITE NAME: Unenclosed stone hut settlement south west of Gutter Tor, Sheepstor, West Devon  DESIGNATION: Scheduled Monument (No.1012239) CONDITION: Generally satisfactory but with significant localised problems  PRINCIPLA VALAREABILITY: Plant growth TRIND: Declining  OWNERTIFIE Unenclosed stone hut settlement south west of Gutter Tor, Sheepstor, West Devon  DESIGNATION: Scheduled Monument (No.1012239) CONDITION: Generally satisfactory but with significant localised problems  PRINCIPLA VALAREABILITY: Plant growth TRIND: Declining  Principal Heritage at Risk Adviser  0117 975 0700	DESIGNATION:	Scheduled Monument (No.1019876)	CONDITION:	· · · · · · · · · · · · · · · · · · ·	
RENAME ROUND CAITH PASS OF THE NAME ROUND CAITH PASS OF THE NAME RENAME	PRINCIPAL VULNERABILITY:	-	TREND:	9	
DESIGNATION  Scheduled Monument (No.1021052)  CONDITION:  Generally satisfactory but with significant localised problems  PRINCENAL VILLEBABILITY:  Plant growth  Three  Private  Three stone alignments, I5 cairns, a cist, a partially enclosed stone hut circle settlement and a small clapper bridge at Drizzle Combe, Sheepstor, West Devon  DESIGNATION:  Scheduled Monument (No.1014145)  CONDITION:  Generally satisfactory but with significant localised problems  PRINCIPAL VILLEBABILITY:  Plant growth  TREND:  Declining  OWNERTIPE  Private  Two enclosures and a length of the Eylesbarrow watershed reave 800m WSW of Eylesbarrow, Sheepstor, West Devon  DESIGNATION:  Scheduled Monument (No.1013474)  DESIGNATION:  Scheduled Monument (No.1013474)  DESIGNATION:  PRINCIPAL VILLEBABILITY:  Plant growth  TREND:  Declining  OWNERTIPE  Private  CONTACT:  Principal Heritage at Risk Adviser  0117 975 0700  STEENAME:  Unenclosed stone hut settlement south west of Gutter Tor, Sheepstor, West Devon  DESIGNATION:  Scheduled Monument (No.1012239)  CONDITION:  Generally satisfactory but with significant localised problems  PRINCIPAL VILLEBABILITY:  Principal Heritage at Risk Adviser  0117 975 0700  STEENAME:  Unenclosed stone hut settlement south west of Gutter Tor, Sheepstor, West Devon  DESIGNATION:  Scheduled Monument (No.1012239)  CONDITION:  Generally satisfactory but with significant localised problems  PRINCIPAL VILLEBABILITY:  Principal Heritage at Risk Adviser  Declining  OWNERTIPE  Private  Private  Private  Principal Heritage at Risk Adviser	OWNER TYPE:	Private	CONTACT:		
Dut with significant localised problems Declining OWNERTYPE Private Pr	SITE NAME:	Round cairn east of Whittenknowles Rocks, 960m ENE of Gutter Tor, Sheepstor, West Devon			
Private  Three stone alignments, 15 cairns, a cist, a partially enclosed stone hut circle settlement and a small clapper bridge at Drizzle Combe, Sheepstor, West Devon  DESIGNATION:  Scheduled Monument (No.1014145)  CONDITION:  Generally satisfactory but with significant localised problems  PRINCIPAL VULNERABLITY:  Plant growth  TWO enclosures and a length of the Eylesbarrow watershed reave 800m WSW of Eylesbarrow,  Sheepstor, West Devon  DESIGNATION:  Scheduled Monument (No.1013474)  CONDITION:  Generally satisfactory but with significant localised problems  PRINCIPAL VULNERABLITY:  Plant growth  TREND:  Declining  OWNERTYPE  Private  CONTACT:  Principal Heritage at Risk Adviser  0117 975 0700  STE NAME:  Unenclosed stone hut settlement south west of Gutter Tor, Sheepstor, West Devon  DESIGNATION:  Scheduled Monument (No.1012239)  CONDITION:  Generally satisfactory but with significant localised problems  PRINCIPAL VULNERABLITY:  0117 975 0700  STE NAME:  Unenclosed stone hut settlement south west of Gutter Tor, Sheepstor, West Devon  DESIGNATION:  Scheduled Monument (No.1012239)  CONDITION:  Generally satisfactory but with significant localised problems  PRINCIPAL VULNERABLITY:  DESIGNATION:  Scheduled Monument (No.1012239)  CONDITION:  Generally satisfactory but with significant localised problems  PRINCIPAL VULNERABLITY:  DEClining  OWNERTYPE  Principal Heritage at Risk Adviser	DESIGNATION:		CONDITION:	but with significant localised problems	
STE NAME:  Three stone alignments, 15 cairns, a cist, a partially enclosed stone hut circle settlement and a small clapper bridge at Drizzle Combe, Sheepstor, West Devon  DESIGNATION:  Scheduled Monument (No.1014145)  CONDITION:  Generally satisfactory but with significant localised problems  PRINCIPAL VULNERABLITY:  Plant growth  TREND:  CONTACT:  Principal Heritage at Risk Adviser  0117 975 0700  STE NAME:  Two enclosures and a length of the Eylesbarrow watershed reave 800m WSW of Eylesbarrow, Sheepstor, West Devon  DESIGNATION:  Scheduled Monument (No.1013474)  CONDITION:  Generally satisfactory but with significant localised problems  PRINCIPAL VULNERABLITY:  Plant growth  TREND:  Declining  OWNERTYPE  Unenclosed stone hut settlement south west of Gutter Tor, Sheepstor, West Devon  Scheduled Monument (No.1012239)  CONDITION:  Generally satisfactory but with significant localised problems  CONTACT:  Principal Heritage at Risk Adviser  0117 975 0700  STE NAME:  Unenclosed stone hut settlement south west of Gutter Tor, Sheepstor, West Devon  DESIGNATION:  Scheduled Monument (No.1012239)  CONDITION:  Generally satisfactory but with significant localised problems  PRINCIPAL VULNERABLITY:  Plant growth  TREND:  Declining  OWNERTYPE  Private  CONTACT:  Principal Heritage at Risk Adviser	PRINCIPAL VULNERABILITY:	-	TREND:	9	
and a small clapper bridge at Drizzle Combe, Sheepstor, West Devon  DESIGNATION:  Scheduled Monument (No.1014145)  Scheduled Monument (No.1014145)  CONDITION:  Generally satisfactory but with significant localised problems  PRINCIPAL VULNERABILITY:  Plant growth  TREND:  Declining  OWNERTYPE:  Two enclosures and a length of the Eylesbarrow watershed reave 800m WSW of Eylesbarrow, Sheepstor, West Devon  DESIGNATION:  Scheduled Monument (No.1013474)  CONDITION:  Generally satisfactory but with significant localised problems  PRINCIPAL VULNERABILITY:  Plant growth  TREND:  Declining  OWNERTYPE:  Unenclosed stone hut settlement south west of Gutter Tor, Sheepstor, West Devon  DESIGNATION:  Scheduled Monument (No.1012239)  CONDITION:  Generally satisfactory but with significant localised problems  0117 975 0700  STIE NAME:  Unenclosed stone hut settlement south west of Gutter Tor, Sheepstor, West Devon  DESIGNATION:  Scheduled Monument (No.1012239)  CONDITION:  Generally satisfactory but with significant localised problems  PRINCIPAL VULNERABILITY:  Plant growth  TREND:  Declining  OWNERTYPE:  Plant growth  TREND:  Declining  OWNERTYPE:  Principal Heritage at Risk Adviser	OWNER TYPE:	Private	CONTACT:		
But with significant localised problems PRINCIPAL VULNERABILITY: Plant growth TREND: Declining OWNERTYPE Private CONTACT: Principal Heritage at Risk Adviser 0117 975 0700  SITE NAME: Two enclosures and a length of the Eylesbarrow watershed reave 800m WSW of Eylesbarrow, Sheepstor, West Devon  DESIGNATION: Scheduled Monument (No.1013474) CONDITION: Generally satisfactory but with significant localised problems PRINCIPAL VULNERABILITY: Plant growth TREND: Declining OWNERTYPE: Unenclosed stone hut settlement south west of Gutter Tor, Sheepstor, West Devon  DESIGNATION: Scheduled Monument (No.1012239) CONDITION: Generally satisfactory but with significant localised problems PRINCIPAL VULNERABILITY: Plant growth TREND: Declining OWNERTYPE: Private CONTACT: Principal Heritage at Risk Adviser  ONTITION: Generally satisfactory but with significant localised problems PRINCIPAL VULNERABILITY: Plant growth TREND: Declining OWNERTYPE: Private CONTACT: Principal Heritage at Risk Adviser	SITE NAME:				
OWNERTYPE Private Private  CONTACT: Principal Heritage at Risk Adviser 0117 975 0700  Two enclosures and a length of the Eylesbarrow watershed reave 800m WSW of Eylesbarrow, Sheepstor, West Devon  Scheduled Monument (No.1013474)  CONDITION: Generally satisfactory but with significant localised problems  PRINCIPAL VULNERABILITY: Plant growth TREND: Declining OWNERTYPE Private  CONTACT: Principal Heritage at Risk Adviser 0117 975 0700  SITE NAME: Unenclosed stone hut settlement south west of Gutter Tor, Sheepstor, West Devon  DESIGNATION: Scheduled Monument (No.1012239) CONDITION: Generally satisfactory but with significant localised problems  PRINCIPAL VULNERABILITY: Plant growth TREND: Declining OWNERTYPE: Private CONTACT: Principal Heritage at Risk Adviser	DESIGNATION:	Scheduled Monument (No.1014145)	CONDITION:	· · · · · · · · · · · · · · · · · · ·	
SITE NAME:  Two enclosures and a length of the Eylesbarrow watershed reave 800m WSW of Eylesbarrow, Sheepstor, West Devon  DESIGNATION:  Scheduled Monument (No.1013474)  CONDITION:  Generally satisfactory but with significant localised problems PRINCIPAL VULNERABILITY:  Plant growth  TREND:  Declining  OWNER TYPE:  Private  CONTACT:  Principal Heritage at Risk Adviser 0117 975 0700  SITE NAME:  Unenclosed stone hut settlement south west of Gutter Tor, Sheepstor, West Devon  DESIGNATION:  Scheduled Monument (No.1012239)  CONDITION:  Generally satisfactory but with significant localised problems PRINCIPAL VULNERABILITY:  Plant growth  TREND:  Declining  OWNER TYPE:  Private  CONTACT:  Principal Heritage at Risk Adviser	PRINCIPAL VULNERABILITY:	Plant growth	TREND:	Declining	
Sheepstor, West Devon  DESIGNATION:  Scheduled Monument (No.1013474)  PRINCIPAL VULNERABILITY:  Plant growth  Private  CONTACT:  Principal Heritage at Risk Adviser 0117 975 0700  SITE NAME:  Unenclosed stone hut settlement south west of Gutter Tor, Sheepstor, West Devon  DESIGNATION:  Scheduled Monument (No.1012239)  CONDITION:  Generally satisfactory but with significant localised problems  PRINCIPAL VULNERABILITY:  Plant growth  TREND:  Declining  OWNER TYPE:  Private  Private  Principal Heritage at Risk Adviser	OWNER TYPE:	Private	CONTACT:		
but with significant localised problems PRINCIPAL VULNERABILITY: Plant growth TREND: Declining OWNER TYPE: Private CONTACT: Principal Heritage at Risk Adviser 0117 975 0700  SITE NAME: Unenclosed stone hut settlement south west of Gutter Tor, Sheepstor, West Devon  DESIGNATION: Scheduled Monument (No.1012239) CONDITION: Generally satisfactory but with significant localised problems PRINCIPAL VULNERABILITY: Plant growth TREND: Declining  OWNER TYPE: Private CONTACT: Principal Heritage at Risk Adviser	SITE NAME:		rrow watershed r	reave 800m WSW of Eylesbarrow,	
PRINCIPAL VULNERABILITY: Plant growth Private Private Private Private Private Private Principal Heritage at Risk Adviser 0117 975 0700  SITE NAME: Unenclosed stone hut settlement south west of Gutter Tor, Sheepstor, West Devon  DESIGNATION: DESIGNATION: Scheduled Monument (No.1012239) CONDITION: Generally satisfactory but with significant localised problems PRINCIPAL VULNERABILITY: Plant growth TREND: Declining OWNER TYPE: Private Private CONTACT: Principal Heritage at Risk Adviser	DESIGNATION:	Scheduled Monument (No.1013474)	CONDITION:	· · · · · · · · · · · · · · · · · · ·	
Private  Private  Private  CONTACT:  Principal Heritage at Risk Adviser 0117 975 0700  SITE NAME:  Unenclosed stone hut settlement south west of Gutter Tor, Sheepstor, West Devon  DESIGNATION:  Scheduled Monument (No.1012239)  CONDITION:  Generally satisfactory but with significant localised problems  PRINCIPAL VULNERABILITY:  Plant growth  TREND:  Declining  OWNER TYPE:  Private  CONTACT:  Principal Heritage at Risk Adviser					
Unenclosed stone hut settlement south west of Gutter Tor, Sheepstor, West Devon  SETE NAME: Unenclosed stone hut settlement south west of Gutter Tor, Sheepstor, West Devon  DESIGNATION: Scheduled Monument (No.1012239) CONDITION: Generally satisfactory but with significant localised problems  PRINCIPAL VULNERABILITY: Plant growth TREND: Declining  OWNER TYPE: Private CONTACT: Principal Heritage at Risk Adviser	PRINCIPAL VULNERABILITY:	~		9	
DESIGNATION:  Scheduled Monument (No.1012239)  CONDITION:  Generally satisfactory but with significant localised problems PRINCIPAL VULNERABILITY:  Plant growth  TREND:  Declining OWNER TYPE:  Private  CONTACT:  Principal Heritage at Risk Adviser	OWNER TYPE:	Private	CONTACT:		
but with significant localised problems PRINCIPAL VULNERABILITY: Plant growth TREND: Declining OWNER TYPE: Private CONTACT: Principal Heritage at Risk Adviser	SITE NAME:	Unenclosed stone hut settlement south we	est of Gutter Tor, S	Sheepstor, West Devon	
OWNERTYPE: Private contact: Principal Heritage at Risk Adviser	DESIGNATION:		CONDITION:	but with significant localised problems	
	PRINCIPAL VULNERABILITY:	-	TREND:		
	OWNER TYPE:	Private	CONTACT:		

- A Immediate risk of further rapid deterioration or loss of fabric; no solution agreed.

  B Immediate risk of further rapid deterioration or loss of fabric; solution agreed but not yet implemented.
- C Slow decay; no solution agreed.
- D Slow decay; solution agreed but not yet implemented.
- E Under repair or in fair to good repair, but no user identified; or under threat of vacancy with no obvious new user (applicable only to buildings capable of beneficial use).
- F Repair scheme in progress and (where applicable) end use or user identified; functionally redundant buildings with new use agreed but not yet implemented.

SITE NAME:	Vermin trap immediately south west of Leg	gis Tor forming par	rt of Legistor Warren, Sheepstor, West Dev	
DESIGNATION:	Scheduled Monument (No.1008716)	CONDITION:	Generally satisfactory but with significant localised problems	
PRINCIPAL VULNERABILITY:	Plant growth	TREND:	Declining	
OWNER TYPE:	Private	CONTACT:	Principal Heritage at Risk Adviser 0117 975 0700	
SITE NAME:	Warren at Sheeps Tor, 520m north of Chul	ostone Cottage, Sh	neepstor, West Devon	
DESIGNATION:	Scheduled Monument (No.1021391)	CONDITION:	Generally satisfactory but with significant localised problems	
PRINCIPAL VULNERABILITY:	Plant growth	TREND:	Stable	
OWNER TYPE:	Private	CONTACT:	Principal Heritage at Risk Adviser 0117 975 0700	
SITE NAME:	Cist with a retaining kerb north west of Co	orringdon Ball, Sou	uth Brent, South Hams	
DESIGNATION:	Scheduled Monument (No.1010180)	CONDITION:	Generally satisfactory but with significant localised problems	
PRINCIPAL VULNERABILITY:	Plant growth	TREND:	Declining	
OWNER TYPE:	Private	CONTACT:	Principal Heritage at Risk Adviser 0117 975 0700	
SITE NAME:	Enclosure and hut circle north of Old Hill, South Brent, South Hams			
DESIGNATION:	Scheduled Monument (No.1003200)	CONDITION:	Generally unsatisfactory with major localised problems	
PRINCIPAL VULNERABILITY:	Plant growth	TREND:	Stable	
OWNER TYPE:	Private	CONTACT:	Principal Heritage at Risk Adviser 0117 975 0700	
SITE NAME:	Enclosure with hut circles and rectangular	pens, south of Bala	a Brook, South Brent, South Hams	
DESIGNATION:	Scheduled Monument (No.1012775)	CONDITION:	Generally unsatisfactory with major localised problems	
PRINCIPAL VULNERABILITY:	Plant growth	TREND:	Declining	
OWNER TYPE:	Private	CONTACT:	Principal Heritage at Risk Adviser 0117 975 0700	
SITE NAME:	Enclosure with hut circles north of Bala Br	ook intake, South	Brent, South Hams	
DESIGNATION:	Scheduled Monument (No.1012776)	CONDITION:	Generally unsatisfactory with major localised problems	
PRINCIPAL VULNERABILITY:	Plant growth	TREND:	Declining	
OWNER TYPE:	Private	CONTACT:	Principal Heritage at Risk Adviser 0117 975 0700	
SITE NAME:	Enclosure with hut circles north of Bala Brook intake, South Brent, South Hams			
DESIGNATION:	Scheduled Monument (No.1012783)	CONDITION:	Generally satisfactory but with significant localised problems	
PRINCIPAL VULNERABILITY:	Plant growth	TREND:	Declining	
OWNER TYPE:	Private	CONTACT:	Principal Heritage at Risk Adviser 0117 975 0700	

- A Immediate risk of further rapid deterioration or loss of fabric; no solution agreed.

  B Immediate risk of further rapid deterioration or loss of fabric; solution agreed but not yet implemented.
- C Slow decay; no solution agreed.
- D Slow decay; solution agreed but not yet implemented.
- E Under repair or in fair to good repair, but no user identified; or under threat of vacancy with no obvious new user (applicable only to buildings capable of beneficial use).
- F Repair scheme in progress and (where applicable) end use or user identified; functionally redundant buildings with new use agreed but not yet implemented.

SITE NAME:	Enclosures and hut circles at Petre's Pits Bo	ottom, South Bren	t, South Hams
DESIGNATION:	Scheduled Monument (No.1004557)	CONDITION:	Generally satisfactory but with significant localised problems
PRINCIPAL VULNERABILITY:	Plant growth	TREND:	Declining
OWNER TYPE:	Private	CONTACT:	Principal Heritage at Risk Adviser 0117 975 0700
SITE NAME:	Hut circle and fields, Bishop's Mead, South	Brent, South Ham	S
DESIGNATION:	Scheduled Monument (No.1002537)	CONDITION:	Generally satisfactory but with significant localised problems
PRINCIPAL VULNERABILITY:	Plant growth	TREND:	Declining
OWNER TYPE:	Private	CONTACT:	Principal Heritage at Risk Adviser 0117 975 0700
SITE NAME:	Hut enclosure north of Old Hill, South Bre	ent, South Hams	
DESIGNATION:	Scheduled Monument (No.1002664)	CONDITION:	Generally satisfactory but with significant localised problems
PRINCIPAL VULNERABILITY:	Plant growth	TREND:	Declining
OWNER TYPE:	Private	CONTACT:	Principal Heritage at Risk Adviser 0117 975 0700
SITE NAME:	One of several stone hut circles north of C	Corringdon Ball, Sc	outh Brent, South Hams
DESIGNATION:	Scheduled Monument (No.1010202)	CONDITION:	Generally satisfactory
			but with significant localised problems
PRINCIPAL VULNERABILITY:	Plant growth	TREND:	Declining
OWNER TYPE:	Private	CONTACT:	Principal Heritage at Risk Adviser 0117 975 0700
SITE NAME:	Riders Rings (The Rings), South Brent, South	th Hams	
DESIGNATION:	Scheduled Monument (No.1002502)	CONDITION:	Generally satisfactory but with significant localised problems
PRINCIPAL VULNERABILITY:	Plant growth	TREND:	Declining
OWNER TYPE:	Private	CONTACT:	Principal Heritage at Risk Adviser 0117 975 0700
SITE NAME:	Three enclosed hut groups, Black Tor, Shiple	ey Bridge, South B	rent, South Hams
DESIGNATION:	Scheduled Monument (No.1002505)	CONDITION:	Generally satisfactory but with significant localised problems
PRINCIPAL VULNERABILITY:	Plant growth	TREND:	Declining
OWNER TYPE:	Private	CONTACT:	Principal Heritage at Risk Adviser 0117 975 0700
SITE NAME:	Two conjoined huts between two enclosures north of Bala Brook intake, South Brent, South Hams		
DESIGNATION:	Scheduled Monument (No.1012778)	CONDITION:	Generally unsatisfactory with major localised problems
PRINCIPAL VULNERABILITY:	Plant growth	TREND:	Declining
OWNER TYPE:	Private	CONTACT:	Principal Heritage at Risk Adviser 0117 975 0700

- A Immediate risk of further rapid deterioration or loss of fabric; no solution agreed.

  B Immediate risk of further rapid deterioration or loss of fabric; solution agreed but not yet implemented.
- C Slow decay; no solution agreed.
- D Slow decay; solution agreed but not yet implemented.
- E Under repair or in fair to good repair, but no user identified; or under threat of vacancy with no obvious new user (applicable only to buildings capable of beneficial use).
- F Repair scheme in progress and (where applicable) end use or user identified; functionally redundant buildings with new use agreed but not yet implemented.

SITE NAME:	Two hut circles on the right bank of Red B	rook, South Brent	, South Hams
DESIGNATION:	Scheduled Monument (No.1013035)	CONDITION:	Generally unsatisfactory with major localised problems
PRINCIPAL VULNERABILITY:	Plant growth	TREND:	Declining
OWNER TYPE:	Private	CONTACT:	Principal Heritage at Risk Adviser 0117 975 0700
SITE NAME:	A prehistoric settlement complex, length o on the western slopes of Cosdon Hill, Sout		
DESIGNATION:	Scheduled Monument (No.1015760)	CONDITION:	Generally satisfactory but with significant localised problems
PRINCIPAL VULNERABILITY:	Plant growth	TREND:	Declining
OWNER TYPE:	Private	CONTACT:	Principal Heritage at Risk Adviser 0117 975 0700
SITE NAME:	A warren, two stone hut circle settlements ESE of Belstone, South Tawton, West Devor		airns at Ivy Tor,
designation:	Scheduled Monument (No.1018925)	CONDITION:	Generally satisfactory but with significant localised problems
PRINCIPAL VULNERABILITY:	Plant growth	TREND:	Stable
OWNER TYPE:	Private	CONTACT:	Principal Heritage at Risk Adviser 0117 975 0700
SITE NAME:	Agglomerate enclosure and 15 stone hut cir South Tawton, West Devon	rcles 560m west o	of Cawsand Beacon,
DESIGNATION:	Scheduled Monument (No.1010791)	CONDITION:	Generally satisfactory but with significant localised problems
PRINCIPAL VULNERABILITY:	Plant growth	TREND:	Declining
OWNER TYPE:	Private	CONTACT:	Principal Heritage at Risk Adviser 0117 975 0700
SITE NAME:	Agglomerate enclosure and ten stone hut of South Tawton, West Devon	circles 500m west	of Cawsand Beacon,
DESIGNATION:	Scheduled Monument (No.1010790)	CONDITION:	Generally satisfactory but with significant localised problems
PRINCIPAL VULNERABILITY:	Plant growth	TREND:	Declining
OWNER TYPE:	Private	CONTACT:	Principal Heritage at Risk Adviser 0117 975 0700
SITE NAME:	An agglomerated enclosed settlement 480r	n west of Stoneyh	nurst, South Tawton, West Devon
DESIGNATION:	Scheduled Monument (No.1017285)	CONDITION:	Generally satisfactory but with significant localised problems
PRINCIPAL VULNERABILITY:	Plant growth	TREND:	Declining
OWNER TYPE:	Private	CONTACT:	Principal Heritage at Risk Adviser 0117 975 0700
SITE NAME:	Cairn cemetery and earthwork bank 340m South Tawton, West Devon	south west of Bla	ackaton Brook Ford,
DESIGNATION:	Scheduled Monument (No.1018906)	CONDITION:	Generally satisfactory but with significant localised problems
PRINCIPAL VULNERABILITY:	Plant growth	TREND:	Declining
OWNER TYPE:	Private	CONTACT:	Principal Heritage at Risk Adviser
			0117 975 0700

- A Immediate risk of further rapid deterioration or loss of fabric; no solution agreed.

  B Immediate risk of further rapid deterioration or loss of fabric; solution agreed but not yet implemented.
- C Slow decay; no solution agreed.
- D Slow decay; solution agreed but not yet implemented.
- E Under repair or in fair to good repair, but no user identified; or under threat of vacancy with no obvious new user (applicable only to buildings capable of beneficial use).
- F Repair scheme in progress and (where applicable) end use or user identified; functionally redundant buildings with new use agreed but not yet implemented.

#### ABBREVIATIONS

SITE NAME:	Cairnfield 760m west of Stoneyhurst, South	n Tawton, West De	evon
DESIGNATION:	Scheduled Monument (No.1017287)	CONDITION:	Generally satisfactory but with significant localised problems
PRINCIPAL VULNERABILITY:	Plant growth	TREND:	Declining
OWNER TYPE:	Private	CONTACT:	Principal Heritage at Risk Adviser 0117 975 0700
SITE NAME:	Partially enclosed stone hut circle settleme	ent 650m south ea	st of Tawcroft, South Tawton, West Devo
DESIGNATION:	Scheduled Monument (No.1015759)	CONDITION:	Generally satisfactory but with significant localised problems
PRINCIPAL VULNERABILITY:	Plant growth	TREND:	Declining
OWNER TYPE:	Private	CONTACT:	Principal Heritage at Risk Adviser 0117 975 0700
SITE NAME:	Two hut circles east of Foxes Holt, South T	awton,West Devo	on
DESIGNATION:	Scheduled Monument (No.1002599)	CONDITION:	Generally unsatisfactory with major localised problems
PRINCIPAL VULNERABILITY:	Plant growth	TREND:	Declining
OWNER TYPE:	Private	CONTACT:	Principal Heritage at Risk Adviser 0117 975 0700
SITE NAME:	Stone hut circle I40m north west of Highe	r Shilstone,Throw	leigh,West Devon
DESIGNATION:	Scheduled Monument (No.1018917)	CONDITION:	Generally satisfactory
			but with significant localised problems
PRINCIPAL VULNERABILITY:	Plant growth	TREND:	Declining
OWNER TYPE:	Private	CONTACT:	Principal Heritage at Risk Adviser 0117 975 0700
SITE NAME:	Chambered cairn in Cuckoo Ball newtake,	Ugborough, South	Hams
DESIGNATION:	Scheduled Monument (No.1012284)	CONDITION:	Generally satisfactory but with significant localised problems
PRINCIPAL VULNERABILITY:	Plant growth	TREND:	Declining
OWNER TYPE:	Private	CONTACT:	Principal Heritage at Risk Adviser 0117 975 0700
SITE NAME:	Enclosure with hut circles north of Scad Bi	ook, Ugborough, S	South Hams
DESIGNATION:	Scheduled Monument (No.1012485)	CONDITION:	Generally unsatisfactory with major localised problems
PRINCIPAL VULNERABILITY:	Plant growth	TREND:	Declining
OWNER TYPE:	Private	CONTACT:	Principal Heritage at Risk Adviser 0117 975 0700
SITE NAME:	Long cairn east of Butterdon Hill, Ugborough, South Hams		
DESIGNATION:	Scheduled Monument (No.1012247)	CONDITION:	Generally satisfactory but with significant localised problems
PRINCIPAL VULNERABILITY:	Plant growth	TREND:	Declining
OWNER TYPE:	Private	CONTACT:	Principal Heritage at Risk Adviser 0117 975 0700

- A Immediate risk of further rapid deterioration or loss of fabric; no solution agreed.

  B Immediate risk of further rapid deterioration or loss of fabric; solution agreed but not yet implemented.
- C Slow decay; no solution agreed.
- D Slow decay; solution agreed but not yet implemented.
- E Under repair or in fair to good repair, but no user identified; or under threat of vacancy with no obvious new user (applicable only to buildings capable of beneficial use).
- F Repair scheme in progress and (where applicable) end use or user identified; functionally redundant buildings with new use agreed but not yet implemented.

SITE NAME:	Multiple stone alignment and associated cai Ugborough, South Hams	rns west of Glasso	combe Upper Plantation,	
DESIGNATION:	Scheduled Monument (No.1013031)	CONDITION:	Generally unsatisfactory	
			with major localised problems	
RINCIPAL VULNERABILITY:	Plant growth	TREND:	Declining	
OWNER TYPE:	Private	CONTACT:	Principal Heritage at Risk Adviser 0117 975 0700	
SITE NAME:	One of a number of cairns at Black Pool, U	gborough, South 1	Hams	
DESIGNATION:	Scheduled Monument (No.1012232)	CONDITION:	Generally unsatisfactory with major localised problems	
PRINCIPAL VULNERABILITY:	Plant growth	TREND:	Declining	
OWNER TYPE:	Private	CONTACT:	Principal Heritage at Risk Adviser 0117 975 0700	
SITE NAME:	One of a number of cairns at Black Pool, U	gborough, South 1	Hams	
DESIGNATION:	Scheduled Monument (No.1012285)	CONDITION:	Generally unsatisfactory with major localised problems	
PRINCIPAL VULNERABILITY:	Plant growth	TREND:	Declining	
OWNER TYPE:	Private	CONTACT:	Principal Heritage at Risk Adviser 0117 975 0700	
SITE NAME:	Stone alignment and cairn south east of Western Beacon, Ugborough, South Hams			
DESIGNATION:	Scheduled Monument (No.1017604)	CONDITION:	Generally satisfactory but with significant localised problems	
PRINCIPAL VULNERABILITY:	Plant growth	TREND:	Declining	
OWNER TYPE:	Private	CONTACT:	Principal Heritage at Risk Adviser 0117 975 0700	
SITE NAME:	A length of the Great Western Reave, a pre on Walkhampton Common, Walkhampton,		nt, three cairns and two field systems	
DESIGNATION:	Scheduled Monument (No.1019589)	CONDITION:	Generally satisfactory but with significant localised problems	
PRINCIPAL VULNERABILITY:	Plant growth	TREND:	Declining	
OWNER TYPE:	Utility	CONTACT:	Principal Heritage at Risk Adviser 0117 975 0700	
SITE NAME:	An agglomerate enclosure and seven stone Walkhampton, West Devon	hut circles 460m	WSW of Raddick Hill summit,	
	C-l		Canapally unantiafactomy	
DESIGNATION:	Scheduled Monument (No.1011171)	CONDITION:	Generally unsatisfactory with major localised problems	
	Plant growth	CONDITION: TREND:	·	
RINCIPAL VULNERABILITY:	, ,		with major localised problems	
DESIGNATION: PRINCIPAL VULNERABILITY: OWNER TYPE:	Plant growth	TREND:	with major localised problems  Declining	
PRINCIPAL VULNERABILITY:	Plant growth	TREND: CONTACT: d later tin workin	with major localised problems Declining Principal Heritage at Risk Adviser 0117 975 0700	
PRINCIPAL VULNERABILITY: DWNER TYPE: SITE NAME:	Plant growth Utility  An enclosed stone hut circle settlement an	TREND: CONTACT: d later tin workin	with major localised problems Declining Principal Heritage at Risk Adviser 0117 975 0700	
PRINCIPAL VULNERABILITY: DWNER TYPE:	Plant growth Utility  An enclosed stone hut circle settlement an 540m south east of Down Tor, Walkhampto	TREND: CONTACT:  d later tin workin, w, West Devon	with major localised problems Declining Principal Heritage at Risk Adviser 0117 975 0700  g earthworks,  Generally satisfactory	
PRINCIPAL VULNERABILITY:  DWNER TYPE:  SITE NAME:  DESIGNATION:	Plant growth Utility  An enclosed stone hut circle settlement an 540m south east of Down Tor, Walkhampto Scheduled Monument (No.1009088)	TREND: CONTACT:  d later tin working on, West Devon CONDITION:	with major localised problems Declining Principal Heritage at Risk Adviser 0117 975 0700  g earthworks,  Generally satisfactory but with significant localised problems	

- A Immediate risk of further rapid deterioration or loss of fabric; no solution agreed.

  B Immediate risk of further rapid deterioration or loss of fabric; solution agreed but not yet implemented.
- C Slow decay; no solution agreed.
- D Slow decay; solution agreed but not yet implemented.
- E Under repair or in fair to good repair, but no user identified; or under threat of vacancy with no obvious new user (applicable only to buildings capable of beneficial use).
- F Repair scheme in progress and (where applicable) end use or user identified; functionally redundant buildings with new use agreed but not yet implemented.

#### ABBREVIATIONS

SITE NAME:	An enclosure containing one stone hut circ	le 460m west of 0	Cross Gate, Walkhampton, West Devon	
DESIGNATION:	Scheduled Monument (No.1009091)	CONDITION:	Generally unsatisfactory with major localised problems	
PRINCIPAL VULNERABILITY:	Plant growth	TREND:	Declining	
OWNER TYPE:	Utility	CONTACT:	Principal Heritage at Risk Adviser 0117 975 0700	
SITE NAME:	An enclosure, attached stone hut circle and Walkhampton, West Devon	length of reave I	80m NNE of Leather Tor,	
DESIGNATION:	Scheduled Monument (No.1011248)	CONDITION:	Generally satisfactory but with significant localised problems	
PRINCIPAL VULNERABILITY:	Plant growth	TREND:	Declining	
OWNER TYPE:	Utility	CONTACT:	Principal Heritage at Risk Adviser 0117 975 0700	
SITE NAME:	An enclosure, six stone hut circles, a length I70m north east of Leather Tor, Walkhampt		eral prospecting pits	
DESIGNATION:	Scheduled Monument (No.1011247)	CONDITION:	Generally satisfactory but with significant localised problems	
PRINCIPAL VULNERABILITY:	Plant growth	TREND:	Declining	
OWNER TYPE:	Utility	CONTACT:	Principal Heritage at Risk Adviser 0117 975 0700	
SITE NAME:	An unenclosed stone hut circle settlement, an irregular aggregate field system, a length of reave and an enclosure on the south east slope of Leeden Tor, Walkhampton, West Devon			
DESIGNATION:	Scheduled Monument (No.1008671)	CONDITION:	Generally unsatisfactory with major localised problems	
PRINCIPAL VULNERABILITY:	Plant growth	TREND:	Declining	
OWNER TYPE:	Utility	CONTACT:	Principal Heritage at Risk Adviser 0117 975 0700	
SITE NAME:	Cairn 550m south west of Raddick Hill sun	nmit forming part	of a cairnfield,Walkhampton,West Devor	
DESIGNATION:	Scheduled Monument (No.1007416)	CONDITION:	Generally unsatisfactory with major localised problems	
PRINCIPAL VULNERABILITY:	Plant growth	TREND:	Declining	
OWNER TYPE:	Utility	CONTACT:	Principal Heritage at Risk Adviser 0117 975 0700	
			of a cairpfield Walkhampton West Devor	
SITE NAME:	Cairn 560m south west of Raddick Hill sun	imit forming part	of a call fillery, **aikilampton, **est Devoi	
	Cairn 560m south west of Raddick Hill sun Scheduled Monument (No.1007415)	condition:	Generally unsatisfactory with major localised problems	
DESIGNATION:			Generally unsatisfactory	
SITE NAME:  DESIGNATION:  PRINCIPAL VULNERABILITY:  OWNER TYPE:	Scheduled Monument (No.1007415)	CONDITION:	Generally unsatisfactory with major localised problems	
DESIGNATION: PRINCIPAL VULNERABILITY:	Scheduled Monument (No.1007415)  Plant growth	CONDITION:  TREND:  CONTACT:  forming part of ar	Generally unsatisfactory with major localised problems Declining Principal Heritage at Risk Adviser 0117 975 0700	
DESIGNATION:  PRINCIPAL VULNERABILITY:  OWNER TYPE:  SITE NAME:	Scheduled Monument (No.1007415)  Plant growth Utility  Eight stone hut circles and two enclosures	CONDITION:  TREND:  CONTACT:  forming part of ar	Generally unsatisfactory with major localised problems Declining Principal Heritage at Risk Adviser 0117 975 0700  n unenclosed settlement Generally satisfactory	
DESIGNATION: PRINCIPAL VULNERABILITY: OWNER TYPE:	Scheduled Monument (No.1007415)  Plant growth Utility  Eight stone hut circles and two enclosures 580m south of Leeden Tor, Walkhampton, V	CONDITION:  TREND:  CONTACT:  forming part of an Vest Devon	Generally unsatisfactory with major localised problems Declining Principal Heritage at Risk Adviser 0117 975 0700	

- A Immediate risk of further rapid deterioration or loss of fabric; no solution agreed.

  B Immediate risk of further rapid deterioration or loss of fabric; solution agreed but not yet implemented.
- C Slow decay; no solution agreed.
- D Slow decay; solution agreed but not yet implemented.
- E Under repair or in fair to good repair, but no user identified; or under threat of vacancy with no obvious new user (applicable only to buildings capable of beneficial use).
- F Repair scheme in progress and (where applicable) end use or user identified; functionally redundant buildings with new use agreed but not yet implemented.

SITE NAME:	Eleven stone hut circles, a length of bounds settlement on the north east slope of Shar			
DESIGNATION:	Scheduled Monument (No.1007435)	CONDITION:	Generally unsatisfactory	
			with major localised problems	
PRINCIPAL VULNERABILITY:	Plant growth	TREND:	Declining	
OWNER TYPE:	Utility	CONTACT:	Principal Heritage at Risk Adviser 0117 975 0700	
SITE NAME:	Enclosed settlement 380m south west of R	Raddick Hill summi	it, Walkhampton, West Devon	
DESIGNATION:	Scheduled Monument (No.1011173)	CONDITION:	Generally satisfactory but with significant localised problems	
PRINCIPAL VULNERABILITY:	Plant growth	TREND:	Declining	
OWNER TYPE:	Utility	CONTACT:	Principal Heritage at Risk Adviser 0117 975 0700	
SITE NAME:	Enclosed settlement 400m west of Raddick	Hill summit, Wall	khampton, West Devon	
DESIGNATION:	Scheduled Monument (No.1011172)	CONDITION:	Generally unsatisfactory with major localised problems	
PRINCIPAL VULNERABILITY:	Plant growth	TREND:	Declining	
OWNER TYPE:	Utility	CONTACT:	Principal Heritage at Risk Adviser 0117 975 0700	
SITE NAME:	Enclosure and stone hut circle 320m north east of Sharpitor forming part of a stone hut circle settlement, Walkhampton, West Devon			
DESIGNATION:	Scheduled Monument (No.1007434)	CONDITION:	Generally unsatisfactory with major localised problems	
PRINCIPAL VULNERABILITY:	Plant growth	TREND:	Declining	
OWNER TYPE:	Utility	CONTACT:	Principal Heritage at Risk Adviser 0117 975 0700	
SITE NAME:	Enclosure and stone hut circle 700m west of Sharpitor, Walkhampton, West Devon			
DESIGNATION:	Scheduled Monument (No.1019590)	CONDITION:	Generally satisfactory but with significant localised problems	
PRINCIPAL VULNERABILITY:	Plant growth	TREND:	Declining	
OWNER TYPE:	Private	CONTACT:	Principal Heritage at Risk Adviser 0117 975 0700	
SITE NAME:	Four stone hut circles and an enclosure 100	0m north east of S	Sharpitor summit, Walkhampton, West Dev	
DESIGNATION:	Scheduled Monument (No.1007419)	CONDITION:	Generally satisfactory but with minor localised problems	
PRINCIPAL VULNERABILITY:	Plant growth	TREND:	Declining	
OWNER TYPE:	Utility	CONTACT:	Principal Heritage at Risk Adviser 0117 975 0700	
SITE NAME:	Medieval settlement on Peek Hill, 240m an	d 280m north eas	t of Lowery Tor, Walkhampton, West Devo	
DESIGNATION:	Scheduled Monument (No.1020237)	CONDITION:	Generally satisfactory but with significant localised problems	
PRINCIPAL VULNERABILITY:	Plant growth	TREND:	Declining	
OWNER TYPE:	Utility	CONTACT:	Principal Heritage at Risk Adviser 0117 975 0700	

- A Immediate risk of further rapid deterioration or loss of fabric; no solution agreed.

  B Immediate risk of further rapid deterioration or loss of fabric; solution agreed but not yet implemented.
- C Slow decay; no solution agreed.
- D Slow decay; solution agreed but not yet implemented.
- E Under repair or in fair to good repair, but no user identified; or under threat of vacancy with no obvious new user (applicable only to buildings capable of beneficial use).
- F Repair scheme in progress and (where applicable) end use or user identified; functionally redundant buildings with new use agreed but not yet implemented.

SITE NAME:	Prehistoric coaxial field system and cairns, situated on and around Peek Hill, Walkham			
DESIGNATION:	Scheduled Monument (No.1020238)	CONDITION:	Generally satisfactory	
			but with significant localised problems	
PRINCIPAL VULNERABILITY:	Plant growth	TREND:	Declining	
OWNER TYPE:	Utility	CONTACT:	Principal Heritage at Risk Adviser 0117 975 0700	
SITE NAME:	Round cairn 340m ESE of Norsworthy Brid	dge, Walkhampton	West Devon	
DESIGNATION:	Scheduled Monument (No.1008651)	CONDITION:	Generally unsatisfactory with major localised problems	
PRINCIPAL VULNERABILITY:	Plant growth	TREND:	Declining	
OWNER TYPE:	Utility	CONTACT:	Principal Heritage at Risk Adviser 0117 975 0700	
SITE NAME:	Round cairn 650m WSW of Raddick Hill su	ımmit, Walkhampt	on, West Devon	
DESIGNATION:	Scheduled Monument (No.1007424)	CONDITION:	Generally satisfactory but with significant localised problems	
PRINCIPAL VULNERABILITY:	Plant growth	TREND:	Declining	
OWNER TYPE:	Utility	CONTACT:	Principal Heritage at Risk Adviser 0117 975 0700	
SITE NAME:	Routrundle Pound, Walkhampton, West De	von		
DESIGNATION:	Scheduled Monument (No.1002494)	CONDITION:	Generally satisfactory but with significant localised problems	
PRINCIPAL VULNERABILITY:	Plant growth	TREND:	Declining	
OWNER TYPE:	Private	CONTACT:	Principal Heritage at Risk Adviser 0117 975 0700	
SITE NAME:	Stone alignment, two round cairns and a length of Walkhampton Common reave lying in a valley between Sharpitor and Leeden Tor, Walkhampton, West Devon			
DESIGNATION:	Scheduled Monument (No.1007433)	CONDITION:	Generally satisfactory but with significant localised problems	
PRINCIPAL VULNERABILITY:	Plant growth	TREND:	Declining	
OWNER TYPE:	Utility	CONTACT:	Principal Heritage at Risk Adviser 0117 975 0700	
SITE NAME:	Stone hut circle I55m east of Sharpitor, Wa	ılkhampton, West	Devon	
DESIGNATION:	Scheduled Monument (No.1007421)	CONDITION:	Generally satisfactory but with significant localised problems	
PRINCIPAL VULNERABILITY:	Plant growth	TREND:	Declining	
OWNER TYPE:	Utility	CONTACT:	Principal Heritage at Risk Adviser 0117 975 0700	
SITE NAME:	Stone hut circle 240m south of Down Tor, Walkhampton, West Devon			
DESIGNATION:	Scheduled Monument (No.1008641)	CONDITION:	Generally satisfactory but with significant localised problems	
PRINCIPAL VULNERABILITY:	Plant growth	TREND:	Declining	
OWNER TYPE:	Utility	CONTACT:	Principal Heritage at Risk Adviser 0117 975 0700	

- A Immediate risk of further rapid deterioration or loss of fabric; no solution agreed.

  B Immediate risk of further rapid deterioration or loss of fabric; solution agreed but not yet implemented.
- C Slow decay; no solution agreed.
- D Slow decay; solution agreed but not yet implemented.
- E Under repair or in fair to good repair, but no user identified; or under threat of vacancy with no obvious new user (applicable only to buildings capable of beneficial use).
- F Repair scheme in progress and (where applicable) end use or user identified; functionally redundant buildings with new use agreed but not yet implemented.

SITE NAME:	Stone hut circle 315m north east of Sharpit Walkhampton, West Devon	or forming part o	f a stone hut circle settlement,	
DESIGNATION:	Scheduled Monument (No.1007436)	CONDITION:	Generally satisfactory	
			but with significant localised problems	
PRINCIPAL VULNERABILITY:	Plant growth	TREND:	Declining	
OWNER TYPE:	Utility	CONTACT:	Principal Heritage at Risk Adviser 0117 975 0700	
SITE NAME:	Stone hut circle 350m north east of Sharpi Walkhampton, West Devon	tor forming part o	of a stone hut circle settlement,	
DESIGNATION:	Scheduled Monument (No.1007437)	CONDITION:	Generally unsatisfactory with major localised problems	
PRINCIPAL VULNERABILITY:	Plant growth	TREND:	Declining	
OWNER TYPE:	Utility	CONTACT:	Principal Heritage at Risk Adviser 0117 975 0700	
SITE NAME:	Stone hut circle 370m north east of Sharpi Walkhampton, West Devon	tor forming part o	of a stone hut circle settlement,	
designation:	Scheduled Monument (No.1007438)	CONDITION:	Generally unsatisfactory with major localised problems	
PRINCIPAL VULNERABILITY:	Plant growth	TREND:	Declining	
OWNER TYPE:	Utility	CONTACT:	Principal Heritage at Risk Adviser 0117 975 0700	
SITE NAME:	Stone hut circle settlement 250m east of Cuckoo Rock, Walkhampton, West Devon			
DESIGNATION:	Scheduled Monument (No.1021057)	CONDITION:	Generally satisfactory but with significant localised problems	
PRINCIPAL VULNERABILITY:	Plant growth	TREND:	Declining	
OWNER TYPE:	Utility	CONTACT:	Principal Heritage at Risk Adviser 0117 975 0700	
SITE NAME:	Stone hut circle settlement, irregular aggre and post-medieval field system 700m SSW			
DESIGNATION:	Scheduled Monument (No.1011170)		· ·	
PRINCIPAL VULNERABILITY:	Plant growth	TREND:	Declining	
OWNER TYPE:	Utility	CONTACT:	Principal Heritage at Risk Adviser 0117 975 0700	
SITE NAME:	Tinworks and other archaeological remains Hart Tor and Cramber Tor, Walkhampton, V		ey at Stanlake, Black Tor,	
DESIGNATION:	Scheduled Monument (No.1020129)	CONDITION:	Generally satisfactory but with significant localised problems	
PRINCIPAL VULNERABILITY:	Plant growth	TREND:	Declining	
OWNER TYPE:	Utility	CONTACT:	Principal Heritage at Risk Adviser	
			0117 975 0700	
SITE NAME:	Twelve cairns, a lynchet and a boundary bank forming part of a cairnfield 440m south west of Raddick Hill summit, Walkhampton, West Devon			
DESIGNATION:	Scheduled Monument (No.1007425)	CONDITION:	Generally satisfactory but with significant localised problems	
PRINCIPAL VULNERABILITY:	Plant growth	TREND:	Declining	
OWNER TYPE:	Utility	CONTACT:	Principal Heritage at Risk Adviser	
			0117 975 0700	

- A Immediate risk of further rapid deterioration or loss of fabric; no solution agreed.

  B Immediate risk of further rapid deterioration or loss of fabric; solution agreed but not yet implemented.
- C Slow decay; no solution agreed.
- D Slow decay; solution agreed but not yet implemented.
- E Under repair or in fair to good repair, but no user identified; or under threat of vacancy with no obvious new user (applicable only to buildings capable of beneficial use).
- F Repair scheme in progress and (where applicable) end use or user identified; functionally redundant buildings with new use agreed but not yet implemented.

NOTE: 2011 priority categories are given in brackets.

# ABBREVIATIONS

SITE NAME:	Two cairns and a boundary bank forming p Walkhampton, West Devon	art of a cairnfield	440m south west of Raddick Hill summit,	
DESIGNATION:	Scheduled Monument (No.1007426)	CONDITION:	Generally unsatisfactory	
	6 1/4		with major localised problems	
PRINCIPAL VULNERABILITY:	Scrub/tree growth	TREND:	Declining	
OWNER TYPE:	Utility	CONTACT:	Principal Heritage at Risk Adviser 0117 975 0700	
SITE NAME:	Two stone hut circles 570m south west of	Down Tor, Walkha	mpton, West Devon	
DESIGNATION:	Scheduled Monument (No.1019572)	CONDITION:	Generally unsatisfactory with major localised problems	
PRINCIPAL VULNERABILITY:	Plant growth	TREND:	Declining	
OWNER TYPE:	Utility	CONTACT:	Principal Heritage at Risk Adviser 0117 975 0700	
SITE NAME:	Two stone hut circles, a reave, round cairn	and shelter south	east of Sharpitor, Walkhampton, West De	
DESIGNATION:	Scheduled Monument (No.1011167)	CONDITION:	Generally satisfactory but with significant localised problems	
PRINCIPAL VULNERABILITY:	Plant growth	TREND:	Declining	
OWNER TYPE:	Utility	CONTACT:	Principal Heritage at Risk Adviser 0117 975 0700	
SITE NAME:	Unenclosed stone hut circle settlement 370m south west of Routrundle, Walkhampton, West Devon			
DESIGNATION:	Scheduled Monument (No.1019565)	CONDITION:	Generally satisfactory but with significant localised problems	
PRINCIPAL VULNERABILITY:	Plant growth	TREND:	Declining	
OWNER TYPE:	Private	CONTACT:	Principal Heritage at Risk Adviser 0117 975 0700	
SITE NAME:	Hembury Castle, West Buckfastleigh, South	Hams		
DESIGNATION:	Scheduled Monument (No.1003859)	CONDITION:	Generally satisfactory but with significant localised problems	
PRINCIPAL VULNERABILITY:	Plant growth	TREND:	Declining	
OWNER TYPE:	Private	CONTACT:	Principal Heritage at Risk Adviser 0117 975 0700	
SITE NAME:	Enclosure and stone hut circle 770m south	of Cox Tor, White	church, West Devon	
DESIGNATION:	Scheduled Monument (No.1020006)	CONDITION:	Generally satisfactory but with significant localised problems	
PRINCIPAL VULNERABILITY:	Plant growth	TREND:	Declining	
OWNER TYPE:	Private	CONTACT:	Principal Heritage at Risk Adviser 0117 975 0700	
SITE NAME:	Deserted medieval settlement at Blackator Widecombe-in-the-Moor, Teignbridge	n, 340m and 400m	north east of Lower Blackaton,	
DESIGNATION:	Scheduled Monument (No.1021396)	CONDITION:	Generally satisfactory but with significant localised problems	
PRINCIPAL VULNERABILITY:	Plant growth	TREND:	Improving	
OWNER TYPE:	Private	CONTACT:	Principal Heritage at Risk Adviser	
			0117 975 0700	

- A Immediate risk of further rapid deterioration or loss of fabric; no solution agreed.

  B Immediate risk of further rapid deterioration or loss of fabric; solution agreed but not yet implemented.
- C Slow decay; no solution agreed.
- D Slow decay; solution agreed but not yet implemented.
- E Under repair or in fair to good repair, but no user identified; or under threat of vacancy with no obvious new user (applicable only to buildings capable of beneficial use).
- F Repair scheme in progress and (where applicable) end use or user identified; functionally redundant buildings with new use agreed but not yet implemented.

# ABBREVIATIONS

SITE NAME:	Enclosure and fields north of Yar Tor, Wide	combe-in-the-Mod	or, Teignbridge
DESIGNATION:	Scheduled Monument (No.1003292)	CONDITION:	Generally satisfactory but with significant localised problems
PRINCIPAL VULNERABILITY:	Plant growth	TREND:	Declining
OWNER TYPE:	Private	CONTACT:	Principal Heritage at Risk Adviser 0117 975 0700
SITE NAME:	Foale's Arrishes, huts and fields, Blackslade	Down,Widecomb	e-in-the-Moor,Teignbridge
DESIGNATION:	Scheduled Monument (No.1003283)	CONDITION:	Generally satisfactory but with significant localised problems
PRINCIPAL VULNERABILITY:	Plant growth	TREND:	Stable
OWNER TYPE:	Private	CONTACT:	Principal Heritage at Risk Adviser 0117 975 0700
SITE NAME:	Hut 700yds (640m) north west of Sharp To	or, Widecombe-in-1	he-Moor, Teignbridge
DESIGNATION:	Scheduled Monument (No.1003280)	CONDITION:	Generally satisfactory but with significant localised problems
PRINCIPAL VULNERABILITY:	Plant growth	TREND:	Declining
OWNER TYPE:	Private	CONTACT:	Principal Heritage at Risk Adviser 0117 975 0700
SITE NAME:	Hut circles east of Pritton, Widecombe-in-the-Moor, Teignbridge		
DESIGNATION:	Scheduled Monument (No.1004575)	CONDITION:	Generally unsatisfactory with major localised problems
PRINCIPAL VULNERABILITY:	Plant growth	TREND:	Declining
OWNER TYPE:	Private	CONTACT:	Principal Heritage at Risk Adviser 0117 975 0700
SITE NAME:	Hut circles east of Southway, Widecombe-i	n-the-Moor, Teignb	ridge
DESIGNATION:	Scheduled Monument (No.1002621)	CONDITION:	Generally unsatisfactory with major localised problems
PRINCIPAL VULNERABILITY:	Plant growth	TREND:	Declining
OWNER TYPE:	Private	CONTACT:	Principal Heritage at Risk Adviser 0117 975 0700
SITE NAME:	Hut circles on Bonehill Down, Widecombe	-in-the-Moor, Teigr	bridge
DESIGNATION:	Scheduled Monument (No.1002619)	CONDITION:	Generally satisfactory but with significant localised problems
PRINCIPAL VULNERABILITY:	Plant growth	TREND:	Stable
OWNER TYPE:	Private	CONTACT:	Principal Heritage at Risk Adviser 0117 975 0700
SITE NAME:	Hut circles on Hedge Down, Widecombe-in-the-Moor, Teignbridge		
DESIGNATION:	Scheduled Monument (No.1002620)	CONDITION:	Generally unsatisfactory with major localised problems
PRINCIPAL VULNERABILITY:	Plant growth	TREND:	Declining
OWNER TYPE:	Private	CONTACT:	Principal Heritage at Risk Adviser 0117 975 0700

- A Immediate risk of further rapid deterioration or loss of fabric; no solution agreed.

  B Immediate risk of further rapid deterioration or loss of fabric; solution agreed but not yet implemented.
- C Slow decay; no solution agreed.
- D Slow decay; solution agreed but not yet implemented.
- E Under repair or in fair to good repair, but no user identified; or under threat of vacancy with no obvious new user (applicable only to buildings capable of beneficial use).
- F Repair scheme in progress and (where applicable) end use or user identified; functionally redundant buildings with new use agreed but not yet implemented.

SITE NAME:	Hut circles south east of Yar Tor, Widecombe-in-the-Moor, Teignbridge		
DESIGNATION:	Scheduled Monument (No.1003291)	CONDITION:	Generally unsatisfactory
			with major localised problems
PRINCIPAL VULNERABILITY:	Plant growth	TREND:	Declining
OWNER TYPE:	Private	CONTACT:	Principal Heritage at Risk Adviser
			0117 975 0700
David of Navidatidas Widanawka in ska Mara Trimbuidas			

SITE NAME:	Pound at Newbridge, Widecombe-in-the-Moor, To	eignbridge	
DESIGNATION:	Scheduled Monument (No.1003295)	CONDITION:	Generally satisfactory but with minor localised problems
PRINCIPAL VULNERABILITY:	Plant growth	TREND:	Stable
OWNER TYPE:	Private	CONTACT:	Principal Heritage at Risk Adviser 0117 975 0700

SITE NAME:	Two cairns on Cator Common, Widecombe-in-the-Moor, Teignbridge		
DESIGNATION:	Scheduled Monument (No.1003297)	CONDITION:	Generally satisfactory but with significant localised problems
PRINCIPAL VULNERABILITY:	Plant growth	TREND:	Declining
OWNER TYPE:	Private	CONTACT:	Principal Heritage at Risk Adviser 0117 975 0700

SITE NAME:	Yar Tor stone row and adjacent cist, Widecombe-in-the-Moor, Teignbridge		
DESIGNATION:	Scheduled Monument (No.1003288)	CONDITION:	Generally unsatisfactory
			with major localised problems
PRINCIPAL VULNERABILITY:	Plant growth	TREND:	Declining
OWNER TYPE:	Private	CONTACT:	Principal Heritage at Risk Adviser
			0117 975 0700

SITE NAME:	Horrabridge		
DESIGNATION:	Conservation Area	CONDITION:	Poor
VULNERABILITY:	Medium	TREND:	Deteriorating
CONTACT:	Keith McKay (LPA) 01626 832093	NEW ENTRY?:	No

#### EAST DEVON



	Dunkeswell
DESIGNATION:	Scheduled Monument
CONDITION:	Very bad
OCCUPANCY:	N/A
PRIORITY:	A (A)
OWNER TYPE:	Trust

Dunkeswell Abbey,

Remains of Gatehouse. There is cracking to elevations and failure of mortar pointing. Remains of west range also showing cracking, mortar failure and instability. English Heritage is monitoring both the gatehouse and west range, and have offered a grant to the Trust which owns it.

Contact: Principal Heritage at Risk Adviser 0117 975 0700



	Poltimore
DESIGNATION:	Listed Building Grade II*
CONDITION:	Very bad
OCCUPANCY:	Vacant
PRIORITY:	A (A)
OWNER TYPE:	Trust

Poltimore House,

Cl6 country house with later additions. Acquired by a trust with funding from English Heritage and the Local Planning Authority in 1997. Urgent works carried out in 1998 to make the building wind/weathertight. Emergency roof cover erected 2006. A feasibility study was undertaken with grant from Architectural Heritage Fund and English Heritage.

Contact: Principal Heritage at Risk Adviser 0117 975 0700

# PRIORITY (FOR BUILDINGS)

- A Immediate risk of further rapid deterioration or loss of fabric; no solution agreed.
- B Immediate risk of further rapid deterioration or loss of fabric; solution agreed but not yet implemented.
- C Slow decay; no solution agreed.
- D Slow decay; solution agreed but not yet implemented.
- E Under repair or in fair to good repair, but no user identified; or under threat of vacancy with no obvious new user (applicable only to buildings capable of beneficial use).
- F Repair scheme in progress and (where applicable) end use or user identified; functionally redundant buildings with new use agreed but not yet implemented.

NOTE: 2011 priority categories are given in brackets.

### ABBREVIATIONS

CA Conservation Area
LB Listed Building
LPA Local Planning Authority
NP National Park
RPG Registered Park and Garden
SM Scheduled Monument
UA Unitary Authority
WHS World Heritage Site



Tithe barn and stable block SITE NAME: at Bishop's Court, Clyst St Mary, Sowton

DESIGNATION: Listed Building Grade I

Very bad CONDITION: Vacant OCCUPANCY: PRIORITY: C (C)

OWNERTYPE: Private

Large mid CI4 barn with arch-braced base-cruck roof of seven bays, and long early CI6 range of stables. Currently unused and with a temporary corrugated roof. The owners undertook an English Heritage grant-aided feasibility study into potential uses, completed 2011.

Contact: Principal Heritage at Risk Adviser 0117 975 0700

SITE NAME:	Hembury Fort, Awliscombe		
DESIGNATION:	Scheduled Monument (No.1018850)	CONDITION:	Generally unsatisfactory
			with major localised problems
PRINCIPAL VULNERABILITY:	Plant growth	TREND:	Declining
OWNER TYPE:	Private	CONTACT:	Principal Heritage at Risk Adviser 0117 975 0700
SITE NAME:	Newenham Abbey, Axminster		
DESIGNATION:	Scheduled Monument (No.1011671)	CONDITION:	Extensive significant problems
PRINCIPAL VULNERABILITY:	Deterioration – in need of management	TREND:	Declining
OWNER TYPE:	Private	CONTACT:	Principal Heritage at Risk Adviser 0117 975 0700
SITE NAME:	Hawkesdown Camp and associated outwork	к, Axmouth	
DESIGNATION:	Scheduled Monument (No.1017775)	CONDITION:	Generally satisfactory but with significant localised problems
PRINCIPAL VULNERABILITY:	Forestry	TREND:	Stable
OWNER TYPE:	Private	CONTACT:	Principal Heritage at Risk Adviser 0117 975 0700
SITE NAME:	Bowl barrow 400m north east of Common	Farm, Aylesbeare	2
DESIGNATION:	Scheduled Monument (No.1017770)	CONDITION:	Extensive significant problems
PRINCIPAL VULNERABILITY:	Other	TREND:	Declining
OWNER TYPE:	Private	CONTACT:	Principal Heritage at Risk Adviser 0117 975 0700
SITE NAME:	Bowl barrow I30m south east of St Mary's G	Church, Bicton	
DESIGNATION:	Scheduled Monument (No.1018056)	CONDITION:	Generally satisfactory but with significant localised problems
PRINCIPAL VULNERABILITY:	Arable clipping	TREND:	Declining
OWNER TYPE:	Private	CONTACT:	Principal Heritage at Risk Adviser 0117 975 0700
SITE NAME:	Two bowl barrows on Woodbury Common,	640m and 625m	east of Four Firs, Bicton
DESIGNATION:	Scheduled Monument (No.1018051)	CONDITION:	Generally satisfactory
			but with significant localised problems
PRINCIPAL VULNERABILITY:	Scrub/tree growth	TREND:	Declining
	D : .		D '

# PRIORITY (FOR BUILDINGS)

OWNER TYPE:

- A Immediate risk of further rapid deterioration or loss of fabric; no solution agreed.

  Immediate risk of further rapid deterioration or loss of fabric; solution agreed but not yet implemented.
- C Slow decay; no solution agreed.
- D Slow decay; solution agreed but not yet implemented.

Private

- E Under repair or in fair to good repair, but no user identified; or under threat of vacancy with no obvious new user (applicable only to buildings capable of beneficial use).
- F Repair scheme in progress and (where applicable) end use or user identified; functionally redundant buildings with new use agreed but not yet implemented.

CONTACT:

### **ABBREVIATIONS**

Principal Heritage at Risk Adviser

0117 975 0700

CA LB LPA NP RPG SM UA WHS

SITE NAME:	Bowl barrow 210m north east of Starved 0	Oak Cross, Bramp	ford Speke
DESIGNATION:	Scheduled Monument (No.1010633)	CONDITION:	Extensive significant problems
PRINCIPAL VULNERABILITY:	Arable ploughing	TREND:	Declining
OWNER TYPE:	Private	CONTACT:	Principal Heritage at Risk Adviser 0117 975 0700
SITE NAME:	Bowl barrow 320m north east of Starved (	Oak Cross, Bramp	ford Speke
DESIGNATION:	Scheduled Monument (No.1010632)	CONDITION:	Extensive significant problems
PRINCIPAL VULNERABILITY:	Arable ploughing	TREND:	Declining
OWNER TYPE:	Private	CONTACT:	Principal Heritage at Risk Adviser 0117 975 0700
SITE NAME:	Bowl barrow in Long Plantation, 610m nort	th east of Starved	Oak Cross, Brampford Speke
DESIGNATION:	Scheduled Monument (No.1010636)	CONDITION:	Extensive significant problems
PRINCIPAL VULNERABILITY:	Extensive animal burrowing	TREND:	Declining
OWNER TYPE:	Private	CONTACT:	Principal Heritage at Risk Adviser 0117 975 0700
SITE NAME:	Bowl barrow in Long Plantation, 680m nor	th east of Starved	Oak Cross, Brampford Speke
DESIGNATION:	Scheduled Monument (No.1010634)	CONDITION:	Extensive significant problems
PRINCIPAL VULNERABILITY:	Extensive animal burrowing	TREND:	Declining
OWNER TYPE:	Private	CONTACT:	Principal Heritage at Risk Adviser 0117 975 0700
SITE NAME:	Berry Cliff Camp, Branscombe		
DESIGNATION:	Scheduled Monument (No.1017772)	CONDITION:	Generally unsatisfactory with major localised problems
PRINCIPAL VULNERABILITY:	Scrub/tree growth	TREND:	Declining
OWNER TYPE:	Private	CONTACT:	Principal Heritage at Risk Adviser 0117 975 0700
SITE NAME:	Cross ridge dyke extending north and sour	th of The Three H	orse Shoes Inn, Branscombe
DESIGNATION:	Scheduled Monument (No.1017771)	CONDITION:	Extensive significant problems
PRINCIPAL VULNERABILITY:	Arable ploughing	TREND:	Declining
OWNER TYPE:	Private	CONTACT:	Principal Heritage at Risk Adviser 0117 975 0700
SITE NAME:	Prehistoric field system on the cliffs above	Littlecombe Shoo	t, Branscombe
DESIGNATION:	Scheduled Monument (No.1020710)	CONDITION:	Generally satisfactory but with minor localised problems
PRINCIPAL VULNERABILITY:	Coastal erosion	TREND:	Improving
OWNER TYPE:	Private	CONTACT:	Principal Heritage at Risk Adviser 0117 975 0700
SITE NAME:	Dolbury hillfort, 320m north of Killerton F	House, Broad Clyst	:
DESIGNATION:	Scheduled Monument (No.1017192)	CONDITION:	Generally satisfactory but with significant localised problems
PRINCIPAL VULNERABILITY:	Forestry	TREND:	Improving
OWNER TYPE:	Private	CONTACT:	Principal Heritage at Risk Adviser

- A Immediate risk of further rapid deterioration or loss of fabric; no solution agreed.

  B Immediate risk of further rapid deterioration or loss of fabric; solution agreed but not yet implemented.
- C Slow decay; no solution agreed.
- D Slow decay; solution agreed but not yet implemented.
- E Under repair or in fair to good repair, but no user identified; or under threat of vacancy with no obvious new user (applicable only to buildings capable of beneficial use).
- F Repair scheme in progress and (where applicable) end use or user identified; functionally redundant buildings with new use agreed but not yet implemented.

SITE NAME:	Ice house 210m north west of Killerton Ho	ouse, Broad Clyst	
DESIGNATION:	Scheduled Monument (No.1017191)	CONDITION:	Generally satisfactory but with significant localised problems
PRINCIPAL VULNERABILITY:	Collapse	TREND:	Declining
OWNER TYPE:	Private	CONTACT:	Principal Heritage at Risk Adviser 0117 975 0700
SITE NAME:	Sections of two deer park pales and a deer	park pond at Kill	erton Park, Broad Clyst
DESIGNATION:	Scheduled Monument (No.1017193)	CONDITION:	Generally unsatisfactory with major localised problems
PRINCIPAL VULNERABILITY:	Collapse	TREND:	Declining
OWNER TYPE:	Private	CONTACT:	Principal Heritage at Risk Adviser 0117 975 0700
SITE NAME:	Two bowl barrows at Big Wood, 580m sou	th west and 470m	south of Moorland Cottage, Exmouth
DESIGNATION:	Scheduled Monument (No.1017949)	CONDITION:	Generally satisfactory but with significant localised problems
PRINCIPAL VULNERABILITY:	Forestry	TREND:	Declining
OWNER TYPE:	Private	CONTACT:	Principal Heritage at Risk Adviser 0117 975 0700
SITE NAME:	Bowl barrow 20m north east of the B3174, on Farway Hill, Farway	forming part of a	round barrow cemetery
DESIGNATION:	Scheduled Monument (No.1010278)	CONDITION:	Generally satisfactory but with significant localised problems
PRINCIPAL VULNERABILITY:	Scrub/tree growth	TREND:	Declining
OWNER TYPE:	Private	CONTACT:	Principal Heritage at Risk Adviser 0117 975 0700
SITE NAME:	Bowl barrow 320m north west of Farway ( on Farway Hill, Farway	Castle, forming pa	rt of a dispersed barrow group
DESIGNATION:	Scheduled Monument (No.1010267)	CONDITION:	Extensive significant problems
PRINCIPAL VULNERABILITY:	Scrub/tree growth	TREND:	Declining
OWNER TYPE:	Private	CONTACT:	Principal Heritage at Risk Adviser 0117 975 0700
SITE NAME:	Bowl barrow 340m north west of Farway ( on Farway Hill, Farway	Castle, forming pa	rt of a dispersed barrow group
DESIGNATION:	Scheduled Monument (No.1010268)	CONDITION:	Generally unsatisfactory with major localised problems
PRINCIPAL VULNERABILITY:	Arable ploughing	TREND:	Declining
OWNER TYPE:	Private	CONTACT:	Principal Heritage at Risk Adviser 0117 975 0700
SITE NAME:	A bowl barrow 370m WNW of Ring-in-the on Gittisham Hill, Gittisham	-Mire, forming pai	rt of a round barrow cemetery
	Scheduled Monument (No.1014249)	CONDITION:	Generally unsatisfactory
DESIGNATION:	Scheduled Floridifient (No.1011217)		with major localised problems
DESIGNATION: PRINCIPAL VULNERABILITY:	Plant growth	TREND:	

- A Immediate risk of further rapid deterioration or loss of fabric; no solution agreed.

  B Immediate risk of further rapid deterioration or loss of fabric; solution agreed but not yet implemented.
- C Slow decay; no solution agreed.
- D Slow decay; solution agreed but not yet implemented.
- E Under repair or in fair to good repair, but no user identified; or under threat of vacancy with no obvious new user (applicable only to buildings capable of beneficial use).
- F Repair scheme in progress and (where applicable) end use or user identified; functionally redundant buildings with new use agreed but not yet implemented.

SITE NAME:	A bowl barrow 420m NNW of Ring-in-the on Gittisham Hill, Gittisham	-Mire, forming par	t of a round barrow cemetery
DESIGNATION:	Scheduled Monument (No.1014247)	CONDITION:	Generally unsatisfactory
			with major localised problems
PRINCIPAL VULNERABILITY:	Scrub/tree growth	TREND:	Declining
OWNER TYPE:	Private	CONTACT:	Principal Heritage at Risk Adviser 0117 975 0700
SITE NAME:	A bowl barrow 460m NNW of Ring-in-the on Gittisham Hill, Gittisham	-Mire, forming par	t of a round barrow cemetery
DESIGNATION:	Scheduled Monument (No.1014248)	CONDITION:	Generally satisfactory
SESIGI VIIIOIN.	Scheduled Floridinent (Fvo. 10 112 10)	CONDITION.	but with significant localised problems
PRINCIPAL VULNERABILITY:	Plant growth	TREND:	Declining
OWNER TYPE:	Private	CONTACT:	Principal Heritage at Risk Adviser
			0117 975 0700
SITE NAME:	A bowl barrow 500m WNW of Ring-in-the	-Mire, forming par	rt of a round barrow cemetery
DESIGNATION:	Scheduled Monument (No.1014250)	CONDITION:	Extensive significant problems
PRINCIPAL VULNERABILITY:	Plant growth	TREND:	Declining
OWNER TYPE:	Private	CONTACT:	Principal Heritage at Risk Adviser
			0117 975 0700
SITE NAME:	A bowl barrow 570m NNE of Putts Corne on Gittisham Hill, Gittisham	r, forming part of	a round barrow cemetery
DESIGNATION:	Scheduled Monument (No.1014254)	CONDITION:	Generally unsatisfactory
			with major localised problems
PRINCIPAL VULNERABILITY:	Plant growth	TREND:	Declining
OWNER TYPE:	Private	CONTACT:	Principal Heritage at Risk Adviser 0117 975 0700
SITE NAME:	A cairn 450m WNW of Putts Corner, form	ing part of a roun	d barrow cemetery
	on Gittisham Hill, Gittisham		
DESIGNATION:	Scheduled Monument (No.1014255)	CONDITION:	Generally unsatisfactory
	Canada (Anna a anna a the		with major localised problems
PRINCIPAL VULNERABILITY:	Scrub/tree growth Private	TREND:	Declining Principal Haritage at Rick Advisor
OWNER TYPE:	rivate	CONTACT:	Principal Heritage at Risk Adviser 0117 975 0700
SITE NAME:	A ring cairn and bowl barrow 540m NNE on Gittisham Hill, Gittisham	of Putts Corner, fo	orming part of a round barrow cemetery
DESIGNATION:			Conorally satisfactors
DESIGNATION:	Scheduled Monument (No.1014253)	CONDITION:	Generally satisfactory but with significant localised problems
PRINCIPAL VULNERABILITY:	Scrub/tree growth	TREND:	Declining
MINCIPAL VOLNERABILITY:	Private	CONTACT:	Principal Heritage at Risk Adviser
ZYYYAEIN III E.	Tivate	CONTACT.	0117 975 0700
		east of Putts Cor	ner, forming part of a round barrow ceme
SITE NAME:	An enclosure and two bowl barrows 180m on Gittisham Hill, Gittisham		
		CONDITION:	Generally unsatisfactory
DESIGNATION:	on Gittisham Hill, Gittisham Scheduled Monument (No.1014252)		
SITE NAME:  DESIGNATION:  PRINCIPAL VULNERABILITY:  OWNER TYPE:	on Gittisham Hill, Gittisham	CONDITION:	Generally unsatisfactory with major localised problems

- A Immediate risk of further rapid deterioration or loss of fabric; no solution agreed.

  B Immediate risk of further rapid deterioration or loss of fabric; solution agreed but not yet implemented.
- C Slow decay; no solution agreed.
- D Slow decay; solution agreed but not yet implemented.
- E Under repair or in fair to good repair, but no user identified; or under threat of vacancy with no obvious new user (applicable only to buildings capable of beneficial use).
- F Repair scheme in progress and (where applicable) end use or user identified; functionally redundant buildings with new use agreed but not yet implemented.

SITE NAME:	Two bowl barrows, 220m ESE of Putts Cor on Gittisham Hill, Gittisham	ner, forming part o	of a round barrow cemetery
DESIGNATION:	Scheduled Monument (No.1014251)	CONDITION:	Generally satisfactory but with significant localised problems
PRINCIPAL VULNERABILITY:	Scrub/tree growth	TREND:	Declining
OWNER TYPE:	Private	CONTACT:	Principal Heritage at Risk Adviser 0117 975 0700
SITE NAME:	Dumpdon Camp, Luppitt		
DESIGNATION:	Scheduled Monument (No.1018851)	CONDITION:	Generally satisfactory but with significant localised problems
PRINCIPAL VULNERABILITY:	Plant growth	TREND:	Declining
OWNER TYPE:	Private	CONTACT:	Principal Heritage at Risk Adviser 0117 975 0700
SITE NAME:	Three bowl barrows on Lympstone Comm	on, 500m west of	Fryingpans, Lympstone
DESIGNATION:	Scheduled Monument (No.1020014)	CONDITION:	Generally satisfactory
	,		but with minor localised problems
PRINCIPAL VULNERABILITY: OWNER TYPE:	Localised/limited animal burrowing Private	TREND: CONTACT:	Declining Principal Heritage at Risk Adviser 0117 975 0700
SITE NAME:	Membury Castle, Membury		
DESIGNATION:	Scheduled Monument (No.1017951)	CONDITION:	Extensive significant problems
PRINCIPAL VULNERABILITY:	Plant growth	TREND:	Declining
OWNER TYPE:	Private	CONTACT:	Principal Heritage at Risk Adviser 0117 975 0700
SITE NAME:	Musbury Castle, Musbury		
DESIGNATION:	Scheduled Monument (No.1016793)	CONDITION:	Generally unsatisfactory with major localised problems
PRINCIPAL VULNERABILITY:	Plant growth	TREND:	Declining
OWNER TYPE:	Private	CONTACT:	Principal Heritage at Risk Adviser 0117 975 0700
SITE NAME:	Cursus, long mortuary enclosure, ring ditch 700m east of Netherexe Barton, Nether Ex		ated cropmarks
DECICALATION I	Scheduled Monument (No.1014144)		Extensive significant problems
DESIGNATION: PRINCIPAL VULNERABILITY:	Arable ploughing	CONDITION: TREND:	Declining
OWNER TYPE:	Private	CONTACT:	Principal Heritage at Risk Adviser 0117 975 0700
SITE NAME:	Two bowl barrows north of Green Lane, 4.	30m and 330m we	est of Rewe Cross, Nether Exe
DESIGNATION:	Scheduled Monument (No.1016565)	CONDITION:	Extensive significant problems
PRINCIPAL VULNERABILITY:	Arable ploughing	TREND:	Declining
OWNER TYPE:	Private	CONTACT:	Principal Heritage at Risk Adviser 0117 975 0700
SITE NAME:	Round barrow cemetery on Venn Ottery H Newton Poppleford and Harpford	lill, 660m south ea	ast of Happy Valley,
DESIGNATION:	Scheduled Monument (No.1017476)	CONDITION:	Extensive significant problems
PRINCIPAL VULNERABILITY:	Plant growth	TREND:	Declining
OWNER TYPE:	Private	CONTACT:	Principal Heritage at Risk Adviser

- A Immediate risk of further rapid deterioration or loss of fabric; no solution agreed.
   B Immediate risk of further rapid deterioration or loss of fabric; solution agreed but not yet implemented.
- C Slow decay; no solution agreed.
- Slow decay; solution agreed but not yet implemented.
- E Under repair or in fair to good repair, but no user identified; or under threat of vacancy with no obvious new user (applicable only to buildings capable of beneficial use).
- Repair scheme in progress and (where applicable) end use or user identified; functionally redundant buildings with new use agreed but not yet implemented.

# 2011 priority categories are given in brackets.

Principal Autherability  Scrib/tree growth  Trend:  Government or Agency  Contact:  Principal Heritage at Risk Adviser 0117 975 0700  STEINAME:  Promontory fort on Seaton Down, Seaton  Scheduled Monument (No.1017776)  Condition  Generally satisfactory but with significant localised problems  RINCEAL WALNEABBLITY:  Moderate stock erosion  TREND:  Declining  CONTACT:  Private  The Beacon on Shute Hill, 200m north east of Rowlands, Shute  DESCRIPTION  Scheduled Monument (No.1020312)  CONDITION:  Generally satisfactory but with significant localised problems  Private  Deterioration — in need of management  TREND:  Declining  OWNERTYPE:  Private  A bowl barrow I20m south west of Ring-in-the-Mire, forming part of a round barrow cemetery on Gittisham Hill, Sidmouth  DESCRIPTION  Scheduled Monument (No.1014246)  CONDITION:  Generally satisfactory but with significant localised problems  Private  CONTACT:  Principal Heritage at Risk Adviser 0117 975 0700  STEINAME:  A bowl barrow I20m south west of Ring-in-the-Mire, forming part of a round barrow cemetery on Gittisham Hill, Sidmouth  DESCRIPTION  Scheduled Monument (No.1014246)  CONDITION:  Generally unsatisfactory with major localised problems  Private  CONTACT:  Private  CONTACT:  Private  Private  Private  CONTACT:  Private  Private  CONTACT:  Private  CONTACT:  Private  CONTACT:  Private  CONTACT:  Private  Private  CONTACT:  Private  Private  Private  CONTACT:  Private  Pr	SITE NAME:	High Peak camp, Sidmouth, Otterton		
Improving   Imp	DESIGNATION:	Scheduled Monument (No.1003887)	CONDITION:	Generally unsatisfactory
Belbury Castle, Ottery St Mary  Belbury Castle, Ottery St Mary  Benezie Manifement (No.1017774) CONDITION Unknown  Private Controct Principal Heritage at Risk Adviser 0117 975 0700  Brit Name Bowl barrow in Lee's Plantation, East Hill, 560m east of Higher Rill Farm, Ottery St Mary  DESCANDION Scheduled Monument (No.1017773) CONDITION Generally satisfactory but with significant localised problems  Personal Manifement or Agency Controct Principal Heritage at Risk Adviser 0117 975 0700  Brit Name Bowl barrow for on Seaton Down, Seaton  Descandion Scheduled Monument (No.1017776) CONDITION Generally satisfactory but with significant localised problems  Brit Name Promontory fort on Seaton Down, Seaton  Descandion Scheduled Monument (No.1017776) CONDITION Generally satisfactory but with significant localised problems  Private Controct Principal Heritage at Risk Adviser 0117 975 0700  Brit Name Private Controct Online Descandor De				with major localised problems
Belbury Castle, Ottery St Mary  DESCANSION  Scheduled Monument (No.1017774)  CONDITION  DIVISION  Brit NAME  Bowl barrow in Lee's Plantation, East Hill, 560m east of Higher Rill Farm, Ottery St Mary  DESCANSION  Scheduled Monument (No.1017773)  DESCANSION  DESCANSION  Scheduled Monument (No.1017776)  DESCANSION  Scheduled Monument (No.1017776)  DESCANSION  Scheduled Monument (No.1017776)  DESCANSION  Scheduled Monument (No.1017776)  DESCANSION  The Beacon on Shute Hill, 200m north east of Rowlands, Shute  DESCANSION  The Beacon on Shute Hill, 200m north east of Rowlands, Shute  DESCANSION  Scheduled Monument (No.1020312)  DESCANSION  Descansion  Scheduled Monument (No.1020312)  DESCANSION  Scheduled Monument (No.101020312)  DESCANSION  DESCANSION  Scheduled Monument (No.101020312)  DESCANSION  DESCANSION	PRINCIPAL VULNERABILITY:	Coastal erosion	TREND:	
Scheduled Monument (No.1017774) CONDITION Unknown Principal Heritage at Risk Adviser Others time. Scheduled Monument (No.1017773) CONDITION OWNERSTYPE  Bowl barrow in Lee's Plantation, East Hill, 560m east of Higher Rill Farm, Ottery St Mary DESCRIPTION Scheduled Monument (No.1017773) CONDITION Scheduled Monument (No.1017773) CONDITION Scheduled Monument (No.1017773) CONDITION Scheduled Monument (No.1017773) Declining Generally satisfactory but with significant localised problems PRINCIPAL VALNEMBURD: Scheduled Monument (No.1017776) CONDITION Scheduled Monument (No.1020312) CONDITION Scheduled Monument (No.1014246) CONDITION Scheduled Monument (No.1014	OWNER TYPE:	Private	CONTACT:	
Private South Tree growth Tree Control Private Control Private Control Private Control Private Private Control Private	SITE NAME:	Belbury Castle, Ottery St Mary		
Description  Bowl barrow in Lee's Plantation, East Hill, 560m east of Higher Rill Farm, Ottery St Mary  Description  Scheduled Monument (No.1017773)  Description  Scheduled Monument (No.1017773)  Description  Generally satisfactory but with significant localised problems  Proconsistive  Government or Agency  Control  Private  Promontory fort on Seaton Down, Seaton  Description  D	DESIGNATION:	Scheduled Monument (No.1017774)	CONDITION:	Unknown
Bowl barrow in Lee's Plantation, East Hill, 560m east of Higher Rill Farm, Ottery St Mary  Scheduled Monument (No.1017773)  CONDINCE  Generally satisfactory but with significant localised problems  Declining  Government or Agency  CONDINCE  Promontory fort on Seaton Down, Seaton  Scheduled Monument (No.1017776)  CONDINCE  Scheduled Monument (No.1017776)  CONDINCE  Promontory fort on Seaton Down, Seaton  Scheduled Monument (No.1017776)  CONDINCE  WHICHAI VULNEVABUITY  Moderate stock erosion  INRID  Declining  Private  CONTACT  Principal Heritage at Risk Adviser 0117 975 0700  Declining  Private  The Beacon on Shute Hill, 200m north east of Rowlands, Shute  Declining  Scheduled Monument (No.1020312)  CONDINCE  The Beacon on Shute Hill, 200m north east of Rowlands, Shute  Declining  Private  Deterioration — in need of management  TIEND  Declining  Private  Deterioration — in need of management  TIEND  Declining  Private  Private  A bowl barrow 120m south west of Ring-in-the-Mire, forming part of a round barrow cemetery on Gittisham Hill, Sidmouth  Declining  Private  A bowl barrow 120m south west of Ring-in-the-Mire, forming part of a round barrow cemetery on Gittisham Hill, Sidmouth  Declining  Private  Private  Two Declining  Private  Declining  Private  Declining  Private  Two Declining  Private  Declining  Private  Two Declining  Private  Two Declining  Private  Declining  Private  Declining  Private  Declining  Private  Declining  Private  Declining	PRINCIPAL VULNERABILITY:	Scrub/tree growth	TREND:	Unknown
Scheduled Monument (No.1017773)  CONDITION  Generally satisfactory but with significant localised problems personal from the property of the p	OWNER TYPE:	Private	CONTACT:	
Dut with significant localised problems Control Trend Declining Connective Government or Agency  Promontory fort on Seaton Down, Seaton Description  Stremans Scheduled Monument (No.1017776) Condition Control Trend Declining Control Principal Heritage at Risk Adviser O117 975 0700  The Beacon on Shute Hill, 200m north east of Rowlands, Shute Description Control Principal Heritage at Risk Adviser O117 975 0700  The Beacon on Shute Hill, 200m north east of Rowlands, Shute Description Control Control Declining Control Control Declining Control Control Declining Control Control Declining Control Control Control Declining Control Control Control Control Declining Control Cont	SITE NAME:	Bowl barrow in Lee's Plantation, East Hill, 56	0m east of Highe	er Rill Farm, Ottery St Mary
Government or Agency  CONTACT: Principal Heritage at Risk Adviser 0117 975 0700  STEINAME: Promontory fort on Seaton Down, Seaton  DESCRIPTION: Scheduled Monument (No.1017776)  CONDITION: Generally satisfactory but with significant localised problems principal Huntage at Risk Adviser 0117 975 0700  TREND: Declining  OWNERTYPE: Private  The Beacon on Shute Hill, 200m north east of Rowlands, Shute  DESCRIPTION: Scheduled Monument (No.1020312)  STEINAME: The Beacon on Shute Hill, 200m north east of Rowlands, Shute  DESCRIPTION: Generally satisfactory but with significant localised problems principal Huntage at Risk Adviser 0117 975 0700  STEINAME: Deterioration — in need of management TREND: Declining OWNERTYPE  Private  A bowl barrow 120m south west of Ring-in-the-Mire, forming part of a round barrow cemetery on Gittisham Hill, Sidmouth  DESCRIPTION: Scheduled Monument (No.1014246)  CONDITION: Generally unsatisfactory with major localised problems  PRINCIPAL WALNERABILITY: Details of problems  PRINCIPAL WALNERABILITY: Declining  OWNERTYPE: Private  Two bowl barrows to the north west of Roncombe Gate Farm, forming part of a dispersed barrow group on Farway Hill, Sidmouth  Scheduled Monument (No.1010271)  CONDITION: Extensive significant problems  PRINCIPAL WALNERABILITY: Other  Trend: Declining  OWNERTYPE: Private  Two bowl barrows to the north west of Roncombe Gate Farm, forming part of a dispersed barrow group on Farway Hill, Sidmouth  Scheduled Monument (No.1010271)  CONDITION: Extensive significant problems  PRINCIPAL WALNERABILITY: Other  OWNERTYPE: Private  Private CONDITION: Extensive significant problems  PRINCIPAL WALNERABILITY: Other  OWNERTYPE: Private  Private CONDITION: Principal Heritage at Risk Adviser	DESIGNATION:	Scheduled Monument (No.1017773)	CONDITION:	Generally satisfactory but with significant localised problems
STEENAME Promontory fort on Seaton Down, Seaton  DESIGNATION: Scheduled Monument (No.1017776) CONDITION: Generally satisfactory but with significant localised problems  PRENCIPAL VILLIERABUTY: Moderate stock erosion TREND: Declining  OWNERTYPE: Private CONTACT: Principal Heritage at Risk Adviser  O117 975 0700  THE Beacon on Shute Hill, 200m north east of Rowlands, Shute  DESIGNATION: Scheduled Monument (No.1020312) CONDITION: Generally satisfactory but with significant localised problems  PRENCIPAL VILLIERABUTY: Deterioration — in need of management TREND: Declining  OWNERTYPE: Private CONTACT: Principal Heritage at Risk Adviser  O117 975 0700  STEENAME: A bowl barrow 120m south west of Ring-in-the-Mire, forming part of a round barrow cemetery on Gittisham Hill, Sidmouth  DESIGNATION: Scheduled Monument (No.1014246) CONDITION: Generally unsatisfactory with major localised problems  PRINCIPAL VILLIERABUTY: Plant growth TREND: Declining  OWNERTYPE: Private CONTACT: Principal Heritage at Risk Adviser  O117 975 0700  STEENAME: Two bowl barrows to the north west of Roncombe Gate Farm, forming part of a dispersed barrow group on Farway Hill, Sidmouth  DESIGNATION: Scheduled Monument (No.1010271) CONDITION: Extensive significant problems  DESIGNATION: Private CONTACT: Principal Heritage at Risk Adviser	PRINCIPAL VULNERABILITY:		TREND:	-
Scheduled Monument (No.1017776)  Scheduled Monument (No.1020312)  Scheduled Monument (No.10104246)  Scheduled Monument (No.1014246)	OWNER TYPE:	Government or Agency	CONTACT:	
Dut with significant localised problems PRINCIPAL WILHERABILITY: Moderate stock erosion  TREND: Declining  OWNERTYPE: Private  The Beacon on Shute Hill, 200m north east of Rowlands, Shute  DESIGNATION: Scheduled Monument (No.1020312)  Scheduled Monument (No.1020312)  Deterioration – in need of management  Private  Deterioration – in need of management  TREND: Declining  OWNERTYPE: Private  A bowl barrow 120m south west of Ring-in-the-Mire, forming part of a round barrow cemetery on Gittisham Hill, Sidmouth  DESIGNATION: Scheduled Monument (No.1014246)  DESIGNATION: Scheduled Monument (No.1014246)  DESIGNATION: Plant growth  TREND: Declining  OWNERTYPE: Private  CONTACT: Principal Heritage at Risk Adviser  0117 975 0700  STEENAME: Declining  OWNERTYPE: Private  CONTACT: Principal Heritage at Risk Adviser  0117 975 0700  STEENAME: Scheduled Monument (No.1014246)  DESIGNATION: Declining  OWNERTYPE: Private  CONTACT: Principal Heritage at Risk Adviser  0117 975 0700  STEENAME: Two bowl barrows to the north west of Roncombe Gate Farm, forming part of a dispersed barrow group on Farway Hill, Sidmouth  DESIGNATION: Scheduled Monument (No.1010271)  CONDITION: Extensive significant problems  PRINCIPAL VULNERABILITY: Other  TREND: Declining  OWNERTYPE: Private	SITE NAME:	Promontory fort on Seaton Down, Seaton		
Private  The Beacon on Shute Hill, 200m north east of Rowlands, Shute  DESIGNATION:  Scheduled Monument (No.1020312)  CONDITION:  Generally satisfactory but with significant localised problems  PRINCIPAL VULNERABILITY:  Deterioration — in need of management  TREND:  Declining  OWNERTYPE  Private  A bowl barrow I20m south west of Ring-in-the-Mire, forming part of a round barrow cemetery on Gittisham Hill, Sidmouth  DESIGNATION:  Scheduled Monument (No.1014246)  CONDITION:  Generally unsatisfactory with major localised problems  PRINCIPAL VULNERABILITY:  Plant growth  TREND:  Declining  OWNERTYPE  Private  Two bowl barrows to the north west of Roncombe Gate Farm, forming part of a dispersed barrow group on Farway Hill, Sidmouth  DESIGNATION:  Scheduled Monument (No.1010271)  CONDITION:  Extensive significant problems  PRINCIPAL VULNERABILITY:  Other  TREND:  Declining  OWNERTYPE  Private  CONDITION:  Extensive significant problems  Private  Other  TREND:  Declining  OWNERTYPE  Private  Private  CONDITION:  Extensive significant problems  PRINCIPAL VULNERABILITY:  Other  TREND:  Declining  OWNERTYPE  Private  Private  Private  CONDITION:  Extensive significant problems	DESIGNATION:	Scheduled Monument (No.1017776)	CONDITION:	Generally satisfactory but with significant localised problems
STE NAME:  The Beacon on Shute Hill, 200m north east of Rowlands, Shute  DESIGNATION:  Scheduled Monument (No.1020312)  CONDITION: Designation: Designation: Designation: Deterioration — in need of management TREND: Declining OWNERTYPE Private  A bowl barrow 120m south west of Ring-in-the-Mire, forming part of a round barrow cemetery on Gittisham Hill, Sidmouth  DESIGNATION: Scheduled Monument (No.1014246) DESIGNATION:	PRINCIPAL VULNERABILITY:	Moderate stock erosion	TREND:	-
DESIGNATION:  Scheduled Monument (No.1020312)  CONDITION:  Generally satisfactory but with significant localised problems  PRINCIPAL VULNERABILITY:  Deterioration — in need of management  TREND:  Declining  Private  CONTACT:  Principal Heritage at Risk Adviser 0117 975 0700  STE NAME:  A bowl barrow 120m south west of Ring-in-the-Mire, forming part of a round barrow cemetery on Gittisham Hill, Sidmouth  DESIGNATION:  Scheduled Monument (No.1014246)  CONDITION:  Generally unsatisfactory with major localised problems  PRINCIPAL VULNERABILITY:  Plant growth  TREND:  Declining  OWNER TYPE  Private  CONTACT:  Principal Heritage at Risk Adviser 0117 975 0700  STE NAME:  Two bowl barrows to the north west of Roncombe Gate Farm, forming part of a dispersed barrow group on Farway Hill, Sidmouth  DESIGNATION:  Scheduled Monument (No.1010271)  CONDITION:  Extensive significant problems  PRINCIPAL VULNERABILITY:  Other  TREND:  Declining  OWNER TYPE  Private  CONTACT:  Principal Heritage at Risk Adviser  OTHER TREND:  Declining  OWNER TYPE  Private  CONTACT:  Principal Heritage at Risk Adviser	OWNER TYPE:	Private	CONTACT:	
Deterioration — in need of management  TREND: Declining  OWNERTYPE: Private Private  A bowl barrow I20m south west of Ring-in-the-Mire, forming part of a round barrow cemetery on Gittisham Hill, Sidmouth  DESIGNATION: Scheduled Monument (No.1014246)  CONDITION: Generally unsatisfactory with major localised problems  PRINCIPAL VULNERABILITY: Plant growth TREND: Declining  OWNERTYPE: Private  Two bowl barrows to the north west of Roncombe Gate Farm, forming part of a dispersed barrow group on Farway Hill, Sidmouth  DESIGNATION: Scheduled Monument (No.1010271)  DESIGNATION: DESIGNATION: Scheduled Monument (No.1010271)  CONDITION: Extensive significant problems  PRINCIPAL VULNERABILITY: Other TREND: Declining  OWNERTYPE: Private  CONTACT: Principal Heritage at Risk Adviser  OTHERD: Declining  OWNERTYPE: Private  Private  Declining  OWNERTYPE: Private	SITE NAME:	The Beacon on Shute Hill, 200m north east	of Rowlands, Shu	ite
OWNERTYPE Private CONTACT: Principal Heritage at Risk Adviser 0117 975 0700  SITE NAME: A bowl barrow 120m south west of Ring-in-the-Mire, forming part of a round barrow cemetery on Gittisham Hill, Sidmouth  DESIGNATION: Scheduled Monument (No.1014246) CONDITION: Generally unsatisfactory with major localised problems  PRINCIPAL VULNERABILITY: Plant growth TREND: Declining  OWNER TYPE: Private CONTACT: Principal Heritage at Risk Adviser 0117 975 0700  SITE NAME: Two bowl barrows to the north west of Roncombe Gate Farm, forming part of a dispersed barrow group on Farway Hill, Sidmouth  DESIGNATION: Scheduled Monument (No.1010271) CONDITION: Extensive significant problems  PRINCIPAL VULNERABILITY: Other TREND: Declining  OWNER TYPE: Private CONTACT: Principal Heritage at Risk Adviser	DESIGNATION:	Scheduled Monument (No.1020312)	CONDITION:	Generally satisfactory but with significant localised problems
A bowl barrow I20m south west of Ring-in-the-Mire, forming part of a round barrow cemetery on Gittisham Hill, Sidmouth  DESIGNATION: Scheduled Monument (No.1014246) CONDITION: Generally unsatisfactory with major localised problems  PRINCIPAL VULNERABILITY: Plant growth TREND: Declining  OWNER TYPE: Private CONTACT: Principal Heritage at Risk Adviser  0117 975 0700  SITE NAME: Two bowl barrows to the north west of Roncombe Gate Farm, forming part of a dispersed barrow group on Farway Hill, Sidmouth  DESIGNATION: Scheduled Monument (No.1010271) CONDITION: Extensive significant problems  PRINCIPAL VULNERABILITY: Other TREND: Declining  OWNER TYPE: Private CONTACT: Principal Heritage at Risk Adviser	PRINCIPAL VULNERABILITY:	-	TREND:	
on Gittisham Hill, Sidmouth  DESIGNATION: Scheduled Monument (No.1014246) CONDITION: Generally unsatisfactory with major localised problems  PRINCIPAL VULNERABILITY: Plant growth  OWNER TYPE: Private  Two bowl barrows to the north west of Roncombe Gate Farm, forming part of a dispersed barrow group on Farway Hill, Sidmouth  DESIGNATION: Scheduled Monument (No.1010271) CONDITION: Extensive significant problems  PRINCIPAL VULNERABILITY: Other  TREND: Declining  OWNER TYPE: Private  Private  Private  Principal Heritage at Risk Adviser	OWNER TYPE:	Private	CONTACT:	
with major localised problems  PRINCIPAL VULNERABILITY: Plant growth  Private  Private  Two bowl barrows to the north west of Roncombe Gate Farm, forming part of a dispersed barrow group on Farway Hill, Sidmouth  DESIGNATION: Scheduled Monument (No.1010271)  Scheduled Monument (No.1010271)  Other  Trend: Declining  Owner type: Private  With major localised problems  Declining  Ontact: Principal Heritage at Risk Adviser  Ontact: Principal Heritage at Risk Adviser	SITE NAME:			
PRINCIPAL VULNERABILITY: Plant growth Private Private Private Private Private  Two bowl barrows to the north west of Roncombe Gate Farm, forming part of a dispersed barrow group on Farway Hill, Sidmouth  DESIGNATION: Scheduled Monument (No.1010271) Declining  CONDITION: Extensive significant problems PRINCIPAL VULNERABILITY: Other TREND: Declining  OWNER TYPE: Private Private Private Principal Heritage at Risk Adviser	DESIGNATION:	Scheduled Monument (No.1014246)	CONDITION:	Generally unsatisfactory
Private CONTACT: Principal Heritage at Risk Adviser 0117 975 0700  Two bowl barrows to the north west of Roncombe Gate Farm, forming part of a dispersed barrow group on Farway Hill, Sidmouth  DESIGNATION: Scheduled Monument (No.1010271) CONDITION: Extensive significant problems  PRINCIPAL VULNERABILITY: Other TREND: Declining  DOWNER TYPE: Private CONTACT: Principal Heritage at Risk Adviser				
Two bowl barrows to the north west of Roncombe Gate Farm, forming part of a dispersed barrow group on Farway Hill, Sidmouth  DESIGNATION: Scheduled Monument (No.1010271) CONDITION: Extensive significant problems  PRINCIPAL VULNERABILITY: Other TREND: Declining  OWNER TYPE: Private CONTACT: Principal Heritage at Risk Adviser		-		
forming part of a dispersed barrow group on Farway Hill, Sidmouth  DESIGNATION: Scheduled Monument (No.1010271) CONDITION: Extensive significant problems  PRINCIPAL VULNERABILITY: Other Trend: Declining  OWNER TYPE: Private CONTACT: Principal Heritage at Risk Adviser	OWNER TYPE:	Private	CONTACT:	
PRINCIPAL VULNERABILITY: Other TREND: Declining owner type: Private contact: Principal Heritage at Risk Adviser	SITE NAME:	•		
OWNERTYPE: Private CONTACT: Principal Heritage at Risk Adviser		Scheduled Monument (No 1010271)	CONDITION:	Extensive significant problems
	DESIGNATION:	Scheduled Floridifient (140.1010271)		
		,	TREND:	
	PRINCIPAL VULNERABILITY:	Other		Declining

- A Immediate risk of further rapid deterioration or loss of fabric; no solution agreed.

  B Immediate risk of further rapid deterioration or loss of fabric; solution agreed but not yet implemented.
- C Slow decay; no solution agreed.
- D Slow decay; solution agreed but not yet implemented.
- E Under repair or in fair to good repair, but no user identified; or under threat of vacancy with no obvious new user (applicable only to buildings capable of beneficial use).
- F Repair scheme in progress and (where applicable) end use or user identified; functionally redundant buildings with new use agreed but not yet implemented.

SITE NAME:	Stockland Great Castle, Stockland		
DESIGNATION:	Scheduled Monument (No.1017952)	CONDITION:	Extensive significant problems
PRINCIPAL VULNERABILITY:	Arable ploughing	TREND:	Declining
OWNER TYPE:	Private	CONTACT:	Principal Heritage at Risk Adviser
			0117 975 0700
SITE NAME:	Bowl barrow 470m east of Fortescue, Stok	e Canon	
DESIGNATION:	Scheduled Monument (No.1016564)	CONDITION:	Extensive significant problems
PRINCIPAL VULNERABILITY:	Arable ploughing	TREND:	Declining
OWNER TYPE:	Private	CONTACT:	Principal Heritage at Risk Adviser
			0117 975 0700
SITE NAME:	Roman villa 300yds (270m) SSW of Holcor	mbe Farm, Uplyme	
DESIGNATION:	Scheduled Monument (No.1002558)	CONDITION:	Extensive significant problems
PRINCIPAL VULNERABILITY:	Other	TREND:	Declining
OWNER TYPE:	Private	CONTACT:	Principal Heritage at Risk Adviser
			0117 975 0700
SITE NAME:	Trinity Beacon, Uplyme		
DESIGNATION:	Scheduled Monument (No.1017950)	CONDITION:	Generally satisfactory
	` ,		but with significant localised problems
PRINCIPAL VULNERABILITY:	Plant growth	TREND:	Declining
OWNER TYPE:	Private	CONTACT:	Principal Heritage at Risk Adviser
			0117 075 0700
			0117 975 0700
SITE NAME:	Bowl barrow 280m NNE of Starved Oak C	Cross, Upton Pyne	0117 975 0700
SITE NAME: DESIGNATION:	Scheduled Monument (No.1010638)	Cross, Upton Pyne	Extensive significant problems
DESIGNATION: PRINCIPAL VULNERABILITY:	Scheduled Monument (No.1010638)  Arable ploughing	CONDITION: TREND:	Extensive significant problems Declining
DESIGNATION:	Scheduled Monument (No.1010638)	CONDITION:	Extensive significant problems
DESIGNATION: PRINCIPAL VULNERABILITY:	Scheduled Monument (No.1010638)  Arable ploughing	CONDITION: TREND: CONTACT:	Extensive significant problems Declining Principal Heritage at Risk Adviser
DESIGNATION: PRINCIPAL VULNERABILITY: DWNER TYPE:	Scheduled Monument (No.1010638) Arable ploughing Private  Bowl barrow 300m SSE of Stevenstone Far	CONDITION: TREND: CONTACT:	Extensive significant problems Declining Principal Heritage at Risk Adviser 0117 975 0700
DESIGNATION: PRINCIPAL VULNERABILITY: DWNER TYPE: SITE NAME:	Scheduled Monument (No.1010638) Arable ploughing Private  Bowl barrow 300m SSE of Stevenstone Far Scheduled Monument (No.1015973)	CONDITION: TREND: CONTACT:	Extensive significant problems Declining Principal Heritage at Risk Adviser
DESIGNATION: PRINCIPAL VULNERABILITY: DWNER TYPE:  SITE NAME: DESIGNATION:	Scheduled Monument (No.1010638) Arable ploughing Private  Bowl barrow 300m SSE of Stevenstone Far	CONDITION: TREND: CONTACT:  rm, Upton Pyne  CONDITION:	Extensive significant problems Declining Principal Heritage at Risk Adviser 0117 975 0700  Extensive significant problems
DESIGNATION: PRINCIPAL VULNERABILITY: DWNER TYPE: SITE NAME: DESIGNATION: PRINCIPAL VULNERABILITY:	Scheduled Monument (No.1010638) Arable ploughing Private  Bowl barrow 300m SSE of Stevenstone Far Scheduled Monument (No.1015973) Arable ploughing	CONDITION: TREND: CONTACT:  rm, Upton Pyne  CONDITION: TREND:	Extensive significant problems Declining Principal Heritage at Risk Adviser 0117 975 0700  Extensive significant problems Declining
DESIGNATION: PRINCIPAL VULNERABILITY: DWNER TYPE: SITE NAME: DESIGNATION: PRINCIPAL VULNERABILITY:	Scheduled Monument (No.1010638) Arable ploughing Private  Bowl barrow 300m SSE of Stevenstone Far Scheduled Monument (No.1015973) Arable ploughing	CONDITION: TREND: CONTACT:  Tm, Upton Pyne CONDITION: TREND: CONTACT:	Extensive significant problems Declining Principal Heritage at Risk Adviser 0117 975 0700  Extensive significant problems Declining Principal Heritage at Risk Adviser
DESIGNATION: PRINCIPAL YULNERABILITY: DWNER TYPE:  SITE NAME: DESIGNATION: PRINCIPAL YULNERABILITY: DWNER TYPE:	Scheduled Monument (No.1010638) Arable ploughing Private  Bowl barrow 300m SSE of Stevenstone Far Scheduled Monument (No.1015973) Arable ploughing Private  Bowl barrow 350m NNE of Starved Oak C	CONDITION: TREND: CONTACT:  Tm, Upton Pyne CONDITION: TREND: CONTACT:	Extensive significant problems Declining Principal Heritage at Risk Adviser 0117 975 0700  Extensive significant problems Declining Principal Heritage at Risk Adviser 0117 975 0700
DESIGNATION: PRINCIPAL VULNERABILITY: DWNER TYPE:  SITE NAME: DESIGNATION: PRINCIPAL VULNERABILITY: DWNER TYPE:	Scheduled Monument (No.1010638) Arable ploughing Private  Bowl barrow 300m SSE of Stevenstone Far Scheduled Monument (No.1015973) Arable ploughing Private  Bowl barrow 350m NNE of Starved Oak C Scheduled Monument (No.1010639)	CONDITION: TREND: CONTACT:  Tm, Upton Pyne CONDITION: TREND: CONTACT:	Extensive significant problems Declining Principal Heritage at Risk Adviser 0117 975 0700  Extensive significant problems Declining Principal Heritage at Risk Adviser 0117 975 0700  Extensive significant problems
DESIGNATION:  PRINCIPAL YULNERABILITY:  DWNER TYPE:  SITE NAME:  DESIGNATION:  DWNER TYPE:  SITE NAME:  DWNER TYPE:	Scheduled Monument (No.1010638) Arable ploughing Private  Bowl barrow 300m SSE of Stevenstone Far Scheduled Monument (No.1015973) Arable ploughing Private  Bowl barrow 350m NNE of Starved Oak C	CONDITION: TREND: CONTACT:  TM, Upton Pyne CONDITION: TREND: CONTACT:  CONTACT:	Extensive significant problems Declining Principal Heritage at Risk Adviser 0117 975 0700  Extensive significant problems Declining Principal Heritage at Risk Adviser 0117 975 0700  Extensive significant problems Declining
DESIGNATION: PRINCIPAL VULNERABILITY: DWNER TYPE:  DESIGNATION: PRINCIPAL VULNERABILITY: DWNER TYPE:  DESIGNATION: PRINCIPAL VULNERABILITY: DESIGNATION: PRINCIPAL VULNERABILITY:	Scheduled Monument (No.1010638) Arable ploughing Private  Bowl barrow 300m SSE of Stevenstone Far Scheduled Monument (No.1015973) Arable ploughing Private  Bowl barrow 350m NNE of Starved Oak C Scheduled Monument (No.1010639) Arable ploughing	CONDITION: TREND: CONTACT:  TM, Upton Pyne  CONDITION: TREND: CONTACT:  Cross, Upton Pyne  CONDITION: TREND:	Extensive significant problems Declining Principal Heritage at Risk Adviser 0117 975 0700  Extensive significant problems Declining Principal Heritage at Risk Adviser 0117 975 0700  Extensive significant problems
DESIGNATION: PRINCIPAL VULNERABILITY: DWNER TYPE:  DESIGNATION: PRINCIPAL VULNERABILITY: DWNER TYPE:  DESIGNATION: PRINCIPAL VULNERABILITY: DESIGNATION: PRINCIPAL VULNERABILITY:	Scheduled Monument (No.1010638) Arable ploughing Private  Bowl barrow 300m SSE of Stevenstone Far Scheduled Monument (No.1015973) Arable ploughing Private  Bowl barrow 350m NNE of Starved Oak C Scheduled Monument (No.1010639) Arable ploughing	CONDITION: TREND: CONTACT:  TM, Upton Pyne  CONDITION: TREND: CONTACT:  CONTACT:  CONDITION: TREND: CONDITION: TREND: CONDITION: TREND: CONTACT:	Extensive significant problems Declining Principal Heritage at Risk Adviser 0117 975 0700  Extensive significant problems Declining Principal Heritage at Risk Adviser 0117 975 0700  Extensive significant problems Declining Principal Heritage at Risk Adviser
DESIGNATION:  PRINCIPAL VULNERABILITY:  DWNER TYPE:  DESIGNATION:  PRINCIPAL VULNERABILITY:  DWNER TYPE:  DESIGNATION:  PRINCIPAL VULNERABILITY:  DESIGNATION:  PRINCIPAL VULNERABILITY:  DWNER TYPE:	Scheduled Monument (No.1010638) Arable ploughing Private  Bowl barrow 300m SSE of Stevenstone Fare Scheduled Monument (No.1015973) Arable ploughing Private  Bowl barrow 350m NNE of Starved Oak Company of Starved Oak Company of Starved Oak Company of Starved Monument (No.1010639) Arable ploughing Private  Bowl barrow 450m SSE of Stevenstone Fare	CONDITION: TREND: CONTACT:  TM, Upton Pyne  CONDITION: TREND: CONTACT:  CONTACT:  CONDITION: TREND: CONDITION: TREND: CONDITION: TREND: CONTACT:	Extensive significant problems Declining Principal Heritage at Risk Adviser 0117 975 0700  Extensive significant problems Declining Principal Heritage at Risk Adviser 0117 975 0700  Extensive significant problems Declining Principal Heritage at Risk Adviser
DESIGNATION: PRINCIPAL YULNERABILITY: DWNER TYPE:  DESIGNATION: PRINCIPAL VULNERABILITY: DWNER TYPE:  DESIGNATION: PRINCIPAL YULNERABILITY: DWNER TYPE:  DESIGNATION: DESIGNATION: DWNER TYPE:	Scheduled Monument (No.1010638) Arable ploughing Private  Bowl barrow 300m SSE of Stevenstone Far Scheduled Monument (No.1015973) Arable ploughing Private  Bowl barrow 350m NNE of Starved Oak C Scheduled Monument (No.1010639) Arable ploughing Private	CONDITION: TREND: CONTACT:  TM, Upton Pyne CONDITION: TREND: CONTACT:  CONTACT:  CONDITION: TREND: CONTACT:	Extensive significant problems Declining Principal Heritage at Risk Adviser 0117 975 0700  Extensive significant problems Declining Principal Heritage at Risk Adviser 0117 975 0700  Extensive significant problems Declining Principal Heritage at Risk Adviser 0117 975 0700
DESIGNATION:  PRINCIPAL VULNERABILITY:  DWNER TYPE:  DESIGNATION:  PRINCIPAL VULNERABILITY:  DWNER TYPE:  DESIGNATION:  PRINCIPAL VULNERABILITY:  DWNER TYPE:  DESIGNATION:  PRINCIPAL VULNERABILITY:  DWNER TYPE:	Scheduled Monument (No.1010638) Arable ploughing Private  Bowl barrow 300m SSE of Stevenstone Far Scheduled Monument (No.1015973) Arable ploughing Private  Bowl barrow 350m NNE of Starved Oak C Scheduled Monument (No.1010639) Arable ploughing Private  Bowl barrow 450m SSE of Stevenstone Far Scheduled Monument (No.1015974)	CONDITION: TREND: CONTACT:  TM, Upton Pyne  CONDITION: TREND: CONTACT:  CONTACT:  CONTACT:  CONTACT:  CONTACT:  CONTACT:	Extensive significant problems Declining Principal Heritage at Risk Adviser 0117 975 0700  Extensive significant problems Declining Principal Heritage at Risk Adviser 0117 975 0700  Extensive significant problems Declining Principal Heritage at Risk Adviser 0117 975 0700

- A Immediate risk of further rapid deterioration or loss of fabric; no solution agreed.

  B Immediate risk of further rapid deterioration or loss of fabric; solution agreed but not yet implemented.
- C Slow decay; no solution agreed.
- D Slow decay; solution agreed but not yet implemented.
- E Under repair or in fair to good repair, but no user identified; or under threat of vacancy with no obvious new user (applicable only to buildings capable of beneficial use).

SITE NAME:	Earthwork enclosure 330yds (300m) south	west of Three Ho	th west of Three Horse Shoes Inn, Upton Pyne		
DESIGNATION:	Scheduled Monument (No.1002645)	CONDITION:	Extensive significant problems		
PRINCIPAL VULNERABILITY:	Other	TREND:	Declining		
OWNER TYPE:	Private	CONTACT:	Principal Heritage at Risk Adviser 0117 975 0700		
SITE NAME:	Two bowl barrows, 350m south of Stevens	tone Farm, Upton	Pyne		
DESIGNATION:	Scheduled Monument (No.1010631)	CONDITION:	Extensive significant problems		
PRINCIPAL VULNERABILITY:	Arable ploughing	TREND:	Declining		
OWNER TYPE:	Private	CONTACT:	Principal Heritage at Risk Adviser 0117 975 0700		
SITE NAME:	Bowl barrow 310m south of Widworthy Ba	arton,Widworthy			
DESIGNATION:	Scheduled Monument (No.1017475)	CONDITION:	Unknown		
PRINCIPAL VULNERABILITY:	Forestry	TREND:	Unknown		
OWNER TYPE:	Private	CONTACT:	Principal Heritage at Risk Adviser 0117 975 0700		
SITE NAME:	Castle Hill, Widworthy				
DESIGNATION:	Scheduled Monument (No.1017477)	CONDITION:	Generally satisfactory		
			but with significant localised problems		
PRINCIPAL VULNERABILITY:	Scrub/tree growth	TREND:	Declining		
OWNER TYPE:	Private	CONTACT:	Principal Heritage at Risk Adviser 0117 975 0700		
SITE NAME:	Four bowl barrows at Four Firs on Woodb	ury Common,Wo	odbury		
DESIGNATION:	Scheduled Monument (No.1018052)	CONDITION:	Generally satisfactory		
			but with significant localised problems		
PRINCIPAL VULNERABILITY:	Scrub/tree growth	TREND:	Declining		
OWNER TYPE:	Private	CONTACT:	Principal Heritage at Risk Adviser 0117 975 0700		
SITE NAME:	Two bowl barrows on Colaton Raleigh Common, 500m north and 780m north east of Woodbury Castle, Woodbury				
DESIGNATION:	Scheduled Monument (No.1018053)	CONDITION:	Generally satisfactory		
	,		but with significant localised problems		
PRINCIPAL VULNERABILITY:	Scrub/tree growth	TREND:	Declining		
OWNER TYPE:	Private	CONTACT:	Principal Heritage at Risk Adviser 0117 975 0700		
SITE NAME:	Two bowl barrows on Woodbury Common, both 330m east of Four Firs, Woodbury				
DESIGNATION:	Scheduled Monument (No.1018050)	CONDITION:	Generally satisfactory but with significant localised problems		
PRINCIPAL VULNERABILITY:	Scrub/tree growth	TREND:	Declining		
OWNER TYPE:	Private	CONTACT:	Principal Heritage at Risk Adviser 0117 975 0700		
SITE NAME:	Albion Street/Windsor Square, Exmouth				
DESIGNATION:	Conservation Area	CONDITION:	Very bad		
VULNERABILITY:	Low	TREND:	No significant change		
CONTACT:	Stephen Guy (LPA) 01395 516551	NEW ENTRY?:	Yes		

- A Immediate risk of further rapid deterioration or loss of fabric; no solution agreed.

  B Immediate risk of further rapid deterioration or loss of fabric; solution agreed but not yet implemented.
- C Slow decay; no solution agreed.
- D Slow decay; solution agreed but not yet implemented.
- E Under repair or in fair to good repair, but no user identified; or under threat of vacancy with no obvious new user (applicable only to buildings capable of beneficial use).
- F Repair scheme in progress and (where applicable) end use or user identified; functionally redundant buildings with new use agreed but not yet implemented.

SITE NAME:	Ottery St Mary		
DESIGNATION:	Conservation Area	CONDITION:	Very bad
VULNERABILITY:	Medium	TREND:	Improving
CONTACT:	Stephen Guy (LPA) 01395 516551	NEW ENTRY?:	Yes
SITE NAME:	Seaton		
DESIGNATION:	Conservation Area	CONDITION:	Very bad
DESIGNATION: VULNERABILITY:	Conservation Area Medium	CONDITION: TREND:	Very bad Deteriorating

#### **EXETER**



The Devon and Exeter Institution, 7 The Close, Exeter

DESIGNATION: Listed Building Grade II\*, CA
CONDITION: Very bad
OCCUPANCY: Occupied

C15 Cannon's House, leased as town house from 1672. In 1813 the lease was given to the Devon and Exeter Institution who carried out extensive rebuilding. Since 2009 there has been on-going cracking to plaster ceilings in the two library ceiling roofs. Investigation has led to major structural deficiencies being revealed and ceilings being scaffolded. Structural repair urgently required. EH grant applied for.

Contact: Principal Heritage at Risk Adviser 0117 975 0700



SITE NAME: Church of St David, St David's Hill, Exeter

OWNER TYPE: Religious organisation

PRIORITY:

OWNERTYPE: Charity

A (New entry)

DESIGNATION: Listed Place of Worship Grade I
CONDITION: PRIORITY: A (New entry)

This highly distinctive church is designed by a leading church architect, WD Caröe (1897-9) and is in a freely-treated Gothic style. There have been longstanding issues with the west end of the church, which is moving but has been secured with scaffolding to prevent further cracking. English Heritage has given specialist advice and is working with the church architect and engineer on possible solutions. The PCC are likely to apply for a Repair Grant for Places of Worship grant for the works.

Contact: Principal Heritage at Risk Adviser 0117 975 0700

SITE NAME:	Danes Castle, Exeter		
DESIGNATION:	Scheduled Monument (No.1011673)	CONDITION:	Unknown
PRINCIPAL VULNERABILITY:	Scrub/tree growth	TREND:	Unknown
OWNER TYPE:	Utility	CONTACT:	Principal Heritage at Risk Adviser
			0117 975 0700
SITE NAME:	Alphin Brook, Exeter		
DESIGNATION:	Conservation Area	CONDITION:	Optimal
VULNERABILITY:	Low	TREND:	Deteriorating significantly
CONTACT:	Katharine Metcalfe (LPA) 01392 265227	NEW ENTRY?:	No
SITE NAME:	St David's, Exeter		
DESIGNATION:	Conservation Area	CONDITION:	Very bad
VULNERABILITY:	Low	TREND:	Deteriorating
CONTACT:	Katharine Metcalfe (LPA) 01392 265227	NEW ENTRY?:	No
SITE NAME:	St Sidwells, Exeter		
DESIGNATION:	Conservation Area	CONDITION:	Very bad
VULNERABILITY:	Low	TREND:	No significant change
CONTACT:	Katharine Metcalfe (LPA) 01392 265227	NEW ENTRY?:	No

### PRIORITY (FOR BUILDINGS)


- A Immediate risk of further rapid deterioration or loss of fabric; no solution agreed.
- B Immediate risk of further rapid deterioration or loss of fabric; solution agreed but not yet implemented.
- C Slow decay; no solution agreed.
- D Slow decay; solution agreed but not yet implemented.
- E Under repair or in fair to good repair, but no user identified; or under threat of vacancy with no obvious new user (applicable only to buildings capable of beneficial use).
- F Repair scheme in progress and (where applicable) end use or user identified; functionally redundant buildings with new use agreed but not yet implemented.

NOTE: 2011 priority categories are given in brackets.

### ABBREVIATIONS

CA Conservation Area
LB Listed Building
LPA Local Planning Authority
NP National Park
RPG Registered Park and Garden
SM Scheduled Monument
UA Unitary Authority
WHS World Heritage Site

# EXMOOR (NP)



Church of St Thomas, SITE NAME: Kentisbury,

North Devon

DESIGNATION: Listed Place of Worship Grade II\* CONDITION: Very bad

PRIORITY: F (B)

Religious organisation OWNER TYPE:

CI5/CI6 church with major CI9 interventions. Delabole slates to north nave, north aisle, chancel/vestry and south porch have joining fixings and all need to be re-roofed. A Repair Grant for Places of Worship was offered for repairs. Works due to start 2012.

Contact: Principal Heritage at Risk Adviser 0117 975 0700



Christ Church, SITE NAME: Parracombe, North Devon

DESIGNATION: Listed Place of Worship Grade II, CA Poor CONDITION:

B (B) PRIORITY: OWNER TYPE: Religious organisation Church built 1878 by W Oliver. Roofs are well maintained but areas of weakness are developing and the roof is beginning to need some major work to address this. The tower is also in need of repair, particularly the south and west faces which are exposed to prevailing weather, strong winds and high rainfall. A Repair Grant for Places of Worship has been offered for roof repairs to north aisle, vestry and nave, as well as emergency works to tower.

Contact: Principal Heritage at Risk Adviser 0117 975 0700

	OWNERTIFE TRENSIONS OF SAFINSATION	Contact. 11	incipal Fieritage at Nisk Adviser 0117 773 0
SITE NAME:	Doone's Houses, Brendon, North Devon		
DESIGNATION:	Scheduled Monument (No.1003886)	CONDITION:	Extensive significant problems
PRINCIPAL VULNERABILITY:	Plant growth	TREND:	Declining
OWNER TYPE:	Private	CONTACT:	Principal Heritage at Risk Adviser 0117 975 0700
SITE NAME:	Two round barrows on Cheriton Ridge, Br	endon, North Dev	on .
DESIGNATION:	Scheduled Monument (No.1002583)	CONDITION:	Extensive significant problems
PRINCIPAL VULNERABILITY:	Plant growth	TREND:	Declining
OWNER TYPE:	Private	CONTACT:	Principal Heritage at Risk Adviser 0117 975 0700
SITE NAME:	Five barrows and an enclosure on Challacombe Common, Challacombe, North Devon		
DESIGNATION:	Scheduled Monument (No.1002634)	CONDITION:	Extensive significant problems
PRINCIPAL VULNERABILITY:	Plant growth	TREND:	Declining
OWNER TYPE:	Private	CONTACT:	Principal Heritage at Risk Adviser 0117 975 0700
SITE NAME:	Round barrow on East Anstey Common, E	ast Anstey, North	Devon
DESIGNATION:	Scheduled Monument (No.1002569)	CONDITION:	Extensive significant problems
PRINCIPAL VULNERABILITY:	Plant growth	TREND:	Declining
OWNER TYPE:	Private	CONTACT:	Principal Heritage at Risk Adviser 0117 975 0700
SITE NAME:	Earthwork defences of Countisbury Castle	promontory fort,	Lynton and Lynmouth, North Devon
DESIGNATION:	Scheduled Monument (No.1020807)	CONDITION:	Generally satisfactory
	,		but with significant localised problems
PRINCIPAL VULNERABILITY:	Plant growth	TREND:	Declining

### PRIORITY (FOR BUILDINGS)

OWNER TYPE:

- A Immediate risk of further rapid deterioration or loss of fabric; no solution agreed.
- Immediate risk of further rapid deterioration or loss of fabric; solution agreed but not yet implemented.
- C Slow decay; no solution agreed.
- D Slow decay; solution agreed but not yet implemented.

Private

- Under repair or in fair to good repair, but no user identified; or under threat of vacancy with no obvious new user (applicable only to buildings capable of beneficial use).
- Repair scheme in progress Repair scheme in progress and (where applicable) end use or user identified; functionally redundant buildings with new use agreed but not yet implemented.

NOTE: 2011 priority categories are given in brackets.

CONTACT:

### **ABBREVIATIONS**

Principal Heritage at Risk Adviser

0117 975 0700

CA LB LPA NP RPG SM Conservation Area Conservation Area Listed Building Local Planning Authority National Park Registered Park and Garden Scheduled Monument Unitary Authority World Heritage Site UA WHS

SITE NAME:	Roborough Castle, Lynton and Lynmouth, N	North Devon	
DESIGNATION:	Scheduled Monument (No.1003281)	CONDITION:	Generally satisfactory
			but with significant localised problems
PRINCIPAL VULNERABILITY:	Localised/limited natural erosion	TREND:	Declining
OWNER TYPE:	Private	CONTACT:	Principal Heritage at Risk Adviser 0117 975 0700
SITE NAME:	Round barrow south east of Down Linhay,	Lynton and Lynmo	outh, North Devon
DESIGNATION:	Scheduled Monument (No.1002545)	CONDITION:	Extensive significant problems
PRINCIPAL VULNERABILITY:	Other	TREND:	Declining
OWNER TYPE:	Private	CONTACT:	Principal Heritage at Risk Adviser 0117 975 0700
SITE NAME:	Two round barrows and cairn cemetery, lkl	kerton Ridge, Lynt	on and Lynmouth, North Devon
DESIGNATION:	Scheduled Monument (No.1002566)	CONDITION:	Extensive significant problems
PRINCIPAL VULNERABILITY:	Plant growth	TREND:	Declining
OWNER TYPE:	Private	CONTACT:	Principal Heritage at Risk Adviser 0117 975 0700
SITE NAME:	Two round barrows near Warcombe Water	r, Lynton and Lynn	nouth, North Devon
DESIGNATION:	Scheduled Monument (No.1003299)	CONDITION:	Extensive significant problems
PRINCIPAL VULNERABILITY:	Extensive stock erosion	TREND:	Declining
OWNER TYPE:	Private	CONTACT:	Principal Heritage at Risk Adviser 0117 975 0700
SITE NAME:	Beacon Castle, South Down, Martinhoe, No	orth Devon	
DESIGNATION:	Scheduled Monument (No.1002540)	CONDITION:	Generally unsatisfactory
			with major localised problems
PRINCIPAL VULNERABILITY:	Plant growth	TREND:	Declining
OWNER TYPE:	Private	CONTACT:	Principal Heritage at Risk Adviser 0117 975 0700
SITE NAME:	Voley Castle, Parracombe, North Devon		
DESIGNATION:	Scheduled Monument (No.1003885)	CONDITION:	Generally satisfactory but with significant localised problems
PRINCIPAL VULNERABILITY:	Plant growth	TREND:	Declining
OWNER TYPE:	Private	CONTACT:	Principal Heritage at Risk Adviser 0117 975 0700
SITE NAME:	Trentishoe barrows, round cairns, Trentisho	e, North Devon	
DESIGNATION:	Scheduled Monument (No.1002556)	CONDITION:	Generally satisfactory but with significant localised problems
PRINCIPAL VULNERABILITY:	Plant growth	TREND:	Declining
OWNER TYPE:	Private	CONTACT:	Principal Heritage at Risk Adviser
			0117 975 0700
			0117 770 0700

- A Immediate risk of further rapid deterioration or loss of fabric; no solution agreed.

  B Immediate risk of further rapid deterioration or loss of fabric; solution agreed but not yet implemented.
- C Slow decay; no solution agreed.
- D Slow decay; solution agreed but not yet implemented.
- E Under repair or in fair to good repair, but no user identified; or under threat of vacancy with no obvious new user (applicable only to buildings capable of beneficial use).

#### MID DEVON



The Walronds, SITE NAME: 6 Fore Street,

Cullompton

DESIGNATION: Listed Building Grade I, CA

Poor CONDITION: OCCUPANCY: Vacant F (F) PRIORITY:

OWNER TYPE: Trust A large early CI7 mansion in the centre of Cullompton. The owner, Cullompton Walronds Preservation Trust, has obtained Stage I Heritage Lottery Fund funding and grant aid for project development was provided by English Heritage and the Local Authority. Emergency repairs have been undertaken. The building is now scaffolded and works will start on full repair 2012.

Contact: Principal Heritage at Risk Adviser 0117 975 0700



SITE NAME:

Prescott Baptist Chapel, SITE NAME: Culmstock

DESIGNATION: Listed Place of Worship Grade II\* Poor CONDITION: C(C)PRIORITY:

OWNER TYPE: Religious organisation

This simple, unspoilt CI8 church is in an isolated rural location with two other Baptist Churches within a five mile radius and closer to centres of population. Its physical problems are putting historic fabric at risk in respect of windows and could rapidly escalate into more serious repair problems if not remedied.

Contact: Principal Heritage at Risk Adviser 0117 975 0700

Roman fort	300m	north	east of	Cudmore	Farm, Bampton	

DESIGNATION:	Scheduled Monument (No.1011251)	CONDITION:	Unknown
PRINCIPAL VULNERABILITY:	Arable ploughing	TREND:	Declining
OWNER TYPE:	Private	CONTACT:	Principal Heritage at Risk Adviser
			0117 975 0700

SITE NAME:	Bowl barrow	140m south eas	t of Burston	Cross, Bow

DESIGNATION:	Scheduled Monument (No.1015471)	CONDITION:	Unknown
PRINCIPAL VULNERABILITY:	Moderate stock erosion	TREND:	Unknown
OWNER TYPE:	Private	CONTACT:	Principal Heritage at Risk Adviser
			0117 975 0700

#### Bowl barrow 220m south west of Hampson Cottage, Bow SITE NAME:

DESIGNATION:	Scheduled Monument (No.1015474)	CONDITION:	Extensive significant problems
PRINCIPAL VULNERABILITY:	Arable ploughing	TREND:	Declining
OWNER TYPE:	Private	CONTACT:	Principal Heritage at Risk Adviser
			0117 975 0700

#### Bowl barrow 80m south west of Hampson Cottage, Bow SITE NAME:

DESIGNATION:	Scheduled Monument (No.1016189)	CONDITION:	Extensive significant problems
PRINCIPAL VULNERABILITY:	Arable ploughing	TREND:	Declining
OWNER TYPE:	Private	CONTACT:	Principal Heritage at Risk Adviser
			0117 975 0700

#### Ring ditch I50m north of Natson Farm, Bow SITE NAME:

DESIGNATION:	Scheduled Monument (No.1015477)	CONDITION:	Extensive significant problems
PRINCIPAL VULNERABILITY:	Arable ploughing	TREND:	Declining
OWNER TYPE:	Private	CONTACT:	Principal Heritage at Risk Adviser
			0117 975 0700

#### Two bowl barrows 180m south west of Hampson Cottage, Bow

DESIGNATION:	Scheduled Monument (No.1015475)	CONDITION:	Unknown
PRINCIPAL VULNERABILITY:	Arable ploughing	TREND:	Unknown
OWNER TYPE:	Private	CONTACT:	Principal Heritage at Risk Adviser
			0117 975 0700

#### PRIORITY (FOR BUILDINGS)

SITE NAME

- A Immediate risk of further rapid deterioration or loss of fabric; no solution agreed.
- Immediate risk of further rapid deterioration or loss of fabric; solution agreed but not yet implemented.
- C Slow decay; no solution agreed.
- D Slow decay; solution agreed but not yet implemented.
- Under repair or in fair to good repair, but no user identified; or under threat of vacancy with no obvious new user (applicable only to buildings capable of beneficial use).
- Repair scheme in progress Repair scheme in progress and (where applicable) end use or user identified; functionally redundant buildings with new use agreed but not yet implemented.

#### NOTE: 2011 priority categories are given in brackets.

### **ABBREVIATIONS** CA LB LPA NP RPG SM Conservation Area Conservation Area Listed Building Local Planning Authority National Park Registered Park and Garden Scheduled Monument Unitary Authority World Heritage Site UA WHS

SITE NAME:	Two bowl barrows 250m north of Natson	Farm, Bow	
DESIGNATION:	Scheduled Monument (No.1015476)	CONDITION:	Extensive significant problems
PRINCIPAL VULNERABILITY:	Arable ploughing	TREND:	Declining
OWNER TYPE:	Private	CONTACT:	Principal Heritage at Risk Adviser 0117 975 0700
SITE NAME:	Canonsleigh Abbey, Burlescombe		
	Scheduled Monument (No.1003830)	COMPETON	Generally unsatisfactory
DESIGNATION:	, , , , , , , , , , , , , , , , , , ,	CONDITION:	with major localised problems
PRINCIPAL VULNERABILITY:	Other	TREND:	Unknown
OWNER TYPE:	Private	CONTACT:	Principal Heritage at Risk Adviser 0117 975 0700
SITE NAME:	Copplestone Cross, Crediton Hamlets		
DESIGNATION:	Scheduled Monument (No.1013728)	CONDITION:	Generally satisfactory but with significant localised problems
PRINCIPAL VULNERABILITY:	Other	TREND:	Stable
OWNER TYPE:	Local authority	CONTACT:	Principal Heritage at Risk Adviser 0117 975 0700
	Pochumy camp Castle Down Crediton Han	mlata	
SITE NAME:	Posbury camp, Castle Down, Crediton Han		
DESIGNATION:	Scheduled Monument (No.1003826)	CONDITION:	Generally satisfactory but with significant localised problems
PRINCIPAL VULNERABILITY:	Plant growth	TREND:	Declining
OWNER TYPE:	Private	CONTACT:	Principal Heritage at Risk Adviser 0117 975 0700
SITE NAME:	Romano-British villa, Downes, near Credito	on, Crediton Haml	ets
DESIGNATION:	Scheduled Monument (No.1002668)	CONDITION:	Extensive significant problems
PRINCIPAL VULNERABILITY:	Other	TREND:	Declining
OWNER TYPE:	Private	CONTACT:	Principal Heritage at Risk Adviser 0117 975 0700
SITE NAME:	Two Roman forts and two Roman camps a	t St Andrew's Hill,	Cullompton
DESIGNATION:	Scheduled Monument (No.1019543)	CONDITION:	Extensive significant problems
PRINCIPAL VULNERABILITY:	Arable ploughing	TREND:	Declining
OWNER TYPE:	Private	CONTACT:	Principal Heritage at Risk Adviser 0117 975 0700
SITE NAME:	Raddon Hill: a Neolithic causewayed enclos	sure and later hillfo	ort, Shobrooke
DESIGNATION:	Scheduled Monument (No.1016259)	CONDITION:	Unknown
PRINCIPAL VULNERABILITY:	Arable ploughing	TREND:	Unknown
OWNER TYPE:	Private	CONTACT:	Principal Heritage at Risk Adviser 0117 975 0700
SITE NAME:	Three bowl barrows 250m south east of G	Sibbet Moor Cross	s, Templeton
DESIGNATION:	Scheduled Monument (No.1017134)	CONDITION:	Extensive significant problems
PRINCIPAL VULNERABILITY:	Other	TREND:	Declining
OWNER TYPE:	Private	CONTACT:	Principal Heritage at Risk Adviser 0117 975 0700

- A Immediate risk of further rapid deterioration or loss of fabric; no solution agreed.

  B Immediate risk of further rapid deterioration or loss of fabric; solution agreed but not yet implemented.
- C Slow decay; no solution agreed.
- D Slow decay; solution agreed but not yet implemented.
- E Under repair or in fair to good repair, but no user identified; or under threat of vacancy with no obvious new user (applicable only to buildings capable of beneficial use).
- F Repair scheme in progress and (where applicable) end use or user identified; functionally redundant buildings with new use agreed but not yet implemented.

### ABBREVIATIONS

SITE NAME:	Bowl barrow 260m north west of Putson (	Cross, Tiverton	
DESIGNATION:	Scheduled Monument (No.1017132)	CONDITION:	Extensive significant problems
PRINCIPAL VULNERABILITY:	Arable ploughing	TREND:	Declining
OWNER TYPE:	Private	CONTACT:	Principal Heritage at Risk Advise 0117 975 0700
SITE NAME:	Eggesford Castle, 640m north east of Egges	sford House,Wem	bworthy
DESIGNATION:	Scheduled Monument (No.1016208)	CONDITION:	Extensive significant problems
PRINCIPAL VULNERABILITY:	Plant growth	TREND:	Declining
OWNER TYPE:	Private	CONTACT:	Principal Heritage at Risk Advise 0117 975 0700
SITE NAME:	Bowl barrow I30m north east of Burston (	Cross, Zeal Monac	horum
DESIGNATION:	Scheduled Monument (No.1015152)	CONDITION:	Extensive significant problems
PRINCIPAL VULNERABILITY:	Other	TREND:	Declining
OWNER TYPE:	Private	CONTACT:	Principal Heritage at Risk Advise 0117 975 0700
SITE NAME:	Bow		
DESIGNATION:	Conservation Area	CONDITION:	Very bad
VULNERABILITY:	Low	TREND:	Deteriorating
CONTACT:	Sue Warren (LPA) 01884 234 264	NEW ENTRY?:	No
SITE NAME:	Cullompton		
DESIGNATION:	Conservation Area	CONDITION:	Very bad
VULNERABILITY:	Low	TREND:	Improving
CONTACT:	Sue Warren (LPA) 01884 234 264	NEW ENTRY?:	No
SITE NAME:	Tiverton		
DESIGNATION:	Conservation Area	CONDITION:	Poor
	Low	TREND:	Deteriorating
VULNERABILITY:	LOW		9



SITE NAME: Hall House, Bishops Tawton

DESIGNATION: Listed Building Grade II\*

CONDITION: Poor

OCCUPANCY: Vacant

PRIORITY: C (C)

OWNERTYPE: Trust

Built circa 1846-50 by Philip Hardwick, with a rear range by RD Gould. The house lies within an estate containing several other listed structures within the vicinity. The main range is generally fair, but the rear range is in very poor condition, though roof is now weathertight.

Contact: Principal Heritage at Risk Adviser 0117 975 0700



SITE NAME: Broomham Farmhouse, Kings Nympton

DESIGNATION: Listed Building Grade II\*

CONDITION: Poor

OCCUPANCY: Vacant

PRIORITY: C (C)

OWNERTYPE: Private

Early CI6 Longhouse with later additions. The roof has been re-thatched with English Heritage grant aid. Some recent improvements have permitted the family to return to the house, but further structural work still required.

Contact: Principal Heritage at Risk Adviser 0117 975 0700

#### PRIORITY (FOR BUILDINGS)

- A Immediate risk of further rapid deterioration or loss of fabric; no solution agreed.
- B Immediate risk of further rapid deterioration or loss of fabric; solution agreed but not yet implemented.
- C Slow decay; no solution agreed.
- D Slow decay; solution agreed but not yet implemented.
- E Under repair or in fair to good repair, but no user identified; or under threat of vacancy with no obvious new user (applicable only to buildings capable of beneficial use).
- F Repair scheme in progress and (where applicable) end use or user identified; functionally redundant buildings with new use agreed but not yet implemented.

NOTE: 2011 priority categories are given in brackets.

#### ABBREVIATIONS

CA Conservation Area
LB Listed Building
LPA Local Planning Authority
NP National Park
RPG Registered Park and Garden
SM Scheduled Monument
UA Unitary Authority
WHS World Heritage Site

ITE NAME:	Two bowl barrows 170m west and 200m so forming part of a round barrow cemetery		
DESIGNATION:	Scheduled Monument (No.1019261)	CONDITION:	Extensive significant problems
RINCIPAL VULNERABILITY:	Arable ploughing	TREND:	Declining
OWNER TYPE:	Private	CONTACT:	Principal Heritage at Risk Adviser 0117 975 0700
ITE NAME:	Round barrow cemetery 210m south west	of Hillcrest, Cente	ery Lane, Bittadon
DESIGNATION:	Scheduled Monument (No.1019252)	CONDITION:	Extensive significant problems
RINCIPAL VULNERABILITY:	Arable ploughing	TREND:	Declining
OWNER TYPE:	Private	CONTACT:	Principal Heritage at Risk Adviser 0117 975 0700
ITE NAME:	Three bowl barrows I70m and 270m east	of Friendship Farm	n, Bratton Fleming
DESIGNATION:	Scheduled Monument (No.1017130)	CONDITION:	Unknown
RINCIPAL VULNERABILITY:	Plant growth	TREND:	Unknown
OWNER TYPE:	Private	CONTACT:	Principal Heritage at Risk Adviser 0117 975 0700
ITE NAME:	Bowl barrow 280m north east of Beacon N	Moor Cross, formi	ng part of a round barrow cemetery
DESIGNATION:	Scheduled Monument (No.1015153)	CONDITION:	Extensive significant problems
RINCIPAL VULNERABILITY:	Arable ploughing	TREND:	Declining
OWNER TYPE:	Private	CONTACT:	Principal Heritage at Risk Adviser
OVVINER I IFE:			
OVVINER I I FE:			0117 975 0700
ITE NAME:	Bowl barrow 330m east of Beacon Moor (	Cross, forming par	
	Bowl barrow 330m east of Beacon Moor ( Scheduled Monument (No.1015154)	Cross, forming par	
ITE NAME:			t of a round barrow cemetery, Chul Extensive significant problems Declining
ITE NAME: DESIGNATION:	Scheduled Monument (No.1015154)	CONDITION:	t of a round barrow cemetery, Chul  Extensive significant problems
ITE NAME: DESIGNATION: RINCIPAL VULNERABILITY:	Scheduled Monument (No.1015154) Arable ploughing	CONDITION: TREND:	t of a round barrow cemetery, Chul Extensive significant problems Declining Principal Heritage at Risk Adviser
ITE NAME: DESIGNATION: RINCIPAL VULNERABILITY: DWNER TYPE:	Scheduled Monument (No.1015154) Arable ploughing Private	CONDITION: TREND:	t of a round barrow cemetery, Chul Extensive significant problems Declining Principal Heritage at Risk Adviser
ITE NAME: DESIGNATION: RINCIPAL VULNERABILITY: DWNER TYPE: ITE NAME:	Scheduled Monument (No.1015154) Arable ploughing Private  Camp in East Kidland Wood, Knowstone	CONDITION: TREND: CONTACT:	t of a round barrow cemetery, Chuli Extensive significant problems Declining Principal Heritage at Risk Adviser 0117 975 0700
ITE NAME: DESIGNATION: RINCIPAL VULNERABILITY: DWNER TYPE: ITE NAME: DESIGNATION:	Scheduled Monument (No.1015154) Arable ploughing Private  Camp in East Kidland Wood, Knowstone Scheduled Monument (No.1004588)	CONDITION: TREND: CONTACT:  CONDITION:	t of a round barrow cemetery, Chuli Extensive significant problems Declining Principal Heritage at Risk Adviser 0117 975 0700
ITE NAME: DESIGNATION: RINCIPAL VULNERABILITY: DWNER TYPE: ITE NAME: DESIGNATION: RINCIPAL VULNERABILITY:	Scheduled Monument (No.1015154) Arable ploughing Private  Camp in East Kidland Wood, Knowstone Scheduled Monument (No.1004588) Plant growth	CONDITION: TREND: CONTACT:  CONDITION: TREND: CONTACT:	Extensive significant problems Declining Principal Heritage at Risk Adviser 0117 975 0700  Unknown Declining Principal Heritage at Risk Adviser 0117 975 0700
ITE NAME: DESIGNATION: RINCIPAL VULNERABILITY: DWNER TYPE:  ITE NAME: DESIGNATION: RINCIPAL VULNERABILITY: DWNER TYPE:	Scheduled Monument (No.1015154) Arable ploughing Private  Camp in East Kidland Wood, Knowstone Scheduled Monument (No.1004588) Plant growth Private	CONDITION: TREND: CONTACT:  CONDITION: TREND: CONTACT:	Extensive significant problems Declining Principal Heritage at Risk Adviser 0117 975 0700  Unknown Declining Principal Heritage at Risk Adviser 0117 975 0700
ITE NAME:  DESIGNATION:  RINCIPAL VULNERABILITY:  DWNER TYPE:  ITE NAME:  DESIGNATION:  RINCIPAL VULNERABILITY:  DWNER TYPE:  ITE NAME:	Scheduled Monument (No.1015154) Arable ploughing Private  Camp in East Kidland Wood, Knowstone Scheduled Monument (No.1004588) Plant growth Private  Four bowl barrows 560m south east of Ne	CONDITION: TREND: CONTACT:  CONDITION: TREND: CONTACT:	Extensive significant problems Declining Principal Heritage at Risk Adviser 0117 975 0700  Unknown Declining Principal Heritage at Risk Adviser 0117 975 0700  mowstone Generally unsatisfactory with major localised problems Declining
ITE NAME: DESIGNATION: RINCIPAL VULNERABILITY: DWNER TYPE:  ITE NAME: DESIGNATION: RINCIPAL VULNERABILITY: DWNER TYPE:  ITE NAME: DESIGNATION:	Scheduled Monument (No.1015154) Arable ploughing Private  Camp in East Kidland Wood, Knowstone Scheduled Monument (No.1004588) Plant growth Private  Four bowl barrows 560m south east of Ne. Scheduled Monument (No.1017135)	CONDITION: TREND: CONTACT:  CONDITION: TREND: CONTACT:	Extensive significant problems Declining Principal Heritage at Risk Adviser 0117 975 0700  Unknown Declining Principal Heritage at Risk Adviser 0117 975 0700  unknown Declining Principal Heritage at Risk Adviser 0117 975 0700  nowstone Generally unsatisfactory with major localised problems
ITE NAME: DESIGNATION: RINCIPAL VULNERABILITY: DESIGNATION: RINCIPAL VULNERABILITY: DESIGNATION: RINCIPAL VULNERABILITY: DESIGNATION: RINCIPAL VULNERABILITY:	Scheduled Monument (No.1015154) Arable ploughing Private  Camp in East Kidland Wood, Knowstone Scheduled Monument (No.1004588) Plant growth Private  Four bowl barrows 560m south east of New Scheduled Monument (No.1017135) Arable ploughing	CONDITION: TREND: CONTACT:  CONDITION: TREND: CONTACT:  EW Moor Cross, K  CONDITION: TREND:	Extensive significant problems Declining Principal Heritage at Risk Adviser 0117 975 0700  Unknown Declining Principal Heritage at Risk Adviser 0117 975 0700  nowstone Generally unsatisfactory with major localised problems Declining Principal Heritage at Risk Adviser
ITE NAME: DESIGNATION: RINCIPAL VULNERABILITY: DWNER TYPE:  ITE NAME: DESIGNATION: RINCIPAL VULNERABILITY: DESIGNATION: RINCIPAL VULNERABILITY: DWNER TYPE:  RINCIPAL VULNERABILITY: DWNER TYPE:	Scheduled Monument (No.1015154) Arable ploughing Private  Camp in East Kidland Wood, Knowstone Scheduled Monument (No.1004588) Plant growth Private  Four bowl barrows 560m south east of New Scheduled Monument (No.1017135)  Arable ploughing Private	CONDITION: TREND: CONTACT:  CONDITION: TREND: CONTACT:  EW Moor Cross, K  CONDITION: TREND:	Extensive significant problems Declining Principal Heritage at Risk Adviser 0117 975 0700  Unknown Declining Principal Heritage at Risk Adviser 0117 975 0700  nowstone Generally unsatisfactory with major localised problems Declining Principal Heritage at Risk Adviser
ITE NAME: DESIGNATION: RINCIPAL VULNERABILITY: DWNER TYPE:  ITE NAME: DESIGNATION: RINCIPAL VULNERABILITY: DWNER TYPE:  ITE NAME: DESIGNATION: RINCIPAL VULNERABILITY: DWNER TYPE:	Scheduled Monument (No.1015154) Arable ploughing Private  Camp in East Kidland Wood, Knowstone Scheduled Monument (No.1004588) Plant growth Private  Four bowl barrows 560m south east of New Scheduled Monument (No.1017135)  Arable ploughing Private  Castle Roborough, Loxhore	CONDITION: TREND: CONTACT:  CONDITION: TREND: CONTACT:  EW Moor Cross, K  CONDITION: TREND: CONTACT:	Extensive significant problems Declining Principal Heritage at Risk Adviser 0117 975 0700  Unknown Declining Principal Heritage at Risk Adviser 0117 975 0700  nowstone Generally unsatisfactory with major localised problems Declining Principal Heritage at Risk Adviser 0117 975 0700  Extensive significant problems Declining
ITE NAME: DESIGNATION: RINCIPAL VULNERABILITY: DESIGNATION: RINCIPAL VULNERABILITY: DESIGNATION: RINCIPAL VULNERABILITY: DESIGNATION: RINCIPAL VULNERABILITY: DESIGNATION: DESIGNATION: DESIGNATION:	Scheduled Monument (No.1015154) Arable ploughing Private  Camp in East Kidland Wood, Knowstone Scheduled Monument (No.1004588) Plant growth Private  Four bowl barrows 560m south east of New Scheduled Monument (No.1017135)  Arable ploughing Private  Castle Roborough, Loxhore Scheduled Monument (No.1002543)	CONDITION: TREND: CONTACT:  CONDITION: TREND: CONTACT:  CONDITION: TREND: CONDITION:  CONDITION: CONTACT:	Extensive significant problems Declining Principal Heritage at Risk Adviser 0117 975 0700  Unknown Declining Principal Heritage at Risk Adviser 0117 975 0700  mowstone Generally unsatisfactory with major localised problems Declining Principal Heritage at Risk Adviser 0117 975 0700  Extensive significant problems

- A Immediate risk of further rapid deterioration or loss of fabric; no solution agreed.

  B Immediate risk of further rapid deterioration or loss of fabric; solution agreed but not yet implemented.
- C Slow decay; no solution agreed.
- D Slow decay; solution agreed but not yet implemented.
- E Under repair or in fair to good repair, but no user identified; or under threat of vacancy with no obvious new user (applicable only to buildings capable of beneficial use).
- F Repair scheme in progress and (where applicable) end use or user identified; functionally redundant buildings with new use agreed but not yet implemented.

With major localised problem with major localised problem contract.  Private  Arable clipping  TIRNAPE  Hillfort 400m north west of Woodhouse, Queen's Nympton  Excendition  Scheduled Monument (No.1015463)  Arable ploughing  TIRNAPE  Arable ploughing  TIRNAPE  Private  Two bowl barrows 100m east of Catkill Cross, Rose Ash  Escandition  Scheduled Monument (No.1015145)  CONDITION  Scheduled Monument (No.1015145)  CONDITION  Generally satisfactory but with significant localised problem private  Private  CONTACT:  Principal Heritage at Risk Add 0117 975 0700  Generally satisfactory but with significant localised problem private  CONTACT:  Private  CONTACT:  Principal Heritage at Risk Add 0117 975 0700  Generally satisfactory but with minor localised problem principal Heritage at Risk Add 0117 975 0700  TIENAPE  Camp south of Birch Ham Wood, Stoke Rivers  Scheduled Monument (No.1002533)  CONDITION  Scheduled Monument (No.1002533)  CONDITION  Generally satisfactory but with minor localised problem principal Heritage at Risk Add 0117 975 0700  TIENAPE  Bowl barrow 300m north west of Witheridge Moor Cross (west), Witheridge  EXCRADION  Scheduled Monument (No.1016652)  CONTACT:  Private  Bowl barrow 300m north west of Elworthy Cross, Witheridge  Excravition  Scheduled Monument (No.1016651)  CONTACT:  Private  Bowl barrow 610m south east of Elworthy Cross, Witheridge  Excravition  Scheduled Monument (No.1016651)  CONTACT:  Private  Bowl barrow 610m south east of Elworthy Cross, Witheridge  Excravition  Scheduled Monument (No.1016651)  CONTACT:  Private  Private  Private  Bowl barrow 610m south east of Elworthy Cross, Witheridge  Private  Private  Private  Private  Private  Private  Private  Private  Private  Bowl barrow 610m south east of Elworthy Cross, Witheridge  Private	or Cross, Molland	oss, Molland	Bowl barrow 320m east of New Moor Cr	ITE NAME:
Private Declining Private Private Declining Private Private Declining Private Declining Private Private Declining Private Declining Private Declining Private Declining Private Declining Private Declining TIRED Declining Declining Declining Private Declining Declining Declining Declining Private Declining Declining Declining Declining Declining Declining Declining Declining Private Declining Private Declining Private Declining Declining Declining Declining Declining Private Declining Declining Private Declining Declining Declining Private Declining Declining Private Declining Declining Declining Private Declining Private Declining Declining Private Declining Private Declining Declining Private Declining Declining Declining Private Declining Private Declining Private Declining Declining Private Declining Private Declining Declining Private Declining Declin	·	CONDITION:	Scheduled Monument (No.1017136)	DESIGNATION:
Private Private Contract: Principal Heritage at Risk Ad 0117 975 0700  Hillfort 400m north west of Woodhouse, Queen's Nympton  Scheduled Monument (No.1015463) CONDITION: Extensive significant problem Contract: Private Contract: Private Private Contract: Principal Heritage at Risk Ad 0117 975 0700  Fine Name: Two bowl barrows 100m east of Catkill Cross, Rose Ash  Description: Scheduled Monument (No.1015145) CONDITION: Dut with significant localised but with significant localised Declining Private Contract: Private Private Contrac		TREND:	Arable clipping	PRINCIPAL VULNERABILITY:
Scheduled Monument (No.1015463)  Scheduled Monument (No.1015463)  Arable ploughing  TREND: Declining  Declining  Private  Two bowl barrows 100m east of Catkill Cross, Rose Ash  Scheduled Monument (No.1015145)  Scheduled Monument (No.1015145)  CONDITION: Generally satisfactory but with significant localised Principal Heritage at Risk Ad 0117 975 0700  Moderate animal burrowing  TREND: Declining  Private  Contact: Two bowl barrows 100m east of Catkill Cross, Rose Ash  Generally satisfactory but with significant localised Contact: OWNERTIFIE  Private  Contact: Declining  Generally satisfactory but with significant localised Contact: OWNERTIFIE  Camp south of Birch Ham Wood, Stoke Rivers  Contact: Declining  Private  Contact: Principal Heritage at Risk Ad 0117 975 0700  Generally satisfactory but with minor localised pro Declining  Private  Contact: Principal Heritage at Risk Ad 0117 975 0700  Selected Private  Contact: Principal Heritage at Risk Ad 0117 975 0700  Extensive significant problem Trends  Declining  Private  Contact: Principal Heritage at Risk Ad 0117 975 0700  Extensive significant problem Trends  Declining  Private  Contact: Principal Heritage at Risk Ad 0117 975 0700  Extensive significant problem Trends  Declining  Private  Contact: Principal Heritage at Risk Ad 0117 975 0700  Extensive significant problem Trends  Declining  Private  Contact: Principal Heritage at Risk Ad 0117 975 0700  Extensive significant problem Trends  Declining  Private  Contact: Principal Heritage at Risk Ad 0117 975 0700	солтаст: Principal Heritage at Risk Adviser	CONTACT:		OWNER TYPE:
Arable ploughing TREND. Declining Private CONTACT: Principal Heritage at Risk Ad 0117 975 0700  Two bowl barrows 100m east of Catkill Cross, Rose Ash  DESIGNATION: Scheduled Monument (No.1015145) CONDITION: Generally satisfactory but with significant localised Declining Private CONTACT: Principal Heritage at Risk Ad 0117 975 0700  STE NAME: Camp south of Birch Ham Wood, Stoke Rivers  DESIGNATION: Scheduled Monument (No.1002533) CONDITION: Generally satisfactory but with minor localised pro Declining Private CONTACT: Principal Heritage at Risk Ad 0117 975 0700  Generally satisfactory but with minor localised pro Declining Private CONTACT: Principal Heritage at Risk Ad 0117 975 0700  Generally satisfactory but with minor localised pro Declining Private CONTACT: Principal Heritage at Risk Ad 0117 975 0700  Generally satisfactory but with minor localised pro Declining CONTACT: Principal Heritage at Risk Ad 0117 975 0700  Generally satisfactory but with minor localised pro Declining Private CONTACT: Principal Heritage at Risk Ad 0117 975 0700  GENERATION: Scheduled Monument (No.1016652) CONDITION: Declining Private CONTACT: Principal Heritage at Risk Ad 0117 975 0700  GENERATION: Scheduled Monument (No.1016651) CONDITION: Extensive significant problem Declining Private Private CONTACT: Principal Heritage at Risk Ad 0117 975 0700  GENERATION: Scheduled Monument (No.1016651) CONDITION: Extensive significant problem Declining Private Private Principal Heritage at Risk Ad 0117 975 0700  GENERATION: CONTACT: Principal Heritage at Risk Ad 0117 975 0700	ouse, Queen's Nympton	Queen's Nympton	Hillfort 400m north west of Woodhouse,	SITE NAME:
Private CONTACT: Principal Heritage at Risk Ad 0117 975 0700  Two bowl barrows 100m east of Catkill Cross, Rose Ash  Scheduled Monument (No.1015145) CONDITION: Generally satisfactory but with significant localised but with significant localised Declining  Private Contact: Principal Heritage at Risk Ad 0117 975 0700  TREND: Declining  Private Contact: Principal Heritage at Risk Ad 0117 975 0700  TREND: Description: Other Trend: Declining  Declining  Private Contact: Principal Heritage at Risk Ad 0117 975 0700  TREND: Declining  Private Contact: Principal Heritage at Risk Ad 0117 975 0700  TREND: Declining  Private Contact: Principal Heritage at Risk Ad 0117 975 0700  TREND: Declining  Private Contact: Principal Heritage at Risk Ad 0117 975 0700  TREND: Declining  Private Contact: Principal Heritage at Risk Ad 0117 975 0700  TREND: Declining  Private Contact: Principal Heritage at Risk Ad 0117 975 0700  TREND: Declining  Private Contact: Principal Heritage at Risk Ad 0117 975 0700  TREND: Declining  Private Contact: Principal Heritage at Risk Ad 0117 975 0700  TREND: Declining  Private Contact: Principal Heritage at Risk Ad 0117 975 0700  TREND: Declining  Private Contact: Principal Heritage at Risk Ad 0117 975 0700  TREND: Declining  Private Contact: Principal Heritage at Risk Ad 0117 975 0700  TREND: Declining  Private Contact: Principal Heritage at Risk Ad 0117 975 0700  TREND: Declining  Private Contact: Principal Heritage at Risk Ad 0117 975 0700  TREND: Declining  Private Contact: Principal Heritage at Risk Ad 0117 975 0700	соноппон: Extensive significant problems	CONDITION:	Scheduled Monument (No.1015463)	DESIGNATION:
Two bowl barrows 100m east of Catkill Cross, Rose Ash  DESIGNATION Scheduled Monument (No.1015145) CONDITION Generally satisfactory but with significant localised TREND: Declining TOWNERTYPE: Private CONTACT: Principal Heritage at Risk Add 0117 975 0700  STEINAME: Camp south of Birch Ham Wood, Stoke Rivers  DESIGNATION Scheduled Monument (No.1002533) CONDITION: Generally satisfactory but with minor localised pro Declining Private CONTACT: Principal Heritage at Risk Add 0117 975 0700  STEINAME: Bowl barrow 300m north west of Witheridge Moor Cross (west), Witheridge DESIGNATION: Scheduled Monument (No.1016652) CONDITION: Extensive significant problem Private CONTACT: Principal Heritage at Risk Add 0117 975 0700  STEINAME: Bowl barrow 610m south east of Elworthy Cross, Witheridge Declining Private CONTACT: Principal Heritage at Risk Add 0117 975 0700  STEINAME: Bowl barrow 610m south east of Elworthy Cross, Witheridge Declining Principal Heritage at Risk Add 0117 975 0700  STEINAME: Bowl barrow 610m south east of Elworthy Cross, Witheridge Declining Declining Declining Private CONTACT: Principal Heritage at Risk Add 0117 975 0700  STEINAME: Britanness Scheduled Monument (No.1016651) CONDITION: Extensive significant problem Declining Declining Declining Private CONTACT: Principal Heritage at Risk Add 0117 975 0700	trend: Declining	TREND:	Arable ploughing	PRINCIPAL VULNERABILITY:
Scheduled Monument (No.1015145)  CONDITION. Generally satisfactory but with significant localised proprietable private  Moderate animal burrowing  TREND: Declining  Principal Heritage at Risk Add 0117 975 0700  STEINAME:  Camp south of Birch Ham Wood, Stoke Rivers  Scheduled Monument (No.1002533)  CONDITION: Generally satisfactory but with minor localised properties but with minor localised properties but with minor localised properties.  Other  TREND: Declining  Declining  Private  Contact: Principal Heritage at Risk Add 0117 975 0700  STEINAME:  Bowl barrow 300m north west of Witheridge Moor Cross (west), Witheridge  Designation: Extensive significant problem private  Private  Contact: Principal Heritage at Risk Add 0117 975 0700  Extensive significant problem private  Scheduled Monument (No.1016651)  CONDITION: Extensive significant problem principal Heritage at Risk Add 0117 975 0700  STEINAME:  Bowl barrow 610m south east of Elworthy Cross, Witheridge  Designation: Scheduled Monument (No.1016651)  CONDITION: Extensive significant problem principal Heritage at Risk Add 0117 975 0700  STEINAME:  Bowl barrow 610m south east of Elworthy Cross, Witheridge  Designation: Scheduled Monument (No.1016651)  CONDITION: Extensive significant problem principal Heritage at Risk Add 0117 975 0700  STEINAME: Brance: Declining  Private  CONTACT: Principal Heritage at Risk Add 0117 975 0700  STEINAME: Private  CONTACT: Principal Heritage at Risk Add 0117 975 0700	1 8	CONTACT:	Private	OWNER TYPE:
During Steiname:    Bowl barrow 300m north west of Witheridge Moor Cross (west), Witheridge Steiname:   Bowlertype   Private   Private   Private   Principal Heritage at Risk Adout 17 975 0700	kill Cross, Rose Ash	ross, Rose Ash	Two bowl barrows 100m east of Catkill Ci	SITE NAME:
Moderate animal burrowing Private Priv	condition: Generally satisfactory but with significant localised problems	CONDITION:	Scheduled Monument (No.1015145)	DESIGNATION:
SITE NAME:  Camp south of Birch Ham Wood, Stoke Rivers  DESIGNATION:  Scheduled Monument (No.1002533)  CONDITION:  Generally satisfactory but with minor localised properties of the private designation design	TREND: Declining	TREND:	Moderate animal burrowing	PRINCIPAL VULNERABILITY:
DESIGNATION: Scheduled Monument (No.1002533) CONDITION: Generally satisfactory but with minor localised pro Declining Development (No.1002533) Declining Development (No.1016651) CONDITION: Extensive significant problem Private Designation: Scheduled Monument (No.1016651) CONTACT: Principal Heritage at Risk Add 0117 975 0700  BITE NAME: Bowl barrow 300m north west of Witheridge Moor Cross (west), Witheridge Designation: Extensive significant problem Principal Vulnerability: Plant growth TREND: Declining Development (No.1016652) CONTACT: Principal Heritage at Risk Add 0117 975 0700  BITE NAME: Bowl barrow 610m south east of Elworthy Cross, Witheridge Designation: Scheduled Monument (No.1016651) CONDITION: Extensive significant problem Principal Vulnerability: Plant growth TREND: Declining Declining Development (No.1016651) CONTACT: Principal Heritage at Risk Add 0117 975 0700  BITE NAME: Private CONTACT: Principal Heritage at Risk Add 0117 975 0700	1 8	CONTACT:	Private	OWNER TYPE:
but with minor localised properties.  Other Trend: Declining Decli	oke Rivers	ivers	Camp south of Birch Ham Wood, Stoke R	SITE NAME:
DESIGNATION:  Bowl barrow 300m north west of Witheridge Moor Cross (west), Witheridge Designation:  Scheduled Monument (No.1016652)  CONDITION:  Principal Heritage at Risk Add O117 975 0700  Extensive significant problem Declining OWNERTYPE:  Private  CONTACT:  Principal Heritage at Risk Add O117 975 0700  SITE NAME:  Bowl barrow 610m south east of Elworthy Cross, Witheridge  Designation:  Scheduled Monument (No.1016651)  CONDITION:  Extensive significant problem Declining  Private  Declining  Private  Private  CONTACT:  Principal Heritage at Risk Add O117 975 0700	сондпіон: Generally satisfactory but with minor localised problems	CONDITION:	Scheduled Monument (No.1002533)	DESIGNATION:
Bowl barrow 300m north west of Witheridge Moor Cross (west), Witheridge  DESIGNATION: Scheduled Monument (No.1016652) CONDITION: Extensive significant problem PRINCIPAL VULNERABILITY: Plant growth TREND: Declining  Declining Development (No.1016652) CONTACT: Principal Heritage at Risk Add 0117 975 0700  BOWNER TYPE: Bowl barrow 610m south east of Elworthy Cross, Witheridge  DESIGNATION: Scheduled Monument (No.1016651) CONDITION: Extensive significant problem PRINCIPAL VULNERABILITY: Plant growth TREND: Declining  Declining Deviner Type: Private CONTACT: Principal Heritage at Risk Add 0117 975 0700  BITE NAME: Ilfracombe	<u> </u>	TREND:	Other	PRINCIPAL VULNERABILITY:
DESIGNATION:  Scheduled Monument (No.1016652)  PRINCIPAL VULNERABILITY:  Plant growth  Private  Private  Private  Bowl barrow 610m south east of Elworthy Cross, Witheridge  DESIGNATION:  Scheduled Monument (No.1016651)  CONDITION:  Extensive significant problem  OUT 975 0700  Extensive significant problem  DESIGNATION:  PRINCIPAL VULNERABILITY:  Plant growth  TREND:  Declining  Decl	1 0	CONTACT:	Private	OWNER TYPE:
PRINCIPAL VULNERABILITY: Plant growth Private Private Private Principal Heritage at Risk Ad 0117 975 0700  Bowl barrow 610m south east of Elworthy Cross, Witheridge  DESIGNATION: Designation: Scheduled Monument (No.1016651) Declining Principal Heritage at Risk Ad 0117 975 0700  Extensive significant problem Principal Vulnerability: Plant growth TREND: Declining Owner Type: Private	itheridge Moor Cross (west), Witheridge	idge Moor Cross (w	Bowl barrow 300m north west of Wither	SITE NAME:
PRINCIPAL VULNERABILITY: Plant growth Private Private Private Private Principal Heritage at Risk Add 0117 975 0700  Bowl barrow 610m south east of Elworthy Cross, Witheridge DESIGNATION: DESIGNATION: Scheduled Monument (No.1016651) Declining PRINCIPAL VULNERABILITY: Plant growth Private	сондітіон: Extensive significant problems	CONDITION:	Scheduled Monument (No.1016652)	DESIGNATION:
Bowl barrow 610m south east of Elworthy Cross, Witheridge  DESIGNATION: Scheduled Monument (No.1016651) CONDITION: Extensive significant problem  PRINCIPAL VULNERABILITY: Plant growth TREND: Declining  Declining Private CONTACT: Principal Heritage at Risk Add  0117 975 0700  BITE NAME: Ilfracombe	TREND: Declining	TREND:		PRINCIPAL VULNERABILITY:
DESIGNATION: Scheduled Monument (No.1016651) CONDITION: Extensive significant problem PRINCIPAL VULNERABILITY: Plant growth TREND: Declining OWNER TYPE: Private CONTACT: Principal Heritage at Risk Ad 0117 975 0700  Ilfracombe	1, 1, 1, 1, 1, 1, 1, 1, 1, 1, 1, 1, 1, 1	CONTACT:	Private	OWNER TYPE:
PRINCIPAL VULNERABILITY: Plant growth TREND: Declining OWNER TYPE: Private CONTACT: Principal Heritage at Risk Ad 0117 975 0700  SITE NAME: Ilfracombe	orthy Cross, Witheridge	· Cross,Witheridge	Bowl barrow 610m south east of Elworthy	SITE NAME:
OWNER TYPE: Private CONTACT: Principal Heritage at Risk Ad 0117 975 0700  SITE NAME: Ilfracombe	сондітіон: Extensive significant problems	CONDITION:	Scheduled Monument (No.1016651)	DESIGNATION:
0117 975 0700  SITE NAME: Ilfracombe	<u> </u>	TREND:		PRINCIPAL VULNERABILITY:
	1 1 1 1 1 1 1 1 1 1 1 1 1 1 1 1 1 1 1 1	CONTACT:	Private	OWNER TYPE:
			llfracombe	SITE NAME:
	condition: Poor	CONDITION:	Conservation Area	DESIGNATION:
VULNERABILITY: Medium TREND: Deteriorating		TREND:		vulnerability:
CONTACT: James Bate (LPA) 01271 388 352 NEW ENTRY?: No		NEW/ ENTRY?	lames Bate (LPA) 01271 388 352	CONTACT:



Deer Park wall SITE NAME: at Berry Pomeroy Castle, Berry Pomeroy DESIGNATION: Listed Building Grade II\* Poor CONDITION: N/A OCCUPANCY: C (C) PRIORITY:

Medieval deer park wall, extended in the CI6. Neglected, heavily overgrown with ivy and partially collapsed in places, particularly in the woods where it has no use as a boundary. The Estate has prepared a condition survey in order to understand and monitor mechanisms of decay and to prioritise repairs, some of which will qualify for agri-environment grant aid.

Contact: Principal Heritage at Risk Adviser 0117 975 0700

#### PRIORITY (FOR BUILDINGS)

- A Immediate risk of further rapid deterioration or loss of fabric; no solution agreed.

  B Immediate risk of further rapid deterioration or loss of fabric; solution agreed but not yet implemented.
- C Slow decay; no solution agreed.
- D Slow decay; solution agreed but not yet implemented.

OWNERTYPE: Private

- E Under repair or in fair to good repair, but no user identified; or under threat of vacancy with no obvious new user (applicable only to buildings capable of beneficial use).
- Repair scheme in progress and (where applicable) end use or user identified; functionally redundant buildings with new use agreed but not yet implemented.

#### NOTE: 2011 priority categories are given in brackets.

# **ABBREVIATIONS** CA LB LPA NP RPG SM UA WHS



Warleigh House, SITE NAME: Tamerton Foliot,

Bickleigh

DESIGNATION: Listed Building Grade II\*

Poor CONDITION: Vacant OCCUPANCY:

B (B) Company OWNER TYPE:

Medieval site. The present CI6 house incorporates late medieval roof structures and was remodelled in the mid CI8 and again, importantly, by John Foulston of Plymouth from 1825-31. For sale. Urgent Works Notice outstanding and conditional listed building consent agreed for reinstatement of significant features.

Contact: Principal Heritage at Risk Adviser 0117 975 0700



Yarde Farmhouse, SITE NAME: Malborough

DESIGNATION: Listed Building Grade I

Fair CONDITION:

Part occupied OCCUPANCY:

F (F) PRIORITY-OWNER TYPE: Private

Late CI6 evolved manor house. The house, its detached kitchen and also the early CI8 chamber block are now wind and weathertight externally. The greatest area of uncertainty remains the interior of the lodging range and the important painted hangings whose conservation and future display are not resolved.

Contact: Principal Heritage at Risk Adviser 0117 975 0700

CI6 and CI7 Farmhouse. Subdivided into Pridhamsleigh



Pridhamsleigh Farmhouse, SITE NAME: Ashburton.

Staverton

Listed Building Grade II\* DESIGNATION:

Very bad CONDITION: Vacant OCCUPANCY: B (B) PRIORITY-

OWNER TYPE:

Manor and Pridhamsleigh Farmhouse. Farmhouse only is at risk. Part of the Farmhouse has suffered collapse. At risk from exposure and neglect. Listed building consent granted for repairs.

Contact: Principal Heritage at Risk Adviser 0117 975 0700



SITE NAME: 39 The High Street, Totnes

Private

DESIGNATION: Listed Building Grade II\*, CA

CONDITION: Poor

Part occupied

C(C)PRIORITY Private OWNER TYPE:

Fine CI7 plasterwork and interior threatened by poor condition of roof and opening up of floor on the second floor. Ground floor is a shop. Upper floors are unoccupied and in need of repair and new services. Owner has discussed proposals for repair and alteration with the Local Planning Authority and English Heritage.

Contact: Principal Heritage at Risk Adviser 0117 975 0700



Garden wall, steps and gatepiers SITE NAME: south of Langdon Court Hotel, Langdon, Wembury

DESIGNATION: Listed Building Grade II\*, RPG II

Very bad CONDITION: N/A OCCUPANCY: C (C)

OWNERTYPE: Private

PRIORITY

Late CI7 to early CI8 formal terraced garden, the layout little altered since the early C18. Terraces extend south from the house on rising ground, with central axial path and connecting steps. Enclosed by walls to the east, south and west. The northern (larger) terrace has CI7 gate piers and gates in the east and west walls and a central pool. The present owner has instigated a programme of repair.

Contact: Principal Heritage at Risk Adviser 0117 975 0700



Pair of garden houses SITE NAME: south of Langdon Court Hotel, Langdon, Wembury

DESIGNATION: Listed Building Grade II\*, RPG II

Very bad CONDITION: N/A PRIORITY: C(C)

OWNERTYPE: Private

Early CI8 gazebos standing at the junction of the northern and southern terraces in the late CI7 to early CI8 formal terraced garden to the south of the house. The walls, steps and gate piers of the terraced garden are also at risk. Recently reroofed but derelict. Negotiations are underway to restore them as annexes of the hotel.

Contact: Principal Heritage at Risk Adviser 0117 975 0700

#### PRIORITY (FOR BUILDINGS)

- Immediate risk of further rapid deterioration or loss of fabric; no solution agreed.
- Immediate risk of further rapid deterioration or loss of fabric; solution agreed but not yet implemented.
- C Slow decay; no solution agreed.
- D Slow decay; solution agreed but not yet implemented.
- Under repair or in fair to good repair, but no user identified; or under threat of vacancy with no obvious new user (applicable only to buildings capable of beneficial use).
- Repair scheme in progress Repair scheme in progress and (where applicable) end use or user identified; functionally redundant buildings with new use agreed but not yet implemented.

NOTE: 2011 priority categories are given in brackets

# **ABBREVIATIONS** CA LB LPA NP RPG SM

Conservation Area Conservation Area Listed Building Local Planning Authority National Park Registered Park and Garden Scheduled Monument Unitary Authority World Heritage Site

SITE NAME:	Hilltop enclosure known as Maristow Camp	, 240m east of M	iddle Park House, Bickleigh
DESIGNATION:	Scheduled Monument (No.1019784)	CONDITION:	Generally unsatisfactory
			with major localised problems
PRINCIPAL VULNERABILITY:	Forestry	TREND:	Declining
OWNER TYPE:	Private	CONTACT:	Principal Heritage at Risk Adviser
			0117 975 0700
SITE NAME:	Long barrow and two bowl barrows, 200m	south east of Cha	apelcombe, Bigbury
DESIGNATION:	Scheduled Monument (No.1019239)	CONDITION:	Generally satisfactory
			but with significant localised problems
PRINCIPAL VULNERABILITY:	Arable clipping	TREND:	Improving
OWNER TYPE:	Private	CONTACT:	Principal Heritage at Risk Adviser 0117 975 0700
SITE NAME:	Iron Age hillfort known as Wasteberry Cam 800m north west of Lyneham House, Brixto		park and post-medieval warren,
DESIGNATION:	Scheduled Monument (No.1020160)	CONDITION:	Generally unsatisfactory
			with major localised problems
PRINCIPAL VULNERABILITY:	Collapse	TREND:	Declining
OWNER TYPE:	Private	CONTACT:	Principal Heritage at Risk Adviser 0117 975 0700
SITE NAME:	Two round barrows on Ridding Down, Corn	nwood	
DESIGNATION:	Scheduled Monument (No.1002586)	CONDITION:	Extensive significant problems
PRINCIPAL VULNERABILITY:	Levelling	TREND:	Unknown
OWNER TYPE:	Private	CONTACT:	Principal Heritage at Risk Adviser 0117 975 0700
SITE NAME:	Deer park north and north west of Darting	ton Hall, Darting	ton
DESIGNATION:	Scheduled Monument (No.1020870)	CONDITION:	Generally satisfactory
			but with significant localised problems
PRINCIPAL VULNERABILITY:	Other	TREND:	Stable
OWNER TYPE:	Private	CONTACT:	Principal Heritage at Risk Adviser 0117 975 0700
SITE NAME:	Hilltop enclosure and woodbanks in Chaceg	grove Wood, 540r	n north west of Dartington Hall, Dartingto
DESIGNATION:	Scheduled Monument (No.1020553)	CONDITION:	Generally satisfactory
			but with significant localised problems
PRINCIPAL VULNERABILITY:	Collapse	TREND:	Declining
OWNER TYPE:	Private	CONTACT:	Principal Heritage at Risk Adviser 0117 975 0700
SITE NAME:	Hilltop enclosures in North Wood, 780m N	NW of Old Parso	onage Farm, Dartington
DESIGNATION:	Scheduled Monument (No.1020381)	CONDITION:	Extensive significant problems
PRINCIPAL VULNERABILITY:	Forestry	TREND:	Declining
OWNER TYPE:	Private	CONTACT:	Principal Heritage at Risk Adviser
OVVINER TIPE.			

- A Immediate risk of further rapid deterioration or loss of fabric; no solution agreed.

  B Immediate risk of further rapid deterioration or loss of fabric; solution agreed but not yet implemented.
- C Slow decay; no solution agreed.
- D Slow decay; solution agreed but not yet implemented.
- E Under repair or in fair to good repair, but no user identified; or under threat of vacancy with no obvious new user (applicable only to buildings capable of beneficial use).
- F Repair scheme in progress and (where applicable) end use or user identified; functionally redundant buildings with new use agreed but not yet implemented.

	Four bowl barrows at Bickleigh Brake 540m so forming part of a linear round barrow cemete		
DESIGNATION:	Scheduled Monument (No.1019238)	CONDITION:	Generally satisfactory
	,		but with significant localised problems
PRINCIPAL VULNERABILITY:	Arable clipping	TREND:	Declining
OWNER TYPE:	Private	CONTACT:	Principal Heritage at Risk Adviser
			0117 975 0700
SITE NAME:	Hillfort and two bowl barrows at Halwell Can	np, Halwell and	Moreleigh
DESIGNATION:	Scheduled Monument (No.1019237)	CONDITION:	Generally unsatisfactory
			with major localised problems
PRINCIPAL VULNERABILITY:	Arable ploughing	TREND:	Declining
OWNER TYPE:	Private	CONTACT:	Principal Heritage at Risk Adviser 0117 975 0700
SITE NAME:	Medieval churchyard cross, 6m south east of t	ne porch of St	Andrew's Church, Harberton
DESIGNATION:	Scheduled Monument (No.1019234)	CONDITION:	Generally satisfactory
			but with significant localised problems
PRINCIPAL VULNERABILITY:	Collapse	TREND:	Declining
DWNER TYPE:	Private	CONTACT:	Principal Heritage at Risk Adviser 0117 975 0700
SITE NAME:	Bowl barrow 470m south of Borough Farm, H	olbeton	
DESIGNATION:	Scheduled Monument (No.1019316)	CONDITION:	Extensive significant problems
PRINCIPAL VULNERABILITY:	Arable ploughing	TREND:	Declining
OWNER TYPE:	Private	CONTACT:	Principal Heritage at Risk Adviser 0117 975 0700
SITE NAME:	Three bowl barrows I40m west of Borough Farm, Holbeton		
DESIGNATION:	Scheduled Monument (No.1019317)	CONDITION:	Extensive significant problems
	Arable ploughing	TREND:	Declining
	/ eq: All abic blodgilling		
PRINCIPAL VULNERABILITY:  OWNER TYPE:	Private Private	CONTACT:	Principal Heritage at Risk Adviser 0117 975 0700
PRINCIPAL VULNERABILITY: OWNER TYPE:		CONTACT:	Principal Heritage at Risk Adviser 0117 975 0700
PRINCIPAL VULNERABILITY: OWNER TYPE: SITE NAME:	Private  D-Day landing craft maintenance site on the R	CONTACT:	Principal Heritage at Risk Adviser 0117 975 0700  ediately to the south  Generally unsatisfactory
PRINCIPAL VULNERABILITY:  DWNER TYPE:  SITE NAME:  DESIGNATION:	D-Day landing craft maintenance site on the R of Lower Noss Point, Kingswear Scheduled Monument (No.1021076)	CONTACT:  iver Dart imm  CONDITION:	Principal Heritage at Risk Adviser 0117 975 0700  ediately to the south  Generally unsatisfactory with major localised problems
RINCIPAL VULNERABILITY:  DWNER TYPE:  ITE NAME:  DESIGNATION:  RINCIPAL VULNERABILITY:	D-Day landing craft maintenance site on the R of Lower Noss Point, Kingswear Scheduled Monument (No.1021076)  Development requiring planning permission	CONTACT:  iver Dart imm  CONDITION:  TREND:	Principal Heritage at Risk Adviser 0117 975 0700  ediately to the south  Generally unsatisfactory with major localised problems Declining
PRINCIPAL VULNERABILITY:	D-Day landing craft maintenance site on the R of Lower Noss Point, Kingswear Scheduled Monument (No.1021076)	CONTACT:  iver Dart imm  CONDITION:	Principal Heritage at Risk Adviser 0117 975 0700  ediately to the south  Generally unsatisfactory with major localised problems
PRINCIPAL VULNERABILITY:  OWNER TYPE:  SITE NAME:  DESIGNATION:  PRINCIPAL VULNERABILITY:	D-Day landing craft maintenance site on the R of Lower Noss Point, Kingswear Scheduled Monument (No.1021076)  Development requiring planning permission	CONTACT:  iver Dart imm  CONDITION:  TREND:	Principal Heritage at Risk Adviser 0117 975 0700  ediately to the south  Generally unsatisfactory with major localised problems Declining Principal Heritage at Risk Adviser
PRINCIPAL VULNERABILITY:  OWNER TYPE:  SITE NAME:  DESIGNATION:  PRINCIPAL VULNERABILITY:  OWNER TYPE:	D-Day landing craft maintenance site on the R of Lower Noss Point, Kingswear Scheduled Monument (No.1021076)  Development requiring planning permission Private	CONTACT:  iver Dart imm  CONDITION:  TREND:	Principal Heritage at Risk Adviser 0117 975 0700  ediately to the south  Generally unsatisfactory with major localised problems Declining Principal Heritage at Risk Adviser 0117 975 0700  Generally satisfactory
PRINCIPAL VULNERABILITY:  OWNER TYPE:  SITE NAME:  DESIGNATION:  OWNER TYPE:  SITE NAME:  DESIGNATION:	D-Day landing craft maintenance site on the R of Lower Noss Point, Kingswear Scheduled Monument (No.1021076)  Development requiring planning permission Private  Gomerock Tower, Kingswear	CONTACT:  iver Dart imm  CONDITION:  TREND:  CONTACT:	Principal Heritage at Risk Adviser 0117 975 0700  ediately to the south  Generally unsatisfactory with major localised problems Declining Principal Heritage at Risk Adviser 0117 975 0700  Generally satisfactory but with significant localised problems
PRINCIPAL VULNERABILITY:  OWNER TYPE:  SITE NAME:  DESIGNATION:  PRINCIPAL VULNERABILITY:  OWNER TYPE:	D-Day landing craft maintenance site on the R of Lower Noss Point, Kingswear Scheduled Monument (No.1021076)  Development requiring planning permission Private  Gomerock Tower, Kingswear Scheduled Monument (No.1003852)	CONTACT:  iver Dart imm  CONDITION:  TREND:  CONTACT:  CONDITION:	Principal Heritage at Risk Adviser 0117 975 0700  ediately to the south  Generally unsatisfactory with major localised problems Declining Principal Heritage at Risk Adviser 0117 975 0700  Generally satisfactory

- A Immediate risk of further rapid deterioration or loss of fabric; no solution agreed.

  B Immediate risk of further rapid deterioration or loss of fabric; solution agreed but not yet implemented.
- C Slow decay; no solution agreed.
- D Slow decay; solution agreed but not yet implemented.
- E Under repair or in fair to good repair, but no user identified; or under threat of vacancy with no obvious new user (applicable only to buildings capable of beneficial use).

SITE NAME:	Coaxial field system, hut circles and mediev	al farm buildings a	at Starehole Bottom, Malborough
DESIGNATION:	Scheduled Monument (No.1020577)	CONDITION:	Generally satisfactory
			but with significant localised problems
PRINCIPAL VULNERABILITY:	Arable ploughing	TREND:	Declining
OWNER TYPE:	Private	CONTACT:	Principal Heritage at Risk Adviser
			0117 975 0700
SITE NAME:	Field systems, hut circles and four beacons,	510m south of Mi	ddle Soar, Malborough
DESIGNATION:	Scheduled Monument (No.1020574)	CONDITION:	Generally satisfactory
			but with significant localised problems
PRINCIPAL VULNERABILITY:	Plant growth	TREND:	Stable
OWNER TYPE:	Private	CONTACT:	Principal Heritage at Risk Adviser 0117 975 0700
SITE NAME:	Hilltop enclosure 380m east of Middle Soal	r, Malborough	
DESIGNATION:	Scheduled Monument (No.1019533)	CONDITION:	Extensive significant problems
PRINCIPAL VULNERABILITY:	Arable ploughing	TREND:	Declining
OWNER TYPE:	Private	CONTACT:	Principal Heritage at Risk Adviser 0117 975 0700
SITE NAME:	Medieval farmstead, boundary work and ea	rthwork enclosure	es 350m south east of Middle Soar, Malbor
DESIGNATION:	Scheduled Monument (No.1020575)	CONDITION:	Generally satisfactory
			but with significant localised problems
PRINCIPAL VULNERABILITY:	Arable ploughing	TREND:	Stable
OWNER TYPE:	Private	CONTACT:	Principal Heritage at Risk Adviser 0117 975 0700
SITE NAME:	Two hut circles and associated field system	s and enclosure a	: Mousehill Brake, Malborough
DESIGNATION:	Scheduled Monument (No.1020573)	CONDITION:	Generally satisfactory
			but with significant localised problems
PRINCIPAL VULNERABILITY:	Plant growth	TREND:	Declining
			Principal Heritage at Risk Adviser
OWNER TYPE:	Private	CONTACT:	0117 975 0700
	Private  Two bowl barrows at Beacon Hill, I20m so		0117 975 0700
SITE NAME:			0117 975 0700
SITE NAME:	Two bowl barrows at Beacon Hill, I20m sou	uth of The Beacon	0117 975 0700 n, Marldon
SITE NAME: DESIGNATION:	Two bowl barrows at Beacon Hill, I20m sou	uth of The Beacon	0117 975 0700 n, Marldon Generally unsatisfactory
SITE NAME:  DESIGNATION:  PRINCIPAL VULNERABILITY:	Two bowl barrows at Beacon Hill, 120m son Scheduled Monument (No.1020164)	uth of The Beacor	0117 975 0700  n, Marldon  Generally unsatisfactory with major localised problems
SITE NAME:  DESIGNATION:  PRINCIPAL VULNERABILITY:	Two bowl barrows at Beacon Hill, I20m soon Scheduled Monument (No.1020164)  Digging	uth of The Beacor CONDITION: TREND:	n, Marldon  Generally unsatisfactory with major localised problems Declining
SITE NAME:  DESIGNATION:  PRINCIPAL VULNERABILITY:  OWNER TYPE:	Two bowl barrows at Beacon Hill, I20m soon Scheduled Monument (No.1020164)  Digging	uth of The Beacor  CONDITION:  TREND:  CONTACT:	n, Marldon  Generally unsatisfactory with major localised problems Declining Principal Heritage at Risk Adviser 0117 975 0700
SITE NAME:  DESIGNATION:  PRINCIPAL VULNERABILITY:  OWNER TYPE:  SITE NAME:	Two bowl barrows at Beacon Hill, I20m soon Scheduled Monument (No.1020164)  Digging Private  Two prehistoric hilltop enclosures, a ditch so	uth of The Beacor  CONDITION:  TREND:  CONTACT:	n, Marldon  Generally unsatisfactory with major localised problems Declining Principal Heritage at Risk Adviser 0117 975 0700
OWNER TYPE:  SITE NAME:  DESIGNATION:  PRINCIPAL VULNERABILITY:  OWNER TYPE:  SITE NAME:  DESIGNATION:  PRINCIPAL VULNERABILITY:	Two bowl barrows at Beacon Hill, I20m soon Scheduled Monument (No.1020164)  Digging Private  Two prehistoric hilltop enclosures, a ditch so 300m north of Barton Pines Inn, Marldon	condition:  TREND: CONTACT:	n, Marldon  Generally unsatisfactory with major localised problems Declining Principal Heritage at Risk Adviser 0117 975 0700
SITE NAME:  DESIGNATION:  PRINCIPAL VULNERABILITY:  OWNER TYPE:  SITE NAME:  DESIGNATION:	Two bowl barrows at Beacon Hill, I20m soon Scheduled Monument (No.1020164)  Digging Private  Two prehistoric hilltop enclosures, a ditch so 300m north of Barton Pines Inn, Marldon Scheduled Monument (No.1020162)	condition:  TREND: CONTACT:  System and four becomes a condition:	n, Marldon  Generally unsatisfactory with major localised problems Declining Principal Heritage at Risk Adviser 0117 975 0700  Dowl barrows,  Extensive significant problems

- A Immediate risk of further rapid deterioration or loss of fabric; no solution agreed.

  B Immediate risk of further rapid deterioration or loss of fabric; solution agreed but not yet implemented.
- C Slow decay; no solution agreed.
- D Slow decay; solution agreed but not yet implemented.
- E Under repair or in fair to good repair, but no user identified; or under threat of vacancy with no obvious new user (applicable only to buildings capable of beneficial use).
- F Repair scheme in progress and (where applicable) end use or user identified; functionally redundant buildings with new use agreed but not yet implemented.

SITE NAME:	Iron Age promontory fort known as Oldapo	rt Camp, Modbu	ry
DESIGNATION:	Scheduled Monument (No.1020234)	CONDITION:	Generally satisfactory but with significant localised problems
PRINCIPAL VULNERABILITY:	Localised/limited stock erosion	TREND:	Declining
OWNER TYPE:	Private	CONTACT:	Principal Heritage at Risk Adviser 0117 975 0700
SITE NAME:	Fort Charles, Salcombe		
DESIGNATION:	Scheduled Monument (No.1020165)	CONDITION:	Extensive significant problems
PRINCIPAL VULNERABILITY:	Coastal erosion	TREND:	Declining
OWNER TYPE:	Private	CONTACT:	Principal Heritage at Risk Adviser 0117 975 0700
SITE NAME:	Barrow cemetery on western slope of Crownhill Down, Shaugh Prior		
DESIGNATION:	Scheduled Monument (No.1003201)	CONDITION:	Unknown
PRINCIPAL VULNERABILITY:	Dumping	TREND:	Declining
OWNER TYPE:	Private	CONTACT:	Principal Heritage at Risk Adviser 0117 975 0700
SITE NAME:	Deer park and rabbit warren at Newnham F	ark, Sparkwell	
DESIGNATION:	Scheduled Monument (No.1020169)	CONDITION:	Generally satisfactory but with significant localised problems
PRINCIPAL VULNERABILITY:	Deterioration – in need of management	TREND:	Unknown
OWNER TYPE:	Private	CONTACT:	Principal Heritage at Risk Adviser 0117 975 0700
SITE NAME:	Hut circle 1000yds (915m) east of Coleland Bridge, Sparkwell		
DESIGNATION:	Scheduled Monument (No.1002596)	CONDITION:	Generally satisfactory but with significant localised problems
PRINCIPAL VULNERABILITY:	Plant growth	TREND:	Declining
OWNER TYPE:	Private	CONTACT:	Principal Heritage at Risk Adviser 0117 975 0700
SITE NAME:	Post-medieval deer park, medieval fishpond, l8th century triumphal arch and a 19th century lead mine ore works and smelt mill at Boringdon Park, Sparkwell		
DESIGNATION:	Scheduled Monument (No.1020565)	CONDITION:	Extensive significant problems
PRINCIPAL VULNERABILITY:	Collapse	TREND:	Improving
OWNER TYPE:	Government or Agency	CONTACT:	Principal Heritage at Risk Adviser 0117 975 0700
SITE NAME:	Woodbury Camp, Stoke Fleming		
DESIGNATION:	Scheduled Monument (No.1019783)	CONDITION:	Extensive significant problems
PRINCIPAL VULNERABILITY:	Arable ploughing	TREND:	Stable
OWNER TYPE:	Private	CONTACT:	Principal Heritage at Risk Adviser 0117 975 0700
SITE NAME:	Hillfort known as Slapton Castle, Stokenham	1	
	Scheduled Monument (No.1019236)	CONDITION:	Extensive significant problems
DESIGNATION:	certeduce Fremanient (Frem 17230)		
DESIGNATION: PRINCIPAL VULNERABILITY:	Arable ploughing	TREND:	Declining

- A Immediate risk of further rapid deterioration or loss of fabric; no solution agreed.

  B Immediate risk of further rapid deterioration or loss of fabric; solution agreed but not yet implemented.
- C Slow decay; no solution agreed.
- D Slow decay; solution agreed but not yet implemented.
- E Under repair or in fair to good repair, but no user identified; or under threat of vacancy with no obvious new user (applicable only to buildings capable of beneficial use).
- F Repair scheme in progress and (where applicable) end use or user identified; functionally redundant buildings with new use agreed but not yet implemented.

### NOTE: 2011 priority categories are given in brackets.

#### ABBREVIATIONS

SITE NAME:	Roman settlement site at Bantham Ham, Thurl	estone	
DESIGNATION:	Scheduled Monument (No.1019322)	CONDITION:	Generally satisfactory
			but with significant localised problems
PRINCIPAL VULNERABILITY:	Moderate visitor erosion	TREND:	Declining
OWNER TYPE:	Private	CONTACT:	Principal Heritage at Risk Adviser 0117 975 0700
SITE NAME:	Hilltop enclosure at Yellowberries Copse, 430	m west of High	er Turtley, Ugborough
DESIGNATION:	Scheduled Monument (No.1019325)	CONDITION:	Generally satisfactory
	(		but with significant localised problems
PRINCIPAL VULNERABILITY:	Other	TREND:	Declining
OWNER TYPE:	Private	CONTACT:	Principal Heritage at Risk Adviser
			0117 975 0700
SITE NAME:	Fort Bovisand, Wembury		
DESIGNATION:	Scheduled Monument (No.1002584)	CONDITION:	Generally satisfactory
			but with significant localised problems
PRINCIPAL VULNERABILITY:	Development requiring planning permission	TREND:	Unknown
OWNER TYPE:	Government or Agency	CONTACT:	Principal Heritage at Risk Adviser
			0117 975 0700
SITE NAME:	Watch House battery and ditch, Wembury		
DESIGNATION:	Scheduled Monument (No.1002585)	CONDITION:	Generally satisfactory
	,		but with significant localised problems
PRINCIPAL VULNERABILITY:	Subsidence	TREND:	Improving
OWNER TYPE:	Government or Agency	CONTACT:	Principal Heritage at Risk Adviser 0117 975 0700
	Mould Mou II Hoose, Anti-sinonethit 100	at of D.:	on Catta and Warehum
SITE NAME:	World War II Heavy Anti-aircraft gunsite, 100m west of Princes Cottages, Wembury		
DESIGNATION:	Scheduled Monument (No.1021147)	CONDITION:	Generally satisfactory

SITE NAME:	World War II Heavy Anti-aircraft gunsite, 100m w	vest of Prince	s Cottages, Wembury
DESIGNATION:	Scheduled Monument (No.1021147)	CONDITION:	Generally satisfactory
			but with significant localised problems
PRINCIPAL VULNERABILITY:	Plant growth	TREND:	Declining
OWNER TYPE:	Private	CONTACT:	Principal Heritage at Risk Adviser
			0117 975 0700

#### TEIGNBRIDGE



Former stables to Stover House, Stover, Kingsteignton

DESIGNATION: Listed Building Grade II\*, RPG II

CONDITION: Very bad

OCCUPANCY: Vacant

PRIORITY: C (New entry)

OWNERTYPE: Company

Built as stables, 1779. The stables were stripped out when they were superseded by a new larger stable block in 1843 and converted to a magnificent backdrop to newly laid out gardens for the IIth Duke of Somerset. It is a key feature of the Stover's grade II designed landscape. Now in very bad condition due to spread and distortion of single ashlar front, rusting cramps, and water and vegetation damage.

Contact: Principal Heritage at Risk Adviser 0117 975 0700



SITE NAME: The Belvedere, Powderham

DESIGNATION: Listed Building Grade II\*, RPG II\*

CONDITION: Poor

OCCUPANCY: N/A

PRIORITY: C (C)

OWNER TYPE: Private

Gothick Belvedere, 1771-1774, situated 600m north west of Powderham Castle on the north east fringe of Powderham Old Plantation within the C18 park. Damaged by fire after the war and now a roofless shell. English Heritage grant has been offered towards repairs and a first phase of repairs has been completed. With no prospect of a further phase being funded in the immediate future, the building remains at risk.

Contact: Principal Heritage at Risk Adviser 0117 975 0700

#### PRIORITY (FOR BUILDINGS)

- A Immediate risk of further rapid deterioration or loss of fabric; no solution agreed.
- B Immediate risk of further rapid deterioration or loss of fabric; solution agreed but not yet implemented.
- C Slow decay; no solution agreed.
- D Slow decay; solution agreed but not yet implemented.
- E Under repair or in fair to good repair, but no user identified; or under threat of vacancy with no obvious new user (applicable only to buildings capable of beneficial use).
- F Repair scheme in progress and (where applicable) end use or user identified; functionally redundant buildings with new use agreed but not yet implemented.

#### NOTE: 2011 priority categories are given in brackets.

ABBREVIATIONS
CA Conser
LB Listed E
LPA Local P
NP Nationa
RPG Registe
SM Schedu
UA Unitary
WHS World



St Michael the Archangel, SITE NAME:

Den Promenade, Teignmouth

DESIGNATION: Listed Place of Worship Grade II, CA Poor CONDITION: PRIORITY: F (B) OWNER TYPE: Religious organisation

Multi-phase Norman style church. Current Repair Grant for Places of Worship for repairs to valley gutters which have been leaking for several years. Roof covering replaced in recent past with concrete tiles and there is concern as to increased load this has applied to the roof structure. This will be assessed as part of the grant. Stonework tracery of windows is deteriorating. Cracking of ceilings internally is extensive and may indicate expansion of structural timbers as a result of water ingress and decay. Repair works to the valley gutters and associated works are ongoing. Contact: Principal Heritage at Risk Adviser 0117 975 0700

Vision in the second	OWNER TIPE: Neilgious of garlisation	Contact.	incipal i lettage at Nisk Adviser 0117 773 07
SITE NAME:	Earthwork (possibly civil war) on Bovey H	eath, Bovey Tracey	
DESIGNATION:	Scheduled Monument (No.1002657)	CONDITION:	Generally satisfactory but with significant localised problems
PRINCIPAL VULNERABILITY:	Extensive vehicle damage/erosion	TREND:	Declining
OWNER TYPE:	Local authority	CONTACT:	Principal Heritage at Risk Adviser 0117 975 0700
SITE NAME:	Bishop's Palace, Chudleigh		
DESIGNATION:	Scheduled Monument (No.1008679)	CONDITION:	Generally satisfactory but with significant localised problems
PRINCIPAL VULNERABILITY:	Other	TREND:	Declining
OWNER TYPE:	Private	CONTACT:	Principal Heritage at Risk Adviser 0117 975 0700
SITE NAME:	Cow Cave, Chudleigh Rocks, Chudleigh		
DESIGNATION:	Scheduled Monument (No.1010726)	CONDITION:	Generally satisfactory
	` '		but with significant localised problems
PRINCIPAL VULNERABILITY:	Vandalism	TREND:	Declining
OWNER TYPE:	Private	CONTACT:	Principal Heritage at Risk Adviser 0117 975 0700
SITE NAME:	Milber Down camp, Coffinswell		
DESIGNATION:	Scheduled Monument (No.1003178)	CONDITION:	Generally satisfactory but with significant localised problems
PRINCIPAL VULNERABILITY:	Arable ploughing	TREND:	Declining
OWNER TYPE:	Private	CONTACT:	Principal Heritage at Risk Adviser 0117 975 0700
SITE NAME:	Cotley Castle, Dunsford		
DESIGNATION:	Scheduled Monument (No.1003180)	CONDITION:	Generally unsatisfactory with major localised problems
PRINCIPAL VULNERABILITY:	Forestry	TREND:	Improving
OWNER TYPE:	Private	CONTACT:	Principal Heritage at Risk Adviser 0117 975 0700
SITE NAME:	Earthwork enclosure south of Blackall's Co	opse, Exminster	
DESIGNATION:	Scheduled Monument (No.1004579)	CONDITION:	Generally unsatisfactory with major localised problems
PRINCIPAL VULNERABILITY:	Arable clipping	TREND:	Declining Principal Heritage at Risk Adviser

#### PRIORITY (FOR BUILDINGS)

- A Immediate risk of further rapid deterioration or loss of fabric; no solution agreed.

  Immediate risk of further rapid deterioration or loss of fabric; solution agreed but not yet implemented.
- C Slow decay; no solution agreed.
- D Slow decay; solution agreed but not yet implemented.
- E Under repair or in fair to good repair, but no user identified; or under threat of vacancy with no obvious new user (applicable only to buildings capable of beneficial use).
- F Repair scheme in progress Repair scheme in progress and (where applicable) end use or user identified; functionally redundant buildings with new use agreed but not yet implemented.

NOTE: 2011 priority categories are given in brackets.

#### **ABBREVIATIONS**

SITE NAME:	Linear round barrow cemetery at Castle Pa	, , , , , , , , , , , , , , , , , , , ,	
DESIGNATION:	Scheduled Monument (No.1012347)	CONDITION:	Extensive significant problems
PRINCIPAL VULNERABILITY:	Arable ploughing	TREND:	Declining
OWNER TYPE:	Private	CONTACT:	Principal Heritage at Risk Adviser
			0117 975 0700
	Kingskerswell Manor House, Kingskerswell Scheduled Monument (No.1020875)	CONDITION:	Extensive significant problems
SITE NAME:  DESIGNATION: PRINCIPAL VULNERABILITY:	Kingskerswell Manor House, Kingskerswell Scheduled Monument (No.1020875) Collapse		Extensive significant problems Declining

14/1/1/	SITE NAME: Oxton House, Kenton	In the mid (	CI9 the picturesque grounds comprised lawns,
OWNER TYPE:	Private	CONTACT:	Principal Heritage at Risk Adviser 0117 975 0700
PRINCIPAL VULNERABILITY:	Scrub/tree growth	TREND:	Declining
DESIGNATION:	Scheduled Monument (No.1021377)	CONDITION:	Extensive significant problems
	•		



SITE NAME:	Oxton House, Kenton
DESIGNATION:	Registered Park and Garden Grade II, also 7 LBs
CONDITION:	Generally satisfactory but with significant localised problems
VULNERABILITY:	Medium
TREND:	Declining
OWNER TYPE:	Private multiple owners

parterres, shrubberies, parkland and a lake. In the C20, the property was occupied by a school before being divided into apartments. The pleasure grounds are neglected and much of the park is ploughed, with considerable loss of parkland planting.

Contact: Principal Heritage at Risk Adviser 0117 975 0700



SITE NAME:	Mamhead Park, Mamhead/Kenton
DESIGNATION:	Registered Park and Garden Grade II*,
	also 16 LBs
CONDITION:	Generally unsatisfactory
	with major localised problems
VULNERABILITY:	Medium
TREND:	Stable

OWNER TYPE: Private, multiple owners

Mamhead contains the remnants of a 'Capability' Brown park overlooking the Exe estuary. Extensive loss of parkland trees, inappropriate land management and subdivision with new boundaries. Historic mixed plantations now largely converted to conifer Main house currently (May 2012) on the market.

Contact: Principal Heritage at Risk Adviser 0117 975 0700

SITE NAME:	Stover Park, Teigngrace	Formerly a seat of the dukes of Somerset, Late C18 gardens, pleasure grounds and park. Now in divided ownership. Large area of the park now run by the County
DESIGNATION:	Registered Park and Garden Grade II,	Council as a country park, another part is an actively
	also 7 LBs	worked quarry and the remainder is in use by a school.
CONDITION:	Generally satisfactory	Setting also under threat with pressure for hotel, retail, residential and industrial development associated with
	but with significant localised problems	A38 trunk road. Natural England is currently exploring
VULNERABILITY	e High	opportunities through Environmental Stewardship for
TREND:	Stable	more informed management of the park.
OWNER TYPE:	Mixed, multiple owners	Contact: Principal Heritage at Risk Adviser 0117 975 0700

SITE NAME:	Bovey Tracey, Pottery Road

DESIGNATION:	Conservation Area	CONDITION:	Very bad
VULNERABILITY:	Low	TREND:	No significant change
CONTACT:	Maureen Pearce (LPA) 01626 215705	NEW ENTRY?:	No

#### PRIORITY (FOR BUILDINGS)

- A Immediate risk of further rapid deterioration or loss of fabric; no solution agreed.

  B Immediate risk of further rapid deterioration or loss of fabric; solution agreed but not yet implemented.
- C Slow decay; no solution agreed.
- D Slow decay; solution agreed but not yet implemented.
- E Under repair or in fair to good repair, but no user identified; or under threat of vacancy with no obvious new user (applicable only to buildings capable of beneficial use).
- F Repair scheme in progress Repair scheme in progress and (where applicable) end use or user identified; functionally redundant buildings with new use agreed but not yet implemented.

NOTE: 2011 priority categories are given in brackets.

#### **ABBREVIATIONS**

CA LB LPA NP RPG SM UA WHS Conservation Area Conservation Area Listed Building Local Planning Authority National Park Registered Park and Garden Scheduled Monument Unitary Authority World Heritage Site

SITE NAME:	Chudleigh		
DESIGNATION:	Conservation Area	CONDITION:	Very bad
VULNERABILITY:	Low	TREND:	Deteriorating
CONTACT:	Maureen Pearce (LPA) 01626 215705	NEW ENTRY?:	No
SITE NAME:	Dawlish		
SITE NAME:  DESIGNATION:	Dawlish Conservation Area	CONDITION:	Very bad
		CONDITION: TREND:	Very bad Improving

#### **TORRIDGE**



SITE NAME: Richmond Dock,
Appledore

Dry dock, 1856. It is said to be the largest dry dock in the Bristol Channel at the time it was built. Now re-occupied and in use. The condition of the gates remains critical.

DESIGNATION: Listed Building Grade II\*

CONDITION: Fair

OCCUPANCY: Occupied

PRIORITY: C (C)

OWNER TYPE: Company

Contact: Principal Heritage at Risk Adviser 0117 975 0700



SITE NAME: Winsford Hospital,
Halwill Junction,
Halwill

DESIGNATION: Listed Building Grade II\*

CONDITION: Fair

OCCUPANCY: Part occupied

PRIORITY: C (C)

OWNERTYPE: Trust

Winsford centre built as a cottage hospital in 1899, designed by Charles Voysey and founded by a local landowner. The NHS closed the hospital in 1998 when it was bought by the Winsford Trust. Since then, it has been run as a day centre and community resource. English Heritage grant aid led to the production of a conservation management plan, options appraisal and a costed condition survey.

Contact: Principal Heritage at Risk Adviser 0117 975 0700

SITE NAME:	Cairn 20m east of Tibbett's Lookout, Lundy	′	
DESIGNATION:	Scheduled Monument (No.1016015)	CONDITION:	Generally unsatisfactory
			with major localised problems
PRINCIPAL VULNERABILITY:	Plant growth	TREND:	Declining
OWNER TYPE:	Private	CONTACT:	Principal Heritage at Risk Adviser
			0117 975 0700
SITE NIAME:	Chapel remains, cemetery and prehistoric settlement on Beacon Hill Lundy		

DESIGNATION:	Scheduled Monument (No.1016040)	CONDITION:	Extensive significant problems
PRINCIPAL VULNERABILITY:	Extensive animal burrowing	TREND:	Declining
OWNER TYPE:	Private	CONTACT:	Principal Heritage at Risk Adviser
			0117 975 0700

SITE NAME:	Granite quarry on East Sidelands, Lundy		
DESIGNATION:	Scheduled Monument (No.1016041)	CONDITION:	Generally unsatisfactory
			with major localised problems
PRINCIPAL VULNERABILITY:	Collapse	TREND:	Declining
OWNER TYPE:	Private	CONTACT:	Principal Heritage at Risk Adviser
			0117 975 0700

#### PRIORITY (FOR BUILDINGS)

- A Immediate risk of further rapid deterioration or loss of fabric; no solution agreed.
- B Immediate risk of further rapid deterioration or loss of fabric; solution agreed but not yet implemented.
- C Slow decay; no solution agreed.
- D Slow decay; solution agreed but not yet implemented.
- E Under repair or in fair to good repair, but no user identified; or under threat of vacancy with no obvious new user (applicable only to buildings capable of beneficial use).
- F Repair scheme in progress and (where applicable) end use or user identified; functionally redundant buildings with new use agreed but not yet implemented.

NOTE: 2011 priority categories are given in brackets.

#### ABBREVIATIONS

CA Conservation Area
LB Listed Building
LPA Local Planning Authority
NP National Park
RPG Registered Park and Garden
SM Scheduled Monument
UA Unitary Authority
WHS World Heritage Site

SITE NAME:	Hut circle and small enclosure 270m north	west of The Old	Lighthouse, Lundy
DESIGNATION:	Scheduled Monument (No.1016014)	CONDITION:	Extensive significant problems
PRINCIPAL VULNERABILITY:	Plant growth	TREND:	Declining
OWNER TYPE:	Private	CONTACT:	Principal Heritage at Risk Adviser 0117 975 0700
SITE NAME:	Long house and enclosure 160m north of \	Vidow's Tenement	, Lundy
DESIGNATION:	Scheduled Monument (No.1018547)	CONDITION:	Extensive significant problems
PRINCIPAL VULNERABILITY:	Plant growth	TREND:	Declining
OWNER TYPE:	Private	CONTACT:	Principal Heritage at Risk Adviser 0117 975 0700
SITE NAME:	Quarry infirmary and surgery, 220m north	west of Quartery	vall Cottages, Lundy
DESIGNATION:	Scheduled Monument (No.1016026)	CONDITION:	Generally satisfactory but with significant localised problems
PRINCIPAL VULNERABILITY:	Collapse	TREND:	Declining
OWNER TYPE:	Private	CONTACT:	Principal Heritage at Risk Adviser 0117 975 0700
SITE NAME:	Ruined cottages and well 190m north west	of Quarterwall C	ottages, Lundy
DESIGNATION:	Scheduled Monument (No.1016027)	CONDITION:	Generally unsatisfactory with major localised problems
PRINCIPAL VULNERABILITY:	Plant growth	TREND:	Declining
OWNER TYPE:	Private	CONTACT:	Principal Heritage at Risk Adviser 0117 975 0700
SITE NAME:	Standing stone 100m north east of The Old	d Lighthouse, Lund	у
DESIGNATION:	Scheduled Monument (No.1015928)	CONDITION:	Generally unsatisfactory with major localised problems
PRINCIPAL VULNERABILITY:	Localised/limited stock erosion	TREND:	Declining
OWNER TYPE:	Private	CONTACT:	Principal Heritage at Risk Adviser 0117 975 0700
SITE NAME:	The Widow's Tenement medieval settlemen	nt and prehistoric	settlement sites, Lundy
DESIGNATION:	Scheduled Monument (No.1017646)	CONDITION:	Generally satisfactory but with significant localised problems
PRINCIPAL VULNERABILITY:	Plant growth	TREND:	Stable
OWNER TYPE:	Private	CONTACT:	Principal Heritage at Risk Adviser 0117 975 0700
SITE NAME:	Iron Age enclosure and Roman marching camp, Alverdiscott		
DESIGNATION:	Scheduled Monument (No.1004558)	CONDITION:	Extensive significant problems
PRINCIPAL VULNERABILITY:	Other	TREND:	Declining
OWNER TYPE:	Private	CONTACT:	Principal Heritage at Risk Adviser 0117 975 0700
SITE NAME:	Bowl barrow 250m north east of Oak Cot	tage, forming part	of a round barrow cemetery, Ashwate
DESIGNATION:	Scheduled Monument (No.1020079)	CONDITION:	Extensive significant problems
PRINCIPAL VULNERABILITY:	Arable ploughing	TREND:	Declining
OWNER TYPE:	Private	CONTACT:	Principal Heritage at Risk Adviser

- A Immediate risk of further rapid deterioration or loss of fabric; no solution agreed.

  B Immediate risk of further rapid deterioration or loss of fabric; solution agreed but not yet implemented.
- C Slow decay; no solution agreed.
- D Slow decay; solution agreed but not yet implemented.
- E Under repair or in fair to good repair, but no user identified; or under threat of vacancy with no obvious new user (applicable only to buildings capable of beneficial use).
- F Repair scheme in progress and (where applicable) end use or user identified; functionally redundant buildings with new use agreed but not yet implemented.

### NOTE: 2011 priority categories are given in brackets.

## ABBREVIATIONS

SITE NAME:	Bowl barrow 540m south east of Sandymo	or Cross, forming	part of a round barrow cemetery, Ashwa
DESIGNATION:	Scheduled Monument (No.1020080)	CONDITION:	Extensive significant problems
PRINCIPAL VULNERABILITY:	Other	TREND:	Declining
OWNER TYPE:	Private	CONTACT:	Principal Heritage at Risk Adviser 0117 975 0700
SITE NAME:	Bowl barrow 770m south east of Sandymo	or Cross, forming	part of a round barrow cemetery, Ashwa
DESIGNATION:	Scheduled Monument (No.1020081)	CONDITION:	Extensive significant problems
PRINCIPAL VULNERABILITY:	Other	TREND:	Declining
OWNER TYPE:	Private	CONTACT:	Principal Heritage at Risk Adviser 0117 975 0700
SITE NAME:	Hillfort known as Castle Hill Settlement, 3.	50m south of Woo	olleigh Bridge, Beaford
DESIGNATION:	Scheduled Monument (No.1021417)	CONDITION:	Unknown
PRINCIPAL VULNERABILITY:	Other	TREND:	Unknown
OWNER TYPE:	Private	CONTACT:	Principal Heritage at Risk Adviser 0117 975 0700
SITE NAME:	Bowl barrow 420m north west of Dural C	ross, Bradworthy	
DESIGNATION:	Scheduled Monument (No.1016643)	CONDITION:	Extensive significant problems
PRINCIPAL VULNERABILITY:	Other	TREND:	Declining
OWNER TYPE:	Private	CONTACT:	Principal Heritage at Risk Adviser 0117 975 0700
SITE NAME:	Bowl barrow 280m south west of Upcott	Cross, Broadwood	widger
DESIGNATION:	Scheduled Monument (No.1019546)	CONDITION:	Generally unsatisfactory
	,		with major localised problems
PRINCIPAL VULNERABILITY:	Other	TREND:	Declining
OWNER TYPE:	Private	CONTACT:	Principal Heritage at Risk Adviser 0117 975 0700
SITE NAME:	Thorn Barrow 520m south east of Coop, i	n Highermoor Plai	ntations, Broadwoodwidger
DESIGNATION:	Scheduled Monument (No.1017144)	CONDITION:	Generally satisfactory but with significant localised problems
PRINCIPAL VULNERABILITY:	Extensive animal burrowing	TREND:	Declining
OWNER TYPE:	Government or Agency	CONTACT:	Principal Heritage at Risk Adviser 0117 975 0700
SITE NAME:	Bowl barrow I30m north of Wrangworthy Cross, forming part of a round barrow cemetery, Buckland Brewer		
DESIGNATION:	Scheduled Monument (No.1018527)	CONDITION:	Extensive significant problems
PRINCIPAL VULNERABILITY:	Other	TREND:	Declining
OWNER TYPE:	Private	CONTACT:	Principal Heritage at Risk Adviser 0117 975 0700
SITE NAME:	Three bowl barrows 250m west of Bower,	Bulkworthy	
DESIGNATION:	Scheduled Monument (No.1020340)	CONDITION:	Extensive significant problems
DESIGN WITHOUT			
PRINCIPAL VULNERABILITY:	Arable ploughing	TREND:	Declining

- A Immediate risk of further rapid deterioration or loss of fabric; no solution agreed.

  B Immediate risk of further rapid deterioration or loss of fabric; solution agreed but not yet implemented.
- C Slow decay; no solution agreed.
- D Slow decay; solution agreed but not yet implemented.
- E Under repair or in fair to good repair, but no user identified; or under threat of vacancy with no obvious new user (applicable only to buildings capable of beneficial use).
- F Repair scheme in progress and (where applicable) end use or user identified; functionally redundant buildings with new use agreed but not yet implemented.

PRINCIPAL VULNERABILITY: Extensive animal burrowing TREND: Declining OWNERTYPE Private CONTACT: Principal Heritage at Risk Adviser 0117 975 0700  Two bowl barrows 600m and 750m west of Wrangworthy cross forming part of a round barrow of East Putford  DESIGNATION: Scheduled Monument (No.1018515) CONDITION: Extensive significant problems PRINCIPAL VULNERABILITY: Other TREND: Declining OWNER TYPE Private CONTACT: Principal Heritage at Risk Adviser 0117 975 0700  SITE NAME: Two bowl barrows one immediately north and one 100m south of Commonmoor Cottage forming part of a round barrow cemetery, East Putford  DESIGNATION: Scheduled Monument (No.1018516) CONDITION: Extensive significant problems PRINCIPAL VULNERABILITY: Other TREND: Declining OWNER TYPE Private CONTACT: Principal Heritage at Risk Adviser 0117 975 0700  SITE NAME: Rothern Bridge, Frithelstock  Scheduled Monument (No.1020702) CONDITION: Generally satisfactory	ITE NAME:	Two bowl barrows 690m and 760m south	west of Leworthy,	Clawton
PRINCIPLE UNIVERSEASURE  CONNECTED Private  CONNECTED Principal Heritage at Risk Adviser 0117 975 0700  CIONALITY  CIONAL	designation:	Scheduled Monument (No.1017974)	CONDITION:	· · · · · · · · · · · · · · · · · · ·
Designations  Clovelly Dykes hillfort, Clovelly  Scheduled Monument (No.1018522)  CONDITION  Scheduled Monument (No.1018522)  CONDITION  Generally unsatisfactory with major localised problems  Declining  Private  CONSCT:  Principal Heritage at Risk Adviser  Other  Tensor  Other Tensor  Other  Tensor  Other  Three fishponds at Winslade, East Putford  CONSCT:  Principal Heritage at Risk Adviser  OTH 7975 0700  Generally unsatisfactory with major localised problems  Generally unsatisfactory with major localised problems  Generally unsatisfactory with major localised problems  CONDITION  CONDITION  Scheduled Monument (No.1018526)  CONDITION  CON	RINCIPAL VULNERABILITY:	Scrub/tree growth	TREND:	,
Scheduled Monument (No.1018522)  Scheduled Monument (No.1018522)  Scheduled Monument (No.1018522)  Scheduled Monument (No.1018526)  Scheduled Monument (No.1017979)	DWNER TYPE:		CONTACT:	
with major localised problems Declining Development	ITE NAME:	Clovelly Dykes hillfort, Clovelly		
Private CONTACT: Principal Heritage at Risk Adviser 0117 975 0700  BITE NAME: Four bowl barrows II0m and 360m west of Wrangworthy Cross forming part of a round barrow cemetery, East Putford  Scheduled Monument (No.1018526) CONDITION With major localised problems  CONTACT: TREND: Declining Private CONTACT: Principal Heritage at Risk Adviser 0117 975 0700  Three fishponds at Winslade, East Putford  BITE NAME: Three fishponds at Winslade, East Putford  Scheduled Monument (No.1017979) CONDITION Generally satisfactory but with significant localised problem but with significant localised problem but with significant localised problem contact: Principal Heritage at Risk Adviser 0117 975 0700  BITE NAME: Two bowl barrows 600m and 750m west of Wrangworthy cross forming part of a round barrow of East Putford  CONTACT: Private CONTACT: Private Private Private CONTACT: Principal Heritage at Risk Adviser 0117 975 0700  BITE NAME: Two bowl barrows one immediately north and one 100m south of Commonmor Cottage forming part of a round barrow cemetery, East Putford  CONTACT: Private Private CONTACT: Principal Heritage at Risk Adviser 0117 975 0700  BITE NAME: Two bowl barrows one immediately north and one 100m south of Commonmor Cottage forming part of a round barrow cemetery, East Putford  CONTACT: Private Scheduled Monument (No.1018516) CONDITION Extensive significant problems Private CONTACT: Private Private CONTACT: Private Private Private CONTACT: Private Pri	DESIGNATION:	Scheduled Monument (No.1018522)	CONDITION:	· · · · · · · · · · · · · · · · · · ·
Four bowl barrows IIOm and 360m west of Wrangworthy Cross forming part of a round barrow cemetery, East Putford  Scheduled Monument (No.1018526)  CONDITION  Scheduled Monument (No.1018526)  CONTACT:  Private  Three fishponds at Winslade, East Putford  CONTACT:  Private  Three fishponds at Winslade, East Putford  CONTACT:  CO	RINCIPAL VULNERABILITY:	Scrub/tree growth	TREND:	Declining
FORMATION Scheduled Monument (No.1018526) CONDITION: Generally unsatisfactory with major localised problems  RENCHALVALNERABILITY: Other TERNO: Declining  Private CONTACT: Principal Heritage at Risk Adviser 0117 975 0700  Three fishponds at Winslade, East Putford  Three fishponds at Winslade, East Putford  SESCINATION: Scheduled Monument (No.1017979) CONDITION: Generally satisfactory but with significant localised problem post with significant localised problem post with significant localised problem private  Private CONTACT: Principal Heritage at Risk Adviser 0117 975 0700  TWO bowl barrows 600m and 750m west of Wrangworthy cross forming part of a round barrow of East Putford  SESCINATION: Scheduled Monument (No.1018515) CONDITION: Extensive significant problems  PRINCIPAL VALNERABILITY: Other TREND: Declining  Private CONTACT: Principal Heritage at Risk Adviser 0117 975 0700  TWO bowl barrows one immediately north and one 100m south of Commonmor Cottage forming part of a round barrow cemetery, East Putford  SESCINATION: Scheduled Monument (No.1018516) CONDITION: Extensive significant problems  PRINCIPAL VALNERABILITY: Other TREND: Declining  PRIVATE: Two bowl barrows one immediately north and one 100m south of Commonmor Cottage forming part of a round barrow cemetery, East Putford  SESCINATION: Scheduled Monument (No.1018516) CONDITION: Extensive significant problems  SCHEDULAU PRIVABILITY: Other TREND: Declining  PRIVATE: Rothern Bridge, Frithelstock  SESCINATION: Scheduled Monument (No.1020702) CONDITION: Generally satisfactory but with significant localised problem sexual part of the private of	OWNER TYPE:	Private	CONTACT:	
With major localised problems Declining Three fishponds at Winslade, East Putford  Three fishponds at Winslade,	ITE NAME:			ross
Other TRIBLO: Declining CONTRCT: Principal Heritage at Risk Adviser 0117 975 0700  Three fishponds at Winslade, East Putford  STEINAME Three fishponds at Winslade, East Putford  DESIGNATION Scheduled Monument (No.1017979) CONDITION: Generally satisfactory but with significant localised problem CONTRCT: Principal Heritage at Risk Adviser 0117 975 0700  TRIBLO: Declining CONTRCT: Principal Heritage at Risk Adviser 0117 975 0700  TRIBLO: Declining CONTRCT: Principal Heritage at Risk Adviser 0117 975 0700  Two bowl barrows 600m and 750m west of Wrangworthy cross forming part of a round barrow of East Putford  DESIGNATION: Scheduled Monument (No.1018515) CONDITION: Extensive significant problems  PRINCIPAL VALUERABLITY: Other TRIBLO: Declining  DESIGNATION: TRIBLO: Declining Principal Heritage at Risk Adviser 0117 975 0700  STIENAME: Two bowl barrows one immediately north and one 100m south of Commonmoor Cottage forming part of a round barrow cemetery. East Putford  DESIGNATION: Scheduled Monument (No.1018516) CONDITION: Extensive significant problems  PRINCIPAL VALUERABLITY: Other TRIBLO: Declining  Declining Private CONTRCT: Principal Heritage at Risk Adviser 0117 975 0700  STIENAME: Rothern Bridge, Frithelstock  DESIGNATION: Scheduled Monument (No.1020702) CONDITION: Generally satisfactory Dut with significant localised problem PRINCIPAL VALUERABLITY: Deterioration — in need of management TRIBLO: Declining Principal Heritage at Risk Adviser OWNERTYPE: DownertyPe: Local authority Contract: Principal Heritage at Risk Adviser Principal	DESIGNATION:	Scheduled Monument (No.1018526)	CONDITION:	Generally unsatisfactory
Private Contact: Principal Heritage at Risk Adviser 0117 975 0700  Three fishponds at Winslade, East Putford  Scheduled Monument (No.1017979) CONDITION: Generally satisfactory but with significant localised problem Private Private Contact: Principal Heritage at Risk Adviser 0117 975 0700  Two bowl barrows 600m and 750m west of Wrangworthy cross forming part of a round barrow of East Putford  Two bowl barrows 600m and 750m west of Wrangworthy cross forming part of a round barrow of East Putford  Scheduled Monument (No.1018515) CONDITION: Extensive significant problems  Private Contact: Principal Heritage at Risk Adviser 0117 975 0700  Two bowl barrows one immediately north and one 100m south of Commonmoor Cottage forming part of a round barrow cemetery, East Putford  Two bowl barrows one immediately north and one 100m south of Commonmoor Cottage forming part of a round barrow cemetery, East Putford  Two bowl barrows one immediately north and one 100m south of Commonmoor Cottage forming part of a round barrow cemetery, East Putford  Two bowl barrows one immediately north and one 100m south of Commonmoor Cottage forming part of a round barrow cemetery, East Putford  Two bowl barrows one immediately north and one 100m south of Commonmoor Cottage forming part of a round barrow cemetery, East Putford  Two bowl barrows one immediately north and one 100m south of Commonmoor Cottage forming part of a round barrow cemetery, East Putford  Two bowl barrows one immediately north and one 100m south of Commonmoor Cottage forming part of a round barrow cemetery, East Putford  Two bowl barrows one immediately north and one 100m south of Commonmoor Cottage forming part of a round barrow cemetery, East Putford  Two bowl barrows one immediately north and one 100m south of Commonmoor Cottage forming part of a round barrow cemetery. East Putford  Two bowl barrows one immediately north and one 100m south of Commonmoor Cottage forming part of a round barrow cemetery. Extensive significant problems particles and particles at Risk Advis				with major localised problems
Three fishponds at Winslade, East Putford  Scheduled Monument (No.1017979)  CONDITION: Generally satisfactory but with significant localised problem to the significant localised problem of the significant problem of the significant localised problem of the significant l	RINCIPAL VULNERABILITY:	Other	TREND:	
Scheduled Monument (No.1017979)  CONDITION: Generally satisfactory but with significant localised problem with significant localised problem with significant localised problem of the private of the pri	OWNER TYPE:	Private	CONTACT:	
Dut with significant localised problem Declining Declini	ITE NAME:	Three fishponds at Winslade, East Putford		
Private  Two bowl barrows 600m and 750m west of Wrangworthy cross forming part of a round barrow of East Putford  Scheduled Monument (No.1018515)  Scheduled Monument (No.1018515)  STENAME:  Two bowl barrows one immediately north and one 100m south of Commonmoor Cottage forming part of a round barrow cemetery, East Putford  TREND:  Declining  Two bowl barrows one immediately north and one 100m south of Commonmoor Cottage forming part of a round barrow cemetery, East Putford  DESIGNATION:  Scheduled Monument (No.1018516)  CONDITION:  Extensive significant problems  PRINCIPAL VULNERABILITY:  Other  TREND:  Declining  OWNERTYPE  Private  CONTACT:  Principal Heritage at Risk Adviser  0117 975 0700  STENAME:  Rothern Bridge, Frithelstock  DESIGNATION:  Scheduled Monument (No.1020702)  STENAME:  Rothern Bridge, Frithelstock  DESIGNATION:  Scheduled Monument (No.1020702)  CONDITION:  Generally satisfactory but with significant localised problem ownertype  PRINCIPAL VULNERABILITY:  Deterioration — in need of management  TREND: Declining  OWNERTYPE  Local authority  CONTACT:  Principal Heritage at Risk Adviser	designation:	Scheduled Monument (No.1017979)	CONDITION:	Generally satisfactory but with significant localised problems
Two bowl barrows 600m and 750m west of Wrangworthy cross forming part of a round barrow of East Putford  DESIGNATION: Scheduled Monument (No.1018515) CONDITION: Extensive significant problems  PRINCIPAL VULNERABILITY: Other TREND: Declining  DEVINERTYPE Private CONTACT: Principal Heritage at Risk Adviser  0117 975 0700  Two bowl barrows one immediately north and one 100m south of Commonmoor Cottage  forming part of a round barrow cemetery, East Putford  DESIGNATION: Scheduled Monument (No.1018516) CONDITION: Extensive significant problems  PRINCIPAL VULNERABILITY: Other TREND: Declining  DOWNERTYPE Private CONTACT: Principal Heritage at Risk Adviser  0117 975 0700  THE NAME: Rothern Bridge, Frithelstock  DESIGNATION: Scheduled Monument (No.1020702) CONDITION: Generally satisfactory  but with significant localised problem  PRINCIPAL VULNERABILITY: Deterioration — in need of management TREND: Declining  DOWNERTYPE Local authority CONTACT: Principal Heritage at Risk Adviser	RINCIPAL VULNERABILITY:	Extensive animal burrowing	TREND:	
East Putford  DESIGNATION: Scheduled Monument (No.1018515) CONDITION: Extensive significant problems  PRINCIPAL VULNERABILITY: Other TREND: Declining  DECLINING  DECLINING  Private CONTACT: Principal Heritage at Risk Adviser  0117 975 0700  DECLINING  TWO bowl barrows one immediately north and one 100m south of Commonmoor Cottage  forming part of a round barrow cemetery, East Putford  DESIGNATION: Scheduled Monument (No.1018516) CONDITION: Extensive significant problems  PRINCIPAL VULNERABILITY: Other TREND: Declining  DWNERTYPE: Private CONTACT: Principal Heritage at Risk Adviser  0117 975 0700  RETE NAME: Rothern Bridge, Frithelstock  DESIGNATION: Scheduled Monument (No.1020702) CONDITION: Generally satisfactory  but with significant localised problem  PRINCIPAL VULNERABILITY: Deterioration — in need of management TREND: Declining  DWNERTYPE: Local authority CONTACT: Principal Heritage at Risk Adviser	OWNER TYPE:	Private	CONTACT:	
PRINCIPAL VULNERABILITY: Other TREND: Declining OWNERTYPE: Private Private CONTACT: Principal Heritage at Risk Adviser 0117 975 0700  SITE NAME: Two bowl barrows one immediately north and one I00m south of Commonmoor Cottage forming part of a round barrow cemetery, East Putford  DESIGNATION: Scheduled Monument (No.1018516) CONDITION: Extensive significant problems PRINCIPAL VULNERABILITY: Other TREND: Declining OWNERTYPE: Private CONTACT: Principal Heritage at Risk Adviser 0117 975 0700  SITE NAME: Rothern Bridge, Frithelstock  DESIGNATION: Scheduled Monument (No.1020702) CONDITION: Generally satisfactory but with significant localised problem PRINCIPAL VULNERABILITY: Deterioration — in need of management TREND: Declining OWNERTYPE: Local authority CONTACT: Principal Heritage at Risk Adviser	ITE NAME:		f Wrangworthy ci	ross forming part of a round barrow cer
Private Private CONTACT: Principal Heritage at Risk Adviser 0117 975 0700  Two bowl barrows one immediately north and one 100m south of Commonmoor Cottage forming part of a round barrow cemetery, East Putford  DESIGNATION: Scheduled Monument (No.1018516) CONDITION: Extensive significant problems PRINCIPAL VULNERABILITY: Other TREND: Declining  OWNER TYPE: Private CONTACT: Principal Heritage at Risk Adviser 0117 975 0700  SITE NAME: Rothern Bridge, Frithelstock  DESIGNATION: Scheduled Monument (No.1020702) CONDITION: Generally satisfactory but with significant localised problem PRINCIPAL VULNERABILITY: Deterioration — in need of management TREND: Declining  OWNER TYPE: Local authority CONTACT: Principal Heritage at Risk Adviser	DESIGNATION:	Scheduled Monument (No.1018515)	CONDITION:	Extensive significant problems
Private Private Contact: Principal Heritage at Risk Adviser 0117 975 0700  Two bowl barrows one immediately north and one I00m south of Commonmoor Cottage forming part of a round barrow cemetery, East Putford  Scheduled Monument (No.1018516) Condition: Extensive significant problems  RINCIPAL VULNERABILITY: Other TREND: Declining  Declining  Declining  TREND: Principal Heritage at Risk Adviser  O117 975 0700  TREND: OTHER Principal Heritage at Risk Adviser  O117 975 0700  TREND: OTHER Principal Heritage at Risk Adviser  O117 975 0700  TREND: Generally satisfactory  but with significant localised problem  RINCIPAL VULNERABILITY: Deterioration — in need of management TREND: Declining  Deviner Type: Local authority Contact: Principal Heritage at Risk Adviser	RINCIPAL VULNERABILITY:	· · · · · · · · · · · · · · · · · · ·	TREND:	9 ,
forming part of a round barrow cemetery, East Putford  DESIGNATION: Scheduled Monument (No.1018516) CONDITION: Extensive significant problems  Declining  Declining  Development (No.1018516) CONTACT: Principal Heritage at Risk Adviser  0117 975 0700  Rothern Bridge, Frithelstock  DESIGNATION: Scheduled Monument (No.1020702) CONDITION: Generally satisfactory but with significant localised problem  PRINCIPAL VULNERABILITY: Deterioration — in need of management TREND: Declining  Development (No.1020702) Principal Heritage at Risk Adviser  Development (No.1020702) CONTACT: Principal Heritage at Risk Adviser	OWNER TYPE:		CONTACT:	
PRINCIPAL VULNERABILITY: Other Private Owner type: Private Private Ontact: Principal Heritage at Risk Adviser 0117 975 0700  Rothern Bridge, Frithelstock DESIGNATION: Scheduled Monument (No.1020702) CONDITION: Generally satisfactory but with significant localised problem PRINCIPAL VULNERABILITY: Deterioration — in need of management Declining Deveneration — in need of management Declining Deveneration — in need of management Declining Declini	ITE NAME:			th of Commonmoor Cottage
Private  CONTACT: Principal Heritage at Risk Adviser 0117 975 0700  Rothern Bridge, Frithelstock  DESIGNATION: Scheduled Monument (No.1020702)  CONDITION: Generally satisfactory but with significant localised problem  PRINCIPAL VULNERABILITY: Deterioration — in need of management Development Trend: Declining  Development Trend: Declining  Development Trend: Principal Heritage at Risk Adviser	DESIGNATION:	Scheduled Monument (No.1018516)	CONDITION:	Extensive significant problems
Rothern Bridge, Frithelstock  Scheduled Monument (No.1020702)  CONDITION: Generally satisfactory but with significant localised problem  RINCIPAL VULNERABILITY: Deterioration — in need of management  TREND: Declining  WARRITYPE: Local authority  CONTACT: Principal Heritage at Risk Adviser	RINCIPAL VULNERABILITY:	Other	TREND:	Declining
Scheduled Monument (No.1020702)  CONDITION: Generally satisfactory but with significant localised problem principal vulnerability:  Deterioration – in need of management  TREND: Declining  WARRATYPE: Local authority  CONTACT: Principal Heritage at Risk Adviser	WNER TYPE:	Private	CONTACT:	
but with significant localised problem PRINCIPAL VULNERABILITY: Deterioration — in need of management TREND: Declining Downer Type: Local authority CONTACT: Principal Heritage at Risk Adviser	ITE NAME:	Rothern Bridge, Frithelstock		
PRINCIPAL VULNERABILITY: Deterioration — in need of management TREND: Declining  OWNER TYPE: CONTACT: Principal Heritage at Risk Adviser	designation:	Scheduled Monument (No.1020702)	CONDITION:	Generally satisfactory but with significant localised problems
OWNERTYPE: Local authority contact: Principal Heritage at Risk Adviser	RINCIPAL VULNERABILITY:	Deterioration – in need of management	TREND:	
	DWNER TYPE:	-	CONTACT:	

- A Immediate risk of further rapid deterioration or loss of fabric; no solution agreed.

  B Immediate risk of further rapid deterioration or loss of fabric; solution agreed but not yet implemented.
- C Slow decay; no solution agreed.
- D Slow decay; solution agreed but not yet implemented.
- E Under repair or in fair to good repair, but no user identified; or under threat of vacancy with no obvious new user (applicable only to buildings capable of beneficial use).
- F Repair scheme in progress and (where applicable) end use or user identified; functionally redundant buildings with new use agreed but not yet implemented.

SITE NAME:	Round barrow on south east of Darracott	Moor, Great Torri	ngton
DESIGNATION:	Scheduled Monument (No.1012444)	CONDITION:	Generally satisfactory but with significant localised problems
PRINCIPAL VULNERABILITY:	Extensive vehicle damage/erosion	TREND:	Declining
OWNER TYPE:	Private	CONTACT:	Principal Heritage at Risk Adviser 0117 975 0700
SITE NAME:	Hender Barrow, Halwill		
DESIGNATION:	Scheduled Monument (No.1019727)	CONDITION:	Generally unsatisfactory with major localised problems
PRINCIPAL VULNERABILITY:	Scrub/tree growth	TREND:	Declining
OWNER TYPE:	Private	CONTACT:	Principal Heritage at Risk Adviser 0117 975 0700
SITE NAME:	Bowl barrow 300m south east of Gorvin, F	Hartland	
DESIGNATION:	Scheduled Monument (No.1016645)	CONDITION:	Extensive significant problems
PRINCIPAL VULNERABILITY:	Other	TREND:	Declining
OWNER TYPE:	Private	CONTACT:	Principal Heritage at Risk Adviser 0117 975 0700
SITE NAME:	Bowl barrow 520m west of Higher Welsfor	rd, Hartland	
DESIGNATION:	Scheduled Monument (No.1017138)	CONDITION:	Extensive significant problems
PRINCIPAL VULNERABILITY:	Other	TREND:	Declining
OWNER TYPE:	Private	CONTACT:	Principal Heritage at Risk Adviser 0117 975 0700
SITE NAME:	Bowl barrow 580m north west of Gorvin,	Hartland	
DESIGNATION:	Scheduled Monument (No.1016648)	CONDITION:	Extensive significant problems
PRINCIPAL VULNERABILITY:	Other	TREND:	Declining
OWNER TYPE:	Private	CONTACT:	Principal Heritage at Risk Adviser 0117 975 0700
SITE NAME:	Embury Beacon camp, Hartland		
DESIGNATION:	Scheduled Monument (No.1003845)	CONDITION:	Extensive significant problems
PRINCIPAL VULNERABILITY:	Coastal erosion	TREND:	Declining
OWNER TYPE:	Private	CONTACT:	Principal Heritage at Risk Adviser 0117 975 0700
SITE NAME:	Three bowl barrows and one bell barrow on Bursdon Moor situated 670m north east of Lutsford Cross, Hartland		
DESIGNATION:	Scheduled Monument (No.1019257)	CONDITION:	Generally satisfactory but with significant localised problems
PRINCIPAL VULNERABILITY:	Scrub/tree growth	TREND:	Declining
OWNER TYPE:	Private	CONTACT:	Principal Heritage at Risk Adviser 0117 975 0700
SITE NAME:	Two bowl barrows 400m north west of Go	orvin, Hartland	
DESIGNATION:	Scheduled Monument (No.1016647)	CONDITION:	Extensive significant problems
PRINCIPAL VULNERABILITY:	Other	TREND:	Declining
OWNER TYPE:	Private	CONTACT:	Principal Heritage at Risk Adviser

- A Immediate risk of further rapid deterioration or loss of fabric; no solution agreed.

  B Immediate risk of further rapid deterioration or loss of fabric; solution agreed but not yet implemented.
- C Slow decay; no solution agreed.
- D Slow decay; solution agreed but not yet implemented.
- E Under repair or in fair to good repair, but no user identified; or under threat of vacancy with no obvious new user (applicable only to buildings capable of beneficial use).
- F Repair scheme in progress and (where applicable) end use or user identified; functionally redundant buildings with new use agreed but not yet implemented.

#### ABBREVIATIONS

SITE NAME:	Bowl barrow on Ugworthy Moor 510m south of West Ugworthy House, Holsworthy Hamlets			
DESIGNATION:	Scheduled Monument (No.1017977)	CONDITION:	Extensive significant problems	
PRINCIPAL VULNERABILITY:	Other	TREND:	Declining	
OWNER TYPE:	Private	CONTACT:	Principal Heritage at Risk Adviser 0117 975 0700	
SITE NAME:	Berry Castle hillfort in Huntshaw Wood, H	untshaw		
designation:	Scheduled Monument (No.1016225)	CONDITION:	Generally satisfactory but with significant localised problems	
PRINCIPAL VULNERABILITY:	Forestry	TREND:	Declining	
OWNER TYPE:	Private	CONTACT:	Principal Heritage at Risk Adviser 0117 975 0700	
SITE NAME:	Bowl barrow 60m west of St James's Churc	ch, Luffincott		
DESIGNATION:	Scheduled Monument (No.1020476)	CONDITION:	Extensive significant problems	
PRINCIPAL VULNERABILITY:	Arable ploughing	TREND:	Declining	
OWNER TYPE:	Private	CONTACT:	Principal Heritage at Risk Adviser 0117 975 0700	
SITE NAME:	Moated site at Grange Farm, Merton			
DESIGNATION:	Scheduled Monument (No.1017867)	CONDITION:	Extensive significant problems	
PRINCIPAL VULNERABILITY:	Other	TREND:	Declining	
OWNER TYPE:	Private	CONTACT:	Principal Heritage at Risk Adviser	
			0117 975 0700	
SITE NAME:	Cross ridge dyke on Godborough Castle e	arthwork north w		
	Cross ridge dyke on Godborough Castle e Scheduled Monument (No.1002640)	arthwork north w		
DESIGNATION:			est of Turner's Wood, Northam	
DESIGNATION: PRINCIPAL VULNERABILITY:	Scheduled Monument (No.1002640)	CONDITION:	rest of Turner's Wood, Northam Unknown	
DESIGNATION: PRINCIPAL VULNERABILITY: OWNER TYPE:	Scheduled Monument (No.1002640) Scrub/tree growth	CONDITION: TREND:	est of Turner's Wood, Northam  Unknown Stable Principal Heritage at Risk Adviser	
DESIGNATION: PRINCIPAL VULNERABILITY: OWNER TYPE: SITE NAME:	Scheduled Monument (No.1002640) Scrub/tree growth Other	CONDITION: TREND:	vest of Turner's Wood, Northam  Unknown Stable Principal Heritage at Risk Adviser 0117 975 0700  Generally satisfactory	
DESIGNATION: PRINCIPAL VULNERABILITY: OWNER TYPE:  SITE NAME: DESIGNATION:	Scheduled Monument (No.1002640) Scrub/tree growth Other  Hallsannery limekiln, Northam	CONDITION: TREND: CONTACT:	est of Turner's Wood, Northam  Unknown Stable Principal Heritage at Risk Adviser 0117 975 0700  Generally satisfactory but with significant localised problems Declining	
DESIGNATION: PRINCIPAL VULNERABILITY: OWNER TYPE:  SITE NAME: DESIGNATION: PRINCIPAL VULNERABILITY:	Scheduled Monument (No.1002640) Scrub/tree growth Other  Hallsannery limekiln, Northam Scheduled Monument (No.1004578)	CONDITION: TREND: CONTACT:  CONDITION:	est of Turner's Wood, Northam  Unknown Stable Principal Heritage at Risk Adviser 0117 975 0700  Generally satisfactory but with significant localised problems	
DESIGNATION: PRINCIPAL VULNERABILITY: OWNER TYPE:  SITE NAME: DESIGNATION: PRINCIPAL VULNERABILITY: OWNER TYPE:	Scheduled Monument (No.1002640) Scrub/tree growth Other  Hallsannery limekiln, Northam Scheduled Monument (No.1004578) Other	CONDITION: TREND: CONTACT:  CONDITION: TREND:	est of Turner's Wood, Northam  Unknown Stable Principal Heritage at Risk Adviser 0117 975 0700  Generally satisfactory but with significant localised problems Declining Principal Heritage at Risk Adviser	
DESIGNATION: PRINCIPAL VULNERABILITY: OWNER TYPE:  SITE NAME: DESIGNATION: PRINCIPAL VULNERABILITY: OWNER TYPE:	Scheduled Monument (No.1002640) Scrub/tree growth Other  Hallsannery limekiln, Northam Scheduled Monument (No.1004578)  Other Private  Northcott Wood camp, Northcott Scheduled Monument (No.1003863)	CONDITION: TREND: CONTACT:  CONDITION: TREND:	est of Turner's Wood, Northam  Unknown Stable Principal Heritage at Risk Adviser 0117 975 0700  Generally satisfactory but with significant localised problems Declining Principal Heritage at Risk Adviser	
DESIGNATION:  PRINCIPAL VULNERABILITY:  OWNER TYPE:  SITE NAME:  DESIGNATION:  OWNER TYPE:  SITE NAME:  DESIGNATION:	Scheduled Monument (No.1002640) Scrub/tree growth Other  Hallsannery limekiln, Northam Scheduled Monument (No.1004578)  Other Private  Northcott Wood camp, Northcott Scheduled Monument (No.1003863)  Scrub/tree growth	CONDITION: TREND: CONTACT:  CONDITION: TREND: CONTACT:	Pest of Turner's Wood, Northam  Unknown Stable Principal Heritage at Risk Adviser 0117 975 0700  Generally satisfactory but with significant localised problems Declining Principal Heritage at Risk Adviser 0117 975 0700  Generally unsatisfactory with major localised problems Declining	
SITE NAME:  DESIGNATION: PRINCIPAL VULNERABILITY:  OWNER TYPE:  SITE NAME:  DESIGNATION:  PRINCIPAL VULNERABILITY:  OWNER TYPE:  SITE NAME:  DESIGNATION:  PRINCIPAL VULNERABILITY:  OWNER TYPE:	Scheduled Monument (No.1002640) Scrub/tree growth Other  Hallsannery limekiln, Northam Scheduled Monument (No.1004578)  Other Private  Northcott Wood camp, Northcott Scheduled Monument (No.1003863)	CONDITION: TREND: CONTACT:  CONDITION: TREND: CONTACT:	Pest of Turner's Wood, Northam  Unknown  Stable  Principal Heritage at Risk Adviser  0117 975 0700  Generally satisfactory but with significant localised problems  Declining  Principal Heritage at Risk Adviser  0117 975 0700  Generally unsatisfactory with major localised problems	
DESIGNATION: PRINCIPAL VULNERABILITY: OWNER TYPE:  SITE NAME: DESIGNATION: PRINCIPAL VULNERABILITY: OWNER TYPE:  SITE NAME: DESIGNATION: PRINCIPAL VULNERABILITY: OWNER TYPE:	Scheduled Monument (No.1002640) Scrub/tree growth Other  Hallsannery limekiln, Northam Scheduled Monument (No.1004578)  Other Private  Northcott Wood camp, Northcott Scheduled Monument (No.1003863)  Scrub/tree growth	CONDITION: TREND: CONTACT:  CONDITION: TREND: CONTACT:  CONDITION: TREND: CONTACT:	Unknown Stable Principal Heritage at Risk Adviser 0117 975 0700  Generally satisfactory but with significant localised problems Declining Principal Heritage at Risk Adviser 0117 975 0700  Generally unsatisfactory with major localised problems Declining Principal Heritage at Risk Adviser	
DESIGNATION: PRINCIPAL VULNERABILITY: OWNER TYPE:  SITE NAME: DESIGNATION: PRINCIPAL VULNERABILITY: OWNER TYPE:  SITE NAME: DESIGNATION:	Scheduled Monument (No.1002640) Scrub/tree growth Other  Hallsannery limekiln, Northam Scheduled Monument (No.1004578)  Other Private  Northcott Wood camp, Northcott Scheduled Monument (No.1003863)  Scrub/tree growth Private	CONDITION: TREND: CONTACT:  CONDITION: TREND: CONTACT:  CONDITION: TREND: CONTACT:	Unknown Stable Principal Heritage at Risk Adviser 0117 975 0700  Generally satisfactory but with significant localised problems Declining Principal Heritage at Risk Adviser 0117 975 0700  Generally unsatisfactory with major localised problems Declining Principal Heritage at Risk Adviser	
DESIGNATION: PRINCIPAL VULNERABILITY: OWNER TYPE:  SITE NAME: DESIGNATION: PRINCIPAL VULNERABILITY: OWNER TYPE:  DESIGNATION: PRINCIPAL VULNERABILITY: OWNER TYPE:  SITE NAME: OWNER TYPE:	Scheduled Monument (No.1002640) Scrub/tree growth Other  Hallsannery limekiln, Northam Scheduled Monument (No.1004578)  Other Private  Northcott Wood camp, Northcott Scheduled Monument (No.1003863)  Scrub/tree growth Private  Bowl barrow 685m NNE of Moorfield, Peters	CONDITION: TREND: CONTACT:  CONDITION: TREND: CONTACT:  CONDITION: TREND: CONTACT:	Unknown Stable Principal Heritage at Risk Adviser 0117 975 0700  Generally satisfactory but with significant localised problems Declining Principal Heritage at Risk Adviser 0117 975 0700  Generally unsatisfactory with major localised problems Declining Principal Heritage at Risk Adviser 0117 975 0700	

- A Immediate risk of further rapid deterioration or loss of fabric; no solution agreed.

  B Immediate risk of further rapid deterioration or loss of fabric; solution agreed but not yet implemented.
- C Slow decay; no solution agreed.
- D Slow decay; solution agreed but not yet implemented.
- E Under repair or in fair to good repair, but no user identified; or under threat of vacancy with no obvious new user (applicable only to buildings capable of beneficial use).
- F Repair scheme in progress and (where applicable) end use or user identified; functionally redundant buildings with new use agreed but not yet implemented.

SITE NAME:	Beacon on Belland Moor 770m north east	of Belland, Tetcott	
DESIGNATION:	Scheduled Monument (No.1020609)	CONDITION:	Generally unsatisfactory
			with major localised problems
PRINCIPAL VULNERABILITY:	Arable ploughing	TREND:	Declining
OWNER TYPE:	Private	CONTACT:	Principal Heritage at Risk Adviser
			0117 975 0700
SITE NAME:	Bideford		
DESIGNATION:	Conservation Area	CONDITION:	Very bad
VULNERABILITY:	Low	TREND:	Improving
CONTACT:	Sarah Chappell (LPA) 01237 428742	NEW ENTRY?:	No

SITE NAME:	Northam		
DESIGNATION:	Conservation Area	CONDITION:	Poor
VULNERABILITY:	Low	TREND:	Deteriorating
CONTACT:	Sarah Chappell (LPA) 01237 428742	NEW ENTRY?:	No

#### WEST DEVON



Gawton Mine complex, Gulworthy

Former copper and arsenic mine and processing complex comprising a full range of buildings from cooperage to engine houses. Structures are at risk from a lack of maintenance.

DESIGNATION: Scheduled Monument, WHS Poor CONDITION: N/A OCCUPANCY: A(A)PRIORITY-OWNER TYPE: Private

Contact: Principal Heritage at Risk Adviser 0117 975 0700



SITE NAME: Kelly House, Kelly

CI8 house. Serious maintenance issues. Roof in need of renewal, rear medieval wing partly propped. Main house weathertight and maintenance gradually being addressed.

DESIGNATION: Listed Building Grade I Poor CONDITION: OCCUPANCY: Part occupied C (C) PRIORITY: OWNERTYPE: Private

Contact: Principal Heritage at Risk Adviser 0117 975 0700



Stable block north of Kelly House, SITE NAME: Kelly

Stables, 1740. Partly used, part collapsed.

DESIGNATION: Listed Building Grade II\* CONDITION: Very bad Part occupied OCCUPANCY: A (A) PRIORITY: Private OWNER TYPE:

Contact: Principal Heritage at Risk Adviser 0117 975 0700



SITE NAME: Lower Sessland Farm including cob walls adjoining to north west and south west, Sessland Lane, South Tawton

DESIGNATION: Listed Building Grade II\* CONDITION: Very bad

OCCUPANCY: Part occupied A(A)PRIORITY: OWNERTYPE: Private

Late medieval thatched farmhouse with later additions including CI7 hall bay and parlour wing. Further CI7 addition to north west has been used as a separate cottage and is now vacant and in very poor condition with severe water penetration and decay of thatch and roof timbers. Temporary protection was erected in 2006 following an Urgent Works Notice. Owner negotiating over repairs.

Contact: Principal Heritage at Risk Adviser 0117 975 0700

#### PRIORITY (FOR BUILDINGS)

- Immediate risk of further rapid deterioration or loss of fabric; no solution agreed.
- Immediate risk of further rapid deterioration or loss of fabric; solution agreed but not yet implemented.
- C Slow decay; no solution agreed.
- D Slow decay; solution agreed but not yet implemented.
- Under repair or in fair to good repair, but no user identified; or under threat of vacancy with no obvious new user (applicable only to buildings capable of beneficial use).
- Repair scheme in progress Repair scheme in progress and (where applicable) end use or user identified; functionally redundant buildings with new use agreed but not yet implemented.

NOTE: 2011 priority categories are given in brackets.

## **ABBREVIATIONS**

CA LB LPA NP RPG SM Conservation Area Conservation Area Listed Building Local Planning Authority National Park Registered Park and Garden Scheduled Monument Unitary Authority World Heritage Site UA WHS



Guildhall and police station, SITE NAME: Abbey Place, Guildhall Square,

Tavistock

DESIGNATION: Listed Building Grade II\*, WHS, CA

Poor CONDITION: OCCUPANCY: Vacant

B (New entry) PRIORITY:

Trust OWNER TYPE:

CONDITION:

OWNER TYPE:

PRIORITY:

Completed 1848, incorporating medieval fabric in part. Court use ended 1997 and police station now relocated. The first known example of a combined police station and magistrates court. Roof is in very poor condition and fabric in general urgently needs attention. Devon Historic Trust has prepared an options appraisal which identifies repair needs.

Contact: Principal Heritage at Risk Adviser 0117 975 0700

Early CI5 church, restored 1870s. Very soon after this

Church of St Peter, SITE NAME: Lamerton

Poor

the church suffered a major fire which destroyed almost everything except for the external walls and the tower. Rebuilding work was completed in 1880 following the CI5 design including the barrel-vaulted roof. The main area of concern is the tower, which suffers from permanent dampness. The condition of the stonework at the top of the tower also gives cause for concern. A Repair Grant for Places of Worship was successfully applied for in 2011.

Contact: Principal Heritage at Risk Adviser 0117 975 0700



SITE NAME: Church of St Andrew,

South Tawton

B (New entry)

The church is mostly CI5 and was restored and vestry added in 1881. Good interior with fine bosses to roofs. There are major leaks in the north and south aisles and both roofs require renewal. A grant was offered in 2011 towards repair to roofs.

DESIGNATION: Listed Place of Worship Grade I

DESIGNATION: Listed Place of Worship Grade II\*

Religious organisation

Very bad PRIORITY: B (New entry) OWNER TYPE: Religious organisation

Contact: Principal Heritage at Risk Adviser 0117 975 0700



Church of Our Lady SITE NAME:

and St Mary Magdalene, Callington Road, Tavistock

DESIGNATION: Listed Place of Worship Grade II\*,

WHS. CA

CONDITION: Poor F (B)

OWNER TYPE: Religious organisation

Built 1825-67 by Henry Clutton for the Duke of Norfolk. The church has previously been at risk of closure, although it has recently increased its congregation. The church has had English Heritage funding to investigate structural cracking and its cause. A scheme for repair has been agreed and works are ongoing with grant aid applied for in 2010.

Contact: Principal Heritage at Risk Adviser 0117 975 0700

SITE NAME:	Round barrow cemetery and beacon at Heathfield, 650m west of Moorlands, Brentor		
DESIGNATION:	Scheduled Monument (No.1020075)	CONDITION:	Generally unsatisfactory
			with major localised problems
PRINCIPAL VULNERABILITY:	Plant growth	TREND:	Declining
OWNER TYPE:	Private	CONTACT:	Principal Heritage at Risk Adviser
			0117 975 0700

SITE NAME:	Motte with two baileys and a multivallate hillfort at Burley Wood, Bridestowe		
DESIGNATION:	Scheduled Monument (No.1018519)	CONDITION:	Generally satisfactory
			but with significant localised problems
PRINCIPAL VULNERABILITY:	Plant growth	TREND:	Stable
OWNER TYPE:	Private	CONTACT:	Principal Heritage at Risk Adviser
			0117 975 0700

#### PRIORITY (FOR BUILDINGS)

- Immediate risk of further rapid deterioration or loss of fabric; no solution agreed.
- Immediate risk of further rapid deterioration or loss of fabric; solution agreed but not yet implemented.
- C Slow decay; no solution agreed.
- D Slow decay; solution agreed but not yet implemented.
- Under repair or in fair to good repair, but no user identified; or under threat of vacancy with no obvious new user (applicable only to buildings capable of beneficial use).
- Repair scheme in progress Repair scheme in progress and (where applicable) end use or user identified; functionally redundant buildings with new use agreed but not yet implemented.

NOTE: 2011 priority categories are given in brackets.

## **ABBREVIATIONS**

CA LB LPA NP RPG SM Conservation Area Conservation Area Listed Building Local Planning Authority National Park Registered Park and Garden Scheduled Monument Unitary Authority World Heritage Site

SITE NAME:	Iron Age defended settlement in Dunterue Wo	ood, 570m sout	h of Castle Head, Dunterton
DESIGNATION:	Scheduled Monument (No.1020273)	CONDITION:	Generally satisfactory
			but with significant localised problems
PRINCIPAL VULNERABILITY:	Scrub/tree growth	TREND:	Stable
OWNER TYPE:	Private	CONTACT:	Principal Heritage at Risk Adviser 0117 975 0700
SITE NAME:	Bowl barrow 620m north of Higher Eworthy,	Germansweek	
DESIGNATION:	Scheduled Monument (No.1017971)	CONDITION:	Generally unsatisfactory with major localised problems
PRINCIPAL VULNERABILITY:	Extensive animal burrowing	TREND:	Declining
OWNER TYPE:	Private	CONTACT:	Principal Heritage at Risk Adviser 0117 975 0700
SITE NAME:	Gawton arsenic mine and flue, Gulworthy		
DESIGNATION:	Scheduled Monument (No.1002667)	CONDITION:	Extensive significant problems
PRINCIPAL VULNERABILITY:	Other	TREND:	Declining
OWNER TYPE:	Private	CONTACT:	Principal Heritage at Risk Adviser 0117 975 0700
SITE NAME:	Morwellham Quay: transport infrastructure, part of the water co	ntrol system an	d a manganese mill, Gulworthy
DESIGNATION:	Scheduled Monument (No.1021461)	CONDITION:	Generally satisfactory but with significant localised problems
PRINCIPAL VULNERABILITY:	Development requiring planning permission	TREND:	Stable
OWNER TYPE:	Private	CONTACT:	Principal Heritage at Risk Adviser 0117 975 0700
SITE NAME:	Roman forts, marching camps and associated i	monuments, No	orth Tawton
DESIGNATION:	Scheduled Monument (No.1021151)	CONDITION:	Generally satisfactory but with significant localised problems
PRINCIPAL VULNERABILITY:	Arable ploughing	TREND:	Declining
OWNER TYPE:	Private	CONTACT:	Principal Heritage at Risk Adviser 0117 975 0700
SITE NAME:	Guide post at Place Cross, Okehampton Ham	lets	
DESIGNATION:	Scheduled Monument (No.1020069)	CONDITION:	Extensive significant problems
PRINCIPAL VULNERABILITY:	Other	TREND:	Declining
OWNER TYPE:	Private	CONTACT:	Principal Heritage at Risk Adviser 0117 975 0700
SITE NAME:	Bere Alston		
DESIGNATION:	Conservation Area	CONDITION:	Very bad
VULNERABILITY:	Medium	TREND:	No significant change
CONTACT:	Laura Batham (LPA) 01822 813600	NEW ENTRY?:	No
SITE NAME:	Hatherleigh		
DESIGNATION:	Conservation Area	CONDITION:	Poor
VULNERABILITY:	Medium	TREND:	Deteriorating
CONTACT:	Laura Batham (LPA) 01822 813600	NEW ENTRY?:	No

- A Immediate risk of further rapid deterioration or loss of fabric; no solution agreed.

  B Immediate risk of further rapid deterioration or loss of fabric; solution agreed but not yet implemented.
- C Slow decay; no solution agreed.
- D Slow decay; solution agreed but not yet implemented.
- E Under repair or in fair to good repair, but no user identified; or under threat of vacancy with no obvious new user (applicable only to buildings capable of beneficial use).
- F Repair scheme in progress and (where applicable) end use or user identified; functionally redundant buildings with new use agreed but not yet implemented.

#### ABBREVIATIONS

SITE NAME:	North Tawton		
DESIGNATION:	Conservation Area	CONDITION:	Poor
VULNERABILITY:	Low	TREND:	Deteriorating
CONTACT:	Laura Batham (LPA) 01822 813600	NEW ENTRY?:	No
SITE NAME:	Okehampton		
SITE NAME:  DESIGNATION:	Okehampton  Conservation Area	CONDITION:	Poor
	<u>'</u>	CONDITION: TREND:	Poor Deteriorating

#### DORSET

#### **CHRISTCHURCH**

SITE NAME:	Bowl barrow on East Parley Common 610m south west of Fir Grove Farm, Hurn				
DESIGNATION:	Scheduled Monument (No.1016092)	CONDITION:	Extensive significant problems		
PRINCIPAL VULNERABILITY:	Extensive animal burrowing	TREND:	Declining		
OWNER TYPE:	Private	CONTACT:	Principal Heritage at Risk Adviser 0117 975 0700		
SITE NAME:	Two bowl barrows at Gibbet Firs, 950m so	uth west and 1080	m south west of Palmers Ford Works, Hurn		
SITE NAME:  DESIGNATION:	Two bowl barrows at Gibbet Firs, 950m so Scheduled Monument (No.1016091)	uth west and 1080	m south west of Palmers Ford Works, Hurn  Generally unsatisfactory		
	,		,		
	,		Generally unsatisfactory		
DESIGNATION:	Scheduled Monument (No.1016091)	CONDITION:	Generally unsatisfactory with major localised problems		

#### **EAST DORSET**



SITE NAME: Grotto 250 metres south west of St Giles House, Wimborne St Giles

DESIGNATION: Listed Building Grade II\*, RPG II\*
CONDITION: Very bad

OCCUPANCY: N/A

Grotto, c1751-53, located 250 metres to the south-east of the house, at the east end of a winding channel of water running westwards for 300 metres to the northern extremity of the lake (which lies 150 metres to the south of the house). One of several garden buildings situated in the C17 and C18 landscape. The Grotto is identified as a priority in the Parkland Plan produced as part of Higher Level Stewardship.

STE NAME: St Giles House, Wimborne St Giles

C(C)

OWNERTYPE: Private

PRIORITY:

DESIGNATION: Listed Building Grade I, RPG II\*

CONDITION: Fair

OCCUPANCY: Part occupied

PRIORITY: E (C)

OWNER TYPE: Private

Country house. CI7, CI8 and CI9, situated in a CI7 and CI8 park. Owner's family have lived in the Dower House since the Second World War when the main house was requisitioned and subsequently used as a school. The south wing of the house has been repaired and the owner and his family are now living in it. There is ongoing repair to the roof and brickwork to the main house.

Contact: Principal Heritage at Risk Adviser 0117 975 0700

Contact: Principal Heritage at Risk Adviser 0117 975 0700

SITE NA	ME:	Remains of medieval buildings, Witchampton
DESIGN.	ATION:	Scheduled Monument
CONDI	TION:	Poor
OCCUP	ANCY:	N/A
PRIORIT	Y:	C (C)

On the southern side of the village of Witchampton lie the ruins of a substantial domestic medieval building. It was used as an agricultural building in CI9 but has since fallen into a state of disrepair. Scrub/vegetation clearance work has taken place in the past, but has since regenerated.

Contact: Principal Heritage at Risk Adviser 0117 975 0700

#### PRIORITY (FOR BUILDINGS)

- A Immediate risk of further rapid deterioration or loss of fabric; no solution agreed.

   B Immediate risk of further rapid
- deterioration or loss of fabric; solution agreed but not yet implemented.
- C Slow decay; no solution agreed.
- D Slow decay; solution agreed but not yet implemented.

OWNERTYPE: Private

- Under repair or in fair to good repair, but no user identified; or under threat of vacancy with no obvious new user (applicable only to buildings capable of beneficial use).
- F Repair scheme in progress and (where applicable) end use or user identified; functionally redundant buildings with new use agreed but not yet implemented.

NOTE: 2011 priority categories are given in brackets.

#### ABBREVIATIONS

CA Conservation Area
LB Listed Building
LPA Local Planning Authority
NP National Park
RPG Registered Park and Garden
SM Scheduled Monument
UA Unitary Authority
WHS World Heritage Site

SITE NAME:	Length of deer park bank and ditch at Alder	holt, Alderholt	
DESIGNATION:	Scheduled Monument (No.1002394)	CONDITION:	Generally unsatisfactory with major localised problems
PRINCIPAL VULNERABILITY:	Extensive animal burrowing	TREND:	Declining
OWNER TYPE:	Private	CONTACT:	Principal Heritage at Risk Adviser 0117 975 0700
SITE NAME:	Section of Roman Road I50m south of Park	Farm Cottages, (	Colehill
DESIGNATION:	Scheduled Monument (No.1018028)	CONDITION:	Extensive significant problems
PRINCIPAL VULNERABILITY:	Arable ploughing	TREND:	Unknown
OWNER TYPE:	Private	CONTACT:	Principal Heritage at Risk Adviser 0117 975 0700
SITE NAME:	Barrows in and near St Giles Park, Edmonds	ham	
DESIGNATION:	Scheduled Monument (No.1002782)	CONDITION:	Generally satisfactory but with significant localised problems
PRINCIPAL VULNERABILITY:	Extensive animal burrowing	TREND:	Declining
OWNER TYPE:	Private	CONTACT:	Principal Heritage at Risk Adviser 0117 975 0700
SITE NAME:	Bell barrow 500m north east of Beacon Fari	m, Ferndown Tow	vn
DESIGNATION:	Scheduled Monument (No.1015995)	CONDITION:	Generally unsatisfactory with major localised problems
PRINCIPAL VULNERABILITY:	Extensive animal burrowing	TREND:	Declining
OWNER TYPE:	Private	CONTACT:	Principal Heritage at Risk Adviser 0117 975 0700
SITE NAME:	Bell barrow known as Belle Vue Barrow, and Ferndown Town	a bowl barrow 2	250m north east of Hillamsland,
DESIGNATION:	Scheduled Monument (No.1015994)	CONDITION:	Generally unsatisfactory with major localised problems
PRINCIPAL VULNERABILITY:	Scrub/tree growth	TREND:	Unknown
	Private	CONTACT:	Principal Heritage at Risk Adviser 0117 975 0700
OWNER TYPE:			
	Bowl barrow 250m west of Ferndown Uppe	r School, Ferndo	wn Town
	Bowl barrow 250m west of Ferndown Upper Scheduled Monument (No.1015791)	r School, Ferndo	wn Town  Generally unsatisfactory  with major localised problems
SITE NAME:	Scheduled Monument (No.1015791)  Deterioration – in need of management		Generally unsatisfactory with major localised problems Declining
SITE NAME: DESIGNATION:	Scheduled Monument (No.1015791)	CONDITION:	Generally unsatisfactory with major localised problems
SITE NAME:  DESIGNATION:  PRINCIPAL VULNERABILITY:  OWNER TYPE:	Scheduled Monument (No.1015791)  Deterioration – in need of management	CONDITION: TREND: CONTACT:	Generally unsatisfactory with major localised problems Declining Principal Heritage at Risk Adviser
SITE NAME:  DESIGNATION:  PRINCIPAL VULNERABILITY:  OWNER TYPE:  SITE NAME:	Scheduled Monument (No.1015791)  Deterioration – in need of management Utility  Barrow near Burtts Harley, Gussage All Saint Scheduled Monument (No.1002787)	CONDITION: TREND: CONTACT:	Generally unsatisfactory with major localised problems Declining Principal Heritage at Risk Adviser 0117 975 0700  Extensive significant problems
SITE NAME:  DESIGNATION:  PRINCIPAL VULNERABILITY:  OWNER TYPE:  SITE NAME:  DESIGNATION:	Scheduled Monument (No.1015791)  Deterioration – in need of management Utility  Barrow near Burtts Harley, Gussage All Saint Scheduled Monument (No.1002787) Arable ploughing	CONDITION:  TREND:  CONTACT:	Generally unsatisfactory with major localised problems Declining Principal Heritage at Risk Adviser 0117 975 0700  Extensive significant problems Declining
SITE NAME:  DESIGNATION:  PRINCIPAL VULNERABILITY:	Scheduled Monument (No.1015791)  Deterioration – in need of management Utility  Barrow near Burtts Harley, Gussage All Saint Scheduled Monument (No.1002787)	CONDITION:  TREND:  CONTACT:	Generally unsatisfactory with major localised problems Declining Principal Heritage at Risk Adviser 0117 975 0700  Extensive significant problems
SITE NAME:  DESIGNATION:  PRINCIPAL VULNERABILITY:  OWNER TYPE:  SITE NAME:  DESIGNATION:  PRINCIPAL VULNERABILITY:  OWNER TYPE:	Scheduled Monument (No.1015791)  Deterioration – in need of management Utility  Barrow near Burtts Harley, Gussage All Saint Scheduled Monument (No.1002787) Arable ploughing	CONDITION:  TREND:  CONTACT:  CONDITION:  TREND:  CONTACT:	Generally unsatisfactory with major localised problems Declining Principal Heritage at Risk Adviser 0117 975 0700  Extensive significant problems Declining Principal Heritage at Risk Adviser
SITE NAME:  DESIGNATION:  PRINCIPAL VULNERABILITY:  OWNER TYPE:  SITE NAME:  DESIGNATION:  PRINCIPAL VULNERABILITY:	Scheduled Monument (No.1015791)  Deterioration – in need of management Utility  Barrow near Burtts Harley, Gussage All Saint Scheduled Monument (No.1002787) Arable ploughing Other	CONDITION:  TREND:  CONTACT:  CONDITION:  TREND:  CONTACT:	Generally unsatisfactory with major localised problems Declining Principal Heritage at Risk Adviser 0117 975 0700  Extensive significant problems Declining Principal Heritage at Risk Adviser
SITE NAME:  DESIGNATION:  PRINCIPAL VULNERABILITY:  OWNER TYPE:  SITE NAME:  DESIGNATION:  PRINCIPAL VULNERABILITY:  OWNER TYPE:	Scheduled Monument (No.1015791)  Deterioration – in need of management Utility  Barrow near Burtts Harley, Gussage All Saint Scheduled Monument (No.1002787) Arable ploughing Other  Barrows in and near The Drive Plantation, G	CONDITION:  TREND: CONTACT:  CS  CONDITION: TREND: CONTACT:	Generally unsatisfactory with major localised problems Declining Principal Heritage at Risk Adviser 0117 975 0700  Extensive significant problems Declining Principal Heritage at Risk Adviser 0117 975 0700

- A Immediate risk of further rapid deterioration or loss of fabric; no solution agreed.
   B Immediate risk of further rapid deterioration or loss of fabric; solution agreed but not yet implemented.
- C Slow decay; no solution agreed.
- but not yet implemented.
- E Under repair or in fair to good repair, but no user identified; or under threat of vacancy with no obvious new user (applicable only to buildings capable of beneficial use).
- Repair scheme in progress and (where applicable) end use or user identified; functionally redundant buildings with new use agreed but not yet implemented.

# 2011 priority categories are given in brackets.

SITE NAME:	Part of Ackling Dyke (Roman road), including Roman road on Oakley Down, Gussage All Saints				
DESIGNATION:	Scheduled Monument (No.1003309)	CONDITION:	Extensive significant problems		
PRINCIPAL VULNERABILITY:	Arable ploughing	TREND:	Declining		
OWNER TYPE:	Other	CONTACT:	Principal Heritage at Risk Adviser 0117 975 0700		
SITE NAME:	Barrow on Parsonage Hill, Gussage St Michae	I			
DESIGNATION:	Scheduled Monument (No.1002783)	CONDITION:	Extensive significant problems		
PRINCIPAL VULNERABILITY:	Arable ploughing	TREND:	Declining		
OWNER TYPE:	Other	CONTACT:	Principal Heritage at Risk Adviser 0117 975 0700		
SITE NAME:	Earthworks on Gussage Down, Gussage St M	ichael			
DESIGNATION:	Scheduled Monument (No.1002740)	CONDITION:	Extensive significant problems		
PRINCIPAL VULNERABILITY:	Arable ploughing	TREND:	Declining		
OWNER TYPE:	Other	CONTACT:	Principal Heritage at Risk Adviser 0117 975 0700		
SITE NAME:	Long mound I500yds (I370m) east of Higher	Farm, Gussage S	St Michael		
DESIGNATION:	Scheduled Monument (No.1002784)	CONDITION:	Generally satisfactory but with significant localised problems		
PRINCIPAL VULNERABILITY:	Arable ploughing	TREND:	Declining		
OWNER TYPE:	Private	CONTACT:	Principal Heritage at Risk Adviser 0117 975 0700		
SITE NAME:	Round barrows near Thickthorn Farm, Gussag	ge St Michael			
DESIGNATION:	Scheduled Monument (No.1002816)	CONDITION:	Extensive significant problems		
PRINCIPAL VULNERABILITY:	Arable ploughing	TREND:	Declining		
OWNER TYPE:	Private	CONTACT:	Principal Heritage at Risk Adviser 0117 975 0700		
SITE NAME:	Two barrows near Ackling Dyke, Gussage St N	1ichael			
DESIGNATION:	Scheduled Monument (No.1002786)	CONDITION:	Extensive significant problems		
PRINCIPAL VULNERABILITY:	Arable ploughing	TREND:	Declining		
OWNER TYPE:	Other	CONTACT:	Principal Heritage at Risk Adviser 0117 975 0700		
SITE NAME:	Two long barrows on Gussage Hill, Gussage St Michael				
DESIGNATION:	Scheduled Monument (No.1002707)	CONDITION:	Generally satisfactory but with significant localised problems		
PRINCIPAL VULNERABILITY:	Arable clipping	TREND:	Declining		
OWNER TYPE:	Other	CONTACT:	Principal Heritage at Risk Adviser 0117 975 0700		
	Two round barrows on Gussage Down, Gussage St Michael				
SITE NAME:					
SITE NAME: DESIGNATION:	Scheduled Monument (No.1002741)	CONDITION:	Extensive significant problems		
	Scheduled Monument (No.1002741) Arable ploughing	CONDITION: TREND:	Extensive significant problems  Declining		

- A Immediate risk of further rapid deterioration or loss of fabric; no solution agreed.

  B Immediate risk of further rapid deterioration or loss of fabric; solution agreed but not yet implemented.
- C Slow decay; no solution agreed.
- D Slow decay; solution agreed but not yet implemented.
- E Under repair or in fair to good repair, but no user identified; or under threat of vacancy with no obvious new user (applicable only to buildings capable of beneficial use).
- F Repair scheme in progress and (where applicable) end use or user identified; functionally redundant buildings with new use agreed but not yet implemented.

SITE NAME:	Round barrow north west of High Lea Fari	,	
DESIGNATION:	Scheduled Monument (No.1004552)	CONDITION:	Extensive significant problems
PRINCIPAL VULNERABILITY:	Arable ploughing	TREND:	Declining
OWNER TYPE:	Other	CONTACT:	Principal Heritage at Risk Adviser
			0117 975 0700
ITE NAME:	Bowl barrow on Summerlug Hill 250m sou	th of Mannington	Farm, Holt
DESIGNATION:	Scheduled Monument (No.1018199)	CONDITION:	Generally unsatisfactory with major localised problems
PRINCIPAL VULNERABILITY:	Scrub/tree growth	TREND:	Declining Declining
OWNER TYPE:	Private	CONTACT:	Principal Heritage at Risk Adviser 0117 975 0700
SITE NAME:	Bull Barrow on Holt Heath, Holt		
DESIGNATION:	Scheduled Monument (No.1018198)	CONDITION:	Generally unsatisfactory
	, ,		with major localised problems
PRINCIPAL VULNERABILITY:	Scrub/tree growth	TREND:	Declining
DWNER TYPE:	Private	CONTACT:	Principal Heritage at Risk Adviser 0117 975 0700
SITE NAME:	Bowl barrow cemetery and a cross dyke o	n Horton Commo	n 800m south of Bridge Farm, Hor
DESIGNATION:	Scheduled Monument (No.1018411)	CONDITION:	Generally unsatisfactory with major localised problems
			with major localised problems
PRINCIPAL VI II NIERARII ITV	Scrub/tree growth	TRENID.	Unknown
	Scrub/tree growth Private	TREND: CONTACT:	Unknown Principal Heritage at Risk Adviser
	-		
OWNER TYPE:	-	CONTACT:	Principal Heritage at Risk Adviser 0117 975 0700
OWNER TYPE: ITE NAME:	Private	CONTACT:	Principal Heritage at Risk Adviser 0117 975 0700
OWNER TYPE:  ITE NAME:  DESIGNATION:	Private  Bowl barrow 250m north west of Veiny Ch	contact:	Principal Heritage at Risk Adviser 0117 975 0700  Crichel  Extensive significant problems Declining
PRINCIPAL VULNERABILITY:  DWNER TYPE:  SITE NAME:  DESIGNATION:  PRINCIPAL VULNERABILITY:  DWNER TYPE:	Bowl barrow 250m north west of Veiny Ch Scheduled Monument (No.1015191)	CONTACT:  neese Pond, Long (  CONDITION:	Principal Heritage at Risk Adviser 0117 975 0700  Crichel  Extensive significant problems Declining
OWNER TYPE:  SITE NAME:  DESIGNATION:  PRINCIPAL VULNERABILITY:	Bowl barrow 250m north west of Veiny Ch Scheduled Monument (No.1015191) Arable ploughing	CONTACT:  neese Pond, Long (  CONDITION:  TREND:  CONTACT:	Principal Heritage at Risk Adviser 0117 975 0700  Crichel  Extensive significant problems Declining Principal Heritage at Risk Adviser 0117 975 0700
DWNER TYPE:  SITE NAME:  DESIGNATION:  PRINCIPAL VULNERABILITY:  DWNER TYPE:	Bowl barrow 250m north west of Veiny Ch Scheduled Monument (No.1015191) Arable ploughing Other	CONTACT:  neese Pond, Long (  CONDITION:  TREND:  CONTACT:	Principal Heritage at Risk Adviser 0117 975 0700  Crichel  Extensive significant problems Declining Principal Heritage at Risk Adviser 0117 975 0700
OWNER TYPE:  SITE NAME:  DESIGNATION:  PRINCIPAL VULNERABILITY:  DWNER TYPE:	Bowl barrow 250m north west of Veiny Ch Scheduled Monument (No.1015191) Arable ploughing Other	CONTACT:  neese Pond, Long (  CONDITION:  TREND:  CONTACT:  th west of Veiny C	Principal Heritage at Risk Adviser 0117 975 0700  Crichel  Extensive significant problems Declining Principal Heritage at Risk Adviser 0117 975 0700  Cheese Pond, Long Crichel
DWNER TYPE:  SITE NAME:  DESIGNATION:  PRINCIPAL VULNERABILITY:  DWNER TYPE:  SITE NAME:  DESIGNATION:	Bowl barrow 250m north west of Veiny Ch Scheduled Monument (No.1015191) Arable ploughing Other  Disc barrow and a bowl barrow 640m sour Scheduled Monument (No.1020444)	CONTACT:  neese Pond, Long (  CONDITION:  TREND:  CONTACT:  th west of Veiny C  CONDITION:	Principal Heritage at Risk Adviser 0117 975 0700  Crichel  Extensive significant problems Declining Principal Heritage at Risk Adviser 0117 975 0700  Cheese Pond, Long Crichel Extensive significant problems Declining
DOWNER TYPE:  SITE NAME:  DESIGNATION:  PRINCIPAL VULNERABILITY:  DOWNER TYPE:  DESIGNATION:  PRINCIPAL VULNERABILITY:	Bowl barrow 250m north west of Veiny Ch Scheduled Monument (No.1015191) Arable ploughing Other  Disc barrow and a bowl barrow 640m sour Scheduled Monument (No.1020444) Arable ploughing	CONTACT:  neese Pond, Long (  CONDITION: TREND: CONTACT:  th west of Veiny C  CONDITION: TREND: CONTACT:	Principal Heritage at Risk Adviser 0117 975 0700  Crichel  Extensive significant problems Declining Principal Heritage at Risk Adviser 0117 975 0700  Cheese Pond, Long Crichel Extensive significant problems Declining Principal Heritage at Risk Adviser 0117 975 0700
DWNER TYPE:  DESIGNATION:  PRINCIPAL VULNERABILITY:  DWNER TYPE:  DESIGNATION:  PRINCIPAL VULNERABILITY:  DWNER TYPE:  DWNER TYPE:	Bowl barrow 250m north west of Veiny Ch Scheduled Monument (No.1015191) Arable ploughing Other  Disc barrow and a bowl barrow 640m sour Scheduled Monument (No.1020444) Arable ploughing Private  Two bowl barrows 165m west of Veiny Che	CONTACT:  neese Pond, Long (  CONDITION: TREND: CONTACT:  th west of Veiny C  CONDITION: TREND: CONTACT:	Principal Heritage at Risk Adviser 0117 975 0700  Crichel  Extensive significant problems Declining Principal Heritage at Risk Adviser 0117 975 0700  Cheese Pond, Long Crichel Extensive significant problems Declining Principal Heritage at Risk Adviser 0117 975 0700  richel
DWNER TYPE:  JITE NAME:  DESIGNATION:  WINCIPAL VULNERABILITY:  DWNER TYPE:  JETE NAME:  DESIGNATION:  WINCIPAL VULNERABILITY:  DWNER TYPE:	Bowl barrow 250m north west of Veiny Ch Scheduled Monument (No.1015191) Arable ploughing Other  Disc barrow and a bowl barrow 640m sour Scheduled Monument (No.1020444) Arable ploughing Private	CONTACT:  neese Pond, Long (  CONDITION: TREND: CONTACT:  th west of Veiny C  CONDITION: TREND: CONTACT:	Principal Heritage at Risk Adviser 0117 975 0700  Crichel  Extensive significant problems Declining Principal Heritage at Risk Adviser 0117 975 0700  Cheese Pond, Long Crichel Extensive significant problems Declining Principal Heritage at Risk Adviser 0117 975 0700
DWNER TYPE:  ITE NAME:  DESIGNATION:  RINCIPAL VULNERABILITY:  DWNER TYPE:  ITE NAME:  DESIGNATION:  RINCIPAL VULNERABILITY:  DWNER TYPE:  ITE NAME:  DESIGNATION:  RINCIPAL VULNERABILITY:  DESIGNATION:  RINCIPAL VULNERABILITY:	Bowl barrow 250m north west of Veiny Chescheduled Monument (No.1015191) Arable ploughing Other  Disc barrow and a bowl barrow 640m sour Scheduled Monument (No.1020444) Arable ploughing Private  Two bowl barrows 165m west of Veiny Chescheduled Monument (No.1015785)	CONTACT:  neese Pond, Long (  CONDITION:  TREND:  CONDITION:  TREND:  CONTACT:  contact:	Principal Heritage at Risk Adviser 0117 975 0700  Crichel  Extensive significant problems Declining Principal Heritage at Risk Adviser 0117 975 0700  Cheese Pond, Long Crichel Extensive significant problems Declining Principal Heritage at Risk Adviser 0117 975 0700  richel Extensive significant problems Declining Principal Heritage at Risk Adviser 0117 975 0700
DOWNER TYPE:  DESIGNATION:  PRINCIPAL VULNERABILITY:  DESIGNATION:  PRINCIPAL VULNERABILITY:  DOWNER TYPE:  DESIGNATION:  PRINCIPAL VULNERABILITY:  DOWNER TYPE:  DESIGNATION:  PRINCIPAL VULNERABILITY:  DESIGNATION:  PRINCIPAL VULNERABILITY:	Bowl barrow 250m north west of Veiny Ch Scheduled Monument (No.1015191) Arable ploughing Other  Disc barrow and a bowl barrow 640m sour Scheduled Monument (No.1020444) Arable ploughing Private  Two bowl barrows 165m west of Veiny Che Scheduled Monument (No.1015785) Arable ploughing	CONTACT:  neese Pond, Long (  CONDITION: TREND: CONTACT:  th west of Veiny C  CONDITION: TREND: CONTACT:  eese Pond, Long C  CONDITION: TREND:	Principal Heritage at Risk Adviser 0117 975 0700  Crichel  Extensive significant problems Declining Principal Heritage at Risk Adviser 0117 975 0700  Cheese Pond, Long Crichel Extensive significant problems Declining Principal Heritage at Risk Adviser 0117 975 0700  richel Extensive significant problems Declining Principal Heritage at Risk Adviser 0117 975 0700
DWNER TYPE:  SITE NAME:  DESIGNATION:  PRINCIPAL VULNERABILITY:  DWNER TYPE:  SITE NAME:  DESIGNATION:  PRINCIPAL VULNERABILITY:  DWNER TYPE:	Bowl barrow 250m north west of Veiny Ch Scheduled Monument (No.1015191) Arable ploughing Other  Disc barrow and a bowl barrow 640m sour Scheduled Monument (No.1020444) Arable ploughing Private  Two bowl barrows 165m west of Veiny Che Scheduled Monument (No.1015785) Arable ploughing	CONTACT:  neese Pond, Long (  CONDITION: TREND: CONTACT:  th west of Veiny C  CONDITION: TREND: CONTACT:  eese Pond, Long C  CONDITION: TREND:	Principal Heritage at Risk Adviser 0117 975 0700  Crichel  Extensive significant problems Declining Principal Heritage at Risk Adviser 0117 975 0700  Cheese Pond, Long Crichel Extensive significant problems Declining Principal Heritage at Risk Adviser 0117 975 0700  richel  Extensive significant problems Declining Principal Heritage at Risk Adviser 0117 975 0700
DOWNER TYPE:  DESIGNATION: PRINCIPAL VULNERABILITY: DOWNER TYPE:  DESIGNATION: PRINCIPAL VULNERABILITY: DOWNER TYPE:  SITE NAME: DESIGNATION: PRINCIPAL VULNERABILITY: DOSSIGNATION: PRINCIPAL VULNERABILITY: DOWNER TYPE:	Bowl barrow 250m north west of Veiny Ch Scheduled Monument (No.1015191) Arable ploughing Other  Disc barrow and a bowl barrow 640m sour Scheduled Monument (No.1020444) Arable ploughing Private  Two bowl barrows 165m west of Veiny Che Scheduled Monument (No.1015785) Arable ploughing Other	CONTACT:  neese Pond, Long (  CONDITION: TREND: CONTACT:  th west of Veiny C  CONDITION: TREND: CONTACT:  eese Pond, Long C  CONDITION: TREND:	Principal Heritage at Risk Adviser 0117 975 0700  Crichel  Extensive significant problems Declining Principal Heritage at Risk Adviser 0117 975 0700  Cheese Pond, Long Crichel Extensive significant problems Declining Principal Heritage at Risk Adviser 0117 975 0700  richel  Extensive significant problems Declining Principal Heritage at Risk Adviser 0117 975 0700  Generally unsatisfactory
DOWNER TYPE:  DESIGNATION:  PRINCIPAL VULNERABILITY:  DOWNER TYPE:	Bowl barrow 250m north west of Veiny Ch Scheduled Monument (No.1015191) Arable ploughing Other  Disc barrow and a bowl barrow 640m sour Scheduled Monument (No.1020444) Arable ploughing Private  Two bowl barrows I65m west of Veiny Che Scheduled Monument (No.1015785) Arable ploughing Other  Bradford Barrow, Pamphill Scheduled Monument (No.1002713)	CONTACT:  neese Pond, Long (  CONDITION: TREND: CONTACT:  th west of Veiny C  CONDITION: TREND: CONTACT:  eese Pond, Long C  CONDITION: TREND: CONDITION: TREND: CONTACT:	Principal Heritage at Risk Adviser 0117 975 0700  Crichel  Extensive significant problems Declining Principal Heritage at Risk Adviser 0117 975 0700  Cheese Pond, Long Crichel Extensive significant problems Declining Principal Heritage at Risk Adviser 0117 975 0700  richel  Extensive significant problems Declining Principal Heritage at Risk Adviser 0117 975 0700  richel  Extensive significant problems Declining Principal Heritage at Risk Adviser 0117 975 0700  Generally unsatisfactory with major localised problems
DOWNER TYPE:  DESIGNATION:  PRINCIPAL VULNERABILITY:  DOWNER TYPE:	Bowl barrow 250m north west of Veiny Chescheduled Monument (No.1015191) Arable ploughing Other  Disc barrow and a bowl barrow 640m sour Scheduled Monument (No.1020444) Arable ploughing Private  Two bowl barrows 165m west of Veiny Chescheduled Monument (No.1015785) Arable ploughing Other  Bradford Barrow, Pamphill	CONTACT:  neese Pond, Long (  CONDITION: TREND: CONTACT:  th west of Veiny C  CONDITION: TREND: CONTACT:  eese Pond, Long C  CONDITION: TREND: CONDITION: TREND: CONTACT:	Principal Heritage at Risk Adviser 0117 975 0700  Crichel  Extensive significant problems Declining Principal Heritage at Risk Adviser 0117 975 0700  Cheese Pond, Long Crichel Extensive significant problems Declining Principal Heritage at Risk Adviser 0117 975 0700  richel  Extensive significant problems Declining Principal Heritage at Risk Adviser 0117 975 0700  Generally unsatisfactory

- A Immediate risk of further rapid deterioration or loss of fabric; no solution agreed.

  B Immediate risk of further rapid deterioration or loss of fabric; solution agreed but not yet implemented.
- C Slow decay; no solution agreed.
- D Slow decay; solution agreed but not yet implemented.
- E Under repair or in fair to good repair, but no user identified; or under threat of vacancy with no obvious new user (applicable only to buildings capable of beneficial use).
- F Repair scheme in progress and (where applicable) end use or user identified; functionally redundant buildings with new use agreed but not yet implemented.

### ABBREVIATIONS

Arable ploughing TIRBUD. Unknown Principal Heritage at Risk / O117 975 0700  Barrow west of village, Pentridge  BENAME: Barrow west of village, Pentridge  BENAME: Scheduled Monument (No.1002794) CONDITION Extensive significant proble contract: Other Contract: Other Contract: O117 975 0700  ENAME: Contract: Other Contract: Other Contract: Other Contract: O117 975 0700  ENAME: Contract: Other Contract: Other Contract: O117 975 0700  ENAME: Contract: Other Contract: Other Contract: O117 975 0700  ENAME: Contract: Other Contract: Other Contract: O117 975 0700  ENAME: Part of Dorset Cursus, Pentridge  ENAME: Contract: Other Contract: O117 975 0700  ENAME: Contract: Other Contract: Other Contract: O117 975 0700  ENAME: Contract: Other Contract: Other Contract: O117 975 0700  ENAME: Contract: Other Contract: Other Contract: O117 975 0700  ENAME: Contract: Contract: Other Contract: Other Contract: O117 975 0700  ENAME: Contract: Other Contract: Other Contract: Other Contract: O117 975 0700  ENAME: Contract: Other C	NAME:	A linear earthwork north east of West Woodyates Manor: part of the 'Bokerley Line', Pentridge				
Private CONTACT: Principal Heritage at Risk / 0117 975 0700  ENAME: Barrow west of village, Pentridge  Scheduled Monument (No.1002794) CONDITION Extensive significant proble CONTACT: Principal Heritage at Risk / 0117 975 0700  ENAME: Barrows in Salisbury Plantation, Pentridge  ENAME: Contact: Principal Heritage at Risk / 0117 975 0700  CONTACT: Principal Heritage at Risk / 0117 975 0700  CONTACT: Principal Heritage at Risk / 0117 975 0700  CONTACT: Principal Heritage at Risk / 0117 975 0700  CONTACT: Principal Heritage at Risk / 0117 975 0700  CONTACT: Principal Heritage at Risk / 0117 975 0700  CONTACT: Principal Heritage at Risk / 0117 975 0700  CONTACT: Principal Heritage at Risk / 0117 975 0700  CONTACT: Principal Heritage at Risk / 0117 975 0700  ENAME: Long barrows and group of round barrows on Bokerly Down, Pentridge  ENAME: Long barrows and group of round barrows on Bokerly Down, Pentridge  ENAME: Long barrows and group of round barrows on Bokerly Down, Pentridge  ENAME: Contact: Principal Heritage at Risk / 0117 975 0700  Extensive significant proble of the Contact: Principal Heritage at Risk / 0117 975 0700  ENAME: Part of Dorset Cursus, Pentridge  Scheduled Monument (No.1003222) CONDITION Extensive significant proble of the Contact: Principal Heritage at Risk / 0117 975 0700  ENAME: Roman fort at Crab Farm, Shapwick  ENAME: Roman fort at Crab Farm, Shapwick  ENAME: Scheduled Monument (No.1002372) CONDITION Extensive significant proble of the Contact: Principal Heritage at Risk / 0117 975 0700  ENAME: Scheduled Monument (No.1002372) CONDITION Extensive significant proble of the Contact: Principal Heritage at Risk / 0117 975 0700  ENAME: Roman fort at Crab Farm, Shapwick  ENAME: Roman fort at Crab Farm, Shapwick	INATION:	Scheduled Monument (No.1012138)	CONDITION:	Extensive significant problems		
Barrow west of village, Pentridge  Scheduled Monument (No.1002794)  CONTACT: Principal Heritage at Risk / O117 975 0700  ENAME: Barrows in Salisbury Plantation, Pentridge  Scheduled Monument (No.1002817)  CONTACT: Principal Heritage at Risk / O117 975 0700  ENAME: Scheduled Monument (No.1002817)  CONTACT: With major localised proble on the principal Heritage at Risk / O117 975 0700  ENAME: Celtic fields on Pentridge Down, Pentridge  ENAME: Contact: Principal Heritage at Risk / O117 975 0700  ENAME: Contact: Principal Heritage at Risk / O117 975 0700  ENAME: Contact: Principal Heritage at Risk / O117 975 0700  ENAME: Part of Dorset Cursus, Pentridge  ENAME: Part of Dorset Cursus, Pentridge  ENAME: Part of Dorset Cursus, Pentridge  ENAME: Scheduled Monument (No.1003222)  CONTACT: Principal Heritage at Risk / O117 975 0700  ENAME: Part of Dorset Cursus, Pentridge  ENAME: Scheduled Monument (No.1003222)  CONTACT: Principal Heritage at Risk / O117 975 0700  ENAME: Part of Dorset Cursus, Pentridge  ENAME: Part of Dorset Curs	CIPAL VULNERABILITY:	Arable ploughing	TREND:	Unknown		
Barrow west of village, Pentridge  SCHEDURG SCHAMONE  Scheduled Monument (No.1002794)  CONDITION  Arable ploughing  Other  Other  CONTACT:  Principal Heritage at Risk / 0117 975 0700  ENAME:  Barrows in Salisbury Plantation, Pentridge  SCHEDURG SCHAMONE  SCHEDURG Monument (No.1002817)  CONDITION  Generally unsatisfactory with major localised proble  Declining  TREND  Declining  Other  CONTACT:  Principal Heritage at Risk / 0117 975 0700  CONTACT:  Principal Heritage at Risk / 0117 975 0700  CONTACT:  Principal Heritage at Risk / 0117 975 0700  CONTACT:  Principal Heritage at Risk / 0117 975 0700  CONTACT:  Principal Heritage at Risk / 0117 975 0700  CONTACT:  CONTACT:  Principal Heritage at Risk / 0117 975 0700  CONTACT:  CONTACT:  CONTACT:  Principal Heritage at Risk / 0117 975 0700  CONTACT:  CONTACT:  Principal Heritage at Risk / 0117 975 0700  CONTACT:  CONTACT:  Principal Heritage at Risk / 0117 975 0700  CONTACT:  CONTACT:  Principal Heritage at Risk / 0117 975 0700  CONTACT:  Principal Heritage at Risk / 0117 975 0700  CONTACT:  CONTACT:  Principal Heritage at Risk / 0117 975 0700  CONTACT:  Principal Heritage at Risk / 0117 975 0700  CONTACT:  CONTACT:  Principal Heritage at Risk / 0117 975 0700  CONTACT:  Principal Heritage at Risk / 0117 975 0700  CONTACT:  Principal Heritage at Risk / 0117 975 0700  CONTACT:  Principal Heritage at Risk / 0117 975 0700  CONTACT:  Principal Heritage at Risk / 0117 975 0700  CONTACT:  Principal Heritage at Risk / 0117 975 0700  CONTACT:  Principal Heritage at Risk / 0117 975 0700  CONTACT:  Principal Heritage at Risk / 0117 975 0700  CONTACT:  Principal Heritage at Risk / 0117 975 0700  CONTACT:  Principal Heritage at Risk / 0117 975 0700  CONTACT:  Principal Heritage at Risk / 0117 975 0700  CONTACT:  Principal Heritage at Risk / 0117 975 0700  CONTACT:  Principal Heritage at Risk / 0117 975 0700  CONTACT:  Principal Heritage at Risk / 0117 975 0700  CONTACT:  Principal Heritage at Risk / 0117 975 0700  CONTACT:  CONTACT:  CONTACT:  CONTACT:  CONTACT:  CONTACT:  CONTAC	IER TYPE:	Private	CONTACT:	Principal Heritage at Risk Adviser		
Scheduled Monument (No.1002794) CONDITION  Scheduled Monument (No.1002794) CONDITION  Arable ploughing TIBND: Declining Principal Heritage at Risk / O117 975 0700  Scheduled Monument (No.1002817) CONDITION  Scheduled Monument (No.1002706) CONDITION  Scheduled Monument (No.1002796) CONDITION  Scheduled Monument (No.10027976) CONDITION  Scheduled Monument (No.100279776) CONDITION  Scheduled Monument (No.100279776) CONDITION  Scheduled Monument (No				0117 975 0700		
Arable ploughing TIREND Declining Principal Heritage at Risk / O117 975 0700  ENAME: Barrows in Salisbury Plantation, Pentridge  Scheduled Monument (No.1002817) CONDITION Generally unsatisfactory with major localised problement (No.1002817) CONDITION Generally unsatisfactory with major localised problement (No.1002817) CONDITION Generally unsatisfactory with major localised problement (No.100270) CONDITION Generally unsatisfactory with major localised problement (No.100270) CONDITION Generally unsatisfactory with major localised problement (No.1002796) CONDITION Generally unsatisfactory with major localised problement (No.1002702) CONDITION Generally unsatisfactory with major l	VAME:	Barrow west of village, Pentridge				
Arable ploughing TIREND Declining Principal Heritage at Risk / O117 975 0700  ENAME: Barrows in Salisbury Plantation, Pentridge  Scheduled Monument (No.1002817) CONDITION Generally unsatisfactory with major localised problement (No.1002817) CONDITION Generally unsatisfactory with major localised problement (No.1002817) CONDITION Generally unsatisfactory with major localised problement (No.100270) CONDITION Generally unsatisfactory with major localised problement (No.100270) CONDITION Generally unsatisfactory with major localised problement (No.1002796) CONDITION Generally unsatisfactory with major localised problement (No.1002702) CONDITION Generally unsatisfactory with major l	SNATION:	Scheduled Monument (No.1002794)	CONDITION:	Extensive significant problems		
ENAME: Barrows in Salisbury Plantation, Pentridge  Scheduled Monument (No.1002817) CONDITION: Generally unsatisfactory with major localised problement Type: Other Celtic fields on Pentridge Down, Pentridge  ENAME: Long barrows and group of round barrows on Bokerly Down, Pentridge  ENAME: Contact: Celtic fields on Pentridge  ENAME: Contact: Celtic fields on Pentridge  ENAME: Contact: Celtic fields on Pentridge  ENAME: Part of Dorset Cursus, Pentridge  ENAME: Part of D		,				
Barrows in Salisbury Plantation, Pentridge  Scharlone Scheduled Monument (No.1002817) Conditions Generally unsatisfactory with major localised proble control value range of the problem o				Principal Heritage at Risk Adviser		
Scheduled Monument (No.1002817)  Scheduled Monument (No.1002817)  Scheduled Monument (No.1002817)  Scheduled Monument (No.1002817)  TREND:  Declining  TREND:  Declining  TREND:  Declining  TREND:  Other  CONTACT:  Principal Heritage at Risk / 0117 975 0700  ENAME:  Celtic fields on Pentridge Down, Pentridge  Scheduled Monument (No.1002796)  Scheduled Monument (No.1002796)  Scheduled Monument (No.1002796)  TREND:  Declining  Other  CONTACT:  Principal Heritage at Risk / 0117 975 0700  TREND:  Declining  TREND:  Declining  TREND:  Declining  TREND:  Declining  Other  CONTACT:  Principal Heritage at Risk / 0117 975 0700  TREND:  Declining  TREND:  TREND:  TREND:  TREND:  T				0117 773 0700		
With major localised problems and group of round barrows on Bokerly Down, Pentridge  ENAME  Contact: Principal Heritage at Risk / 0117 975 0700  ENAME: Celtic fields on Pentridge Down, Pentridge  Scheduled Monument (No.1002796)  Condition: Generally unsatisfactory with major localised problems principal Heritage at Risk / 0117 975 0700  RICIPAL WULNERABLITY: Arable clipping Teeno: Declining Principal Heritage at Risk / 0117 975 0700  ENAME: Long barrows and group of round barrows on Bokerly Down, Pentridge  SIGNATION: Scheduled Monument (No.1002722) Condition: Extensive significant problems principal Heritage at Risk / 0117 975 0700  ENAME: Part of Dorset Cursus, Pentridge  ENAME: Par	JAME:	Barrows in Salisbury Plantation, Pentridge				
Arable clipping Other Ot	NATION:	Scheduled Monument (No.1002817)	CONDITION:	•		
Contact: Principal Heritage at Risk / OTTO 975 0700  E NAME: Celtic fields on Pentridge Down, Pentridge  Scheduled Monument (No.1002796) condition: Generally unsatisfactory with major localised problemonation of the principal Heritage at Risk / OTTO 975 0700  E NAME: Contact: Principal Heritage at Risk / OTTO 975 0700  E NAME: Long barrows and group of round barrows on Bokerly Down, Pentridge  E NAME: Long barrows and group of round barrows on Bokerly Down, Pentridge  E NAME: Scheduled Monument (No.1002722) condition: Extensive significant problemonation: Arable ploughing TREND: Declining  Other Contact: Principal Heritage at Risk / OTTO 975 0700  E NAME: Part of Dorset Cursus, Pentridge  E NAME: Part of Dorset Cursus, Pentridge  E NAME: Scheduled Monument (No.1003222) condition: Extensive significant problemonation: Arable ploughing TREND: Declining  Other Contact: Principal Heritage at Risk / OTTO 975 0700  E NAME: Roman fort at Crab Farm, Shapwick  E NAME: Roman fort at Crab Farm, Shapwick  Scheduled Monument (No.1002372) condition: Extensive significant problemonation: Scheduled Monument (No.1002372) condition: Extensive significant problemonation: Scheduled Monument (No.1002372) condition: Extensive significant problemonation: Arable ploughing TREND: Declining		Aughter die eine				
Celtic fields on Pentridge Down, Pentridge  Scheduled Monument (No.1002796)  CONDITION: Generally unsatisfactory with major localised problement of the prob				<u> </u>		
Scheduled Monument (No.1002796)  Scheduled Monument (No.1002796)  CONDITION: Generally unsatisfactory with major localised problems. Contact: Principal Heritage at Risk A 0117 975 0700  Long barrows and group of round barrows on Bokerly Down, Pentridge  ENAME: Long barrows and group of round barrows on Bokerly Down, Pentridge  Scheduled Monument (No.1002722)  CONDITION: Extensive significant problems on the principal Heritage at Risk A 0117 975 0700  Arable ploughing TREND: Declining  WINERTYPE: Other Contact: Principal Heritage at Risk A 0117 975 0700  ENAME: Part of Dorset Cursus, Pentridge  Scheduled Monument (No.1003222)  CONDITION: Extensive significant problems of the ploughing TREND: Declining  WINERTYPE: Other Contact: Principal Heritage at Risk A 0117 975 0700  ENAME: ROMAN OTHER CONTACT: Principal Heritage at Risk A 0117 975 0700  ENAME: ROMAN OTHER CONTACT: Principal Heritage at Risk A 0117 975 0700  ENAME: ROMAN OTHER CONTACT: Principal Heritage at Risk A 0117 975 0700  ENAME: ROMAN OTHER CONTACT: Principal Heritage at Risk A 0117 975 0700  ENAME: ROMAN OTHER CONTACT: Principal Heritage at Risk A 0117 975 0700  ENAME: ROMAN OTHER CONTACT: Principal Heritage at Risk A 0117 975 0700  ENAME: ROMAN OTHER CONTACT: Principal Heritage at Risk A 0117 975 0700  ENAME: ROMAN OTHER CONTACT: Principal Heritage at Risk A 0117 975 0700  ENAME: ROMAN OTHER CONTACT: Principal Heritage at Risk A 0117 975 0700  ENAME: ROMAN OTHER CONTACT: Principal Heritage at Risk A 0117 975 0700  ENAME: ROMAN OTHER CONTACT: Principal Heritage at Risk A 0117 975 0700  ENAME: ROMAN OTHER CONTACT: Principal Heritage at Risk A 0117 975 0700  ENAME: ROMAN OTHER CONTACT: Principal Heritage at Risk A 0117 975 0700  ENAME: ROMAN OTHER CONTACT: Principal Heritage at Risk A 0117 975 0700  ENAME: ROMAN OTHER CONTACT: PRINCIPAL VULNERABILITY: PRIN	ER IYPE:	Otner	CONTACT:	,		
Scheduled Monument (No.1002796)  Scheduled Monument (No.1002796)  CONDITION: Generally unsatisfactory with major localised problems. Contact: Principal Heritage at Risk A 0117 975 0700  Long barrows and group of round barrows on Bokerly Down, Pentridge  ENAME: Long barrows and group of round barrows on Bokerly Down, Pentridge  Scheduled Monument (No.1002722)  CONDITION: Extensive significant problems on the principal Heritage at Risk A 0117 975 0700  Arable ploughing TREND: Declining  WINERTYPE: Other Contact: Principal Heritage at Risk A 0117 975 0700  ENAME: Part of Dorset Cursus, Pentridge  Scheduled Monument (No.1003222)  CONDITION: Extensive significant problems of the ploughing TREND: Declining  WINERTYPE: Other Contact: Principal Heritage at Risk A 0117 975 0700  ENAME: ROMAN OTHER CONTACT: Principal Heritage at Risk A 0117 975 0700  ENAME: ROMAN OTHER CONTACT: Principal Heritage at Risk A 0117 975 0700  ENAME: ROMAN OTHER CONTACT: Principal Heritage at Risk A 0117 975 0700  ENAME: ROMAN OTHER CONTACT: Principal Heritage at Risk A 0117 975 0700  ENAME: ROMAN OTHER CONTACT: Principal Heritage at Risk A 0117 975 0700  ENAME: ROMAN OTHER CONTACT: Principal Heritage at Risk A 0117 975 0700  ENAME: ROMAN OTHER CONTACT: Principal Heritage at Risk A 0117 975 0700  ENAME: ROMAN OTHER CONTACT: Principal Heritage at Risk A 0117 975 0700  ENAME: ROMAN OTHER CONTACT: Principal Heritage at Risk A 0117 975 0700  ENAME: ROMAN OTHER CONTACT: Principal Heritage at Risk A 0117 975 0700  ENAME: ROMAN OTHER CONTACT: Principal Heritage at Risk A 0117 975 0700  ENAME: ROMAN OTHER CONTACT: Principal Heritage at Risk A 0117 975 0700  ENAME: ROMAN OTHER CONTACT: Principal Heritage at Risk A 0117 975 0700  ENAME: ROMAN OTHER CONTACT: Principal Heritage at Risk A 0117 975 0700  ENAME: ROMAN OTHER CONTACT: PRINCIPAL VULNERABILITY: PRIN	NAME:	Celtic fields on Pentridge Down, Pentridge				
with major localised proble NCIPAL VULNERABILITY: Arable clipping TREND: Declining VINERTYPE: Other CONTACT: Principal Heritage at Risk A 0117 975 0700  Long barrows and group of round barrows on Bokerly Down, Pentridge SIGNATION: Scheduled Monument (No.1002722) CONDITION: Extensive significant proble NCIPAL VULNERABILITY: Arable ploughing TREND: Declining VINERTYPE Other CONTACT: Principal Heritage at Risk A 0117 975 0700  E NAME: Part of Dorset Cursus, Pentridge SIGNATION: Scheduled Monument (No.1003222) CONDITION: Extensive significant proble NCIPAL VULNERABILITY: Arable ploughing TREND: Declining VINERTYPE Other CONTACT: Principal Heritage at Risk A 0117 975 0700  E NAME: Roman fort at Crab Farm, Shapwick SIGNATION: Scheduled Monument (No.1002372) CONDITION: Extensive significant proble NCIPAL VULNERABILITY: Arable ploughing TREND: Declining  CONDITION: Extensive significant proble NCIPAL VULNERABILITY: Arable ploughing TREND: Declining			CONDITION:	Generally unsatisfactory		
Arable clipping  WIERTYPE: Other Other Other  CONTACT: Principal Heritage at Risk AO117 975 0700  E NAME: Long barrows and group of round barrows on Bokerly Down, Pentridge  Signation: Scheduled Monument (No.1002722) CONDITION: Extensive significant proble NCIPAL VULNERABILITY: Arable ploughing  TREND: Declining WIERTYPE: Other  CONTACT: Principal Heritage at Risk AO117 975 0700  E NAME: Part of Dorset Cursus, Pentridge  Signation: Scheduled Monument (No.1003222) CONDITION: Extensive significant proble NCIPAL VULNERABILITY: Arable ploughing TREND: Declining WIERTYPE: Other  CONTACT: Principal Heritage at Risk AO117 975 0700  EXTEND: Declining WIERTYPE: Other  CONTACT: Principal Heritage at Risk AO117 975 0700  EXTEND: Declining WIERTYPE: CONTACT: Principal Heritage at Risk AO117 975 0700  EXTEND: Declining WIERTYPE: CONTACT: Principal Heritage at Risk AO117 975 0700  EXTEND: Declining WIERTYPE: Arable ploughing TREND: Declining WIERTYPE: CONTACT: Principal Heritage at Risk AO117 975 0700  EXTEND: Declining WIERTYPE: Arable ploughing TREND: Declining WIERTYPE: Arable ploughing TREND: Declining		(131102/70)	205111014	· · · · · · · · · · · · · · · · · · ·		
CONTACT: Principal Heritage at Risk A 0117 975 0700  E NAME: Long barrows and group of round barrows on Bokerly Down, Pentridge  SIGNATION: Scheduled Monument (No.1002722) CONDITION: Extensive significant problet in the principal Heritage at Risk A 0117 975 0700  E NAME: Part of Dorset Cursus, Pentridge  SIGNATION: Scheduled Monument (No.1003222) CONDITION: Extensive significant problet in the principal Heritage at Risk A 0117 975 0700  E NAME: Part of Dorset Cursus, Pentridge  SIGNATION: Scheduled Monument (No.1003222) CONDITION: Extensive significant problet in the principal Heritage at Risk A 0117 975 0700  E NAME: Roman fort at Crab Farm, Shapwick  E NAME: Roman fort at Crab Farm, Shapwick  Signation: Scheduled Monument (No.1002372) CONDITION: Extensive significant problet in the proble	CIPAL VULNERABILITY:	Arable clipping	TREND:			
E-NAME: Long barrows and group of round barrows on Bokerly Down, Pentridge  SIGNATION: Scheduled Monument (No.1002722) CONDITION: Extensive significant problem of the property of the propert				Principal Heritage at Risk Advise		
Scheduled Monument (No.1002722)  CONDITION: Extensive significant problemand in the ploughing in the ploughi				0117 975 0700		
NCIPAL VULNERABILITY: Arable ploughing TREND: Declining  WHER TYPE: Other Contact: Principal Heritage at Risk A 0117 975 0700  Part of Dorset Cursus, Pentridge  Signation: Scheduled Monument (No.1003222) condition: Extensive significant problet in the principal Heritage at Risk A 0117 975 0700  Extensive significant problet in the principal Heritage at Risk A 0117 975 0700  Roman fort at Crab Farm, Shapwick  Signation: Scheduled Monument (No.1002372) condition: Extensive significant problet in the principal Heritage at Risk A 0117 975 0700  Extensive significant problet in the problet	JAME:	Long barrows and group of round barrows	on Bokerly Dowr	n, Pentridge		
Other Contact: Principal Heritage at Risk A 0117 975 0700  E NAME: Part of Dorset Cursus, Pentridge  SIGNATION: Scheduled Monument (No.1003222) CONDITION: Extensive significant problem Declining  NCIPAL VULNERABILITY: Arable ploughing TREND: Declining  Other Contact: Principal Heritage at Risk A 0117 975 0700  Roman fort at Crab Farm, Shapwick  SIGNATION: Scheduled Monument (No.1002372) CONDITION: Extensive significant problem CIPAL VULNERABILITY: Arable ploughing TREND: Declining	INATION:	,	CONDITION:	Extensive significant problems		
Part of Dorset Cursus, Pentridge  SIGNATION: Scheduled Monument (No.1003222) CONDITION: Extensive significant problet NCIPAL VULNERABILITY: Arable ploughing TREND: Declining CONTACT: Principal Heritage at Risk AO117 975 0700  ROMANIE: Roman fort at Crab Farm, Shapwick  SIGNATION: Scheduled Monument (No.1002372) CONDITION: Extensive significant problet NCIPAL VULNERABILITY: Arable ploughing TREND: Declining	CIPAL VULNERABILITY:		TREND:	9		
Scheduled Monument (No.1003222)  CONDITION: Extensive significant problem Declining  Where type: Other Contact: Principal Heritage at Risk A 0117 975 0700  Roman fort at Crab Farm, Shapwick  Signation: Scheduled Monument (No.1002372)  CONDITION: Extensive significant problem Declining  TREND: Declining	ER TYPE:	Other	CONTACT:	Principal Heritage at Risk Advise 0117 975 0700		
Scheduled Monument (No.1003222)  CONDITION: Extensive significant problem Declining  Where type: Other Contact: Principal Heritage at Risk A 0117 975 0700  Roman fort at Crab Farm, Shapwick  Signation: Scheduled Monument (No.1002372)  CONDITION: Extensive significant problem Declining  TREND: Declining	NAME:	Part of Dorset Cursus, Pentridge				
NCIPAL VULNERABILITY: Arable ploughing TREND: Declining  VNERTYPE: Other CONTACT: Principal Heritage at Risk A  01 17 975 0700  Roman fort at Crab Farm, Shapwick  SIGNATION: Scheduled Monument (No.1002372) CONDITION: Extensive significant proble  NCIPAL VULNERABILITY: Arable ploughing TREND: Declining	SNATION:	Scheduled Monument (No.1003222)	CONDITION:	Extensive significant problems		
Other CONTACT: Principal Heritage at Risk A 0117 975 0700  Roman fort at Crab Farm, Shapwick  SIGNATION: Scheduled Monument (No.1002372) CONDITION: Extensive significant proble NCIPAL VULNERABILITY: Arable ploughing TREND: Declining		· · · · · · · · · · · · · · · · · · ·				
Roman fort at Crab Farm, Shapwick  SIGNATION: Scheduled Monument (No.1002372) condition: Extensive significant proble NCIPAL VULNERABILITY: Arable ploughing TREND: Declining		, , ,	CONTACT:	Principal Heritage at Risk Adviser		
Signation: Scheduled Monument (No.1002372) condition: Extensive significant problem Arable ploughing trend: Declining				, ,		
NCIPAL VULNERABILITY: Arable ploughing TREND: Declining	JAME:	Roman fort at Crab Farm, Shapwick				
· · · · ·	INATION:	Scheduled Monument (No.1002372)	CONDITION:	Extensive significant problems		
NERTYPE: Private contact: Principal Heritage at Risk A	CIPAL VULNERABILITY:	Arable ploughing	TREND:	Declining		
0117 975 0700	IER TYPE:	Private	CONTACT:	Principal Heritage at Risk Adviser 0117 975 0700		
Camp in Mistlebury Wood Siypanny Handley	JAME.	Camp in Mistlahury Wood Sivpanny Handla	N.			
Camp in Mistlebury Wood, Sixpenny Handley			-	C		
SIGNATION: Scheduled Monument (No.1002455) condition: Generally unsatisfactory with major localised problem.	NATIONI	Scheduled Monument (No.1002455)	CONDITION:			
, , , ,	INATION.					
· · · · · · · · · · · · · · · · · · ·		Extensive animal burrowing	TRFND:	· ·		
vnertype:	CIPAL VULNERABILITY:	Extensive animal burrowing Other	TREND: CONTACT:	Declining Principal Heritage at Risk Adviser		

- A Immediate risk of further rapid deterioration or loss of fabric; no solution agreed.

  B Immediate risk of further rapid deterioration or loss of fabric; solution agreed but not yet implemented.
- C Slow decay; no solution agreed.
- D Slow decay; solution agreed but not yet implemented.
- E Under repair or in fair to good repair, but no user identified; or under threat of vacancy with no obvious new user (applicable only to buildings capable of beneficial use).
- F Repair scheme in progress and (where applicable) end use or user identified; functionally redundant buildings with new use agreed but not yet implemented.

Three bowl barrows in Avon Heath Country Park, two 620m and one 700m north west of Matcham's House, St. Leonards and St. Ives  PRINCIPLY AUGUSTANIA  Scheduled Monument (No. 1016095)  Scheduled Monument (No. 1016095)  Scheduled Monument (No. 1016095)  Scheduled Monument (No. 1016095)  Stephen's Castle, a bowl barrow 720m east of Eastworth Farm, Verwood  Stephen's Castle, a bowl barrow 720m east of Eastworth Farm, Verwood  Stephen's Castle, a bowl barrow 720m east of Eastworth Farm, Verwood  Scheduled Monument (No. 1021148)  Scheduled Monument (No. 1021148)  Scheduled Monument (No. 1021148)  Scheduled Monument (No. 102199)  Scheduled Monument (No. 1016099)  Scheduled Monument (No. 10160999)  Scheduled Monument (No. 10160999)  Scheduled Monument (No. 100799)  Scheduled Monument (No. 100799)  Scheduled Monument (No. 1007999)  Scheduled Monument (No	SITE NAME:	Enclosure south of Humby's Stock Coppice, Sixpenny Handley				
Parlogal Harriage at Risk Achise Old Principal Harriage at Risk Achise Old Parlogal H	DESIGNATION:	Scheduled Monument (No.1005575)	CONDITION:	Extensive significant problems		
Three bowl barrows in Avon Heath Country Park, two 620m and one 700m north west of Matcham's House, St. Leonards and St. Ives  DESCRIPTION  Scheduled Monument (No.1016095)  CONDECT  With Imagor localised problems improving  Scheduled Monument (No.1016095)  Stephen's Castle, a bowl barrow 720m east of Eastworth Farm, Verwood  Stephen's Castle, a bowl barrow 720m east of Eastworth Farm, Verwood  Stephen's Castle, a bowl barrow 720m east of Eastworth Farm, Verwood  Scheduled Monument (No.1021148)  Scheduled Monument (No.1021148)  Scheduled Monument (No.1021148)  STEPANE  Parley Barrow, a bowl barrow on the corner of Ellesfield Drive and Druid's Close, West Parley  Description  Scheduled Monument (No.1015797)  SCHEDULANDIANTE  Extensive animal burrowing  Private  Declining  Private  Declining  Private  Barrow 30yds (27m) east of Dorset Cursus, Wimborne St Giles  CONSIDER TRADE  Declining  Private	PRINCIPAL VULNERABILITY:	Arable ploughing	TREND:	Declining		
of Matcham's House, St Leonards and St Ives Scheduled Monument (No.1016095)	OWNER TYPE:	Other	CONTACT:	Principal Heritage at Risk Adviser 0117 975 0700		
With major localised problems INFORMATIVE  Local authority  CONNECTION  Stephen's Castle, a bowl barrow 720m east of Eastworth Farm, Verwood  Stephen's Castle, a bowl barrow 720m east of Eastworth Farm, Verwood  Stephen's Castle, a bowl barrow 720m east of Eastworth Farm, Verwood  Stephen's Castle, a bowl barrow 720m east of Eastworth Farm, Verwood  Stephen's Castle, a bowl barrow 720m east of Eastworth Farm, Verwood  Stephen's Castle, a bowl barrow 720m east of Eastworth Farm, Verwood  Stephen's Castle, a bowl barrow 720m east of Eastworth Farm, Verwood  Stephen's Castle, a bowl barrow on the corner of Ellesfield Drive and Druid's Close, West Parley  DESIGNATION  Stephen's Castle, a bowl barrow on the corner of Ellesfield Drive and Druid's Close, West Parley  DESIGNATION  Stephen's Castle, a bowl barrow on the corner of Ellesfield Drive and Druid's Close, West Parley  DESIGNATION  Stephen's Castle, a bowl barrow on the corner of Ellesfield Drive and Druid's Close, West Parley  DESIGNATION  Scheduled Minourent (No. 1015792)  CONNECTION  STEPHEN CASTLESS CAST	SITE NAME:			and one 700m north west		
CONTRET: Principal Heritage at Risk Advise 0117 975 0700  SITE NAME: Stephen's Castle, a bowl barrow 720m east of Eastworth Farm, Verwood DESCAMION Scheduled Monument (No.1021148) CONDITION Generally satisfactory but with significant localised prometers of the proving Control of Control of Cantonia Generally satisfactory but with significant localised prometers of Control of Cantonia Generally satisfactory but with significant localised prometers of Control of Cantonia Generally satisfactory but with significant localised prometers of Control of Cantonia Generally unsatisfactory of Control of Cantonia Generally unsatisfactory with major localised problems of Cantonia Generally unsatisfactory with major localised problems of Control of Cantonia Generally unsatisfactory with major localised problems of Control of Cantonia Generally unsatisfactory with major localised problems of Control of Cantonia Generally unsatisfactory with major localised problems of Control of Cantonia Generally unsatisfactory with major localised problems of Control of Cantonia Generally unsatisfactory with major localised problems of Control of Cantonia Generally unsatisfactory with major localised problems of Control of Cantonia Generally unsatisfactory with major localised problems of Control of Cantonia Generally unsatisfactory with major localised problems of Cantonia Generally	DESIGNATION:	Scheduled Monument (No.1016095)	CONDITION:	· · · · · · · · · · · · · · · · · · ·		
STEINAME  Stephen's Castle, a bowl barrow 720m east of Eastworth Farm, Verwood  DESCRIPTION  Scheduled Monument (No.1021148)  CONDITION:  SCHEDIA STEINAME  SCHUB/Tree growth  TRAID:  DESCRIPTION  EAST NAME:  Parley Barrow, a bowl barrow on the corner of Ellesfield Drive and Druid's Close, West Parley  DESCRIPTION:  Scheduled Monument (No.1015792)  CONTINCT:  CONTINCT:  Scheduled Monument (No.1015792)  CONTINCT:  Principal Heritage at Risk Advise  O117 975 0700  STEINAME:  Barrow 30yds (27m) east of Dorset Cursus, Wimborne St Giles  DESCRIPTION:  DESCRIPTION:  Arable ploughing  TRAID:  Other  OTHER CONTINCT:  Principal Heritage at Risk Advise  O117 975 0700  STEINAME:  Barrow 30yds (27m) east of Dorset Cursus, Wimborne St Giles  DESCRIPTION:  Declining  CONTINCT:  Principal Heritage at Risk Advise  O117 975 0700  STEINAME:  Barrow 30yds (27m) east of Dorset Cursus, Wimborne St Giles  DESCRIPTION:  Declining  CONTINCT:  Other  CONTINCT:  OTHER CONTINCT:  Principal Heritage at Risk Advise  O117 975 0700  STEINAME:  Parts of Dorset Cursus on Bottlebush Down, Wimborne St Giles  DESCRIPTION:  DESCRIPTION:  Arable ploughing  TREAD:  DECRIPTION:  DECRIPTION:  TWO round barrows south of Cranborne Farm, Wimborne St Giles  DESCRIPTION:  DECRIPTION:  DECRIPTION:  Two round barrows south of Cranborne Farm, Wimborne St Giles  DESCRIPTION:  DECRIPTION:  DECRIPTIO	PRINCIPAL VULNERABILITY:	Scrub/tree growth	TREND:	Improving		
Scheduled Monument (No.1021148)  Scheduled Monument (No.1021148)  Scheduled Monument (No.1021148)  Scheduled Monument (No.1021148)  Scheduled Monument (No.1015792)  Scheduled Monument (No.1002793)  Scheduled Monument (No.1002799)	OWNER TYPE:	Local authority	CONTACT:	Principal Heritage at Risk Adviser 0117 975 0700		
but with significant localised pro- mericinal vulnerability:  Scrub/tree growth  Tend:  Improving  Connect:  Parley Barrow, a bowl barrow on the corner of Ellesfield Drive and Druid's Close, West Parley Designation:  Scheduled Monument (No.1015792)  Condition  Generally unsatisfactory with major localised problems  Declining  Private  Extensive animal burrowing  Tend:  Private  Barrow 30yds (27m) east of Dorset Cursus, Wimborne St Giles  Designation:  Scheduled Monument (No.1002793)  CONDITION  Extensive significant problems  President Valuerability:  Arable ploughing  Tend:  Declining  CONNECT:  Principal Heritage at Risk Advise 0117 975 0700  Extensive significant problems  Declining  CONNECT:  Principal Heritage at Risk Advise 0117 975 0700  Extensive significant problems  Declining  CONNECT:  Principal Heritage at Risk Advise 0117 975 0700  Extensive significant problems  Declining  CONNECT:  Principal Heritage at Risk Advise 0117 975 0700  Extensive significant problems  Designation:  Scheduled Monument (No.1002799)  CONNECT:  Principal Heritage at Risk Advise 0117 975 0700  Extensive significant problems  Designation:  CONNECT:  Principal Heritage at Risk Advise 0117 975 0700  Extensive significant problems  Designation:  Scheduled Monument (No.1002459)  CONNECT:  Principal Heritage at Risk Advise 0117 975 0700  Extensive significant problems  Declining  CONNECT:  Principal Heritage at Risk Advise 0117 975 0700  Extensive significant problems  Declining  CONNECT:  Principal Heritage at Risk Advise 0117 975 0700  Extensive significant problems  Declining  CONNECT:  Principal Heritage at Risk Advise 0117 975 0700  Extensive significant problems  Declining  CONNECT:  Principal Heritage at Risk Advise 0117 975 0700  Extensive significant problems  Declining  CONNECT:  Principal Heritage at Risk Advise 0117 975 0700  Extensive significant problems  Declining  CONNECT:  Principal Heritage at Risk Advise 0117 975 0700  Extensive significant problems  Declining  CONNECT:  Principal Heritage at Risk Advise 0117 97	SITE NAME:	Stephen's Castle, a bowl barrow 720m east	of Eastworth Far	m,Verwood		
Designation:  De	DESIGNATION:	Scheduled Monument (No.1021148)	CONDITION:	Generally satisfactory but with significant localised problems		
STE NAME  Parley Barrow, a bowl barrow on the corner of Ellesfield Drive and Druid's Close, West Parley DESCHARION:  Scheduled Monument (No.1015792)  Scheduled Monument (No.1015792)  CONDITION  Generally unsatisfactory with major localised problems  PRINCIPAL VILLIERABELTY:  Extensive animal burrowing  TREND  Declining  Private  Private  Barrow 30yds (27m) east of Dorset Cursus, Wimborne St Giles  DESCHARION:  Scheduled Monument (No.1002793)  CONDITION:  Scheduled Monument (No.1002793)  CONDITION:  Scheduled Monument (No.1002793)  CONTRICT:  Principal Heritage at Risk Advise 0117 975 0700  STE NAME  Parts of Dorset Cursus on Bottlebush Down, Wimborne St Giles  DESCHARION:  Scheduled Monument (No.1002799)  CONDITION:  STE NAME:  Two round barrows south of Cranborne Farm, Wimborne St Giles  DESCHATION:  Scheduled Monument (No.1002459)  CONDITION:  Generally unsatisfactory with major localised problems  PRINCIPAL VILLIERABELTY:  Arable clipping  TREND:  Declining  CONTRCT:  Principal Heritage at Risk Advise 0117 975 0700   STE NAME:  Group of henge monuments, an associated group of round barrows, a Saxon cemetery, and a Norman church at Knowlton, Woodlands  CONDITION:  Extensive significant problems  PRINCIPAL VILLIERABELTY:  Arable ploughing  TREND:  DESCHATION:  Scheduled Monument (No.1020580)  CONDITION:  Extensive significant problems  DESCHATION:  Arable ploughing  TREND:  Declining  CONDITION:  Extensive significant problems  DECLINING  CONDITION:  Extensive significant problems  DESCHATION:  Arable ploughing  TREND:  Declining  CONTRCT:  Principal Heritage at Risk Advise 0117 975 0700	PRINCIPAL VULNERABILITY:	Scrub/tree growth	TREND:	Improving		
DESIGNATION: Scheduled Monument (No.1015792) CONDITION: Generally unsatisfactory with major localised problems reincora, valuerability: Extensive animal burrowing TREND: Declining OWNERTHYPE Private CONTACT: Principal Heritage at Risk Advise 0117 975 0700  SITE NAME: Barrow 30yds (27m) east of Dorset Cursus, Wimborne St Giles  DESIGNATION: Scheduled Monument (No.1002793) CONDITION: Extensive significant problems reincipal Heritage at Risk Advise 0117 975 0700  SITE NAME: Designation: Other Cursus on Bottlebush Down, Wimborne St Giles  DESIGNATION: Scheduled Monument (No.1002799) CONDITION: Extensive significant problems reincipal Heritage at Risk Advise 0117 975 0700  SITE NAME: Designation: Other Cursus on Bottlebush Down, Wimborne St Giles  DESIGNATION: Scheduled Monument (No.1002799) CONDITION: Extensive significant problems reincipal Heritage at Risk Advise 0117 975 0700  SITE NAME: Two round barrows south of Cranborne Farm, Wimborne St Giles  DESIGNATION: Scheduled Monument (No.1002459) CONDITION: Generally unsatisfactory with major localised problems  PRINCIPAL VALNERABILITY: Arable clipping TRIND: Declining  OWNER TIPE: Other Contract: Principal Heritage at Risk Advise 0117 975 0700  SITE NAME: Two round barrows south of Cranborne Farm, Wimborne St Giles  DESIGNATION: Scheduled Monument (No.1002459) CONDITION: Generally unsatisfactory with major localised problems  PRINCIPAL VALNERABILITY: Other Contract: Principal Heritage at Risk Advise 0117 975 0700  SITE NAME: Group of henge monuments, an associated group of round barrows, a Saxon cemetery, and a Norman church at Knowlton, Woodlands  DESIGNATION: Scheduled Monument (No.1002680) CONDITION: Extensive significant problems  DESIGNATION: Arable ploughing TREND: Declining	OWNER TYPE:	Local authority	CONTACT:	Principal Heritage at Risk Adviser 0117 975 0700		
With major localised problems PRINCIPAL VULNERABILITY: Extensive animal burrowing TREND: Declining OWNERTYPE: Private CONTACT: Principal Heritage at Risk Advise 0117 975 0700  SITE NAME: Barrow 30yds (27m) east of Dorset Cursus, Wimborne St Giles  DESIGNATION: Scheduled Monument (No.1002793) CONDITION: Extensive significant problems PRINCIPAL VULNERABILITY: Arable ploughing TREND: Declining OWNERTYPE: Other CONTACT: Principal Heritage at Risk Advise 0117 975 0700  SITE NAME: Parts of Dorset Cursus on Bottlebush Down, Wimborne St Giles  DESIGNATION: Scheduled Monument (No.1002799) CONDITION: Extensive significant problems PRINCIPAL VULNERABILITY: Arable ploughing TREND: Improving OWNERTYPE: Other CONTACT: Principal Heritage at Risk Advise 0117 975 0700  SITE NAME: Two round barrows south of Cranborne Farm, Wimborne St Giles  DESIGNATION: Scheduled Monument (No.1002459) CONDITION: Generally unsatisfactory with major localised problems PRINCIPAL VULNERABILITY: Arable clipping TREND: Declining OWNERTYPE: Other CONTACT: Principal Heritage at Risk Advise 0117 975 0700  SITE NAME: Group of henge monuments, an associated group of round barrows, a Saxon cemetery, and a Norman church at Knowlton, Woodlands  DESIGNATION: Scheduled Monument (No.1020580) CONDITION: Extensive significant problems  PRINCIPAL VULNERABILITY: Arable ploughing TREND: Declining	SITE NAME:	Parley Barrow, a bowl barrow on the corne	er of Ellesfield Dri	ve and Druid's Close,West Parley		
OWNERTIFIE  Barrow 30yds (27m) east of Dorset Cursus, Wimborne St Giles  DESIGNATIONE Scheduled Monument (No.1002793) CONDITIONE STEINAME DESIGNATIONE OTHER VULNERABLITY: Arable ploughing TREND OTHER OTHER OTHER OTHER OTHER Parts of Dorset Cursus on Bottlebush Down, Wimborne St Giles  DESIGNATIONE Scheduled Monument (No.1002799) STEINAME Parts of Dorset Cursus on Bottlebush Down, Wimborne St Giles  DESIGNATIONE Scheduled Monument (No.1002799) CONDITIONE Strend DESIGNATIONE OTHER OT	DESIGNATION:	Scheduled Monument (No.1015792)	CONDITION:	·		
Barrow 30yds (27m) east of Dorset Cursus, Wimborne St Giles  DESIGNATION: Scheduled Monument (No.1002793) CONDITION: Extensive significant problems  PRINCIPAL VILLERABLITY: Arable ploughing TREND: Declining  OWNER TYPE Other Contact: Principal Heritage at Risk Advise  0117 975 0700  SITE NAME: Parts of Dorset Cursus on Bottlebush Down, Wimborne St Giles  DESIGNATION: Scheduled Monument (No.1002799) CONDITION: Extensive significant problems  PRINCIPAL VILLERABLITY: Arable ploughing TREND: Improving  OWNER TYPE Other Contact: Principal Heritage at Risk Advise 0117 975 0700  SITE NAME: Two round barrows south of Cranborne Farm, Wimborne St Giles  DESIGNATION: Scheduled Monument (No.1002459) CONDITION: Generally unsatisfactory  with major localised problems  PRINCIPAL VILLERABLITY: Arable clipping TREND: Declining  OWNER TYPE Other CONTACT: Principal Heritage at Risk Advise 0117 975 0700  SITE NAME: Generally unsatisfactory  with major localised problems  PRINCIPAL VILLERABLITY: Arable clipping TREND: Declining  OWNER TYPE Other CONTACT: Principal Heritage at Risk Advise 0117 975 0700  SITE NAME: Group of henge monuments, an associated group of round barrows, a Saxon cemetery,  and a Norman church at Knowton, Woodlands  DESIGNATION: Scheduled Monument (No.1020580) CONDITION: Extensive significant problems  PRINCIPAL VILLERABLITY: Arable ploughing TREND: Declining	PRINCIPAL VULNERABILITY:	Extensive animal burrowing	TREND:	Declining		
DESIGNATION: Scheduled Monument (No.1002793) CONDITION: Extensive significant problems PRINCIPAL VILLNERABILITY: Arable ploughing TREND: Declining OWNERTYPE Other CONTACT: Principal Heritage at Risk Advise 0117 975 0700  SITE NAME: Parts of Dorset Cursus on Bottlebush Down, Wimborne St Giles  DESIGNATION: Scheduled Monument (No.1002799) CONDITION: Extensive significant problems PRINCIPAL VILLNERABILITY: Arable ploughing TREND: Improving OWNERTYPE Other CONTACT: Principal Heritage at Risk Advise 0117 975 0700  SITE NAME: Two round barrows south of Cranborne Farm, Wimborne St Giles  DESIGNATION: Scheduled Monument (No.1002459) CONDITION: Generally unsatisfactory with major localised problems PRINCIPAL VILLNERABILITY: Arable clipping TREND: Declining OWNERTYPE Other CONTACT: Principal Heritage at Risk Advise 0117 975 0700  SITE NAME: Group of henge monuments, an associated group of round barrows, a Saxon cemetery, and a Norman church at Knowlton, Woodlands  DESIGNATION: Scheduled Monument (No.1020580) CONDITION: Extensive significant problems PRINCIPAL VILLNERABILITY: Arable ploughing TREND: Declining	OWNER TYPE:	Private	CONTACT:	Principal Heritage at Risk Adviser 0117 975 0700		
PRINCIPAL VULNERABILITY:  Arable ploughing  Other  Other  Other  CONTACT:  Principal Heritage at Risk Advise 0117 975 0700  SITE NAME:  Parts of Dorset Cursus on Bottlebush Down, Wimborne St Giles  DESIGNATION:  Scheduled Monument (No.1002799)  OWNERTYPE  Other  Other  Other  Two round barrows south of Cranborne Farm, Wimborne St Giles  DESIGNATION:  Scheduled Monument (No.1002459)  Scheduled Monument (No.1002459)  Scheduled Monument (No.1002459)  Scheduled Monument (No.1002459)  DESIGNATION:  Scheduled Monument (No.1002459)  OWNERTYPE  Other  CONTACT:  Principal Heritage at Risk Advise 0117 975 0700  TREND:  Declining  OWNERTYPE  Other  Other  Other  Other  Other  CONTACT:  Principal Heritage at Risk Advise 0117 975 0700  TREND:  Declining  OWNERTYPE  Other  CONTACT:  Principal Heritage at Risk Advise 0117 975 0700  SITE NAME:  Group of henge monuments, an associated group of round barrows, a Saxon cemetery, and a Norman church at Knowlton, Woodlands  DESIGNATION:  Scheduled Monument (No.1020580)  CONDITION:  Extensive significant problems  PRINCIPAL VULNERABILITY:  Arable ploughing  TREND:  Declining	SITE NAME:	Barrow 30yds (27m) east of Dorset Cursu	s,Wimborne St G	iles		
PRINCIPAL VULNERABILITY: Arable ploughing TREND: Declining OWNERTYPE: Other Cursus on Bottlebush Down, Wimborne St Giles  DESIGNATION: Scheduled Monument (No.1002799) CONDITION: Extensive significant problems PRINCIPAL VULNERABILITY: Arable ploughing TREND: Improving OWNERTYPE: Other Contact: Principal Heritage at Risk Advise 0117 975 0700  SITE NAME: Two round barrows south of Cranborne Farm, Wimborne St Giles  DESIGNATION: Scheduled Monument (No.1002459) CONDITION: Generally unsatisfactory with major localised problems PRINCIPAL VULNERABILITY: Arable clipping TREND: Declining OWNERTYPE: Other CONTACT: Principal Heritage at Risk Advise 0117 975 0700  SITE NAME: Group of henge monuments, an associated group of round barrows, a Saxon cemetery, and a Norman church at Knowlton, Woodlands  DESIGNATION: Scheduled Monument (No.1020580) CONDITION: Extensive significant problems PRINCIPAL VULNERABILITY: Arable ploughing TREND: Declining	DESIGNATION:	Scheduled Monument (No.1002793)	CONDITION:	Extensive significant problems		
STIE NAME:  Parts of Dorset Cursus on Bottlebush Down, Wimborne St Giles  DESIGNATION: Scheduled Monument (No.1002799) CONDITION: Extensive significant problems  Improving OWNERTYPE Other CONTACT: Principal Heritage at Risk Advise 0117 975 0700  STIE NAME: Two round barrows south of Cranborne Farm, Wimborne St Giles  DESIGNATION: Scheduled Monument (No.1002459) CONDITION: Generally unsatisfactory with major localised problems  PRINCIPAL VULNERABILITY: Arable clipping TREND: Declining OWNERTYPE Other CONTACT: Principal Heritage at Risk Advise 0117 975 0700  STIE NAME: Group of henge monuments, an associated group of round barrows, a Saxon cemetery, and a Norman church at Knowlton, Woodlands  DESIGNATION: Scheduled Monument (No.1020580) CONDITION: Extensive significant problems  DESIGNATION: Scheduled Monument (No.1020580) CONDITION: Extensive significant problems  DESIGNATION: DESIGNATION: Scheduled Monument (No.1020580) CONDITION: Extensive significant problems  DESIGNATION: DECLINING	PRINCIPAL VULNERABILITY:	Arable ploughing	TREND:	Declining		
DESIGNATION: Scheduled Monument (No.1002799) CONDITION: Extensive significant problems PRINCIPAL VULNERABILITY: Arable ploughing TREND: Improving OWNER TYPE Other CONTACT: Principal Heritage at Risk Advise 0117 975 0700  SITE NAME: Two round barrows south of Cranborne Farm, Wimborne St Giles  DESIGNATION: Scheduled Monument (No.1002459) CONDITION: Generally unsatisfactory with major localised problems PRINCIPAL VULNERABILITY: Arable clipping TREND: Declining OWNERTYPE Other CONTACT: Principal Heritage at Risk Advise 0117 975 0700  SITE NAME: Group of henge monuments, an associated group of round barrows, a Saxon cemetery, and a Norman church at Knowlton, Woodlands  DESIGNATION: Scheduled Monument (No.1020580) CONDITION: Extensive significant problems PRINCIPAL VULNERABILITY: Arable ploughing TREND: Declining	OWNER TYPE:	Other	CONTACT:	Principal Heritage at Risk Adviser 0117 975 0700		
PRINCIPAL VULNERABILITY: Arable ploughing TREND: Improving OWNER TYPE: Other CONTACT: Principal Heritage at Risk Advise 0117 975 0700  SITE NAME: Two round barrows south of Cranborne Farm, Wimborne St Giles  DESIGNATION: Scheduled Monument (No.1002459) CONDITION: Generally unsatisfactory with major localised problems PRINCIPAL VULNERABILITY: Arable clipping TREND: Declining OWNER TYPE: Other CONTACT: Principal Heritage at Risk Advise 0117 975 0700  SITE NAME: Group of henge monuments, an associated group of round barrows, a Saxon cemetery, and a Norman church at Knowlton, Woodlands  DESIGNATION: Scheduled Monument (No.1020580) CONDITION: Extensive significant problems PRINCIPAL VULNERABILITY: Arable ploughing TREND: Declining	SITE NAME:	Parts of Dorset Cursus on Bottlebush Down, Wimborne St Giles				
PRINCIPAL VULNERABILITY: Arable ploughing TREND: Improving OWNER TYPE: Other CONTACT: Principal Heritage at Risk Advise 0117 975 0700  SITE NAME: Two round barrows south of Cranborne Farm, Wimborne St Giles  DESIGNATION: Scheduled Monument (No.1002459) CONDITION: Generally unsatisfactory with major localised problems  PRINCIPAL VULNERABILITY: Arable clipping TREND: Declining  OWNER TYPE: Other CONTACT: Principal Heritage at Risk Advise 0117 975 0700  SITE NAME: Group of henge monuments, an associated group of round barrows, a Saxon cemetery, and a Norman church at Knowlton, Woodlands  DESIGNATION: Scheduled Monument (No.1020580) CONDITION: Extensive significant problems  PRINCIPAL VULNERABILITY: Arable ploughing TREND: Declining	DESIGNATION:	Scheduled Monument (No.1002799)	CONDITION:	Extensive significant problems		
Two round barrows south of Cranborne Farm, Wimborne St Giles  DESIGNATION: Scheduled Monument (No.1002459) CONDITION: Generally unsatisfactory with major localised problems  PRINCIPAL VULNERABILITY: Arable clipping TREND: Declining  OWNER TYPE: Other CONTACT: Principal Heritage at Risk Advise 0117 975 0700  SITE NAME: Group of henge monuments, an associated group of round barrows, a Saxon cemetery, and a Norman church at Knowlton, Woodlands  DESIGNATION: Scheduled Monument (No.1020580) CONDITION: Extensive significant problems  PRINCIPAL VULNERABILITY: Arable ploughing TREND: Declining	PRINCIPAL VULNERABILITY:		TREND:			
DESIGNATION:  Scheduled Monument (No.1002459)  CONDITION:  Generally unsatisfactory with major localised problems  PRINCIPAL VULNERABILITY:  Arable clipping  Other  Other  CONTACT:  Principal Heritage at Risk Advise 0117 975 0700  SITE NAME:  Group of henge monuments, an associated group of round barrows, a Saxon cemetery, and a Norman church at Knowlton, Woodlands  DESIGNATION:  Scheduled Monument (No.1020580)  CONDITION:  Extensive significant problems  PRINCIPAL VULNERABILITY:  Arable ploughing  TREND:  Declining	OWNER TYPE:	Other	CONTACT:	Principal Heritage at Risk Adviser 0117 975 0700		
with major localised problems  PRINCIPAL VULNERABILITY: Arable clipping TREND: Declining  OWNER TYPE: Other CONTACT: Principal Heritage at Risk Advise 0117 975 0700  SITE NAME: Group of henge monuments, an associated group of round barrows, a Saxon cemetery, and a Norman church at Knowlton, Woodlands  DESIGNATION: Scheduled Monument (No.1020580) CONDITION: Extensive significant problems  PRINCIPAL VULNERABILITY: Arable ploughing TREND: Declining	SITE NAME:	Two round barrows south of Cranborne Fa	arm,Wimborne St	Giles		
Other CONTACT: Principal Heritage at Risk Advise 0117 975 0700  SITE NAME: Group of henge monuments, an associated group of round barrows, a Saxon cemetery, and a Norman church at Knowlton, Woodlands  DESIGNATION: Scheduled Monument (No.1020580) CONDITION: Extensive significant problems PRINCIPAL VULNERABILITY: Arable ploughing TREND: Declining	DESIGNATION:	Scheduled Monument (No.1002459)	CONDITION:	·		
Group of henge monuments, an associated group of round barrows, a Saxon cemetery, and a Norman church at Knowlton, Woodlands  DESIGNATION: Scheduled Monument (No.1020580) CONDITION: Extensive significant problems  PRINCIPAL VULNERABILITY: Arable ploughing TREND: Declining	PRINCIPAL VULNERABILITY:	Arable clipping	TREND:	Declining		
and a Norman church at Knowlton, Woodlands  DESIGNATION: Scheduled Monument (No.1020580) CONDITION: Extensive significant problems  PRINCIPAL VULNERABILITY: Arable ploughing TREND: Declining	OWNER TYPE:	Other	CONTACT:	Principal Heritage at Risk Adviser 0117 975 0700		
PRINCIPAL VULNERABILITY: Arable ploughing trend: Declining	SITE NAME:					
PRINCIPAL VULNERABILITY: Arable ploughing TREND: Declining	DESIGNATION:	Scheduled Monument (No.1020580)	CONDITION:	Extensive significant problems		
	PRINCIPAL VULNERABILITY:	,	TREND:			
0117 975 0700	OWNER TYPE:	Private	CONTACT:	Principal Heritage at Risk Adviser		

- A Immediate risk of further rapid deterioration or loss of fabric; no solution agreed.

  B Immediate risk of further rapid deterioration or loss of fabric; solution agreed but not yet implemented.
- C Slow decay; no solution agreed.
- D Slow decay; solution agreed but not yet implemented.
- E Under repair or in fair to good repair, but no user identified; or under threat of vacancy with no obvious new user (applicable only to buildings capable of beneficial use).
- F Repair scheme in progress and (where applicable) end use or user identified; functionally redundant buildings with new use agreed but not yet implemented.

### NOTE: 2011 priority categories are given in brackets.

#### ABBREVIATIONS

SITE NAME:	Round barrow cemetery south of New Barn Farm, associated with the Knowlton Circles, Woodlands		
DESIGNATION:	Scheduled Monument (No.1020582)	CONDITION:	Extensive significant problems
PRINCIPAL VULNERABILITY:	Arable ploughing	TREND:	Declining
OWNER TYPE:	Private	CONTACT:	Principal Heritage at Risk Adviser
			0117 975 0700

<b>《</b> A. W. S. E. S
A CONTRACTOR
<b>秦</b> 》自1945年1196日

SITE NAME:	St Giles' House, Wimborne St. Giles/ Edmondsham/Gussage All Saints
DESIGNATION:	Registered Park and Garden Grade II*,
	also part in CA, 7 LBs, 12 SMs
CONDITION:	Generally unsatisfactory
	with major localised problems
VULNERABILITY:	Medium
TREND:	Improving
OWNER TYPE:	Private, single owner

Extensive CI8 landscape park and pleasure grounds with follies, a grotto, a serpentine lake and a striking beech avenue. The main house and the shell grotto are also at risk. The structural elements of the park design survive in moderate condition. In 2010, Natural England's Environmental Stewardship scheme grant-aided a plan for the park and a comprehensive programme of restoration has commenced. Encouragingly, a start has also been made on repairing St Giles House.

Contact: Principal Heritage at Risk Adviser 0117 975 0700

#### **NORTH DORSET**



Sturminster Newton Castle, SITE NAME: Sturminster Newton

designation: Scheduled Monument Very bad CONDITION: N/A OCCUPANCY: C(C)OWNERTYPE: Private

Ruins of CI4 stone built manor house within Sturminster Newton Castle, a probable Iron Age promontory fort overlooking the River Stour. Upstanding remains in very precarious position and considerable amount of consolidation work is urgently required to avoid significant areas of collapse. EH architectural survey team has recorded the structure. Recent change of ownership. EH in discussions with new owners.

Contact: Principal Heritage at Risk Adviser 0117 975 0700



Barn and outbuilding range, SITE NAME: Tarrant Abbey Farm, Tarrant Crawford

DESIGNATION: Listed Building Grade II\*, SM

Very bad CONDITION: N/A OCCUPANCY: C(C)PRIORITY: Private OWNER TYPE:

CI5 barn with CI8 outbuildings and alterations. No longer in agricultural use. Works have been undertaken to support the structure.

Contact: Principal Heritage at Risk Adviser 0117 975 0700



Manor Farm barn. SITE NAME: Winterborne Clenston

DESIGNATION: Listed Building Grade I, SM Very bad CONDITION:

N/A OCCUPANCY: C(C)OWNERTYPE: Private Huge late CI6 tithe barn part used for storage. The hammerbeam roof may have been reused from a monastic building at Milton Abbey. Partial roof collapse resulted in English Heritage funding the erection of scaffolding as a temporary roof support.

Contact: Principal Heritage at Risk Adviser 0117 975 0700



Church of St Peter and St Paul, SITE NAME: Market Place, Blandford Forum

DESIGNATION: Listed Place of Worship Grade I CONDITION: Poor

C (New entry) PRIORITY: OWNER TYPE: Religious organisation

This grade I church is a notable example of Georgian church architecture outside London. It was rebuilt after fire in 1732-1739 to designs by John and William Bastard. The external stonework is in poor condition and there is water ingress to the interior causing damage to the plaster work. The cupola is in very poor condition and held in place with a temporary supporting structure.

Contact: Principal Heritage at Risk Adviser 0117 975 0700

#### PRIORITY (FOR BUILDINGS)

- Immediate risk of further rapid deterioration or loss of fabric; no solution agreed.
- Immediate risk of further rapid deterioration or loss of fabric; solution agreed but not yet implemented.
- C Slow decay; no solution agreed.
- D Slow decay; solution agreed but not yet implemented.
- Under repair or in fair to good repair, but no user identified; or under threat of vacancy with no obvious new user (applicable only to buildings capable of beneficial use).
- Repair scheme in progress Repair scheme in progress and (where applicable) end use or user identified; functionally redundant buildings with new use agreed but not yet implemented.

NOTE: 2011 priority categories are given in brackets

# **ABBREVIATIONS** CA LB LPA NP RPG SM

Conservation Area Conservation Area Listed Building Local Planning Authority National Park Registered Park and Garden Scheduled Monument Unitary Authority World Heritage Site



SITE NAME: St Mary Magdalen, Fifehead Magdalen

DESIGNATION: Listed Place of Worship Grade II, CA Poor CONDITION:

F (B) PRIORITY:

OWNER TYPE: Religious organisation

A small CI4 parish church on the edge of the village, with CI7 or CI8 north chapel. The church was extensively restored in 1904. Repairs have been undertaken to the south chancel roof, but the fixings to the stone tiles on the remaining roofs appear to be progressively failing. A Repair Grant for Places of Worship has been offered for roof repairs. Works due to start in 2012.

Contact: Principal Heritage at Risk Adviser 0117 975 0700

	owner type: Religious organisation	Contact: Pr	incipal Heritage at Risk Adviser 0117 975 0	
SITE NAME:	Linear boundary 870m south west of Spring Farm, Ashmore			
DESIGNATION:	Scheduled Monument (No.1020729)	CONDITION:	Extensive significant problems	
PRINCIPAL VULNERABILITY:	Arable ploughing	TREND:	Declining	
OWNER TYPE:	Private	CONTACT:	Principal Heritage at Risk Adviser 0117 975 0700	
SITE NAME:	Linear boundary and section of Roman road, 550m south east of Ashmore Farm, Ashmore			
DESIGNATION:	Scheduled Monument (No.1020728)	CONDITION:	Extensive significant problems	
PRINCIPAL VULNERABILITY:	Arable ploughing	TREND:	Declining	
OWNER TYPE:	Private	CONTACT:	Principal Heritage at Risk Adviser 0117 975 0700	
SITE NAME:	St Leonard's Chapel, Blandford Forum			
DESIGNATION:	Scheduled Monument (No.1002726)	CONDITION:	Generally satisfactory but with significant localised problems	
PRINCIPAL VULNERABILITY:	Deterioration – in need of management	TREND:	Declining	
OWNER TYPE:	Private	CONTACT:	Principal Heritage at Risk Adviser 0117 975 0700	
SITE NAME:	Field system in Old Park, Bryanston			
DESIGNATION:	Scheduled Monument (No.1002427)	CONDITION:	Extensive significant problems	
PRINCIPAL VULNERABILITY:	Arable ploughing	TREND:	Declining	
OWNER TYPE:	Other	CONTACT:	Principal Heritage at Risk Adviser 0117 975 0700	
SITE NAME:	Bowl barrow 1020m south east of Charisworth Cottages, Charlton Marshall			
DESIGNATION:	Scheduled Monument (No.1014846)	CONDITION:	Generally unsatisfactory with major localised problems	
PRINCIPAL VULNERABILITY:	Arable clipping	TREND:	Declining	
OWNER TYPE:	Other	CONTACT:	Principal Heritage at Risk Adviser 0117 975 0700	
SITE NAME:	Bowl barrow 350m south of Gorcombe Farm, Charlton Marshall			
DESIGNATION:	Scheduled Monument (No.1014848)	CONDITION:	Extensive significant problems	
PRINCIPAL VULNERABILITY:	Arable ploughing	TREND:	Declining	
OWNER TYPE:	Other	CONTACT:	Principal Heritage at Risk Adviser 0117 975 0700	
SITE NAME:	Bowl barrow 500m south west of Gorcombe Farm, Charlton Marshall			
	( )	COMPUTANT	Extensive significant problems	
DESIGNATION:	Scheduled Monument (No.1014847)	CONDITION:	Extensive significant problems	
DESIGNATION: PRINCIPAL VULNERABILITY:	Arable ploughing	TREND:	Declining Declining	

#### PRIORITY (FOR BUILDINGS)

- A Immediate risk of further rapid deterioration or loss of fabric; no solution agreed.

  Immediate risk of further rapid deterioration or loss of fabric; solution agreed but not yet implemented.
- C Slow decay; no solution agreed.
- D Slow decay; solution agreed but not yet implemented.
- E Under repair or in fair to good repair, but no user identified; or under threat of vacancy with no obvious new user (applicable only to buildings capable of beneficial use).
- F Repair scheme in progress and (where applicable) end use or user identified; functionally redundant buildings with new use agreed but not yet implemented.

#### NOTE: 2011 priority categories are given in brackets.

## **ABBREVIATIONS**

SITE NAME:	Bowl barrow 650m south west of Gorcomb	e Farm, Charlton	Marshall
DESIGNATION:	Scheduled Monument (No.1014849)	CONDITION:	Extensive significant problems
PRINCIPAL VULNERABILITY:	Arable ploughing	TREND:	Declining
OWNER TYPE:	Other	CONTACT:	Principal Heritage at Risk Adviser 0117 975 0700
SITE NAME:	Long barrow 360m SSW of Chettle House,	Chettle	
DESIGNATION:	Scheduled Monument (No.1013792)	CONDITION:	Generally unsatisfactory with major localised problems
PRINCIPAL VULNERABILITY:	Arable clipping	TREND:	Declining
OWNER TYPE:	Other	CONTACT:	Principal Heritage at Risk Adviser 0117 975 0700
SITE NAME:	Causewayed camp on Hambledon Hill, Child	l Okeford	
DESIGNATION:	Scheduled Monument (No.1002767)	CONDITION:	Extensive significant problems
PRINCIPAL VULNERABILITY:	Arable ploughing	TREND:	Declining
OWNER TYPE:	Private	CONTACT:	Principal Heritage at Risk Adviser 0117 975 0700
SITE NAME:	Longbury long barrow 600m north west of	Slaughtergate Far	m, Gillingham
DESIGNATION:	Scheduled Monument (No.1013680)	CONDITION:	Generally satisfactory but with significant localised problems
PRINCIPAL VULNERABILITY:	Deterioration - in need of management	TREND:	Declining
OWNER TYPE:	Private	CONTACT:	Principal Heritage at Risk Adviser 0117 975 0700
SITE NAME:	Bowl barrow known as Folly Barrow, Iwerne Minster		
DESIGNATION:	Scheduled Monument (No.1020030)	CONDITION:	Generally unsatisfactory with major localised problems
PRINCIPAL VULNERABILITY:	Scrub/tree growth	TREND:	Declining
OWNER TYPE:	Private	CONTACT:	Principal Heritage at Risk Adviser 0117 975 0700
SITE NAME:	Two bowl barrows 350m south west of Kee	per's Lodge sout	h east of Bareden Down, Iwerne Minste
DESIGNATION:	Scheduled Monument (No.1013745)	CONDITION:	Extensive significant problems
PRINCIPAL VULNERABILITY:	Arable ploughing	TREND:	Declining
OWNER TYPE:	Private	CONTACT:	Principal Heritage at Risk Adviser 0117 975 0700
SITE NAME:	Bowl barrow 480m south east of West End Barn, Milborne St Andrew		
DESIGNATION:	Scheduled Monument (No.1014855)	CONDITION:	Extensive significant problems
PRINCIPAL VULNERABILITY:	Arable ploughing	TREND:	Declining
OWNER TYPE:	Other	CONTACT:	Principal Heritage at Risk Adviser 0117 975 0700
SITE NAME:	Bowl barrow 70m south east of West End I	Barn, Milborne St	Andrew
DESIGNATION:	Scheduled Monument (No.1014854)	CONDITION:	Extensive significant problems
PRINCIPAL VULNERABILITY:	Arable ploughing	TREND:	Declining
OWNER TYPE:	Other	CONTACT:	Principal Heritage at Risk Adviser

- A Immediate risk of further rapid deterioration or loss of fabric; no solution agreed.

  B Immediate risk of further rapid deterioration or loss of fabric; solution agreed but not yet implemented.
- C Slow decay; no solution agreed.
- D Slow decay; solution agreed but not yet implemented.
- E Under repair or in fair to good repair, but no user identified; or under threat of vacancy with no obvious new user (applicable only to buildings capable of beneficial use).
- F Repair scheme in progress and (where applicable) end use or user identified; functionally redundant buildings with new use agreed but not yet implemented.

#### ABBREVIATIONS

SITE NAME:	Stable Barrow 230m NNE of Frogmore Far	m, Milborne St Ar	ndrew
DESIGNATION:	Scheduled Monument (No.1014761)	CONDITION:	Generally unsatisfactory with major localised problems
PRINCIPAL VULNERABILITY:	Arable ploughing	TREND:	Declining
OWNER TYPE:	Other	CONTACT:	Principal Heritage at Risk Adviser 0117 975 0700
SITE NAME:	Three bowl barrows 380m west of West E	nd Barn, Milborne	St Andrew
DESIGNATION:	Scheduled Monument (No.1015031)	CONDITION:	Extensive significant problems
PRINCIPAL VULNERABILITY:	Arable ploughing	TREND:	Declining
OWNER TYPE:	Other	CONTACT:	Principal Heritage at Risk Adviser 0117 975 0700
SITE NAME:	Three bowl barrows on Milborne Down 52 on Weatherby Castle hillfort, Milborne St A		rth east of obelisk
DESIGNATION:	Scheduled Monument (No.1019364)	CONDITION:	Extensive significant problems
PRINCIPAL VULNERABILITY:	Arable ploughing	TREND:	Declining
OWNER TYPE:	Private	CONTACT:	Principal Heritage at Risk Adviser 0117 975 0700
SITE NAME:	Two bowl barrows and two ring ditches 45	Om north west of	Haywards Farm, Milborne St Andrew
DESIGNATION:	Scheduled Monument (No.1019365)	CONDITION:	Extensive significant problems
PRINCIPAL VULNERABILITY:	Arable ploughing	TREND:	Declining
OWNER TYPE:	Private	CONTACT:	Principal Heritage at Risk Adviser 0117 975 0700
SITE NAME:	Weatherby Castle, an Iron Age hillfort 1020	m north west of A	Ashley Barn Farm, Milborne St Andrew
DESIGNATION:	Scheduled Monument (No.1019360)	CONDITION:	Generally unsatisfactory with major localised problems
PRINCIPAL VULNERABILITY:	Scrub/tree growth	TREND:	Declining
OWNER TYPE:	Private	CONTACT:	Principal Heritage at Risk Adviser 0117 975 0700
SITE NAME:	Enclosure south of Pimperne Down, Pimper	ne	
DESIGNATION:	Scheduled Monument (No.1002860)	CONDITION:	Extensive significant problems
PRINCIPAL VULNERABILITY:	Arable ploughing	TREND:	Declining
OWNER TYPE:	Other	CONTACT:	Principal Heritage at Risk Adviser 0117 975 0700
SITE NAME:	Site of St John's Church, Shaftesbury		
DESIGNATION:	Scheduled Monument (No.1005580)	CONDITION:	Generally unsatisfactory with major localised problems
DESIGNATION.			Declining
	Deterioration - in need of management	TREND:	
PRINCIPAL VULNERABILITY:	Deterioration - in need of management Local authority	TREND: CONTACT:	Principal Heritage at Risk Adviser
PRINCIPAL VULNERABILITY:			0
PRINCIPAL VULNERABILITY: OWNER TYPE:		CONTACT:	Principal Heritage at Risk Adviser
PRINCIPAL VULNERABILITY:  OWNER TYPE:  SITE NAME:  DESIGNATION:	Local authority	CONTACT:	Principal Heritage at Risk Adviser
PRINCIPAL VULNERABILITY:  OWNER TYPE:  SITE NAME:	Local authority  Crawford Castle (or Spetisbury Rings), Spet	contact:	Principal Heritage at Risk Adviser 0117 975 0700  Generally satisfactory

- A Immediate risk of further rapid deterioration or loss of fabric; no solution agreed.

  B Immediate risk of further rapid deterioration or loss of fabric; solution agreed but not yet implemented.
- C Slow decay; no solution agreed.
- D Slow decay; solution agreed but not yet implemented.
- E Under repair or in fair to good repair, but no user identified; or under threat of vacancy with no obvious new user (applicable only to buildings capable of beneficial use).
- F Repair scheme in progress and (where applicable) end use or user identified; functionally redundant buildings with new use agreed but not yet implemented.

NOTE: 2011 priority categories are given in brackets.

#### ABBREVIATIONS

Deterioration - in need of management mon. Declining Declining Declining Declining Private Private consumer O117 975 0700  Slight univaliate hillfort 850m north east of Busseys Stool Farm, Tarrant Gunville Consumer O117 975 0700  Scheduled Monument (No.1020611) CONJUNION OUT With significant localised problems Declining Owners Private Consumer Private Private Consumer Private Consumer Private Privat	SITE NAME:	Chapel west of Manor Farm, Stourton Caun	dle	
Deterioration - in need of management insue: Declining Private Consisting Consisting Consisting Consisting Private Consisting Private Consisting Consisting Consisting Consisting Private Consisting Consisting Private Consis	DESIGNATION:	Scheduled Monument (No.1002857)	CONDITION:	Generally satisfactory but with significant localised problems
Private   Private   Control   Principal Heritage at Risk Adviser   Ol 17 975 0700	PRINCIPAL VULNERABILITY:	Deterioration - in need of management	TREND:	
Scheduled Monument (No.1020611)  CORDITION  Generally satisfactory but with significant localised problems provided to animal burrowing trends are consisted with significant localised problems and the provided private consistency.  Moderate animal burrowing trends Decling Private consistency.  Brill Marie:  Bowl barrow 200m south east of Pimperne Long Barrow, Tarrant Hinton  DESONSTICK:  Scheduled Monument (No.1013794) CONDITION Generally unsatisfactory with major localised problems problems.  DESONSTICK:  CONTINUE.  Prehistoric habitation site between north and south Hinton Downs, Tarrant Hinton  DESONSTICK:  Other  Prehistoric habitation site between north and south Hinton Downs, Tarrant Hinton  DESONSTICK:  Other CONTINUE.  Prehistoric habitation site between north and south Hinton Downs, Tarrant Hinton  DESONSTICK:  Other CONTINUE.  Prehistoric habitation site between north and south Hinton Downs, Tarrant Hinton  DESONSTICK:  Other CONTINUE.  Prehistoric habitation site between north and south Hinton Downs, Tarrant Hinton  DESONSTICK:  Other CONTINUE.  Prehistoric habitation site between north and south Hinton Downs, Tarrant Hinton  DESONSTICK:  Other CONTINUE.  Prehistoric habitation site between north and south Hinton Downs, Tarrant Hinton  DESONSTICK:  Other CONTINUE.  Prehistoric habitation site between north and south Hinton Downs, Tarrant Hinton  Desonstick:  Other CONTINUE.  Prehistoric habitation site between north and south Hinton Downs, Tarrant Hinton  Desonstick:  Other CONTINUE.  Prehistoric habitation site between north and south Hinton Downs, Tarrant Hinton  Desonstick:  Other CONTINUE.  Prehistoric habitation site between north and south Hinton Downs, Tarrant Hinton  Desonstick:  Desonstick:  Scheduled Monument (No.1002325)  CONTINUE.  Desonstick:  Prehistoric habitation site between north and south Hinton Downs, Tarrant Keyneston  Desonstick:  Desonst	OWNER TYPE:	Private	CONTACT:	
but with significant localised problems Private CONTROL Principal Heritage at Risk Adviser 0117 975 0700  Bowl barrow 200m south east of Pimperne Long Barrow, Tarrant Hinton  Scheduled Monument (No.1013794)  CONSTROL WITH MARKET PRINCIPAL HERITAGE AT RISK Adviser 0117 975 0700  Generally unsatisfactory with major localised problems  Declining CONSTROL WITH MARKET PRINCIPAL HERITAGE AT RISK Adviser 0117 975 0700  Declining CONSTROL WITHOUT PRINCIPAL HERITAGE AT RISK Adviser 0117 975 0700  Declining CONSTROL WITHOUT PRINCIPAL HERITAGE AT RISK Adviser 0117 975 0700  Declining CONSTROL PRINCIPAL HERITAGE AT RISK Adviser 0117 975 0700  Declining CONSTROL PRINCIPAL HERITAGE AT RISK Adviser 0117 975 0700  Declining CONSTROL PRINCIPAL HERITAGE AT RISK Adviser 0117 975 0700  Declining CONSTROL PRINCIPAL HERITAGE AT RISK Adviser 0117 975 0700  Declining CONSTROL PRINCIPAL HERITAGE AT RISK Adviser 0117 975 0700  Declining CONSTROL PRINCIPAL HERITAGE AT RISK Adviser 0117 975 0700  Declining CONSTROL PRINCIPAL HERITAGE AT RISK Adviser 0117 975 0700  Declining CONSTROL PRINCIPAL HERITAGE AT RISK Adviser 0117 975 0700  Declining CONSTROL PRINCIPAL HERITAGE AT RISK Adviser 0117 975 0700  Declining CONSTROL PRINCIPAL HERITAGE AT RISK Adviser 0117 975 0700  Declining CONSTROL PRINCIPAL HERITAGE AT RISK Adviser 0117 975 0700  Declining CONSTROLP CONSTRO	SITE NAME:	Slight univallate hillfort 850m north east of E	Busseys Stool Far	m,Tarrant Gunville
Private Consider Principal Heritage at Risk Adviser 0117 975 0700  Bowl barrow 200m south east of Pimperne Long Barrow, Tarrant Hinton  Consider Market Bowl barrow 200m south east of Pimperne Long Barrow, Tarrant Hinton  Consider Market Bowl barrow 200m south east of Pimperne Long Barrow, Tarrant Hinton  Consider Market Bowl barrow 200m south east of Pimperne Long Barrow, Tarrant Hinton  Consider Market Bowl Declining  Consider Principal Heritage at Risk Adviser 0117 975 0700  Consider Market Bowl Bowl Barrow 200m site between north and south Hinton Downs, Tarrant Hinton  Consider Market Bowl Bowl Bowl Bowl Bowl Bowl Bowl Bowl	DESIGNATION:	Scheduled Monument (No.1020611)	CONDITION:	Generally satisfactory but with significant localised problems
Bowl barrow 200m south east of Pimperne Long Barrow, Tarrant Hinton  DESIGNATION Scheduled Monument (No.1013794) CONDITION Generally unsatisfactory with major localised problems of the contract.  Principal Heritage at Risk Adviser 0117 975 0700  Prehistoric habitation site between north and south Hinton Downs, Tarrant Hinton  DESIGNATION Scheduled Monument (No.1003235) CONDITION Extensive significant problems Declining  Other CONTROL Principal Heritage at Risk Adviser 0117 975 0700  Declining CONTROL Principal Heritage at Risk Adviser 0117 975 0700  SIE NAME ROMAN VIII ON LITTER HINTON  DESIGNATION Scheduled Monument (No.1002424) CONDITION Extensive significant problems Declining CONTROL Principal Heritage at Risk Adviser 0117 975 0700  Declining Principal Heritage at Risk Adviser 0117 975 0700  Declining CONTROL Principal Heritage at Risk Adviser 0117 975 0700  Declining CONTROL Principal Heritage at Risk Adviser 0117 975 0700  DECIDINATION Scheduled Monument (No.1013789) CONDITION Extensive significant problems DECIDIONAL PRINCIPAL PRINCI	PRINCIPAL VULNERABILITY:	Moderate animal burrowing	TREND:	Declining
Scheduled Monument (No.1013794)  CONDITION  Generally unsatisfactory with major localised problems  Declining  Other  Other  Other  Other  Other  Prehistoric habitation site between north and south Hinton Downs, Tarrant Hinton  Scheduled Monument (No.1003235)  CONDITION  Scheduled Monument (No.1003235)  CONDITION  Principal Heritage at Risk Adviser  Other  Other  Other  Other  Other  CONTACT  Principal Heritage at Risk Adviser  0117 975 0700  Extensive significant problems  Declining  Principal Heritage at Risk Adviser  0117 975 0700  Scheduled Monument (No.1002424)  CONTACT  Other  Other  Other  Other  Other  Other  Other  Scheduled Monument (No.1002424)  CONTACT  Principal Heritage at Risk Adviser  0117 975 0700  Extensive significant problems  Declining  Ownering  Ownering  Ownering  Other  Other  Scheduled Monument (No.1013789)  CONTACT  Principal Heritage at Risk Adviser  0117 975 0700  Extensive significant problems  Declining  Ownering  Ownering  Other  Other  Other  CONTACT  Principal Heritage at Risk Adviser  0117 975 0700  Extensive significant problems  Declining  Ownering  Ownering  Other  Other  CONTACT  Principal Heritage at Risk Adviser  0117 975 0700  Extensive significant problems  Declining  Ownering  Other  Other  CONTACT  Principal Heritage at Risk Adviser  0117 975 0700  Extensive significant problems  Declining  Ownering	OWNER TYPE:	Private	CONTACT:	
With major localised problems Description Other	SITE NAME:	Bowl barrow 200m south east of Pimperne	Long Barrow,Tar	rant Hinton
Other Contact: Principal Heritage at Risk Adviser 0117 975 0700  Setename: Prehistoric habitation site between north and south Hinton Downs, Tarrant Hinton Department: Scheduled Monument (No.1003235) Condition: Extensive significant problems Deciring Tender Other Contact: Principal Heritage at Risk Adviser 0117 975 0700  Setename: Roman villa on Little Barton Hill, Tarrant Hinton Department: Contact: Principal Heritage at Risk Adviser 0117 975 0700  Setename: Roman villa on Little Barton Hill, Tarrant Hinton Decisional Monument: Contact: Principal Heritage at Risk Adviser 0117 975 0700  Setename: Scheduled Monument: (No.1002424) Contact: Principal Heritage at Risk Adviser 0117 975 0700  Setename: Bowl barrow 350m south west of Buzbury Rings, Tarrant Keyneston Decining Principal Heritage at Risk Adviser 0117 975 0700  Setename: Scheduled Monument: (No.1013789) Contact: Principal Heritage at Risk Adviser 0117 975 0700  Setename: Buzbury Rings, Tarrant Keyneston Decining Principal Heritage at Risk Adviser 0117 975 0700  Setename: Buzbury Rings, Tarrant Keyneston Decining Principal Heritage at Risk Adviser 0117 975 0700  Setename: Scheduled Monument: (No.1002718) Contact: Principal Heritage at Risk Adviser 0117 975 0700  Setename: Contact: Principal Heritage at Risk Adviser 0117 975 0700  Setename: Roman enclosure on Keyneston Down, Tarrant Keyneston Principal Heritage at Risk Adviser 0117 975 0700  Setename: Roman enclosure on Keyneston Down, Tarrant Keyneston Decining Principal Heritage at Risk Adviser 0117 975 0700  Setename: Roman enclosure on Keyneston Down, Tarrant Keyneston Decining Principal Heritage at Risk Adviser 0117 975 0700  Setename: Roman enclosure on Keyneston Down, Tarrant Keyneston Principal Heritage at Risk Adviser 0117 975 0700  Setename: Roman enclosure on Keyneston Down, Tarrant Keyneston Principal Heritage at Risk Adviser 0117 975 0700	DESIGNATION:	Scheduled Monument (No.1013794)	CONDITION:	
Prehistoric habitation site between north and south Hinton Downs, Tarrant Hinton  Scheduled Monument (No.1003235)  CONDITION  Extensive significant problems  Declining  TRIND: Declining  OWNERTYPE  Other  Roman villa on Little Barton Hill, Tarrant Hinton  Scheduled Monument (No.1002424)  CONDITION: Declining  Roman villa on Little Barton Hill, Tarrant Hinton  Scheduled Monument (No.1002424)  CONDITION: Declining  CONNERTYPE  Other  Other  CONNERTYPE  Other  CONNERTYPE  Other  CONNERTYPE  Other  CONNERTYPE  Bowl barrow 350m south west of Buzbury Rings, Tarrant Keyneston  Declining  TRIND: Declining  CONNERTYPE  Other  CONNERTYPE  Declining  CONNERTYPE  Other  CONNERTYPE  Bowl barrow 350m south west of Buzbury Rings, Tarrant Keyneston  Declining  CONNERTYPE  Other  CONNERTYPE  Other  CONNERTYPE  Other  CONNERTYPE  Other  CONNERTYPE  Other  CONNERTYPE  Other  CONNERTYPE  Declining  CONNERTYPE  Other  CONNERTYPE  Other  CONNERTYPE  Other  CONNERTYPE  Declining  CONNERTYPE  Other  CONNERTYPE  Other  CONNERTYPE  Other  CONNERTYPE  Other  CONNERTYPE  Other  CONNERTYPE  Other  CONNERTYPE  Declining  CONNERTYPE  Other  CONNERTYPE  Other  CONNERTYPE  Declining  CONNERTYPE  Other  CONNERTYPE  Other  CONNERTYPE  Other  CONNERTYPE  Other  CONNERTYPE  Other  CONNERTYPE  CONNERTYPE  Other  OTHER  CONNERTYPE  OTHER  OT	PRINCIPAL VULNERABILITY:	Arable clipping	TREND:	Declining
Scheduled Monument (No.1003235)  CONDITION  Arable ploughing  TREND: Declining  OWNERTYPE:  Other  Roman villa on Little Barton Hill, Tarrant Hinton  DESCRIATION: Scheduled Monument (No.1002424)  CONTACT: Principal Heritage at Risk Adviser  O117 975 0700  Extensive significant problems  PRINCIPLY VLANERABILITY: Arable ploughing  TREND: Declining  OWNERTYPE:  Other  CONTACT: Principal Heritage at Risk Adviser  O117 975 0700  STEENANCE: Bowl barrow 350m south west of Buzbury Rings, Tarrant Keyneston  DESCRIATION: Scheduled Monument (No.1013789)  CONDITION: Extensive significant problems  PRINCIPLY VLANERABILITY: Arable ploughing  TREND: DESCRIATION: Scheduled Monument (No.1013789)  CONTACT: Principal Heritage at Risk Adviser  O117 975 0700  STEENANCE: Buzbury Rings, Tarrant Keyneston  DESCRIATION: Scheduled Monument (No.1002718)  CONTACT: Principal Heritage at Risk Adviser  O117 975 0700  Extensive significant problems  Principal Heritage at Risk Adviser  O117 975 0700  STEENANCE: Buzbury Rings, Tarrant Keyneston  DESCRIATION: Scheduled Monument (No.1002718)  CONTACT: Principal Heritage at Risk Adviser  O117 975 0700  Extensive significant problems  PRINCIPLY VLANERABILITY: Arable ploughing  TREND: Declining  OWNERTYPE: Other  CONTACT: Principal Heritage at Risk Adviser  O117 975 0700  Extensive significant problems  Extensive significant problems  Principal Heritage at Risk Adviser  O117 975 0700  Extensive significant problems  Extensive significant problems  DESCRIATION: DESCRIATION: Scheduled Monument (No.1002373)  CONTACT: Principal Heritage at Risk Adviser  O117 975 0700	OWNER TYPE:	Other	CONTACT:	
Arable ploughing TREND: Declining Principal Heritage at Risk Adviser O117 975 0700  SITE NAME: Roman villa on Little Barton Hill, Tarrant Hinton  DESIGNATION: Scheduled Monument (No.1002424) CONTINCT: Principal Heritage at Risk Adviser O117 975 0700  SITE NAME: Bowl barrow 350m south west of Buzbury Rings, Tarrant Keyneston  DESIGNATION: Scheduled Monument (No.1013789) CONDITION: Extensive significant problems  DESIGNATION: Scheduled Monument (No.1013789) CONDITION: Extensive significant problems  PRINCENLY VULNERABUTY: Arable ploughing TREND: Declining  OWNERTYPE: Other CONTACT: Principal Heritage at Risk Adviser  0117 975 0700  SITE NAME: Buzbury Rings, Tarrant Keyneston  DESIGNATION: Scheduled Monument (No.1002718) CONDITION: Extensive significant problems  PRINCENLY VULNERABUTY: O750 0700  SITE NAME: Buzbury Rings, Tarrant Keyneston  DESIGNATION: Scheduled Monument (No.1002718) CONDITION: Extensive significant problems  PRINCENLY VULNERABUTY: O750 0700  SITE NAME: Buzbury Rings, Tarrant Keyneston  DESIGNATION: Scheduled Monument (No.1002718) CONDITION: Extensive significant problems  PRINCENLY VULNERABUTY: O750 0700  SITE NAME: Roman enclosure on Keyneston Down, Tarrant Keyneston  DESIGNATION: Scheduled Monument (No.1002373) CONDITION: Extensive significant problems  PRINCENLY VULNERABUTY: O750 0700  SITE NAME: Roman enclosure on Keyneston Down, Tarrant Keyneston  DESIGNATION: Scheduled Monument (No.1002373) CONDITION: Extensive significant problems  PRINCENLY VULNERABUTY: O750 0700  SITE NAME: Roman enclosure on Keyneston Down, Tarrant Keyneston  DESIGNATION: Scheduled Monument (No.1002373) CONDITION: Extensive significant problems  PRINCENLY VULNERABUTY: O750 0700  DESIGNATION: Principal Heritage at Risk Adviser  DESIGNATION: Principal Heritage at Risk Adviser	SITE NAME:	Prehistoric habitation site between north an	d south Hinton	Downs, Tarrant Hinton
Other Contact: Principal Heritage at Risk Adviser 0117 975 0700  Stephanic Roman villa on Little Barton Hill, Tarrant Hinton  DESIGNATION: Scheduled Monument (No.1002424) CONDITION: Extensive significant problems  PRINCIPLY VALIDERABILITY: Arable ploughing Terror: Declining Contact: Principal Heritage at Risk Adviser 0117 975 0700  Stephanic Roman villa on Little Barton Hill, Tarrant Hinton  DESIGNATION: Arable ploughing Terror: Contact: Principal Heritage at Risk Adviser 0117 975 0700  Stephanic Roman villa on Little Barton Hill, Tarrant Hinton  DESIGNATION: Contact: Principal Heritage at Risk Adviser 0117 975 0700  Stephanic Roman villa on Little Barton Hill, Tarrant Hinton  DESIGNATION: Scheduled Monument (No.1013789) Contact: Principal Heritage at Risk Adviser 0117 975 0700  Stephanic Roman villa on Little Barton Hill, Tarrant Keyneston  DESIGNATION: Scheduled Monument (No.1002718) Contact: Principal Heritage at Risk Adviser 0117 975 0700  Stephanic Roman enclosure on Keyneston Down, Tarrant Keyneston  DESIGNATION: Scheduled Monument (No.1002373) Contact: Principal Heritage at Risk Adviser 0117 975 0700  Stephanic Roman enclosure on Keyneston Down, Tarrant Keyneston  DESIGNATION: Scheduled Monument (No.1002373) Contact: Principal Heritage at Risk Adviser 0117 975 0700	DESIGNATION:	Scheduled Monument (No.1003235)	CONDITION:	Extensive significant problems
ROMAN VILLA ON LITTLE BARTON HILL, TARRANT HINTON  DESIGNATION: Scheduled Monument (No.1002424) CONDITION: Extensive significant problems  PRINCIPAL VILLEBRABILITY: Arable ploughing TREND: Declining  OWNER TYPE: Other CONTACT: Principal Heritage at Risk Adviser  0117 975 0700  STEENAME: Bowl barrow 350m south west of Buzbury Rings, Tarrant Keyneston  DESIGNATION: Scheduled Monument (No.1013789) CONDITION: Extensive significant problems  PRINCIPAL VILLEBRABILITY: Arable ploughing TREND: Declining  OWNER TYPE: DESIGNATION: Scheduled Monument (No.1002718) CONTACT: Principal Heritage at Risk Adviser  0117 975 0700  STEENAME: Buzbury Rings, Tarrant Keyneston  DESIGNATION: Scheduled Monument (No.1002718) CONDITION: Extensive significant problems  PRINCIPAL VILLEBRABILITY: Arable ploughing TREND: Declining  DOWNER TYPE: Other CONTACT: Principal Heritage at Risk Adviser  0117 975 0700  STEENAME: Roman enclosure on Keyneston Down, Tarrant Keyneston  DESIGNATION: Scheduled Monument (No.1002373) CONDITION: Extensive significant problems  PRINCIPAL VILLEBRABILITY: OTHER  OPSIGNATION: Scheduled Monument (No.1002373) CONDITION: Extensive significant problems  PRINCIPAL VILLEBRABILITY: OTHER  OPSIGNATION: Scheduled Monument (No.1002373) CONDITION: Extensive significant problems  PRINCIPAL VILLEBRABILITY: OTHER  OPSIGNATION: Scheduled Monument (No.1002373) CONDITION: Extensive significant problems  PRINCIPAL VILLEBRABILITY: OTHER  OTHER TYPE: OTHER  OTHER TYPE:	PRINCIPAL VULNERABILITY:	Arable ploughing	TREND:	Declining
DESIGNATION: Scheduled Monument (No.1002424) CONDITION: Extensive significant problems  PRINCIPAL VULNERABILITY: Arable ploughing TREND: Declining  OWNERTYPE: Other CONTACT: Principal Heritage at Risk Adviser  0117 975 0700  SITE NAME: Bowl barrow 350m south west of Buzbury Rings, Tarrant Keyneston  DESIGNATION: Scheduled Monument (No.1013789) CONDITION: Extensive significant problems  PRINCIPAL VULNERABILITY: Arable ploughing TREND: Declining  OWNERTYPE: Other CONTACT: Principal Heritage at Risk Adviser  0117 975 0700  SITE NAME: Buzbury Rings, Tarrant Keyneston  BESIGNATION: Scheduled Monument (No.1002718) CONDITION: Extensive significant problems  PRINCIPAL VULNERABILITY: Arable ploughing TREND: Declining  OWNERTYPE: Other CONTACT: Principal Heritage at Risk Adviser  0117 975 0700  SITE NAME: Roman enclosure on Keyneston Down, Tarrant Keyneston  SITE NAME: Roman enclosure on Keyneston Down, Tarrant Keyneston  SITE NAME: Roman enclosure on Keyneston Down, Tarrant Keyneston  SITE NAME: Roman enclosure on Keyneston Down, Tarrant Keyneston  DESIGNATION: Scheduled Monument (No.1002373) CONDITION: Extensive significant problems  PRINCIPAL VULNERABILITY: Arable ploughing TREND: Declining  OWNERTYPE: Other CONTACT: Principal Heritage at Risk Adviser	OWNER TYPE:	Other	CONTACT:	
Arable ploughing Other O	SITE NAME:	Roman villa on Little Barton Hill,Tarrant Hir	nton	
Other Contact: Principal Heritage at Risk Adviser 0117 975 0700  SITE NAME: Bowl barrow 350m south west of Buzbury Rings, Tarrant Keyneston  DESIGNATION: Scheduled Monument (No.1013789) CONDITION: Extensive significant problems  PRINCIPAL VULNERABILITY: Arable ploughing TREND: Declining  OWNER TYPE Other CONTACT: Principal Heritage at Risk Adviser 0117 975 0700  SITE NAME: Buzbury Rings, Tarrant Keyneston  DESIGNATION: Scheduled Monument (No.1002718) CONDITION: Extensive significant problems  PRINCIPAL VULNERABILITY: Arable ploughing TREND: Declining  OWNER TYPE Other CONTACT: Principal Heritage at Risk Adviser 0117 975 0700  SITE NAME: Roman enclosure on Keyneston Down, Tarrant Keyneston  DESIGNATION: Scheduled Monument (No.1002373) CONDITION: Extensive significant problems  PRINCIPAL VULNERABILITY: Arable ploughing TREND: Declining  DESIGNATION: Scheduled Monument (No.1002373) CONDITION: Extensive significant problems  PRINCIPAL VULNERABILITY: Arable ploughing TREND: Declining  OWNER TYPE Other CONTACT: Principal Heritage at Risk Adviser	DESIGNATION:	Scheduled Monument (No.1002424)	CONDITION:	Extensive significant problems
Bowl barrow 350m south west of Buzbury Rings, Tarrant Keyneston  DESIGNATION: Scheduled Monument (No.1013789) CONDITION: Extensive significant problems  PRINCIPAL VULNERABILITY: Arable ploughing TREND: Declining  OWNER TYPE: Other CONTACT: Principal Heritage at Risk Adviser  0117 975 0700  SITE NAME: Buzbury Rings, Tarrant Keyneston  DESIGNATION: Scheduled Monument (No.1002718) CONDITION: Extensive significant problems  PRINCIPAL VULNERABILITY: Arable ploughing TREND: Declining  OWNER TYPE: Other CONTACT: Principal Heritage at Risk Adviser  0117 975 0700  SITE NAME: Roman enclosure on Keyneston Down, Tarrant Keyneston  DESIGNATION: Scheduled Monument (No.1002373) CONDITION: Extensive significant problems  PRINCIPAL VULNERABILITY: Arable ploughing TREND: Declining  DESIGNATION: Scheduled Monument (No.1002373) CONDITION: Extensive significant problems  PRINCIPAL VULNERABILITY: Arable ploughing TREND: Declining  OWNER TYPE: Other CONTACT: Principal Heritage at Risk Adviser	PRINCIPAL VULNERABILITY:	Arable ploughing	TREND:	Declining
Scheduled Monument (No.1013789)  CONDITION: Extensive significant problems  PRINCIPAL VULNERABILITY: Arable ploughing  OWNERTYPE: Other  CONTACT: Principal Heritage at Risk Adviser 0117 975 0700  SITE NAME: Buzbury Rings, Tarrant Keyneston  DESIGNATION: Scheduled Monument (No.1002718)  CONDITION: Extensive significant problems  PRINCIPAL VULNERABILITY: Arable ploughing  OWNERTYPE: Other  CONTACT: Principal Heritage at Risk Adviser 0117 975 0700  SITE NAME: Roman enclosure on Keyneston Down, Tarrant Keyneston  DESIGNATION: Scheduled Monument (No.1002373)  CONDITION: Extensive significant problems 0117 975 0700  Extensive significant problems  PRINCIPAL VULNERABILITY: On CONDITION: Extensive significant problems  PRINCIPAL VULNERABILITY: Arable ploughing  TREND: Declining  OWNERTYPE: Other  CONTACT: Principal Heritage at Risk Adviser	OWNER TYPE:	Other	CONTACT:	
PRINCIPAL VULNERABILITY:  Arable ploughing Other	SITE NAME:	Bowl barrow 350m south west of Buzbury F	Rings, Tarrant Key	rneston
Other Contact: Principal Heritage at Risk Adviser 0117 975 0700  Buzbury Rings, Tarrant Keyneston  Designation: Scheduled Monument (No.1002718) Condition: Extensive significant problems  PRINCIPAL VULNERABILITY: Arable ploughing TREND: Declining  OWNER TYPE: Other Contact: Principal Heritage at Risk Adviser 0117 975 0700  Buzbury Rings, Tarrant Keyneston  Contact: Principal Heritage at Risk Adviser 0117 975 0700  Buzbury Rings, Tarrant Keyneston  Contact: Principal Heritage at Risk Adviser 0117 975 0700  Extensive significant problems  Principal Vulnerability: Arable ploughing TREND: Declining  Owner Type: Other Contact: Principal Heritage at Risk Adviser	DESIGNATION:	Scheduled Monument (No.1013789)	CONDITION:	Extensive significant problems
Buzbury Rings, Tarrant Keyneston  DESIGNATION: Scheduled Monument (No.1002718) CONDITION: Extensive significant problems  PRINCIPAL VULNERABILITY: Arable ploughing TREND: Declining  OWNER TYPE: Other CONTACT: Principal Heritage at Risk Adviser  0117 975 0700  SITE NAME: Roman enclosure on Keyneston Down, Tarrant Keyneston  DESIGNATION: Scheduled Monument (No.1002373) CONDITION: Extensive significant problems  PRINCIPAL VULNERABILITY: Arable ploughing TREND: Declining  OWNER TYPE: Other CONTACT: Principal Heritage at Risk Adviser	PRINCIPAL VULNERABILITY:	Arable ploughing	TREND:	9
DESIGNATION: Scheduled Monument (No.1002718) CONDITION: Extensive significant problems PRINCIPAL VULNERABILITY: Arable ploughing TREND: Declining OWNER TYPE: Other CONTACT: Principal Heritage at Risk Adviser 0117 975 0700  SITE NAME: Roman enclosure on Keyneston Down, Tarrant Keyneston  DESIGNATION: Scheduled Monument (No.1002373) CONDITION: Extensive significant problems PRINCIPAL VULNERABILITY: Arable ploughing TREND: Declining OWNER TYPE: Other CONTACT: Principal Heritage at Risk Adviser	OWNER TYPE:	Other	CONTACT:	
PRINCIPAL VULNERABILITY: Arable ploughing TREND: Declining OWNER TYPE: Other CONTACT: Principal Heritage at Risk Adviser 0117 975 0700  Roman enclosure on Keyneston Down, Tarrant Keyneston  DESIGNATION: Scheduled Monument (No.1002373) CONDITION: Extensive significant problems PRINCIPAL VULNERABILITY: Arable ploughing TREND: Declining OWNER TYPE: Other CONTACT: Principal Heritage at Risk Adviser	SITE NAME:	Buzbury Rings, Tarrant Keyneston		
Other Contact: Principal Heritage at Risk Adviser 0117 975 0700  SITE NAME: Roman enclosure on Keyneston Down, Tarrant Keyneston  DESIGNATION: Scheduled Monument (No.1002373) CONDITION: Extensive significant problems  PRINCIPAL VULNERABILITY: Arable ploughing TREND: Declining  OWNER TYPE: Other CONTACT: Principal Heritage at Risk Adviser	DESIGNATION:	Scheduled Monument (No.1002718)	CONDITION:	Extensive significant problems
Roman enclosure on Keyneston Down, Tarrant Keyneston  DESIGNATION: Scheduled Monument (No.1002373) CONDITION: Extensive significant problems  PRINCIPAL VULNERABILITY: Arable ploughing TREND: Declining  OWNER TYPE: Other CONTACT: Principal Heritage at Risk Adviser	PRINCIPAL VULNERABILITY:		TREND:	<u> </u>
DESIGNATION: Scheduled Monument (No.1002373) CONDITION: Extensive significant problems  PRINCIPAL VULNERABILITY: Arable ploughing TREND: Declining  Owner type: Other CONTACT: Principal Heritage at Risk Adviser	OWNER TYPE:	Other	CONTACT:	
PRINCIPAL VULNERABILITY: Arable ploughing trend: Declining  Owner type: Other contact: Principal Heritage at Risk Adviser	SITE NAME:	Roman enclosure on Keyneston Down, Tarra	ant Keyneston	
OWNERTYPE: Other contact: Principal Heritage at Risk Adviser	DESIGNATION:	Scheduled Monument (No.1002373)	CONDITION:	Extensive significant problems
· · · · ·	PRINCIPAL VULNERABILITY:		TREND:	9
	OWNER TYPE:	Other	CONTACT:	

- A Immediate risk of further rapid deterioration or loss of fabric; no solution agreed.

  B Immediate risk of further rapid deterioration or loss of fabric; solution agreed but not yet implemented.
- C Slow decay; no solution agreed.
- D Slow decay; solution agreed but not yet implemented.
- E Under repair or in fair to good repair, but no user identified; or under threat of vacancy with no obvious new user (applicable only to buildings capable of beneficial use).
- F Repair scheme in progress and (where applicable) end use or user identified; functionally redundant buildings with new use agreed but not yet implemented.

#### ABBREVIATIONS

SITE NAME:	Bowl barrow 600m south of Plantation Far	m,Tarrant Launce	ston
DESIGNATION:	Scheduled Monument (No.1015190)	CONDITION:	Generally unsatisfactory with major localised problems
PRINCIPAL VULNERABILITY:	Arable clipping	TREND:	Declining
OWNER TYPE:	Other	CONTACT:	Principal Heritage at Risk Adviser 0117 975 0700
SITE NAME:	Bowl barrow on The Cliff 680m east of Lui	ton Farm,Tarrant l	Rawston
DESIGNATION:	Scheduled Monument (No.1015187)	CONDITION:	Extensive significant problems
PRINCIPAL VULNERABILITY:	Arable ploughing	TREND:	Declining
OWNER TYPE:	Other	CONTACT:	Principal Heritage at Risk Adviser 0117 975 0700
SITE NAME:	Bowl barrow on The Cliff 680m NNW of S	Smith's Cottages,T	arrant Rawston
DESIGNATION:	Scheduled Monument (No.1015186)	CONDITION:	Extensive significant problems
PRINCIPAL VULNERABILITY:	Arable ploughing	TREND:	Declining
OWNER TYPE:	Other	CONTACT:	Principal Heritage at Risk Adviser 0117 975 0700
SITE NAME:	Long barrow and two bowl barrows I40m	north west of Do	rmy House,Tarrant Rawston
DESIGNATION:	Scheduled Monument (No.1014572)	CONDITION:	Generally unsatisfactory with major localised problems
PRINCIPAL VULNERABILITY:	Scrub/tree growth	TREND:	Declining
OWNER TYPE:	Other	CONTACT:	Principal Heritage at Risk Adviser 0117 975 0700
SITE NAME:	Bowl barrow 850m ESE of Hill Farm,Tarrar	nt Rushton	
DESIGNATION:	Scheduled Monument (No.1015182)	CONDITION:	Generally unsatisfactory with major localised problems
PRINCIPAL VULNERABILITY:	Extensive animal burrowing	TREND:	Declining
OWNER TYPE:	Private	CONTACT:	Principal Heritage at Risk Adviser 0117 975 0700
SITE NAME:	Bowl barrow I50m north east of Dunbury,	Winterborne Hou	ighton
DESIGNATION:	Scheduled Monument (No.1014758)	CONDITION:	Generally unsatisfactory with major localised problems
PRINCIPAL VULNERABILITY:	Scrub/tree growth	TREND:	Declining
OWNER TYPE:	Other	CONTACT:	Principal Heritage at Risk Adviser 0117 975 0700
SITE NAME:	Bowl barrow 800m north west of North Barn Farm on Houghton North Down, Winterborne Houghto		
DESIGNATION:	Scheduled Monument (No.1013748)	CONDITION:	Generally unsatisfactory
			with major localised problems
PRINCIPAL VULNERABILITY:	Arable clipping	TREND:	Declining
OWNER TYPE:	Other	CONTACT:	Principal Heritage at Risk Adviser 0117 975 0700

- A Immediate risk of further rapid deterioration or loss of fabric; no solution agreed.

  B Immediate risk of further rapid deterioration or loss of fabric; solution agreed but not yet implemented.
- C Slow decay; no solution agreed.
- D Slow decay; solution agreed but not yet implemented.
- E Under repair or in fair to good repair, but no user identified; or under threat of vacancy with no obvious new user (applicable only to buildings capable of beneficial use).
- F Repair scheme in progress and (where applicable) end use or user identified; functionally redundant buildings with new use agreed but not yet implemented.

SITE NAME:	Bowl barrow 500m south of West Down Ba	arn,Winterborne	Kingston
DESIGNATION:	Scheduled Monument (No.1020986)	CONDITION:	Generally satisfactory
			but with significant localised problems
PRINCIPAL VULNERABILITY:	Arable ploughing	TREND:	Declining
OWNER TYPE:	Private	CONTACT:	Principal Heritage at Risk Adviser 0117 975 0700
SITE NAME:	Bowl barrow 900m north west of Pond Do	wn Buildings,Win	nterborne Stickland
DESIGNATION:	Scheduled Monument (No.1013749)	CONDITION:	Generally unsatisfactory with major localised problems
PRINCIPAL VULNERABILITY:	Arable clipping	TREND:	Declining
OWNER TYPE:	Other	CONTACT:	Principal Heritage at Risk Adviser 0117 975 0700
SITE NAME:	Rowbarrow, 500m north west of Hedge End	d Farm,Winterbo	rne Stickland
DESIGNATION:	Scheduled Monument (No.1013747)	CONDITION:	Generally unsatisfactory
	A II P		with major localised problems
PRINCIPAL VULNERABILITY:	Arable clipping	TREND:	Declining
OWNER TYPE:	Other	CONTACT:	Principal Heritage at Risk Adviser 0117 975 0700
SITE NAME:	Bowl barrow 120m south of the southern extent of Horse Close Plantation, Winterborne Whitechur		
DESIGNATION:	Scheduled Monument (No.1015387)	CONDITION:	Generally unsatisfactory with major localised problems
PRINCIPAL VULNERABILITY:	Arable clipping	TREND:	Declining
OWNER TYPE:	Private	CONTACT:	Principal Heritage at Risk Adviser 0117 975 0700
SITE NAME:	Bowl barrow 25m south of Whitechurch H	ill Barn,Winterbo	orne Whitechurch
DESIGNATION:	Scheduled Monument (No.1013788)	CONDITION:	Extensive significant problems
PRINCIPAL VULNERABILITY:	Arable ploughing	TREND:	Declining
OWNER TYPE:	Other	CONTACT:	Principal Heritage at Risk Adviser 0117 975 0700
SITE NAME:	Milling House, West Farm, Winterborne Whitechurch		
DESIGNATION:	Scheduled Monument (No.1002396)	CONDITION:	Generally unsatisfactory
			with major localised problems
PRINCIPAL VULNERABILITY:	Deterioration - in need of management	TREND:	Declining
OWNER TYPE:	Private	CONTACT:	Principal Heritage at Risk Adviser 0117 975 0700
	Bowl barrow 550m north west of Bulbarrow Farm, Woolland		
SITE NAME:			
	Scheduled Monument (No.1013786)	CONDITION:	Extensive significant problems
SITE NAME:  DESIGNATION:  PRINCIPAL VULNERABILITY:	Scheduled Monument (No.1013786) Arable ploughing	CONDITION: TREND:	Extensive significant problems  Declining

- A Immediate risk of further rapid deterioration or loss of fabric; no solution agreed.

  B Immediate risk of further rapid deterioration or loss of fabric; solution agreed but not yet implemented.
- C Slow decay; no solution agreed.
- D Slow decay; solution agreed but not yet implemented.
- E Under repair or in fair to good repair, but no user identified; or under threat of vacancy with no obvious new user (applicable only to buildings capable of beneficial use).
- F Repair scheme in progress and (where applicable) end use or user identified; functionally redundant buildings with new use agreed but not yet implemented.

SITE NAME:	Bul Barrow, 750m east of Rawlsbury Camp	,Woolland	
DESIGNATION:	Scheduled Monument (No.1013787)	CONDITION:	Generally unsatisfactory with major localised problems
PRINCIPAL VULNERABILITY:	Scrub/tree growth	TREND:	Declining
OWNER TYPE:	Other	CONTACT:	Principal Heritage at Risk Adviser
			0117 975 0700
SITE NAME:	Blandford Forum		
DESIGNATION:	Conservation Area	CONDITION:	Very bad
VULNERABILITY:	Medium	TREND:	Deteriorating
CONTACT:	Kevin Morris (LPA) 01258 484 276	NEW ENTRY?:	No
SITE NAME:	Gillingham		
DESIGNATION:	Conservation Area	CONDITION:	Very bad
VULNERABILITY:	Medium	TREND:	Deteriorating
CONTACT:	Kevin Morris (LPA) 01258 484 276	NEW ENTRY?:	No
SITE NAME:	Milton Abbas		
DESIGNATION:	Conservation Area	CONDITION:	Poor
VULNERABILITY:	Low	TREND:	Deteriorating
CONTACT:	Kevin Morris (LPA) 01258 484 276	NEW ENTRY?:	No

#### **PURBECK**



North Lodges, SITE NAME: Lulworth Castle,

Coombe Keynes DESIGNATION: Listed Building Grade II\*, SM Poor

OCCUPANCY: Vacant C (C) PRIORITY:

CONDITION:

OWNERTYPE: Private

Gate lodges and gateway to Lulworth Castle, 1785. Repairs have been undertaken by the estate, but a longer term plan for the buildings needs to be conceived.

Contact: Principal Heritage at Risk Adviser 0117 975 0700

SITE NAME:	Bowl barrow in Throop Clump, 450m west	Bowl barrow in Throop Clump, 450m west of Heatherdown, Affpuddle			
DESIGNATION:	Scheduled Monument (No.1020734)	CONDITION:	Generally unsatisfactory		
			with major localised problems		
PRINCIPAL VULNERABILITY:	Scrub/tree growth	TREND:	Declining		
OWNER TYPE:	Government or Agency	CONTACT:	Principal Heritage at Risk Adviser		
			0117 975 0700		
SITE NAME:	The Double Barrow, a bowl barrow in Kite Hill Plantation 250m south east of Roger's Hill Cottages, Affpuddle				
DESIGNATION:	Scheduled Monument (No.1015900)	CONDITION:	Generally unsatisfactory		
			with major localised problems		
PRINCIPAL VULNERABILITY:	Forestry	TREND:	Declining		
OWNER TYPE:	Private	CONTACT:	Principal Heritage at Risk Adviser		
			0117 975 0700		
SITE NAME:	Bowl barrow on Worgret Heath, 320m noi	th west of High To	or, Arne		
DESIGNATION:	Scheduled Monument (No.1018190)	CONDITION:	Extensive significant problems		
PRINCIPAL VULNERABILITY:	Extensive animal burrowing	TREND:	Declining		
OWNER TYPE:	Private	CONTACT:	Principal Heritage at Risk Adviser		

#### PRIORITY (FOR BUILDINGS)

- A Immediate risk of further rapid deterioration or loss of fabric; no solution agreed.

   B Immediate risk of further rapid deterioration or loss of fabric; solution agreed but not yet implemented.
- C Slow decay; no solution agreed.
- D Slow decay; solution agreed but not yet implemented.
- E Under repair or in fair to good repair, but no user identified; or under threat of vacancy with no obvious new user (applicable only to buildings capable of beneficial use).
- F Repair scheme in progress and (where applicable) end use or user identified; functionally redundant buildings with new use agreed but not yet implemented.

NOTE: 2011 priority categories are given in brackets.

0117 975 0700

#### **ABBREVIATIONS**

CA LB LPA NP RPG SM UA WHS Conservation Area
Listed Building
Local Planning Authority
National Park
Registered Park and Garden
Scheduled Monument
Unitary Authority
World Heritage Site

SITE NAME:	Bell barrow on Blackhill Clump 470m north	Bell barrow on Blackhill Clump 470m north of Mintern's Ferry, Bere Regis			
DESIGNATION:	Scheduled Monument (No.1015899)	CONDITION:	Generally unsatisfactory with major localised problems		
PRINCIPAL VULNERABILITY:	Forestry	TREND:	Declining		
DWNER TYPE:	Private	CONTACT:	Principal Heritage at Risk Adviser 0117 975 0700		
SITE NAME:	Bowl barrow 190m north west of Bere Do	wn Farm, Bere Re	gis		
DESIGNATION:	Scheduled Monument (No.1015376)	CONDITION:	Extensive significant problems		
PRINCIPAL VULNERABILITY:	Arable ploughing	TREND:	Declining		
OWNER TYPE:	Private	CONTACT:	Principal Heritage at Risk Adviser 0117 975 0700		
SITE NAME:	Bowl barrow 515m south of the southern e	extent of Horse C	lose Plantation, Bere Regis		
DESIGNATION:	Scheduled Monument (No.1015386)	CONDITION:	Extensive significant problems		
PRINCIPAL VULNERABILITY:	Arable ploughing	TREND:	Declining		
OWNER TYPE:	Private	CONTACT:	Principal Heritage at Risk Adviser 0117 975 0700		
SITE NAME:	Bowl barrow 590m north east of Bere Do	wn Farm, Bere Reg	gis		
DESIGNATION:	Scheduled Monument (No.1015378)	CONDITION:	Extensive significant problems		
PRINCIPAL VULNERABILITY:	Arable ploughing	TREND:	Declining Declining		
OWNER TYPE:	Private	CONTACT:	Principal Heritage at Risk Adviser 0117 975 0700		
SITE NAME:	Bowl barrow 610m east of Bere Heath Fari	n, Bere Regis			
DESIGNATION:	Scheduled Monument (No.1015365)	CONDITION:	Generally unsatisfactory with major localised problems		
PRINCIPAL VULNERABILITY:	Extensive animal burrowing	TREND:	Declining		
OWNER TYPE:	Government or Agency	CONTACT:	Principal Heritage at Risk Adviser 0117 975 0700		
SITE NAME:	Bowl barrow 790m north east of Hayward	s Farm, Bere Regis	3		
DESIGNATION:	Scheduled Monument (No.1015330)	CONDITION:	Extensive significant problems		
PRINCIPAL VULNERABILITY:	Arable ploughing	TREND:	Declining		
OWNER TYPE:	Other	CONTACT:	Principal Heritage at Risk Adviser 0117 975 0700		
SITE NAME:	Bowl barrow on Warren Heath, 350m sout	h west of Warren	House, Bere Regis		
DESIGN LATION I	Scheduled Monument (No.1019367)	CONDITION:	Extensive significant problems		
JESIGNATION:	Arable ploughing	TREND:	Unknown		
	1 11 apric prougning				
PRINCIPAL VULNERABILITY:	Private	CONTACT:			
PRINCIPAL VULNERABILITY:		CONTACT:	Principal Heritage at Risk Adviser 0117 975 0700		
PRINCIPAL VULNERABILITY: OWNER TYPE:					
DESIGNATION: PRINCIPAL VULNERABILITY: OWNER TYPE:  SITE NAME: DESIGNATION:	Private		Principal Heritage at Risk Adviser 0117 975 0700  Generally unsatisfactory with major localised problems		
PRINCIPAL VULNERABILITY:  OWNER TYPE:  SITE NAME:	Private  Four bowl barrows 240m east of Oak Cot	tage, Bere Regis	0117 975 0700  Generally unsatisfactory		

- A Immediate risk of further rapid deterioration or loss of fabric; no solution agreed.

  B Immediate risk of further rapid deterioration or loss of fabric; solution agreed but not yet implemented.
- C Slow decay; no solution agreed.
- D Slow decay; solution agreed but not yet implemented.
- E Under repair or in fair to good repair, but no user identified; or under threat of vacancy with no obvious new user (applicable only to buildings capable of beneficial use).
- F Repair scheme in progress and (where applicable) end use or user identified; functionally redundant buildings with new use agreed but not yet implemented.

# ABBREVIATIONS

SITE NAME:	Four bowl barrows 600m east and 650m n	orth east of Hayw	ards Farm, Bere Regis
DESIGNATION:	Scheduled Monument (No.1015331)	CONDITION:	Extensive significant problems
PRINCIPAL VULNERABILITY:	Arable ploughing	TREND:	Declining
OWNER TYPE:	Other	CONTACT:	Principal Heritage at Risk Adviser 0117 975 0700
SITE NAME:	Group of six bowl barrows, forming a rour	nd barrow cemete	ry on Black Hill, Bere Regis
DESIGNATION:	Scheduled Monument (No.1015897)	CONDITION:	Generally unsatisfactory with major localised problems
PRINCIPAL VULNERABILITY:	Plant growth	TREND:	Declining
OWNER TYPE:	Private	CONTACT:	Principal Heritage at Risk Adviser 0117 975 0700
SITE NAME:	Long barrow on Bere Down, II00m north	east of Roke Barn,	Bere Regis
DESIGNATION:	Scheduled Monument (No.1015329)	CONDITION:	Extensive significant problems
PRINCIPAL VULNERABILITY:	Arable ploughing	TREND:	Declining
OWNER TYPE:	Private	CONTACT:	Principal Heritage at Risk Adviser
SITE NAME:	The End Barrow, a bowl barrow 320m sou	th west of White	House, Bere Regis
DESIGNATION:	Scheduled Monument (No.1017462)	CONDITION:	Generally unsatisfactory with major localised problems
PRINCIPAL VULNERABILITY:	Arable clipping	TREND:	Declining
OWNER TYPE:	Private	CONTACT:	Principal Heritage at Risk Adviser
			0117 975 0700
SITE NAME:	Three bowl barrows 230m south west of H	Haywards Farm, Be	
	Three bowl barrows 230m south west of H Scheduled Monument (No.1015333)	Haywards Farm, Be	
SITE NAME:  DESIGNATION: PRINCIPAL VULNERABILITY:		•	ere Regis  Extensive significant problems  Declining
DESIGNATION:	Scheduled Monument (No.1015333)	CONDITION:	ere Regis  Extensive significant problems  Declining
DESIGNATION: PRINCIPAL VULNERABILITY:	Scheduled Monument (No.1015333)  Arable ploughing	CONDITION: TREND: CONTACT:	Extensive significant problems Declining Principal Heritage at Risk Adviser 0117 975 0700
DESIGNATION: PRINCIPAL VULNERABILITY: OWNER TYPE:	Scheduled Monument (No.1015333) Arable ploughing Private	CONDITION: TREND: CONTACT:	Extensive significant problems Declining Principal Heritage at Risk Adviser 0117 975 0700
DESIGNATION: PRINCIPAL VULNERABILITY: OWNER TYPE:  SITE NAME: DESIGNATION:	Scheduled Monument (No.1015333) Arable ploughing Private  Three bowl barrows 650m south west of E	condition:  TREND:  CONTACT:  Bere Down Farm,	Extensive significant problems Declining Principal Heritage at Risk Adviser 0117 975 0700  Bere Regis
DESIGNATION: PRINCIPAL VULNERABILITY: OWNER TYPE: SITE NAME:	Scheduled Monument (No.1015333)  Arable ploughing Private  Three bowl barrows 650m south west of E Scheduled Monument (No.1018193)	CONDITION: TREND: CONTACT:  Bere Down Farm,  CONDITION:	Extensive significant problems Declining Principal Heritage at Risk Adviser 0117 975 0700  Bere Regis Extensive significant problems Declining
DESIGNATION: PRINCIPAL VULNERABILITY: OWNER TYPE:  SITE NAME: DESIGNATION: PRINCIPAL VULNERABILITY:	Scheduled Monument (No.1015333) Arable ploughing Private  Three bowl barrows 650m south west of E Scheduled Monument (No.1018193) Arable ploughing	CONDITION: TREND: CONTACT:  Bere Down Farm,  CONDITION: TREND: CONTACT:	Extensive significant problems Declining Principal Heritage at Risk Adviser 0117 975 0700  Bere Regis Extensive significant problems Declining Principal Heritage at Risk Adviser 0117 975 0700
DESIGNATION: PRINCIPAL VULNERABILITY: OWNER TYPE:  SITE NAME: DESIGNATION: PRINCIPAL VULNERABILITY: OWNER TYPE:	Scheduled Monument (No.1015333) Arable ploughing Private  Three bowl barrows 650m south west of E Scheduled Monument (No.1018193) Arable ploughing Private	CONDITION: TREND: CONTACT:  Bere Down Farm,  CONDITION: TREND: CONTACT:	Extensive significant problems Declining Principal Heritage at Risk Adviser 0117 975 0700  Bere Regis Extensive significant problems Declining Principal Heritage at Risk Adviser 0117 975 0700
DESIGNATION: PRINCIPAL VULNERABILITY: OWNER TYPE:  SITE NAME: DESIGNATION: PRINCIPAL VULNERABILITY: OWNER TYPE:  SITE NAME: DESIGNATION:	Scheduled Monument (No.1015333) Arable ploughing Private  Three bowl barrows 650m south west of E Scheduled Monument (No.1018193) Arable ploughing Private  Two bell barrows and a bowl barrow, 200m	CONDITION: TREND: CONTACT:  Bere Down Farm, CONDITION: TREND: CONTACT:	Extensive significant problems Declining Principal Heritage at Risk Adviser 0117 975 0700  Bere Regis Extensive significant problems Declining Principal Heritage at Risk Adviser 0117 975 0700  ywards Farm, Bere Regis
DESIGNATION: PRINCIPAL VULNERABILITY: OWNER TYPE:  SITE NAME: DESIGNATION: PRINCIPAL VULNERABILITY: OWNER TYPE:  SITE NAME: DESIGNATION: PRINCIPAL VULNERABILITY:	Scheduled Monument (No.1015333) Arable ploughing Private  Three bowl barrows 650m south west of E Scheduled Monument (No.1018193) Arable ploughing Private  Two bell barrows and a bowl barrow, 200m Scheduled Monument (No.1015332)	CONDITION: TREND: CONTACT:  Bere Down Farm, CONDITION: TREND: CONTACT:	Extensive significant problems Declining Principal Heritage at Risk Adviser 0117 975 0700  Bere Regis Extensive significant problems Declining Principal Heritage at Risk Adviser 0117 975 0700  ywards Farm, Bere Regis Extensive significant problems
DESIGNATION: PRINCIPAL VULNERABILITY: OWNER TYPE:  SITE NAME: DESIGNATION: PRINCIPAL VULNERABILITY: OWNER TYPE:  SITE NAME: DESIGNATION: PRINCIPAL VULNERABILITY:	Scheduled Monument (No.1015333) Arable ploughing Private  Three bowl barrows 650m south west of E Scheduled Monument (No.1018193) Arable ploughing Private  Two bell barrows and a bowl barrow, 200m Scheduled Monument (No.1015332) Arable ploughing	CONDITION: TREND: CONTACT:  Bere Down Farm, CONDITION: TREND: CONTACT:  n north east of Ha CONDITION: TREND:	Extensive significant problems Declining Principal Heritage at Risk Adviser 0117 975 0700  Bere Regis Extensive significant problems Declining Principal Heritage at Risk Adviser 0117 975 0700  ywards Farm, Bere Regis Extensive significant problems Declining
DESIGNATION: PRINCIPAL VULNERABILITY: OWNER TYPE:  SITE NAME: DESIGNATION: PRINCIPAL VULNERABILITY: OWNER TYPE:	Scheduled Monument (No.1015333) Arable ploughing Private  Three bowl barrows 650m south west of E Scheduled Monument (No.1018193) Arable ploughing Private  Two bell barrows and a bowl barrow, 200m Scheduled Monument (No.1015332) Arable ploughing	CONDITION: TREND: CONTACT:  Bere Down Farm, CONDITION: TREND: CONTACT:  n north east of Ha CONDITION: TREND: CONTACT:	Extensive significant problems Declining Principal Heritage at Risk Adviser 0117 975 0700  Bere Regis Extensive significant problems Declining Principal Heritage at Risk Adviser 0117 975 0700  ywards Farm, Bere Regis Extensive significant problems Declining Principal Heritage at Risk Adviser 0117 975 0700
DESIGNATION: PRINCIPAL VULNERABILITY: OWNER TYPE:  SITE NAME: DESIGNATION: PRINCIPAL VULNERABILITY: OWNER TYPE:  SITE NAME: DESIGNATION: PRINCIPAL VULNERABILITY: OWNER TYPE:	Scheduled Monument (No.1015333) Arable ploughing Private  Three bowl barrows 650m south west of E Scheduled Monument (No.1018193) Arable ploughing Private  Two bell barrows and a bowl barrow, 200m Scheduled Monument (No.1015332) Arable ploughing Other	CONDITION: TREND: CONTACT:  Bere Down Farm, CONDITION: TREND: CONTACT:  n north east of Ha CONDITION: TREND: CONTACT:	Extensive significant problems Declining Principal Heritage at Risk Adviser 0117 975 0700  Bere Regis Extensive significant problems Declining Principal Heritage at Risk Adviser 0117 975 0700  ywards Farm, Bere Regis Extensive significant problems Declining Principal Heritage at Risk Adviser 0117 975 0700
DESIGNATION: PRINCIPAL VULNERABILITY: OWNER TYPE:  SITE NAME: DESIGNATION: PRINCIPAL VULNERABILITY: OWNER TYPE:  SITE NAME: DESIGNATION: PRINCIPAL VULNERABILITY: OWNER TYPE:  SITE NAME: SITE NAME:	Scheduled Monument (No.1015333) Arable ploughing Private  Three bowl barrows 650m south west of E Scheduled Monument (No.1018193) Arable ploughing Private  Two bell barrows and a bowl barrow, 200m Scheduled Monument (No.1015332) Arable ploughing Other  Two bowl barrows both 350m north east of	CONDITION: TREND: CONTACT:  Bere Down Farm, CONDITION: TREND: CONTACT:  n north east of Ha CONDITION: TREND: CONTACT:	Extensive significant problems Declining Principal Heritage at Risk Adviser 0117 975 0700  Bere Regis Extensive significant problems Declining Principal Heritage at Risk Adviser 0117 975 0700  ywards Farm, Bere Regis Extensive significant problems Declining Principal Heritage at Risk Adviser 0117 975 0700  Barn, Bere Regis Generally unsatisfactory

- A Immediate risk of further rapid deterioration or loss of fabric; no solution agreed.

  B Immediate risk of further rapid deterioration or loss of fabric; solution agreed but not yet implemented.
- C Slow decay; no solution agreed.
- D Slow decay; solution agreed but not yet implemented.
- E Under repair or in fair to good repair, but no user identified; or under threat of vacancy with no obvious new user (applicable only to buildings capable of beneficial use).
- F Repair scheme in progress and (where applicable) end use or user identified; functionally redundant buildings with new use agreed but not yet implemented.

SITE NAME:	Two bowl barrows on South Heath, 900m SSE of The Bungalow, Bere Regis				
DESIGNATION:	Scheduled Monument (No.1017694)	CONDITION:	Generally unsatisfactory with major localised problems		
PRINCIPAL VULNERABILITY:	Scrub/tree growth	TREND:	Declining		
OWNER TYPE:	Private	CONTACT:	Principal Heritage at Risk Adviser 0117 975 0700		
SITE NAME:	Bowl barrow 800m NNW of West Morder	n Farm, Bloxworth			
DESIGNATION:	Scheduled Monument (No.1015367)	CONDITION:	Extensive significant problems		
PRINCIPAL VULNERABILITY:	Arable ploughing	TREND:	Declining		
)WNER TYPE:	Private	CONTACT:	Principal Heritage at Risk Adviser 0117 975 0700		
SITE NAME:	Bowl barrow on Bloxworth Down, 740m s	outh of Marsh Far	m, Bloxworth		
DESIGNATION:	Scheduled Monument (No.1017626)	CONDITION:	Extensive significant problems		
PRINCIPAL VULNERABILITY:	Arable ploughing	TREND:	Declining		
OWNER TYPE:	Private	CONTACT:	Principal Heritage at Risk Adviser 0117 975 0700		
SITE NAME:	Round barrow cemetery on Bloxworth Do	own, Bloxworth			
DESIGNATION:	Scheduled Monument (No.1017624)	CONDITION:	Extensive significant problems		
PRINCIPAL VULNERABILITY:	Arable ploughing	TREND:	Declining		
DWNER TYPE:	Other	CONTACT:	Principal Heritage at Risk Adviser 0117 975 0700		
SITE NAME:	Three bowl barrows on Bloxworth Down,	800m west of Bot	any Bay Barn, Bloxworth		
DESIGNATION:	Scheduled Monument (No.1017625)	CONDITION:	Extensive significant problems		
PRINCIPAL VULNERABILITY:	Arable ploughing	TREND:	Declining		
OWNER TYPE:	Other	CONTACT:	Principal Heritage at Risk Adviser 0117 975 0700		
SITE NAME:	Bowl barrow 200m south east of Hill Barn:	one of a group of	f three barrows, Chaldon Herring		
DESIGNATION:	Scheduled Monument (No.1008178)	CONDITION:	Extensive significant problems		
	Arable ploughing	TREND:	Declining		
PRINCIPAL VULNERABILITY:	Alable plougring	TINLIND.			
	Private	CONTACT:	Principal Heritage at Risk Adviser 0117 975 0700		
PRINCIPAL VULNERABILITY:  OWNER TYPE:  SITE NAME:		CONTACT:	0117 975 0700		
OWNER TYPE: ITE NAME:	Private  Bowl barrow 470m south east of Down Ba	CONTACT:	0117 975 0700		
OWNER TYPE:  SITE NAME:  DESIGNATION:	Private  Bowl barrow 470m south east of Down Ba Chaldon Herring	contact:	0117 975 0700 ne Chaldon Down barrow group,		
OWNER TYPE:	Bowl barrow 470m south east of Down Ba Chaldon Herring Scheduled Monument (No.1008146)	contact:  urn: an outlier of the	0117 975 0700  ne Chaldon Down barrow group,  Extensive significant problems		
OWNER TYPE:  SITE NAME:  DESIGNATION:  PRINCIPAL VULNERABILITY:  OWNER TYPE:	Bowl barrow 470m south east of Down Ba Chaldon Herring Scheduled Monument (No.1008146) Arable ploughing	CONTACT:  urn: an outlier of the condition:  TREND:  CONTACT:	0117 975 0700  ne Chaldon Down barrow group,  Extensive significant problems Declining Principal Heritage at Risk Adviser 0117 975 0700		
OWNER TYPE:  SITE NAME:  DESIGNATION:  PRINCIPAL VULNERABILITY:	Bowl barrow 470m south east of Down Ba Chaldon Herring Scheduled Monument (No.1008146) Arable ploughing Private  Bowl barrow 550m south of Chaldon Dow	CONTACT:  urn: an outlier of the condition:  TREND:  CONTACT:	0117 975 0700  ne Chaldon Down barrow group,  Extensive significant problems Declining Principal Heritage at Risk Adviser 0117 975 0700		
OWNER TYPE:  SITE NAME:  DESIGNATION:  PRINCIPAL VULNERABILITY:  OWNER TYPE:  SITE NAME:	Bowl barrow 470m south east of Down Ba Chaldon Herring Scheduled Monument (No.1008146) Arable ploughing Private  Bowl barrow 550m south of Chaldon Dow Chaldon Herring	CONTACT:  arn: an outlier of the condition:	0117 975 0700  ne Chaldon Down barrow group,  Extensive significant problems Declining Principal Heritage at Risk Adviser 0117 975 0700  f the Chaldon Down round barrow of Generally unsatisfactory		

- A Immediate risk of further rapid deterioration or loss of fabric; no solution agreed.

  B Immediate risk of further rapid deterioration or loss of fabric; solution agreed but not yet implemented.
- C Slow decay; no solution agreed.
- D Slow decay; solution agreed but not yet implemented.
- E Under repair or in fair to good repair, but no user identified; or under threat of vacancy with no obvious new user (applicable only to buildings capable of beneficial use).
- F Repair scheme in progress and (where applicable) end use or user identified; functionally redundant buildings with new use agreed but not yet implemented.

SITE NAME:	Bowl barrow 650m south of Chaldon Dow Chaldon Herring	n Buildings: part o	of the Chaldon Down round barrow cemete	
DESIGNATION:	Scheduled Monument (No.1008523)	CONDITION:	Generally unsatisfactory with major localised problems	
PRINCIPAL VULNERABILITY:	Arable ploughing	TREND:	Declining	
DWNER TYPE:	Private	CONTACT:	Principal Heritage at Risk Adviser 0117 975 0700	
ITE NAME:	Bowl barrow 660m south of Chaldon Dow Chaldon Herring	n Buildings: part o	f the Chaldon Down round barrow cemeto	
DESIGNATION:	Scheduled Monument (No.1008521)	CONDITION:	Generally unsatisfactory with major localised problems	
RINCIPAL VULNERABILITY:	Arable ploughing	TREND:	Declining	
OWNER TYPE:	Private	CONTACT:	Principal Heritage at Risk Adviser 0117 975 0700	
ITE NAME:	The Round Pound, an enclosure on Chaldo	n Down, Chaldon	Herring	
DESIGNATION:	Scheduled Monument (No.1018436)	CONDITION:	Generally unsatisfactory with major localised problems	
PRINCIPAL VULNERABILITY:	Arable clipping	TREND:	Declining	
OWNER TYPE:	Private	CONTACT:	Principal Heritage at Risk Adviser 0117 975 0700	
SITE NAME:	Two bowl barrows 200m south east of Hill	Barn: two of a gro	oup of three barrows, Chaldon Herring	
DESIGNATION:	Scheduled Monument (No.1008162)	CONDITION:	Extensive significant problems	
RINCIPAL VULNERABILITY:	Arable ploughing	TREND:	Declining	
)WNER TYPE:	Private	CONTACT:	Principal Heritage at Risk Adviser 0117 975 0700	
SITE NAME:	Wardstone Barrow: a bowl barrow on the Dorset coastal ridge 300m south of Chideock Farm, Chaldon Herring			
DESIGNATION:	Scheduled Monument (No.1008676)	CONDITION:	Generally unsatisfactory with major localised problems	
PRINCIPAL VULNERABILITY:	Arable clipping	TREND:	Declining	
2) A A JED 73 /05	Private		Principal Heritage at Risk Adviser	
OWNER I YPE:	Tirrace	CONTACT:	0117 975 0700	
	Bowl barrow on Creech Barrow hill, Churc			
ITE NAME:				
ITE NAME: DESIGNATION:	Bowl barrow on Creech Barrow hill, Churc	h Knowle	0117 975 0700  Generally unsatisfactory	
SITE NAME:  DESIGNATION:  PRINCIPAL VULNERABILITY:	Bowl barrow on Creech Barrow hill, Churc Scheduled Monument (No.1014830)	ch Knowle	Generally unsatisfactory with major localised problems	
DWNER TYPE:  SITE NAME:  DESIGNATION:  PRINCIPAL VULNERABILITY:  DWNER TYPE:  SITE NAME:	Bowl barrow on Creech Barrow hill, Churc Scheduled Monument (No.1014830) Plant growth	ch Knowle  CONDITION:  TREND:  CONTACT:	Generally unsatisfactory with major localised problems Declining Principal Heritage at Risk Adviser 0117 975 0700	
ITE NAME: DESIGNATION: PRINCIPAL VULNERABILITY: DWNER TYPE: ITE NAME:	Bowl barrow on Creech Barrow hill, Church Scheduled Monument (No.1014830)  Plant growth Private  The Rings: a ringwork and bailey and a Civi	condition:  TREND:  CONTACT:  I War battery 400	Generally unsatisfactory with major localised problems Declining Principal Heritage at Risk Adviser 0117 975 0700  m south west of Corfe Castle, Corfe Castle	
DESIGNATION: PRINCIPAL VULNERABILITY: DWNER TYPE:	Bowl barrow on Creech Barrow hill, Church Scheduled Monument (No.1014830)  Plant growth Private  The Rings: a ringwork and bailey and a Civil Scheduled Monument (No.1011479)	ch Knowle  CONDITION:  TREND:  CONTACT:	Generally unsatisfactory with major localised problems Declining Principal Heritage at Risk Adviser 0117 975 0700  m south west of Corfe Castle, Corfe Castle Extensive significant problems	
ITE NAME: DESIGNATION: RINCIPAL VULNERABILITY: DWNER TYPE: ITE NAME: DESIGNATION:	Bowl barrow on Creech Barrow hill, Church Scheduled Monument (No.1014830)  Plant growth Private  The Rings: a ringwork and bailey and a Civi	ch Knowle  CONDITION:  TREND: CONTACT:  I War battery 400  CONDITION:	Generally unsatisfactory with major localised problems Declining Principal Heritage at Risk Adviser 0117 975 0700  m south west of Corfe Castle, Corfe Castle	

- A Immediate risk of further rapid deterioration or loss of fabric; no solution agreed.

  B Immediate risk of further rapid deterioration or loss of fabric; solution agreed but not yet implemented.
- C Slow decay; no solution agreed.
- D Slow decay; solution agreed but not yet implemented.
- E Under repair or in fair to good repair, but no user identified; or under threat of vacancy with no obvious new user (applicable only to buildings capable of beneficial use).
- F Repair scheme in progress and (where applicable) end use or user identified; functionally redundant buildings with new use agreed but not yet implemented.

SITE NAME:	Three bowl barrows in Holme Lane Planta	tion, 200m south v	west of Squirrel's Cottages, East Holr	
DESIGNATION:	Scheduled Monument (No.1016728)	CONDITION:	Generally unsatisfactory	
			with major localised problems	
PRINCIPAL VULNERABILITY:	Plant growth	TREND:	Declining	
OWNER TYPE:	Private	CONTACT:	Principal Heritage at Risk Adviser	
			0117 975 0700	
TE NAME:	Flower's Barrow: a small multivallate hillfor	t and associated o	utwork on Rings Hill, East Lulworth	
DESIGNATION:	Scheduled Monument (No.1008141)	CONDITION:	Extensive significant problems	
RINCIPAL VULNERABILITY:	Coastal erosion	TREND:	Declining	
OWNER TYPE:	Other	CONTACT:	Principal Heritage at Risk Adviser 0117 975 0700	
SITE NAME:	Two barrows known as 'Water Barrows' 6: part of a round barrow cemetery to the so			
DESIGNATION:	Scheduled Monument (No.1008144)	CONDITION:	Extensive significant problems	
PRINCIPAL VULNERABILITY:	Extensive animal burrowing	TREND:	Declining	
DWNER TYPE:	Government or Agency	CONTACT:	Principal Heritage at Risk Adviser	
	0 /		0117 975 0700	
SITE NAME:	Bowl barrow 60m north east of Hethfelton Farm, East Stoke			
DESIGNATION:	Scheduled Monument (No.1018192)	CONDITION:	Generally unsatisfactory	
	,		with major localised problems	
PRINCIPAL VULNERABILITY:	Scrub/tree growth	TREND:	Declining	
OWNER TYPE:	Private	CONTACT:	Principal Heritage at Risk Adviser 0117 975 0700	
SITE NAME:	Bowl barrow on Farm Heath, 470m south	east of Hill Cottag	ges, East Stoke	
DESIGNATION:	Scheduled Monument (No.1016272)	CONDITION:	Generally unsatisfactory	
			with major localised problems	
RINCIPAL VULNERABILITY:	Scrub/tree growth	TREND:	Declining	
DWNER TYPE:	Private	CONTACT:	Principal Heritage at Risk Adviser	
			0117 975 0700	
SITE NAME:	Bowl barrow on Farm Heath, 480m south	east of Hill Cottag	ges, East Stoke	
DESIGNATION:	Scheduled Monument (No.1016271)	CONDITION:	Generally unsatisfactory	
	, , ,		with major localised problems	
RINCIPAL VULNERABILITY:	Extensive animal burrowing	TREND:	Declining	
OWNER TYPE:	Private	CONTACT:	Principal Heritage at Risk Adviser	
			0117 975 0700	
SITE NAME:	Round barrow cemetery on West Holme H	Heath, 850m north	west of Hurst Mill, East Stoke	
DESIGNATION:	Scheduled Monument (No.1007691)	CONDITION:	Generally unsatisfactory	
	( 13.13.1)		with major localised problems	
PRINCIPAL VULNERABILITY:	Other	TREND:	Declining	
OWNER TYPE:	Government or Agency	CONTACT:	Principal Heritage at Risk Adviser	
	- ,		0117 975 0700	
			0117 773 0700	

- A Immediate risk of further rapid deterioration or loss of fabric; no solution agreed.

  B Immediate risk of further rapid deterioration or loss of fabric; solution agreed but not yet implemented.
- C Slow decay; no solution agreed.
- D Slow decay; solution agreed but not yet implemented.
- E Under repair or in fair to good repair, but no user identified; or under threat of vacancy with no obvious new user (applicable only to buildings capable of beneficial use).

Extensive vehicle damage/erosion rearing Declining Connective Principal Heritage at Risk Adviser O117 975 0700  Section of Battery Bank on South Heath, East Stoke Discoverion:  Scheduled Monument (No.1016273) Condition:  Generally unsatisfactory with major localised problems  Declining Connective Principal Heritage at Risk Adviser O117 975 0700  Other Connective Principal Heritage at Risk Adviser O117 975 0700  Other Connective Principal Heritage at Risk Adviser O117 975 0700  Other Connective Principal Heritage at Risk Adviser O117 975 0700  Other Connective Principal Heritage at Risk Adviser O117 975 0700  Other Connective Principal Heritage at Risk Adviser O117 975 0700  Other Connective Principal Heritage at Risk Adviser O117 975 0700  Other Connective Principal Heritage at Risk Adviser O117 975 0700  Other Connective Principal Heritage at Risk Adviser O117 975 0700  Other Connective Principal Heritage at Risk Adviser O117 975 0700  Other Connective Principal Heritage at Risk Adviser O117 975 0700  Other Connective Principal Heritage at Risk Adviser O117 975 0700  Other Connective Principal Heritage at Risk Adviser O117 975 0700  Other Connective Principal Heritage at Risk Adviser O117 975 0700  Generally unsatisfactory with major localised problems  Declining Principal Heritage at Risk Adviser O117 975 0700  Other Connective Principal Heritage at Risk Adviser O117 975 0700  Other Principal Heritage at Risk Adviser O117 975 0700  Other Principal Heritage at Risk Adviser O117 975 0700  Other Principal Heritage at Risk Adviser O117 975 0700  Other Principal Heritage at Risk Adviser O117 975 0700  Other Principal Heritage at Risk Adviser O117 975 0700  Other Principal Heritage at Risk Adviser O117 975 0700  Other Principal Heritage at Risk Adviser O117 975 0700  Other Principal Heritage at Risk Adviser O117 975 0700  Other Principal Heritage at Risk Adviser O117 975 0700  Other Principal Heritage at Risk Adviser O117 975 0700  Other Principal Heritage at Risk Adviser O117 975 0700  Other Principal Heritage at	SITE NAME:	Section of Battery Bank on Binnegar Plain,	830m north east o	of Stokeford Farm, East Stoke
Section of Battery Bank on South Heath, East Stoke  Section of Battery Bank on South Heath, East Stoke  Scheduled Monument (No.1016273)  CERTIFICATION  Scheduled Monument (No.1016273)  CERTIFICATION  Scheduled Monument (No.1016273)  CERTIFICATION  Section of Battery Bank on South Heath, East Stoke  Scheduled Monument (No.1016273)  CERTIFICATION  Forestry  Declining  Principal Heritage at Risk Adviser 0117 975 0700  Two bowl barrows on South Heath, 290m and 370m east of Binnegar Hall, East Stoke  CENTRACT  Two bowl barrows on South Heath, 290m and 370m east of Binnegar Hall, East Stoke  CENTRACT  OTHER TOWN OF THE STORY  THEND  Declining  CENTRACT  OTHER TOWN OF THE STORY  THEND  Declining  OTHER TOWN OF THE STORY  THEND  Declining  OTHER TOWN OF THE STORY  THEND  Declining  CENTRACT  OTHER TOWN OF THE STORY  Alum works, other multi-period industrial remains and an associated group of jetties and breakwate Kimmeridge Bay, Kimmeridge  DEGRAPHORY  KIMMERICAN  Alum works, other multi-period industrial remains and an associated group of jetties and breakwate Kimmeridge Bay, Kimmeridge  DEGRAPHORY  With major localised problems  THEND  Declining  CONNECT  Private  Declining  THEND  Declining  Declining  Declining  Declining  Declining  THEND  THE	DESIGNATION:	Scheduled Monument (No.1018189)	CONDITION:	Extensive significant problems
Generally unsatisfactory with major localised problems  Scheduled Monument (No.1016273)  Scheduled Monument (No.1016273)  Scheduled Monument (No.1016273)  Scheduled Monument (No.1016273)  Stream Control Principal Heritage at Risk Adviser 0117 975 0700  Stream Control Principal Heritage at Risk Adviser 0117 975 0700  Stream Control Principal Heritage at Risk Adviser 0117 975 0700  Stream Control Principal Heritage at Risk Adviser 0117 975 0700  Scheduled Monument (No.1016276)  Scheduled Monument (No.1016276)  Scheduled Monument (No.1016276)  Scheduled Monument (No.1016276)  Scheduled Monument (No.1017307)  Stream Control Principal Heritage at Risk Adviser 0117 975 0700  Stream Control Principal Heritage at Risk Adviser 0117 975 0700  Scheduled Monument (No.1017307)  Scheduled Monument (No.1017307)  Scheduled Monument (No.1017307)  Scheduled Monument (No.1016281)  Scheduled Monument (No.1016283)  Scheduled Monume	PRINCIPAL VULNERABILITY:	Extensive vehicle damage/erosion	TREND:	Declining
Scheduled Monument (No.1016273)  Scheduled Monument (No.1016273)  CONTROL Declining  Other  Other  Other  Other  Other  Other  Two bowl barrows on South Heath, 290m and 370m east of Binnegar Hall, East Stoke  Beschwarion  Scheduled Monument (No.1016276)  CONTROL Declining  Other  O	OWNER TYPE:	Private	CONTACT:	
with major localised problems  Principal Heritage at Risk Adviser Other	SITE NAME:	Section of Battery Bank on South Heath, E	ast Stoke	
PRESIDENTAL VOLUMERABLETY: Other Oth	DESIGNATION:	Scheduled Monument (No.1016273)	CONDITION:	Generally unsatisfactory
Other Conjuct Principal Heritage at Risk Adviser 0117 975 0700  SITE NAME: Two bowl barrows on South Heath, 290m and 370m east of Binnegar Hall, East Stoke  DESCRAPTION: Scheduled Monument (No.1016276) CONDITION: Generally unsatisfactory with major localised problems  PRENCIPLY ULBERPARITY: Other Control Principal Heritage at Risk Adviser 0117 975 0700  SITE NAME: Alum works, other multi-period industrial remains and an associated group of jettles and breakwate Kimmeridge Bay, Kimmeridge  DESCRAPTION: Scheduled Monument (No.1017307) CONDITION: Generally unsatisfactory with major localised problems  PRENCIPLY ULBERPARITY: Vandalism PRINCE  DESCRAPTION: Vandalism PRINCE  Private CONTROL Principal Heritage at Risk Adviser 0117 975 0700  SITE NAME: Bowl barrow in Morden Park 350m south west of Hunting Bridge, Morden  DESCRAPTION: Scheduled Monument (No.1016281) CONDITION: Generally unsatisfactory with major localised problems  DESCRAPTION: Scheduled Monument (No.1016281) CONDITION: Generally unsatisfactory with major localised problems  DESCRAPTION: Scheduled Monument (No.1016281) CONDITION: Generally unsatisfactory with major localised problems  DESCRAPTION: Scheduled Monument (No.1016283) CONDITION: Generally unsatisfactory with major localised problems  DESCRAPTION: Two bowl barrows 760m north east of Miller's Farm, Morden  DESCRAPTION: Scheduled Monument (No.1016283) CONDITION: Extensive significant problems  DESCRAPTION: Scheduled Monument (No.1016283) CONDITION: Generally unsatisfactory with major localised problems  DESCRAPTION: Scheduled Monument (No.1016283) CONDITION: Generally unsatisfactory with major localised problems  DESCRAPTION: Scheduled Monument (No.1016283) CONDITION: Generally unsatisfactory with major localised problems  DESCRAPTION: Scheduled Monument (No.1016283) CONDITION: Generally unsatisfactory with major localised problems  DESCRAPTION: Scheduled Monument (No.1002425) CONDITION: Generally unsatisfactory with major localised problems  DESCRAPTION: Private CONDITION: Generally unsatisfact				
Two bowl barrows on South Heath, 290m and 370m east of Binnegar Hall, East Stoke DESIGNATION: Scheduled Monument (No.1016276) CONDITION: With major localised problems With major localised problems OWNER TITE Other Other  CONTACT: Principal Heritage at Risk Adviser 0117 975 0700  Alum works, other multi-period industrial remains and an associated group of jetties and breakwate Kimmeridge Bay, Kimmeridge DESIGNATION: Scheduled Monument (No.1017307) CONDITION: Generally unsatisfactory with major localised problems Descination OWNER TIME  Bowl barrow in Morden Park 350m south west of Hunting Bridge, Morden  Scheduled Monument (No.1016281)  Scheduled Monume	PRINCIPAL VULNERABILITY:	·	TREND:	
Scheduled Monument (No.1016276)  Scheduled Monument (No.1016276)  Scheduled Monument (No.1016276)  Scheduled Monument (No.1016276)  STERNAME:  Alum works, other multi-period industrial remains and an associated group of jettles and breakwater (No.1017975 0700)  STERNAME:  Alum works, other multi-period industrial remains and an associated group of jettles and breakwater (No.1017907)  SCHEDULAR MONUMENTABLITY:  Vandalism  Frivate  CONTINCT:  Private  CONTINCT:  Bowl barrow in Morden Park 350m south west of Hunting Bridge, Morden  SCHEDULAR MONUMENTABLITY:  ONNER MONUMENTABLITY:  OTHER MONUMENTABLIT	OWNER TYPE:	Other	CONTACT:	
With major localised problems  PRINCIPAL VILLINERABILITY:  OWNERTYPE  Alum works, other multi-period industrial remains and an associated group of jetties and breakwater (Kimmeridge Bay, Kimmeridge  DESIGNATION:  Scheduled Monument (No.1017307)  CONDITION:  Generally unsatisfactory with major localised problems  PRINCIPAL VILLINERABILITY:  OWNERTYPE  Bowl barrow in Morden Park 350m south west of Hunting Bridge, Morden  DESIGNATION:  Scheduled Monument (No.1016281)  CONTINCT:  Private  Bowl barrow in Morden Park 350m south west of Hunting Bridge, Morden  DESIGNATION:  Scheduled Monument (No.1016281)  CONTINCT:  PRINCIPAL VILLIERABILITY:  OWNERTYPE  Brichal Villierability:  Scrub/tree growth  TREND:  Unknown  OWNERTYPE  Private  Two bowl barrows 760m north east of Miller's Farm, Morden  DESIGNATION:  Scheduled Monument (No.1016283)  CONTINCT:  Principal Heritage at Risk Adviser  0117 975 0700  Extensive significant problems  DESIGNATION:  Scheduled Monument (No.1016283)  CONDITION:  Extensive significant problems  DESIGNATION:  OWNERTYPE  Other  Other  Other  Other  Other  Other  Other  Designation:  Scheduled Monument (No.1002425)  CONDITION:  Generally unsatisfactory with major localised problems  TREND:  Declining  OWNERTYPE  Other  DESIGNATION:  Other  Other  Other  DESIGNATION:  Other  O	SITE NAME:	Two bowl barrows on South Heath, 290m	and 370m east of	Binnegar Hall, East Stoke
PRINCIPAL VULNERABELITY: OWNERTHYPE: Other	DESIGNATION:	Scheduled Monument (No.1016276)	CONDITION:	Generally unsatisfactory
Other Contact: Principal Heritage at Risk Adviser 0117 975 0700  STEINAME: Alum works, other multi-period industrial remains and an associated group of jetties and breakwater (Kimmeridge Bay, Kimmeridge Bay				
Alum works, other multi-period industrial remains and an associated group of jetties and breakwater Kimmeridge Bay, Kimmeridge  DESIGNATION:  Scheduled Monument (No.1017307)  Scheduled Monument (No.1017307)  CONDITION: With major localised problems  PRINCIPAL VALNERABUTY:  OWNER TYPE  Private  Bowl barrow in Morden Park 350m south west of Hunting Bridge, Morden  DESIGNATION:  Scheduled Monument (No.1016281)  Scheduled Monument (No.1016281)  CONDITION: With major localised problems  PRINCIPAL VALNERABUTY:  OWNER TYPE  Private  Two bowl barrows 760m north east of Miller's Farm, Morden  DESIGNATION:  Scheduled Monument (No.1016283)  Scheduled Monument (No.1016283)  CONDITION:  Extensive significant problems  PRINCIPAL VALNERABUTY:  OTHER D.  Declining  OWNER TYPE  Other  Other  Obelisk on Fir Hill, Moreton  Scheduled Monument (No.1002425)  SCHENAME:  Designation:  Scheduled Monument (No.1002425)  CONDITION:  Generally unsatisfactory with major localised problems  PRINCIPAL VALNERABUTY:  OFFICIAL PRINCIPAL VALNERABUTY:  Obelisk on Fir Hill, Moreton  DESIGNATION:  Scheduled Monument (No.1002425)  CONDITION:  Generally unsatisfactory with major localised problems  PRINCIPAL VALNERABUTY:  Obelining  OWNER TYPE  Declining  OWNER TYPE  Private  ONDITION:  Generally unsatisfactory with major localised problems  PRINCIPAL VALNERABUTY:  Deterioration - in need of management  TREND:  Declining  OWNER TYPE  Private  ONTACT:  Principal Heritage at Risk Adviser  OTTO 775 0700	PRINCIPAL VULNERABILITY:	·	TREND:	<u> </u>
Scheduled Monument (No.1017307)   CONDITION: Generally unsatisfactory with major localised problems	OWNER TYPE:	Other	CONTACT:	
DESIGNATION: Scheduled Monument (No.1017307) CONDITION: Generally unsatisfactory with major localised problems  PRINCEPAL VULNERABILITY: Vandalism TREND: Declining  OWNERTYPE: Private CONTACT: Principal Heritage at Risk Adviser  0117 975 0700  STE NAME: Bowl barrow in Morden Park 350m south west of Hunting Bridge, Morden  DESIGNATION: Scheduled Monument (No.1016281) CONDITION: Generally unsatisfactory with major localised problems  PRINCIPAL VULNERABILITY: Scrub/tree growth TREND: Unknown  OWNERTYPE: Private CONTACT: Principal Heritage at Risk Adviser  0117 975 0700  STE NAME: Two bowl barrows 760m north east of Miller's Farm, Morden  DESIGNATION: Scheduled Monument (No.1016283) CONDITION: Extensive significant problems  PRINCIPAL VULNERABILITY: Other  OWNERTYPE: Other CONTACT: Principal Heritage at Risk Adviser  0117 975 0700  STE NAME: Obelisk on Fir Hill, Moreton  STE NAME: Obelisk on Fir Hill, Moreton  DESIGNATION: Scheduled Monument (No.1002425) CONDITION: Generally unsatisfactory with major localised problems  PRINCIPAL VULNERABILITY: Obelising owner in need of management TREND: Declining  OWNERTYPE: Private CONTACT: Principal Heritage at Risk Adviser  OTHER PRINCIPAL VULNERABILITY: Obelining owner in need of management TREND: Declining  OWNERTYPE: Private CONTACT: Principal Heritage at Risk Adviser	SITE NAME:		remains and an ass	sociated group of jetties and breakwater
OWNERTYPE  Private  Bowl barrow in Morden Park 350m south west of Hunting Bridge, Morden  DESIGNATION:  Scheduled Monument (No.1016281)  CONDITION:  Generally unsatisfactory with major localised problems  Private  Trend:  Unknown  OWNERTYPE  Private  Two bowl barrows 760m north east of Miller's Farm, Morden  DESIGNATION:  Scheduled Monument (No.1016283)  CONTACT:  Principal Heritage at Risk Adviser  0117 975 0700  SITE NAME:  Two bowl barrows 760m north east of Miller's Farm, Morden  DESIGNATION:  Scheduled Monument (No.1016283)  CONDITION:  Extensive significant problems  PRINCIPAL VULNERABILITY:  Other  Other  Obelisk on Fir Hill, Moreton  DESIGNATION:  Scheduled Monument (No.1002425)  CONDITION:  Generally unsatisfactory with major localised problems  PRINCIPAL VULNERABILITY:  Deterioration - in need of management  TREND:  Declining  OWNERTYPE  Private  CONTACT:  Principal Heritage at Risk Adviser  0117 975 0700	DESIGNATION:		CONDITION:	
Bowl barrow in Morden Park 350m south west of Hunting Bridge, Morden  DESIGNATION: Scheduled Monument (No.1016281) CONDITION: Generally unsatisfactory with major localised problems  PRINCIPAL VULNERABILITY: Scrub/tree growth TREND: Unknown  OWNERTYPE Private CONTACT: Principal Heritage at Risk Adviser  0117 975 0700  SITE NAME: Two bowl barrows 760m north east of Miller's Farm, Morden  DESIGNATION: Scheduled Monument (No.1016283) CONDITION: Extensive significant problems  PRINCIPAL VULNERABILITY: Arable ploughing TREND: Declining  OWNERTYPE Other CONTACT: Principal Heritage at Risk Adviser  0117 975 0700  SITE NAME: Obelisk on Fir Hill, Moreton  DESIGNATION: Scheduled Monument (No.1002425) CONDITION: Generally unsatisfactory with major localised problems  PRINCIPAL VULNERABILITY: Deterioration - in need of management TREND: Declining  OWNERTYPE Private CONTACT: Principal Heritage at Risk Adviser  Principal Heritage at Risk Adviser	PRINCIPAL VULNERABILITY:	Vandalism	TREND:	Declining
DESIGNATION:  Scheduled Monument (No.1016281)  CONDITION:  Generally unsatisfactory with major localised problems  PRINCIPAL VULNERABILITY:  Scrub/tree growth  TREND:  Unknown  OVNER TYPE:  Private  Two bowl barrows 760m north east of Miller's Farm, Morden  DESIGNATION:  Scheduled Monument (No.1016283)  CONDITION:  Extensive significant problems  PRINCIPAL VULNERABILITY:  Arable ploughing  TREND:  Declining  OWNER TYPE:  Obelisk on Fir Hill, Moreton  DESIGNATION:  Scheduled Monument (No.1002425)  CONTACT:  Principal Heritage at Risk Adviser  0117 975 0700  SITE NAME:  Obelisk on Fir Hill, Moreton  DESIGNATION:  Scheduled Monument (No.1002425)  CONDITION:  Generally unsatisfactory with major localised problems  PRINCIPAL VULNERABILITY:  Deterioration - in need of management  TREND:  Declining  OWNER TYPE:  Private  Private  Private  Principal Heritage at Risk Adviser	OWNER TYPE:	Private	CONTACT:	
PRINCIPAL VULNERABILITY: Scrub/tree growth TREND: Unknown OWNERTYPE: Private CONTACT: Principal Heritage at Risk Adviser 0117 975 0700  SITE NAME: Two bowl barrows 760m north east of Miller's Farm, Morden  DESIGNATION: Scheduled Monument (No.1016283) CONDITION: Extensive significant problems PRINCIPAL VULNERABILITY: Arable ploughing TREND: Declining OWNERTYPE: Other CONTACT: Principal Heritage at Risk Adviser 0117 975 0700  SITE NAME: Obelisk on Fir Hill, Moreton  DESIGNATION: Scheduled Monument (No.1002425) CONDITION: Generally unsatisfactory with major localised problems PRINCIPAL VULNERABILITY: Deterioration - in need of management TREND: Declining OWNERTYPE: Private CONTACT: Principal Heritage at Risk Adviser	SITE NAME:	Bowl barrow in Morden Park 350m south	west of Hunting B	ridge, Morden
PRINCIPAL VULNERABILITY:  Scrub/tree growth  Trend:  Unknown  OWNERTYPE:  Private  Two bowl barrows 760m north east of Miller's Farm, Morden  DESIGNATION:  DESIGNATION:  Arable ploughing  OWNERTYPE:  Other  Obelisk on Fir Hill, Moreton  Scheduled Monument (No.1002425)  DESIGNATION:  Designation:  Scheduled Monument (No.1002425)  Designation:  Designation:  Designation:  Scheduled Monument (No.1002425)  Designation:  Designatio	DESIGNATION:	Scheduled Monument (No.1016281)	CONDITION:	Generally unsatisfactory
OWNER TYPE Private Private Private Private Principal Heritage at Risk Adviser 0117 975 0700  Two bowl barrows 760m north east of Miller's Farm, Morden  DESIGNATION: DESIGNATION: PRINCIPAL VULNERABILITY: Arable ploughing TREND: Other CONTACT: Principal Heritage at Risk Adviser Principal Heritage at Risk Adviser OTHER TYPE OUTHOR CONTACT: ODESIGNATION: DESIGNATION: Scheduled Monument (No.1002425) CONDITION: Generally unsatisfactory with major localised problems  PRINCIPAL VULNERABILITY: Deterioration - in need of management OWNER TYPE: Private Private  CONTACT: Principal Heritage at Risk Adviser  ONTACT: Principal Heritage at Risk Adviser  ONTACT: Principal Heritage at Risk Adviser				with major localised problems
Two bowl barrows 760m north east of Miller's Farm, Morden  DESIGNATION: Scheduled Monument (No.1016283) CONDITION: Extensive significant problems  PRINCIPAL VULNERABILITY: Arable ploughing TREND: Declining  OWNER TYPE: Other CONTACT: Principal Heritage at Risk Adviser  0117 975 0700  SITE NAME: Obelisk on Fir Hill, Moreton  DESIGNATION: Scheduled Monument (No.1002425) CONDITION: Generally unsatisfactory with major localised problems  PRINCIPAL VULNERABILITY: Deterioration - in need of management TREND: Declining  OWNER TYPE: Private CONTACT: Principal Heritage at Risk Adviser	PRINCIPAL VULNERABILITY:	Scrub/tree growth	TREND:	
DESIGNATION: Scheduled Monument (No.1016283)  CONDITION: Extensive significant problems  PRINCIPAL VULNERABILITY: Declining  OWNER TYPE: Other CONTACT: Principal Heritage at Risk Adviser  0117 975 0700  SITE NAME: Obelisk on Fir Hill, Moreton  DESIGNATION: Scheduled Monument (No.1002425)  CONDITION: Generally unsatisfactory with major localised problems  PRINCIPAL VULNERABILITY: Deterioration - in need of management TREND: Declining  OWNER TYPE: Private CONTACT: Principal Heritage at Risk Adviser	OWNER TYPE:	Private	CONTACT:	,
PRINCIPAL VULNERABILITY: Arable ploughing TREND: Declining OWNER TYPE: Other Contact: Principal Heritage at Risk Adviser 0117 975 0700  SITE NAME: Obelisk on Fir Hill, Moreton  DESIGNATION: Scheduled Monument (No.1002425) CONDITION: Generally unsatisfactory with major localised problems  PRINCIPAL VULNERABILITY: Deterioration - in need of management TREND: Declining OWNER TYPE: Private CONTACT: Principal Heritage at Risk Adviser	SITE NAME:	Two bowl barrows 760m north east of Mil	ler's Farm, Morder	1
PRINCIPAL VULNERABILITY: Arable ploughing TREND: Declining OWNER TYPE: Other Contact: Principal Heritage at Risk Adviser 0117 975 0700  SITE NAME: Obelisk on Fir Hill, Moreton  DESIGNATION: Scheduled Monument (No.1002425) CONDITION: Generally unsatisfactory with major localised problems  PRINCIPAL VULNERABILITY: Deterioration - in need of management TREND: Declining OWNER TYPE: Private CONTACT: Principal Heritage at Risk Adviser	DESIGNATION:	Scheduled Monument (No.1016283)	CONDITION:	Extensive significant problems
Obelisk on Fir Hill, Moreton  SITE NAME: Obelisk on Fir Hill, Moreton  DESIGNATION: Scheduled Monument (No.1002425) CONDITION: Generally unsatisfactory with major localised problems  PRINCIPAL VULNERABILITY: Deterioration - in need of management TREND: Declining  OWNER TYPE: Private CONTACT: Principal Heritage at Risk Adviser	PRINCIPAL VULNERABILITY:	Arable ploughing	TREND:	9
DESIGNATION: Scheduled Monument (No.1002425) CONDITION: Generally unsatisfactory with major localised problems  PRINCIPAL VULNERABILITY: Deterioration - in need of management TREND: Declining  OWNERTYPE: Private CONTACT: Principal Heritage at Risk Adviser	OWNER TYPE:	Other	CONTACT:	
with major localised problems  PRINCIPAL VULNERABILITY: Deterioration - in need of management TREND: Declining  OWNER TYPE: CONTACT: Principal Heritage at Risk Adviser	SITE NAME:	Obelisk on Fir Hill, Moreton		
PRINCIPAL VULNERABILITY: Deterioration - in need of management TREND: Declining OWNER TYPE: CONTACT: Principal Heritage at Risk Adviser	DESIGNATION:	Scheduled Monument (No.1002425)	CONDITION:	· · · · · · · · · · · · · · · · · · ·
OWNERTYPE: Private contact: Principal Heritage at Risk Adviser				
	PRINCIPAL VULNERABILITY:	-	TREND:	9
	OWNER TYPE:	Private	CONTACT:	

- A Immediate risk of further rapid deterioration or loss of fabric; no solution agreed.

  B Immediate risk of further rapid deterioration or loss of fabric; solution agreed but not yet implemented.
- C Slow decay; no solution agreed.
- D Slow decay; solution agreed but not yet implemented.
- E Under repair or in fair to good repair, but no user identified; or under threat of vacancy with no obvious new user (applicable only to buildings capable of beneficial use).
- F Repair scheme in progress and (where applicable) end use or user identified; functionally redundant buildings with new use agreed but not yet implemented.

SITE NAME:	Group of three bell barrows and a bowl ba	arrow on Godlings	ton Heath, Studland
DESIGNATION:	Scheduled Monument (No.1014291)	CONDITION:	Generally unsatisfactory
			with major localised problems
PRINCIPAL VULNERABILITY:	Extensive animal burrowing	TREND:	Improving
OWNER TYPE:	Private	CONTACT:	Principal Heritage at Risk Adviser 0117 975 0700
SITE NAME:	Bowl barrow in Piddle Wood, 530m north	east of Gate Barn,	Turners Puddle
DESIGNATION:	Scheduled Monument (No.1015901)	CONDITION:	Extensive significant problems
PRINCIPAL VULNERABILITY:	Forestry	TREND:	Declining
OWNER TYPE:	Private	CONTACT:	Principal Heritage at Risk Adviser 0117 975 0700
SITE NAME:	Round barrow cemetery on Povington He	ath 550m north ea	st of Whiteway Farm, Tyneham
DESIGNATION:	Scheduled Monument (No.1008026)	CONDITION:	Generally unsatisfactory with major localised problems
PRINCIPAL VULNERABILITY:	Digging	TREND:	Declining
OWNER TYPE:	Government or Agency	CONTACT:	Principal Heritage at Risk Adviser 0117 975 0700
SITE NAME:	Thorn Barrow: a bowl barrow on East Hol	lme Range, 650m r	orth east of Whiteway Farm,Tyneha
DESIGNATION:	Scheduled Monument (No.1009610)	CONDITION:	Generally unsatisfactory with major localised problems
PRINCIPAL VULNERABILITY:	Plant growth	TREND:	Declining
OWNER TYPE:	Government or Agency	CONTACT:	Principal Heritage at Risk Adviser 0117 975 0700
SITE NAME:	Decoy pond and associated overnight shel	ter on Decoy Hea	th,Wareham St Martin
DESIGNATION:	Scheduled Monument (No.1016916)	CONDITION:	Generally unsatisfactory with major localised problems
PRINCIPAL VULNERABILITY:	Scrub/tree growth	TREND:	Declining
OWNER TYPE:	Government or Agency	CONTACT:	Principal Heritage at Risk Adviser 0117 975 0700
SITE NAME:	Light Anti-aircraft battery on Holton Heatl	h, 210m west of Sa	ndford House,Wareham St Martin
DESIGNATION:	Scheduled Monument (No.1019153)	CONDITION:	Extensive significant problems
PRINCIPAL VULNERABILITY:	Collapse	TREND:	Declining
OWNER TYPE:	Private	CONTACT:	Principal Heritage at Risk Adviser 0117 975 0700
SITE NAME:	Royal Naval Cordite Factory at Holton He	eath,Wareham St N	1artin
DESIGNATION:	Scheduled Monument (No.1019151)	CONDITION:	Generally unsatisfactory with major localised problems
PRINCIPAL VULNERABILITY:	Vandalism	TREND:	Declining
OWNER TYPE:	Government or Agency	CONTACT:	Principal Heritage at Risk Adviser

- A Immediate risk of further rapid deterioration or loss of fabric; no solution agreed.

  B Immediate risk of further rapid deterioration or loss of fabric; solution agreed but not yet implemented.
- C Slow decay; no solution agreed.
- D Slow decay; solution agreed but not yet implemented.
- E Under repair or in fair to good repair, but no user identified; or under threat of vacancy with no obvious new user (applicable only to buildings capable of beneficial use).
- F Repair scheme in progress and (where applicable) end use or user identified; functionally redundant buildings with new use agreed but not yet implemented.

Scheduled Monument (No.1002705) contamon Generally unsatisfactory with major localized problems  Private Contact: Principal Heritage at Risk Adviser 0117 975 0700  SERINANE Bowl barrow 370m east of Belhuish Farm: one of a group of barrows to the west of Burngate Wood, West Lulworth  Scheduled Monument (No.1008220) contamon Extensive significant problems  Private Contact: Principal Heritage at Risk Adviser 0117 975 0700  Bowl barrow 400m ENE of Belhuish Farm: one of a group of barrows to the west of Burngate Wood, West Lulworth  Bowl barrow 400m ENE of Belhuish Farm: one of a group of barrows to the west of Burngate Wood, West Lulworth  Bowl barrow 400m ENE of Belhuish Farm: one of a group of barrows to the west of Burngate Wood, West Lulworth  Bowl barrow 400m ENE of Belhuish Farm: one of a group of barrows to the west of Burngate Wood, West Lulworth  Bowl barrow 400m ENE of Belhuish Farm: one of a group of barrows to the west of Burngate Wood, West Lulworth  Private Contact: Principal Heritage at Risk Adviser 0117 975 0700  Bowleamen Scheduled Monument (No.1008455) contamon Extensive significant problems  Scheduled Monument (No.1008455) contamon Extensive significant problems  Scheduled Monument (No.1008455) contamon Extensive significant problems  Private Contact: Principal Heritage at Risk Adviser 0117 975 0700  Bill NAME. Drove Hill round barrows, Winfrith Newburgh  Drove Hill round barrows, Winfrith Newburgh  Drove Hill round barrows, Winfrith Newburgh  Drove Hill round barrows (No.1007765) contamon Generally unsatisfactory with major localised problems  Extensive animal burrowing 1200 Declining  Declining  OWNELLING  Declining	SITE NAME:	Bindon Hill camp, West Lulworth		
Declining Decementation Decement Private Decement Dece	DESIGNATION:	Scheduled Monument (No.1002705)	CONDITION:	Generally unsatisfactory
Description of Private				with major localised problems
Bowl barrow 370m east of Belhuish Farm: one of a group of barrows to the west of Burngate Wood, West Lulworth  Scheduled Monument (No.1008220)  The Deciming The Deciming The Deciming The Deciming Private Construct Principal Heritage at Risk Adviser 0117 975 0700  Bowl barrow 400m ENE of Belhuish Farm: one of a group of barrows to the west of Burngate Wood, West Lulworth  Scheduled Monument (No.1012050)  Scheduled Monument (No.1012050)  Scheduled Monument (No.1012050)  Sitt NAME  Bowl barrow 650m south east of Belhuish Farm: one of a group of barrows to the west of Burngate Wood, West Lulworth  DESONATION:  Scheduled Monument (No.1008455)  CONDITION  Scheduled Monument (No.1008455)  CONDITION  Scheduled Monument (No.1008455)  CONDITION  Scheduled Monument (No.1008455)  CONDITION  Scheduled Monument (No.1002765)  CONDITION  Scheduled Monument (No.1002703)  CONDITION  Generally unsatisfactory with major localised problems  Declining  Private  Bowl barrow 300m south east of Hyford Cottage, Wool  Bassonances  Scheduled Monument (No.1015894)  CONDITION  CONDITION  Scheduled Monument (No.1015894)  CONDITION  CON	PRINCIPAL VULNERABILITY:	Coastal erosion	TREND:	-
West Lulworth Scheduled Monument (No.1008220) CONDITION Scheduled Monument (No.1008220) CONDITION Republic Volument Arable ploughing Private CONTROL Private  Bowl barrow 400m ENE of Belhuish Farm: one of a group of barrows to the west of Burngate Wood, West Lulworth CEGIONAMONE CEGIONAMONE Scheduled Monument (No.1012050) CONDITION CONTROL Private  Bowl barrow 650m south east of Belhuish Farm: one of a group of barrows to the west of Burngate Wood, West Lulworth CEGIONAMONE CONTROL Private  CONTROL Private  Bowl barrow 650m south east of Belhuish Farm: one of a group of barrows to the west of Burngate Wood, West Lulworth CONTROL CONTROL CONTROL CONTROL Private  Bowl barrow 650m south east of Belhuish Farm: one of a group of barrows to the west of Burngate Wood, West Lulworth CONTROL CONTR	OWNER TYPE:	Private	CONTACT:	
PRIVATE BOWN BATTOWN 400m ENE of Belhuish Farm: one of a group of barrows to the west of Burngate Wood, West Lulworth  Scheduled Monument (No.1012050)  STENAME  BOWL BATTOWN 500m South east of Belhuish Farm: one of a group of barrows to the west of Burngate Wood, West Lulworth  STENAME  BOWL BATTOWN 500m south east of Belhuish Farm: one of a group of barrows to the west of Burngate Wood, West Lulworth  STENAME  BOWL BATTOWN 500m south east of Belhuish Farm: one of a group of barrows to the west of Burngate Worst Lulworth  SCHEDUL STENAME  BOWL BATTOWN 500m south east of Belhuish Farm: one of a group of barrows to the west of Burngate Worst Lulworth  SCHEDUL STENAME  BOWL BATTOWN 500m south east of Belhuish Farm: one of a group of barrows to the west of Burngate Worst Lulworth  SCHEDUL STENAME  SCHEDUL STENAME  BOWL BATTOWN 500m south east of Belhuish Farm: one of a group of barrows to the west of Burngate Worst Lulworth  SCHEDUL STENAME  SCHEDUL STENAME  Private  SCHEDUL STENAME  Drove Hill round barrows, Winfrith Newburgh  SCHEDUL STENAME  SCHEDUL STENAME  BINDON Abbey (site), Wool  SCHEDUL STENAME  BINDON Abbey (site), Wool  SCHEDUL STENAME  BINDON Abbey (site), Wool  SCHEDUL STENAME  BOWL BATTOWN 300m south east of Hyford Cottage, Wool  SCHEDUL STENAME  BOWL BATTOWN 300m south east of Hyford Cottage, Wool  SCHEDUL STENAME  BOWL BATTOWN 300m south east of Hyford Cottage, Wool  SCHEDUL STENAME  BOWL BATTOWN 300m south east of Hyford Cottage, Wool  SCHEDUL STENAME  BOWL BATTOWN 300m south east of Hyford Cottage, Wool  SCHEDUL STENAME  BOWL BATTOWN 300m south east of Hyford Cottage, Wool  SCHEDUL STENAME  BOWL BATTOWN 300m south east of Hyford Cottage, Wool  SCHEDUL STENAME  BOWL BATTOWN 300m south east of Hyford Cottage, Wool  SCHEDUL STENAME  BOWL BATTOWN 300m south east of Hyford Cottage, Wool  SCHEDUL STENAME  BOWL BATTOWN 30	SITE NAME:		one of a group of	barrows to the west of Burngate Wood,
Designation Scheduled Monument (No.1012050) Continue Scheduled Monument (No.1008455) Continue Scheduled Monument (No.1008456) Continue Scheduled Monument (No.1008466) Continue Scheduled Monument (No.10	DESIGNATION:	Scheduled Monument (No.1008220)	CONDITION:	Extensive significant problems
Bowl barrow 400m ENE of Belhuish Farm: one of a group of barrows to the west of Burngate Wood, West Lulworth  Scheduled Monument (No.1012050)  CORDITION  Arable ploughing  Frenche Voursmalline  Bowl barrow 650m south east of Belhuish Farm: one of a group of barrows to the west of Burngate Wood, West Lulworth  Bowl barrow 650m south east of Belhuish Farm: one of a group of barrows to the west of Burngate Wood, West Lulworth  Bowl barrow 650m south east of Belhuish Farm: one of a group of barrows to the west of Burngate Wood, West Lulworth  Bowl barrow 650m south east of Belhuish Farm: one of a group of barrows to the west of Burngate Wood, West Lulworth  Bould Monument (No.1008455)  CONDITION  Branche Voursmalline  CONTACT:  Drove Hill round barrows, Winfrith Newburgh  Designation  Scheduled Monument (No.1002765)  CONDITION  Generally unsatisfactory with major localised problems  Designation  Bindon Abbey (site), Wood  Stre NAME  Bindon Abbey (site), Wool  Scheduled Monument (No.1002703)  CONDITION  Generally unsatisfactory with major localised problems  Designation  CONTACT:  Principal Heritage at Risk Adviser  0117 975 0700  Stre NAME  Bindon Abbey (site), Wool  Scheduled Monument (No.1002703)  CONDITION  Generally unsatisfactory with major localised problems  Declining  CONTACT:  Principal Heritage at Risk Adviser  0117 975 0700  Stre NAME  Bowl barrow 300m south east of Hyford Cottage, Wool  CONTACT:  CONTACT:  Principal Heritage at Risk Adviser  0117 975 0700  CONTACT:  Principal Heritage at Risk Adviser  0117 975 0700  CONTACT:  Principal Heritage at Risk Adviser  0117 975 0700  CONTACT:  Principal Heritage at Risk Adviser  0117 975 0700	PRINCIPAL VULNERABILITY:	Arable ploughing	TREND:	Declining
West Lulworth  Scheduled Monument (No.1012050) conditions Extensive significant problems  PRINCIPLY Arable ploughing  Private  Bowl barrow 650m south east of Belhuish Farm: one of a group of barrows to the west of Burngate W West Lulworth  DESIGNATION Scheduled Monument (No.1008455)  STEND Declining  OWNERTIME  Private  Drove Hill round barrows, Winfrith Newburgh  Scheduled Monument (No.1002765)  STEND Declining  Scheduled Monument (No.1002765)  SCHEDUL	OWNER TYPE:	Private	CONTACT:	
Arable ploughing TREND. Declining CONTACT: Principal Heritage at Risk Adviser O117 975 0700  BOWL barrow 650m south east of Belhuish Farm: one of a group of barrows to the west of Burngate W West Lulworth  Settename: Scheduled Monument (No.1008455) Condition: Extensive significant problems  Private CONTACT: Principal Heritage at Risk Adviser O117 975 0700  BOWL BATTENAME: Drove Hill round barrows, Winfrith Newburgh  Designation: Scheduled Monument (No.1002765) Condition: Generally unsatisfactory with major localised problems  PRINCIPAL VILLIER BIND. Declining  CONTACT: Principal Heritage at Risk Adviser O117 975 0700  BOWLERTYPE: Government or Agency CONTACT: Principal Heritage at Risk Adviser O117 975 0700  BOWLERTYPE: Bindon Abbey (site), Wool  SETENAME: Bowl barrow 300m south east of Hyford Cottage, Wool  Designation: Generally unsatisfactory with major localised problems  Designation: Generally unsatisfactory with ma	SITE NAME:		one of a group of	barrows to the west of Burngate Wood,
Drove Hill round barrows, Winfrith Newburgh  Estensive animal burrowing  Trend  Extensive animal burrowing  Trend	DESIGNATION:	Scheduled Monument (No.1012050)	CONDITION:	Extensive significant problems
Bowl barrow 650m south east of Belhuish Farm: one of a group of barrows to the west of Burngate W West Lulworth  DESIGNATION:  Scheduled Monument (No.1008455)  CONDITION:  Scheduled Monument (No.1008455)  Drove Hill round barrows, Winfrith Newburgh  Scheduled Monument (No.1002765)  Scheduled Monument (No.1002765)  CONDITION:  Generally unsatisfactory with major localised problems  Designation:  Extensive animal burrowing  TREND  Declining  OWNERTYPE:  Government or Agency  CONTACT:  Principal Heritage at Risk Adviser  0117 975 0700  Generally unsatisfactory  with major localised problems  Declining  OWNERTYPE:  Government or Agency  CONTACT:  Principal Heritage at Risk Adviser  0117 975 0700  Generally unsatisfactory  with major localised problems  Declining  Designation:  Deterioration - in need of management  TREND  Declining  OWNERTYPE:  Principal Heritage at Risk Adviser  0117 975 0700  Generally unsatisfactory  with major localised problems  Declining  OWNERTYPE:  Principal Heritage at Risk Adviser  0117 975 0700  Generally unsatisfactory  with major localised problems  Declining  OWNERTYPE:  Bowl barrow 300m south east of Hyford Cottage, Wool  Scheduled Monument (No.1015894)  CONDITION:  Generally unsatisfactory  with major localised problems  Declining  CONTACT:  Principal Heritage at Risk Adviser  OHTR NAME:  Bowl barrow 300m south east of Hyford Cottage, Wool  Scheduled Monument (No.1015894)  CONTACT:  Principal Heritage at Risk Adviser  OWNERTYPE:  Private  CONTACT:  Principal Heritage at Risk Adviser	PRINCIPAL VULNERABILITY:	Arable ploughing	TREND:	Declining
West Lulworth  Scheduled Monument (No.1008455)	OWNER TYPE:	Private	CONTACT:	
Arable ploughing TREND: Declining OWNERTYPE: Private CONTACT: Principal Heritage at Risk Adviser 0117 975 0700  SITE NAME: Drove Hill round barrows, Winfrith Newburgh  DESIGNATION: Scheduled Monument (No.1002765) CONDITION: Generally unsatisfactory with major localised problems  PRINCIPAL VULNERABILITY: Declining OWNERTYPE: Bindon Abbey (site), Wool  DESIGNATION: Scheduled Monument (No.1002703) CONDITION: Generally unsatisfactory with major localised problems  PRINCIPAL VULNERABILITY: Deterioration - in need of management TREND: Declining OWNERTYPE: Private CONTACT: Principal Heritage at Risk Adviser 0117 975 0700  SITE NAME: Bowl barrow 300m south east of Hyford Cottage, Wool  DESIGNATION: Scheduled Monument (No.1015894) CONDITION: Generally unsatisfactory with major localised problems  PRINCIPAL VULNERABILITY: October 117 975 0700  SITE NAME: Bowl barrow 300m south east of Hyford Cottage, Wool  DESIGNATION: Scheduled Monument (No.1015894) CONDITION: Generally unsatisfactory with major localised problems  PRINCIPAL VULNERABILITY: Scheduled Monument (No.1015894) CONDITION: Generally unsatisfactory with major localised problems  PRINCIPAL VULNERABILITY: Scheduled Monument (No.1015894) CONDITION: Generally unsatisfactory with major localised problems  PRINCIPAL VULNERABILITY: Scheduled Monument (No.1015894) CONDITION: Generally unsatisfactory with major localised problems  PRINCIPAL VULNERABILITY: Scheduled Monument (No.1015894) CONDITION: Generally unsatisfactory with major localised problems  PRINCIPAL VULNERABILITY: October 2 Principal Heritage at Risk Adviser	SITE NAME:		arm: one of a gro	oup of barrows to the west of Burngate W
Private  Drove Hill round barrows, Winfrith Newburgh  DESIGNATION:  Scheduled Monument (No.1002765)  CONDITION:  Generally unsatisfactory with major localised problems  PRINCIPAL VULNERABILITY:  Designation:  Scheduled Monument or Agency  Government or Agency  Steename:  Bindon Abbey (site), Wool  DESIGNATION:  Scheduled Monument (No.1002703)  DESIGNATION:  Scheduled Monument (No.1002703)  Designation:  Deterioration - in need of management  TREND:  Declining  CONTACT:  Principal Heritage at Risk Adviser  0117 975 0700   STEENAME:  Bindon Abbey (site), Wool  Designation:  Scheduled Monument (No.1002703)  Deterioration - in need of management  TREND:  Declining  Private  Declining  OWNERTYPE  Bowl barrow 300m south east of Hyford Cottage, Wool  Designation:  Scheduled Monument (No.1015894)  CONDITION:  Generally unsatisfactory with major localised problems  PRINCIPAL VULNERABILITY:  Scheduled Monument (No.1015894)  CONDITION:  Generally unsatisfactory with major localised problems  PRINCIPAL VULNERABILITY:  Scrub/tree growth  TREND:  Declining  OWNERTYPE:  Principal Heritage at Risk Adviser  Principal Heritage at Risk Adviser	DESIGNATION:	Scheduled Monument (No.1008455)	CONDITION:	Extensive significant problems
STIE NAME:  Drove Hill round barrows, Winfrith Newburgh  DESIGNATION:  Scheduled Monument (No.1002765)  CONDITION:  Generally unsatisfactory with major localised problems  PRINCIPAL VULNERABILITY:  Extensive animal burrowing  TREND:  Declining  OWNERTYPE  Government or Agency  CONTACT:  Principal Heritage at Risk Adviser  0117 975 0700  STIE NAME:  Bindon Abbey (site), Wool  DESIGNATION:  Scheduled Monument (No.1002703)  CONDITION:  Generally unsatisfactory with major localised problems  PRINCIPAL VULNERABILITY:  Deterioration - in need of management  TREND:  Declining  OWNERTYPE  Bowl barrow 300m south east of Hyford Cottage, Wool  DESIGNATION:  Scheduled Monument (No.1015894)  CONDITION:  Generally unsatisfactory with major localised problems  Principal Heritage at Risk Adviser  0117 975 0700  STIE NAME:  Bowl barrow 300m south east of Hyford Cottage, Wool  DESIGNATION:  Scheduled Monument (No.1015894)  CONDITION:  Generally unsatisfactory with major localised problems  PRINCIPAL VULNERABILITY:  Scrub/tree growth  TREND:  Declining  OWNERTYPE  Private	PRINCIPAL VULNERABILITY:	Arable ploughing	TREND:	Declining
DESIGNATION:  Scheduled Monument (No.1002765)  CONDITION:  Generally unsatisfactory with major localised problems  PRINCIPAL VULNERABILITY:  Extensive animal burrowing  TREND: Declining  OWNER TYPE  Government or Agency  CONTACT: Principal Heritage at Risk Adviser  0117 975 0700  SITE NAME: Bindon Abbey (site), Wool  BESIGNATION: Scheduled Monument (No.1002703)  CONDITION: Generally unsatisfactory with major localised problems  PRINCIPAL VULNERABILITY: Deterioration - in need of management  TREND: Declining  OWNER TYPE: Private  Bowl barrow 300m south east of Hyford Cottage, Wool  DESIGNATION: Scheduled Monument (No.1015894)  CONDITION: Generally unsatisfactory with major localised problems  PRINCIPAL VULNERABILITY: DESIGNATION: Scheduled Monument (No.1015894)  CONDITION: Generally unsatisfactory with major localised problems  PRINCIPAL VULNERABILITY: Scrub/tree growth TREND: Declining OWNER TYPE: Private  Principal Heritage at Risk Adviser	OWNER TYPE:	Private	CONTACT:	
With major localised problems  PRINCIPAL VULNERABILITY: Extensive animal burrowing  OWNER TYPE: Government or Agency  Bindon Abbey (site), Wool  SITE NAME: Bindon Abbey (site), Wool  DESIGNATION: Scheduled Monument (No.1002703)  CONDITION: Generally unsatisfactory with major localised problems  PRINCIPAL VULNERABILITY: Deterioration - in need of management  Private  CONTACT: Principal Heritage at Risk Adviser  0117 975 0700  SITE NAME: Bowl barrow 300m south east of Hyford Cottage, Wool  DESIGNATION: Scheduled Monument (No.1015894)  DESIGNATION: Generally unsatisfactory with major localised problems  PRINCIPAL VULNERABILITY: OCNDITION: Generally unsatisfactory with major localised problems  PRINCIPAL VULNERABILITY: Scrub/tree growth  TREND: Declining  OWNER TYPE: Private  Private  TREND: Declining  OWNER TYPE: Private	SITE NAME:	Drove Hill round barrows, Winfrith Newbu	rgh	
Government or Agency  Bindon Abbey (site), Wool  DESIGNATION:  Scheduled Monument (No.1002703)  Deterioration - in need of management  ONTACT:  Principal Heritage at Risk Adviser 0117 975 0700  Generally unsatisfactory with major localised problems  PRINCIPAL VULNERABILITY:  Deterioration - in need of management  TREND: Detlining  OWNERTYPE  Bowl barrow 300m south east of Hyford Cottage, Wool  DESIGNATION:  Scheduled Monument (No.1015894)  CONDITION: Generally unsatisfactory with major localised problems  PRINCIPAL VULNERABILITY: DECLINING  Generally unsatisfactory with major localised problems  PRINCIPAL VULNERABILITY: Declining  OWNERTYPE  Private  Private  Principal Heritage at Risk Adviser	DESIGNATION:	Scheduled Monument (No.1002765)	CONDITION:	·
Bindon Abbey (site), Wool  DESIGNATION: Scheduled Monument (No.1002703) CONDITION: Generally unsatisfactory with major localised problems  PRINCIPAL VULNERABILITY: Deterioration - in need of management TREND: Declining  OWNERTYPE: Private CONTACT: Principal Heritage at Risk Adviser  0117 975 0700  SITE NAME: Bowl barrow 300m south east of Hyford Cottage, Wool  DESIGNATION: Scheduled Monument (No.1015894) CONDITION: Generally unsatisfactory with major localised problems  PRINCIPAL VULNERABILITY: Scrub/tree growth TREND: Declining  OWNERTYPE: Private CONTACT: Principal Heritage at Risk Adviser	PRINCIPAL VULNERABILITY:	Extensive animal burrowing	TREND:	Declining
DESIGNATION:  Scheduled Monument (No.1002703)  CONDITION:  Generally unsatisfactory with major localised problems  PRINCIPAL VULNERABILITY:  Deterioration - in need of management  TREND:  Declining  CONTACT:  Principal Heritage at Risk Adviser  0117 975 0700  SITE NAME:  Bowl barrow 300m south east of Hyford Cottage, Wool  DESIGNATION:  Scheduled Monument (No.1015894)  CONDITION:  Generally unsatisfactory with major localised problems  PRINCIPAL VULNERABILITY:  Scrub/tree growth  TREND:  Declining  OWNER TYPE:  Private  CONTACT:  Principal Heritage at Risk Adviser	OWNER TYPE:	Government or Agency	CONTACT:	, 0
with major localised problems  PRINCIPAL VULNERABILITY: Deterioration - in need of management  TREND: Declining  OWNER TYPE: Private  Private  Bowl barrow 300m south east of Hyford Cottage, Wool  DESIGNATION: Scheduled Monument (No.1015894)  Scheduled Monument (No.1015894)  PRINCIPAL VULNERABILITY: Scrub/tree growth  TREND: Declining  OWNER TYPE: Private  With major localised problems  TREND: Declining  OWNER TYPE: Private  Principal Heritage at Risk Adviser	SITE NAME:	Bindon Abbey (site), Wool		
PRINCIPAL VULNERABILITY:  Deterioration - in need of management  TREND:  Declining  CONTACT:  Principal Heritage at Risk Adviser  0117 975 0700  Bowl barrow 300m south east of Hyford Cottage, Wool  DESIGNATION:  Scheduled Monument (No.1015894)  CONDITION:  Generally unsatisfactory with major localised problems  PRINCIPAL VULNERABILITY:  Scrub/tree growth  TREND:  Declining  OWNER TYPE:  Private  Private  CONTACT:  Principal Heritage at Risk Adviser	DESIGNATION:	Scheduled Monument (No.1002703)	CONDITION:	
Bowl barrow 300m south east of Hyford Cottage, Wool  DESIGNATION: Scheduled Monument (No.1015894) CONDITION: Generally unsatisfactory with major localised problems  PRINCIPAL VULNERABILITY: Scrub/tree growth TREND: Declining  OWNER TYPE: Private CONTACT: Principal Heritage at Risk Adviser	PRINCIPAL VULNERABILITY:	Deterioration - in need of management	TREND:	
DESIGNATION: Scheduled Monument (No.1015894) CONDITION: Generally unsatisfactory with major localised problems  PRINCIPAL VULNERABILITY: Scrub/tree growth TREND: Declining  OWNER TYPE: Private CONTACT: Principal Heritage at Risk Adviser	OWNER TYPE:	Private	CONTACT:	
with major localised problems  PRINCIPAL VULNERABILITY: Scrub/tree growth TREND: Declining  OWNER TYPE: Private CONTACT: Principal Heritage at Risk Adviser	SITE NAME:	Bowl barrow 300m south east of Hyford Co	ottage,Wool	
OWNERTYPE: Private contact: Principal Heritage at Risk Adviser	DESIGNATION:	Scheduled Monument (No.1015894)	CONDITION:	
	PRINCIPAL VULNERABILITY:	Scrub/tree growth	TREND:	Declining
0117 975 0700	OWNER TYPE:	Private	CONTACT:	-
				0117 075 0700

- A Immediate risk of further rapid deterioration or loss of fabric; no solution agreed.

  B Immediate risk of further rapid deterioration or loss of fabric; solution agreed but not yet implemented.
- C Slow decay; no solution agreed.
- D Slow decay; solution agreed but not yet implemented.
- E Under repair or in fair to good repair, but no user identified; or under threat of vacancy with no obvious new user (applicable only to buildings capable of beneficial use).
- F Repair scheme in progress and (where applicable) end use or user identified; functionally redundant buildings with new use agreed but not yet implemented.

SITE NAME:	Bowl barrow 380m north west of Hyford C	Cottage, Wool	
DESIGNATION:	Scheduled Monument (No.1015895)	CONDITION:	Generally unsatisfactory
			with major localised problems
PRINCIPAL VULNERABILITY:	Scrub/tree growth	TREND:	Declining
OWNER TYPE:	Private	CONTACT:	Principal Heritage at Risk Adviser 0117 975 0700
			0117 773 0700
TITE NAME:	Bowl barrow on Emmett's Hill, Worth Matr	avers	
DESIGNATION:	Scheduled Monument (No.1017268)	CONDITION:	Extensive significant problems
PRINCIPAL VULNERABILITY:	Coastal erosion	TREND:	Declining
OWNER TYPE:	Other	CONTACT:	Principal Heritage at Risk Adviser 0117 975 0700
SITE NAME:	Acton		
DESIGNATION:	Conservation Area	CONDITION:	At risk
VULNERABILITY:	Unknown	TREND:	Deteriorating
CONTACT:	Benjamin Webb (LPA) 01929 556 561	NEW ENTRY?:	No
SITE NAME:	Chaldon Herring		
	Conservation Area	COLIDITION	At risk
DESIGNATION:	Unknown	CONDITION:	No significant change
vulnerability: Contact:	Benjamin Webb (LPA) 01929 556 561	TREND:  NEW ENTRY?:	No significant change
SONIACI.	Deligariii 77000 (E177) 01727 000 001	THE VV EINTINES.	110
SITE NAME:	East Lulworth		
DESIGNATION:	Conservation Area	CONDITION:	At risk
VULNERABILITY:	Unknown	TREND:	Improving
CONTACT:	Benjamin Webb (LPA) 01929 556 561	NEW ENTRY?:	No
SITE NAME:	Kimmeridge		
DESIGNATION:	Conservation Area	CONDITION:	At risk
VULNERABILITY:	Unknown	TREND:	No significant change
CONTACT:	Benjamin Webb (LPA) 01929 556 561	NEW ENTRY?:	No
	Wareham and Stoborough		
SITE NAME:	Trai chain and scopor sugn		
	Conservation Area	CONDITION:	At risk
DESIGNATION:	-	CONDITION: TREND:	At risk Improving
SITE NAME:  DESIGNATION:  VULNERABILITY:  CONTACT:	Conservation Area		
DESIGNATION: VULNERABILITY:	Conservation Area Unknown	TREND:	Improving
DESIGNATION: VULNERABILITY: CONTACT:	Conservation Area Unknown Benjamin Webb (LPA) 01929 556 561	TREND:	Improving
DESIGNATION: VULNERABILITY: CONTACT: SITE NAME:	Conservation Area Unknown Benjamin Webb (LPA) 01929 556 561  West Lulworth	TREND: NEW ENTRY?:	Improving No



Literary and Scientific Institute, SITE NAME: East Street,

Bridport

DESIGNATION: Listed Building Grade II\*, CA Poor CONDITION:

OCCUPANCY: Vacant C (C) PRIORITY:

OWNERTYPE: Local authority

Founded 1835 as Mechanics Institute and reconstituted 1855 as Literary and Scientific Institute. A local trust is carrying out project development work grant aided by English Heritage which includes a condition survey and a feasibility study exploring the viability of using the building for community purposes.

Contact: Principal Heritage at Risk Adviser 0117 975 0700

# PRIORITY (FOR BUILDINGS)

- A Immediate risk of further rapid deterioration or loss of fabric; no solution agreed.

  B Immediate risk of further rapid deterioration or loss of fabric; solution agreed but not yet implemented.
- C Slow decay; no solution agreed.
- D Slow decay; solution agreed but not yet implemented.
- Under repair or in fair to good repair, but no user identified; or under threat of vacancy with no obvious new user (applicable only to buildings capable of beneficial use).
- Repair scheme in progress and (where applicable) end use or user identified; functionally redundant buildings with new use agreed but not yet implemented.

# NOTE: 2011 priority categories are given in brackets.

#### **ABBREVIATIONS**

Messrs Norman goods warehouse, SITE NAME: Station Road. West Bay, Bridport DESIGNATION: Listed Building Grade II\* Fair CONDITION:

C18, possibly older. Former bonded stores. Vacant. Owner has identified potential end use and is in discussion with Local Planning Authority and English Heritage.

Vacant OCCUPANCY: E(E)PRIORITY: Private OWNER TYPE:

Contact: Principal Heritage at Risk Adviser 0117 975 0700



The Riding School, SITE NAME: Wolfeton Manor. Wolfeton, Charminster

DESIGNATION: Listed Building Grade II\*, CA

Very bad CONDITION: Part occupied OCCUPANCY: E (D) PRIORITY:

Trust

One of the oldest surviving riding schools in England, late CI6. Currently used as a barn. In Trust ownership. First phase of major repairs started early 2012, grant aided by English Heritage.

Contact: Principal Heritage at Risk Adviser 0117 975 0700

Marshwood Castle, SITE NAME: Marshwood

DESIGNATION: Listed Building Grade I, SM CONDITION: N/A OCCUPANCY:

OWNERTYPE: Private

C(C)

PRIORITY:

The site comprises a rectangular earthwork enclosure with a moat (partly filled). There are substantial remains of the internal ramparts and the motte. These masonry structures require consolidation and careful ongoing management.

Contact: Principal Heritage at Risk Adviser 0117 975 0700



Remains of Old Parish Church SITE NAME: of St Mary Magdalene, North Wootton

DESIGNATION: Listed Building Grade II\*, SM

CONDITION: Poor N/A D(D)PRIORITY-Private OWNER TYPE:

West tower of former parish church. Early CI5. The nave and chancel were demolished circa 1883 when the CI9 church was built. Ivy which encased the structure was removed in 2011 and a condition survey and proposals for its consolidation are underway in discussion with English Heritage.

Contact: Principal Heritage at Risk Adviser 0117 975 0700



Cart shed and stables SITE NAME:

> 10 metres south of Waddon House, Portesham

DESIGNATION: Listed Building Grade II\*

CONDITION: Poor Vacant OCCUPANCY: D (D) PRIORITY-OWNERTYPE: Private Former stables and cart shed, dated 1702. Currently disused with roof temporarily protected. Application for repair and conversion to holiday let use has been approved. Roof has been made temporarily weathertight and intended to be re-thatched shortly.

Contact: Principal Heritage at Risk Adviser 0117 975 0700



Sherborne House. SITE NAME:

> Newland, Sherborne

DESIGNATION: Listed Building Grade I, CA

Fair CONDITION:

Part occupied

PRIORITY: F(D)

OWNERTYPE: Local authority

House circa 1720. Former girls' school. An application for planning permission for gallery/office use has been approved and proposed new development at the rear is subject to a section 106 agreement, securing repairs to Sherborne House. Work commenced on site in early 2012 and repairs to the house are now proceeding.

Contact: Principal Heritage at Risk Adviser 0117 975 0700

#### PRIORITY (FOR BUILDINGS)

- Immediate risk of further rapid deterioration or loss of fabric; no solution agreed.
- Immediate risk of further rapid deterioration or loss of fabric; solution agreed but not yet implemented.
- C Slow decay; no solution agreed.
- D Slow decay; solution agreed but not yet implemented.
- Under repair or in fair to good repair, but no user identified; or under threat of vacancy with no obvious new user (applicable only to buildings capable of beneficial use).
- Repair scheme in progress Repair scheme in progress and (where applicable) end use or user identified; functionally redundant buildings with new use agreed but not yet implemented.

NOTE: 2011 priority categories are given in brackets

# **ABBREVIATIONS**

CA LB LPA NP RPG SM Conservation Area Conservation Area Listed Building Local Planning Authority National Park Registered Park and Garden Scheduled Monument UA WHS Unitary Authority World Heritage Site



Tithe Barn. SITE NAME: Church Lane, Sydling St Nicholas

DESIGNATION: Listed Building Grade II\*, SM

CONDITION: Vacant OCCUPANCY:

B (New entry) RIORITY:

Private OWNER TYPE:

Impressive CI6 barn. It has an interesting constructional history and is part of an important complex of historic buildings. Its gradual deterioration has recently shown signs of accelerating with the loss of an area of roof covering. Approval of planning permission for change of use to community events has been granted and works in connection with scheduled monument consent still under discussion.

Contact: Principal Heritage at Risk Adviser 0117 975 0700



SITE NAME: Stable Block immediately south east of Little Toller Farm. Toller Fratrum

DESIGNATION: Listed Building Grade II\*

Very bad CONDITION: Vacant OCCUPANCY: A(A)PRIORITY: OWNER TYPE: Private

Mid CI6 stable building, forming part of a working farm but currently disused. The thatch is in a very degraded state leading to partial collapse of the roof and rear wall structure at end of 2011. The building is now scaffolded with a temporary roof structure whilst the local authority and English Heritage is discussing the need for urgent repairs with the owner and exploring possible sources of grant aid.

Contact: Principal Heritage at Risk Adviser 0117 975 0700



Former Methodist Chapel, SITE NAME: Dorchester Road, Tolpuddle

Listed Building Grade II\*, CA DESIGNATION:

Poor CONDITION: N/A OCCUPANCY: PRIORITY: C(C)OWNERTYPE: Private

Methodist church, circa 1818, and the meeting place of the Tolpuddle Martyrs. Discussions are ongoing between West Dorset District Council and the owner, who has indicated a willingness to sell the site, to find an appropriate use for the building.

Contact: Principal Heritage at Risk Adviser 0117 975 0700



Parish Church of St Lawrence, SITE NAME: **Folke** 

DESIGNATION: Listed Place of Worship Grade I

Very bad CONDITION: F (B) PRIORITY:

Religious organisation OWNER TYPE:

Church built 1628, restored 1875. High castellated parapets with stone tile and Welsh slate roofs. Very good Jacobean interior. Stone tile nave roofs failing and all four abutments of slate aisle roofs have temporary sheeting in place as also failing. A Repair Grant for Places of Worship has been offered for roof repairs. Works due to start in 2012.

Contact: Principal Heritage at Risk Adviser 0117 975 0700



Church of St Mary, SITE NAME: Mosterton

DESIGNATION: Listed Place of Worship Grade II

Very bad CONDITION: B (New entry) PRIORITY:

owner type: Religious organisation

Parish church built in 1833 by Edmund Pearce on a new site. The historic nave roof has been replaced with an asbestos sheet roof finish with a suspended ceiling and is in poor condition. The stonework to the diminutive west tower is also in poor condition, particularly to the south side. This is due to extensive cement pointing and patch repairs which are failing. A Repair Grant for Place's of Worship has been offered for repairs to the tower.

Contact: Principal Heritage at Risk Adviser 0117 975 0700

	P
SITE NAME:	E

#### Barrow east of Burnt House Bottom, Alton Pancras

DESIGNATION:	Scheduled Monument (No.1002862)	CONDITION:	Generally unsatisfactory
			with major localised problems
PRINCIPAL VULNERABILITY:	Arable clipping	TREND:	Declining
OWNER TYPE:	Private	CONTACT:	Principal Heritage at Risk Adviser
			0117 975 0700

#### Earthwork 80yds (70m) long north west of Coombe Bottom, Askerswell

DESIGNATION:	Scheduled Monument (No.1002734)	CONDITION:	Extensive significant problems
PRINCIPAL VULNERABILITY:	Arable ploughing	TREND:	Declining
OWNER TYPE:	Private	CONTACT:	Principal Heritage at Risk Adviser
			0117 975 0700

#### PRIORITY (FOR BUILDINGS)

SITE NAME

- Immediate risk of further rapid deterioration or loss of fabric; no solution agreed.
- Immediate risk of further rapid deterioration or loss of fabric; solution agreed but not yet implemented.
- C Slow decay; no solution agreed.
- D Slow decay; solution agreed but not yet implemented.
- Under repair or in fair to good repair, but no user identified; or under threat of vacancy with no obvious new user (applicable only to buildings capable of beneficial use).
- Repair scheme in progress Repair scheme in progress and (where applicable) end use or user identified; functionally redundant buildings with new use agreed but not yet implemented.

#### NOTE: 2011 priority categories are given in brackets

#### **ABBREVIATIONS** CA LB LPA NP RPG SM Conservation Area Conservation Area Listed Building Local Planning Authority National Park Registered Park and Garden Scheduled Monument UA WHS Unitary Authority World Heritage Site

SITE NAME:	Group of three round barrows west of Tw	o Gates, Askerswe	ell
DESIGNATION:	Scheduled Monument (No.1002736)	CONDITION:	Extensive significant problems
PRINCIPAL VULNERABILITY:	Arable ploughing	TREND:	Declining
OWNER TYPE:	Private	CONTACT:	Principal Heritage at Risk Adviser
			0117 975 0700
SITE NAME:	Round barrow north west of Coombe Bot	ttom, Askerswell	
DESIGNATION:	Scheduled Monument (No.1003061)	CONDITION:	Generally unsatisfactory with major localised problems
PRINCIPAL VULNERABILITY:	Extensive vehicle damage/erosion	TREND:	Declining
OWNER TYPE:	Private	CONTACT:	Principal Heritage at Risk Adviser 0117 975 0700
SITE NAME:	Bowl barrow on Beaminster Down 530m s	south east of East	Axnoller Farm, Beaminster
DESIGNATION:	Scheduled Monument (No.1015049)	CONDITION:	Generally unsatisfactory with major localised problems
PRINCIPAL VULNERABILITY:	Arable clipping	TREND:	Declining
OWNER TYPE:	Private	CONTACT:	Principal Heritage at Risk Adviser 0117 975 0700
SITE NAME:	Bowl barrow on Beaminster Down 770m	north east of High	er Meerhay Farm, Beaminster
DESIGNATION:	Scheduled Monument (No.1015050)	CONDITION:	Generally unsatisfactory with major localised problems
PRINCIPAL VULNERABILITY:	Arable clipping	TREND:	Declining
OWNER TYPE:	Private	CONTACT:	Principal Heritage at Risk Adviser 0117 975 0700
SITE NAME:	Barrow east of Red Barn, Bradford Peverel	I	
DESIGNATION:	Scheduled Monument (No.1002815)	CONDITION:	Extensive significant problems
PRINCIPAL VULNERABILITY:	Arable ploughing	TREND:	Declining
OWNER TYPE:	Private	CONTACT:	Principal Heritage at Risk Adviser 0117 975 0700
SITE NAME:	Barrow near Higher Skippet Farm, Bradfor	d Peverell	
DESIGNATION:	Scheduled Monument (No.1002819)	CONDITION:	Extensive significant problems
PRINCIPAL VULNERABILITY:	Arable ploughing	TREND:	Declining
OWNER TYPE:	Other	CONTACT:	Principal Heritage at Risk Adviser 0117 975 0700
SITE NAME:	Bell barrow in Highfield Plantation and two Bradford Peverell	bowl barrows im	mediately north west of Forty Acre Plan
DESIGNATION:	Scheduled Monument (No.1019415)	CONDITION:	Generally unsatisfactory with major localised problems
PRINCIPAL VULNERABILITY:	Arable ploughing	TREND:	Declining
OWNER TYPE:	Private	CONTACT:	Principal Heritage at Risk Adviser 0117 975 0700
SITE NAME:	Bowl barrow 380m west of Whitfield Farn	n, Bradford Pevere	II
designation:	Scheduled Monument (No.1019639)	CONDITION:	Generally unsatisfactory with major localised problems
			D 1: :
PRINCIPAL VULNERABILITY:	Arable clipping Private	TREND:	Declining Principal Heritage at Risk Adviser

- A Immediate risk of further rapid deterioration or loss of fabric; no solution agreed.
   B Immediate risk of further rapid deterioration or loss of fabric; solution agreed but not yet implemented.
- C Slow decay; no solution agreed.
- but not yet implemented.
- E Under repair or in fair to good repair, but no user identified; or under threat of vacancy with no obvious new user (applicable only to buildings capable of beneficial use).
- Repair scheme in progress and (where applicable) end use or user identified; functionally redundant buildings with new use agreed but not yet implemented.

2011 priority categories are given in brackets.

ITE NAME:	Discontinuous surviving sections of Roman	aqueduct, Bradfo	rd Peverell
DESIGNATION:	Scheduled Monument (No.1002730)	CONDITION:	Extensive significant problems
PRINCIPAL VULNERABILITY:	Arable clipping	TREND:	Declining
DWNER TYPE:	Other	CONTACT:	Principal Heritage at Risk Adviser 0117 975 0700
ITE NAME:	Group of barrows in Seven Barrow Plantat	ion, Bradford Peve	rell
DESIGNATION:	Scheduled Monument (No.1002812)	CONDITION:	Generally unsatisfactory
JESIGNATION.	Scheduled Fioridifient (140.1002012)	CONDITION.	with major localised problems
PRINCIPAL VULNERABILITY:	Extensive animal burrowing	TREND:	Declining
DWNER TYPE:	Private	CONTACT:	Principal Heritage at Risk Adviser
			0117 975 0700
SITE NAME:	Long barrow and four bowl barrows 500m	north west of W	hitfield Farm, Bradford Peverell
DESIGNATION:	Scheduled Monument (No.1019416)	CONDITION:	Extensive significant problems
PRINCIPAL VULNERABILITY:	Arable ploughing	TREND:	Declining
OWNER TYPE:	Private	CONTACT:	Principal Heritage at Risk Adviser 0117 975 0700
ITE NAME:	Culliford Tree long barrow and group of ro	und barrows, Broa	admayne
DESIGNATION:	Scheduled Monument (No.1003304)	CONDITION:	Generally unsatisfactory
	1	CST. ISTRICTA	with major localised problems
PRINCIPAL VULNERABILITY:	Arable ploughing	TREND:	Declining
OWNER TYPE:	Other	CONTACT:	Principal Heritage at Risk Adviser 0117 975 0700
SITE NAME:	Oval barrow and three bowl barrows 250r	n and 330m south	of Whitcombe Barn, Broadmayne
DESIGNATION:	Scheduled Monument (No.1019414)	CONDITION:	Extensive significant problems
PRINCIPAL VULNERABILITY:	Arable ploughing	TREND:	Declining Declining
DWNER TYPE:	Private	CONTACT:	Principal Heritage at Risk Advise
			0117 975 0700
ITE NAME:	Two bowl barrows on Lord's Down 580m	south east of Crav	wthorne Farm, Burleston
DESIGNATION:	Scheduled Monument (No.1017277)	CONDITION:	Extensive significant problems
PRINCIPAL VULNERABILITY:	Arable ploughing	TREND:	Declining
OWNER TYPE:	Other	CONTACT:	Principal Heritage at Risk Adviser 0117 975 0700
SITE NAME:	Bowl barrow on Wood Hill 310m north east of Cowden, Charminster		
DESIGNATION:	Scheduled Monument (No.1019395)	CONDITION:	Extensive significant problems
PRINCIPAL VULNERABILITY:	Arable ploughing	TREND:	Declining Declining
OWNER TYPE:	Private Proagrang	CONTACT:	Principal Heritage at Risk Adviser
			0117 975 0700
ITE NAME:	Round barrow east of Forston Farm, Char	minster	
DESIGNATION:	Scheduled Monument (No.1002851)	CONDITION:	Extensive significant problems
	A  -  -  -  -  -  -  -  -  -  -  -  -	TDENE	Declining
PRINCIPAL VULNERABILITY:	Arable ploughing	TREND:	Decilining
PRINCIPAL VULNERABILITY:	Other	CONTACT:	Principal Heritage at Risk Adviser 0117 975 0700

- A Immediate risk of further rapid deterioration or loss of fabric; no solution agreed.

  B Immediate risk of further rapid deterioration or loss of fabric; solution agreed but not yet implemented.
- C Slow decay; no solution agreed.
- D Slow decay; solution agreed but not yet implemented.
- E Under repair or in fair to good repair, but no user identified; or under threat of vacancy with no obvious new user (applicable only to buildings capable of beneficial use).
- F Repair scheme in progress and (where applicable) end use or user identified; functionally redundant buildings with new use agreed but not yet implemented.

with major localised problems Destining Dether  COMECT Dethining Dether  COMECT Dethining Dether  COMECT Dethining D	SITE NAME:	Earthwork and ancient fields south east of	Lyscombe Botton	n, Cheselbourne
ределителення по Declaring other control Principal Heritage at Risk Adviser 0117-975-0700  TREADER Of Tread Monument (No.1002877)  TREADER OF	DESIGNATION:	Scheduled Monument (No.1002456)	CONDITION:	·
Other Contract: Principal Heritage at Risk Adviser 0117 975 0700  Group of round barrows north east of Hog Leaze, Cheselbourne  Scheduled Monument (No.1002877) CONDITION  Arable ploughing TREAD Declining  Other Contract: Principal Heritage at Risk Adviser 0117 975 0700  REMANDER: Round barrow on Cheselbourne West Down, Cheselbourne  BREMANDER: Declining  CONTRACT: Principal Heritage at Risk Adviser 0117 975 0700  THE NAME: Bowl barrow 360m south of Compton Barri, Compton Valence  BRESONATION: Scheduled Monument (No.1019741) CONDITION  BREDONAL ARRANGER: Principal Heritage at Risk Adviser 0117 975 0700  THE NAME: Settlement south east of Soaper's Hill Plantation, Compton Valence  BREDONAL ARRANGER: Scheduled Monument (No.1003234) CONDITION Extensive significant problems  BREDONAL ARRANGER: Cheselbourne  Contract: Principal Heritage at Risk Adviser 0117 975 0700  THE NAME: Settlement south east of Dennet's Bottom Barri, Dewlish  BREDONAL ARRANGER: Cheselbourne  Bredon Arrable ploughing TREND Declining  CONTRACT: Principal Heritage at Risk Adviser 0117 975 0700  THE NAME: Bowl barrow 450m east of Dennet's Bottom Barri, Dewlish  BREDONAL ARRANGER: Cheselbourne  Bredon Arrable ploughing TREND Declining  CONTRACT: Principal Heritage at Risk Adviser 0117 975 0700  THE NAME: Bowl barrow 450m cast of Dennet's Bottom Barri, Dewlish  BREDONAL ARRANGER: Cheselbourne  Bredon Arrable ploughing TREND Declining  CONTRACT: Principal Heritage at Risk Adviser 0117 975 0700  THE NAME: Cheselbourne  Contract: Principal	PRINCIPAL VULNERABILITY:	Extensive animal burrowing	TREND:	· ·
Scheduled Monument (No.1002877) CIRCULTURE STREET S	OWNER TYPE:		CONTACT:	Principal Heritage at Risk Adviser
RENDEWLYLLIERABLETT:  Arable ploughing Other Oth	SITE NAME:	Group of round barrows north east of Ho	g Leaze, Cheselbo	urne
Constant:  Constant:  Constant:  Constant:  Round barrow on Cheselbourne West Down, Cheselbourne  Basicial Values and Monument (No.1002878)  Constant:  Scheduled Monument (No.1002878)  Constant:  Arable ploughing  Constant:  Constant:  Arable ploughing  Constant:  Constant:  Constant:  Arable ploughing  Constant:  Constant:  Constant:  Principal Heritage at Risk Adviser (117 975 0700)  Bowl barrow 360m south of Compton Barn, Compton Valence  Basicial Values Againt:  Arable ploughing  Constant:  Constant:  Arable ploughing  Constant:	DESIGNATION:	Scheduled Monument (No.1002877)	CONDITION:	Extensive significant problems
Round barrow on Cheselbourne West Down, Cheselbourne  RESERVATION Scheduled Monument (No.1002878) CONJUNION Extensive significant problems  RESERVATION Arable ploughing TIRED Declining  RESERVATION OTHER  Bowl barrow 360m south of Compton Barn, Compton Valence  RESERVATION Scheduled Monument (No.1019741) CONDITION TIRED Declining  RESERVATION Arable ploughing TIRED Declining  RESERVATION Private CONTACT Private	PRINCIPAL VULNERABILITY:	Arable ploughing	TREND:	e
Scheduled Monument (No.1002878)  CONDITION  Extensive significant problems  Declining  Declining  Declining  Declining  Principal Heritage at Risk Adviser  O117 975 0700  Extensive significant problems  Declining  Principal Heritage at Risk Adviser  O117 975 0700  Extensive significant problems  Declining  Declining  Extensive significant problems  Extensive significant problems  Extensive significant problems  Declining  Declining  Principal Heritage at Risk Adviser  O117 975 0700  Extensive significant problems  Extensive significant problems  Declining  Declining  Principal Heritage at Risk Adviser  O117 975 0700  Extensive significant problems  Declining  Declining  Declin	OWNER TYPE:	Other	CONTACT:	Principal Heritage at Risk Adviser 0117 975 0700
Arable ploughing TREND: Declining CONTACT: Principal Heritage at Risk Adviser 0117 975 0700  THE NAME: Bowl barrow 360m south of Compton Barn, Compton Valence  SESONATION: Scheduled Monument (No.1019741) CONDITION: Extensive significant problems Declining Principal Heritage at Risk Adviser 0117 975 0700  THE NAME: Settlement south east of Soaper's Hill Plantation, Compton Valence  SESONATION: Scheduled Monument (No.1003234) CONDITION: Extensive significant problems Principal Heritage at Risk Adviser 0117 975 0700  THE NAME: Settlement south east of Soaper's Hill Plantation, Compton Valence  SESONATION: Scheduled Monument (No.1003234) CONDITION: Extensive significant problems Declining  THENDE: Declining  TH	SITE NAME:	Round barrow on Cheselbourne West Dov	wn, Cheselbourne	
Downer Type  Other  Oth	DESIGNATION:	Scheduled Monument (No.1002878)	CONDITION:	Extensive significant problems
Bowl barrow 360m south of Compton Barn, Compton Valence  Scheduled Monument (No.1019741)  CONDITION: Extensive significant problems  RENCHAULAREABILITY: Arable ploughing TREND: Declining  Declining  Private CONTACE: Principal Heritage at Risk Adviser  0117 975 0700  THE NAME: Settlement south east of Soaper's Hill Plantation, Compton Valence  BESCANTION: Scheduled Monument (No.1003234)  CONDITION: Extensive significant problems  RENCHAULAREABILITY: Arable ploughing TREND: Declining  CONTACE: Principal Heritage at Risk Adviser  0117 975 0700  THE NAME: Bowl barrow 450m east of Dennet's Bottom Barn, Dewlish  Sescantion: Scheduled Monument (No.1015427)  CONDITION: Extensive significant problems  RENCHAULAREABILITY: Arable ploughing TREND: Declining  SWAREATIVE: Other CONTACE: Principal Heritage at Risk Adviser  0117 975 0700  THE NAME: Bowl barrow 550m WNW of West End Barn, Dewlish  SESCANTION: Scheduled Monument (No.1015032)  CONTACE: Principal Heritage at Risk Adviser  0117 975 0700  THE NAME: Bowl barrow 550m WNW of West End Barn, Dewlish  SESCANTION: Scheduled Monument (No.1015032)  CONTACE: Principal Heritage at Risk Adviser  0117 975 0700  THE NAME: Bowl barrow 550m WNW of West End Barn, Dewlish  SESCANTION: Scheduled Monument (No.1015032)  CONTACE: Principal Heritage at Risk Adviser  0117 975 0700  THE NAME: Barthwork east of Stake Farm, East Chelborough  Scheduled Monument (No.1002845)  CONTACE: CONTACE: Principal Heritage at Risk Adviser  0117 975 0700  THE NAME: Barthwork east of Stake Farm, East Chelborough  Scheduled Monument (No.1002845)  CONTACE: Principal Heritage at Risk Adviser  0117 975 0700  THE NAME: Barthwork east of Stake Farm, East Chelborough  Scheduled Monument (No.1002845)  CONTACE: Principal Heritage at Risk Adviser  0117 975 0700	PRINCIPAL VULNERABILITY:	Arable ploughing	TREND:	0
Scheduled Monument (No.1019741)  CONDITION  Arable ploughing  Private  Settlement south east of Soaper's Hill Plantation, Compton Valence  Sesconatione  Scheduled Monument (No.1003234)  CONDITION  Arable ploughing  TIEND:  Principal Heritage at Risk Adviser 0117 975 0700  Settlement south east of Soaper's Hill Plantation, Compton Valence  Sesconatione  Scheduled Monument (No.1003234)  CONDITION  Arable ploughing  TIEND:  Other  Other  Scheduled Monument (No.1015427)  CONDITION  Extensive significant problems  Principal Heritage at Risk Adviser 0117 975 0700  TIENAME:  Bowl barrow 450m east of Dennet's Bottom Barn, Dewlish  Sesconatione  Scheduled Monument (No.1015427)  CONDITION  Extensive significant problems  Principal Heritage at Risk Adviser 0117 975 0700  TIENAME:  Bowl barrow 550m WNW of West End Barn, Dewlish  Sesconatione  Scheduled Monument (No.1015032)  CONDITION  Extensive significant problems  Principal Heritage at Risk Adviser 0117 975 0700  TIENAME:  Bowl barrow 550m WNW of West End Barn, Dewlish  Sesconatione  Scheduled Monument (No.1015032)  CONDITION  Extensive significant problems  Principal Heritage at Risk Adviser 0117 975 0700  TIENAME:  Bowl barrow 550m WNW of West End Barn, Dewlish  Sesconatione  Scheduled Monument (No.1015032)  CONDITION  Extensive significant problems  Principal Heritage at Risk Adviser 0117 975 0700  TIENAME:  Bowl barrow 550m WNW of West End Barn, Dewlish  Sesconatione  Scheduled Monument (No.1015032)  CONDITION  Generally unsatisfactory with major localised problems  PRINCENAL VALUERABILITY: With major localised problems  SENDERLY VALUERABILITY: Extensive animal burrowing  TIEND: Declining  Principal Heritage at Risk Adviser 0117 975 0700	OWNER TYPE:	Other	CONTACT:	Principal Heritage at Risk Adviser 0117 975 0700
RINCIPAL VULNERABILITY: Arable ploughing TREND: Declining Principal Heritage at Risk Adviser 0117 975 0700  THE NAME: Settlement south east of Soaper's Hill Plantation, Compton Valence  SESSIGNATION: Scheduled Monument (No.1003234) CONDITION: Extensive significant problems Principal Heritage at Risk Adviser Other CONTACT: Principal Heritage at Risk Adviser 0117 975 0700  THE NAME: Bowl barrow 450m east of Dennet's Bottom Barn, Dewlish  SESSIGNATION: Scheduled Monument (No.1015427) CONDITION: Extensive significant problems PRINCIPAL VULNERABILITY: Arable ploughing TREND: Declining Principal Heritage at Risk Adviser 0117 975 0700  THE NAME: Bowl barrow 550m WNW of West End Barn, Dewlish  SESSIGNATION: Scheduled Monument (No.1015032) CONDITION: Extensive significant problems Principal Heritage at Risk Adviser 0117 975 0700  THE NAME: Bowl barrow 550m WNW of West End Barn, Dewlish  SESSIGNATION: Scheduled Monument (No.1015032) CONDITION: Extensive significant problems Principal Heritage at Risk Adviser 0117 975 0700  THE NAME: Bowl barrow 550m WNW of West End Barn, Dewlish  SESSIGNATION: Scheduled Monument (No.1015032) CONDITION: Extensive significant problems Principal Heritage at Risk Adviser 0117 975 0700  THE NAME: Barthwork east of Stake Farm, East Chelborough  SESSIGNATION: Scheduled Monument (No.1002845) CONDITION: Generally unsatisfactory with major localised problems with major localised problems Principal Heritage at Risk Adviser Ontact: Principal Heritage	SITE NAME:	Bowl barrow 360m south of Compton Bar	n, Compton Valen	се
RINCIPAL VULNERABILITY: Arable ploughing TREND: Declining Principal Heritage at Risk Adviser 0117 975 0700  THE NAME: Settlement south east of Soaper's Hill Plantation, Compton Valence  SESSIGNATION: Scheduled Monument (No.1003234) CONDITION: Extensive significant problems Principal Heritage at Risk Adviser Other CONTACT: Principal Heritage at Risk Adviser 0117 975 0700  THE NAME: Bowl barrow 450m east of Dennet's Bottom Barn, Dewlish  SESSIGNATION: Scheduled Monument (No.1015427) CONDITION: Extensive significant problems PRINCIPAL VULNERABILITY: Arable ploughing TREND: Declining Principal Heritage at Risk Adviser 0117 975 0700  THE NAME: Bowl barrow 550m WNW of West End Barn, Dewlish  SESSIGNATION: Scheduled Monument (No.1015032) CONDITION: Extensive significant problems Principal Heritage at Risk Adviser 0117 975 0700  THE NAME: Bowl barrow 550m WNW of West End Barn, Dewlish  SESSIGNATION: Scheduled Monument (No.1015032) CONDITION: Extensive significant problems Principal Heritage at Risk Adviser 0117 975 0700  THE NAME: Bowl barrow 550m WNW of West End Barn, Dewlish  SESSIGNATION: Scheduled Monument (No.1015032) CONDITION: Extensive significant problems Principal Heritage at Risk Adviser 0117 975 0700  THE NAME: Barthwork east of Stake Farm, East Chelborough  SESSIGNATION: Scheduled Monument (No.1002845) CONDITION: Generally unsatisfactory with major localised problems with major localised problems Principal Heritage at Risk Adviser Ontact: Principal Heritage	DESIGNATION:	Scheduled Monument (No.1019741)	CONDITION:	Extensive significant problems
Private CONTACT: Principal Heritage at Risk Adviser 0117 975 0700  Settlement south east of Soaper's Hill Plantation, Compton Valence  Sesignation: Scheduled Monument (No.1003234) CONDITION: Extensive significant problems  Declining TREND: Declining TREND: Declining CONTACT: Principal Heritage at Risk Adviser 0117 975 0700  Declining Principal Heritage at Risk Adviser 0117 975 0700  Scheduled Monument (No.1015427) CONDITION: Extensive significant problems  Scheduled Monument (No.1015427) CONTACT: Principal Heritage at Risk Adviser 0117 975 0700  Declining Declining TREND: Declining Principal Heritage at Risk Adviser 0117 975 0700  Declining Principal Heritage at Risk Adviser 0117 975 0700  Declining Principal Heritage at Risk Adviser 0117 975 0700  Declining Principal Heritage at Risk Adviser 0117 975 0700  Declining Principal Heritage at Risk Adviser 0117 975 0700  Declining Principal Heritage at Risk Adviser 0117 975 0700  Declining Principal Heritage at Risk Adviser 0117 975 0700  Declining Principal Heritage at Risk Adviser 0117 975 0700  Declining Principal Heritage at Risk Adviser 0117 975 0700  Declining Principal Heritage at Risk Adviser 0117 975 0700  Declining Principal Heritage at Risk Adviser 0117 975 0700  Declining Principal Heritage at Risk Adviser 0117 975 0700  Declining Principal Heritage at Risk Adviser 0117 975 0700  Declining Principal Heritage at Risk Adviser 0117 975 0700	PRINCIPAL VULNERABILITY:		TREND:	
Settlement south east of Soaper's Hill Plantation, Compton Valence  Scheduled Monument (No.1003234)  CONDITION: Extensive significant problems  RINCIPAL VULNERABILITY: Arable ploughing  Other  Other  Other  CONTACT: Principal Heritage at Risk Adviser 0117 975 0700  THE NAME  Bowl barrow 450m east of Dennet's Bottom Barn, Dewlish  SESGNATION: Scheduled Monument (No.1015427)  CONDITION: Extensive significant problems  PRINCIPAL VULNERABILITY: Arable ploughing  TREND: Declining  WARRITYPE: Other  CONTACT: Principal Heritage at Risk Adviser 0117 975 0700  THE NAME: Bowl barrow 550m WNW of West End Barn, Dewlish  SESGNATION: Scheduled Monument (No.1015032)  CONDITION: Extensive significant problems  PRINCIPAL VULNERABILITY: Arable ploughing  TREND: Declining  CONTACT: Principal Heritage at Risk Adviser 0117 975 0700  THE NAME: Earthwork east of Stake Farm, East Chelborough  Scheduled Monument (No.1002845)  CONDITION: Generally unsatisfactory with major localised problems  PRINCIPAL VULNERABILITY: Declining  CONTACT: Principal Heritage at Risk Adviser 0117 975 0700  THE NAME: Earthwork east of Stake Farm, East Chelborough  Scheduled Monument (No.1002845)  CONDITION: Generally unsatisfactory with major localised problems  PRINCIPAL VULNERABILITY: Declining  CONTACT: Principal Heritage at Risk Adviser 0117 975 0700  TREND: Declining  PRINCIPAL VULNERABILITY: Principal Heritage at Risk Adviser 0117 975 0700	OWNER TYPE:		CONTACT:	e e
Scheduled Monument (No.1003234)  Scheduled Monument (No.1003234)  Arable ploughing  TREND: Declining  Principal Heritage at Risk Adviser 0117 975 0700  TENAME: Bowl barrow 450m east of Dennet's Bottom Barn, Dewlish  Scheduled Monument (No.1015427)  Arable ploughing  TREND: Declining  Principal Heritage at Risk Adviser 0117 975 0700  TREND: Declining  Declining  TREND: Declining				0117 975 0700
Arable ploughing TREND: Declining Principal Heritage at Risk Adviser O117 975 0700  THE NAME: Bowl barrow 450m east of Dennet's Bottom Barn, Dewlish  SESIGNATION: Scheduled Monument (No.1015427) CONDITION: Extensive significant problems  RINCIPAL VULNERABILITY: Arable ploughing TREND: Declining  Declining  Declining  TREND: Declining  Declining  TREND: Declining  Declining  TREND: Declining  Declining  TREND: Declining  TREND: Declining  DECLINING  DECLINING  DECLINING  TREND: Declining  TREND: Declining  DECLINING  DECLINING  TREND: Declining  DECLINING  DECLINING  TREND: Declining  DECLINING  DECLINING  TREND: Declining  DECLINING  DECLINING  DECLINING  DECLINING  TREND: Declining  DECLINING  TREND: Declining  DECLINING  TREND: Declining  TREND: Declining  TREND: Declining  DECLINING  TREND: Declining	SITE NAME:	Settlement south east of Soaper's Hill Plant	tation, Compton V	alence
Other CONTACT: Principal Heritage at Risk Adviser 0117 975 0700  THE NAME: Bowl barrow 450m east of Dennet's Bottom Barn, Dewlish  Scheduled Monument (No.1015427) CONDITION: Extensive significant problems  RINCIPAL VULNERABILITY: Arable ploughing TREND: Declining  Declining Principal Heritage at Risk Adviser 0117 975 0700  THE NAME: Bowl barrow 550m WNW of West End Barn, Dewlish  Scheduled Monument (No.1015032) CONDITION: Extensive significant problems  RINCIPAL VULNERABILITY: Arable ploughing TREND: Declining  Declining  Declining  THEND: Declining  THEND: Declining  THEND: Declining  THEND: Other  CONTACT: Principal Heritage at Risk Adviser 0117 975 0700  THE NAME: Earthwork east of Stake Farm, East Chelborough  Scheduled Monument (No.1002845) CONDITION: Generally unsatisfactory with major localised problems  RINCIPAL VULNERABILITY: Extensive animal burrowing TREND: Declining  Declining  Declining  TREND: Declining  TREND: Declining  TREND: Declining  TREND: Declining  TREND: Declining	DESIGNATION:	Scheduled Monument (No.1003234)	CONDITION:	Extensive significant problems
Bowl barrow 450m east of Dennet's Bottom Barn, Dewlish  Scheduled Monument (No.1015427) CONDITION: Extensive significant problems  RINCIPAL VULNERABILITY: Arable ploughing TREND: Declining  Other CONTACT: Principal Heritage at Risk Adviser  0117 975 0700  THE NAME: Bowl barrow 550m WNW of West End Barn, Dewlish  SESIGNATION: Scheduled Monument (No.1015032) CONDITION: Extensive significant problems  RINCIPAL VULNERABILITY: Arable ploughing TREND: Declining  Deviner TyPE Other CONTACT: Principal Heritage at Risk Adviser  0117 975 0700  THE NAME: Earthwork east of Stake Farm, East Chelborough  SESIGNATION: Scheduled Monument (No.1002845) CONDITION: Generally unsatisfactory  with major localised problems  RINCIPAL VULNERABILITY: Extensive animal burrowing TREND: Declining  Declining  Deviner TyPE Private CONTACT: Principal Heritage at Risk Adviser	PRINCIPAL VULNERABILITY:	Arable ploughing	TREND:	Declining
Scheduled Monument (No.1015427)  CONDITION: Extensive significant problems  RINCIPAL VULNERABILITY: Arable ploughing  TREND: Declining  CONTACT: Principal Heritage at Risk Adviser  0117 975 0700  THE NAME: Bowl barrow 550m WNW of West End Barn, Dewlish  DESIGNATION: Scheduled Monument (No.1015032)  CONDITION: Extensive significant problems  RINCIPAL VULNERABILITY: Arable ploughing  TREND: Declining  Declining  Devine Other  CONTACT: Principal Heritage at Risk Adviser  0117 975 0700  THE NAME: Earthwork east of Stake Farm, East Chelborough  DESIGNATION: Scheduled Monument (No.1002845)  CONDITION: Generally unsatisfactory  with major localised problems  RINCIPAL VULNERABILITY: Extensive animal burrowing  TREND: Declining  Declining  Declining  TREND: Declining  Declining  TREND: Declining  Declining  Devine Trend: Principal Heritage at Risk Adviser  Declining  Devine Trend: Principal Heritage at Risk Adviser  Declining	OWNER TYPE:	Other	CONTACT:	
RINCIPAL VULNERABILITY: Arable ploughing TREND: Declining	SITE NAME:	Bowl barrow 450m east of Dennet's Botto	m Barn, Dewlish	
RINCIPAL VULNERABILITY: Arable ploughing TREND: Declining DWNERTYPE: Other CONTACT: Principal Heritage at Risk Adviser 0117 975 0700  Bowl barrow 550m WNW of West End Barn, Dewlish  Scheduled Monument (No.1015032) CONDITION: Extensive significant problems RINCIPAL VULNERABILITY: Arable ploughing TREND: Declining DWNERTYPE: Other CONTACT: Principal Heritage at Risk Adviser 0117 975 0700  THE NAME: Earthwork east of Stake Farm, East Chelborough  Scheduled Monument (No.1002845) CONDITION: Generally unsatisfactory with major localised problems  RINCIPAL VULNERABILITY: Extensive animal burrowing TREND: Declining DWNERTYPE: Private CONTACT: Principal Heritage at Risk Adviser	DESIGNATION:	Scheduled Monument (No.1015427)	CONDITION:	Extensive significant problems
Other Contact: Principal Heritage at Risk Adviser 0117 975 0700  Bowl barrow 550m WNW of West End Barn, Dewlish  Scheduled Monument (No.1015032) CONDITION: Extensive significant problems  RINCIPAL VULNERABILITY: Arable ploughing TREND: Declining  Declining Contact: Principal Heritage at Risk Adviser 0117 975 0700  Earthwork east of Stake Farm, East Chelborough  Scheduled Monument (No.1002845) CONDITION: Generally unsatisfactory with major localised problems  RINCIPAL VULNERABILITY: Extensive animal burrowing TREND: Declining  Declining  Declining Contact: Principal Heritage at Risk Adviser Contact Principal Heritage at Risk Adviser Contact Principal Heritage Adviser Contact Principal Heritage Adviser Contact Principal Heritage Adviser Contact Principal Heritag	PRINCIPAL VULNERABILITY:	,		
Scheduled Monument (No.1015032)  Arable ploughing  Other  Contact:  Principal Heritage at Risk Adviser 0117 975 0700  Earthwork east of Stake Farm, East Chelborough  Scheduled Monument (No.1002845)  Condition:  Generally unsatisfactory with major localised problems  Principal Heritage at Risk Adviser 0117 975 0700  Earthwork east of Stake Farm, East Chelborough  Essignation:  Scheduled Monument (No.1002845)  Condition:  Generally unsatisfactory with major localised problems  Principal Vulnerability:  Extensive animal burrowing  Trend:  Declining  OWNER TYPE:  Principal Heritage at Risk Adviser	OWNER TYPE:		CONTACT:	
RINCIPAL VULNERABILITY: Arable ploughing TREND: Declining  Owner type: Other Contact: Principal Heritage at Risk Adviser 0117 975 0700  Earthwork east of Stake Farm, East Chelborough  Scheduled Monument (No.1002845) Condition: Generally unsatisfactory with major localised problems  RINCIPAL VULNERABILITY: Extensive animal burrowing TREND: Declining  OWNER TYPE: Private Contact: Principal Heritage at Risk Adviser	SITE NAME:	Bowl barrow 550m WNW of West End Ba	rn, Dewlish	
RINCIPAL VULNERABILITY: Arable ploughing TREND: Declining  Owner type: Other Contact: Principal Heritage at Risk Adviser 0117 975 0700  Earthwork east of Stake Farm, East Chelborough  Scheduled Monument (No.1002845) Condition: Generally unsatisfactory with major localised problems  RINCIPAL VULNERABILITY: Extensive animal burrowing TREND: Declining  OWNER TYPE: Private Contact: Principal Heritage at Risk Adviser	DESIGNATION:	Scheduled Monument (No.1015032)	CONDITION:	Extensive significant problems
Earthwork east of Stake Farm, East Chelborough  Sesignation: Scheduled Monument (No.1002845) Condition: Generally unsatisfactory with major localised problems  RINCIPAL VULNERABILITY: Extensive animal burrowing TREND: Declining  Declining  Declining Contact: Principal Heritage at Risk Adviser	RINCIPAL VULNERABILITY:		TREND:	
Earthwork east of Stake Farm, East Chelborough  Scheduled Monument (No.1002845)  Scheduled Monument (No.1002845)  CONDITION: Generally unsatisfactory with major localised problems  RINCIPAL VULNERABILITY: Extensive animal burrowing  TREND: Declining	OWNER TYPE:	Other	CONTACT:	Principal Heritage at Risk Adviser
Scheduled Monument (No.1002845)  Scheduled Monument (No.1002845)  CONDITION: Generally unsatisfactory with major localised problems  RINCIPAL VULNERABILITY: Extensive animal burrowing  TREND: Declining  Declining  OWNER TYPE: Private  CONTACT: Principal Heritage at Risk Adviser				0117 975 0700
with major localised problems  RINCIPAL VULNERABILITY: Extensive animal burrowing TREND: Declining  Declining  CONTACT: Principal Heritage at Risk Adviser	SITE NAME:	Earthwork east of Stake Farm, East Chelbo	rough	
OWNERTYPE: Private CONTACT: Principal Heritage at Risk Adviser	DESIGNATION:	Scheduled Monument (No.1002845)	CONDITION:	•
·	PRINCIPAL VULNERABILITY:	Extensive animal burrowing	TREND:	
	OWNER TYPE:	Private	CONTACT:	Principal Heritage at Risk Adviser
				0117 975 0700

- A Immediate risk of further rapid deterioration or loss of fabric; no solution agreed.

  B Immediate risk of further rapid deterioration or loss of fabric; solution agreed but not yet implemented.
- C Slow decay; no solution agreed.
- D Slow decay; solution agreed but not yet implemented.
- E Under repair or in fair to good repair, but no user identified; or under threat of vacancy with no obvious new user (applicable only to buildings capable of beneficial use).
- F Repair scheme in progress and (where applicable) end use or user identified; functionally redundant buildings with new use agreed but not yet implemented.

	Bell barrow and five bowl barrows 1000m s part of the Black Down round barrow cem		
DESIGNATION:	Scheduled Monument (No.1011693)	CONDITION:	Extensive significant problems
PRINCIPAL VULNERABILITY:	Arable ploughing	TREND:	Declining
OWNER TYPE:	Other	CONTACT:	Principal Heritage at Risk Adviser 0117 975 0700
SITE NAME:	Bowl barrow 550m north east of Pitcombe Kingston Russell	Farm, part of the	Black Down round barrow cemetery,
DESIGNATION:	Scheduled Monument (No.1011694)	CONDITION:	Generally unsatisfactory with major localised problems
PRINCIPAL VULNERABILITY:	Arable clipping	TREND:	Declining
OWNER TYPE:	Other	CONTACT:	Principal Heritage at Risk Adviser 0117 975 0700
SITE NAME:	Bowl barrow 810m NNE of Whatcombe H on the south western part of Black Down,		t of the round barrow cemetery
DESIGNATION:	Scheduled Monument (No.1013845)	CONDITION:	Generally unsatisfactory with major localised problems
PRINCIPAL VULNERABILITY:	Extensive animal burrowing	TREND:	Declining
OWNER TYPE:	Other	CONTACT:	Principal Heritage at Risk Adviser 0117 975 0700
SITE NAME:	Lime kiln 800ft (245m) north west of Langt	on Cross, Langton	n Herring
DESIGNATION:	Scheduled Monument (No.1002387)	CONDITION:	Generally satisfactory but with minor localised problems
	DI		Declining
PRINCIPAL VULNERABILITY:	Plant growth	TREND:	Deciming
PRINCIPAL VULNERABILITY: OWNER TYPE:	Plant growth Private	TREND:  CONTACT:	Principal Heritage at Risk Adviser 0117 975 0700
		CONTACT:	Principal Heritage at Risk Adviser 0117 975 0700
OWNER TYPE: SITE NAME:	Private  Bowl barrow I65m NNW of White Hill Ba	CONTACT:	Principal Heritage at Risk Adviser 0117 975 0700
OWNER TYPE:	Private  Bowl barrow I65m NNW of White Hill Ba Littlebredy	CONTACT:	Principal Heritage at Risk Adviser 0117 975 0700  f the White Hill round barrow cemetery
OWNER TYPE:  SITE NAME:  DESIGNATION:	Bowl barrow I65m NNW of White Hill Ba Littlebredy Scheduled Monument (No.1013260)	contact:  rn, forming part o  condition:	Principal Heritage at Risk Adviser 0117 975 0700  f the White Hill round barrow cemetery  Extensive significant problems
OWNER TYPE:  SITE NAME:  DESIGNATION:  PRINCIPAL VULNERABILITY:	Bowl barrow 165m NNW of White Hill Ba Littlebredy Scheduled Monument (No.1013260) Arable ploughing	CONTACT:  rn, forming part o  CONDITION:  TREND:  CONTACT:	Principal Heritage at Risk Adviser 0117 975 0700  f the White Hill round barrow cemetery  Extensive significant problems Declining Principal Heritage at Risk Adviser 0117 975 0700
DWNER TYPE:  ITE NAME:  DESIGNATION:  PRINCIPAL VULNERABILITY:  DWNER TYPE:  ITE NAME:	Bowl barrow 165m NNW of White Hill Ba Littlebredy Scheduled Monument (No.1013260) Arable ploughing Other  Bowl barrow 200m south of Winterbourne	CONTACT:  rn, forming part o  CONDITION:  TREND:  CONTACT:	Principal Heritage at Risk Adviser 0117 975 0700  f the White Hill round barrow cemetery  Extensive significant problems Declining Principal Heritage at Risk Adviser 0117 975 0700
DWNER TYPE:  SITE NAME:  DESIGNATION:  PRINCIPAL VULNERABILITY:  DWNER TYPE:  SITE NAME:  DESIGNATION:	Bowl barrow 165m NNW of White Hill Ba Littlebredy Scheduled Monument (No.1013260) Arable ploughing Other  Bowl barrow 200m south of Winterbourner round barrow cemetery, Littlebredy	CONTACT:  rn, forming part o  CONDITION: TREND: CONTACT:	Principal Heritage at Risk Adviser 0117 975 0700  f the White Hill round barrow cemetery  Extensive significant problems Declining Principal Heritage at Risk Adviser 0117 975 0700  g part of the Winterbourne Poor Lot
DWNER TYPE:  JETE NAME:  DESIGNATION:  RINCIPAL VULNERABILITY:  DWNER TYPE:  JETE NAME:  DESIGNATION:  PRINCIPAL VULNERABILITY:	Bowl barrow 165m NNW of White Hill Ba Littlebredy Scheduled Monument (No.1013260) Arable ploughing Other  Bowl barrow 200m south of Winterbourner ound barrow cemetery, Littlebredy Scheduled Monument (No.1013254)	CONTACT:  rn, forming part o  CONDITION:  TREND:  CONTACT:  Poor Lot formin  CONDITION:	Principal Heritage at Risk Adviser 0117 975 0700  f the White Hill round barrow cemetery  Extensive significant problems Declining Principal Heritage at Risk Adviser 0117 975 0700  g part of the Winterbourne Poor Lot Extensive significant problems
OWNER TYPE:  SITE NAME:  DESIGNATION:  PRINCIPAL VULNERABILITY:  OWNER TYPE:	Bowl barrow 165m NNW of White Hill Ba Littlebredy Scheduled Monument (No.1013260) Arable ploughing Other  Bowl barrow 200m south of Winterbourner round barrow cemetery, Littlebredy Scheduled Monument (No.1013254) Arable ploughing	CONTACT:  rn, forming part o  CONDITION: TREND: CONTACT:  Pe Poor Lot formin  CONDITION: TREND:	Principal Heritage at Risk Adviser 0117 975 0700  f the White Hill round barrow cemetery  Extensive significant problems Declining Principal Heritage at Risk Adviser 0117 975 0700  g part of the Winterbourne Poor Lot  Extensive significant problems Declining
OWNER TYPE:  SITE NAME:  DESIGNATION: PRINCIPAL VULNERABILITY:  DWNER TYPE:  SITE NAME:  DESIGNATION: PRINCIPAL VULNERABILITY:	Bowl barrow 165m NNW of White Hill Ba Littlebredy Scheduled Monument (No.1013260) Arable ploughing Other  Bowl barrow 200m south of Winterbourner round barrow cemetery, Littlebredy Scheduled Monument (No.1013254) Arable ploughing	CONTACT:  rn, forming part o  CONDITION: TREND: CONTACT:  POOR Lot forming  CONDITION: TREND: CONTACT:	Principal Heritage at Risk Adviser 0117 975 0700  f the White Hill round barrow cemetery  Extensive significant problems Declining Principal Heritage at Risk Adviser 0117 975 0700  g part of the Winterbourne Poor Lot  Extensive significant problems Declining Principal Heritage at Risk Adviser 0117 975 0700
OWNER TYPE:  SITE NAME:  DESIGNATION: PRINCIPAL VULNERABILITY:  OWNER TYPE:  DESIGNATION: PRINCIPAL VULNERABILITY:  OWNER TYPE:	Bowl barrow 165m NNW of White Hill Ba Littlebredy Scheduled Monument (No.1013260) Arable ploughing Other  Bowl barrow 200m south of Winterbourner round barrow cemetery, Littlebredy Scheduled Monument (No.1013254) Arable ploughing Other  Bowl barrow 265m north west of White H	CONTACT:  rn, forming part o  CONDITION: TREND: CONTACT:  POOR Lot forming  CONDITION: TREND: CONTACT:	Principal Heritage at Risk Adviser 0117 975 0700  f the White Hill round barrow cemetery  Extensive significant problems Declining Principal Heritage at Risk Adviser 0117 975 0700  g part of the Winterbourne Poor Lot  Extensive significant problems Declining Principal Heritage at Risk Adviser 0117 975 0700
OWNER TYPE:  SITE NAME:  DESIGNATION:  PRINCIPAL VULNERABILITY:  OWNER TYPE:  DESIGNATION:  PRINCIPAL VULNERABILITY:  OWNER TYPE:	Bowl barrow 165m NNW of White Hill Ba Littlebredy Scheduled Monument (No.1013260) Arable ploughing Other  Bowl barrow 200m south of Winterbourner ound barrow cemetery, Littlebredy Scheduled Monument (No.1013254) Arable ploughing Other  Bowl barrow 265m north west of White Hall Barrow 265m north White Hall Barrow 265m north White Hall Barrow 265m north White Hall Barrow 265m nort	CONTACT:  rn, forming part o  CONDITION: TREND: CONTACT:  Poor Lot formin  CONDITION: TREND: CONTACT:	Principal Heritage at Risk Adviser 0117 975 0700  f the White Hill round barrow cemetery  Extensive significant problems Declining Principal Heritage at Risk Adviser 0117 975 0700  g part of the Winterbourne Poor Lot  Extensive significant problems Declining Principal Heritage at Risk Adviser 0117 975 0700  part of the White Hill round barrow cemetery
OWNER TYPE:  SITE NAME:  DESIGNATION:  PRINCIPAL VULNERABILITY:  OWNER TYPE:  DESIGNATION:  PRINCIPAL VULNERABILITY:  OWNER TYPE:  SITE NAME:  DESIGNATION:  DESIGNATION:	Bowl barrow 165m NNW of White Hill Ba Littlebredy  Scheduled Monument (No.1013260) Arable ploughing Other  Bowl barrow 200m south of Winterbourner round barrow cemetery, Littlebredy Scheduled Monument (No.1013254) Arable ploughing Other  Bowl barrow 265m north west of White Helittlebredy Scheduled Monument (No.1013261)	CONTACT:  rn, forming part o  CONDITION: TREND: CONTACT:  Poor Lot formin  CONDITION: TREND: CONTACT:	Principal Heritage at Risk Adviser 0117 975 0700  f the White Hill round barrow cemetery Extensive significant problems Declining Principal Heritage at Risk Adviser 0117 975 0700  g part of the Winterbourne Poor Lot Extensive significant problems Declining Principal Heritage at Risk Adviser 0117 975 0700  part of the White Hill round barrow cemetery

- A Immediate risk of further rapid deterioration or loss of fabric; no solution agreed.

  B Immediate risk of further rapid deterioration or loss of fabric; solution agreed but not yet implemented.
- C Slow decay; no solution agreed.
- D Slow decay; solution agreed but not yet implemented.
- E Under repair or in fair to good repair, but no user identified; or under threat of vacancy with no obvious new user (applicable only to buildings capable of beneficial use).
- F Repair scheme in progress and (where applicable) end use or user identified; functionally redundant buildings with new use agreed but not yet implemented.

SITE NAME:	Bowl barrow 300m WNW of White Hill B Littlebredy	arn, forming part o	of the White Hill round barrow cemetery	
DESIGNATION:	Scheduled Monument (No.1013262)	CONDITION:	Extensive significant problems	
PRINCIPAL VULNERABILITY:	Arable ploughing	TREND:	Declining	
OWNER TYPE:	Other	CONTACT:	Principal Heritage at Risk Adviser 0117 975 0700	
SITE NAME:	Bowl barrow 340m north west of White Hill Barn, forming part of the White Hill round barrow ce Littlebredy			
DESIGNATION:	Scheduled Monument (No.1013264)	CONDITION:	Extensive significant problems	
PRINCIPAL VULNERABILITY:	Arable ploughing	TREND:	Declining	
OWNER TYPE:	Other	CONTACT:	Principal Heritage at Risk Adviser 0117 975 0700	
SITE NAME:	Bowl barrow 355m north west of White H	Hill Barn, forming p	part of the White Hill round barrow ceme	
DESIGNATION:	Scheduled Monument (No.1013263)	CONDITION:	Extensive significant problems	
PRINCIPAL VULNERABILITY:	Arable ploughing	TREND:	Declining	
OWNER TYPE:	Other	CONTACT:	Principal Heritage at Risk Adviser 0117 975 0700	
SITE NAME:	Bowl barrow 500m west of Well Bottom V round barrow cemetery, Littlebredy	Nood, forming par	t of the Pitcombe Down	
DESIGNATION:	Scheduled Monument (No.1013250)	CONDITION:	Generally unsatisfactory with major localised problems	
PRINCIPAL VULNERABILITY:	Arable clipping	TREND:	Declining	
O. 4 (FD T) (DF	Other	CONTACT:	Principal Heritage at Risk Adviser	
OWNER TYPE:	Culci		0117 975 0700	
	Bowl barrow 600m west of Well Bottom V round barrow cemetery, Littlebredy		0117 975 0700 t of the Pitcombe Down	
SITE NAME: DESIGNATION:	Bowl barrow 600m west of Well Bottom V round barrow cemetery, Littlebredy Scheduled Monument (No.1013249)	Wood, forming par	0117 975 0700  t of the Pitcombe Down  Extensive significant problems	
SITE NAME: DESIGNATION:	Bowl barrow 600m west of Well Bottom V round barrow cemetery, Littlebredy Scheduled Monument (No.1013249) Arable ploughing		t of the Pitcombe Down  Extensive significant problems Declining	
SITE NAME:	Bowl barrow 600m west of Well Bottom V round barrow cemetery, Littlebredy Scheduled Monument (No.1013249)	CONDITION:	0117 975 0700  t of the Pitcombe Down  Extensive significant problems	
SITE NAME:  DESIGNATION:  PRINCIPAL VULNERABILITY:  OWNER TYPE:	Bowl barrow 600m west of Well Bottom V round barrow cemetery, Littlebredy Scheduled Monument (No.1013249) Arable ploughing	CONDITION: TREND: CONTACT:	t of the Pitcombe Down  Extensive significant problems Declining Principal Heritage at Risk Adviser 0117 975 0700	
SITE NAME:  DESIGNATION:  PRINCIPAL VULNERABILITY:  OWNER TYPE:  SITE NAME:	Bowl barrow 600m west of Well Bottom V round barrow cemetery, Littlebredy  Scheduled Monument (No.1013249)  Arable ploughing Other  Bowl barrow 600m west of Well Bottom V	CONDITION: TREND: CONTACT:	t of the Pitcombe Down  Extensive significant problems Declining Principal Heritage at Risk Adviser 0117 975 0700	
SITE NAME:  DESIGNATION:  PRINCIPAL VULNERABILITY:  OWNER TYPE:  SITE NAME:  DESIGNATION:	Bowl barrow 600m west of Well Bottom V round barrow cemetery, Littlebredy  Scheduled Monument (No.1013249)  Arable ploughing Other  Bowl barrow 600m west of Well Bottom V round barrow cemetery, Littlebredy	condition: trend: contact:  Vood, forming par	t of the Pitcombe Down  Extensive significant problems Declining Principal Heritage at Risk Adviser 0117 975 0700  t of the Pitcombe Down	
SITE NAME:  DESIGNATION: PRINCIPAL VULNERABILITY:  OWNER TYPE:  SITE NAME:  DESIGNATION: PRINCIPAL VULNERABILITY:	Bowl barrow 600m west of Well Bottom V round barrow cemetery, Littlebredy  Scheduled Monument (No.1013249)  Arable ploughing Other  Bowl barrow 600m west of Well Bottom V round barrow cemetery, Littlebredy  Scheduled Monument (No.1013253)	condition: trend: contact:  Wood, forming par	t of the Pitcombe Down  Extensive significant problems Declining Principal Heritage at Risk Adviser 0117 975 0700  t of the Pitcombe Down  Extensive significant problems	
SITE NAME:  DESIGNATION: PRINCIPAL VULNERABILITY:  OWNER TYPE:  SITE NAME:  DESIGNATION: PRINCIPAL VULNERABILITY:  OWNER TYPE:	Bowl barrow 600m west of Well Bottom V round barrow cemetery, Littlebredy  Scheduled Monument (No.1013249)  Arable ploughing  Other  Bowl barrow 600m west of Well Bottom V round barrow cemetery, Littlebredy  Scheduled Monument (No.1013253)  Arable ploughing	CONDITION: TREND: CONTACT:  Wood, forming par  CONDITION: TREND: CONTACT:	t of the Pitcombe Down  Extensive significant problems Declining Principal Heritage at Risk Adviser 0117 975 0700  t of the Pitcombe Down  Extensive significant problems Declining Principal Heritage at Risk Adviser 0117 975 0700	
SITE NAME:  DESIGNATION: PRINCIPAL VULNERABILITY:  OWNER TYPE:  SITE NAME:  DESIGNATION: PRINCIPAL VULNERABILITY:  OWNER TYPE:	Bowl barrow 600m west of Well Bottom V round barrow cemetery, Littlebredy  Scheduled Monument (No.1013249)  Arable ploughing Other  Bowl barrow 600m west of Well Bottom V round barrow cemetery, Littlebredy  Scheduled Monument (No.1013253)  Arable ploughing Other	CONDITION: TREND: CONTACT:  Wood, forming par  CONDITION: TREND: CONTACT:	t of the Pitcombe Down  Extensive significant problems Declining Principal Heritage at Risk Adviser 0117 975 0700  t of the Pitcombe Down  Extensive significant problems Declining Principal Heritage at Risk Adviser 0117 975 0700	
SITE NAME:  DESIGNATION: PRINCIPAL VULNERABILITY:  OWNER TYPE:  SITE NAME:  DESIGNATION: PRINCIPAL VULNERABILITY:  OWNER TYPE:  SITE NAME:  DESIGNATION:	Bowl barrow 600m west of Well Bottom V round barrow cemetery, Littlebredy  Scheduled Monument (No.1013249)  Arable ploughing Other  Bowl barrow 600m west of Well Bottom V round barrow cemetery, Littlebredy  Scheduled Monument (No.1013253)  Arable ploughing Other  Bowl barrow on Black Down, 870m north	CONDITION: TREND: CONTACT:  Wood, forming par  CONDITION: TREND: CONTACT:  west of the Hardy	t of the Pitcombe Down  Extensive significant problems Declining Principal Heritage at Risk Adviser 0117 975 0700  t of the Pitcombe Down  Extensive significant problems Declining Principal Heritage at Risk Adviser 0117 975 0700  Monument, Littlebredy Generally satisfactory	
SITE NAME:  DESIGNATION: PRINCIPAL VULNERABILITY:  OWNER TYPE:  SITE NAME:  DESIGNATION: PRINCIPAL VULNERABILITY:  OWNER TYPE:  SITE NAME:  DESIGNATION: PRINCIPAL VULNERABILITY:	Bowl barrow 600m west of Well Bottom V round barrow cemetery, Littlebredy  Scheduled Monument (No.1013249)  Arable ploughing Other  Bowl barrow 600m west of Well Bottom V round barrow cemetery, Littlebredy  Scheduled Monument (No.1013253)  Arable ploughing Other  Bowl barrow on Black Down, 870m north  Scheduled Monument (No.1019030)	CONDITION: TREND: CONTACT:  Wood, forming par CONDITION: TREND: CONTACT:  west of the Hardy CONDITION:	t of the Pitcombe Down  Extensive significant problems Declining Principal Heritage at Risk Adviser 0117 975 0700  t of the Pitcombe Down  Extensive significant problems Declining Principal Heritage at Risk Adviser 0117 975 0700  Monument, Littlebredy Generally satisfactory but with significant localised problems	
SITE NAME:  DESIGNATION: PRINCIPAL VULNERABILITY:  OWNER TYPE:  SITE NAME:  DESIGNATION: PRINCIPAL VULNERABILITY:  OWNER TYPE:  SITE NAME:  DESIGNATION: PRINCIPAL VULNERABILITY: OWNER TYPE:	Bowl barrow 600m west of Well Bottom V round barrow cemetery, Littlebredy  Scheduled Monument (No.1013249)  Arable ploughing Other  Bowl barrow 600m west of Well Bottom V round barrow cemetery, Littlebredy  Scheduled Monument (No.1013253)  Arable ploughing Other  Bowl barrow on Black Down, 870m north Scheduled Monument (No.1019030)  Arable clipping	CONDITION: TREND: CONTACT:  Wood, forming par  CONDITION: TREND: CONTACT:  west of the Hardy  CONDITION: TREND: CONTACT:	t of the Pitcombe Down  Extensive significant problems Declining Principal Heritage at Risk Adviser 0117 975 0700  t of the Pitcombe Down  Extensive significant problems Declining Principal Heritage at Risk Adviser 0117 975 0700  Monument, Littlebredy  Generally satisfactory but with significant localised problems Declining Principal Heritage at Risk Adviser 0117 975 0700	
DESIGNATION: PRINCIPAL VULNERABILITY: DWNER TYPE:  DESIGNATION: PRINCIPAL VULNERABILITY: DWNER TYPE:  SITE NAME: DESIGNATION: PRINCIPAL VULNERABILITY: DWNER TYPE:  SITE NAME: DESIGNATION:	Bowl barrow 600m west of Well Bottom V round barrow cemetery, Littlebredy  Scheduled Monument (No.1013249)  Arable ploughing Other  Bowl barrow 600m west of Well Bottom V round barrow cemetery, Littlebredy  Scheduled Monument (No.1013253)  Arable ploughing Other  Bowl barrow on Black Down, 870m north  Scheduled Monument (No.1019030)  Arable clipping Other  Four bowl barrows 500m west of Well Boround barrow cemetery, Littlebredy	CONDITION: TREND: CONTACT:  Wood, forming par  CONDITION: TREND: CONTACT:  west of the Hardy  CONDITION: TREND: CONTACT:	t of the Pitcombe Down  Extensive significant problems Declining Principal Heritage at Risk Adviser 0117 975 0700  t of the Pitcombe Down  Extensive significant problems Declining Principal Heritage at Risk Adviser 0117 975 0700  Monument, Littlebredy Generally satisfactory but with significant localised problems Declining Principal Heritage at Risk Adviser 0117 975 0700  Ing part of the Pitcombe Down	
SITE NAME:  DESIGNATION:  PRINCIPAL VULNERABILITY:	Bowl barrow 600m west of Well Bottom V round barrow cemetery, Littlebredy  Scheduled Monument (No.1013249)  Arable ploughing Other  Bowl barrow 600m west of Well Bottom V round barrow cemetery, Littlebredy  Scheduled Monument (No.1013253)  Arable ploughing Other  Bowl barrow on Black Down, 870m north Scheduled Monument (No.1019030)  Arable clipping Other  Four bowl barrows 500m west of Well Bottom V rounds are selected to the	CONDITION: TREND: CONTACT:  Wood, forming par  CONDITION: TREND: CONTACT:  west of the Hardy  CONDITION: TREND: CONTACT:	t of the Pitcombe Down  Extensive significant problems Declining Principal Heritage at Risk Adviser 0117 975 0700  t of the Pitcombe Down  Extensive significant problems Declining Principal Heritage at Risk Adviser 0117 975 0700  Monument, Littlebredy  Generally satisfactory but with significant localised problems Declining Principal Heritage at Risk Adviser 0117 975 0700	

- A Immediate risk of further rapid deterioration or loss of fabric; no solution agreed.
   B Immediate risk of further rapid deterioration or loss of fabric; solution agreed but not yet implemented.
- C Slow decay; no solution agreed.
- Slow decay; solution agreed but not yet implemented.
- E Under repair or in fair to good repair, but no user identified; or under threat of vacancy with no obvious new user (applicable only to buildings capable of beneficial use).
- Repair scheme in progress and (where applicable) end use or user identified; functionally redundant buildings with new use agreed but not yet implemented.

2011 priority categories are given in brackets.

	Three bowl barrows 300m south west of Well Bottom Wood, forming part of the Pitcombe D round barrow cemetery, Littlebredy			
DESIGNATION:	Scheduled Monument (No.1013251)	CONDITION:	Extensive significant problems	
PRINCIPAL VULNERABILITY:	Arable ploughing	TREND:	Declining	
OWNER TYPE:	Other	CONTACT:	Principal Heritage at Risk Adviser 0117 975 0700	
ITE NAME:	Barrow 650yds (600m) north of North Bar	rn Farm, Long Bre	dy	
DESIGNATION:	Scheduled Monument (No.1002798)	CONDITION:	Generally unsatisfactory with major localised problems	
PRINCIPAL VULNERABILITY:	Arable ploughing	TREND:	Declining	
OWNER TYPE:	Private	CONTACT:	Principal Heritage at Risk Adviser 0117 975 0700	
SITE NAME:	Barrow 700yds (640m) south west of Nort	th Barn Farm, Long	g Bredy	
DESIGNATION:	Scheduled Monument (No.1002800)	CONDITION:	Extensive significant problems	
PRINCIPAL VULNERABILITY:	Arable ploughing	TREND:	Declining	
OWNER TYPE:	Other	CONTACT:	Principal Heritage at Risk Adviser 0117 975 0700	
SITE NAME:	Bowl barrow on Farm Hill 620m west of M	1interne Parva Far	m, Minterne Magna	
DESIGNATION:	Scheduled Monument (No.1015046)	CONDITION:	Extensive significant problems	
PRINCIPAL VULNERABILITY:	Arable ploughing	TREND:	Declining	
OWNER TYPE:	Other	CONTACT:	Principal Heritage at Risk Adviser 0117 975 0700	
SITE NAME:	Bowl barrow 230m north east of Great Str	rode House, Neth	erbury	
DESIGNATION:	Scheduled Monument (No.1016372)	CONDITION:	Generally unsatisfactory with major localised problems	
PRINCIPAL VULNERABILITY:	Arable clipping	TREND:	Declining	
PRINCIPAL VULNERABILITY: OWNER TYPE:	Arable clipping Private	TREND: CONTACT:	Declining Principal Heritage at Risk Adviser 0117 975 0700	
OWNER TYPE:		CONTACT:	Principal Heritage at Risk Adviser	
OWNERTYPE: SITE NAME:	Private	CONTACT:	Principal Heritage at Risk Adviser	
OWNER TYPE:  SITE NAME:  DESIGNATION:	Private  Medieval settlement at West Ringstead, Ost	CONTACT: mington	Principal Heritage at Risk Adviser 0117 975 0700	
	Medieval settlement at West Ringstead, Oss Scheduled Monument (No.1019393)	CONTACT: mington CONDITION:	Principal Heritage at Risk Adviser 0117 975 0700  Extensive significant problems	
OWNER TYPE:  SITE NAME:  DESIGNATION:  PRINCIPAL VULNERABILITY:  OWNER TYPE:	Medieval settlement at West Ringstead, Ost Scheduled Monument (No.1019393) Arable ploughing	CONTACT:  mington  CONDITION:  TREND:  CONTACT:	Principal Heritage at Risk Adviser 0117 975 0700  Extensive significant problems Declining Principal Heritage at Risk Adviser	
OWNER TYPE:  SITE NAME:  DESIGNATION: PRINCIPAL VULNERABILITY:  OWNER TYPE:  SITE NAME:	Medieval settlement at West Ringstead, Osi Scheduled Monument (No.1019393) Arable ploughing Private	CONTACT:  mington  CONDITION:  TREND:  CONTACT:	Principal Heritage at Risk Adviser 0117 975 0700  Extensive significant problems Declining Principal Heritage at Risk Adviser	
OWNER TYPE:  SITE NAME:  DESIGNATION:  PRINCIPAL VULNERABILITY:  OWNER TYPE:  SITE NAME:  DESIGNATION:	Private  Medieval settlement at West Ringstead, Ost Scheduled Monument (No.1019393) Arable ploughing Private  Four barrows on Moigns Down, Owermoig	CONTACT:  mington  CONDITION: TREND: CONTACT:	Principal Heritage at Risk Adviser 0117 975 0700  Extensive significant problems Declining Principal Heritage at Risk Adviser 0117 975 0700  Generally unsatisfactory	
OWNER TYPE:  SITE NAME:  DESIGNATION:  PRINCIPAL VULNERABILITY:  OWNER TYPE:  SITE NAME:  DESIGNATION:  PRINCIPAL VULNERABILITY:	Medieval settlement at West Ringstead, Osi Scheduled Monument (No.1019393) Arable ploughing Private  Four barrows on Moigns Down, Owermoig Scheduled Monument (No.1002774)	CONTACT:  mington  CONDITION:  TREND:  CONTACT:  gne  CONDITION:	Principal Heritage at Risk Adviser 0117 975 0700  Extensive significant problems Declining Principal Heritage at Risk Adviser 0117 975 0700  Generally unsatisfactory with major localised problems	
OWNER TYPE:  SITE NAME:  DESIGNATION:  PRINCIPAL VULNERABILITY:  OWNER TYPE:  SITE NAME:  DESIGNATION:	Medieval settlement at West Ringstead, Ost Scheduled Monument (No.1019393) Arable ploughing Private  Four barrows on Moigns Down, Owermoig Scheduled Monument (No.1002774)  Arable clipping	CONTACT:  mington  CONDITION:  TREND:  CONTACT:  gne  CONDITION:  TREND:  CONTACT:	Principal Heritage at Risk Adviser 0117 975 0700  Extensive significant problems Declining Principal Heritage at Risk Adviser 0117 975 0700  Generally unsatisfactory with major localised problems Declining Principal Heritage at Risk Adviser	
OWNER TYPE:  SITE NAME:  DESIGNATION:  PRINCIPAL VULNERABILITY:  OWNER TYPE:  SITE NAME:  DESIGNATION:  PRINCIPAL VULNERABILITY:  OWNER TYPE:	Medieval settlement at West Ringstead, Ost Scheduled Monument (No.1019393) Arable ploughing Private  Four barrows on Moigns Down, Owermoig Scheduled Monument (No.1002774)  Arable clipping Private	CONTACT:  mington  CONDITION:  TREND:  CONTACT:  gne  CONDITION:  TREND:  CONTACT:	Principal Heritage at Risk Adviser 0117 975 0700  Extensive significant problems Declining Principal Heritage at Risk Adviser 0117 975 0700  Generally unsatisfactory with major localised problems Declining Principal Heritage at Risk Adviser	
OWNER TYPE:  SITE NAME:  DESIGNATION:  PRINCIPAL VULNERABILITY:  OWNER TYPE:  SITE NAME:  DESIGNATION:  PRINCIPAL VULNERABILITY:  OWNER TYPE:	Medieval settlement at West Ringstead, Ost Scheduled Monument (No.1019393) Arable ploughing Private  Four barrows on Moigns Down, Owermoig Scheduled Monument (No.1002774)  Arable clipping Private  Round barrow south west of Bourne Farm	CONTACT:  mington  CONDITION: TREND: CONTACT:  gne  CONDITION: TREND: CONTACT:	Principal Heritage at Risk Adviser 0117 975 0700  Extensive significant problems Declining Principal Heritage at Risk Adviser 0117 975 0700  Generally unsatisfactory with major localised problems Declining Principal Heritage at Risk Adviser 0117 975 0700	

- A Immediate risk of further rapid deterioration or loss of fabric; no solution agreed.

  B Immediate risk of further rapid deterioration or loss of fabric; solution agreed but not yet implemented.
- C Slow decay; no solution agreed.
- D Slow decay; solution agreed but not yet implemented.
- E Under repair or in fair to good repair, but no user identified; or under threat of vacancy with no obvious new user (applicable only to buildings capable of beneficial use).
- F Repair scheme in progress and (where applicable) end use or user identified; functionally redundant buildings with new use agreed but not yet implemented.

# ABBREVIATIONS

SITE NAME:	Two barrows on Little Puddle Hill, Piddlehii	nton	
DESIGNATION:	Scheduled Monument (No.1003224)	CONDITION:	Generally satisfactory but with significant localised problems
PRINCIPAL VULNERABILITY:	Arable clipping	TREND:	Declining
OWNER TYPE:	Private	CONTACT:	Principal Heritage at Risk Adviser 0117 975 0700
SITE NAME:	Two barrows west of Little Piddle Down, P	iddlehinton	
DESIGNATION:	Scheduled Monument (No.1002805)	CONDITION:	Extensive significant problems
PRINCIPAL VULNERABILITY:	Arable ploughing	TREND:	Declining
OWNER TYPE:	Other	CONTACT:	Principal Heritage at Risk Adviser 0117 975 0700
SITE NAME:	Barrow on College Down, Piddletrenthide		
DESIGNATION:	Scheduled Monument (No.1002842)	CONDITION:	Extensive significant problems
PRINCIPAL VULNERABILITY:	Arable ploughing	TREND:	Unknown
OWNER TYPE:	Private	CONTACT:	Principal Heritage at Risk Adviser 0117 975 0700
SITE NAME:	Bowl barrow on Plush Hill 600m ESE of Lo	wer Farm, Plush, F	Piddletrenthide
DESIGNATION:	Scheduled Monument (No.1015037)	CONDITION:	Generally satisfactory but with significant localised problems
PRINCIPAL VULNERABILITY:	Arable clipping	TREND:	Declining
OWNER TYPE:	Other	CONTACT:	Principal Heritage at Risk Adviser 0117 975 0700
SITE NAME:	Bowl barrow on Plush Hill 740m ESE of Lo	wer Farm, Plush, F	Piddletrenthide
DESIGNATION:	Scheduled Monument (No.1015038)	CONDITION:	Extensive significant problems
	Arable ploughing	TREND:	Declining
PRINCIPAL VULNERABILITY:			Duinging I I louitage at Diels Advises
PRINCIPAL VULNERABILITY: OWNER TYPE:	Other	CONTACT:	Principal Heritage at Risk Adviser 0117 975 0700
OWNER TYPE:			0117 975 0700
OWNER TYPE: SITE NAME:	Other		0117 975 0700
OWNER TYPE: SITE NAME: DESIGNATION:	Other  Bowl barrow on Pond Eweleaze 500m nort	th east of Dole's A	0117 975 0700 ash Farm, Piddletrenthide
OWNER TYPE:  SITE NAME:  DESIGNATION:  PRINCIPAL VULNERABILITY:	Other  Bowl barrow on Pond Eweleaze 500m nort Scheduled Monument (No.1015035)	th east of Dole's A	0117 975 0700  Ash Farm, Piddletrenthide  Extensive significant problems
OWNER TYPE:  SITE NAME:  DESIGNATION:  PRINCIPAL VULNERABILITY:  OWNER TYPE:	Bowl barrow on Pond Eweleaze 500m nort Scheduled Monument (No.1015035) Arable ploughing	ch east of Dole's A  CONDITION:  TREND:  CONTACT:	ol 17 975 0700  Ash Farm, Piddletrenthide  Extensive significant problems  Declining  Principal Heritage at Risk Adviser
OWNER TYPE:  SITE NAME:  DESIGNATION:  PRINCIPAL VULNERABILITY:  OWNER TYPE:  SITE NAME:	Bowl barrow on Pond Eweleaze 500m north Scheduled Monument (No.1015035) Arable ploughing Other	ch east of Dole's A  CONDITION:  TREND:  CONTACT:	ol 17 975 0700  Ash Farm, Piddletrenthide  Extensive significant problems  Declining  Principal Heritage at Risk Adviser
OWNER TYPE:  SITE NAME:  DESIGNATION:  PRINCIPAL VULNERABILITY:  OWNER TYPE:  SITE NAME:  DESIGNATION:	Bowl barrow on Pond Eweleaze 500m nort Scheduled Monument (No.1015035) Arable ploughing Other  Round barrow on Hog Leaze, Piddletrenthing	ch east of Dole's A  CONDITION:  TREND:  CONTACT:	ash Farm, Piddletrenthide  Extensive significant problems Declining Principal Heritage at Risk Adviser 0117 975 0700  Generally unsatisfactory with major localised problems Declining
	Bowl barrow on Pond Eweleaze 500m nort Scheduled Monument (No.1015035) Arable ploughing Other  Round barrow on Hog Leaze, Piddletrenthic Scheduled Monument (No.1003238)	ch east of Dole's A  CONDITION:  TREND:  CONTACT:  de  CONDITION:	ash Farm, Piddletrenthide  Extensive significant problems Declining Principal Heritage at Risk Adviser 0117 975 0700  Generally unsatisfactory with major localised problems
OWNER TYPE:  SITE NAME:  DESIGNATION:  PRINCIPAL VULNERABILITY:  OWNER TYPE:  SITE NAME:  DESIGNATION:  PRINCIPAL VULNERABILITY:	Bowl barrow on Pond Eweleaze 500m north Scheduled Monument (No.1015035) Arable ploughing Other  Round barrow on Hog Leaze, Piddletrenthin Scheduled Monument (No.1003238)  Arable clipping	ch east of Dole's A  CONDITION:  TREND:  CONTACT:  de  CONDITION:  TREND:  CONTACT:	ol 17 975 0700  Ash Farm, Piddletrenthide  Extensive significant problems Declining Principal Heritage at Risk Adviser 01 17 975 0700  Generally unsatisfactory with major localised problems Declining Principal Heritage at Risk Adviser 01 17 975 0700
OWNER TYPE:  SITE NAME:  DESIGNATION:  PRINCIPAL VULNERABILITY:  OWNER TYPE:  SITE NAME:  DESIGNATION:  PRINCIPAL VULNERABILITY:  OWNER TYPE:	Bowl barrow on Pond Eweleaze 500m north Scheduled Monument (No.1015035) Arable ploughing Other  Round barrow on Hog Leaze, Piddletrenthin Scheduled Monument (No.1003238)  Arable clipping Other	ch east of Dole's A  CONDITION:  TREND:  CONTACT:  de  CONDITION:  TREND:  CONTACT:	oll 7 975 0700  Ash Farm, Piddletrenthide  Extensive significant problems Declining Principal Heritage at Risk Adviser 0117 975 0700  Generally unsatisfactory with major localised problems Declining Principal Heritage at Risk Adviser 0117 975 0700
OWNER TYPE:  SITE NAME:  DESIGNATION:  PRINCIPAL VULNERABILITY:  OWNER TYPE:  DESIGNATION:  PRINCIPAL VULNERABILITY:  OWNER TYPE:	Bowl barrow on Pond Eweleaze 500m north Scheduled Monument (No.1015035) Arable ploughing Other  Round barrow on Hog Leaze, Piddletrenthin Scheduled Monument (No.1003238)  Arable clipping Other  Bowl barrow on Black Down, 80m south each	ch east of Dole's A  CONDITION: TREND: CONTACT:  de  CONDITION: TREND: CONTACT:	ash Farm, Piddletrenthide  Extensive significant problems Declining Principal Heritage at Risk Adviser 0117 975 0700  Generally unsatisfactory with major localised problems Declining Principal Heritage at Risk Adviser 0117 975 0700  Monument, Portesham Generally satisfactory

- A Immediate risk of further rapid deterioration or loss of fabric; no solution agreed.

  B Immediate risk of further rapid deterioration or loss of fabric; solution agreed but not yet implemented.
- C Slow decay; no solution agreed.
- D Slow decay; solution agreed but not yet implemented.
- E Under repair or in fair to good repair, but no user identified; or under threat of vacancy with no obvious new user (applicable only to buildings capable of beneficial use).
- F Repair scheme in progress and (where applicable) end use or user identified; functionally redundant buildings with new use agreed but not yet implemented.

NOTE: 2011 priority categories are given in brackets.

#### ABBREVIATIONS

SITE NAME:	Group of round barrows on Shorn Hill and	d Bronkham Hill, P	ortesham
DESIGNATION:	Scheduled Monument (No.1002699)	CONDITION:	Generally satisfactory but with significant localised problems
PRINCIPAL VULNERABILITY:	Dumping	TREND:	Declining
OWNER TYPE:	Private	CONTACT:	Principal Heritage at Risk Adviser 0117 975 0700
SITE NAME:	Round barrow north east of Friar Waddon	, Portesham	
DESIGNATION:	Scheduled Monument (No.1002488)	CONDITION:	Generally unsatisfactory with major localised problems
PRINCIPAL VULNERABILITY:	Arable clipping	TREND:	Declining
OWNER TYPE:	Other	CONTACT:	Principal Heritage at Risk Adviser 0117 975 0700
SITE NAME:	Two bowl barrows on Black Down immedi	ately east of the H	Hardy Monument, Portesham
DESIGNATION:	Scheduled Monument (No.1016729)	CONDITION:	Generally unsatisfactory with major localised problems
PRINCIPAL VULNERABILITY:	Scrub/tree growth	TREND:	Declining
OWNER TYPE:	Government or Agency	CONTACT:	Principal Heritage at Risk Adviser 0117 975 0700
SITE NAME:	Two round barrows on Ridgeway, Portesha	m	
DESIGNATION:	Scheduled Monument (No.1002758)	CONDITION:	Generally unsatisfactory with major localised problems
PRINCIPAL VULNERABILITY:	Arable clipping	TREND:	Declining
OWNER TYPE:	Other	CONTACT:	Principal Heritage at Risk Adviser 0117 975 0700
SITE NAME:	Barrow near east boundary of parish, Power	erstock	
DESIGNATION:	Scheduled Monument (No.1002809)	CONDITION:	Generally unsatisfactory with major localised problems
PRINCIPAL VULNERABILITY:	Arable clipping	TREND:	Declining
OWNER TYPE:	Private	CONTACT:	Principal Heritage at Risk Adviser 0117 975 0700
SITE NAME:	Group of barrows east of Northdown Bar	n, Poxwell	
DESIGNATION:	Scheduled Monument (No.1002770)	CONDITION:	Extensive significant problems
PRINCIPAL VULNERABILITY:	Arable ploughing	TREND:	Declining
OWNER TYPE:	Private	CONTACT:	Principal Heritage at Risk Adviser 0117 975 0700
SITE NAME:	Round barrow west of Druce Higher Barn	, Puddletown	
DESIGNATION:	Scheduled Monument (No.1002874)	CONDITION:	Extensive significant problems
DESIGNATION.			
PRINCIPAL VULNERABILITY:	Arable ploughing	TREND:	Declining

- A Immediate risk of further rapid deterioration or loss of fabric; no solution agreed.

  B Immediate risk of further rapid deterioration or loss of fabric; solution agreed but not yet implemented.
- C Slow decay; no solution agreed.
- D Slow decay; solution agreed but not yet implemented.
- E Under repair or in fair to good repair, but no user identified; or under threat of vacancy with no obvious new user (applicable only to buildings capable of beneficial use).
- F Repair scheme in progress and (where applicable) end use or user identified; functionally redundant buildings with new use agreed but not yet implemented.

SITE NAME:	Three round barrows on Puddletown Dow	n, Puddletown	
DESIGNATION:	Scheduled Monument (No.1002450)	CONDITION:	Generally unsatisfactory
			with major localised problems
PRINCIPAL VULNERABILITY:	Arable ploughing	TREND:	Declining
OWNER TYPE:	Other	CONTACT:	Principal Heritage at Risk Adviser 0117 975 0700
SITE NAME:	Two round barrows south west of Well Ho	ouse Cottage, Pud	dletown
DESIGNATION:	Scheduled Monument (No.1002875)	CONDITION:	Extensive significant problems
PRINCIPAL VULNERABILITY:	Arable ploughing	TREND:	Declining
OWNER TYPE:	Other	CONTACT:	Principal Heritage at Risk Adviser 0117 975 0700
SITE NAME:	Bowl barrow 400m north east of Look Far	m, Puncknowle	
DESIGNATION:	Scheduled Monument (No.1016370)	CONDITION:	Generally unsatisfactory with major localised problems
PRINCIPAL VULNERABILITY:	Extensive animal burrowing	TREND:	Declining
OWNER TYPE:	Private	CONTACT:	Principal Heritage at Risk Adviser 0117 975 0700
SITE NAME:	Bell barrow 70m west of Fidler's Green, Sti	insford	
DESIGNATION:	Scheduled Monument (No.1017262)	CONDITION:	Generally unsatisfactory with major localised problems
PRINCIPAL VULNERABILITY:	Extensive animal burrowing	TREND:	Declining
OWNER TYPE:	Other	CONTACT:	Principal Heritage at Risk Adviser 0117 975 0700
SITE NAME:	Roman fort on Waddon Hill, Stoke Abbott		
DESIGNATION:	Scheduled Monument (No.1002410)	CONDITION:	Generally unsatisfactory with major localised problems
PRINCIPAL VULNERABILITY:	Digging	TREND:	Declining
OWNER TYPE:	Other	CONTACT:	Principal Heritage at Risk Adviser 0117 975 0700
SITE NAME:	Round barrow north east of Hog Hill Barn	, Stratton	
DESIGNATION:	Scheduled Monument (No.1003237)	CONDITION:	Generally unsatisfactory
			with major localised problems
PRINCIPAL VULNERABILITY:	Dumping	TREND:	Declining
OWNER TYPE:	Private	CONTACT:	Principal Heritage at Risk Adviser 0117 975 0700
SITE NAME:	Round barrow north west of Jackman's Cr	oss, Stratton	
DESIGNATION:	Scheduled Monument (No.1002470)	CONDITION:	Extensive significant problems
PRINCIPAL VULNERABILITY:	Arable ploughing	TREND:	Declining
OWNER TYPE:	Other	CONTACT:	Principal Heritage at Risk Adviser 0117 975 0700

- A Immediate risk of further rapid deterioration or loss of fabric; no solution agreed.

  B Immediate risk of further rapid deterioration or loss of fabric; solution agreed but not yet implemented.
- C Slow decay; no solution agreed.
- D Slow decay; solution agreed but not yet implemented.
- E Under repair or in fair to good repair, but no user identified; or under threat of vacancy with no obvious new user (applicable only to buildings capable of beneficial use).
- F Repair scheme in progress and (where applicable) end use or user identified; functionally redundant buildings with new use agreed but not yet implemented.

SITE NAME:	Round barrow on Stratton Down, Stratton		
DESIGNATION:	Scheduled Monument (No.1002871)	CONDITION:	Generally satisfactory
			but with significant localised problems
PRINCIPAL VULNERABILITY:	Scrub/tree growth	TREND:	Unknown
OWNER TYPE:	Private	CONTACT:	Principal Heritage at Risk Adviser 0117 975 0700
SITE NAME:	Bowl barrow on Eype Down 275m east of	Frogmore Farm, S	ymondsbury
DESIGNATION:	Scheduled Monument (No.1016100)	CONDITION:	Generally unsatisfactory with major localised problems
PRINCIPAL VULNERABILITY:	Plant growth	TREND:	Declining
OWNER TYPE:	Private	CONTACT:	Principal Heritage at Risk Adviser 0117 975 0700
SITE NAME:	Holditch Court Tower, Thorncombe		
DESIGNATION:	Scheduled Monument (No.1002835)	CONDITION:	Generally unsatisfactory
			with major localised problems
PRINCIPAL VULNERABILITY:	Plant growth	TREND:	Declining
OWNER TYPE:	Other	CONTACT:	Principal Heritage at Risk Adviser 0117 975 0700
SITE NAME:	Four bowl barrows 710m north, 750m nort	h west and 950m	north west of Clyffe House,Tolpuddle
DESIGNATION:	Scheduled Monument (No.1016378)	CONDITION:	Extensive significant problems
PRINCIPAL VULNERABILITY:	Arable ploughing	TREND:	Declining
OWNER TYPE:	Private	CONTACT:	Principal Heritage at Risk Adviser 0117 975 0700
SITE NAME:	Barrow near Eggardon, West Compton		
	6	CONDITION:	Generally unsatisfactory
DESIGNATION:	Scheduled Monument (No.1004567)	consilion.	with major localised problems
	Arable clipping	TREND:	Declining
DESIGNATION: PRINCIPAL VULNERABILITY: OWNER TYPE:			
PRINCIPAL VULNERABILITY: OWNER TYPE:	Arable clipping	TREND: CONTACT:	Declining Principal Heritage at Risk Adviser
PRINCIPAL VULNERABILITY:  OWNER TYPE:  SITE NAME:	Arable clipping Private	TREND: CONTACT:	Declining Principal Heritage at Risk Adviser
PRINCIPAL VULNERABILITY:  OWNER TYPE:  SITE NAME:  DESIGNATION:	Arable clipping Private  Dyke south east of Eggardon Hill camp, We Scheduled Monument (No.1002404) Arable ploughing	TREND: CONTACT: st Compton	Declining Principal Heritage at Risk Adviser 0117 975 0700  Extensive significant problems Declining
PRINCIPAL VULNERABILITY:  OWNER TYPE:  SITE NAME:  DESIGNATION:  PRINCIPAL VULNERABILITY:	Arable clipping Private  Dyke south east of Eggardon Hill camp, We Scheduled Monument (No.1002404)	TREND: CONTACT:  st Compton CONDITION:	Declining Principal Heritage at Risk Adviser 0117 975 0700  Extensive significant problems
PRINCIPAL VULNERABILITY:	Arable clipping Private  Dyke south east of Eggardon Hill camp, We Scheduled Monument (No.1002404) Arable ploughing	TREND: CONTACT:  st Compton  CONDITION: TREND: CONTACT:	Declining Principal Heritage at Risk Adviser 0117 975 0700  Extensive significant problems Declining Principal Heritage at Risk Adviser 0117 975 0700
PRINCIPAL VULNERABILITY:  OWNER TYPE:  SITE NAME:  DESIGNATION:  PRINCIPAL VULNERABILITY:  OWNER TYPE:	Arable clipping Private  Dyke south east of Eggardon Hill camp, We Scheduled Monument (No.1002404) Arable ploughing Private	TREND: CONTACT:  st Compton  CONDITION: TREND: CONTACT:	Declining Principal Heritage at Risk Adviser 0117 975 0700  Extensive significant problems Declining Principal Heritage at Risk Adviser 0117 975 0700
PRINCIPAL VULNERABILITY:  OWNER TYPE:  SITE NAME:  DESIGNATION:  PRINCIPAL VULNERABILITY:  OWNER TYPE:  SITE NAME:  DESIGNATION:	Arable clipping Private  Dyke south east of Eggardon Hill camp, We Scheduled Monument (No.1002404) Arable ploughing Private  Bowl barrow on Whitcombe Hill 500m nor	TREND: CONTACT:  st Compton CONDITION: TREND: CONTACT:	Declining Principal Heritage at Risk Adviser 0117 975 0700  Extensive significant problems Declining Principal Heritage at Risk Adviser 0117 975 0700  Farm, West Stafford Extensive significant problems Declining
PRINCIPAL VULNERABILITY:  OWNER TYPE:  SITE NAME:  DESIGNATION:  PRINCIPAL VULNERABILITY:  OWNER TYPE:	Arable clipping Private  Dyke south east of Eggardon Hill camp, We Scheduled Monument (No.1002404) Arable ploughing Private  Bowl barrow on Whitcombe Hill 500m nor Scheduled Monument (No.1017282)	TREND: CONTACT:  st Compton CONDITION: TREND: CONTACT:	Declining Principal Heritage at Risk Adviser 0117 975 0700  Extensive significant problems Declining Principal Heritage at Risk Adviser 0117 975 0700  Farm, West Stafford Extensive significant problems
PRINCIPAL VULNERABILITY:  OWNER TYPE:  SITE NAME:  DESIGNATION:  PRINCIPAL VULNERABILITY:  OWNER TYPE:  SITE NAME:  DESIGNATION:  PRINCIPAL VULNERABILITY:	Arable clipping Private  Dyke south east of Eggardon Hill camp, We Scheduled Monument (No.1002404) Arable ploughing Private  Bowl barrow on Whitcombe Hill 500m nor Scheduled Monument (No.1017282) Arable ploughing	TREND: CONTACT:  st Compton  CONDITION: TREND: CONTACT:  rth of Whitcombe  CONDITION: TREND: CONTACT:	Declining Principal Heritage at Risk Adviser 0117 975 0700  Extensive significant problems Declining Principal Heritage at Risk Adviser 0117 975 0700  Farm, West Stafford Extensive significant problems Declining Principal Heritage at Risk Adviser
PRINCIPAL VULNERABILITY:  OWNER TYPE:  SITE NAME:  DESIGNATION: PRINCIPAL VULNERABILITY:  OWNER TYPE:  DESIGNATION: PRINCIPAL VULNERABILITY:  OWNER TYPE:	Arable clipping Private  Dyke south east of Eggardon Hill camp, We Scheduled Monument (No.1002404) Arable ploughing Private  Bowl barrow on Whitcombe Hill 500m nor Scheduled Monument (No.1017282) Arable ploughing Other	TREND: CONTACT:  st Compton  CONDITION: TREND: CONTACT:  rth of Whitcombe  CONDITION: TREND: CONTACT:	Declining Principal Heritage at Risk Adviser 0117 975 0700  Extensive significant problems Declining Principal Heritage at Risk Adviser 0117 975 0700  Farm, West Stafford Extensive significant problems Declining Principal Heritage at Risk Adviser
PRINCIPAL VULNERABILITY:  OWNER TYPE:  SITE NAME:  DESIGNATION:  PRINCIPAL VULNERABILITY:  OWNER TYPE:  DESIGNATION:  PRINCIPAL VULNERABILITY:  OWNER TYPE:  SITE NAME:  OWNER TYPE:	Arable clipping Private  Dyke south east of Eggardon Hill camp, We Scheduled Monument (No.1002404) Arable ploughing Private  Bowl barrow on Whitcombe Hill 500m nor Scheduled Monument (No.1017282) Arable ploughing Other  Enclosure on Mount Pleasant Hill, West Star Scheduled Monument (No.1002463) Arable ploughing	TREND: CONTACT:  st Compton  CONDITION: TREND: CONTACT:  rth of Whitcombe  CONDITION: TREND: CONTACT:	Declining Principal Heritage at Risk Adviser 0117 975 0700  Extensive significant problems Declining Principal Heritage at Risk Adviser 0117 975 0700  Farm, West Stafford Extensive significant problems Declining Principal Heritage at Risk Adviser 0117 975 0700
PRINCIPAL VULNERABILITY:  OWNER TYPE:  SITE NAME:  DESIGNATION: PRINCIPAL VULNERABILITY:  OWNER TYPE:  DESIGNATION: PRINCIPAL VULNERABILITY:  OWNER TYPE:  SITE NAME:  DESIGNATION:  SITE NAME:  DESIGNATION:	Arable clipping Private  Dyke south east of Eggardon Hill camp, We Scheduled Monument (No.1002404) Arable ploughing Private  Bowl barrow on Whitcombe Hill 500m nor Scheduled Monument (No.1017282) Arable ploughing Other  Enclosure on Mount Pleasant Hill, West State Scheduled Monument (No.1002463)	TREND: CONTACT:  st Compton  CONDITION: TREND: CONTACT:  rth of Whitcombe  CONDITION: TREND: CONTACT:	Declining Principal Heritage at Risk Adviser 0117 975 0700  Extensive significant problems Declining Principal Heritage at Risk Adviser 0117 975 0700  Farm, West Stafford Extensive significant problems Declining Principal Heritage at Risk Adviser 0117 975 0700  Extensive significant problems

- A Immediate risk of further rapid deterioration or loss of fabric; no solution agreed.

  B Immediate risk of further rapid deterioration or loss of fabric; solution agreed but not yet implemented.
- C Slow decay; no solution agreed.
- D Slow decay; solution agreed but not yet implemented.
- E Under repair or in fair to good repair, but no user identified; or under threat of vacancy with no obvious new user (applicable only to buildings capable of beneficial use).
- F Repair scheme in progress and (where applicable) end use or user identified; functionally redundant buildings with new use agreed but not yet implemented.

NOTE: 2011 priority categories are given in brackets.

# ABBREVIATIONS

SITE NAME:	Two bowl barrows on Frome Hill 520m west of Frome Farm, West Stafford				
DESIGNATION:	Scheduled Monument (No.1019875)	CONDITION:	Extensive significant problems		
PRINCIPAL VULNERABILITY:	Arable ploughing	TREND:	Declining		
OWNER TYPE:	Private	CONTACT:	Principal Heritage at Risk Adviser		
			0117 975 0700		
SITE NAME:	Three bowl barrows 530m and 350m north east of Whitcombe Barn, Whitcombe				
DESIGNATION:	Scheduled Monument (No.1019413)	CONDITION:	Extensive significant problems		
PRINCIPAL VULNERABILITY:	Arable ploughing	TREND:	Declining		
OWNER TYPE:	Private	CONTACT:	Principal Heritage at Risk Adviser 0117 975 0700		
SITE NAME:	Two round barrows north of Came Farm,	Winterborne Cam	e		
DESIGNATION:	Scheduled Monument (No.1002828)	CONDITION:	Extensive significant problems		
PRINCIPAL VULNERABILITY:	Arable ploughing	TREND:	Declining		
DWNER TYPE:	Other	CONTACT:	Principal Heritage at Risk Adviser 0117 975 0700		
SITE NAME:	Long barrow immediately north west of M	aiden Castle,Wint	erborne Monkton		
DESIGNATION:	Scheduled Monument (No.1015779)	CONDITION:	Extensive significant problems		
PRINCIPAL VULNERABILITY:	Arable ploughing	TREND:	Declining		
DWNER TYPE:	Other	CONTACT:	Principal Heritage at Risk Adviser		
		continue	0117 975 0700		
SITE NAME:	Long barrow, three bell barrows, fancy barr Winterborne Monkton	row and a linear e	arthwork 800m north of Maiden C		
site name: Designation:		row and a linear e	arthwork 800m north of Maiden C  Extensive significant problems		
	Winterborne Monkton		Extensive significant problems Declining		
designation:	Winterborne Monkton Scheduled Monument (No.1015783)	CONDITION:	Extensive significant problems Declining		
DESIGNATION: PRINCIPAL VULNERABILITY:	Winterborne Monkton Scheduled Monument (No.1015783) Arable ploughing	CONDITION: TREND: CONTACT:	Extensive significant problems Declining Principal Heritage at Risk Adviser 0117 975 0700		
DESIGNATION: PRINCIPAL VULNERABILITY: DWNER TYPE:	Winterborne Monkton Scheduled Monument (No.1015783) Arable ploughing Other	CONDITION: TREND: CONTACT:	Extensive significant problems Declining Principal Heritage at Risk Adviser 0117 975 0700		
DESIGNATION:  PRINCIPAL VULNERABILITY:  DWNER TYPE:  SITE NAME:	Winterborne Monkton Scheduled Monument (No.1015783) Arable ploughing Other  Round barrow cemetery immediately sout	CONDITION: TREND: CONTACT:	Extensive significant problems Declining Principal Heritage at Risk Adviser 0117 975 0700  Castle, Winterborne Monkton		
DESIGNATION: PRINCIPAL VULNERABILITY: DWNER TYPE: SITE NAME: DESIGNATION:	Winterborne Monkton Scheduled Monument (No.1015783) Arable ploughing Other  Round barrow cemetery immediately sout Scheduled Monument (No.1015778)	CONDITION: TREND: CONTACT:  h east of Maiden (	Extensive significant problems Declining Principal Heritage at Risk Adviser 0117 975 0700  Castle, Winterborne Monkton Extensive significant problems Declining		
DESIGNATION: PRINCIPAL VULNERABILITY:  DWNER TYPE:  SITE NAME:  DESIGNATION: PRINCIPAL VULNERABILITY:	Winterborne Monkton Scheduled Monument (No.1015783) Arable ploughing Other  Round barrow cemetery immediately sout Scheduled Monument (No.1015778) Arable ploughing	CONDITION: TREND: CONTACT:  h east of Maiden ( CONDITION: TREND: CONTACT:	Extensive significant problems Declining Principal Heritage at Risk Adviser 0117 975 0700  Castle, Winterborne Monkton Extensive significant problems Declining Principal Heritage at Risk Adviser 0117 975 0700		
DESIGNATION: PRINCIPAL VULNERABILITY: DWNER TYPE:  SITE NAME: DESIGNATION: PRINCIPAL VULNERABILITY: DWNER TYPE:	Winterborne Monkton Scheduled Monument (No.1015783) Arable ploughing Other  Round barrow cemetery immediately sout Scheduled Monument (No.1015778) Arable ploughing Other	CONDITION: TREND: CONTACT:  h east of Maiden ( CONDITION: TREND: CONTACT:	Extensive significant problems Declining Principal Heritage at Risk Adviser 0117 975 0700  Castle, Winterborne Monkton Extensive significant problems Declining Principal Heritage at Risk Adviser 0117 975 0700		
DESIGNATION: PRINCIPAL VULNERABILITY: DWNER TYPE:  SITE NAME: DESIGNATION: PRINCIPAL VULNERABILITY: DWNER TYPE:	Winterborne Monkton Scheduled Monument (No.1015783) Arable ploughing Other  Round barrow cemetery immediately sout Scheduled Monument (No.1015778) Arable ploughing Other  Settlement remains north of Maiden Castle	CONDITION: TREND: CONTACT:  h east of Maiden ( CONDITION: TREND: CONTACT:	Extensive significant problems Declining Principal Heritage at Risk Adviser 0117 975 0700  Castle, Winterborne Monkton Extensive significant problems Declining Principal Heritage at Risk Adviser 0117 975 0700  conkton Generally unsatisfactory		
DESIGNATION: PRINCIPAL VULNERABILITY: DWNER TYPE:  SITE NAME: DESIGNATION: DWNER TYPE:  SITE NAME: DESIGNATION:	Winterborne Monkton Scheduled Monument (No.1015783) Arable ploughing Other  Round barrow cemetery immediately sout Scheduled Monument (No.1015778) Arable ploughing Other  Settlement remains north of Maiden Castle Scheduled Monument (No.1002409)	CONDITION: TREND: CONTACT:  h east of Maiden ( CONDITION: TREND: CONTACT:  e, Winterborne Mc CONDITION:	Extensive significant problems Declining Principal Heritage at Risk Adviser 0117 975 0700  Castle, Winterborne Monkton Extensive significant problems Declining Principal Heritage at Risk Adviser 0117 975 0700  Conkton Generally unsatisfactory with major localised problems Declining		
DESIGNATION: PRINCIPAL VULNERABILITY: DWNER TYPE:  SITE NAME: DESIGNATION: DWNER TYPE:  SITE NAME: DESIGNATION: PRINCIPAL VULNERABILITY:	Winterborne Monkton Scheduled Monument (No.1015783) Arable ploughing Other  Round barrow cemetery immediately sout Scheduled Monument (No.1015778) Arable ploughing Other  Settlement remains north of Maiden Castle Scheduled Monument (No.1002409)  Arable ploughing	CONDITION: TREND: CONTACT:  h east of Maiden ( CONDITION: TREND: CONTACT:  e, Winterborne Mo CONDITION: TREND:	Extensive significant problems Declining Principal Heritage at Risk Adviser 0117 975 0700  Castle, Winterborne Monkton Extensive significant problems Declining Principal Heritage at Risk Adviser 0117 975 0700  Conkton Generally unsatisfactory with major localised problems Declining		
DESIGNATION: PRINCIPAL VULNERABILITY: DWNER TYPE:  SITE NAME: DESIGNATION: DWNER TYPE:  SITE NAME: DESIGNATION: PRINCIPAL VULNERABILITY:	Winterborne Monkton Scheduled Monument (No.1015783) Arable ploughing Other  Round barrow cemetery immediately sout Scheduled Monument (No.1015778) Arable ploughing Other  Settlement remains north of Maiden Castle Scheduled Monument (No.1002409)  Arable ploughing	CONDITION: TREND: CONTACT:  h east of Maiden ( CONDITION: TREND: CONTACT:  e, Winterborne Mc CONDITION: TREND: CONTACT:	Extensive significant problems Declining Principal Heritage at Risk Adviser 0117 975 0700  Castle, Winterborne Monkton Extensive significant problems Declining Principal Heritage at Risk Adviser 0117 975 0700  Conkton Generally unsatisfactory with major localised problems Declining Principal Heritage at Risk Adviser 0117 975 0700		
DESIGNATION: PRINCIPAL VULNERABILITY: DWNER TYPE:  SITE NAME: DESIGNATION: DWNER TYPE:  SITE NAME: DESIGNATION: DWNER TYPE:  DESIGNATION: DWNER TYPE: DESIGNATION: DWNER TYPE: DWNER TYPE:	Winterborne Monkton Scheduled Monument (No.1015783) Arable ploughing Other  Round barrow cemetery immediately sout Scheduled Monument (No.1015778) Arable ploughing Other  Settlement remains north of Maiden Castle Scheduled Monument (No.1002409)  Arable ploughing Other	CONDITION: TREND: CONTACT:  h east of Maiden ( CONDITION: TREND: CONTACT:  e, Winterborne Mc CONDITION: TREND: CONTACT:	Extensive significant problems Declining Principal Heritage at Risk Adviser 0117 975 0700  Castle, Winterborne Monkton Extensive significant problems Declining Principal Heritage at Risk Adviser 0117 975 0700  Conkton Generally unsatisfactory with major localised problems Declining Principal Heritage at Risk Adviser 0117 975 0700		
DESIGNATION: PRINCIPAL VULNERABILITY: DWNER TYPE:  DESIGNATION: PRINCIPAL VULNERABILITY: DWNER TYPE:  DESIGNATION: PRINCIPAL VULNERABILITY: DWNER TYPE:  DESIGNATION: DWNER TYPE:	Winterborne Monkton Scheduled Monument (No.1015783) Arable ploughing Other  Round barrow cemetery immediately sout Scheduled Monument (No.1015778) Arable ploughing Other  Settlement remains north of Maiden Castle Scheduled Monument (No.1002409)  Arable ploughing Other  Group of barrows south of Goldsmith's Plance	CONDITION: TREND: CONTACT:  h east of Maiden ( CONDITION: TREND: CONTACT:  e, Winterborne Mc CONDITION: TREND: CONTACT:	Extensive significant problems Declining Principal Heritage at Risk Adviser 0117 975 0700  Castle, Winterborne Monkton Extensive significant problems Declining Principal Heritage at Risk Adviser 0117 975 0700  conkton Generally unsatisfactory with major localised problems Declining Principal Heritage at Risk Adviser 0117 975 0700  corne St Martin		
DESIGNATION: PRINCIPAL VULNERABILITY: DWNER TYPE:  SITE NAME: DESIGNATION: PRINCIPAL VULNERABILITY: DWNER TYPE:  DESIGNATION: PRINCIPAL VULNERABILITY: DWNER TYPE:  SITE NAME: DESIGNATION:	Winterborne Monkton Scheduled Monument (No.1015783) Arable ploughing Other  Round barrow cemetery immediately sout Scheduled Monument (No.1015778) Arable ploughing Other  Settlement remains north of Maiden Castle Scheduled Monument (No.1002409)  Arable ploughing Other  Group of barrows south of Goldsmith's Plate Scheduled Monument (No.1002810)	CONDITION: TREND: CONTACT:  h east of Maiden ( CONDITION: TREND: CONTACT:  contact:  TREND: CONTACT:  antation, Winterbocc	Extensive significant problems Declining Principal Heritage at Risk Adviser 0117 975 0700  Castle, Winterborne Monkton Extensive significant problems Declining Principal Heritage at Risk Adviser 0117 975 0700  Conkton Generally unsatisfactory with major localised problems Declining Principal Heritage at Risk Adviser 0117 975 0700  Corne St Martin Extensive significant problems		

- A Immediate risk of further rapid deterioration or loss of fabric; no solution agreed.

  B Immediate risk of further rapid deterioration or loss of fabric; solution agreed but not yet implemented.
- C Slow decay; no solution agreed.
- D Slow decay; solution agreed but not yet implemented.
- E Under repair or in fair to good repair, but no user identified; or under threat of vacancy with no obvious new user (applicable only to buildings capable of beneficial use).
- F Repair scheme in progress and (where applicable) end use or user identified; functionally redundant buildings with new use agreed but not yet implemented.

# ABBREVIATIONS

SITE NAME:	Group of round barrows near Eweleaze Ba	rn,Winterborne S	St Martin	
DESIGNATION:	Scheduled Monument (No.1002756)	CONDITION:	Extensive significant problems	
PRINCIPAL VULNERABILITY:	Extensive animal burrowing	TREND:	Declining	
OWNER TYPE:	Other	CONTACT:	Principal Heritage at Risk Adviser 0117 975 0700	
SITE NAME:	Group of round barrows on and to east of Great Hill, Winterborne St Martin			
DESIGNATION:	Scheduled Monument (No.1004564)	CONDITION:	Generally unsatisfactory with major localised problems	
PRINCIPAL VULNERABILITY:	Extensive animal burrowing	TREND:	Declining	
OWNER TYPE:	Other	CONTACT:	Principal Heritage at Risk Adviser 0117 975 0700	
SITE NAME:	Round barrow north of Ridgeway,Winterb	orne St Martin		
DESIGNATION:	Scheduled Monument (No.1002759)	CONDITION:	Extensive significant problems	
PRINCIPAL VULNERABILITY:	Arable ploughing	TREND:	Declining	
OWNER TYPE:	Other	CONTACT:	Principal Heritage at Risk Adviser 0117 975 0700	
SITE NAME:	Round barrows on Four Barrow Hill, Winte	erborne St Martin		
DESIGNATION:	Scheduled Monument (No.1002755)	CONDITION:	Extensive significant problems	
PRINCIPAL VULNERABILITY:	Extensive animal burrowing	TREND:	Declining	
OWNER TYPE:	Other	CONTACT:	Principal Heritage at Risk Adviser 0117 975 0700	
SITE NAME:	Round barrows on Grove Hill, Winterborn	e St Martin		
DESIGNATION:	Scheduled Monument (No.1002757)	CONDITION:	Extensive significant problems	
PRINCIPAL VULNERABILITY:	Arable ploughing	TREND:	Declining	
OWNER TYPE:	Other	CONTACT:	Principal Heritage at Risk Adviser 0117 975 0700	
SITE NAME:	Three barrows south of Hart Hill Plantatio	n,Winterborne St	: Martin	
DESIGNATION:	Scheduled Monument (No.1002814)	CONDITION:	Extensive significant problems	
PRINCIPAL VULNERABILITY:	Arable ploughing	TREND:	Declining	
OWNER TYPE:	Private	CONTACT:	Principal Heritage at Risk Adviser 0117 975 0700	
SITE NAME:	Two barrows at Rew, Winterborne St Mart	in		
DESIGNATION:	Scheduled Monument (No.1002811)	CONDITION:	Generally unsatisfactory with major localised problems	
PRINCIPAL VULNERABILITY:	Arable clipping	TREND:	Declining	
OWNER TYPE:	Other	CONTACT:	Principal Heritage at Risk Adviser 0117 975 0700	
			the Winterhourne Poor Lot	
SITE NAME:	Bell barrow 100m south of Winterbourne round barrow cemetery, Winterbourne Ab		are vymeer bourne i cor Loc	
	Bell barrow 100m south of Winterbourne round barrow cemetery, Winterbourne Abs		Generally unsatisfactory	
SITE NAME:  DESIGNATION:  PRINCIPAL VULNERABILITY:	round barrow cemetery, Winterbourne Ab	oas		

- A Immediate risk of further rapid deterioration or loss of fabric; no solution agreed.

  B Immediate risk of further rapid deterioration or loss of fabric; solution agreed but not yet implemented.
- C Slow decay; no solution agreed.
- D Slow decay; solution agreed but not yet implemented.
- E Under repair or in fair to good repair, but no user identified; or under threat of vacancy with no obvious new user (applicable only to buildings capable of beneficial use).
- F Repair scheme in progress and (where applicable) end use or user identified; functionally redundant buildings with new use agreed but not yet implemented.

SITE NAME:	Bowl barrow 400m north east of Manor Fa Winterbourne Abbas	arm, part of the Po	ound Hill round barrow cemetery,
DESIGNATION:	Scheduled Monument (No.1011692)	CONDITION:	Generally unsatisfactory
			with major localised problems
PRINCIPAL VULNERABILITY:	Arable clipping	TREND:	Declining
OWNER TYPE:	Other	CONTACT:	Principal Heritage at Risk Adviser 0117 975 0700
SITE NAME:	Bowl barrow 450m north east of Manor Fa Winterbourne Abbas	arm, part of the Po	ound Hill round barrow cemetery,
DESIGNATION:	Scheduled Monument (No.1011691)	CONDITION:	Generally unsatisfactory with major localised problems
PRINCIPAL VULNERABILITY:	Arable clipping	TREND:	Declining
OWNER TYPE:	Other	CONTACT:	Principal Heritage at Risk Adviser 0117 975 0700
SITE NAME:	Group of barrows near Big Wood, Winterb	ourne Abbas	
DESIGNATION:	Scheduled Monument (No.1002696)	CONDITION:	Extensive significant problems
PRINCIPAL VULNERABILITY:	Arable ploughing	TREND:	Declining
OWNER TYPE:	Private	CONTACT:	Principal Heritage at Risk Adviser 0117 975 0700
SITE NAME:	Triple barrow and bowl barrow forming pa 250m north east of Winterbourne Poor Lo		
DESIGNATION:	Scheduled Monument (No.1012030)	CONDITION:	Generally satisfactory
	` ,		but with significant localised problems
PRINCIPAL VULNERABILITY:	Extensive animal burrowing	TREND:	Declining
OWNER TYPE:	Other	CONTACT:	Principal Heritage at Risk Adviser
			0117 975 0700
SITE NAME:	Two bell barrows I5m north of Well Botto Winterbourne Abbas	m Wood, part of t	he Poor Lot round barrow cemetery,
DESIGNATION:	Scheduled Monument (No.1012029)	CONDITION:	Generally unsatisfactory
			with major localised problems
PRINCIPAL VULNERABILITY:	Scrub/tree growth	TREND:	Declining
OWNER TYPE:	Other	CONTACT:	Principal Heritage at Risk Adviser 0117 975 0700
SITE NAME:	Four round barrows north west of Blagdon	n Barn,Winterbou	rne Steepleton
DESIGNATION:	Scheduled Monument (No.1002750)	CONDITION:	Extensive significant problems
PRINCIPAL VULNERABILITY:	Arable ploughing	TREND:	Declining
OWNER TYPE:	Other	CONTACT:	Principal Heritage at Risk Adviser
			0117 975 0700
SITE NAME:	Long barrow on Pound Hill, Winterbourne	Steepleton	
DESIGNATION:	Scheduled Monument (No.1002687)	CONDITION:	Extensive significant problems
		TREALE	
PRINCIPAL VULNERABILITY:	Arable ploughing	TREND:	Declining
PRINCIPAL VULNERABILITY:  OWNER TYPE:	Private	CONTACT:	Principal Heritage at Risk Adviser 0117 975 0700

- A Immediate risk of further rapid deterioration or loss of fabric; no solution agreed.

  B Immediate risk of further rapid deterioration or loss of fabric; solution agreed but not yet implemented.
- C Slow decay; no solution agreed.
- D Slow decay; solution agreed but not yet implemented.
- E Under repair or in fair to good repair, but no user identified; or under threat of vacancy with no obvious new user (applicable only to buildings capable of beneficial use).
- F Repair scheme in progress and (where applicable) end use or user identified; functionally redundant buildings with new use agreed but not yet implemented.

SITE NAME:	Round barrow on Pound Hill, Winterbourne	Steepleton	
DESIGNATION:	Scheduled Monument (No.1002870)	CONDITION:	Extensive significant problems
PRINCIPAL VULNERABILITY:	Arable ploughing	TREND:	Declining
OWNER TYPE:	Other	CONTACT:	Principal Heritage at Risk Adviser 0117 975 0700
SITE NAME:	Round barrow south west of village, Winterb	ourne Steepleto	n
DESIGNATION:	Scheduled Monument (No.1002751)	CONDITION:	Generally unsatisfactory with major localised problems
PRINCIPAL VULNERABILITY:	Moderate animal burrowing	TREND:	Declining
OWNER TYPE:	Other	CONTACT:	Principal Heritage at Risk Adviser 0117 975 0700
SITE NAME:	Round barrows on Sheep Down, Winterbour	ne Steepleton	
DESIGNATION:	Scheduled Monument (No.1003306)	CONDITION:	Extensive significant problems
PRINCIPAL VULNERABILITY:	Arable ploughing	TREND:	Declining
OWNER TYPE:	Other	CONTACT:	Principal Heritage at Risk Adviser 0117 975 0700
SITE NAME:	Three round barrows east of Smitten Corne	r,Winterbourne	
site name: Designation:	Three round barrows east of Smitten Corne Scheduled Monument (No.1003308)	r, Winterbourne	
			Steepleton
DESIGNATION:	Scheduled Monument (No.1003308)	CONDITION:	Steepleton  Extensive significant problems
DESIGNATION: PRINCIPAL VULNERABILITY:	Scheduled Monument (No.1003308) Arable ploughing	CONDITION: TREND: CONTACT:	Steepleton  Extensive significant problems  Declining  Principal Heritage at Risk Adviser  0117 975 0700
DESIGNATION: PRINCIPAL VULNERABILITY: OWNER TYPE:	Scheduled Monument (No.1003308) Arable ploughing Other	CONDITION: TREND: CONTACT:	Steepleton  Extensive significant problems  Declining  Principal Heritage at Risk Adviser  0117 975 0700
DESIGNATION: PRINCIPAL VULNERABILITY: OWNER TYPE: SITE NAME:	Scheduled Monument (No.1003308) Arable ploughing Other  Two round barrows on North Hill, Winterbo	CONDITION: TREND: CONTACT: urne Steepleton	Steepleton  Extensive significant problems  Declining  Principal Heritage at Risk Adviser  0117 975 0700
DESIGNATION: PRINCIPAL VULNERABILITY: OWNER TYPE: SITE NAME:	Scheduled Monument (No.1003308) Arable ploughing Other  Two round barrows on North Hill, Winterbo	CONDITION: TREND: CONTACT: urne Steepleton	Steepleton  Extensive significant problems Declining Principal Heritage at Risk Adviser 0117 975 0700  Generally unsatisfactory
DESIGNATION: PRINCIPAL VULNERABILITY: OWNER TYPE:  SITE NAME: DESIGNATION:	Scheduled Monument (No.1003308) Arable ploughing Other  Two round barrows on North Hill, Winterbo Scheduled Monument (No.1002865)	CONDITION: TREND: CONTACT:  urne Steepleton CONDITION:	Steepleton  Extensive significant problems Declining Principal Heritage at Risk Adviser 0117 975 0700  Generally unsatisfactory with major localised problems
DESIGNATION: PRINCIPAL VULNERABILITY: OWNER TYPE:  SITE NAME: DESIGNATION: PRINCIPAL VULNERABILITY:	Scheduled Monument (No.1003308) Arable ploughing Other  Two round barrows on North Hill, Winterbo Scheduled Monument (No.1002865)  Arable clipping	CONDITION: TREND: CONTACT:  urne Steepleton CONDITION: TREND: CONTACT:	Steepleton  Extensive significant problems Declining Principal Heritage at Risk Adviser 0117 975 0700  Generally unsatisfactory with major localised problems Declining Principal Heritage at Risk Adviser
DESIGNATION: PRINCIPAL VULNERABILITY: OWNER TYPE:  SITE NAME: DESIGNATION: PRINCIPAL VULNERABILITY: OWNER TYPE:	Scheduled Monument (No.1003308) Arable ploughing Other  Two round barrows on North Hill, Winterbo Scheduled Monument (No.1002865)  Arable clipping Other	CONDITION: TREND: CONTACT:  urne Steepleton CONDITION: TREND: CONTACT:	Steepleton  Extensive significant problems Declining Principal Heritage at Risk Adviser 0117 975 0700  Generally unsatisfactory with major localised problems Declining Principal Heritage at Risk Adviser 0117 975 0700  Generally satisfactory
DESIGNATION: PRINCIPAL VULNERABILITY:  OWNER TYPE:  SITE NAME:  DESIGNATION:  PRINCIPAL VULNERABILITY:  OWNER TYPE:	Scheduled Monument (No.1003308) Arable ploughing Other  Two round barrows on North Hill, Winterbo Scheduled Monument (No.1002865)  Arable clipping Other  Bowl barrow Ikm south west of Manor Farm	CONDITION: TREND: CONTACT:  urne Steepleton CONDITION: TREND: CONTACT:	Steepleton  Extensive significant problems Declining Principal Heritage at Risk Adviser 0117 975 0700  Generally unsatisfactory with major localised problems Declining Principal Heritage at Risk Adviser 0117 975 0700



SITE NAME:	Kingston Maurward, Stinsford
DESIGNATION:	Registered Park and Garden Grade II*,
	also part in CA, 8 LBs, 1 SM
CONDITION:	Generally satisfactory
	but with minor localised problems
VULNERABILITY:	Medium

Designed landscape surrounding early C18 house. Later landscape phases include formal Edwardian gardens, now open to the public. House forms nucleus of expanding college. Many post-war and more recent buildings, with impacts on view lines and appreciation of designed landscape. Natural England has grant aided a plan for the park (completed 2011) which may help to guide future restoration and management.

Contact: Principal Heritage at Risk Adviser 0117 975 0700

SITE NAME:	Bothenhampton		
DESIGNATION:	Conservation Area	CONDITION:	At risk
VULNERABILITY:	Unknown	TREND:	Deteriorating
CONTACT:	Kim Sankey (LPA) 01305 251010	NEW ENTRY?:	No

#### PRIORITY (FOR BUILDINGS)

- A Immediate risk of further rapid deterioration or loss of fabric; no solution agreed.

  Immediate risk of further rapid deterioration or loss of fabric; solution agreed but not yet implemented.
- C Slow decay; no solution agreed.
- D Slow decay; solution agreed but not yet implemented.
- E Under repair or in fair to good repair, but no user identified; or under threat of vacancy with no obvious new user (applicable only to buildings capable of beneficial use).

Improving

OWNER TYPE: Corporate, single owner

TREND:

F Repair scheme in progress and (where applicable) end use or user identified; functionally redundant buildings with new use agreed but not yet implemented.

# NOTE: 2011 priority categories are given in brackets.

**ABBREVIATIONS** CA LB LPA NP RPG SM UA WHS

SITE NAME:	Bradford Abbas		
DESIGNATION:	Conservation Area	CONDITION:	At risk
VULNERABILITY:	Unknown	TREND:	Deteriorating
CONTACT:	Kim Sankey (LPA) 01305 251010	NEW ENTRY?:	No
SITE NAME:	Bradpole		
DESIGNATION:	Conservation Area	CONDITION:	At risk
VULNERABILITY:	Unknown	TREND:	No significant change
CONTACT:	Kim Sankey (LPA) 01305 251010	NEW ENTRY?:	No
SITE NAME:	Broadwindsor		
DESIGNATION:	Conservation Area	CONDITION:	At risk
VULNERABILITY:	Unknown	TREND:	No significant change
CONTACT:	Kim Sankey (LPA) 01305 251010	NEW ENTRY?:	No
CITE NAME	Cattistock		
SITE NAME:			A
DESIGNATION:	Conservation Area	CONDITION:	At risk
VULNERABILITY:	Unknown Kim Sankey (LPA) 01305 251010	TREND:	No significant change
CONTACT:	NIII Salikey (LFA) 01303 231010	NEW ENTRY?:	No
SITE NAME:	Charminster		
DESIGNATION:	Conservation Area	CONDITION:	At risk
VULNERABILITY:	Unknown	TREND:	No significant change
CONTACT:	Kim Sankey (LPA) 01305 251010	NEW ENTRY?:	No
SITE NAME:	Charmouth		
DESIGNATION:	Conservation Area	CONDITION:	At risk
VULNERABILITY:	Unknown	TREND:	No significant change
CONTACT:	Kim Sankey (LPA) 01305 251010	NEW ENTRY?:	No
SITE NAME:	Chickerell		
	Conservation Area	CONDITION:	At risk
DESIGNATION: VULNERABILITY:	Unknown	TREND:	No significant change
CONTACT:	Kim Sankey (LPA) 01305 251010	NEW ENTRY?:	No
CONTACT.	14111 Sankey (E17) 01303 231010	INEVV EINTINE.	140
SITE NAME:	Chideock and Seatown		
DESIGNATION:	Conservation Area	CONDITION:	At risk
VULNERABILITY:	Unknown	TREND:	No significant change
CONTACT:	Kim Sankey (LPA) 01305 251010	NEW ENTRY?:	No
SITE NAME:	Dorchester		
DESIGNATION:	Conservation Area	CONDITION:	At risk
VULNERABILITY:	Unknown	TREND:	No significant change
CONTACT:	Kim Sankey (LPA) 01305 251010	NEW ENTRY?:	No No
SITE NAME:	Frampton		
	·		A+ wiels
DESIGNATION:	Conservation Area	CONDITION:	At risk
VULNERABILITY:	Unknown	TREND:	No significant change
CONTACT:	Kim Sankey (LPA) 01305 251010	NEW ENTRY?:	No

- A Immediate risk of further rapid deterioration or loss of fabric; no solution agreed.

  B Immediate risk of further rapid deterioration or loss of fabric; solution agreed but not yet implemented.
- C Slow decay; no solution agreed.
- D Slow decay; solution agreed but not yet implemented.
- E Under repair or in fair to good repair, but no user identified; or under threat of vacancy with no obvious new user (applicable only to buildings capable of beneficial use).
- F Repair scheme in progress and (where applicable) end use or user identified; functionally redundant buildings with new use agreed but not yet implemented.

# NOTE: 2011 priority categories are given in brackets.

# ABBREVIATIONS

CA LB LPA NP RPG SM UA WHS

SITE NAME:	Herrison		
DESIGNATION:	Conservation Area	CONDITION:	At risk
VULNERABILITY:	Unknown	TREND:	No significant change
CONTACT:	Kim Sankey (LPA) 01305 251010	NEW ENTRY?:	No
SITE NAME:	Litton Cheney		
DESIGNATION:	Conservation Area	CONDITION:	At risk
VULNERABILITY:	Unknown	TREND:	No significant change
CONTACT:	Kim Sankey (LPA) 01305 251010	NEW ENTRY?:	No
SITE NAME:	Maiden Newton and Higher Frome Vauchu	rch	
DESIGNATION:	Conservation Area	CONDITION:	At risk
VULNERABILITY:	Unknown	TREND:	No significant change
CONTACT:	Kim Sankey (LPA) 01305 251010	NEW ENTRY?:	No
SITE NAME:	Owermoigne		
DESIGNATION:	Conservation Area	CONDITION:	At risk
VULNERABILITY:	Unknown	TREND:	No significant change
CONTACT:	Kim Sankey (LPA) 01305 251010	NEW ENTRY?:	No
SITE NAME:	Piddletrenthide		
DESIGNATION:	Conservation Area	CONDITION:	At risk
VULNERABILITY:	Unknown	TREND:	No significant change
CONTACT:	Kim Sankey (LPA) 01305 251010	NEW ENTRY?:	No
SITE NAME:	Portesham		
DESIGNATION:	Conservation Area	CONDITION:	At risk
VULNERABILITY:	Unknown	TREND:	Improving
CONTACT:	Kim Sankey (LPA) 01305 251010	NEW ENTRY?:	No
SITE NAME:	Puddletown		
DESIGNATION:	Conservation Area	CONDITION:	At risk
VULNERABILITY:	Unknown	TREND:	No significant change
CONTACT:	Kim Sankey (LPA) 01305 251010	NEW ENTRY?:	No.
	, , , , , , , , , , , , , , , , , , , ,		
SITE NAME:	Shipton Gorge		
DESIGNATION:	Conservation Area	CONDITION:	At risk
VULNERABILITY:	Unknown	TREND:	No significant change
CONTACT:	Kim Sankey (LPA) 01305 251010	NEW ENTRY?:	No
SITE NAME:	Symondsbury		
DESIGNATION:	Conservation Area	CONDITION:	At risk
VULNERABILITY:	Unknown	TREND:	No significant change
CONTACT:	Kim Sankey (LPA) 01305 251010	NEW ENTRY?:	No
	West Knighton		
SITE NAME:			
	Conservation Area	CONDITION:	At risk
SITE NAME:  DESIGNATION:  VULNERABILITY:	Conservation Area Unknown	CONDITION: TREND:	At risk No significant change

- A Immediate risk of further rapid deterioration or loss of fabric; no solution agreed.

  B Immediate risk of further rapid deterioration or loss of fabric; solution agreed but not yet implemented.
- C Slow decay; no solution agreed.
- D Slow decay; solution agreed but not yet implemented.
- E Under repair or in fair to good repair, but no user identified; or under threat of vacancy with no obvious new user (applicable only to buildings capable of beneficial use).
- F Repair scheme in progress and (where applicable) end use or user identified; functionally redundant buildings with new use agreed but not yet implemented.


# NOTE: 2011 priority categories are given in brackets.

# ABBREVIATIONS

CA LB LPA NP RPG SM UA WHS

SITE NAME:	Whitchurch Canonicorum		
DESIGNATION:	Conservation Area	CONDITION:	At risk
VULNERABILITY:	Unknown	TREND:	No significant change
CONTACT:	Kim Sankey (LPA) 01305 251010	NEW ENTRY?:	No
SITE NAME:	Winterbourne Abbas		
SITE NAME: DESIGNATION:	Winterbourne Abbas Conservation Area	CONDITION:	At risk
		CONDITION: TREND:	At risk No significant change

#### WEYMOUTH AND PORTLAND



Rufus Castle, Church Ope Road, Easton, Portland

DESIGNATION: Listed Building Grade I, SM

CONDITION: Poor
OCCUPANCY: N/A
PRIORITY: D (D)
OWNER TYPE: Private

Present structure probably late CI5, on site of earlier building captured in II42 by Earl Robert of Gloucester. Ruinous and in need of conservative repair and consolidation. Scheme of repair and urgent works carried out in 2010 with English Heritage grant.

Contact: Principal Heritage at Risk Adviser 0117 975 0700



SITE NAME: Church of St Peter, Grove Road, Grove, Portland

DESIGNATION: Listed Building Grade II\*

CONDITION: Poor

OCCUPANCY: Vacant

PRIORITY: C (C)

OWNERTYPE: Private

Former robust Romanesque church, 1872. Built by convict labour from Portland's prison and later transferred to the parish. No longer used for worship, and in poor condition.

Contact: Principal Heritage at Risk Adviser 0117 975 0700



SITE NAME: Sandsfoot Castle, Weymouth

OWNER TYPE: Local authority

DESIGNATION: Listed Building Grade I, SM

CONDITION: Poor

OCCUPANCY: N/A

PRIORITY: F (F)

The castle is one of a pair built by Henry VIII to protect the Portland Anchorage, the other being Portland Castle. It is a scheduled monument and grade I listed. The castle is built on soft clays that even with the protection of the Portland Breakwaters suffer from ongoing erosion and instability. Works of consolidation and repair are nearing completion under scheduled monument consent and with HLF grant aid.

Contact: Principal Heritage at Risk Adviser 0117 975 0700



Maiden Street Methodist Church,
Maiden Street,
Weymouth

Weymouth

DESIGNATION: Listed Building Grade II\*, CA

CONDITION: Very bad

OCCUPANCY: Vacant

PRIORITY: D (D)

Former church. Fire in January 2002 left the church a gutted, roofless ruin. Subsequent health and safety works completely cleared the interior. Consent has been granted but not implemented for conversion/reconstruction to a mixed residential and commercial use. The new owners submitted an application for restoration of part of the building.

Contact: Principal Heritage at Risk Adviser 0117 975 0700

	OCCUPANCY: PRIORITY: OWNER TYPE:	D (D) Religious organisation	Contact: Prin	'
SITE NAME:	Battery 20	Oyds (180m) east of the Naval cemeter	y, Portland	
DESIGNATION:	Scheduled	Monument (No.1002412)	CONDITION:	Generally u

DESIGNATION:	Scheduled Monument (No.1002412)	CONDITION:	Generally unsatisfactory
			with major localised problems
PRINCIPAL VULNERABILITY:	Scrub/tree growth	TREND:	Declining
OWNER TYPE:	Government or Agency	CONTACT:	Principal Heritage at Risk Adviser
			0117 975 0700

#### PRIORITY (FOR BUILDINGS)

- A Immediate risk of further rapid deterioration or loss of fabric; no solution agreed.
- B Immediate risk of further rapid deterioration or loss of fabric; solution agreed but not yet implemented.
- C Slow decay; no solution agreed.
- D Slow decay; solution agreed but not yet implemented.
- E Under repair or in fair to good repair, but no user identified; or under threat of vacancy with no obvious new user (applicable only to buildings capable of beneficial use).
- Repair scheme in progress and (where applicable) end use or user identified; functionally redundant buildings with new use agreed but not yet implemented.

NOTE: 2011 priority categories are given in brackets.

# ABBREVIATIONS

CA Conservation Area
LB Listed Building
LPA Local Planning Authority
NP National Park
RPG Registered Park and Garden
SM Scheduled Monument
UA Unitary Authority
WHS World Heritage Site

SITE NAME:	RAF Portland, site of Rotor early warning ra	ıdar station, Portl	and
DESIGNATION:	Scheduled Monument (No.1021302)	CONDITION:	Extensive significant problems
PRINCIPAL VULNERABILITY:	Other	TREND:	Declining
OWNER TYPE:	Private	CONTACT:	Principal Heritage at Risk Adviser 0117 975 0700
SITE NAME:	The Verne Citadel, Portland		
DESIGNATION:	Scheduled Monument (No.1002411)	CONDITION:	Generally satisfactory but with significant localised problems
PRINCIPAL VULNERABILITY:	Deterioration - in need of management	TREND:	Improving
OWNER TYPE:	Government or Agency	CONTACT:	Principal Heritage at Risk Adviser 0117 975 0700
SITE NAME:	Group of round barrows on Ridgeway, Weyr	mouth and Portla	nd
DESIGNATION:	Scheduled Monument (No.1002760)	CONDITION:	Extensive significant problems

DESIGNATION:	Scheduled Monument (No.1002760)	CONDITION:	Extensive significant problems
PRINCIPAL VULNERABILITY:	Arable ploughing	TREND:	Declining
OWNER TYPE:	Private	CONTACT:	Principal Heritage at Risk Adviser 0117 975 0700

DESIGNATION:	Conservation Area	CONDITION:	Fair
VULNERABILITY:	Medium	TREND:	Deteriorating
CONTACT:	Colin Ellis (LPA) 01305 838334	NEW ENTRY?:	No

# **GLOUCESTERSHIRE**

#### **COTSWOLD**



Barrington Park, SITE NAME: Barrington

Country house built circa 1736-38, extended late CI9. Full repair of the house is nearing completion.

DESIGNATION: Listed Building Grade I, CA, RPG II Fair CONDITION: OCCUPANCY: Vacant F (F) PRIORITY: OWNERTYPE: Private

Contact: Principal Heritage at Risk Adviser 0117 975 0700



Dovecote. SITE NAME: Barrington Park, Barrington

DESIGNATION: Listed Building Grade II\*, CA, RPG II Poor CONDITION:

N/A OCCUPANCY: PRIORITY: F (F) Private OWNER TYPE:

CI8 domed dovecote with Ionic portico on east side, located approximately 500 metres north west of the house in open parkland. Emergency works to arrest further decay have been undertaken and full repairs will start when the house repairs are completed.

Contact: Principal Heritage at Risk Adviser 0117 975 0700



SITE NAME: Gothick Seat (Temple), Barrington Park,

Barrington

DESIGNATION: Listed Building Grade II\*, CA, RPG II Very bad CONDITION:

N/A OCCUPANCY: F (F) PRIORITY

OWNERTYPE: Private

Mid CI8 garden temple, situated 100 metres to south west of the house in the gardens. Emergency works to arrest further decay have been undertaken and full repairs will start when the house repairs are completed.

Contact: Principal Heritage at Risk Adviser 0117 975 0700

#### PRIORITY (FOR BUILDINGS)

- Immediate risk of further rapid deterioration or loss of fabric; no solution agreed.
- Immediate risk of further rapid deterioration or loss of fabric; solution agreed but not yet implemented.
- C Slow decay; no solution agreed.
- D Slow decay; solution agreed but not yet implemented.
- E Under repair or in fair to good repair, but no user identified; or under threat of vacancy with no obvious new user (applicable only to buildings capable of beneficial use).
- Repair scheme in progress Repair scheme in progress and (where applicable) end use or user identified; functionally redundant buildings with new use agreed but not yet implemented.

NOTE: 2011 priority categories are given in brackets.

# **ABBREVIATIONS**

CA LB LPA NP RPG SM Conservation Area Conservation Area Listed Building Local Planning Authority National Park Registered Park and Garden Scheduled Monument Unitary Authority World Heritage Site



Roman Doric Temple, SITE NAME: Barrington Park,

Barrington

DESIGNATION: Listed Building Grade II\*, CA, RPG II

CONDITION: N/A OCCUPANCY: F (F) Mid CI8 garden temple located in the CI8 gardens of Barrington Park. Emergency works to arrest further decay have been undertaken and full repairs will start when the house repairs are completed.

Contact: Principal Heritage at Risk Adviser 0117 975 0700



Elizabeth Pengree Memorial, The Square,

**Blockley** 

Private

DESIGNATION: Listed Building Grade II\*, CA

Poor CONDITION: N/A C(C)PRIORITY: Unknown OWNER TYPE:

Commemorative monument (1770s) decaying on one side and the railings are in poor condition. Basic maintenance has been undertaken, but no significant repairs.

Contact: Principal Heritage at Risk Adviser 0117 975 0700



Alfreds Hall, SITE NAME: Cirencester Park. Cirencester

DESIGNATION: Listed Building Grade II\*, CA, RPG I

Very bad CONDITION: N/A OCCUPANCY: C (C) PRIORITY: OWNERTYPE: Private

Folly, begun 1721, designed by Lord Bathurst with Alexander Pope's advice, completed 1732. Probably the earliest CI8 mock Gothic castle; part former house, part banqueting house and part mock ruin. Located in Oakley Wood, with rides radiating from it through the wood.

Contact: Principal Heritage at Risk Adviser 0117 975 0700



SITE NAME: Church of St Mary the Virgin, Cowley

A small Cotswold stone church in a Cotswold village. The Cotswold stone slates are decaying badly having long reached the end of their life. A repair grant has been offered for the replacement of the stone slate roof coverings which will be renewed during 2012.

DESIGNATION: Listed Place of Worship Grade II\*, CA CONDITION: Very bad F (B) PRIORITY:

Religious organisation

Contact: Principal Heritage at Risk Adviser 0117 975 0700



Church of St Edward, SITE NAME: Hawling

A small Cotswold stone church in a Cotswold village. The stone tile roofs are falling apart and the gutters are leaking. A Repair Grant for Places of Worship has been offered for the renewal of the stone tile roofs and the repair of the rainwater goods, which will be completed in 2012.

DESIGNATION: Listed Place of Worship Grade II\* Very bad CONDITION:

F (B) PRIORITY:

OWNER TYPE:

OWNER TYPE: Religious organisation

Contact: Principal Heritage at Risk Adviser 0117 975 0700

SITE NAME

#### Two bowl barrows 690m and 790m north of The Manor Farm, Avening

DESIGNATION:	Scheduled Monument (No.1017337)	CONDITION:	Extensive significant problems
PRINCIPAL VULNERABILITY:	Arable ploughing	TREND:	Declining
OWNER TYPE:	Private	CONTACT:	Principal Heritage at Risk Adviser
			0117 975 0700

SITE NAME:	Perrott's Brook dykes, Bagendon		
DESIGNATION:	Scheduled Monument (No.1003436)	CONDITION:	Generally unsatisfactory
			with major localised problems
PRINCIPAL VULNERABILITY:	Extensive animal burrowing	TREND:	Declining
OWNER TYPE:	Private	CONTACT:	Principal Heritage at Risk Adviser
			0117 975 0700

#### PRIORITY (FOR BUILDINGS)

- Immediate risk of further rapid deterioration or loss of fabric; no solution agreed.
- Immediate risk of further rapid deterioration or loss of fabric; solution agreed but not yet implemented.
- C Slow decay; no solution agreed.
- D Slow decay; solution agreed but not yet implemented.
- Under repair or in fair to good repair, but no user identified; or under threat of vacancy with no obvious new user (applicable only to buildings capable of beneficial use).
- Repair scheme in progress Repair scheme in progress and (where applicable) end use or user identified; functionally redundant buildings with new use agreed but not yet implemented.

#### NOTE: 2011 priority categories are given in brackets.

ABBREVIATIONS CA LB LPA NP RPG SM Conservation Area Conservation Area Listed Building Local Planning Authority National Park Registered Park and Garden Scheduled Monument Unitary Authority World Heritage Site

SITE NAME:	Bowl barrow 800m north east of Beverston	Castle Farm, Bev	erstone
DESIGNATION:	Scheduled Monument (No.1008197)	CONDITION:	Extensive significant problems
PRINCIPAL VULNERABILITY:	Arable ploughing	TREND:	Declining
OWNER TYPE:	Private	CONTACT:	Principal Heritage at Risk Adviser 0117 975 0700
SITE NAME:	Long barrow 800m north east of Oldwalls F	arm, Bibury	
DESIGNATION:	Scheduled Monument (No.1018163)	CONDITION:	Extensive significant problems
PRINCIPAL VULNERABILITY:	Arable ploughing	TREND:	Declining
OWNER TYPE:	Private	CONTACT:	Principal Heritage at Risk Adviser 0117 975 0700
SITE NAME:	Wayside cross socket stone I25m NNW of	Kilkenny Cottage	s, Bibury
DESIGNATION:	Scheduled Monument (No.1014414)	CONDITION:	Generally unsatisfactory with major localised problems
PRINCIPAL VULNERABILITY:	Deterioration - in need of management	TREND:	Declining
OWNER TYPE:	Local authority	CONTACT:	Principal Heritage at Risk Adviser 0117 975 0700
SITE NAME:	West Barrow: a long barrow 200m west of	_eighterton Schoo	ol, Boxwell with Leighterton
DESIGNATION:	Scheduled Monument (No.1013590)	CONDITION:	Generally unsatisfactory with major localised problems
PRINCIPAL VULNERABILITY:	Localised/limited animal burrowing	TREND:	Declining
OWNER TYPE:	Private	CONTACT:	Principal Heritage at Risk Adviser 0117 975 0700
SITE NAME:	Round barrow north of Chedworth Roman	villa, Chedworth	
DESIGNATION:	Scheduled Monument (No.1003346)	CONDITION:	Extensive significant problems
PRINCIPAL VULNERABILITY:	Digging	TREND:	Declining
OWNER TYPE:	Private	CONTACT:	Principal Heritage at Risk Adviser 0117 975 0700
SITE NAME:	Settlement south east of Chesterton Farm,	Cirencester	
DESIGNATION:	Scheduled Monument (No.1003444)	CONDITION:	Extensive significant problems
PRINCIPAL VULNERABILITY:	Arable ploughing	TREND:	Declining
OWNER TYPE:	Private	CONTACT:	Principal Heritage at Risk Adviser 0117 975 0700
SITE NAME:	Crickley Hill camp, Coberley		
DESIGNATION:	Scheduled Monument (No.1003586)	CONDITION:	Generally satisfactory but with significant localised problems
PRINCIPAL VULNERABILITY:	Extensive animal burrowing	TREND:	Declining
OWNER TYPE:	Private	CONTACT:	Principal Heritage at Risk Adviser 0117 975 0700
SITE NAME:	Two bowl barrows, known as Crippet's Woo 560m and 590m north east of Dryhill Farm,		,
DESIGNATION:	Scheduled Monument (No.1017041)	CONDITION:	Extensive significant problems
	A 11 1 1 1 1 1 1 1 1 1 1 1 1 1 1 1 1 1		Declining
PRINCIPAL VULNERABILITY:	Arable ploughing	TREND:	Principal Heritage at Risk Adviser

- A Immediate risk of further rapid deterioration or loss of fabric; no solution agreed.

  B Immediate risk of further rapid deterioration or loss of fabric; solution agreed but not yet implemented.
- C Slow decay; no solution agreed.
- D Slow decay; solution agreed but not yet implemented.
- E Under repair or in fair to good repair, but no user identified; or under threat of vacancy with no obvious new user (applicable only to buildings capable of beneficial use).
- F Repair scheme in progress and (where applicable) end use or user identified; functionally redundant buildings with new use agreed but not yet implemented.

	Norbury Camp hillfort, Colesbourne		
DESIGNATION:	Scheduled Monument (No.1018167)	CONDITION:	Extensive significant problems
PRINCIPAL VULNERABILITY:	Arable ploughing	TREND:	Declining
OWNER TYPE:	Private	CONTACT:	Principal Heritage at Risk Adviser 0117 975 0700
SITE NAME:	Condicote bowl barrow, Condicote		
DESIGNATION:	Scheduled Monument (No.1016080)	CONDITION:	Extensive significant problems
PRINCIPAL VULNERABILITY:	Arable ploughing	TREND:	Declining
OWNER TYPE:	Private	CONTACT:	Principal Heritage at Risk Adviser 0117 975 0700
SITE NAME:	Tump Barn bowl barrow, Didmarton		
DESIGNATION:	Scheduled Monument (No.1016077)	CONDITION:	Generally unsatisfactory
			with major localised problems
PRINCIPAL VULNERABILITY:	Extensive animal burrowing	TREND:	Declining
OWNER TYPE:	Private	CONTACT:	Principal Heritage at Risk Adviser 0117 975 0700
SITE NAME:	Camp at Upper Dowdeswell, Dowdeswell		
DESIGNATION:	Scheduled Monument (No.1003321)	CONDITION:	Extensive significant problems
PRINCIPAL VULNERABILITY:	Arable ploughing	TREND:	Declining
OWNER TYPE:	Private	CONTACT:	Principal Heritage at Risk Adviser 0117 975 0700
SITE NAME:	Hillfort 320m north east of Castle Barn Far	rm, Dowdeswell	
DESIGNATION:	Scheduled Monument (No.1018170)	CONDITION:	Extensive significant problems
PRINCIPAL VULNERABILITY:	Arable ploughing	TREND:	Declining
OWNER TYPE:	Private	CONTACT:	Principal Heritage at Risk Adviser 0117 975 0700
	Lineover long barrow, 530m south west of	Castle Barn Farm	Dowdeswell
SITE NAME:			
	Scheduled Monument (No.1018166)	CONDITION:	Extensive significant problems
designation:	Scheduled Monument (No.1018166) Arable ploughing		Declining
DESIGNATION: PRINCIPAL VULNERABILITY:		CONDITION:	
DESIGNATION: PRINCIPAL VULNERABILITY: OWNER TYPE:	Arable ploughing	CONDITION: TREND: CONTACT:	Declining Principal Heritage at Risk Adviser 0117 975 0700
DESIGNATION: PRINCIPAL VULNERABILITY: OWNER TYPE: SITE NAME:	Arable ploughing Private	CONDITION: TREND: CONTACT:	Declining Principal Heritage at Risk Adviser 0117 975 0700  tleach Generally satisfactory
DESIGNATION: PRINCIPAL YULNERABILITY: OWNER TYPE:  SITE NAME: DESIGNATION:	Arable ploughing Private  Round barrow 750m north east of Eastlead	condition:  TREND:  CONTACT:  chdowns Farm, Eas	Declining Principal Heritage at Risk Adviser 0117 975 0700  tleach Generally satisfactory but with significant localised problems Declining
SITE NAME:  DESIGNATION: PRINCIPAL VULNERABILITY:  OWNER TYPE:  SITE NAME:  DESIGNATION:  PRINCIPAL VULNERABILITY:  OWNER TYPE:	Arable ploughing Private  Round barrow 750m north east of Eastlead Scheduled Monument (No.1016506)	CONDITION: TREND: CONTACT:  chdowns Farm, Eas	Declining Principal Heritage at Risk Adviser 0117 975 0700  tleach Generally satisfactory but with significant localised problems
DESIGNATION: PRINCIPAL VULNERABILITY: OWNER TYPE:  SITE NAME: DESIGNATION: PRINCIPAL VULNERABILITY: OWNER TYPE:	Arable ploughing Private  Round barrow 750m north east of Eastleac Scheduled Monument (No.1016506)  Arable ploughing	CONDITION: TREND: CONTACT: CONDITION: TREND: CONDITION: TREND: CONTACT:	Declining Principal Heritage at Risk Adviser 0117 975 0700  tleach Generally satisfactory but with significant localised problems Declining Principal Heritage at Risk Adviser 0117 975 0700
DESIGNATION: PRINCIPAL VULNERABILITY: OWNER TYPE:  SITE NAME: DESIGNATION: PRINCIPAL VULNERABILITY:	Arable ploughing Private  Round barrow 750m north east of Eastleace Scheduled Monument (No.1016506)  Arable ploughing Private	CONDITION: TREND: CONTACT: CONDITION: TREND: CONDITION: TREND: CONTACT:	Declining Principal Heritage at Risk Adviser 0117 975 0700  tleach Generally satisfactory but with significant localised problems Declining Principal Heritage at Risk Adviser 0117 975 0700
DESIGNATION: PRINCIPAL VULNERABILITY: OWNER TYPE:  SITE NAME: DESIGNATION: PRINCIPAL VULNERABILITY: OWNER TYPE:	Arable ploughing Private  Round barrow 750m north east of Eastlead Scheduled Monument (No.1016506)  Arable ploughing Private  Bowl barrow in Three Ash Belt, 460m north	CONDITION: TREND: CONTACT: CONDITION: TREND: CONDITION: TREND: CONTACT:	Declining Principal Heritage at Risk Adviser 0117 975 0700  tleach Generally satisfactory but with significant localised problems Declining Principal Heritage at Risk Adviser 0117 975 0700  od Farm, Edgeworth Generally unsatisfactory

- A Immediate risk of further rapid deterioration or loss of fabric; no solution agreed.

  B Immediate risk of further rapid deterioration or loss of fabric; solution agreed but not yet implemented.
- C Slow decay; no solution agreed.
- D Slow decay; solution agreed but not yet implemented.
- E Under repair or in fair to good repair, but no user identified; or under threat of vacancy with no obvious new user (applicable only to buildings capable of beneficial use).
- F Repair scheme in progress and (where applicable) end use or user identified; functionally redundant buildings with new use agreed but not yet implemented.

SITE NAME:	Settlement site south of Claydon Cottages,	Fairford	
DESIGNATION:	Scheduled Monument (No.1003443)	CONDITION:	Extensive significant problems
PRINCIPAL VULNERABILITY:	Mineral extraction / related subsidence	TREND:	Declining
OWNER TYPE:	Private	CONTACT:	Principal Heritage at Risk Adviser
			0117 975 0700
ITE NAME:	Round barrow 300m west of Church Farm,	Guiting Power	
DESIGNATION:	Scheduled Monument (No.1017338)	CONDITION:	Extensive significant problems
PRINCIPAL VULNERABILITY:	Arable ploughing	TREND:	Declining
OWNER TYPE:	Private	CONTACT:	Principal Heritage at Risk Adviser
			0117 975 0700
SITE NAME:	Icomb camp, Icomb		
DESIGNATION:	Scheduled Monument (No.1003342)	CONDITION:	Extensive significant problems
PRINCIPAL VULNERABILITY:	Arable ploughing	TREND:	Declining
OWNER TYPE:	Private	CONTACT:	Principal Heritage at Risk Adviser
			0117 975 0700
ITE NAME:	Bowl barrow 450m west of Lasborough, Kir	igscote	
DESIGNATION:	Scheduled Monument (No.1009159)	CONDITION:	Extensive significant problems
PRINCIPAL VULNERABILITY:	Arable ploughing	TREND:	Declining
DWNER TYPE:	Private	CONTACT:	Principal Heritage at Risk Adviser
			0117 975 0700
TE NAME:	The Chessalls Roman town, Kingscote		
DESIGNATION:	Scheduled Monument (No.1018607)	CONDITION:	Extensive significant problems
RINCIPAL VULNERABILITY:	Metal detecting	TREND:	Declining
OWNER TYPE:	Private	CONTACT:	Principal Heritage at Risk Adviser
			0117 975 0700
TITE NAME:	Roman villa 600yds (550m) north east of G	reat Lemhill Farm	, Lechlade
	6 1 1 1 1 1 1 1 1 1 1 1 1 1 1 1 1 1 1 1		E
DESIGNATION:	Scheduled Monument (No.1003420)	CONDITION:	Extensive significant problems
	Extensive animal burrowing	CONDITION: TREND:	Declining
PRINCIPAL VULNERABILITY:	,		Declining Principal Heritage at Risk Adviser
DESIGNATION: PRINCIPAL VULNERABILITY: OWNER TYPE:	Extensive animal burrowing	TREND:	Declining
PRINCIPAL VULNERABILITY:	Extensive animal burrowing	TREND:	Declining Principal Heritage at Risk Adviser
PRINCIPAL VULNERABILITY:  DWNER TYPE:  SITE NAME:	Extensive animal burrowing Private  Chessels Roman site, Lower Slaughter Scheduled Monument (No.1003466)	TREND:	Declining Principal Heritage at Risk Adviser 0117 975 0700  Extensive significant problems
PRINCIPAL VULNERABILITY:  DWINER TYPE:  SITE NAME:  DESIGNATION:	Extensive animal burrowing Private  Chessels Roman site, Lower Slaughter Scheduled Monument (No.1003466) Arable ploughing	TREND: CONTACT:	Declining Principal Heritage at Risk Adviser 0117 975 0700  Extensive significant problems Declining
PRINCIPAL VULNERABILITY: OWNER TYPE:	Extensive animal burrowing Private  Chessels Roman site, Lower Slaughter Scheduled Monument (No.1003466)	TREND: CONTACT:  CONDITION:	Declining Principal Heritage at Risk Adviser 0117 975 0700  Extensive significant problems Declining
PRINCIPAL VULNERABILITY:  OWNER TYPE:  SITE NAME:  DESIGNATION:  PRINCIPAL VULNERABILITY:	Extensive animal burrowing Private  Chessels Roman site, Lower Slaughter Scheduled Monument (No.1003466) Arable ploughing	TREND: CONTACT:  CONDITION: TREND: CONTACT:	Declining Principal Heritage at Risk Adviser 0117 975 0700  Extensive significant problems Declining Principal Heritage at Risk Adviser 0117 975 0700
PRINCIPAL VULNERABILITY:  OWNER TYPE:  SITE NAME:  DESIGNATION:  PRINCIPAL VULNERABILITY:  OWNER TYPE:	Extensive animal burrowing Private  Chessels Roman site, Lower Slaughter  Scheduled Monument (No.1003466)  Arable ploughing Private  New Court Ground Roman villa (south of r	TREND: CONTACT:  CONDITION: TREND: CONTACT:	Declining Principal Heritage at Risk Adviser 0117 975 0700  Extensive significant problems Declining Principal Heritage at Risk Adviser 0117 975 0700
PRINCIPAL VULNERABILITY:  OWNER TYPE:  SITE NAME:  DESIGNATION:  PRINCIPAL VULNERABILITY:  OWNER TYPE:  SITE NAME:  DESIGNATION:	Extensive animal burrowing Private  Chessels Roman site, Lower Slaughter  Scheduled Monument (No.1003466) Arable ploughing Private  New Court Ground Roman villa (south of rescheduled Monument (No.1003340)	TREND: CONTACT:  CONDITION: TREND: CONTACT:  new buildings), Na CONDITION:	Declining Principal Heritage at Risk Adviser 0117 975 0700  Extensive significant problems Declining Principal Heritage at Risk Adviser 0117 975 0700  Extensive significant problems
PRINCIPAL VULNERABILITY:  OWNER TYPE:  SITE NAME:  DESIGNATION:  PRINCIPAL VULNERABILITY:  OWNER TYPE:	Extensive animal burrowing Private  Chessels Roman site, Lower Slaughter  Scheduled Monument (No.1003466)  Arable ploughing Private  New Court Ground Roman villa (south of r	TREND: CONTACT:  CONDITION: TREND: CONTACT:	Declining Principal Heritage at Risk Adviser 0117 975 0700  Extensive significant problems Declining Principal Heritage at Risk Adviser 0117 975 0700

- A Immediate risk of further rapid deterioration or loss of fabric; no solution agreed.

  B Immediate risk of further rapid deterioration or loss of fabric; solution agreed but not yet implemented.
- C Slow decay; no solution agreed.
- D Slow decay; solution agreed but not yet implemented.
- E Under repair or in fair to good repair, but no user identified; or under threat of vacancy with no obvious new user (applicable only to buildings capable of beneficial use).
- F Repair scheme in progress and (where applicable) end use or user identified; functionally redundant buildings with new use agreed but not yet implemented.

SITE NAME:	Summerhill prehistoric site, Naunton		
DESIGNATION:	Scheduled Monument (No.1003339)	CONDITION:	Extensive significant problems
PRINCIPAL VULNERABILITY:	Arable ploughing	TREND:	Declining
OWNER TYPE:	Private	CONTACT:	Principal Heritage at Risk Adviser 0117 975 0700
SITE NAME:	Bowl barrow in Inlands Plantation, 650m so	outh of Hazleton N	1anor Farm, Rodmarton
DESIGNATION:	Scheduled Monument (No.1008788)	CONDITION:	Extensive significant problems
PRINCIPAL VULNERABILITY:	Extensive animal burrowing	TREND:	Declining
OWNER TYPE:	Private	CONTACT:	Principal Heritage at Risk Adviser 0117 975 0700
SITE NAME:	Two bowl barrows 180m south east of Har	esdown Barn, Rod	lmarton
DESIGNATION:	Scheduled Monument (No.1008796)	CONDITION:	Extensive significant problems
PRINCIPAL VULNERABILITY:	Arable ploughing	TREND:	Declining
OWNER TYPE:	Private	CONTACT:	Principal Heritage at Risk Adviser 0117 975 0700
SITE NAME:	Bowl barrow I20m north of Home Farm, S	herborne	
DESIGNATION:	Scheduled Monument (No.1017082)	CONDITION:	Extensive significant problems
PRINCIPAL VULNERABILITY:	Arable ploughing	TREND:	Declining
OWNER TYPE:	Private	CONTACT:	Principal Heritage at Risk Adviser 0117 975 0700
SITE NAME:	South Cerney castle, South Cerney		
DESIGNATION:	Scheduled Monument (No.1003422)	CONDITION:	Generally unsatisfactory with major localised problems
PRINCIPAL VULNERABILITY:	Extensive animal burrowing	TREND:	Declining
OWNER TYPE:	Private	CONTACT:	Principal Heritage at Risk Adviser 0117 975 0700
SITE NAME:	Two bowl barrows 260m north of Chalk H		
DESIGNATION:	Scheduled Monument (No.1008194)	CONDITION:	Extensive significant problems
PRINCIPAL VULNERABILITY:	Arable ploughing	TREND:	Declining
OWNER TYPE:	Private	CONTACT:	Principal Heritage at Risk Adviser 0117 975 0700
SITE NAME:	Two bowl barrows 80m north of Arch Hol	low, Swell	
DESIGNATION:	Scheduled Monument (No.1008621)	CONDITION:	Generally satisfactory but with significant localised problems
PRINCIPAL VULNERABILITY:	Arable ploughing	TREND:	Declining
OWNER TYPE:	Private	CONTACT:	Principal Heritage at Risk Adviser 0117 975 0700
SITE NAME:	Bowl barrow 990m south east of Bemboro round barrow cemetery, Temple Guiting	ough Farm: part of	the Bemborough Farm
DESIGNATION:	Scheduled Monument (No.1020654)	CONDITION:	Extensive significant problems
PRINCIPAL VULNERABILITY:	Arable ploughing	TREND:	Declining
	Private	CONTACT:	Principal Heritage at Risk Adviser

- A Immediate risk of further rapid deterioration or loss of fabric; no solution agreed.

  B Immediate risk of further rapid deterioration or loss of fabric; solution agreed but not yet implemented.
- C Slow decay; no solution agreed.
- D Slow decay; solution agreed but not yet implemented.
- E Under repair or in fair to good repair, but no user identified; or under threat of vacancy with no obvious new user (applicable only to buildings capable of beneficial use).
- F Repair scheme in progress and (where applicable) end use or user identified; functionally redundant buildings with new use agreed but not yet implemented.

SITE NAME:	Earthwork north of Lyne's Barn, Temple Guiting		
DESIGNATION:	Scheduled Monument (No.1003328)	CONDITION:	Generally unsatisfactory
			with major localised problems
PRINCIPAL VULNERABILITY:	No known threat	TREND:	Declining
OWNER TYPE:	Private	CONTACT:	Principal Heritage at Risk Adviser 0117 975 0700

SITE NAME:	Bowl barrow 335m south east of Broadfield Farm, Tetbury Upton		
DESIGNATION:	Scheduled Monument (No.1016838)	CONDITION:	Generally unsatisfactory with major localised problems
PRINCIPAL VULNERABILITY:	Extensive animal burrowing	TREND:	Declining
OWNER TYPE:	Other	CONTACT:	Principal Heritage at Risk Adviser 0117 975 0700

SITE NAME:	Four bowl barrows forming part of a round barrow cemetery, and a long barrow 550m NNE of Eyford Hill Farm, Upper Slaughter		
DESIGNATION:	Scheduled Monument (No.1020987)	CONDITION:	Extensive significant problems
PRINCIPAL VULNERABILITY:	Arable ploughing	TREND:	Declining
OWNER TYPE:	Private	CONTACT:	Principal Heritage at Risk Adviser
			0117 975 0700

SITE NAME:	Syreford Farm bowl barrow, 450m south west of Oxpens, Whittington		
DESIGNATION:	Scheduled Monument (No.1018155)	CONDITION:	Generally unsatisfactory
			with major localised problems
PRINCIPAL VULNERABILITY:	Arable clipping	TREND:	Declining
OWNER TYPE:	Private	CONTACT:	Principal Heritage at Risk Adviser
			0117 975 0700



Hatherop Castle, SITE NAME: Hatherop/Quenington DESIGNATION: Registered Park and Garden Grade II, also part in CA, 2 LBs, 1 SM Generally unsatisfactory with major localised problems VULNERABILITY: Medium Stable TREND: OWNER TYPE: Mixed, multiple owners

Hatherop is thought to have been landscaped by 'Capability' Brown's contemporary Richard Woods and then reworked extensively in the CI9. The main house is occupied by a school with an adjacent area of new build. The wider parkland, in separate ownership, is neglected: many parkland trees have gone, clumps and ornamental woodland are over-mature and decaying, and sections of park wall and estate railings are in very poor condition.

Contact: Principal Heritage at Risk Adviser 0117 975 0700

#### FOREST OF DEAN



SITE NAME: Blakeney United Reformed Church, Cinderford Road, Blakeney, Awre

DESIGNATION: Listed Building Grade II\*, CA Fair CONDITION: N/A OCCUPANCY: F (F) PRIORITY OWNERTYPE: Private

Former non-conformist chapel, dated 1849. Remarkably complete and architecturally distinctive example of its type. Stonework repairs required. Other repairs ongoing.

Contact: Principal Heritage at Risk Adviser 0117 975 0700



Guns Mill Barn, SITE NAME: Littledean

DESIGNATION: Listed Building Grade II\*, SM Very bad CONDITION: Vacant OCCUPANCY: PRIORITY: A (A) OWNERTYPE: Private

Formerly a blast furnace and later a paper mill, built 1682. Now unused and in perilous condition, despite some emergency holding repairs. A meeting with the owner autumn 2011 was very positive and the options for the future of the site are opening up. Development grant aid is being organised to assist the determination of the future of the building.

Contact: Principal Heritage at Risk Adviser 0117 975 0700

#### PRIORITY (FOR BUILDINGS)

- Immediate risk of further rapid deterioration or loss of fabric; no solution agreed.
- Immediate risk of further rapid deterioration or loss of fabric; solution agreed but not yet implemented.
- C Slow decay; no solution agreed.
- D Slow decay; solution agreed but not yet implemented.
- Under repair or in fair to good repair, but no user identified; or under threat of vacancy with no obvious new user (applicable only to buildings capable of beneficial use).
- Repair scheme in progress Repair scheme in progress and (where applicable) end use or user identified; functionally redundant buildings with new use agreed but not yet implemented.

#### NOTE: 2011 priority categories are given in brackets.

# **ABBREVIATIONS**

CA LB LPA NP RPG SM Conservation Area Conservation Area Listed Building Local Planning Authority National Park Registered Park and Garden Scheduled Monument UA WHS Unitary Authority World Heritage Site



SITE NAME: Lydney Docks and Harbour,

Naas Lane, Lydney

designation: Scheduled Monument

CONDITION: Poor OCCUPANCY: N/A PRIORITY: C (C)

OWNERTYPE: Government

The docks and harbour date from about 1810 to 1821 and were once the main commercial port serving industry in the district. Outer basin now repaired with surrounding area used for recreation, however the Inner Basin is still in poor condition.

Contact: Principal Heritage at Risk Adviser 0117 975 0700



SITE NAME: Tithe Barn, Highleadon Court, Rudford and Highleadon

DESIGNATION: Listed Building Grade II\*

CONDITION: Poor
OCCUPANCY: N/A
PRIORITY: C (C)
OWNER TYPE: Private

CI5 or early CI6 Tithe barn built for the Abbey of St Peter, Gloucester. The roof is sound, but the framing and infill panels are deteriorating. Used for agricultural storage. Some maintenance undertaken.

Contact: Principal Heritage at Risk Adviser 0117 975 0700



SITE NAME: St James Church, Lancaut.

Tidenham

DESIGNATION: Listed Building Grade II, SM

CONDITION: Fair

OCCUPANCY: Vacant

PRIORITY: F (F)

OWNER TYPE: Trust

Small C12 chapel with later medieval extension to west. Unroofed rubble-built structure with slow deterioration of stonework and internal plasterwork. A condition survey funded by English Heritage highlighted the works needed to halt further deterioration and with a recommendation for the wall heads to be soft-capped.

Contact: Principal Heritage at Risk Adviser 0117 975 0700



SITE NAME: Church of St John the Evangelist, Boxbush Road, Coleford

DESIGNATION: Listed Place of Worship Grade II

CONDITION: Poor PRIORITY: B (B)

OWNERTYPE: Religious organisation

A late Victorian Anglican parish church overlooking the centre of Coleford, the last phase of which was completed in 1907. The roof has been partly repaired but the remainder is leaking badly, which has damaged the interior of the church. A Repair Grant for Places of Worship was successfully applied for in 2010 for roof repairs.

Contact: Principal Heritage at Risk Adviser 0117 975 0700



Church of St Edward the Confessor, Kempley

DESIGNATION: Listed Place of Worship Grade II\* CONDITION: Poor

PRIORITY: B (New entry)

OWNERTYPE: Religious organisation

The church was built in 1903 to the designs of the architect Randall Wells, in the Arts and Crafts style. The valley gutter needs urgent replacement to prevent rainwater form entering the church. Problems of dampness are also evident at low level. The perimeter channel has many cracks and open joints, including next to the walls, where water seeps through and keeps the feet of the walls wet. Horizontal cracks have appeared in all four buttresses. The church successfully applied for a Repair Grant for Places of Worship in 2011.

Contact: Principal Heritage at Risk Adviser 0117 975 0700



SITE NAME: Church of St Mary,
Church Street,
Newent

DESIGNATION: Listed Place of Worship Grade I, CA

CONDITION: Poor PRIORITY: F (A)

OWNER TYPE: Religious organisation

A large church in the centre of Newent. The stonework of the tower is heavily eroded, increasingly badly the higher it gets. The stone parapets are in the worst condition and feel unsecure. Past deathwatch beetle attack in the tower and the nave lintels needs to be independently investigated and a control strategy established. The church has successfully applied for a grant for repair work and which will start 2012.

Contact: Principal Heritage at Risk Adviser 0117 975 0700

#### PRIORITY (FOR BUILDINGS)

- A Immediate risk of further rapid deterioration or loss of fabric; no solution agreed.
- B Immediate risk of further rapid deterioration or loss of fabric; solution agreed but not yet implemented.
- C Slow decay; no solution agreed.
- D Slow decay; solution agreed but not yet implemented.
- E Under repair or in fair to good repair, but no user identified; or under threat of vacancy with no obvious new user (applicable only to buildings capable of beneficial use).
- Repair scheme in progress and (where applicable) end use or user identified; functionally redundant buildings with new use agreed but not yet implemented.

NOTE: 2011 priority categories are given in brackets.

# ABBREVIATIONS

CA Conservation Area
LB Listed Building
LPA Local Planning Authority
NP National Park
RPG Registered Park and Garden
SM Scheduled Monument
UA Unitary Authority
WHS World Heritage Site

SITE NAME:	Whitecliff Iron Works, Coleford		
DESIGNATION:	Scheduled Monument (No.1021420)	CONDITION:	Extensive significant problems
PRINCIPAL VULNERABILITY:	Deterioration - in need of management	TREND:	Declining
OWNER TYPE:	Other	CONTACT:	Principal Heritage at Risk Adviser 0117 975 0700
SITE NAME:	Symonds Yat promontory fort, English Bickno	or	
DESIGNATION:	Scheduled Monument (No.1016760)	CONDITION:	Generally satisfactory but with significant localised problems
PRINCIPAL VULNERABILITY:	Extensive visitor erosion	TREND:	Declining
OWNER TYPE:	Other	CONTACT:	Principal Heritage at Risk Adviser 0117 975 0700
SITE NAME:	Soudley camp, Lower Soudley, Ruspidge and	Soudley	
DESIGNATION:	Scheduled Monument (No.1005564)	CONDITION:	Generally satisfactory but with significant localised problems
PRINCIPAL VULNERABILITY:	Scrub/tree growth	TREND:	Declining
OWNER TYPE:	Government or Agency	CONTACT:	Principal Heritage at Risk Adviser 0117 975 0700
SITE NAME:	Offa's Dyke: section 240m north east of Buttington Farm, Tidenham		
DESIGNATION:	Scheduled Monument (No.1020643)	CONDITION:	Generally unsatisfactory with major localised problems
PRINCIPAL VULNERABILITY:	Extensive visitor erosion	TREND:	Declining
OWNER TYPE:	Private	CONTACT:	Principal Heritage at Risk Adviser 0117 975 0700
SITE NAME:	Offa's Dyke: section in Boatwood Plantation	320m south wes	st of Chase Farm,Tidenham
DESIGNATION:	Scheduled Monument (No.1020606)	CONDITION:	Generally unsatisfactory with major localised problems
PRINCIPAL VULNERABILITY:	Extensive visitor erosion	TREND:	Declining
OWNER TYPE:	Government or Agency	CONTACT:	Principal Heritage at Risk Adviser 0117 975 0700
SITE NAME:	Offa's Dyke: section in Caswell Wood, 280m	west of Beeches	Farm,Tidenham
DESIGNATION:	Scheduled Monument (No.1020601)	CONDITION:	Generally satisfactory but with significant localised problems
PRINCIPAL VULNERABILITY:	Extensive visitor erosion	TREND:	Declining
OWNER TYPE:	Government or Agency	CONTACT:	Principal Heritage at Risk Adviser 0117 975 0700
SITE NAME:	Offa's Dyke: section in Chapelhouse Wood, 240m west of the Recreation Ground, Tidenham		
DESIGNATION:	Scheduled Monument (No.1020639)	CONDITION:	Generally unsatisfactory with major localised problems
PRINCIPAL VULNERABILITY:	Scrub/tree growth	TREND:	Declining
OWNER TYPE:	Private	CONTACT:	Principal Heritage at Risk Adviser
			0117 975 0700

- A Immediate risk of further rapid deterioration or loss of fabric; no solution agreed.

  B Immediate risk of further rapid deterioration or loss of fabric; solution agreed but not yet implemented.
- C Slow decay; no solution agreed.
- D Slow decay; solution agreed but not yet implemented.
- E Under repair or in fair to good repair, but no user identified; or under threat of vacancy with no obvious new user (applicable only to buildings capable of beneficial use).
- F Repair scheme in progress and (where applicable) end use or user identified; functionally redundant buildings with new use agreed but not yet implemented.

SITE NAME:	Offa's Dyke: section in Passage Grove, 660m west of Sheepcot, Tidenham		
DESIGNATION:	Scheduled Monument (No.1020603)	CONDITION:	Generally satisfactory
			but with significant localised problems
PRINCIPAL VULNERABILITY:	Extensive animal burrowing	TREND:	Declining
OWNER TYPE:	Government or Agency	CONTACT:	Principal Heritage at Risk Adviser 0117 975 0700

SITE NAME:	Offa's Dyke: section in Shorncliff Wood including	the Devil's P	rulpit, 790m south west of Sheepcot, Tidenham
DESIGNATION:	Scheduled Monument (No.1020604)	CONDITION:	Generally unsatisfactory with major localised problems
PRINCIPAL VULNERABILITY:	Extensive visitor erosion	TREND:	Declining
OWNER TYPE:	Government or Agency	CONTACT:	Principal Heritage at Risk Adviser 0117 975 0700

DESIGNATION: Scheduled Monument (No.1020605)  PRINCIPAL VULNERABILITY: Moderate animal burrowing  OWNER TYPE: Government or Agency  Scheduled Monument (No.1020605)  CONDITION: Generally satisfactory but with significant localised problems  Declining  CONTACT: Principal Heritage at Risk Adviser 0117-975-0700	SITE NAME:	Offa's Dyke: section in Worgan's Wood, 800m west of Chase Farm, Ildenham		
OWNERTYPE: Government or Agency contact: Principal Heritage at Risk Adviser	DESIGNATION:	Scheduled Monument (No.1020605)	CONDITION:	,
	PRINCIPAL VULNERABILITY:	Moderate animal burrowing	TREND:	Declining
	OWNER TYPE:	Government or Agency	CONTACT:	Principal Heritage at Risk Adviser 0117 975 0700

SITE NAME:	Roman villa 600yds (550m) south west of Woolaston station, Woolaston		
DESIGNATION:	Scheduled Monument (No.1004860)	CONDITION:	Extensive significant problems
PRINCIPAL VULNERABILITY:	Arable ploughing	TREND:	Declining
OWNER TYPE:	Private	CONTACT:	Principal Heritage at Risk Adviser
			0117 975 0700

#### **GLOUCESTER**



Tanner's Hall, SITE NAME: north of city centre, Gouda Way, Gloucester DESIGNATION: Scheduled Monument Very bad CONDITION: N/A OCCUPANCY: PRIORITY: B (B) Private OWNER TYPE:

This is a rare survival of a CI3 merchant's house, later converted to a tannery and Tanner's Hall. Surrounding buildings have been removed for the inner relief road. Scheduled monument consent has been granted for a scheme to repair and consolidate the Hall within an encasing new development.

Contact: Principal Heritage at Risk Adviser 0117 975 0700



Llanthony Priory, range between SITE NAME: Outer and Inner Courts, Llanthony Road, Gloucester DESIGNATION: Listed Building Grade I, SM Very bad CONDITION: occupancy: Vacant PRIORITY: C (B) OWNERTYPE: Trust

Remains of the range between the Outer and Inner Courts of the Augustinian Priory of Llanthony Secunda. Late C14 and early C16. Vacant buildings subject to vandalism. Timber frame decaying; brick and stonework eroded. Works were carried out in March 2012 to make the Priory Lodgings wind and weather proof and to eradicate dry rot. Funding is now being sought by the trustees for some structural repairs.

Contact: Principal Heritage at Risk Adviser 0117 975 0700



Llanthony Priory, remains of precinct SITE NAME: wall north of Inner Gatehouse, Llanthony Road, Gloucester DESIGNATION: Listed Building Grade I, SM

CONDITION: Poor OCCUPANCY: N/A C(C)PRIORITY: OWNERTYPE: Trust

Stone and brick wall on the west and north sides of the Outer Court of the former Augustinian Priory. Built in the CI5, it was rebuilt or extended in the CI7  $\,$ and CI8. The Llanthony Priory Trust is looking to raise funds and investigate suitable future uses for the site.

Contact: Principal Heritage at Risk Adviser 0117 975 0700

#### PRIORITY (FOR BUILDINGS)

- A Immediate risk of further rapid deterioration or loss of fabric; no solution agreed.
- Immediate risk of further rapid deterioration or loss of fabric; solution agreed but not yet implemented.
- C Slow decay; no solution agreed.
- D Slow decay; solution agreed but not yet implemented.
- Under repair or in fair to good repair, but no user identified; or under threat of vacancy with no obvious new user (applicable only to buildings capable of beneficial use).
- Repair scheme in progress Repair scheme in progress and (where applicable) end use or user identified; functionally redundant buildings with new use agreed but not yet implemented.

#### NOTE: 2011 priority categories are given in brackets.

## **ABBREVIATIONS** CA LB LPA NP RPG SM

Conservation Area Conservation Area Listed Building Local Planning Authority National Park Registered Park and Garden Scheduled Monument Unitary Authority World Heritage Site UA WHS



SITE NAME:	Llanthony Priory, remains of precinct
	wall south of Outer Gatehouse,
	Llanthony Road, Gloucester

DESIGNATION: Listed Building Grade I, SM

CONDITION: Very bad N/A OCCUPANCY:

C(C)PRIORITY: Trust OWNER TYPE:

Early CI6 brick wall. Badly eroded especially at low level. Two brick piers constructed 1995 to support wall to provide support in event that condition of wall deteriorates, but these have now rotated away from back of wall. The Llanthony Priory Trust is looking to raise funds and investigate suitable future uses for the site.

Contact: Principal Heritage at Risk Adviser 0117 975 0700



Llanthony Priory, remains of range SITE NAME: on south side of Inner Court. Llanthony Road, Gloucester

DESIGNATION: Listed Building Grade I, SM

Very bad CONDITION: N/A OCCUPANCY: C (B) PRIORITY:

Trust

OWNER TYPE:

Remains of the range on the south side of the Inner Court of the Augustinian Priory of Llanthony Secunda. Early C16. Subject to vandalism. The Llanthony Priory Trust is looking to raise funds and investigate suitable future uses for the site.

Contact: Principal Heritage at Risk Adviser 0117 975 0700



The Fleece Hotel, SITE NAME: 19 Westgate Street, Gloucester

Listed Building Grade I, CA DESIGNATION:

CONDITION: Vacant OCCUPANCY: C(C)PRIORITY:

OWNERTYPE: Local authority

CI5 timber-framed range most recently occupied as the Fleece Hotel. The building has been vacant for sometime. It is in poor repair, with some internal decay. A series of opening up works were carried out early summer 2010 to provide more information on the condition. Ownership has passed to Gloucester City Council who are undertaking emergency repairs and considering longer term solutions.

Contact: Principal Heritage at Risk Adviser 0117 975 0700



SITE NAME: Old Judges House, 26 Westgate Street, Gloucester

DESIGNATION: Listed Building Grade I, CA

CONDITION: Poor Vacant C (New entry) PRIORITY-OWNER TYPE: Company

Late CI5 timber framed merchant house, greatly enlarged and remodelled in late CI6/early CI7. Refronted and altered internally cl815. Operated as seed merchant for cl00 years until 1989, then partly occupied as bookshop, but vacant for last two years. Whilst some repairs being undertaken, there are many areas which require attention relating to general decay, water ingress and previous use of cement for repairs.

Contact: Principal Heritage at Risk Adviser 0117 975 0700


mide S	1		H.	Division
	mide 3	Tank I		

#### Southgate Street

DESIGNATION:	Conservation Area	CONDITION:	Very bad
VULNERABILITY:	Low	TREND:	Improving
CONTACT:	Charlotte Lewis (LPA) 01452 396855	NEW ENTRY?:	No

#### **STROUD**

SITE NAME:



SITE NAME: St Marys House, London Road, Chalford

DESIGNATION: Listed Building Grade II\*, CA

CONDITION:

Part occupied OCCUPANCY:

PRIORITY A(A)OWNERTYPE: Private

Former mill owner's house and weavers' cottages, late CI6 and late CI7. Roof in exceptionally poor condition and is covered with tarpaulin.

Contact: Principal Heritage at Risk Adviser 0117 975 0700

Woollen mill, 1813. Ancillary building (grade II) is in poor condition and part occupied. Roof repaired with English

Heritage grant. A proposal for repair and conservation



SITE NAME: Main building at Stanley Mills, Ryeford,

Kings Stanley

DESIGNATION: Listed Building Grade I, CA

CONDITION: Fair

Part occupied OCCUPANCY:

PRIORITY: E (E) OWNERTYPE: Company

Contact: Principal Heritage at Risk Adviser 0117 975 0700

#### PRIORITY (FOR BUILDINGS)

- Immediate risk of further rapid deterioration or loss of fabric; no solution agreed.
- Immediate risk of further rapid deterioration or loss of fabric; solution agreed but not yet implemented.
- C Slow decay; no solution agreed.
- D Slow decay; solution agreed but not yet implemented.
- Under repair or in fair to good repair, but no user identified; or under threat of vacancy with no obvious new user (applicable only to buildings capable of beneficial use).
- Repair scheme in progress Repair scheme in progress and (where applicable) end use or user identified; functionally redundant buildings with new use agreed but not yet implemented.

NOTE: 2011 priority categories are given in brackets.

has been granted consent.

## **ABBREVIATIONS**

CA LB LPA NP RPG SM Conservation Area Conservation Area Listed Building Local Planning Authority National Park Registered Park and Garden Scheduled Monument UA WHS Unitary Authority World Heritage Site

183



SITE NAME:	Former Saxon church
	to west of Priory House,
	Leonard Stanley

DESIGNATION: Listed Building Grade II\*, SM, CA

Very bad CONDITION: Vacant OCCUPANCY: PRIORITY: B (B) Private OWNER TYPE:

Former Saxon and medieval chapel within core of former priory of St Leonard. Later converted to agricultural use including dovecotes and forge. Threshing floor in situ. Currently used for vehicle/equipment storage. English Heritage Grant aid has been offered and accepted. This is currently enabling the repair works to be assessed and organised.

Contact: Principal Heritage at Risk Adviser 0117 975 0700



Brownshill Court, SITE NAME: Wick Street. **Painswick** 

DESIGNATION: Listed Building Grade II\*

Very bad CONDITION: Part occupied OCCUPANCY: C(C)PRIORITY:

OWNERTYPE: Private

Early to mid CI8 country house converted into flats, which are now vacant. The house has been the subject of a closing order and parts are now in a dangerous condition. The house has been inherited by a new owner; no works

vet undertaken.



SITE

Woodchester Mansion, SITE NAME: Woodchester

DESIGNATION: Listed Building Grade II\*, RPG II CONDITION: Very bad Vacant OCCUPANCY: PRIORITY: A(A)OWNERTYPE: Trust

Mansion cl854-68 incorporating a magnificent private chapel. The Woodchester Mansion Trust was formed in 1989 to do a continuous programme of conservation and display of the uncompleted gothic-style masterpiece. In 1991 a protective scaffold was built to cover the leaking roof of the chapel. The scaffold is now decaying and unsafe. Repairs are immediately needed to the scaffold or, ideally, the roof underneath.

Contact: Principal Heritage at Risk Adviser 0117 975 0700

Contact: Principal Heritage at Risk Adviser 0117 975 0700

E NAME:	Two bowl barrows, known as Climperwell round barrows,
	310m south west of Climperwell Farm Cranham

DESIGNATION:	Scheduled Monument (No.1017074)	CONDITION:	Extensive significant problems
PRINCIPAL VULNERABILITY:	Arable ploughing	TREND:	Declining
OWNER TYPE:	Private	CONTACT:	Principal Heritage at Risk Adviser
			0117 975 0700

SITE NAME:	The Mount moated site, Haresfield		
DESIGNATION:	Scheduled Monument (No.1020655)	CONDITION:	Generally satisfactory
			but with significant localised problems
PRINCIPAL VULNERABILITY:	Extensive animal burrowing	TREND:	Declining
OWNER TYPE:	Private	CONTACT:	Principal Heritage at Risk Adviser
			0117 975 0700

SITE NAME:	Tresham Farbarrow round barrows, Hillesley and Tresham			
DESIGNATION:	Scheduled Monument (No.1002115)	CONDITION:	Extensive significant problems	
PRINCIPAL VULNERABILITY:	Arable ploughing	TREND:	Declining	
OWNER TYPE:	Private	CONTACT:	Principal Heritage at Risk Adviser	
			0117 975 0700	

SITE NAME:	Bowl barrow	450m south east o	f Upper Hyd	e Farm, Minchinhampton

DESIGNATION:	Scheduled Monument (No.1008626)	CONDITION:	Extensive significant problems
PRINCIPAL VULNERABILITY:	Arable ploughing	TREND:	Declining
OWNER TYPE:	Other	CONTACT:	Principal Heritage at Risk Adviser
			0117 975 0700

#### PRIORITY (FOR BUILDINGS)

- A Immediate risk of further rapid deterioration or loss of fabric; no solution agreed.
- Immediate risk of further rapid deterioration or loss of fabric; solution agreed but not yet implemented.
- C Slow decay; no solution agreed.
- D Slow decay; solution agreed but not yet implemented.
- Under repair or in fair to good repair, but no user identified; or under threat of vacancy with no obvious new user (applicable only to buildings capable of beneficial use).
- Repair scheme in progress Repair scheme in progress and (where applicable) end use or user identified; functionally redundant buildings with new use agreed but not yet implemented.

NOTE: 2011 priority categories are given in brackets.

#### **ABBREVIATIONS**

CA LB LPA NP RPG SM Conservation Area Conservation Area Listed Building Local Planning Authority National Park Registered Park and Garden Scheduled Monument Unitary Authority World Heritage Site UA WHS

SITE NAME:	Gatcomb	e long barrow, 400m east of Gatco	mbe Farm, Minch	ninhampton
DESIGNATION:	Schedulec	Monument (No.1008623)	CONDITION:	Generally unsatisfactory
				with major localised problems
PRINCIPAL VULNERABILITY:	Extensive	animal burrowing	TREND:	Declining
OWNER TYPE:	Other		CONTACT:	Principal Heritage at Risk Adviser
				0117 975 0700
SITE NAME:	West Hill	Romano-Celtic temple, Uley		
DESIGNATION:	Scheduled	Monument (No.1002076)	CONDITION:	Generally satisfactory
				but with minor localised problems
PRINCIPAL VULNERABILITY:	Arable plo	oughing	TREND:	Declining
OWNER TYPE:	Private		CONTACT:	Principal Heritage at Risk Adviser
				0117 975 0700
SITE NAME:	Bowl barr	row 720m south east of Longwood	Farm, Woodche	ster
DESIGNATION:	Schedulec	Monument (No.1017084)	CONDITION:	Extensive significant problems
PRINCIPAL VULNERABILITY:	Arable plo	,	TREND:	Declining
OWNER TYPE:	Private		CONTACT:	Principal Heritage at Risk Adviser
				0117 975 0700
SITE NAME:	Bowl barr	row 330m north of Symonds' Hall I	arm, Wotton-un	nder-Edge
DESIGNATION:	Scheduled	Monument (No.1017083)	CONDITION:	Extensive significant problems
PRINCIPAL VULNERABILITY:	Arable plo		TREND:	Declining
OWNER TYPE:	Private	5 5	CONTACT:	Principal Heritage at Risk Adviser
				0117 975 0700
TEWKESBURY				
	SITE NAME:	Dovecote approx 75 metres south east of Manor Farm, Fiddington, Ashchurch	face. Occas	1637. Pointing eroded particularly on the north sional missing roof tiles, although some roofing e commenced.
	DESIGNATION	Listed Building Grade II*		
	CONDITION:	Poor		
	OCCUPANCY:	N/A		
	PRIORITY:	E (C)		
	OWNER TYPE:	` '	Contact: Pr	rincipal Heritage at Risk Adviser 0117 975 070
	SITE NAME:	Dovecote 3 metres north of Bridge House, Bentham, Badgeworth	east and no leading to l	CI7. Movement of structural timbers on south orth east walls has caused joints to pull apart, brick panels falling out. Wattle and daub panels
THE THE PERSON OF THE PERSON O	DESIGNATION	Listed Building Grade II*	are also tra	gmenting. Some timber decay on west side. pairs to roof.
	CONDITION:	Poor	Cernent le	Pail 3 to 1001.
	OCCUPANCY:	N/A		
	PRIORITY:	C (C)		
	OWNER TYPE:	• •	Contact: Pr	rincipal Heritage at Risk Adviser 0117 975 070
	SITE NAME:	Malthouse to the rear of, 23 Barton Street, Tewkesbury	unoccupied have been	former malthouse. CI7. Building has been d for some time and although discussions held with the owner, no applications have
	DESIGNATION	Listed Building Grade II*, CA	yet been fo	ortncoming.
	CONDITION:	Poor		
The state of the s				
	OCCUPANCY:	Vacant		
		Vacant C (C)		

- A Immediate risk of further rapid deterioration or loss of fabric; no solution agreed.

  Immediate risk of further rapid deterioration or loss of fabric; solution agreed but not yet implemented.

OWNER TYPE: Private

- C Slow decay; no solution agreed.
- D Slow decay; solution agreed but not yet implemented.
- E Under repair or in fair to good repair, but no user identified; or under threat of vacancy with no obvious new user (applicable only to buildings capable of beneficial use).
- F Repair scheme in progress and (where applicable) end use or user identified; functionally redundant buildings with new use agreed but not yet implemented.

NOTE: 2011 priority categories are given in brackets.

#### ABBREVIATIONS

Contact: Principal Heritage at Risk Adviser 0117 975 0700

ATIONS
Conservation Area
Listed Building
Local Planning Authority
National Park
Registered Park and Garden
Scheduled Monument
Unitary Authority
World Heritage Site CA LB LPA NP RPG SM UA WHS



SITE NAME: 88 Church Street, Tewkesbury

\* \_ ^

Late CI5 town house, altered CI6 and CI9, with shop under. Building only partly occupied and in poor condition with broken windows on second floor.

DESIGNATION: Listed Building Grade II\*, CA

condition: Poor

occupancy: Part occupied PRIORITY: C (C)

PRIORITY: C (C)

OWNER TYPE: Private

Contact: Principal Heritage at Risk Adviser 0117 975 0700



SITE NAME: Toddington House,
Church Lane,
Toddington

DESIGNATION: Listed Building Grade I, RPG II

CONDITION: Fair

OCCUPANCY: Vacant

PRIORITY: E (E)

OWNER TYPE: Private

Manor house, 1820-35, set in CI9 formal gardens, on the east side of a late CI8 landscape park. The house has been mothballed for more than I5 years, but has recently been purchased by a new owner who has installed a temporary roof and is engaging in an extensive programme of urgent works and repairs in consultation with the Local Planning Authority and English Heritage.

Contact: Principal Heritage at Risk Adviser 0117 975 0700

SITE NAME:	Nottingham Hill camp, Gotherington		
DESIGNATION:	Scheduled Monument (No.1004864)	CONDITION:	Extensive significant problems
PRINCIPAL VULNERABILITY:	Arable ploughing	TREND:	Declining
OWNER TYPE:	Private	CONTACT:	Principal Heritage at Risk Adviser
			0117 975 0700

SITE NAME:	Great Witcombe Romano-British villa, Great Witcombe		
DESIGNATION:	Scheduled Monument (No.1014826)	CONDITION:	Generally unsatisfactory
			with major localised problems
PRINCIPAL VULNERABILITY:	Deterioration - in need of management	TREND:	Declining
OWNER TYPE:	Government or Agency	CONTACT:	Principal Heritage at Risk Adviser
			0117 975 0700

SITE NAME:	Bowl barrow 690m south west of Roel Farm, Ha	wling	
DESIGNATION:	Scheduled Monument (No.1017076)	CONDITION:	Generally satisfactory
			but with significant localised problems
PRINCIPAL VULNERABILITY:	Arable ploughing	TREND:	Declining
OWNER TYPE:	Private	CONTACT:	Principal Heritage at Risk Adviser
			0117 975 0700

SITE NAME:	Bowl barrow 760m south of Roel Farm, Hawling			
DESIGNATION:	Scheduled Monument (No.1017077)	CONDITION:	Extensive significant problems	
PRINCIPAL VULNERABILITY:	Arable ploughing	TREND:	Declining	
OWNER TYPE:	Private	CONTACT:	Principal Heritage at Risk Adviser	
			0117 975 0700	

	610m north east of Slade Barn Farm, Hawling	3	
DESIGNATION:	Scheduled Monument (No.1017037)	CONDITION:	Extensive significant problems
PRINCIPAL VULNERABILITY:	Arable ploughing	TREND:	Declining
OWNER TYPE:	Private	CONTACT:	Principal Heritage at Risk Adviser
			0117 975 0700

Two bowl barrows known as Hawling Downs round barrows,

#### PRIORITY (FOR BUILDINGS)

SITE NAME:

- A Immediate risk of further rapid deterioration or loss of fabric; no solution agreed.
- B Immediate risk of further rapid deterioration or loss of fabric; solution agreed but not yet implemented.
- C Slow decay; no solution agreed.
- D Slow decay; solution agreed but not yet implemented.
- E Under repair or in fair to good repair, but no user identified; or under threat of vacancy with no obvious new user (applicable only to buildings capable of beneficial use).
- F Repair scheme in progress and (where applicable) end use or user identified; functionally redundant buildings with new use agreed but not yet implemented.

NOTE: 2011 priority categories are given in brackets.

#### ABBREVIATIONS

CA Conservation Area
LB Listed Building
LPA Local Planning Authority
NP National Park
RPG Registered Park and Garden
SM Scheduled Monument
UA Unitary Authority
WHS World Heritage Site

SITE NAME:	Hailes Abbey and ringwork, Stanway		
DESIGNATION:	Scheduled Monument (No.1018070)	CONDITION:	Extensive significant problems
PRINCIPAL VULNERABILITY:	Arable ploughing	TREND:	Declining
OWNER TYPE:	Private	CONTACT:	Principal Heritage at Risk Adviser 0117 975 0700
SITE NAME:	Hailes Wood camp, Hailes, Stanway		
DESIGNATION:	Scheduled Monument (No.1004843)	CONDITION:	Generally unsatisfactory with major localised problems
PRINCIPAL VULNERABILITY:	Extensive animal burrowing	TREND:	Declining
OWNER TYPE:	Private	CONTACT:	Principal Heritage at Risk Adviser 0117 975 0700
SITE NAME:	Milhampost Roman site, Stanway		
DESIGNATION:	Scheduled Monument (No.1004844)	CONDITION:	Extensive significant problems
PRINCIPAL VULNERABILITY:	Arable ploughing	TREND:	Declining
OWNER TYPE:	Private	CONTACT:	Principal Heritage at Risk Adviser 0117 975 0700
SITE NAME:	Wadfield Roman villa, Sudeley		
DESIGNATION:	Scheduled Monument (No.1004846)	CONDITION:	Extensive significant problems
PRINCIPAL VULNERABILITY:	Arable ploughing	TREND:	Declining
OWNER TYPE:	Private	CONTACT:	Principal Heritage at Risk Adviser 0117 975 0700
SITE NAME:	Moat House moated site, Uckington		
DESIGNATION:	Scheduled Monument (No.1016835)	CONDITION:	Generally satisfactory but with significant localised problems
PRINCIPAL VULNERABILITY:	Forestry	TREND:	Stable
OWNER TYPE:	Private	CONTACT:	Principal Heritage at Risk Adviser 0117 975 0700
SITE NAME:	Deserted medieval village,Walton Cardiff		
DESIGNATION:	Scheduled Monument (No.1002071)	CONDITION:	Extensive significant problems
PRINCIPAL VULNERABILITY:	Arable ploughing	TREND:	Declining
OWNER TYPE:	Private	CONTACT:	Principal Heritage at Risk Adviser 0117 975 0700
SITE NAME:	Romano-British villa 170m south west of Win	chcombe Schoo	ol, Greet Road, Winchcombe
DESIGNATION:	Scheduled Monument (No.1021449)	CONDITION:	Extensive significant problems
PRINCIPAL VULNERABILITY:	Arable ploughing	TREND:	Unknown
OWNER TYPE:	Private	CONTACT:	Principal Heritage at Risk Adviser 0117 975 0700
SITE NAME:	Woodmancote		
DESIGNATION:	Conservation Area	CONDITION:	Poor
VULNERABILITY:	High	TREND:	No significant change
	Siân Hughes (LPA) 01684 272060	NEW ENTRY?:	Yes

- A Immediate risk of further rapid deterioration or loss of fabric; no solution agreed.

  B Immediate risk of further rapid deterioration or loss of fabric; solution agreed but not yet implemented.
- C Slow decay; no solution agreed.
- D Slow decay; solution agreed but not yet implemented.
- E Under repair or in fair to good repair, but no user identified; or under threat of vacancy with no obvious new user (applicable only to buildings capable of beneficial use).
- F Repair scheme in progress and (where applicable) end use or user identified; functionally redundant buildings with new use agreed but not yet implemented.

# ISLES OF SCILLY (UA)

SITE NAME: Post medieval cottages, Samson

OWNERTYPE: Trust

DESIGNATION: Scheduled Monument, CA Poor CONDITION: N/A C (C) PRIORITY:

Fossilised C18/C19 landscape. The remains of the buildings are at risk from natural weathering, vegetation and erosion caused by visitors. A management plan has been devised and initial phase of consolidation grant-aided by English Heritage is now complete. The result of the consolidation trials are being studied to inform a wider programme of repair.

Contact: Principal Heritage at Risk Adviser 0117 975 0700

SITE NAME:	Civil War battery on The Green, Bryher		
DESIGNATION:	Scheduled Monument (No.1010176)	CONDITION:	Generally unsatisfactory with major localised problems
PRINCIPAL VULNERABILITY:	Moderate vehicle damage/erosion	TREND:	Declining
OWNER TYPE:	Other	CONTACT:	Principal Heritage at Risk Adviser 0117 975 0700

SITE NAME:	Gig shed on the north coast of Great Porth, Bryher			
DESIGNATION:	Scheduled Monument (No.1016173)	CONDITION:	Extensive significant problems	
PRINCIPAL VULNERABILITY:	Dumping	TREND:	Declining	
OWNER TYPE:	Other	CONTACT:	Principal Heritage at Risk Adviser	
			0117 975 0700	

SITE NAME:	Prehistoric enclosure south east of The Brow, Bryher		
DESIGNATION:	Scheduled Monument (No.1015649)	CONDITION:	Generally satisfactory
			but with significant localised problems
PRINCIPAL VULNERABILITY:	Other	TREND:	Declining
OWNER TYPE:	Other	CONTACT:	Principal Heritage at Risk Adviser
			0117 975 0700

SITE NAME:	Prehistoric field system and post-medieval quay i	n Great Port	h, Bryher
DESIGNATION:	Scheduled Monument (No.1014987)	CONDITION:	Generally satisfactory
			but with significant localised problems
PRINCIPAL VULNERABILITY:	Coastal erosion	TREND:	Declining
OWNER TYPE:	Other	CONTACT:	Principal Heritage at Risk Adviser
			0117 975 0700

DESIGNATION: Scheduled Monument (No.1014989)  PRINCIPAL VULNERABILITY: Collapse  OWNER TYPE: Other  Scheduled Monument (No.1014989)  CONDITION: Generally satisfactory but with significant localised problems  Declining  CONTACT: Principal Heritage at Risk Adviser  0117 975 0700	SITE NAME:	Prehistoric field system and Romano-British cist in Green Bay, Bryher		
PRINCIPAL VULNERABILITY: Collapse TREND: Declining OWNER TYPE: Other contact: Principal Heritage at Risk Adviser	DESIGNATION:	Scheduled Monument (No.1014989)	CONDITION:	Generally satisfactory
OWNER TYPE: Other contact: Principal Heritage at Risk Adviser				but with significant localised problems
	PRINCIPAL VULNERABILITY:	Collapse	TREND:	Declining
0117 975 0700	OWNER TYPE:	Other	CONTACT:	Principal Heritage at Risk Adviser
				0117 975 0700

SITE NAME:	Prehistoric hut circle south of The Brow, Br	ryher	
DESIGNATION:	Scheduled Monument (No.1014990)	CONDITION:	Generally satisfactory
			but with significant localised problems
PRINCIPAL VULNERABILITY:	Other	TREND:	Declining
OWNER TYPE:	Other	CONTACT:	Principal Heritage at Risk Adviser
			0117 975 0700

#### PRIORITY (FOR BUILDINGS)

- A Immediate risk of further rapid deterioration or loss of fabric; no solution agreed.

  Immediate risk of further rapid deterioration or loss of fabric; solution agreed but not yet implemented.
- C Slow decay; no solution agreed.
- D Slow decay; solution agreed but not yet implemented.
- E Under repair or in fair to good repair, but no user identified; or under threat of vacancy with no obvious new user (applicable only to buildings capable of beneficial use).
- F Repair scheme in progress and (where applicable) end use or user identified; functionally redundant buildings with new use agreed but not yet implemented.

NOTE: 2011 priority categories are given in brackets.

#### **ABBREVIATIONS**

CA LB LPA NP RPG SM UA WHS Conservation Area
Listed Building
Local Planning Authority
National Park
Registered Park and Garden
Scheduled Monument
Unitary Authority
World Heritage Site

PRINCIPAL ALARRABUTY: Other Ot	SITE NAME:	Prehistoric linear boundary and cairns sout	th west of The Bai	r, Bryher
Constitution of the consti	DESIGNATION:	Scheduled Monument (No.1016170)	CONDITION:	· · · · · · · · · · · · · · · · · · ·
Prehistoric linear boundary SSE of The Island, Bryher  Scheduled Monument (No.1014991)  CONNUCT:  Other  Scheduled Monument (No.1013806)  Other  Other  Other  Other  Other  Other  Other  Other  Other  Platform cairn on Cruther's Neck, St Martin's  Declining  Other  Ot	PRINCIPAL VULNERABILITY:	Other	TREND:	9
Scheduled Monument (No.1014991) conditions Generally satisfactory but with significant localised problems were content of their content of the	OWNER TYPE:	Other	CONTACT:	
Dut with significant localised problems CONNECTIVE CONN	SITE NAME:	Prehistoric linear boundary SSE of The Isla	nd, Bryher	
Other CONIACH Principal Heritage at Risk Adviser 0117 975 0700  SITE NAME Platform cairn on Cruther's Neck, St Martin's  ESSIGNATIONE Scheduled Monument (No.1013806) CONDITION Generally satisfactory but with significant localised problems residently contactive.  Other CONTACT Principal Heritage at Risk Adviser 0117 975 0700  SITE NAME Prehistoric cairn cemetery and field system on Tinkler's Hill, St Martin's DESIGNATIONE Scheduled Monument (No.1018109) CONDITIONE Generally satisfactory but with significant localised problems residently contacts.  Prehistoric business provides at Risk Adviser 0117 975 0700  SITE NAME Prehistoric house platform settlement south west of English Island Carn, St Martin's DESIGNATIONE Scheduled Monument (No.1018115) CONDITION Generally satisfactory but with significant localised problems PRESIDENCIAL DESIGNATION Scheduled Monument (No.1018115) CONDITION Generally satisfactory but with significant localised problems PRESIDENCIAL DESIGNATION Scheduled Monument (No.1018115) CONDITION Generally satisfactory but with significant localised problems PRESIDENCIAL DESIGNATION CONTROL Principal Heritage at Risk Adviser 0117 975 0700  SITE NAME Prehistoric settlement and Romano-British shrine on Nornour, St Martin's DESIGNATION Scheduled Monument (No.1018674) CONDITION Generally unsatisfactory with major localised problems PRESIDENCIAL DESIGNATION CONTROL Principal Heritage at Risk Adviser 0117 975 0700  SITE NAME Prehistoric to Romano-British ritual, funerary and settlement remains on Par Beach, St Martin's DESIGNATION Scheduled Monument (No.1018116) CONDITION Generally satisfactory but with significant localised problems PRESIDENCIAL DESIGNATION Scheduled Monument (No.1018116) CONDITION Generally satisfactory but with significant localised problems PRESIDENCIAL DESIGNATION Scheduled Monument (No.1018116) CONDITION Generally satisfactory but with significant localised problems PRESIDENCIAL DESIGNATION Scheduled Monument (No.1018116) CONDITION GENERAL DESIGNATION Scheduled Monument (No.1018116)	DESIGNATION:	Scheduled Monument (No.1014991)	CONDITION:	Generally satisfactory but with significant localised problems
Platform cairn on Cruther's Neck, St Martin's  ESCHEMUNE:  Scheduled Monument (No.1013806)  CONDITION:  Declining  OWNERTIFIE  OTHER CONTROL  Prehistoric cairn cemetery and field system on Tinkler's Hill, St Martin's  ESSIGNATION:  Scheduled Monument (No.1018109)  CONDITION:  Scheduled Monument (No.1018109)  CONDITION:  Declining  OWNERTIFIE  OTHER CONTROL  Declining  OWNERTIFIE  OTHER CONTROL  Declining  OWNERTIFIE  OTHER CONTROL  OTHER CONTROL  Principal Heritage at Risk Adviser  0117 975 0700  Generally satisfactory  but with significant localised problems  PRINCIPAL VULNERABLETY:  OTHER CONTROL  OTHER CONTROL  OTHER CONTROL  OTHER CONTROL  OWNERTIFIE  Prehistoric house platform settlement south west of English Island Carn, St Martin's  DESIGNATION:  Scheduled Monument (No.1018115)  CONTROL  OWNERTIFIE  OWNERTIFIE  Principal Heritage at Risk Adviser  0117 975 0700  OWNERTIFIE  OWNERTIFIE  OTHER CONTROL  OWNERTIFIE  OWNERTIFIE  OTHER CONTROL  OWNERTIFIE  OWNERTIFIE  OTHER CONTROL  OWNERTIFIE  OTHER CONTROL  OWNERTIFIE  OWNERTIFIE  OTHER CONTROL  OWNERTIFIE  OTHER CONTROL  OWNERTIFIE  OTHER CONTROL  OWNERTIFIE  OWNERTIFIE  OTHER CONTROL  OWNERTIFIE  OWNERTIFIE  OTHER CONTROL  OWNERTIFIE  OWNERTIFIE  OTHER CONTROL  OWNERTIFIE  OTHER CONTROL  OWNERTIFIE  OTHER CONTROL  OWNERTIFIE  OWNERTIFIE  OTHER CONTROL  OWNERTIFIE  OWNERTIFIE  OTHER CONTROL  OWNERTIFIE  OWNERTIFIE  OTHER CONTROL  OWNERTIFIE  OWNERTIFIE  OWNERTIFIE  OTHER CONTROL  OWNERTIFIE  OTHER CONTROL  OWNERTIFIE  OWNERTIFIE  OTHER CONTROL  OWNERTIFIE  OWNERTIFIE  OTHER CONTROL  OWNERTIFIE  OWNERTIFIE  OWNERTIFIE  OTHER CONTROL  OWNERTIFIE  OTHER CONTROL  OWNERTIFIE  OWNERT CONTROL  OWNERTIFIE  OWNERTIFIE  OTHER CONTROL  OWNERTIFIE  OWN	PRINCIPAL VULNERABILITY:	Other	TREND:	Declining
Scheduled Monument (No.1013806)  Scheduled Monument (No.1013806)  SCHENAME Plant growth  TRENCE Other  Othe	OWNER TYPE:	Other	CONTACT:	
Dut with significant localised problems OWNBRTYPE:  Plant growth Other  Prehistoric cairn cemetery and field system on Tinkler's Hill, St Martin's DESIGNATION  Scheduled Monument (No.1018109)  CONDITION: Generally satisfactory but with significant localised problems PRENCIPAL VALUERABULTY: OWNBRTYPE:  Other	SITE NAME:	Platform cairn on Cruther's Neck, St Marti	n's	
Plant growth Other	DESIGNATION:	Scheduled Monument (No.1013806)	CONDITION:	Generally satisfactory but with significant localised problems
Prehistoric cairn cemetery and field system on Tinkler's Hill, St Martin's  DESIGNATION: Scheduled Monument (No.1018109) CONDITION: Generally satisfactory but with significant localised problems  PRINCIPAL VULNERABUTY: OTHER OTHER OTHER OTHER OTHER OTHER Prehistoric house platform settlement south west of English Island Carn, St Martin's  DESIGNATION: Scheduled Monument (No.1018115) CONDITION: Generally satisfactory but with significant localised problems  PRINCIPAL VULNERABUTY: Plant growth THEND: DESIGNATION: OWNER TYPE OTHER	PRINCIPAL VULNERABILITY:	Plant growth	TREND:	
Scheduled Monument (No.1018109)  CONDITION: Generally satisfactory but with significant localised problems principal vulnerability:  Scrub/tree growth  TREND: Declining  OWNER TIPE:  Other  CONTACT: Principal Heritage at Risk Adviser 0117 975 0700  STIE NAME: Prehistoric house platform settlement south west of English Island Carn, St Martin's  DESIGNATION: Scheduled Monument (No.1018115)  CONDITION: Generally satisfactory but with significant localised problems PRINCIPAL VULNERABILITY:  OWNER TIPE:  Other  Other  OTHER CONTACT: Principal Heritage at Risk Adviser 0117 975 0700  Prehistoric settlement and Romano-British shrine on Nornour, St Martin's  DESIGNATION: Scheduled Monument (No.1015674)  CONDITION: Generally unsatisfactory with major localised problems  PRINCIPAL VULNERABILITY: Coastal erosion  TREND: Declining  OWNER TIPE:  Other  OTHER CONTACT: Principal Heritage at Risk Adviser 0117 975 0700  STIE NAME: Prehistoric to Romano-British ritual, funerary and settlement remains on Par Beach, St Martin's  DESIGNATION: Scheduled Monument (No.1018116)  CONDITION: Generally satisfactory but with significant localised problems  PRINCIPAL VULNERABILITY: Coastal erosion  TREND: Generally satisfactory but with significant localised problems  PRINCIPAL VULNERABILITY: Coastal erosion  TREND: Declining  OWNER TIPE: Other  ONDER TIPE: Other  ONDER TIPE: Other  ONDER TIPE: Other  OTHER CONTACT: Principal Heritage at Risk Adviser  OTHER CONTACT: Principal Heritage at Risk Adviser	OWNER TYPE:	Other	CONTACT:	
Dut with significant localised problems Declining OWNERTYPE Other Other Other Ocontact: Principal Heritage at Risk Adviser 0117 975 0700  Prehistoric house platform settlement south west of English Island Carn, St Martin's Designation: Scheduled Monument (No.1018115) CONDITION: Generally satisfactory but with significant localised problems PRINCIPAL VULNERABILITY: Plant growth TREND: Declining OWNERTYPE Other Other Ocontact: Principal Heritage at Risk Adviser 0117 975 0700  Prehistoric settlement and Romano-British shrine on Nornour, St Martin's Designation: Scheduled Monument (No.1015674) CONDITION: Generally unsatisfactory with major localised problems PRINCIPAL VULNERABILITY: Coastal erosion TREND: Declining OWNERTYPE Other O	SITE NAME:	Prehistoric cairn cemetery and field system	n on Tinkler's Hill,	St Martin's
Other Contact: Principal Heritage at Risk Adviser 0117 975 0700  SITE NAME: Prehistoric house platform settlement south west of English Island Carn, St Martin's  DESIGNATION: Scheduled Monument (No.1018115) CONDITION: Generally satisfactory but with significant localised problems  PRINCIPAL VILLNERABILITY: Plant growth TREND: Declining OWNERTYPE: Other CONTACT: Principal Heritage at Risk Adviser 0117 975 0700  SITE NAME: Prehistoric settlement and Romano-British shrine on Nornour, St Martin's  DESIGNATION: Scheduled Monument (No.1015674) CONDITION: Generally unsatisfactory with major localised problems  PRINCIPAL VILLNERABILITY: Coastal erosion TREND: Declining OWNERTYPE: Other CONTACT: Principal Heritage at Risk Adviser 0117 975 0700  SITE NAME: Prehistoric to Romano-British ritual, funerary and settlement remains on Par Beach, St Martin's  DESIGNATION: Scheduled Monument (No.1018116) CONDITION: Generally satisfactory but with significant localised problems  PRINCIPAL VILLNERABILITY: Coastal erosion TREND: Declining  OWNERTYPE: Other CONTACT: Principal Heritage at Risk Adviser	DESIGNATION:	Scheduled Monument (No.1018109)	CONDITION:	Generally satisfactory but with significant localised problems
STIE NAME Prehistoric house platform settlement south west of English Island Carn, St Martin's  DESIGNATION: Scheduled Monument (No.1018115) CONDITION: Generally satisfactory but with significant localised problems  PRINCIPAL VULNERABILITY: Plant growth TREND: Declining  OWNERTYPE Other CONTACT: Principal Heritage at Risk Adviser 0117 975 0700  STIE NAME: Prehistoric settlement and Romano-British shrine on Nornour, St Martin's  DESIGNATION: Scheduled Monument (No.1015674) CONDITION: Generally unsatisfactory with major localised problems  PRINCIPAL VULNERABILITY: Coastal erosion TREND: Declining  OWNERTYPE Other CONTACT: Principal Heritage at Risk Adviser 0117 975 0700  STIE NAME: Prehistoric to Romano-British ritual, funerary and settlement remains on Par Beach, St Martin's  DESIGNATION: Scheduled Monument (No.1018116) CONDITION: Generally satisfactory but with significant localised problems  PRINCIPAL VULNERABILITY: Coastal erosion TREND: Declining  OWNERTYPE Other CONTACT: Principal Heritage at Risk Adviser  OHORD DESIGNATION: Generally satisfactory but with significant localised problems  PRINCIPAL VULNERABILITY: Coastal erosion TREND: Declining  OWNERTYPE Other CONTACT: Principal Heritage at Risk Adviser	PRINCIPAL VULNERABILITY:	Scrub/tree growth	TREND:	
DESIGNATION:  Scheduled Monument (No.1018115)  CONDITION: Generally satisfactory but with significant localised problems PRINCIPAL VULNERABILITY: Plant growth  TREND: Declining OWNERTYPE: Other  CONTACT: Principal Heritage at Risk Adviser 0117 975 0700  STE NAME: Prehistoric settlement and Romano-British shrine on Nornour, St Martin's  DESIGNATION: Scheduled Monument (No.1015674) CONDITION: Generally unsatisfactory with major localised problems  PRINCIPAL VULNERABILITY: COastal erosion  TREND: Declining OWNERTYPE: Other  CONTACT: Principal Heritage at Risk Adviser 0117 975 0700  STE NAME: Prehistoric to Romano-British ritual, funerary and settlement remains on Par Beach, St Martin's  DESIGNATION: Scheduled Monument (No.1018116) CONDITION: Generally satisfactory but with significant localised problems  PRINCIPAL VULNERABILITY: Coastal erosion  TREND: Declining OWNERTYPE: Other  CONTACT: Principal Heritage at Risk Adviser	OWNER TYPE:	Other	CONTACT:	,
PRINCIPAL VULNERABILITY: Plant growth TREND: Declining OWNERTYPE: Other CONTACT: Principal Heritage at Risk Adviser 0117 975 0700  SITE NAME: Prehistoric settlement and Romano-British shrine on Nornour, St Martin's  DESIGNATION: Scheduled Monument (No.1015674) CONDITION: Generally unsatisfactory with major localised problems  PRINCIPAL VULNERABILITY: Coastal erosion TREND: Declining OWNER TYPE: Other CONTACT: Principal Heritage at Risk Adviser 0117 975 0700  SITE NAME: Prehistoric to Romano-British ritual, funerary and settlement remains on Par Beach, St Martin's  DESIGNATION: Scheduled Monument (No.1018116) CONDITION: Generally satisfactory but with significant localised problems  PRINCIPAL VULNERABILITY: Coastal erosion TREND: Declining OWNERTYPE: Other CONTACT: Principal Heritage at Risk Adviser  PRINCIPAL VULNERABILITY: Coastal erosion TREND: Declining OWNERTYPE: Other	SITE NAME:	Prehistoric house platform settlement sout	th west of English	Island Carn, St Martin's
Other Contact: Principal Heritage at Risk Adviser 0117 975 0700  SITE NAME: Prehistoric settlement and Romano-British shrine on Nornour, St Martin's  DESIGNATION: Scheduled Monument (No.1015674) CONDITION: Generally unsatisfactory with major localised problems  PRINCIPAL VULNERABILITY: Coastal erosion TREND: Declining  OWNER TYPE: Other CONTACT: Principal Heritage at Risk Adviser 0117 975 0700  SITE NAME: Prehistoric to Romano-British ritual, funerary and settlement remains on Par Beach, St Martin's  DESIGNATION: Scheduled Monument (No.1018116) CONDITION: Generally satisfactory but with significant localised problems  PRINCIPAL VULNERABILITY: Coastal erosion TREND: Declining  OWNER TYPE: Other CONTACT: Principal Heritage at Risk Adviser	DESIGNATION:	Scheduled Monument (No.1018115)	CONDITION:	Generally satisfactory but with significant localised problems
Prehistoric settlement and Romano-British shrine on Nornour, St Martin's  DESIGNATION: Scheduled Monument (No.1015674) CONDITION: Generally unsatisfactory with major localised problems  PRINCIPAL VULNERABILITY: Coastal erosion TREND: Declining  OWNER TYPE Other CONTACT: Principal Heritage at Risk Adviser  0117 975 0700  Prehistoric to Romano-British ritual, funerary and settlement remains on Par Beach, St Martin's  DESIGNATION: Scheduled Monument (No.1018116) CONDITION: Generally satisfactory but with significant localised problems  PRINCIPAL VULNERABILITY: Coastal erosion TREND: Declining  OWNER TYPE: Other CONTACT: Principal Heritage at Risk Adviser	PRINCIPAL VULNERABILITY:	Plant growth	TREND:	Declining
DESIGNATION:  Scheduled Monument (No.1015674)  CONDITION:  Generally unsatisfactory with major localised problems  PRINCIPAL VULNERABILITY:  COastal erosion  TREND:  Declining  Other  CONTACT:  Principal Heritage at Risk Adviser  0117 975 0700  SITE NAME:  Prehistoric to Romano-British ritual, funerary and settlement remains on Par Beach, St Martin's  DESIGNATION:  Scheduled Monument (No.1018116)  CONDITION:  Generally unsatisfactory  0117 975 0700  SITE NAME:  Prehistoric to Romano-British ritual, funerary and settlement remains on Par Beach, St Martin's  DESIGNATION:  Scheduled Monument (No.1018116)  CONDITION:  Generally satisfactory  but with significant localised problems  PRINCIPAL VULNERABILITY:  COastal erosion  TREND:  Declining  OWNER TYPE:  Other	OWNER TYPE:	Other	CONTACT:	,
with major localised problems  PRINCIPAL VULNERABILITY: Coastal erosion TREND: Declining  OWNER TYPE: Other CONTACT: Principal Heritage at Risk Adviser  0117 975 0700  SITE NAME: Prehistoric to Romano-British ritual, funerary and settlement remains on Par Beach, St Martin's  DESIGNATION: Scheduled Monument (No.1018116) CONDITION: Generally satisfactory  but with significant localised problems  PRINCIPAL VULNERABILITY: Coastal erosion TREND: Declining  OWNER TYPE: Other CONTACT: Principal Heritage at Risk Adviser	SITE NAME:	Prehistoric settlement and Romano-British	shrine on Norno	ur, St Martin's
Other Contact: Principal Heritage at Risk Adviser 0117 975 0700  SITE NAME: Prehistoric to Romano-British ritual, funerary and settlement remains on Par Beach, St Martin's  DESIGNATION: Scheduled Monument (No.1018116) CONDITION: Generally satisfactory but with significant localised problems  PRINCIPAL VULNERABILITY: Coastal erosion TREND: Declining  OWNER TYPE: Other CONTACT: Principal Heritage at Risk Adviser	DESIGNATION:	Scheduled Monument (No.1015674)	CONDITION:	,
Prehistoric to Romano-British ritual, funerary and settlement remains on Par Beach, St Martin's  DESIGNATION: Scheduled Monument (No.1018116) CONDITION: Generally satisfactory but with significant localised problems  PRINCIPAL VULNERABILITY: Coastal erosion TREND: Declining  OWNER TYPE: Other CONTACT: Principal Heritage at Risk Adviser	PRINCIPAL VULNERABILITY:	Coastal erosion	TREND:	
DESIGNATION:  Scheduled Monument (No.1018116)  CONDITION:  Generally satisfactory but with significant localised problems PRINCIPAL VULNERABILITY:  Coastal erosion  TREND:  Declining Owner type:  Other  CONTACT:  Principal Heritage at Risk Adviser	OWNER TYPE:	Other	CONTACT:	,
but with significant localised problems PRINCIPAL VULNERABILITY: Coastal erosion TREND: Declining OWNER TYPE: CONTACT: Principal Heritage at Risk Adviser	SITE NAME:	Prehistoric to Romano-British ritual, funerary and settlement remains on Par Beach, St Martin's		
PRINCIPAL VULNERABILITY: Coastal erosion TREND: Declining OWNER TYPE: CONTACT: Principal Heritage at Risk Adviser	DESIGNATION:	Scheduled Monument (No.1018116)	CONDITION:	Generally satisfactory but with significant localised problems
· · · · · · · · · · · · · · · · · · ·	PRINCIPAL VULNERABILITY:	Coastal erosion	TREND:	
	OWNER TYPE:	Other	CONTACT:	-

- A Immediate risk of further rapid deterioration or loss of fabric; no solution agreed.

  B Immediate risk of further rapid deterioration or loss of fabric; solution agreed but not yet implemented.
- C Slow decay; no solution agreed.
- D Slow decay; solution agreed but not yet implemented.
- E Under repair or in fair to good repair, but no user identified; or under threat of vacancy with no obvious new user (applicable only to buildings capable of beneficial use).
- F Repair scheme in progress and (where applicable) end use or user identified; functionally redundant buildings with new use agreed but not yet implemented.

ATIONS
Conservation Area
Listed Building
Local Planning Authority
National Park
Registered Park and Garden
Scheduled Monument
Unitary Authority
World Heritage Site CA LB LPA NP RPG SM UA WHS

SITE NAME:	Ennor Castle, Old Town, St Mary's		
DESIGNATION:	Scheduled Monument (No.1014994)	CONDITION:	Generally unsatisfactory
			with major localised problems
PRINCIPAL VULNERABILITY:	Scrub/tree growth	TREND:	Declining
OWNER TYPE:	Private	CONTACT:	Principal Heritage at Risk Adviser
			0117 975 0700
ITE NAME:	Hut circle settlement in Pendrathen, St Man	ry's	
DESIGNATION:	Scheduled Monument (No.1015663)	CONDITION:	Extensive significant problems
RINCIPAL VULNERABILITY:	Coastal erosion	TREND:	Declining
OWNER TYPE:	Other	CONTACT:	Principal Heritage at Risk Adviser 0117 975 0700
ITE NAME:	Iron Age to Romano-British fogou on north	nern Peninnis Hea	d, I70m south of Carn Gwavel Farm, St Ma
DESIGNATION:	Scheduled Monument (No.1020142)	CONDITION:	Generally satisfactory but with significant localised problems
PRINCIPAL VULNERABILITY:	Collapse	TREND:	Unknown
DWNER TYPE:	Other	CONTACT:	Principal Heritage at Risk Adviser 0117 975 0700
ITE NAME:	Kerbed platform cairn on Helvear Hill, 210m ENE of Helvear Farm, St Mary's		
DESIGNATION:	Scheduled Monument (No.1010168)	CONDITION:	Generally unsatisfactory
			with major localised problems
RINCIPAL VULNERABILITY:	Collapse	TREND:	Declining
OWNER TYPE:	Other	CONTACT:	Principal Heritage at Risk Adviser 0117 975 0700
GITE NAME:	Post-medieval breastwork, curtain wall and The Garrison, St Mary's	associated defens	ive structures on the periphery of
DESIGNATION:	Scheduled Monument (No.1018370)	CONDITION:	Generally unsatisfactory
			with major localised problems
RINCIPAL VULNERABILITY:	Coastal erosion	TREND:	Declining
DWNER TYPE:	Other	CONTACT:	Principal Heritage at Risk Adviser 0117 975 0700
ITE NAME:	Prehistoric settlement, Romano-British cist in northern Toll's Porth, St Mary's	cemetery and Civ	vil War battery
		cemetery and Civ	ril War battery  Extensive significant problems
DESIGNATION:	in northern Toll's Porth, St Mary's	·	,
ESIGNATION: RINCIPAL VULNERABILITY:	in northern Toll's Porth, St Mary's Scheduled Monument (No.1015664)	CONDITION:	Extensive significant problems
DESIGNATION: RINCIPAL VULNERABILITY:	in northern Toll's Porth, St Mary's Scheduled Monument (No.1015664) Coastal erosion	CONDITION: TREND:	Extensive significant problems Declining
ITE NAME:  DESIGNATION:  PRINCIPAL VULNERABILITY:  DWNER TYPE:  ITE NAME:	in northern Toll's Porth, St Mary's Scheduled Monument (No.1015664) Coastal erosion	CONDITION: TREND: CONTACT:	Extensive significant problems Declining Principal Heritage at Risk Adviser
DESIGNATION: RINCIPAL VULNERABILITY: DWNER TYPE:	in northern Toll's Porth, St Mary's Scheduled Monument (No.1015664) Coastal erosion Other	CONDITION: TREND: CONTACT:	Extensive significant problems Declining Principal Heritage at Risk Adviser
DESIGNATION: RINCIPAL VULNERABILITY:  WWNER TYPE:  ITE NAME:	in northern Toll's Porth, St Mary's  Scheduled Monument (No.1015664)  Coastal erosion  Other  Round cairn 137m east of Helvear Farm, St	CONDITION: TREND: CONTACT:  Mary's	Extensive significant problems Declining Principal Heritage at Risk Adviser 0117 975 0700  Generally unsatisfactory
DESIGNATION: RINCIPAL VULNERABILITY: DWNER TYPE:  ITE NAME: DESIGNATION:	in northern Toll's Porth, St Mary's  Scheduled Monument (No.1015664)  Coastal erosion Other  Round cairn 137m east of Helvear Farm, St  Scheduled Monument (No.1010167)	CONDITION: TREND: CONTACT:  Mary's  CONDITION:	Extensive significant problems Declining Principal Heritage at Risk Adviser 0117 975 0700  Generally unsatisfactory with major localised problems

- A Immediate risk of further rapid deterioration or loss of fabric; no solution agreed.

  B Immediate risk of further rapid deterioration or loss of fabric; solution agreed but not yet implemented.
- C Slow decay; no solution agreed.
- D Slow decay; solution agreed but not yet implemented.
- E Under repair or in fair to good repair, but no user identified; or under threat of vacancy with no obvious new user (applicable only to buildings capable of beneficial use).
- F Repair scheme in progress and (where applicable) end use or user identified; functionally redundant buildings with new use agreed but not yet implemented.

SITE NAME:	The Giant's Castle cliff castle, St Mary's		
DESIGNATION:	Scheduled Monument (No.1011935)	CONDITION:	Generally unsatisfactory with major localised problems
PRINCIPAL VULNERABILITY:	Other	TREND:	Declining
OWNER TYPE:	Other	CONTACT:	Principal Heritage at Risk Adviser 0117 975 0700
SITE NAME:	The Old Quay, Old Town Bay, St Mary's		
DESIGNATION:	Scheduled Monument (No.1015656)	CONDITION:	Generally satisfactory but with significant localised problems
PRINCIPAL VULNERABILITY:	Coastal erosion	TREND:	Declining
OWNER TYPE:	Other	CONTACT:	Principal Heritage at Risk Adviser 0117 975 0700
SITE NAME:	World War II pillbox between Thomas' Por	th and Porthaloo,	St Mary's
DESIGNATION:	Scheduled Monument (No.1016517)	CONDITION:	Generally satisfactory but with significant localised problems
PRINCIPAL VULNERABILITY:	Collapse	TREND:	Declining
OWNER TYPE:	Other	CONTACT:	Principal Heritage at Risk Adviser 0117 975 0700
SITE NAME:	World War II pillbox west of Porth Hellick,	,90m north of Dr	um Rock, St Mary's
DESIGNATION:	Scheduled Monument (No.1016516)	CONDITION:	Extensive significant problems
PRINCIPAL VULNERABILITY:	Plant growth	TREND:	Declining
OWNER TYPE:	Other	CONTACT:	Principal Heritage at Risk Adviser 0117 975 0700
SITE NAME:	Post-medieval animal-driven crushing mill 2	70m south west o	of Blockhouse Cottage, Tresco
DESIGNATION:	Scheduled Monument (No.1016186)	CONDITION:	Generally satisfactory but with significant localised problems
PRINCIPAL VULNERABILITY:	Scrub/tree growth	TREND:	Declining
OWNER TYPE:	Other	CONTACT:	Principal Heritage at Risk Adviser 0117 975 0700
SITE NAME:	Prehistoric field system and settlement in E	Bathinghouse Port	h, Tresco
DESIGNATION:	Scheduled Monument (No.1016423)	CONDITION:	Generally satisfactory but with significant localised problems
PRINCIPAL VULNERABILITY:	Coastal erosion	TREND:	Declining
OWNER TYPE:	Other	CONTACT:	Principal Heritage at Risk Adviser 0117 975 0700
SITE NAME:	Prehistoric field system and settlement nor	th of Appletree Po	pint, Tresco
DESIGNATION:	Scheduled Monument (No.1016182)	CONDITION:	Unknown
PRINCIPAL VULNERABILITY:	Coastal erosion	TREND:	Declining
	Other		Principal Heritage at Risk Adviser

- A Immediate risk of further rapid deterioration or loss of fabric; no solution agreed.

  B Immediate risk of further rapid deterioration or loss of fabric; solution agreed but not yet implemented.
- C Slow decay; no solution agreed.
- D Slow decay; solution agreed but not yet implemented.
- E Under repair or in fair to good repair, but no user identified; or under threat of vacancy with no obvious new user (applicable only to buildings capable of beneficial use).
- F Repair scheme in progress and (where applicable) end use or user identified; functionally redundant buildings with new use agreed but not yet implemented.

SITE NAME:	Prehistoric round cairn 255m south west of Blockhouse Cottages, Tresco		
DESIGNATION:	Scheduled Monument (No.1016187)	CONDITION:	Generally satisfactory
			but with significant localised problems
PRINCIPAL VULNERABILITY:	Plant growth	TREND:	Declining
OWNER TYPE:	Other	CONTACT:	Principal Heritage at Risk Adviser
			0117 975 0700

SITE NAME:	St Nicholas' Priory, Tresco		
DESIGNATION:	Scheduled Monument (No.1016184)	CONDITION:	Generally satisfactory but with significant localised problems
PRINCIPAL VULNERABILITY:	Collapse	TREND:	Declining
OWNER TYPE:	Other	CONTACT:	Principal Heritage at Risk Adviser 0117 975 0700

#### NORTH SOMERSET (UA)



Ashton Court, SITE NAME: Long Ashton

DESIGNATION: Listed Building Grade I, RPG II\* Very bad CONDITION: Part occupied OCCUPANCY: PRIORITY: C(C)OWNERTYPE: Local authority

Large country house dating from CI5, CI7, CI8 and CI9. House partly used but large part remains derelict and subject to slow but ongoing decay. The house has been the subject of negotiations between owners, Local Planning Authority, English Heritage and other interested parties for many years. English Heritage grant offered 2011 for project development works being carried out in 2012.

Contact: Principal Heritage at Risk Adviser 0117 975 0700



Elms Colliery, SITE NAME: Nailsea

**DESIGNATION: Scheduled Monument** Poor CONDITION: OCCUPANCY: Vacant B (B) OWNERTYPE: Local authority

One of the most complete examples of a late CI8 colliery remaining in England. There are three standing structures and further exposed archaeological remains. All buildings are unroofed, derelict and subject to neglect and vandalism. Wall top consolidation completed.

Contact: Principal Heritage at Risk Adviser 0117 975 0700



SITE NAME: Birnbeck Pier, Weston Super Mare

DESIGNATION: Listed Building Grade II\*, CA Very bad Part occupied OCCUPANCY: A(A)PRIORITY: OWNER TYPE: Company

Main pier which connects Birnbeck Island to the mainland below the Prince Consort Gardens. Dated 1862, opened 1867. Disused apart from the lifeboat station on the island. Negotiations ongoing between local planning authority, owner, English Heritage and other interested parties about repair of pier and development of island. Trial repairs have been grant-aided by EH to help establish likely total repair costs.

Contact: Principal Heritage at Risk Adviser 0117 975 0700



Orangery at Tyntesfield, SITE NAME: Tyntesfield, Wraxall

DESIGNATION: Listed Building Grade II\*, RPG II\* CONDITION: Poor N/A OCCUPANCY: PRIORITY F (F)

Orangery (1897). Tyntesfield House and estate was acquired in 2002 by the National Trust with funding from the Heritage Lottery Fund. The Trust is in the process of drawing up a strategy for the various elements. A temporary roof has been installed. An application for listed building consent was approved in 2010. Repairs are underway.

Contact: Principal Heritage at Risk Adviser 0117 975 0700

DESIGNATION:	Conservation Area	CONDITION:	Very bad
VULNERABILITY:	Medium	TREND:	Deteriorating
CONTACT:	Marianna Porter (LPA) 01934 426 250	NEW ENTRY?:	No

#### PRIORITY (FOR BUILDINGS)

- Immediate risk of further rapid deterioration or loss of fabric; no solution agreed.
- Immediate risk of further rapid deterioration or loss of fabric; solution agreed but not yet implemented.
- C Slow decay; no solution agreed.
- D Slow decay; solution agreed but not yet implemented.
- Under repair or in fair to good repair, but no user identified; or under threat of vacancy with no obvious new user (applicable only to buildings capable of beneficial use).
- Repair scheme in progress Repair scheme in progress and (where applicable) end use or user identified; functionally redundant buildings with new use agreed but not yet implemented.

NOTE: 2011 priority categories are given in brackets.

### ABBREVIATIONS

CA LB LPA NP RPG SM Conservation Area Conservation Area Listed Building Local Planning Authority National Park Registered Park and Garden Scheduled Monument UA WHS Unitary Authority World Heritage Site

SITE NAME:	Boulevard/Montpelier		
DESIGNATION:	Conservation Area	CONDITION:	Poor
VULNERABILITY:	Medium	TREND:	Deteriorating
CONTACT:	Marianna Porter (LPA) 01934 426 250	NEW ENTRY?:	No
SITE NAME:	Clevedon Triangle		
DESIGNATION:	Conservation Area	CONDITION:	Very bad
VULNERABILITY:	Medium	TREND:	Deteriorating
CONTACT:	Marianna Porter (LPA) 01934 426 250	NEW ENTRY?:	No
SITE NAME:	Melrose/Grove Park, Weston-Super-Mare		
DESIGNATION:	Conservation Area	CONDITION:	Poor
VULNERABILITY:	Medium	TREND:	Deteriorating
CONTACT:	Marianna Porter (LPA) 01934 426 250	NEW ENTRY?:	No

#### PLYMOUTH, CITY OF (UA)



SITE NAME: Agaton Fort, Plymouth

Heavy Goods Vehicle testing centre is located within a modern building in the Fort. Some ancillary buildings are vacant but have been subject to remedial repairs.

DESIGNATION: Scheduled Monument

CONDITION: Fair

OCCUPANCY: Part occupied

PRIORITY: C (C)

OWNERTYPE: Government

Contact: Principal Heritage at Risk Adviser 0117 975 0700



SITE NAME: The coastal fortifications of Drakes Island, Plymouth

DESIGNATION: Listed Building Grade II, SM

CONDITION: POOR

OCCUPANCY: Vacant

PRIORITY: C (C)

OWNER TYPE: Private

The Island incorporates numerous defences/military monuments from 1549-C20. It was held for Parliament during the Civil War and used for defence purposes until 1958. More recently it was used as an outdoor pursuits centre. All buildings and structures are thought to be in a poor state. A planning application for regeneration as hotel conversion has been drawn up in consultation with EH and submitted to LPA.

Contact: Principal Heritage at Risk Adviser 0117 975 0700



Boringdon Arch,
Plymbridge Road,
Plymouth

DESIGNATION: Listed Building Grade II\*, SM

CONDITION: Poor

OCCUPANCY: N/A
PRIORITY: D (D)

Designed by Robert Adam and built in 1783, it is believed the arch was built as a triumphal arch and eye-catcher to be viewed from Saltram House. Its repair was included in a Section 106 agreement associated with consent for adjacent golf course, but work on the arch is yet to start.

Contact: Principal Heritage at Risk Adviser 0117 975 0700



SITE NAME: Melville,
Royal William Victualling Yard,
Plymouth

DESIGNATION: Listed Building Grade I, CA
CONDITION: Poor
OCCUPANCY: Part occupied
PRIORITY: C (New entry)

Private

OWNER TYPE:

The Melville building was constructed circa 1826-32 as stores and offices for the Victualling Board to the design of Sir John Rennie Jnr and forms part of the impressive Royal William Yard. Whilst the majority of the Yard has been successfully developed, with a combination of public and private finance, a sustainable future of Melville has yet to be secured.

to be secured.

Contact: Principal Heritage at Risk Adviser 0117 975 0700

#### PRIORITY (FOR BUILDINGS)

- A Immediate risk of further rapid deterioration or loss of fabric; no solution agreed.
- B Immediate risk of further rapid deterioration or loss of fabric; solution agreed but not yet implemented.
- C Slow decay; no solution agreed.
- D Slow decay; solution agreed but not yet implemented.

OWNER TYPE: Local authority

- E Under repair or in fair to good repair, but no user identified; or under threat of vacancy with no obvious new user (applicable only to buildings capable of beneficial use).
- F Repair scheme in progress and (where applicable) end use or user identified; functionally redundant buildings with new use agreed but not yet implemented.

NOTE: 2011 priority categories are given in brackets.

#### ABBREVIATIONS

CA Conservation Area
LB Listed Building
LPA Local Planning Authority
NP National Park
RPG Registered Park and Garden
SM Scheduled Monument
UA Unitary Authority
WHS World Heritage Site



Old Cooperage, SITE NAME: Royal William Yard, Plymouth

Listed Building Grade I, CA DESIGNATION:

CONDITION: Vacant OCCUPANCY:

C (New entry) PRIORITY: Local authority OWNER TYPE:

The Cooperage was built circa 1826-32 for the Victualling Board, to the design of Sir John Rennie Jnr and forms part of the impressive Royal William Yard. Whilst the majority of the Yard has been successfully developed, with a combination of public and private finance, a sustainable future of the Cooperage has yet to be secured.

Contact: Principal Heritage at Risk Adviser 0117 975 0700



Woodland Fort, SITE NAME: Crownhill Road. Crownhill, Plymouth

DESIGNATION: Scheduled Monument

Very bad CONDITION: Part occupied C(C)PRIORITY-

Local authority OWNER TYPE:

Palmerston Fort, built 1863-1869. Part of barrack block in use as social club, but the rest is empty. Remedial repairs have been undertaken and some of the heavy vegetation has recently been cleared. Site is prone to vandalism and rubbish dumping. English Heritage and Plymouth City Council are considering the results of a joint funded study to look at regeneration and conservation options.

Contact: Principal Heritage at Risk Adviser 0117 975 0700



Oddfellows Hall, SITE NAME: Ker Street. Devonport, Plymouth

Listed Building Grade I DESIGNATION:

CONDITION: Occupied OCCUPANCY: C(C)PRIORITY-Private OWNER TYPE:

Hall by John Foulston, 1823, in the Egyptian style. Part of a group with the Guildhall and Devonport Column. Egyptian columns flank a central, recessed porch. Currently used as a social club and in poor repair. English Heritage has previously grant-aided a feasibility study and emergency repairs to the roof.

Contact: Principal Heritage at Risk Adviser 0117 975 0700



Efford Fort and Emplacement, SITE NAME: Military Road,

Efford, Plymouth

Scheduled Monument DESIGNATION:

Very bad CONDITION: Part occupied

A(A)PRIORITY-Private OWNER TYPE:

Palmerston Fort built 1863-1869. Partially occupied as parade ground is used for storage, but all buildings are vacant. Buildings are suffering from extreme neglect and decay and heavy vegetation growth. Extensive water penetration and structural problems are apparent. No solution agreed at present.

Contact: Principal Heritage at Risk Adviser 0117 975 0700



South Saw Mills, SITE NAME:

South Yard, HM Naval Base, **Plymouth** 


DESIGNATION: Listed Building Grade II\*

Vacant OCCUPANCY: E (E) PRIORITY

Government OWNER TYPE:

Sawmill of 1856-59. The saw mills ceased to be used as such in 1987 but the ground floor remained in light industrial use and for storage until 1997. An options report was issued in 2010, but the building remains vacant with no identifiable use.

Contact: Principal Heritage at Risk Adviser 0117 975 0700



South Smithery, SITE NAME:

South Yard, HM Naval Base, Plymouth

DESIGNATION: Listed Building Grade II\*

Very bad CONDITION: Vacant OCCUPANCY: PRIORITY: A (A) OWNER TYPE: Government

Dockyard smithery built 1771, modified in the CI9 and reconstructed circa 1897. It remained in use until 1987 when structural faults were discovered. There is continued deterioration of the roof, masonry and interiors. An options report was issued in 2010, but a repair strategy has not been put in place.

Contact: Principal Heritage at Risk Adviser 0117 975 0700

#### PRIORITY (FOR BUILDINGS)

- Immediate risk of further rapid deterioration or loss of fabric; no solution agreed.
- Immediate risk of further rapid deterioration or loss of fabric; solution agreed but not yet implemented.
- C Slow decay; no solution agreed.
- D Slow decay; solution agreed but not yet implemented.
- Under repair or in fair to good repair, but no user identified; or under threat of vacancy with no obvious new user (applicable only to buildings capable of beneficial use).
- Repair scheme in progress Repair scheme in progress and (where applicable) end use or user identified; functionally redundant buildings with new use agreed but not yet implemented.

NOTE: 2011 priority categories are given in brackets

**ABBREVIATIONS** 

CA LB LPA NP RPG SM Conservation Area Conservation Area Listed Building Local Planning Authority National Park Registered Park and Garden Scheduled Monument Unitary Authority World Heritage Site



Amphitheatre in grounds SITE NAME: of Saltram House, Merafield Road, Plympton, Plymouth

DESIGNATION: Listed Building Grade II\*, RPG II\*

Fair CONDITION: N/A OCCUPANCY: PRIORITY: C (C) OWNERTYPE: Charity Late CI8 screen wall fronting rock-cut grottos overlooking the River Plym. Surrounding rock faces have become unstable and are subject to collapse. Repair of the amphitheatre has been identified as a key objective in a draft landscape masterplan for the Saltram area.

Contact: Principal Heritage at Risk Adviser 0117 975 0700



SITE NAME: Hotel (Palace Theatre), Union Street, Stonehouse, Plymouth

DESIGNATION: Listed Building Grade II\*, CA Very bad CONDITION: OCCUPANCY: Vacant A (A) PRIORITY: OWNERTYPE: Private

Academy Theatre and Great Western Former variety theatre and hotel, 1898. Building gradually deteriorating. A significant building in a major regeneration area. English Heritage has offered grant aid in the past, which was not taken up. Temporary repairs undertaken in 1997. Currently in very bad condition with water penetration causing internal floors to become dangerous.

Contact: Principal Heritage at Risk Adviser 0117 975 0700

SITE NAME:	Austin Fort and section of military road, Plymouth		
DESIGNATION:	Scheduled Monument (No.1021380)	CONDITION:	Generally satisfactory
			but with significant localised problems
PRINCIPAL VULNERABILITY:	Scrub/tree growth	TREND:	Stable
OWNER TYPE:	Local authority	CONTACT:	Principal Heritage at Risk Adviser
			0117 975 0700

SITE NAME:	Efford Fort and Efford Emplacement, Plymouth		
DESIGNATION:	Scheduled Monument (No.1021135)	CONDITION:	Generally satisfactory
			but with significant localised problems
PRINCIPAL VULNERABILITY:	Deterioration - in need of management	TREND:	Declining
OWNER TYPE:	Private	CONTACT:	Principal Heritage at Risk Adviser
			0117 975 0700

SITE NAME:	Egg Buckland keep, Plymouth		
DESIGNATION:	Scheduled Monument (No.1020543)	CONDITION:	Generally satisfactory
			but with significant localised problems
PRINCIPAL VULNERABILITY:	Development requiring planning permission	TREND:	Unknown
OWNER TYPE:	Private	CONTACT:	Principal Heritage at Risk Adviser
			0117 975 0700

SITE NAME:	Fort Stamford, Plymouth		
DESIGNATION:	Scheduled Monument (No.1002544)	CONDITION:	Generally unsatisfactory
			with major localised problems
PRINCIPAL VULNERABILITY:	Permitted development	TREND:	Declining
OWNER TYPE:	Private	CONTACT:	Principal Heritage at Risk Adviser
			0117 975 0700

SITE NAME:	Knowle Battery, Plymouth		
DESIGNATION:	Scheduled Monument (No.1002614)	CONDITION:	Generally satisfactory
			but with significant localised problems
PRINCIPAL VULNERABILITY:	Rain entry	TREND:	Unknown
OWNER TYPE:	Local authority	CONTACT:	Principal Heritage at Risk Adviser
			0117 975 0700

#### PRIORITY (FOR BUILDINGS)

- A Immediate risk of further rapid deterioration or loss of fabric; no solution agreed.
- B Immediate risk of further rapid deterioration or loss of fabric; solution agreed but not yet implemented.
- C Slow decay; no solution agreed.
- D Slow decay; solution agreed but not yet implemented.
- E Under repair or in fair to good repair, but no user identified; or under threat of vacancy with no obvious new user (applicable only to buildings capable of beneficial use).
- Repair scheme in progress Repair scheme in progress and (where applicable) end use or user identified; functionally redundant buildings with new use agreed but not yet implemented.

NOTE: 2011 priority categories are given in brackets.

#### **ABBREVIATIONS**

CA LB LPA NP RPG SM UA WHS Conservation Area Conservation Area Listed Building Local Planning Authority National Park Registered Park and Garden Scheduled Monument Unitary Authority World Heritage Site

SITE NAME:	Laira Battery, Plymouth		
DESIGNATION:	Scheduled Monument (No.1021134)	CONDITION:	Generally satisfactory but with significant localised problems
PRINCIPAL VULNERABILITY:	Deterioration - in need of management	TREND:	Declining
OWNER TYPE:	Private	CONTACT:	Principal Heritage at Risk Adviser
	Laine Employees in many distance and the second	Laine Bettem	
SITE NAME:	Laira Emplacement, immediately south west of		
DESIGNATION:	Scheduled Monument (No.1020686)	CONDITION:	Generally unsatisfactory with major localised problems
PRINCIPAL VULNERABILITY:	Development requiring planning permission	TREND:	Declining
OWNER TYPE:	Private	CONTACT:	Principal Heritage at Risk Adviser 0117 975 0700
SITE NAME:	Plympton Castle, Plymouth		
DESIGNATION:	Scheduled Monument (No.1003865)	CONDITION:	Generally satisfactory
			but with significant localised problems
PRINCIPAL VULNERABILITY:	Plant growth	TREND:	Declining
OWNER TYPE:	Local authority	CONTACT:	Principal Heritage at Risk Adviser 0117 975 0700
SITE NAME:	Plympton Priory, Plymouth		
	Scheduled Monument (No.1017594)	CONDITION:	Extensive significant problems
DESIGNATION: PRINCIPAL VULNERABILITY:	Development requiring planning permission	TREND:	Declining
OWNER TYPE:	Private	CONTACT:	Principal Heritage at Risk Adviser
			0117 975 0700
SITE NAME:	Stonehouse Manor wall, Plymouth		
DESIGNATION:	Scheduled Monument (No.1003850)	CONDITION:	Generally unsatisfactory with major localised problems
PRINCIPAL VULNERABILITY:	Collapse	TREND:	Declining
OWNER TYPE:	Local authority	CONTACT:	Principal Heritage at Risk Adviser 0117 975 0700
SITE NAME:	The coastal fortifications of Drake's Island, Plys	mouth	
	The coastal fortifications of Drake's Island, Plys Scheduled Monument (No.1010910)	mouth  CONDITION:	Generally satisfactory
	Scheduled Monument (No.1010910)		Generally satisfactory but with significant localised problems
designation:	·		but with significant localised problems  Declining
DESIGNATION: PRINCIPAL VULNERABILITY:	Scheduled Monument (No.1010910)	CONDITION:	but with significant localised problems
DESIGNATION: PRINCIPAL VULNERABILITY: OWNER TYPE:	Scheduled Monument (No.1010910)  Development requiring planning permission	CONDITION:	but with significant localised problems Declining Principal Heritage at Risk Adviser
DESIGNATION:  PRINCIPAL VULNERABILITY:  OWNER TYPE:  SITE NAME:	Scheduled Monument (No.1010910)  Development requiring planning permission Private	CONDITION:	but with significant localised problems Declining Principal Heritage at Risk Adviser 0117 975 0700  Generally unsatisfactory
DESIGNATION:  PRINCIPAL VULNERABILITY:  OWNER TYPE:  SITE NAME:  DESIGNATION:	Scheduled Monument (No.1010910)  Development requiring planning permission Private  Woodland fort, Plymouth	CONDITION:  TREND:  CONTACT:	but with significant localised problems Declining Principal Heritage at Risk Adviser 0117 975 0700
DESIGNATION:  PRINCIPAL VULNERABILITY:  OWNER TYPE:  SITE NAME:  DESIGNATION:  PRINCIPAL VULNERABILITY:	Scheduled Monument (No.1010910)  Development requiring planning permission Private  Woodland fort, Plymouth  Scheduled Monument (No.1002615)	CONDITION:  TREND:  CONTACT:  CONDITION:	but with significant localised problems Declining Principal Heritage at Risk Adviser 0117 975 0700  Generally unsatisfactory with major localised problems
SITE NAME:  DESIGNATION:  PRINCIPAL VULNERABILITY:  OWNER TYPE:  SITE NAME:  DESIGNATION:  PRINCIPAL VULNERABILITY:  OWNER TYPE:	Scheduled Monument (No.1010910)  Development requiring planning permission Private  Woodland fort, Plymouth  Scheduled Monument (No.1002615)  Deterioration - in need of management	CONDITION:  TREND:  CONTACT:  CONDITION:  TREND:	but with significant localised problems Declining Principal Heritage at Risk Adviser 0117 975 0700  Generally unsatisfactory with major localised problems Improving
DESIGNATION:  PRINCIPAL VULNERABILITY:  OWNER TYPE:  SITE NAME:  DESIGNATION:  PRINCIPAL VULNERABILITY:  OWNER TYPE:	Scheduled Monument (No.1010910)  Development requiring planning permission Private  Woodland fort, Plymouth  Scheduled Monument (No.1002615)  Deterioration - in need of management	CONDITION:  TREND:  CONTACT:  CONDITION:  TREND:	but with significant localised problems Declining Principal Heritage at Risk Adviser 0117 975 0700  Generally unsatisfactory with major localised problems Improving Principal Heritage at Risk Adviser
DESIGNATION:  PRINCIPAL VULNERABILITY:  OWNER TYPE:  SITE NAME:  DESIGNATION:  PRINCIPAL VULNERABILITY:	Scheduled Monument (No.1010910)  Development requiring planning permission Private  Woodland fort, Plymouth  Scheduled Monument (No.1002615)  Deterioration - in need of management Local authority	CONDITION:  TREND:  CONTACT:  CONDITION:  TREND:	but with significant localised problems Declining Principal Heritage at Risk Adviser 0117 975 0700  Generally unsatisfactory with major localised problems Improving Principal Heritage at Risk Adviser
DESIGNATION:  PRINCIPAL VULNERABILITY:  OWNER TYPE:  SITE NAME:  DESIGNATION:  PRINCIPAL VULNERABILITY:  OWNER TYPE:	Scheduled Monument (No.1010910)  Development requiring planning permission Private  Woodland fort, Plymouth  Scheduled Monument (No.1002615)  Deterioration - in need of management Local authority  Union Street	CONDITION:  TREND: CONTACT:  CONDITION:  TREND: CONTACT:	but with significant localised problems Declining Principal Heritage at Risk Adviser 0117 975 0700  Generally unsatisfactory with major localised problems Improving Principal Heritage at Risk Adviser 0117 975 0700

- A Immediate risk of further rapid deterioration or loss of fabric; no solution agreed.

  B Immediate risk of further rapid deterioration or loss of fabric; solution agreed but not yet implemented.
- C Slow decay; no solution agreed.
- D Slow decay; solution agreed but not yet implemented.
- E Under repair or in fair to good repair, but no user identified; or under threat of vacancy with no obvious new user (applicable only to buildings capable of beneficial use).
- F Repair scheme in progress and (where applicable) end use or user identified; functionally redundant buildings with new use agreed but not yet implemented.

### NOTE: 2011 priority categories are given in brackets.

# CA LB LPA NP RPG SM UA WHS

ATIONS
Conservation Area
Listed Building
Local Planning Authority
National Park
Registered Park and Garden
Scheduled Monument
Unitary Authority
World Heritage Site

SITE NAME:	Round barrow cemetery on Barrow Hill 150m south west of Brookvale Farm, Poole				
DESIGNATION:	Scheduled Monument (No.1018029)	CONDITION:	Generally unsatisfactory with major localised problems		
PRINCIPAL VULNERABILITY:	Deterioration - in need of management	TREND:	Declining		
OWNER TYPE:	Private	CONTACT:	Principal Heritage at Risk Adviser 0117 975 0700		
SITE NAME:	Branksome Park, Canford Cliffs				
DESIGNATION:	Conservation Area	CONDITION:	Very bad		
VULNERABILITY:	Low	TREND:	Deteriorating		
CONTACT:	Nigel Jacobs (LPA) 01202 633 328	NEW ENTRY?:	No		
SITE NAME:	Evening Hill, Canford Heath, Poole				
DESIGNATION:	Conservation Area	CONDITION:	Poor		
VULNERABILITY:	Medium	TREND:	Deteriorating significantly		
CONTACT:	Nigel Jacobs (LPA) 01202 633 328	NEW ENTRY?:	No		
SITE NAME:	Haven Road, Canford Cliffs, Poole				
DESIGNATION:	Conservation Area	CONDITION:	Very bad		
VULNERABILITY:	Low	TREND:	Improving		
CONTACT:	Nigel Jacobs (LPA) 01202 633 328	NEW ENTRY?:	No		
	S. J				
SITE NAME:	High Street, Town Centre, Poole				
DESIGNATION:	Conservation Area	CONDITION:	Very bad		
VULNERABILITY:	Low	TREND:	Improving		
CONTACT:	Nigel Jacobs (LPA) 01202 633 328	NEW ENTRY?:	No		
SITE NAME:	Sandbanks, Canford Cliffs, Poole				
DESIGNATION:	Conservation Area	CONDITION:	Poor		
VULNERABILITY:	Low	TREND:	Deteriorating		
	Nigel Jacobs (LPA) 01202 633 328	NEW ENTRY?:	No		
CONTACT:		THE VY EINTHIS.			
		NEW ENTINE			
SOMERSET		NEW LIVIN.			
SOMERSET EXMOOR (NP)	Barlinch Priory, Brompton Regis, West Some				
SOMERSET  EXMOOR (NP)  SITE NAME:	Barlinch Priory, Brompton Regis, West Some Scheduled Monument (No.1006213)		Generally satisfactory but with significant localised problems		
SOMERSET  EXMOOR (NP)  SITE NAME:  DESIGNATION:	· · · ·	rset			
SOMERSET  EXMOOR (NP)  SITE NAME:  DESIGNATION:  PRINCIPAL VULNERABILITY:  OWNER TYPE:	Scheduled Monument (No.1006213)	rset Condition:	but with significant localised problems		
SOMERSET  EXMOOR (NP)  SITE NAME:  DESIGNATION:  PRINCIPAL VULNERABILITY:	Scheduled Monument (No.1006213)  Collapse Private  Carnarvon New Pit iron mine and section of	CONDITION:  TREND:  CONTACT:  f mineral railway	but with significant localised problems Declining Principal Heritage at Risk Adviser 0117 975 0700  trackbed,		
SOMERSET  EXMOOR (NP)  SITE NAME:  DESIGNATION:  PRINCIPAL VULNERABILITY:  OWNER TYPE:  SITE NAME:	Scheduled Monument (No.1006213)  Collapse Private  Carnarvon New Pit iron mine and section of 300m south west of Heather House, Brompt	contact:  f mineral railway con Regis, West S	but with significant localised problems Declining Principal Heritage at Risk Adviser 0117 975 0700  trackbed, comerset		
SOMERSET  EXMOOR (NP)  SITE NAME:  DESIGNATION:  PRINCIPAL VULNERABILITY:  OWNER TYPE:  SITE NAME:  DESIGNATION:	Scheduled Monument (No.1006213)  Collapse Private  Carnarvon New Pit iron mine and section of 300m south west of Heather House, Brompt Scheduled Monument (No.1021352)	rset  CONDITION:  TREND:  CONTACT:  f mineral railway: con Regis, West S	but with significant localised problems Declining Principal Heritage at Risk Adviser 0117 975 0700  trackbed, somerset Extensive significant problems		
SOMERSET  EXMOOR (NP)  SITE NAME:  DESIGNATION:  PRINCIPAL VULNERABILITY:  OWNER TYPE:  SITE NAME:	Scheduled Monument (No.1006213)  Collapse Private  Carnarvon New Pit iron mine and section of 300m south west of Heather House, Brompt	contact:  f mineral railway con Regis, West S	but with significant localised problems Declining Principal Heritage at Risk Adviser 0117 975 0700  trackbed, comerset		

- A Immediate risk of further rapid deterioration or loss of fabric; no solution agreed.

  Immediate risk of further rapid deterioration or loss of fabric; solution agreed but not yet implemented.
- C Slow decay; no solution agreed.
- D Slow decay; solution agreed but not yet implemented.
- E Under repair or in fair to good repair, but no user identified; or under threat of vacancy with no obvious new user (applicable only to buildings capable of beneficial use).
- F Repair scheme in progress and (where applicable) end use or user identified; functionally redundant buildings with new use agreed but not yet implemented.

ATIONS
Conservation Area
Listed Building
Local Planning Authority
National Park
Registered Park and Garden
Scheduled Monument
Unitary Authority
World Heritage Site CA LB LPA NP RPG SM UA WHS

RENCIPAL VULNERABLITY: OWNERTYPE:  Cow Castle, Exmoor, West Somerset  Scheduled Monument (No.1002955)  STEINAME:  Cow Castle, Exmoor, West Somerset  Scheduled Monument (No.1002955)  Condition: Generally satisfactory but with significant localised problems Principal Heritage at Risk Adviser 0117 975 0700  STEINAME: Private  Control: Control: Generally satisfactory but with significant localised problems Principal Heritage at Risk Adviser 0117 975 0700  STEINAME: Long Chains Combe North: a stone setting I20m WNW of the sheepfold, Exmoor, West Somerset DESIGNATION: Scheduled Monument (No.1014280)  Control: Generally unsatisfactory with major localised problems  Principal Heritage at Risk Adviser 0117 975 0700  STEINAME: Local authority  Control: Principal Heritage at Risk Adviser 0117 975 0700  STEINAME: Iron Age defended settlement above Sweetworthy (eastern of two), Luccombe, West Somerset DESIGNATION: Scheduled Monument (No.1008471)  Control: Principal Heritage at Risk Adviser 0117 975 0700  STEINAME: Iron Age defended settlement above Sweetworthy (eastern of two), Luccombe, West Somerset DESIGNATION: CONTROL: Principal Heritage at Risk Adviser 0117 975 0700  STEINAME: Iron Age defended settlement above Sweetworthy (western of two), Luccombe, West Somerset 0117 975 0700  STEINAME: Iron Age defended settlement above Sweetworthy (western of two), Luccombe, West Somerset 0117 975 0700  STEINAME: Iron Age defended settlement above Sweetworthy (western of two), Luccombe, West Somerset 0117 975 0700  STEINAME: Iron Age defended settlement above Sweetworthy (western of two), Luccombe, West Somerset 0117 975 0700  STEINAME: Iron Age defended settlement above Sweetworthy (western of two), Luccombe, West Somerset 0117 975 0700  STEINAME: Iron Age defended settlement above Sweetworthy (western of two), Luccombe, West Somerset 0117 975 0700	SITE NAME:	Later prehistoric defended enclosure, Long	Wood, Carhampt	on,West Somerset
PROMOBLY AND	DESIGNATION:	Scheduled Monument (No.1008255)	CONDITION:	
Other   Cunincia   Principal Heritage at Risk Adviser 0117 975 0700	PRINCIPAL VULNERABILITY:	Scrub/tree growth	TREND:	-
Scheduled Monument (No.1021357)  CONSTRUCT  PRINCIPLY LUMBRAUTY:  Deterioration - in need of management  TIEND.  Deterioration - in need of management  TIEND.  Deterioration - in need of management  TIEND.  Detering  Principal Heritage at Risk Adviser 0117 975 0700  STENNINE:  Post-medieval pottery kiln 360m NNE of the Castle, Dunster, West Somerset  DESIGNATION.  Scheduled Monument (No.1020409)  CONSTRUCT  CONSTRUCT  CONSTRUCT  CONSTRUCT  DESIGNATION.  Scheduled Monument (No.1020409)  CONSTRUCT  CONS	OWNER TYPE:	-	CONTACT:	
with major localised problems Deterioration - in need of management Private  Private  Private  Post-medieval pottery kiln 360m NNE of the Castle, Dunster, West Somerset Control Private  Post-medieval pottery kiln 360m NNE of the Castle, Dunster, West Somerset Control Co	SITE NAME:	Mounsey Castle, Dulverton, West Somerset		
OWNERTHE Private CONTACT Principal Heritage at Risk Adviser 0117 975 0700  SITE NAME POST-medieval pottery kiln 360m NNE of the Castle, Dunster, West Somerset  DESIGNATION Scheduled Monument (No.1020409)  CONDITION Generally satisfactory but with significant localised problems ownerships  CONTACT Principal Heritage at Risk Adviser 0117 975 0700  SITE NAME COW Castle, Exmoor, West Somerset  DESIGNATION Scheduled Monument (No.1002955)  CONDITION Generally satisfactory but with significant localised problems reactions of the contract principal Heritage at Risk Adviser 0117 975 0700  SITE NAME CONTACT Private  CONTACT Private Private CONTACT Principal Heritage at Risk Adviser 0117 975 0700  SITE NAME Long Chains Combe North: a stone setting 120m WNW of the sheepfold, Exmoor, West Somerset DESIGNATION Scheduled Monument (No.1014280)  SITE NAME Long Chains Combe North: a stone setting 120m WNW of the sheepfold, Exmoor, West Somerset DESIGNATION Scheduled Monument (No.1014280)  SCHEDUL VOLLEYABLEY VANDELING PRIVATE PRIVATE CONTACT Principal Heritage at Risk Adviser 0117 975 0700  SITE NAME Local authority CONTACT Principal Heritage at Risk Adviser 0117 975 0700  SITE NAME Iron Age defended settlement above Sweetworthy (eastern of two), Luccombe, West Somerset DESIGNATION Scheduled Monument (No.1008471)  CONTACT Principal Heritage at Risk Adviser 0117 975 0700  SITE NAME Iron Age defended settlement above Sweetworthy (western of two), Luccombe, West Somerset Designation Private CONTACT Principal Heritage at Risk Adviser 0117 975 0700  SITE NAME Iron Age defended settlement above Sweetworthy (western of two), Luccombe, West Somerset Designation Scheduled Monument (No.1008472)  CONTACT Principal Heritage at Risk Adviser 0117 975 0700  SITE NAME Iron Age defended settlement above Sweetworthy (western of two), Luccombe, West Somerset Designation Private Priv	DESIGNATION:	Scheduled Monument (No.1021357)	CONDITION:	·
POST-MANNE POST-medieval pottery kiln 360m NNE of the Castle, Dunster, West Somerset  DESIGNATION   Scheduled Monument (No.1020409)   CONDITION   But with significant localised problems  Declining   Principal Heritage at Risk Adviser  ONTER NAME:   Cow Castle, Exmoor, West Somerset  DESIGNATION   Scheduled Monument (No.1002955)   CONDITION   But with significant localised problems  PRINCIPAL VULNEMABLITY   Scrub/tree growth   TIRIND   Declining  OWNER TITIER   Private   CONTACT   Principal Heritage at Risk Adviser  O117 975 0700  SITE NAME:   Long Chains Combe North: a stone setting I20m WNW of the sheepfold, Exmoor, West Somerset  DESIGNATION   Scheduled Monument (No.1014280)   CONDITION   Generally unsatisfactory  with major localised problems  PRINCIPAL VULNEMABLITY:   Vandalism   TIRIND   Declining  OWNERTIFIER   Local authority   CONTACT   Principal Heritage at Risk Adviser  O117 975 0700  SITE NAME:   Iron Age defended settlement above Sweetworthy (eastern of two), Luccombe, West Somerset  DESIGNATION   Scheduled Monument (No.1008471)   CONDITION   Generally unsatisfactory  with major localised problems  DECINION   Principal Heritage at Risk Adviser  O117 975 0700  SITE NAME:   Iron Age defended settlement above Sweetworthy (eastern of two), Luccombe, West Somerset  DESIGNATION   Declining    OWNERTIFIER   CONTACT   Principal Heritage at Risk Adviser  O117 975 0700  SITE NAME:   Iron Age defended settlement above Sweetworthy (western of two), Luccombe, West Somerset  DESIGNATION   Declining    OWNERTIFIER   CONTACT   Principal Heritage at Risk Adviser  O117 975 0700  SITE NAME:   Iron Age defended settlement above Sweetworthy (western of two), Luccombe, West Somerset  DESIGNATION   Scheduled Monument (No.1008472)   CONDITION   Generally unsatisfactory  with major localised problems  Declining    OWNERTIFIER   DECLINING   Principal Heritage at Risk Adviser  OWNERTIFIER   DECLINING    OWNERTIFIER   DECLINING   Principal Heritage at Risk Adviser  OWNERTIFIER   DECLINING    OWNERTIFIER   DECLINING   Principal	PRINCIPAL VULNERABILITY:	Deterioration - in need of management	TREND:	Declining
Scheduled Monument (No.1020409)  CONDITION  Generally satisfactory but with significant localised problems periodically connective with significant localised problems connective with significant localised problems periodically connective with major localised problems connective connective connective connective connective connective with major localised problems connective with major localised problems connective with major localised problems connective connective connective with major localised problems connective connective principal Heritage at Risk Adviser connective with major localised problems connective principal Heritage at Risk Adviser connective principal Heritage at Risk Adv	OWNER TYPE:	Private	CONTACT:	
Declining  Contract:  Cow Castle, Exmoor, West Somerset  Scheduled Monument (No.1002955)  Scheduled Monument (No.1014280)  Scheduled	SITE NAME:	Post-medieval pottery kiln 360m NNE of th	e Castle, Dunstei	;West Somerset
Reincipal vulnerability:  Collapse  Cow Castle, Exmoor, West Somerset  Scheduled Monument (No.1002955)  STEINAME:  Cow Castle, Exmoor, West Somerset  Scheduled Monument (No.1002955)  SCRUB/Tree growth  TREND  Declining  CONTACT:  Private  Contact:  Contact:  Private  Contact:  Contact:  Private  Contact:	DESIGNATION:	Scheduled Monument (No.1020409)	CONDITION:	Generally satisfactory but with significant localised problems
COW Castle, Exmoor, West Somerset  DESIGNATION:  Scheduled Monument (No.1002955)  CONDITION:  Scrub/tree growth  TREND:  Declining  OWNERTTYPE:  Private  Long Chains Combe North: a stone setting I20m WNW of the sheepfold, Exmoor, West Somerset  DESIGNATION:  Scheduled Monument (No.1014280)  CONDITION:  Scheduled Monument (No.1014280)  CONDITION:  Scheduled Monument (No.1014280)  CONDITION:  CONTACT:  Principal Heritage at Risk Adviser  0117 975 0700  STEND:  Declining  OWNERTTYPE:  Local authority  TREND:  Declining  OWNERTTYPE:  Iron Age defended settlement above Sweetworthy (eastern of two), Luccombe, West Somerset  DESIGNATION:  Scheduled Monument (No.1008471)  CONDITION:  Generally unsatisfactory  with major localised problems  PRINCIPAL WILLIERABUTY:  Plant growth  TREND:  Declining  OWNERTTYPE:  Iron Age defended settlement above Sweetworthy (eastern of two), Luccombe, West Somerset  DESIGNATION:  Scheduled Monument (No.1008471)  CONTACT:  Private  Iron Age defended settlement above Sweetworthy (western of two), Luccombe, West Somerset  DESIGNATION:  STEND:  Declining  OWNERTTYPE:  Plant growth  TREND:  Declining  OWNERTYPE:  Private  ONDITION:  OWNERTYPE:  Private  OWNERTYPE:	PRINCIPAL VULNERABILITY:	Collapse	TREND:	-
Scheduled Monument (No.1002955)  CONDITION: Generally satisfactory but with significant localised problems with significant localised problems owner. The private Contact: Principal Heritage at Risk Adviser 0117 975 0700  SITE NAME: Long Chains Combe North: a stone setting 120m WNW of the sheepfold, Exmoor, West Somerset Designation: Scheduled Monument (No.1014280) CONDITION: Generally unsatisfactory with major localised problems owner. The principal Heritage at Risk Adviser 0117 975 0700  SITE NAME: Local authority Contact: Principal Heritage at Risk Adviser 0117 975 0700  SITE NAME: Iron Age defended settlement above Sweetworthy (eastern of two), Luccombe, West Somerset Designation: Scheduled Monument (No.1008471) Condition: Generally unsatisfactory with major localised problems PRINCIPAL VILLIERABILITY: Plant growth TRIEND: Declining OWNERTIFIE CONTACT: Principal Heritage at Risk Adviser 0117 975 0700  SITE NAME: Iron Age defended settlement above Sweetworthy (western of two), Luccombe, West Somerset Designation: Private Contact: Principal Heritage at Risk Adviser 0117 975 0700  SITE NAME: Iron Age defended settlement above Sweetworthy (western of two), Luccombe, West Somerset Designation: Scheduled Monument (No.1008472) CONDITION: Generally unsatisfactory with major localised problems Private Plant growth TREND: Declining Contact: Principal Heritage at Risk Adviser ONTACT: Principal Heritage at Risk Adviser	OWNER TYPE:	Local authority	CONTACT:	
Declining OWNERTYPE  Long Chains Combe North: a stone setting I20m WNW of the sheepfold, Exmoor, West Somerset DESIGNATION: Scheduled Monument (No.1014280)  STEINAME: Local authority  Vandalism  Declining OWNERTYPE:  Local authority  TREND: Designation:  Scheduled Monument (No.1014280)  STEINAME: Local authority  TREND: Declining OWNERTYPE:  Local authority  TREND: Declining OWNERTYPE:  Local authority  TREND: Declining  TREND: Declining OWNERTYPE:  Iron Age defended settlement above Sweetworthy (eastern of two), Luccombe, West Somerset  DESIGNATION: Scheduled Monument (No.1008471)  Scheduled Monument (No.1008471)  TREND: Declining  OWNERTYPE:  Principal Heritage at Risk Adviser  O117 975 0700  TREND: Declining  OWNERTYPE:  Principal Heritage at Risk Adviser  O117 975 0700  TREND: Declining  OWNERTYPE:  Principal Heritage at Risk Adviser  O117 975 0700  TREND: Declining  OWNERTYPE:  Principal Heritage at Risk Adviser  O117 975 0700  TREND: DEClining  OWNERTYPE:  Principal Heritage at Risk Adviser  O117 975 0700  TREND: DEClining  OWNERTYPE:  Principal Heritage at Risk Adviser  O117 975 0700  TREND: DEClining  OWNERTYPE:  Principal Heritage at Risk Adviser  O117 975 0700  TREND: DEClining  OWNERTYPE: Principal Heritage at Risk Adviser  ONTACT: Principal Heritage at Risk Adviser  ONTACT: Principal Heritage at Risk Adviser	SITE NAME:	Cow Castle, Exmoor, West Somerset		
Private  CONTACT: Principal Heritage at Risk Adviser 0117 975 0700  SITE NAME: Long Chains Combe North: a stone setting 120m WNW of the sheepfold, Exmoor, West Somerset Designation: Scheduled Monument (No.1014280) CONDITION: Generally unsatisfactory with major localised problems  PRINCIPAL VILLNERABILITY: Vandalism TREND: Declining  OWNERTYPE: Local authority CONTACT: Principal Heritage at Risk Adviser 0117 975 0700  SITE NAME: Iron Age defended settlement above Sweetworthy (eastern of two), Luccombe, West Somerset DESIGNATION: Scheduled Monument (No.1008471) CONDITION: Generally unsatisfactory with major localised problems  PRINCIPAL VILLNERABILITY: Plant growth TREND: Declining  OWNERTYPE: Private CONTACT: Principal Heritage at Risk Adviser 0117 975 0700  SITE NAME: Iron Age defended settlement above Sweetworthy (western of two), Luccombe, West Somerset DESIGNATION: CONDITION: Generally unsatisfactory with major localised problems  PENNCIPAL VILLNERABILITY: ORDITION: Generally unsatisfactory with major localised problems  PENNCIPAL VILLNERABILITY: Plant growth TREND: Declining  OWNERTYPE: Private CONTACT: Principal Heritage at Risk Adviser	DESIGNATION:	Scheduled Monument (No.1002955)	CONDITION:	Generally satisfactory but with significant localised problems
STEE NAME:  Long Chains Combe North: a stone setting I20m WNW of the sheepfold, Exmoor, West Somerset  DESIGNATION:  Scheduled Monument (No.1014280)  CONDITION:  Generally unsatisfactory with major localised problems  PRINCIPAL VULNERABILITY:  Vandalism  TREND:  Declining  OWNERTYPE:  Local authority  CONTACT:  Principal Heritage at Risk Adviser 0117 975 0700  STEE NAME:  Iron Age defended settlement above Sweetworthy (eastern of two), Luccombe, West Somerset  DESIGNATION:  Scheduled Monument (No.1008471)  CONDITION:  Generally unsatisfactory with major localised problems  PRINCIPAL VULNERABILITY:  Plant growth  TREND:  Declining  OWNERTYPE  Private  CONTACT:  Principal Heritage at Risk Adviser 0117 975 0700  STEE NAME:  Iron Age defended settlement above Sweetworthy (western of two), Luccombe, West Somerset  DESIGNATION:  STEE NAME:  Iron Age defended settlement above Sweetworthy (western of two), Luccombe, West Somerset  DESIGNATION:  STEE NAME:  Jenn Age defended settlement above Sweetworthy (western of two), Luccombe, West Somerset  DESIGNATION:  STEE NAME:  Jenn Age defended settlement above Sweetworthy (western of two), Luccombe, West Somerset  DESIGNATION:  STEENAME:  Jenn Age defended settlement above Sweetworthy (western of two), Luccombe, West Somerset  DESIGNATION:  STEENAME:  Jenn Age defended settlement above Sweetworthy (western of two), Luccombe, West Somerset  DESIGNATION:  STEENAME:  Jenn Age defended settlement above Sweetworthy (western of two), Luccombe, West Somerset  DESIGNATION:  STEENAME:  Jenn Age defended settlement above Sweetworthy (western of two), Luccombe, West Somerset  DESIGNATION:  STEENAME:  Jenn Age defended settlement above Sweetworthy (western of two), Luccombe, West Somerset  DESIGNATION:  STEENAME:  Jenn Age defended settlement above Sweetworthy (western of two), Luccombe, West Somerset  Jenn Age defended settlement above Sweetworthy (western of two), Luccombe, West Somerset  Jenn Age defended settlement above Sweetworthy (western of two), Luccombe, West Somerset  Jenn Ag	PRINCIPAL VULNERABILITY:	Scrub/tree growth	TREND:	9
DESIGNATION:  Scheduled Monument (No.1014280)  CONDITION:  Generally unsatisfactory with major localised problems  PRINCIPAL VULNERABILITY:  Vandalism  TREND:  Declining  OWNERTYPE:  Local authority  CONTACT:  Principal Heritage at Risk Adviser  0117 975 0700  SITE NAME:  Iron Age defended settlement above Sweetworthy (eastern of two), Luccombe, West Somerset  DESIGNATION:  Scheduled Monument (No.1008471)  CONDITION:  Generally unsatisfactory with major localised problems  PRINCIPAL VULNERABILITY:  Plant growth  TREND:  Declining  OWNERTYPE:  Private  CONTACT:  Principal Heritage at Risk Adviser  0117 975 0700  SITE NAME:  Iron Age defended settlement above Sweetworthy (western of two), Luccombe, West Somerset  DESIGNATION:  Scheduled Monument (No.1008472)  CONDITION:  Generally unsatisfactory with major localised problems  PRINCIPAL VULNERABILITY:  Plant growth  TREND:  Declining  OWNERTYPE:  Private  ONDITION:  Generally unsatisfactory with major localised problems  PRINCIPAL VULNERABILITY:  Plant growth  TREND:  Declining  OWNERTYPE:  Private  ONDITION:  Principal Heritage at Risk Adviser  ONDITION:  Principal Heritage at Risk Adviser	OWNER TYPE:	Private	CONTACT:	
With major localised problems PRINCIPAL VULNERABILITY: Vandalism  TREND: Declining OWNERTYPE: Local authority  CONTACT: Principal Heritage at Risk Adviser 0117 975 0700  SITE NAME: Iron Age defended settlement above Sweetworthy (eastern of two), Luccombe, West Somerset  DESIGNATION: Scheduled Monument (No.1008471)  CONDITION: Generally unsatisfactory with major localised problems  PRINCIPAL VULNERABILITY: Plant growth  TREND: Declining OWNER TYPE: Private  CONTACT: Principal Heritage at Risk Adviser 0117 975 0700  SITE NAME: Iron Age defended settlement above Sweetworthy (western of two), Luccombe, West Somerset  DESIGNATION: Scheduled Monument (No.1008472)  CONDITION: Generally unsatisfactory with major localised problems  PRINCIPAL VULNERABILITY: OF CONDITION: Generally unsatisfactory with major localised problems  PRINCIPAL VULNERABILITY: Plant growth  TREND: Declining OWNER TYPE: Private  Private  CONTACT: Principal Heritage at Risk Adviser	SITE NAME:	Long Chains Combe North: a stone setting	I20m WNW of t	ne sheepfold, Exmoor, West Somerset
Local authority  CONTACT: Principal Heritage at Risk Adviser 0117 975 0700  SITE NAME: Iron Age defended settlement above Sweetworthy (eastern of two), Luccombe, West Somerset  DESIGNATION: Scheduled Monument (No.1008471)  CONDITION: Generally unsatisfactory with major localised problems  PRINCIPAL VULNERABILITY: Plant growth  TREND: Declining  OWNERTYPE: Private  CONTACT: Principal Heritage at Risk Adviser 0117 975 0700  SITE NAME: Iron Age defended settlement above Sweetworthy (western of two), Luccombe, West Somerset  DESIGNATION: Scheduled Monument (No.1008472)  CONDITION: Generally unsatisfactory with major localised problems  PRINCIPAL VULNERABILITY: Plant growth  TREND: Declining  OWNERTYPE: Private  CONTACT: Principal Heritage at Risk Adviser	DESIGNATION:	Scheduled Monument (No.1014280)	CONDITION:	·
Iron Age defended settlement above Sweetworthy (eastern of two), Luccombe, West Somerset  DESIGNATION: Scheduled Monument (No.1008471) CONDITION: Generally unsatisfactory with major localised problems  PRINCIPAL VULNERABILITY: Plant growth TREND: Declining  OWNER TYPE: Private CONTACT: Principal Heritage at Risk Adviser  0117 975 0700  Iron Age defended settlement above Sweetworthy (western of two), Luccombe, West Somerset  DESIGNATION: Scheduled Monument (No.1008472) CONDITION: Generally unsatisfactory with major localised problems  PRINCIPAL VULNERABILITY: Plant growth TREND: Declining  OWNER TYPE: Private CONTACT: Principal Heritage at Risk Adviser	PRINCIPAL VULNERABILITY:	Vandalism	TREND:	Declining
DESIGNATION:  Scheduled Monument (No.1008471)  CONDITION:  Generally unsatisfactory with major localised problems  PRINCIPAL VULNERABILITY:  Plant growth  TREND:  Declining  CONTACT:  Principal Heritage at Risk Adviser  0117 975 0700  SITE NAME:  Iron Age defended settlement above Sweetworthy (western of two), Luccombe, West Somerset  DESIGNATION:  Scheduled Monument (No.1008472)  CONDITION:  Generally unsatisfactory with major localised problems  PRINCIPAL VULNERABILITY:  Plant growth  TREND:  Declining  OWNER TYPE:  Private  CONTACT:  Principal Heritage at Risk Adviser	OWNER TYPE:	Local authority	CONTACT:	
with major localised problems  PRINCIPAL VULNERABILITY: Plant growth TREND: Declining  OWNERTYPE: Private CONTACT: Principal Heritage at Risk Adviser  0117 975 0700  SITE NAME: Iron Age defended settlement above Sweetworthy (western of two), Luccombe, West Somerset  DESIGNATION: Scheduled Monument (No.1008472) CONDITION: Generally unsatisfactory  with major localised problems  PRINCIPAL VULNERABILITY: Plant growth TREND: Declining  OWNER TYPE: Private CONTACT: Principal Heritage at Risk Adviser	SITE NAME:	Iron Age defended settlement above Sweetv	vorthy (eastern o	f two), Luccombe, West Somerset
OWNERTYPE: Private CONTACT: Principal Heritage at Risk Adviser 0117 975 0700  SITE NAME: Iron Age defended settlement above Sweetworthy (western of two), Luccombe, West Somerset  DESIGNATION: Scheduled Monument (No.1008472) CONDITION: Generally unsatisfactory with major localised problems  PRINCIPAL VULNERABILITY: Plant growth TREND: Declining  OWNER TYPE: Private CONTACT: Principal Heritage at Risk Adviser	DESIGNATION:	Scheduled Monument (No.1008471)	CONDITION:	· · · · · · · · · · · · · · · · · · ·
Iron Age defended settlement above Sweetworthy (western of two), Luccombe, West Somerset  DESIGNATION: Scheduled Monument (No.1008472) CONDITION: Generally unsatisfactory with major localised problems  PRINCIPAL VULNERABILITY: Plant growth TREND: Declining  OWNER TYPE: Private CONTACT: Principal Heritage at Risk Adviser	PRINCIPAL VULNERABILITY:	Plant growth	TREND:	
DESIGNATION:  Scheduled Monument (No.1008472)  CONDITION:  Generally unsatisfactory with major localised problems  PRINCIPAL VULNERABILITY:  Plant growth  TREND:  Declining  OWNER TYPE:  Private  CONTACT:  Principal Heritage at Risk Adviser	OWNER TYPE:	Private	CONTACT:	
with major localised problems  PRINCIPAL VULNERABILITY: Plant growth TREND: Declining  OWNER TYPE: CONTACT: Principal Heritage at Risk Adviser	SITE NAME:	Iron Age defended settlement above Sweetv	vorthy (western	of two), Luccombe, West Somerset
PRINCIPAL VULNERABILITY: Plant growth TREND: Declining owner type: Private contact: Principal Heritage at Risk Adviser	DESIGNATION:	Scheduled Monument (No.1008472)	CONDITION:	
OWNERTYPE: Private contact: Principal Heritage at Risk Adviser	PRINCIPAL VULNERABILITY:	Plant growth	TREND:	
	OWNER TYPE:	Private	CONTACT:	_

- A Immediate risk of further rapid deterioration or loss of fabric; no solution agreed.

  B Immediate risk of further rapid deterioration or loss of fabric; solution agreed but not yet implemented.
- C Slow decay; no solution agreed.
- D Slow decay; solution agreed but not yet implemented.
- E Under repair or in fair to good repair, but no user identified; or under threat of vacancy with no obvious new user (applicable only to buildings capable of beneficial use).
- F Repair scheme in progress and (where applicable) end use or user identified; functionally redundant buildings with new use agreed but not yet implemented.


SITE NAME:	Sweetworthy deserted medieval settlement	t, Luccombe, West	Somerset
DESIGNATION:	Scheduled Monument (No.1008469)	CONDITION:	Generally unsatisfactory with major localised problems
PRINCIPAL VULNERABILITY:	Plant growth	TREND:	Declining
OWNER TYPE:	Private	CONTACT:	Principal Heritage at Risk Adviser 0117 975 0700
SITE NAME:	Berry Castle, Iron Age enclosure in Berry C	Castle Wood, Porl	ock,West Somerset
DESIGNATION:	Scheduled Monument (No.1006204)	CONDITION:	Generally unsatisfactory with major localised problems
PRINCIPAL VULNERABILITY:	Scrub/tree growth	TREND:	Declining
OWNER TYPE:	Local authority	CONTACT:	Principal Heritage at Risk Adviser 0117 975 0700
SITE NAME:	Stone circle, Porlock Common, Porlock, We	est Somerset	
DESIGNATION:	Scheduled Monument (No.1006189)	CONDITION:	Generally satisfactory but with significant localised problems
PRINCIPAL VULNERABILITY:	Other	TREND:	Declining
OWNER TYPE:	Private	CONTACT:	Principal Heritage at Risk Adviser 0117 975 0700
SITE NAME:	Allerford New Bridge, Selworthy, West Som	nerset	
DESIGNATION:	Scheduled Monument (No.1006197)	CONDITION:	Generally satisfactory but with significant localised problems
PRINCIPAL VULNERABILITY:	Moderate vehicle damage/erosion	TREND:	Declining
OWNER TYPE:	Local authority	CONTACT:	Principal Heritage at Risk Adviser 0117 975 0700
SITE NAME:	Allerford packhorse bridge, immediately no	orth of Cross Lane	e Farm, Selworthy, West Somerset
DESIGNATION:	Scheduled Monument (No.1020776)	CONDITION:	Generally satisfactory but with significant localised problems
PRINCIPAL VULNERABILITY:	Other	TREND:	Declining
OWNER TYPE:	Private	CONTACT:	Principal Heritage at Risk Adviser 0117 975 0700
SITE NAME:	Bury Castle, an Iron Age defended settleme	ent, Selworthy, We	st Somerset
DESIGNATION:	Scheduled Monument (No.1008808)	CONDITION:	Generally unsatisfactory with major localised problems
PRINCIPAL VULNERABILITY:	Scrub/tree growth	TREND:	Declining
OWNER TYPE:	Private	CONTACT:	Principal Heritage at Risk Adviser 0117 975 0700
SITE NAME:	Staddon Hill camp, Winsford, West Somerse	et	
DESIGNATION:	Scheduled Monument (No.1021359)	CONDITION:	Generally satisfactory but with minor localised problems
	Plant growth	TREND:	Stable
PRINCIPAL VULNERABILITY:	Tant growth	TREND:	Principal Heritage at Risk Adviser

- A Immediate risk of further rapid deterioration or loss of fabric; no solution agreed.

  B Immediate risk of further rapid deterioration or loss of fabric; solution agreed but not yet implemented.
- C Slow decay; no solution agreed.
- D Slow decay; solution agreed but not yet implemented.
- E Under repair or in fair to good repair, but no user identified; or under threat of vacancy with no obvious new user (applicable only to buildings capable of beneficial use).
- F Repair scheme in progress and (where applicable) end use or user identified; functionally redundant buildings with new use agreed but not yet implemented.

SITE NAME:	Brightworthy Barrows on Withypool Common, Withypool and Hawkridge, West Somerset			
DESIGNATION:	Scheduled Monument (No.1021264)	CONDITION:	Generally unsatisfactory with major localised problems	
PRINCIPAL VULNERABILITY:	Extensive visitor erosion	TREND:	Declining	
OWNER TYPE:	Private	CONTACT:	Principal Heritage at Risk Adviser 0117 975 0700	

#### **MENDIP**



Kilmersdon Lodges, SITE NAME: Kilmersdon

DESIGNATION: Listed Building Grade II\*, RPG II\* Very bad CONDITION: OCCUPANCY: Vacant A (A) PRIORITY: OWNERTYPE: Private

Pair of lodges, gate piers and gates, associated with Ammerdown House, 1788-94, and situated on the edge of late CI8 to early CI9 park. The lodges were ruinous when listed in the 1960s and their potential for reuse is limited by their size. A feasibility study has been undertaken but the scale of the project indicated was prohibitive. Discussions have commenced with estate owners but no solution yet agreed.

Contact: Principal Heritage at Risk Adviser 0117 975 0700



Former Anglo-Bavarian Brewery, SITE NAME: Commercial Road, Shepton Mallet DESIGNATION: Listed Building Grade II\*

Poor CONDITION: Part occupied OCCUPANCY: PRIORITY: A(A)OWNER TYPE: Company

Brewery, now warehouses, built 1864. Whilst partly occupied at ground floor level, most of the building has been vacant for many years. A feasibility study has been undertaken which has identified a substantial conservation deficit. A partial collapse has now been repaired.

Contact: Principal Heritage at Risk Adviser 0117 975 0700



Outbuilding about 30 metres SITE NAME: west of Higher Southtown Farm, Southtown Lane, West Pennard DESIGNATION: Listed Building Grade II\*

CONDITION: Poor Vacant OCCUPANCY: PRIORITY: C(C)

Early CI7 timber-framed brewhouse, later cottage, now part calf shed/hay store. In poor condition due to lack of maintenance and beneficial use for many years. English Heritage is in discussion with the owner and SPAB regarding possible partnership repair scheme. Emergency clearance and stabilisation works to the building have recently been undertaken by Mendip Council.

Principal Heritage at Risk Adviser 0117 975 0700

SITE NAME:	Round barr	rows south west of Cleeve's Plantatic	on, Chewton Mendip
	OWNER TYPE:	Private	Contact: Principal H

DESIGNATION:	Scheduled Monument (No.1003027)	CONDITION:	Generally satisfactory
			but with significant localised problems
PRINCIPAL VULNERABILITY:	Forestry	TREND:	Unknown
OWNER TYPE:	Private	CONTACT:	Principal Heritage at Risk Adviser
			0117 975 0700

SITE NAME:	Bowl barrow 300m north east of Whitnell Corner, Emborough
------------	---

DESIGNATION:	Scheduled Monument (No.1011670)	CONDITION:	Extensive significant problems
PRINCIPAL VULNERABILITY:	Arable ploughing	TREND:	Declining
OWNER TYPE:	Private	CONTACT:	Principal Heritage at Risk Adviser
			0117 975 0700

SITE NAME:	Drying house at The Coach House, Willow Vale, Frome		
DESIGNATION:	Scheduled Monument (No.1016955)	CONDITION:	Extensive significant problems
PRINCIPAL VULNERABILITY:	Deterioration - in need of management	TREND:	Declining
OWNER TYPE:	Private	CONTACT:	Principal Heritage at Risk Adviser
			0117 975 0700

#### PRIORITY (FOR BUILDINGS)

- Immediate risk of further rapid deterioration or loss of fabric; no solution agreed.
- Immediate risk of further rapid deterioration or loss of fabric; solution agreed but not yet implemented.
- C Slow decay; no solution agreed.
- D Slow decay; solution agreed but not yet implemented.
- Under repair or in fair to good repair, but no user identified; or under threat of vacancy with no obvious new user (applicable only to buildings capable of beneficial use).
- Repair scheme in progress Repair scheme in progress and (where applicable) end use or user identified; functionally redundant buildings with new use agreed but not yet implemented.

#### NOTE: 2011 priority categories are given in brackets.

## **ABBREVIATIONS** CA LB LPA NP RPG SM Conservation Area

Conservation Area Listed Building Local Planning Authority National Park Registered Park and Garden Scheduled Monument Unitary Authority World Heritage Site

SITE NAME:	Glastonbury lake village, Godney		
DESIGNATION:	Scheduled Monument (No.1006156)	CONDITION:	Generally satisfactory
			but with significant localised problems
PRINCIPAL VULNERABILITY:	Drainage/dewatering	TREND:	Declining
OWNER TYPE:	Private	CONTACT:	Principal Heritage at Risk Adviser 0117 975 0700
SITE NAME:	Vobster Breach colliery, 890m ENE of Twee	ed Farm, Leigh-on-	Mendip
DESIGNATION:	Scheduled Monument (No.1014867)	CONDITION:	Generally unsatisfactory with major localised problems
PRINCIPAL VULNERABILITY:	Plant growth	TREND:	Declining
OWNER TYPE:	Private	CONTACT:	Principal Heritage at Risk Adviser 0117 975 0700
SITE NAME:	Lake villages north west of Oxenpill, Meare	2	
DESIGNATION:	Scheduled Monument (No.1006160)	CONDITION:	Extensive significant problems
PRINCIPAL VULNERABILITY:	Drainage/dewatering	TREND:	Declining
OWNER TYPE:	Private	CONTACT:	Principal Heritage at Risk Adviser 0117 975 0700
SITE NAME:	Section of the Abbot's Way trackway, 500m	WSW of Honeyg	ar Farm, Meare
DESIGNATION:	Scheduled Monument (No.1014432)	CONDITION:	Extensive significant problems
PRINCIPAL VULNERABILITY:	Drainage/dewatering	TREND:	Declining
OWNER TYPE:	Local authority	CONTACT:	Principal Heritage at Risk Adviser 0117 975 0700
OWNER TYPE: SITE NAME:	Local authority  Sections of the Sweet Track and Post Track		0117 975 0700
			0117 975 0700
SITE NAME: DESIGNATION:	Sections of the Sweet Track and Post Track	, 240m south west	0117 975 0700 c of Sunnyside Farm, Meare
SITE NAME:	Sections of the Sweet Track and Post Track Scheduled Monument (No.1014440)	c, 240m south west	0117 975 0700  t of Sunnyside Farm, Meare  Unknown
SITE NAME:  DESIGNATION:  PRINCIPAL VULNERABILITY:	Sections of the Sweet Track and Post Track Scheduled Monument (No.1014440) Drainage/dewatering	condition:  TREND:  CONTACT:	0117 975 0700  t of Sunnyside Farm, Meare  Unknown  Unknown  Principal Heritage at Risk Adviser  0117 975 0700
SITE NAME:  DESIGNATION:  PRINCIPAL VULNERABILITY:  OWNER TYPE:	Sections of the Sweet Track and Post Track Scheduled Monument (No.1014440) Drainage/dewatering Private	condition:  TREND:  CONTACT:	0117 975 0700  t of Sunnyside Farm, Meare  Unknown  Unknown  Principal Heritage at Risk Adviser  0117 975 0700
SITE NAME:  DESIGNATION:  PRINCIPAL VULNERABILITY:  OWNER TYPE:  SITE NAME:  DESIGNATION:	Sections of the Sweet Track and Post Track Scheduled Monument (No.1014440) Drainage/dewatering Private  Sections of the Sweet Track and Post Track	condition: TREND: CONTACT:	0117 975 0700  t of Sunnyside Farm, Meare  Unknown Unknown Principal Heritage at Risk Adviser 0117 975 0700  tion House, Meare Unknown Unknown
SITE NAME:  DESIGNATION:  PRINCIPAL VULNERABILITY:  OWNER TYPE:  SITE NAME:	Sections of the Sweet Track and Post Track Scheduled Monument (No.1014440) Drainage/dewatering Private  Sections of the Sweet Track and Post Track Scheduled Monument (No.1014831)	CONDITION: TREND: CONTACT:  CONDITION: CONDITION:	0117 975 0700  t of Sunnyside Farm, Meare  Unknown Unknown Principal Heritage at Risk Adviser 0117 975 0700  tion House, Meare Unknown
SITE NAME:  DESIGNATION:  PRINCIPAL VULNERABILITY:  OWNER TYPE:  SITE NAME:  DESIGNATION:  PRINCIPAL VULNERABILITY:	Sections of the Sweet Track and Post Track Scheduled Monument (No.1014440) Drainage/dewatering Private  Sections of the Sweet Track and Post Track Scheduled Monument (No.1014831) Drainage/dewatering	CONDITION: TREND: CONTACT:  CONDITION: TREND: CONDITION: TREND: CONTACT:	0117 975 0700  t of Sunnyside Farm, Meare  Unknown Unknown Principal Heritage at Risk Adviser 0117 975 0700  tion House, Meare Unknown Unknown Principal Heritage at Risk Adviser
SITE NAME:  DESIGNATION:  PRINCIPAL VULNERABILITY:  OWNER TYPE:  SITE NAME:  DESIGNATION:  PRINCIPAL VULNERABILITY:  OWNER TYPE:	Sections of the Sweet Track and Post Track Scheduled Monument (No.1014440) Drainage/dewatering Private  Sections of the Sweet Track and Post Track Scheduled Monument (No.1014831) Drainage/dewatering Private	CONDITION: TREND: CONTACT:  CONDITION: TREND: CONDITION: TREND: CONTACT:	0117 975 0700  t of Sunnyside Farm, Meare  Unknown Unknown Principal Heritage at Risk Adviser 0117 975 0700  tion House, Meare Unknown Unknown Principal Heritage at Risk Adviser
SITE NAME:  DESIGNATION:  PRINCIPAL VULNERABILITY:  OWNER TYPE:  SITE NAME:  DESIGNATION:  OWNER TYPE:  SITE NAME:  DESIGNATION:  DESIGNATION:	Sections of the Sweet Track and Post Track Scheduled Monument (No.1014440) Drainage/dewatering Private  Sections of the Sweet Track and Post Track Scheduled Monument (No.1014831) Drainage/dewatering Private  Timber trackway site, 700m west of Honey	CONDITION: TREND: CONTACT:  CONDITION: TREND: CONTACT:  CONTACT:  CONTACT:	O117 975 0700  t of Sunnyside Farm, Meare  Unknown Unknown Principal Heritage at Risk Adviser 0117 975 0700  tion House, Meare  Unknown Unknown Principal Heritage at Risk Adviser 0117 975 0700  Unknown Unknown Unknown
SITE NAME:  DESIGNATION:  PRINCIPAL VULNERABILITY:  OWNER TYPE:  SITE NAME:  DESIGNATION:  PRINCIPAL VULNERABILITY:  OWNER TYPE:	Sections of the Sweet Track and Post Track Scheduled Monument (No.1014440) Drainage/dewatering Private  Sections of the Sweet Track and Post Track Scheduled Monument (No.1014831) Drainage/dewatering Private  Timber trackway site, 700m west of Honey Scheduled Monument (No.1014434)	CONDITION: TREND: CONTACT:  CONTACT:  CONDITION: TREND: CONTACT:  CONDITION: TREND: CONTACT:	O117 975 0700  t of Sunnyside Farm, Meare  Unknown Unknown Principal Heritage at Risk Adviser 0117 975 0700  tion House, Meare  Unknown Unknown Principal Heritage at Risk Adviser 0117 975 0700  Unknown
SITE NAME:  DESIGNATION:  PRINCIPAL VULNERABILITY:  OWNER TYPE:  SITE NAME:  DESIGNATION:  PRINCIPAL VULNERABILITY:  OWNER TYPE:  SITE NAME:  DESIGNATION:  PRINCIPAL VULNERABILITY:	Sections of the Sweet Track and Post Track Scheduled Monument (No.1014440) Drainage/dewatering Private  Sections of the Sweet Track and Post Track Scheduled Monument (No.1014831) Drainage/dewatering Private  Timber trackway site, 700m west of Honey Scheduled Monument (No.1014434) Drainage/dewatering	condition: TREND: CONTACT:	of Sunnyside Farm, Meare Unknown Unknown Principal Heritage at Risk Adviser 0117 975 0700  cion House, Meare Unknown Unknown Principal Heritage at Risk Adviser 0117 975 0700  Unknown Principal Heritage at Risk Adviser 0117 975 0700
SITE NAME:  DESIGNATION: PRINCIPAL VULNERABILITY:  OWNER TYPE:  SITE NAME:  DESIGNATION: PRINCIPAL VULNERABILITY:  OWNER TYPE:  SITE NAME:  DESIGNATION: PRINCIPAL VULNERABILITY:  OWNER TYPE:	Sections of the Sweet Track and Post Track Scheduled Monument (No.1014440) Drainage/dewatering Private  Sections of the Sweet Track and Post Track Scheduled Monument (No.1014831) Drainage/dewatering Private  Timber trackway site, 700m west of Honey Scheduled Monument (No.1014434) Drainage/dewatering Private	condition: TREND: CONTACT:	of Sunnyside Farm, Meare Unknown Unknown Principal Heritage at Risk Adviser 0117 975 0700  cion House, Meare Unknown Unknown Principal Heritage at Risk Adviser 0117 975 0700  Unknown Principal Heritage at Risk Adviser 0117 975 0700  east of Wadbury, Mells Generally satisfactory
SITE NAME:  DESIGNATION: PRINCIPAL VULNERABILITY:  OWNER TYPE:  SITE NAME:  DESIGNATION: PRINCIPAL VULNERABILITY:  OWNER TYPE:  SITE NAME:  DESIGNATION: PRINCIPAL VULNERABILITY:  OWNER TYPE:	Sections of the Sweet Track and Post Track Scheduled Monument (No.1014440) Drainage/dewatering Private  Sections of the Sweet Track and Post Track Scheduled Monument (No.1014831) Drainage/dewatering Private  Timber trackway site, 700m west of Honey Scheduled Monument (No.1014434) Drainage/dewatering Private  Fussell's Lower Works: an iron edge tool westerned.	CONDITION: TREND: CONTACT:  CONTACT:	of Sunnyside Farm, Meare Unknown Unknown Principal Heritage at Risk Adviser 0117 975 0700  cion House, Meare Unknown Unknown Principal Heritage at Risk Adviser 0117 975 0700  Unknown Principal Heritage at Risk Adviser 0117 975 0700  east of Wadbury, Mells

- A Immediate risk of further rapid deterioration or loss of fabric; no solution agreed.

  B Immediate risk of further rapid deterioration or loss of fabric; solution agreed but not yet implemented.
- C Slow decay; no solution agreed.
- D Slow decay; solution agreed but not yet implemented.
- E Under repair or in fair to good repair, but no user identified; or under threat of vacancy with no obvious new user (applicable only to buildings capable of beneficial use).
- F Repair scheme in progress and (where applicable) end use or user identified; functionally redundant buildings with new use agreed but not yet implemented.

#### ABBREVIATIONS

SITE NAME:	Whatley Combe Roman villa, Nunney		
DESIGNATION:	Scheduled Monument (No.1006188)	CONDITION:	Extensive significant problems
PRINCIPAL VULNERABILITY:	Arable ploughing	TREND:	Declining
OWNER TYPE:	Private	CONTACT:	Principal Heritage at Risk Adviser
			0117 975 0700
SITE NAME:	Bowl barrow 180m south west of Yoxter Fa	arm, Priddy	
DESIGNATION:	Scheduled Monument (No.1011532)	CONDITION:	Generally satisfactory
	,		but with significant localised problems
PRINCIPAL VULNERABILITY:	Arable ploughing	TREND:	Stable
OWNER TYPE:	Private	CONTACT:	Principal Heritage at Risk Adviser 0117 975 0700
SITE NAME:	Bowl barrow 250m north east of King Dov	wn Farm, Priddy	
DESIGNATION:	Scheduled Monument (No.1011530)	CONDITION:	Generally satisfactory
DDINIGIDAL VALVA (ED A DI) TE	Amble clipping	TD51/5	but with significant localised problems
PRINCIPAL VULNERABILITY:	Arable clipping Private	TREND:	Declining Principal Heritage at Risk Adviser
OWNER TYPE:	Mivale	CONTACT:	0117 975 0700
CITE NIAME	Roud barrow 240m ages of Torrollador To	ırm Driddy	
SITE NAME:	Bowl barrow 260m east of Templedown Fa	·	
DESIGNATION:	Scheduled Monument (No.1011534)	CONDITION:	Generally satisfactory but with significant localised problems
PRINCIPAL VULNERABILITY:	Arable ploughing	TREND:	Stable
OWNER TYPE:	Private Prodering	CONTACT:	Principal Heritage at Risk Adviser
SVINDATTE.	Tivace	CONTROL.	0117 975 0700
SITE NAME:	Bowl barrow 300m south west of Moor Vio	ew, Priddy	
DESIGNATION:	Scheduled Monument (No.1009773)	CONDITION:	Extensive significant problems
PRINCIPAL VULNERABILITY:	Extensive animal burrowing	TREND:	Declining
OWNER TYPE:	Private	CONTACT:	Principal Heritage at Risk Adviser
			0117 975 0700
SITE NAME:	Bowl barrow 70m north east of King Dow	n Farm, Priddy	
DESIGNATION:	Scheduled Monument (No.1011531)	CONDITION:	Extensive significant problems
PRINCIPAL VULNERABILITY:	Arable ploughing	TREND:	Declining
OWNER TYPE:	Private	CONTACT:	Principal Heritage at Risk Adviser
			0117 975 0700
SITE NAME:	Bowl barrow 800m south of Townsend Far	m, Priddy	
DESIGNATION:	Scheduled Monument (No.1009740)	CONDITION:	Generally satisfactory
			but with significant localised problems
PRINCIPAL VULNERABILITY:	Extensive animal burrowing	TREND:	Declining
OWNER TYPE:	Private	CONTACT:	Principal Heritage at Risk Adviser 0117 975 0700
		510	
SITE NAME:	Linear barrow cemetery comprising six bo		·
DESIGNATION:	Scheduled Monument (No.1009744)	CONDITION:	Generally unsatisfactory with major localised problems
PRINCIPAL VULNERABILITY:	Extensive stock erosion	TREND:	Declining
OWNER TYPE:	Private	CONTACT:	Principal Heritage at Risk Adviser
			0117 975 0700

- PRIORITY (FOR BUILDINGS)

  A Immediate risk of further rapid deterioration or loss of fabric; no solution agreed.

  B Immediate risk of further rapid deterioration or loss of fabric; solution agreed but not yet implemented.
- C Slow decay; no solution agreed.
- D Slow decay; solution agreed but not yet implemented.
- E Under repair or in fair to good repair, but no user identified; or under threat of vacancy with no obvious new user (applicable only to buildings capable of beneficial use).
- F Repair scheme in progress and (where applicable) end use or user identified; functionally redundant buildings with new use agreed but not yet implemented.

### NOTE: 2011 priority categories are given in brackets.

CA LB LPA NP RPG SM UA WHS

ATIONS
Conservation Area
Listed Building
Local Planning Authority
National Park
Registered Park and Garden
Scheduled Monument
Unitary Authority
World Heritage Site

round barrow cemetery on Black Down, Priddy		
Scheduled Monument (No.1020995)	CONDITION:	Generally satisfactory but with significant localised problems
Extensive visitor erosion	TREND:	Declining
Private		Principal Heritage at Risk Adviser
		0117 975 0700
	•	a group of round barrows
Scheduled Monument (No.1008784)	CONDITION:	Extensive significant problems
Arable ploughing	TREND:	Declining
Private	CONTACT:	Principal Heritage at Risk Adviser 0117 975 0700
Romano-British settlement on Stoke Moor, Ro	lney Stoke	
Scheduled Monument (No.1011125)	CONIDITION	Generally unsatisfactory
Scheduled Floriditient (140.1011123)	CONDITION:	Generally unsatisfactory with major localised problems
Amble plauding		,
		Declining
rrivale	CONTACT:	Principal Heritage at Risk Adviser 0117 975 0700
Hillfort on Roddenbury Hill, Selwood		
Scheduled Monument (No.1008804)	CONDITION:	Generally satisfactory
		but with significant localised problems
Other	TREND:	Declining
Private	CONTACT:	Principal Heritage at Risk Adviser 0117 975 0700
Group of round barrows 750m north west of	vy Cottage, St	: Cuthbert Out
·	,	
		Extensive significant problems
		Declining
Private	CONTACT:	Principal Heritage at Risk Adviser 0117 975 0700
Marston Moat, Trudoxhill		
Scheduled Monument (No.1016302)	CONDITION:	Generally unsatisfactory
(		with major localised problems
,	TREND:	·
Moderate animal burrowing  Private	TREND:	with major localised problems  Declining
Moderate animal burrowing		with major localised problems
Moderate animal burrowing	contact:  Landscape	with major localised problems Declining Principal Heritage at Risk Adviser 0117 975 0700  of lakes, gardens and parkland surrounding
Moderate animal burrowing Private  SITE NAME: Babington House, Kilmersdon/Mells	CONTACT:  Landscape Regency vil	with major localised problems Declining Principal Heritage at Risk Adviser 0117 975 0700  of lakes, gardens and parkland surrounding la. Much recent development in association with
Moderate animal burrowing Private  SITE NAME: Babington House, Kilmersdon/Mells DESIGNATION: Registered Park and Garden Grade II	Landscape Regency vil use of mair	with major localised problems  Declining Principal Heritage at Risk Adviser 0117 975 0700  of lakes, gardens and parkland surrounding la. Much recent development in association with house as club-hotel. New build and ancillary
Moderate animal burrowing Private  SITE NAME: Babington House, Kilmersdon/Mells  DESIGNATION: Registered Park and Garden Grade II also 7 LBs	Landscape Regency vil use of mair developme	with major localised problems  Declining Principal Heritage at Risk Adviser 0117 975 0700  of lakes, gardens and parkland surrounding la. Much recent development in association with house as club-hotel. New build and ancillary nt including car park and conversion of kitchen
Moderate animal burrowing Private  SITE NAME: Babington House, Kilmersdon/Mells  DESIGNATION: Registered Park and Garden Grade II also 7 LBs  CONDITION: Generally satisfactory but with significant localised problem	Landscape Regency vil use of mair developme garden ran	with major localised problems  Declining  Principal Heritage at Risk Adviser  0117 975 0700  of lakes, gardens and parkland surrounding la. Much recent development in association with house as club-hotel. New build and ancillary nt including car park and conversion of kitcher ges. However, there are some encouraging sign
Moderate animal burrowing Private  SITE NAME: Babington House, Kilmersdon/Mells  DESIGNATION: Registered Park and Garden Grade II also 7 LBs  CONDITION: Generally satisfactory but with significant localised problem VULNERABILITY: Medium	Landscape Regency vil use of mair developme garden ran	with major localised problems  Declining  Principal Heritage at Risk Adviser  0117 975 0700  of lakes, gardens and parkland surrounding la. Much recent development in association with house as club-hotel. New build and ancillary nt including car park and conversion of kitchen ges. However, there are some encouraging sign
Moderate animal burrowing Private  SITE NAME: Babington House, Kilmersdon/Mells  DESIGNATION: Registered Park and Garden Grade II also 7 LBs  CONDITION: Generally satisfactory but with significant localised problem	Landscape Regency vil use of mair developme garden rang e.g. cultivati	with major localised problems Declining Principal Heritage at Risk Adviser 0117 975 0700  of lakes, gardens and parkland surrounding la. Much recent development in association with
	round barrow cemetery on Black Down, Priddy Scheduled Monument (No.1020995)  Extensive visitor erosion Private  Bowl barrow 900m south west of Bristol Plain south and south west of Bristol Plain Farm, Roc Scheduled Monument (No.1008784) Arable ploughing Private  Romano-British settlement on Stoke Moor, Roc Scheduled Monument (No.1011125)  Arable ploughing Private  Hillfort on Roddenbury Hill, Selwood Scheduled Monument (No.1008804)  Other Private  Group of round barrows 750m north west of I Scheduled Monument (No.1020494) Arable ploughing Private	Extensive visitor erosion Private  Bowl barrow 900m south west of Bristol Plain Farm: part of south and south west of Bristol Plain Farm, Rodney Stoke Scheduled Monument (No.1008784) Arable ploughing Private  Contact:  Romano-British settlement on Stoke Moor, Rodney Stoke Scheduled Monument (No.1011125)  Arable ploughing Private  Contact:  Hillfort on Roddenbury Hill, Selwood  Scheduled Monument (No.1008804)  Other Private  Contact:  Group of round barrows 750m north west of lvy Cottage, Stophylate  Scheduled Monument (No.1020494) Arable ploughing Private  Contact:  Marston Moat, Trudoxhill

- A Immediate risk of further rapid deterioration or loss of fabric; no solution agreed.

  B Immediate risk of further rapid deterioration or loss of fabric; solution agreed but not yet implemented.
- C Slow decay; no solution agreed.
- D Slow decay; solution agreed but not yet implemented.
- E Under repair or in fair to good repair, but no user identified; or under threat of vacancy with no obvious new user (applicable only to buildings capable of beneficial use).
- F Repair scheme in progress and (where applicable) end use or user identified; functionally redundant buildings with new use agreed but not yet implemented.

#### **SEDGEMOOR**



SITE NAME: Castle House,
Queen Street,

Bridgwater

DESIGNATION: Listed Building Grade II\*, CA

CONDITION: Very bad OCCUPANCY: Vacant

A(A)

OWNERTYPE: Trust

PRIORITY

House in early Tudor Revival style, built for William Ackerman in 1851. The building is in a precarious condition. Owned by SAVE Building Preservation Trust. English Heritage has grant-aided scaffolding and project development work. Repairs to roof of rear range are being undertaken with English Heritage grant. SAVE are pursuing a long term future for the building with a local trust.

Contact: Principal Heritage at Risk Adviser 0117 975 0700

A former pumping station (early CI9) now preserved by

the Westonzoyland Engine Trust. The first pumping station

to be built to lift floodwater from the Somerset Levels and moors, and the only one to survive with the steam engine

still working and the buildings intact. Much work has been

done but the buildings are still in need of repair.

SITE NAME: Westonzoyland Pumping Station, Westonzoyland

DESIGNATION: Listed Building Grade II\*
CONDITION: Poor

occupancy: N/A priority: C (C)

SITE NAME:

OWNERTYPE: Trust Contact: Principal Heritage at Risk Adviser 0117 975 0700

Church of St Congar, Church Lane,

Badgworth

DESIGNATION: Listed Place of Worship Grade II

CONDITION: POC

PRIORITY: B (New entry)

OWNERTYPE: Religious organisation

The nave and north aisle are mostly C14. Tower dates from the C15. The north aisle is of interest for its good proportions and also the attractive C17/18 thrown lime render external finish to the north elevation. The walls are constructed of lias coursed rubble with dressings of limestone. The surface of the exposed walling in all areas of the church is eroded and spalled but no area more so than the tower which requires urgent attention to prevent further deterioration. A Repair

2011 for repairs.

Contact: Principal Heritage at Risk Adviser 0117 975 0700

The church was mostly built in the late CI4 and early

Grant for Places of Worship was successfully applied for in

SITE NAME: Church of St Mary,
Fore Street,
North Petherton

DESIGNATION: Listed Place of Worship Grade I

condition: Very bad PRIORITY: B (New entry)

OWNER TYPE: Religious organisation

CI5 including the tower, in Perpendicular style. The tower is acknowledged to be one of the finest in the country. Inside the tower at the height of the nave is a fine fan vault, unusual for a village church. The north aisle parapet is leaning at mid point and needs to be taken down and rebuilt. Roofs to the south aisle are in very poor condition allowing rainwater to enter the church and jeopardise timber structure and finishes. The church successfully applied for a Repair Grant for Places of Worship for works to the roof in 2011.



SITE NAME: Church of St Michael,

North Lane, Othery

DESIGNATION: Listed Place of Worship Grade I

condition: Very bad PRIORITY: B (New entry)

OWNERTYPE: Religious organisation

Church is C13 with C14, C15 and C16 phases but it was much restored in 1846-47. However, high quality of medieval work remains, especially the tower. High level stonework on the tower, including the carved statues is at risk and requires stabilising and conserving. A grant was offered in 2011 towards the repair of the tower.

Contact: Principal Heritage at Risk Adviser 0117 975 0700

#### SITE NAME:

#### Bronze Age and Iron Age trackways 600m north east of Northbrook Farm, Ashcott

DESIGNATION:	Scheduled Monument (No.1014444)	CONDITION:	Extensive significant problems
PRINCIPAL VULNERABILITY:	Drainage/dewatering	TREND:	Declining
OWNER TYPE:	Private	CONTACT:	Principal Heritage at Risk Adviser
			0117 975 0700

#### PRIORITY (FOR BUILDINGS)

- A Immediate risk of further rapid deterioration or loss of fabric; no solution agreed.
- B Immediate risk of further rapid deterioration or loss of fabric; solution agreed but not yet implemented.
- C Slow decay; no solution agreed.
- D Slow decay; solution agreed but not yet implemented.
- E Under repair or in fair to good repair, but no user identified; or under threat of vacancy with no obvious new user (applicable only to buildings capable of beneficial use).
- F Repair scheme in progress and (where applicable) end use or user identified; functionally redundant buildings with new use agreed but not yet implemented.

NOTE: 2011 priority categories are given in brackets.

#### ABBREVIATIONS

CA Conservation Area
LB Listed Building
LPA Local Planning Authority
NP National Park
RPG Registered Park and Garden
SM Scheduled Monument
UA Unitary Authority
WHS WOrld Heritage Site

SITE NAME:	Chandos Glass Cone, at the junction of No	orthgate and Valett	ta Place, Bridgwater
DESIGNATION:	Scheduled Monument (No.1019899)	CONDITION:	Generally unsatisfactory
			with major localised problems
PRINCIPAL VULNERABILITY:	Vandalism	TREND:	Declining
OWNER TYPE:	Local authority	CONTACT:	Principal Heritage at Risk Adviser
			0117 975 0700
ITE NAME:	Horsey medieval settlement immediately n	orth of Board's Fa	rm, Bridgwater Without
DESIGNATION:	Scheduled Monument (No.1020438)	CONDITION:	Extensive significant problems
PRINCIPAL VULNERABILITY:	Arable ploughing	TREND:	Declining
OWNER TYPE:	Private	CONTACT:	Principal Heritage at Risk Advise 0117 975 0700
SITE NAME:	Ruborough Camp large univallate hillfort, B	Broomfield	
DESIGNATION:	Scheduled Monument (No.1007670)	CONDITION:	Generally unsatisfactory
	,		with major localised problems
PRINCIPAL VULNERABILITY:	Forestry	TREND:	Declining
OWNER TYPE:	Government or Agency	CONTACT:	Principal Heritage at Risk Advise 0117 975 0700
			0117 773 0700
SITE NAME:	Timber trackways 850m east of Catcott Bo	urtle Farm, Burtle	
DESIGNATION:	Scheduled Monument (No.1014433)	CONDITION:	Unknown
RINCIPAL VULNERABILITY:	Drainage/dewatering	TREND:	Unknown
OWNER TYPE:	Private	CONTACT:	Principal Heritage at Risk Advise 0117 975 0700
SITE NAME:	World War II anti-aircraft rocket battery a 265m north east of Ashridge Farm, Chedda		control building
DESIGNATION:	Scheduled Monument (No.1020994)	CONDITION:	Generally unsatisfactory
			with major localised problems
PRINCIPAL VULNERABILITY:	Permitted development	TREND:	Declining
OWNER TYPE:	Private	CONTACT:	Principal Heritage at Risk Advise 0117 975 0700
SITE NAME:	Dead Woman's Ditch cross-dyke, Robin Up	oright's Hill, Over S	Stowey
DESIGNATION:	Scheduled Monument (No.1008254)	CONDITION:	Generally unsatisfactory
	` ,		with major localised problems
PRINCIPAL VULNERABILITY:	Forestry	TREND:	Declining
OWNER TYPE:	Local authority	CONTACT:	Principal Heritage at Risk Advise
			0117 975 0700
SITE NAME:	Bronze Age and Iron Age timber trackways	, 700m north wes	t of Coppice Gate Farm, Shapwick
DESIGNATION:	Scheduled Monument (No.1014431)	CONDITION:	Unknown
PRINCIPAL VULNERABILITY:	Drainage/dewatering	TREND:	Unknown
OWNER TYPE:	Private	CONTACT:	Principal Heritage at Risk Advise

- A Immediate risk of further rapid deterioration or loss of fabric; no solution agreed.

  B Immediate risk of further rapid deterioration or loss of fabric; solution agreed but not yet implemented.
- C Slow decay; no solution agreed.
- D Slow decay; solution agreed but not yet implemented.
- E Under repair or in fair to good repair, but no user identified; or under threat of vacancy with no obvious new user (applicable only to buildings capable of beneficial use).
- F Repair scheme in progress and (where applicable) end use or user identified; functionally redundant buildings with new use agreed but not yet implemented.

SITE NAME:	Sections of the Sweet Track, the Post Track 500m north east of Moorgate Farm, Shapw		mains
DESIGNATION:	Scheduled Monument (No.1014438)	CONDITION:	Generally satisfactory
			but with minor localised problems
PRINCIPAL VULNERABILITY:	Drainage/dewatering	TREND:	Declining
OWNER TYPE:	Private	CONTACT:	Principal Heritage at Risk Adviser
			0117 975 0700

Prehistoric timber trackways, 670m SSE of Parchey Bridge, Stawell

PRINCIPAL VULNERABILITY:	Drainage/dewatering	TREND:	Unknown
OWNER TYPE:	Government or Agency	CONTACT:	Principal Heritage at Risk Adviser
			0117 975 0700
SITE NAME:	Alstone lake settlement site, West Huntspill		
SITE NAME: DESIGNATION:	Alstone lake settlement site, West Huntspill Scheduled Monument (No.1012311)	CONDITION:	Unknown
	<u>'</u>	CONDITION: TREND:	Unknown Unknown

CONDITION:

Unknown



SITE NAME:

DESIGNATION:

SITE NAME:	Halswell Park, Goathurst/Broomfield
DESIGNATION:	Registered Park and Garden Grade II, also $17\ LBs$
CONDITION:	Extensive significant problems
VULNERABILITY:	Medium
TREND:	Declining
OWNER TYPE:	Mixed, multiple owners

Scheduled Monument (No.1014430)

An CI8 landscape park. Local preservation trusts have instigated the restoration and maintenance of two important garden buildings. Other structures are still at risk. The main house is in use as a commercial venue. The majority of the park is under intensive cultivation. The centrepiece of the design, Mill Wood, is largely denuded of trees and the structures within it are in a very poor state of repair.

0117 975 0700

Contact: Principal Heritage at Risk Adviser 0117 975 0700

#### SOUTH SOMERSET



NGR ST 3388 1601, Ashill DESIGNATION: Listed Building Grade II\* Fair CONDITION: OCCUPANCY: N/A E (C) Private OWNER TYPE:

The Grotto at Jordans,

Early CI9 grotto within a designed landscape whose principle house was demolished in the mid C20. The building has been subject to vandalism and although now rethatched, elements are still in need of repair.

Contact: Principal Heritage at Risk Adviser 0117 975 0700



Cosenes monument, SITE NAME: Church of All Saints, Church Street, Castle Cary

DESIGNATION: Listed Building Grade II\*, CA

CONDITION: Very bad N/A OCCUPANCY: A(A)PRIORITY:

SITE NAME:

OWNER TYPE: Religious organisation

Late CI6 monument. Rusting iron cramps have caused serious damage and threaten further loss of stone.



Top mill building, SITE NAME: Higher Flax Mills, Torbay Road, Castle Cary DESIGNATION: Listed Building Grade II\*, CA Poor CONDITION:

This mid CI9 former mill has been empty for several years. The building has now been sold and an application for conversion to one live/work unit has now been approved. Work implementing permission is underway but not yet complete.

Contact: Principal Heritage at Risk Adviser 0117 975 0700

Contact: Principal Heritage at Risk Adviser 0117 975 0700

#### PRIORITY (FOR BUILDINGS)

- Immediate risk of further rapid deterioration or loss of fabric; no solution agreed.
- Immediate risk of further rapid deterioration or loss of fabric; solution agreed but not yet implemented.
- C Slow decay; no solution agreed.
- D Slow decay; solution agreed but not yet implemented.
- Under repair or in fair to good repair, but no user identified; or under threat of vacancy with no obvious new user (applicable only to buildings capable of beneficial use).

Vacant

F(D)

Repair scheme in progress Repair scheme in progress and (where applicable) end use or user identified; functionally redundant buildings with new use agreed but not yet implemented.

#### NOTE: 2011 priority categories are given in brackets.

#### **ABBREVIATIONS** CA LB LPA NP RPG SM Conservation Area Conservation Area Listed Building Local Planning Authority National Park Registered Park and Garden Scheduled Monument Unitary Authority World Heritage Site



Waterloo House and Manor Court SITE NAME: House, 7A, 7B, 9, II, I3 and I3A Fore Street, Chard, Chard Town

DESIGNATION: Listed Building Grade I

Poor CONDITION: Part occupied

OCCUPANCY:

C(C)PRIORITY OWNERTYPE: Company Late CI6/early CI7 group of shops/offices, houses and flats with two prominent projecting two and three storey porches. No. 9, which contains important internal features is vacant and in a deteriorating condition. A recent planning appeal refused subdivision to smaller units and the local authority is considering commissioning a feasibility study with English Heritage grant aid.

Contact: Principal Heritage at Risk Adviser 0117 975 0700



Madey Mill, SITE NAME: East Street. Martock

DESIGNATION: Listed Building Grade II\*

Poor CONDITION:

Part occupied

C(C)PRIORITY: Private OWNER TYPE:

Water mill with medieval origins, although current buildings are largely CI7. The building is situated on a working farm, is under-used and is suffering from lack of maintenance. Viable new uses and/or funding opportunities need to be investigated to obtain adequate funding for repairs. English Heritage funded condition survey has been completed, identifying urgent repairs.

Contact: Principal Heritage at Risk Adviser 0117 975 0700



Prankerd chest tomb in churchyard SITE NAME: 7m south east of south door, St John the Evangelist, Bathwell Lane,

Milborne Port

DESIGNATION: Listed Building Grade II\*, CA

Poor CONDITION: N/A OCCUPANCY: B (B)

PRIORITY

OWNER TYPE: Religious organisation

Early CI7 chest tomb. Subsidence at the northern end is causing structural instability. Rusting iron cramps threaten further damage. Surface deterioration of the south panel threatens further loss of the inscription. A grant offer has been made by South Somerset District Council and a repair scheme is expected to be implemented in 2012.

Contact: Principal Heritage at Risk Adviser 0117 975 0700

Attached to this chantry college is a group of medieval and

CI6 farm buildings most of which are in poor condition

and unroofed.



SITE NAME: Secular college at Parsonage Farm, Stoke Sub Hamdon

DESIGNATION: Listed Building Grade II, SM, CA

Poor CONDITION: Vacant C(C)PRIORITY:

OWNER TYPE:

Charity

Contact: Principal Heritage at Risk Adviser 0117 975 0700



Two monuments in churchyard, SITE NAME: approx 6 and 8 metres

S of S transept, St Mary the Virgin, East Stoke, Stoke Sub Hamdon

DESIGNATION: Listed Building Grade II\*, CA

Poor CONDITION: N/A OCCUPANCY: A(A)PRIORITY:

OWNER TYPE: Religious organisation

Mid CI7 monument. Subsidence has resulted in rising damp threatening the inscriptions, through increased salt crystallisation in the ledger slabs.



The former Ropewalk, 75 metres SITE NAME: north east of Millbrook House, High Street, West Coker

Listed Building Grade II\*

DESIGNATION: CONDITION: Fair

Vacant OCCUPANCY: E (E) PRIORITY OWNERTYPE: Trust

Former twine works, now store and workshop. Late CI9 with C20 alterations and extensions. English Heritage grant aided urgent repairs have been undertaken and supporting scaffolding has been erected. In 2011 the lease was taken over by the Coker Rope and Sail Trust and a Challenge Fund grant was awarded.

Contact: Principal Heritage at Risk Adviser 0117 975 0700

Contact: Principal Heritage at Risk Adviser 0117 975 0700

#### PRIORITY (FOR BUILDINGS)

- Immediate risk of further rapid deterioration or loss of fabric; no solution agreed.
- Immediate risk of further rapid deterioration or loss of fabric; solution agreed but not yet implemented.
- C Slow decay; no solution agreed.
- D Slow decay; solution agreed but not yet implemented.
- Under repair or in fair to good repair, but no user identified; or under threat of vacancy with no obvious new user (applicable only to buildings capable of beneficial use).
- Repair scheme in progress Repair scheme in progress and (where applicable) end use or user identified; functionally redundant buildings with new use agreed but not yet implemented.

NOTE: 2011 priority categories are given in brackets

#### **ABBREVIATIONS**

CA LB LPA NP RPG SM Conservation Area Conservation Area Listed Building Local Planning Authority National Park Registered Park and Garden Scheduled Monument UA WHS Unitary Authority World Heritage Site



SITE NAME: Church of St Mary,

Mudford

DESIGNATION: Listed Place of Worship Grade I

CONDITION: Very bad
PRIORITY: B (New entry)

OWNER TYPE: Religious organisation

A medieval church in a village which is on the outskirts of Yeovil. Most of the fabric appears to date from the CI5 or CI6. The condition of the high level stonework is the subject of a successful Repair Grant for Places of Worship application. With this element repaired, the church will be put into good condition and the risk removed.

Contact: Principal Heritage at Risk Adviser 0117 975 0700



SITE NAME: St Peter and St Paul, Church Street, Wincanton

OWNER TYPE: Religious organisation

DESIGNATION: Listed Place of Worship Grade II\*, CA
CONDITION: PRIORITY: F (B)

Large town centre church. The tower is all that remains of a medieval church. Major enlargement and rebuilding in 1735 and 1887-89. English Heritage grant-aided work to south east roofs in recent past. All other roofs are showing signs of age and there will need to be a rolling repair programme to these. A grant was offered in 2010 for works to northern nave. Repair works to roofing are ongoing.

Contact: Principal Heritage at Risk Adviser 0117 975 0700

DESIGNATION: Scheduled Monument (No.1006185) CONDITION: Extensive significant problems Declining TIEND. Declining Private Private Private  Roman villa north of Dunnock's Lane, East Coker DESIGNATION: Scheduled Monument (No.1003029) Designing Development requiring planning permission Development requiring planning permission TIEND. Declining Private Development requiring planning permission TIEND. Declining Private Designation: Development Development requiring planning permission TIEND. Declining Private Designation: Scheduled Monument (No.1006192) Declining Designation: Scheduled Monument (No.1006192) Declining Designation: Scheduled Monument (No.1006192) Declining Private Designation: Development Designation: Scheduled Monument (No.1006192) Declining Dec	SITE NAME:	Roman house south of Fair View House, Curr	y Rivel	
Private  Roman villa north of Dunnock's Lane, East Coker  DESIGNATION:  Scheduled Monument (No.1003029)  Scheduled Monument (No.1003029)  Scheduled Monument (No.1003029)  Scheduled Monument (No.1003029)  Declining  Development requiring planning permission  TREND: Declining  Declining  Private  Designation:  STE NAME  Low Ham Roman villa, High Ham  DESIGNATION:  Scheduled Monument (No.1006192)  SCHEDULED CONDITION:  SCHEDULED CONDITION:  SCHEDULED CONDITION:  SCHEDULED CONDITION:  STE NAME  Northover House, late Roman cemetery, Ilchester  DESIGNATION:  SCHEDULED CONDITION:  STE NAME:  Northover House, late Roman cemetery, Ilchester  DESIGNATION:  SCHEDULED CONDITION:  SCHEDULED CONDITION:  SCHEDULED CONDITION:  STE NAME:  Northover House, late Roman cemetery, Ilchester  DESIGNATION:  SCHEDULED CONDITION:  SCHEDULED CONDITION	DESIGNATION:	Scheduled Monument (No.1006185)	CONDITION:	Extensive significant problems
ROMAN VILLA ROMAN VILLA REABILITY:  STE NAME:  ROMAN VILLA ROMAN VILLA REABILITY:  Descriptions  ROMAN VILLA ROMAN VILLA REABILITY:  STE NAME:  ROMAN VILLA ROMAN VILLA ROMAN VILLA ROMAN VILLA ROMAN VILLA REABILITY:  STE NAME:  Northover House, late Roman cemetery, Ilchester  Descripting  CONTACT:  Principal Heritage at Risk Adviser  0117 975 0700  Generally unsatisfactory with major localised problems  Descripting  CONTACT:  Principal Heritage at Risk Adviser  0117 975 0700  Generally unsatisfactory with major localised problems  Declining  CONTACT:  Principal Heritage at Risk Adviser  0117 975 0700  STE NAME:  Northover House, late Roman cemetery, Ilchester  Descripting  CONTACT:  Descripting  CONTACT:  Principal Heritage at Risk Adviser  0117 975 0700  Generally unsatisfactory with major localised problems  Declining  CONTACT:  Principal Heritage at Risk Adviser  0117 975 0700  Generally unsatisfactory with major localised problems  Declining  CONTACT:  Principal Heritage at Risk Adviser  0117 975 0700  Generally satisfactory with major localised problems  Declining  CONTACT:  Principal Heritage at Risk Adviser  0117 975 0700  Generally satisfactory but with significant localised problems  Declining  Declining  Declining  CONTACT:  Principal Heritage at Risk Adviser  0117 975 0700	PRINCIPAL VULNERABILITY:	Arable ploughing	TREND:	Declining
Designation: Scheduled Monument (No.1003029) condition: Generally satisfactory but with minor localised problems  PRINCIPAL VULNERABILITY: Development requiring planning permission TREND: Declining  OWNERTHYPE Private CONTACT: Principal Heritage at Risk Adviser  0117 975 0700  STE NAME: Low Ham Roman villa, High Ham  DESIGNATION: Scheduled Monument (No.1006192) condition: Generally unsatisfactory with major localised problems  PRINCIPAL VULNERABILITY: Extensive animal burrowing TREND: Declining  OWNERTHYPE Private CONTACT: Principal Heritage at Risk Adviser  0117 975 0700  Northover House, late Roman cemetery, Ilchester  DESIGNATION: Scheduled Monument (No.1006128) condition: Generally unsatisfactory with major localised problems  PRINCIPAL VULNERABILITY: Scrub/tree growth TREND: Declining  OWNERTHYPE Local authority CONTACT: Principal Heritage at Risk Adviser  0117 975 0700  STE NAME: Pill Bridge, Ilchester  Scheduled Monument (No.1006214) condition: Generally satisfactory but with significant localised problems  DESIGNATION: Scheduled Monument (No.1006214) condition: Generally satisfactory but with significant localised problems  DESIGNATION: Scheduled Monument (No.1006214) condition: Declining  OWNERTHYPE Local authority Principal Heritage at Risk Adviser  PRINCIPAL VULNERABILITY: Deterioration - in need of management TREND: Declining  OWNERTHYPE Local authority Principal Heritage at Risk Adviser	OWNER TYPE:	Private	CONTACT:	
Development requiring planning permission  TREND:  Development requiring planning permission  TREND:  Declining  Principal Heritage at Risk Adviser  01 17 975 0700  STE NAME:  Low Ham Roman villa, High Ham  Designation:  Scheduled Monument (No.1006192)  CONDITION:  Generally unsatisfactory with major localised problems  PRINCIPAL VULNERABUTY:  Designation:  Designation:  Northover House, late Roman cemetery, Ilchester  Designation:  Scheduled Monument (No.1006128)  CONDITION:  Generally unsatisfactory with major localised problems  Principal Heritage at Risk Adviser  0117 975 0700  STE NAME:  Northover House, late Roman cemetery, Ilchester  Designation:  Scheduled Monument (No.1006128)  CONDITION:  Generally unsatisfactory with major localised problems  PRINCIPAL VULNERABUTY:  Scrub/tree growth  TREND:  Declining  OWNER TYPE:  Pill Bridge, Ilchester  Designation:  Scheduled Monument (No.1006214)  CONDITION:  Generally satisfactory but with significant localised problems  Generally satisfactory but with significant localised problems  TREND:  Declining  OWNER TYPE:  Principal Heritage at Risk Adviser  OUTS OF TREND:  Declining  OWNER TYPE:  Principal Heritage at Risk Adviser  OUTS OF TREND:  Declining  OWNER TYPE:  Principal Heritage at Risk Adviser	SITE NAME:	Roman villa north of Dunnock's Lane, East Co	ker	
CONTACT: Principal Heritage at Risk Adviser 0117 975 0700  SITE NAME: Low Ham Roman villa, High Ham  DESIGNATION: Scheduled Monument (No.1006192) CONDITION: Generally unsatisfactory with major localised problems  PRINCIPAL VULNERABILITY: Extensive animal burrowing TREND: Declining  OWNERTYPE Private CONTACT: Principal Heritage at Risk Adviser 0117 975 0700  SITE NAME: Northover House, late Roman cemetery, Ilchester  DESIGNATION: Scheduled Monument (No.1006128) CONDITION: Generally unsatisfactory with major localised problems  PRINCIPAL VULNERABILITY: Scrub/tree growth TREND: Declining  OWNERTYPE: Local authority CONTACT: Principal Heritage at Risk Adviser 0117 975 0700  SITE NAME: Pill Bridge, Ilchester  DESIGNATION: Scheduled Monument (No.1006214) CONDITION: Generally satisfactory but with significant localised problem PRINCIPAL VULNERABILITY: Deterioration - in need of management TREND: Declining  OWNERTYPE: Local authority CONTACT: Principal Heritage at Risk Adviser OWNERTYPE: Local authority CONTACT: Principal Heritage at Risk Adviser OWNERTYPE: Local authority CONTACT: Principal Heritage at Risk Adviser OWNERTYPE: Local authority CONTACT: Principal Heritage at Risk Adviser	DESIGNATION:	Scheduled Monument (No.1003029)	CONDITION:	· · · · · · · · · · · · · · · · · · ·
SITE NAME:  Low Ham Roman villa, High Ham  DESIGNATION:  Scheduled Monument (No.1006192)  CONDITION:  Generally unsatisfactory with major localised problems  PRINCIPAL VULNERABILITY:  Extensive animal burrowing  TREND:  Declining  OWNERTYPE:  Private  Northover House, late Roman cemetery, Ilchester  DESIGNATION:  Scheduled Monument (No.1006128)  CONDITION:  Generally unsatisfactory with major localised problems  PRINCIPAL VULNERABILITY:  Scrub/tree growth  TREND:  Declining  OWNERTYPE:  Local authority  TREND:  Declining  OWNERTYPE  DESIGNATION:  Scheduled Monument (No.1006214)  Scheduled Monument (No.1006214)  CONDITION:  Generally satisfactory but with significant localised problems  Declining  CONDITION:  Generally satisfactory but with significant localised problems  PRINCIPAL VULNERABILITY:  Deterioration - in need of management  TREND:  Declining  OWNERTYPE  Local authority  Deterioration - in need of management  TREND:  Declining  OWNERTYPE  Local authority  Principal Heritage at Risk Adviser	PRINCIPAL VULNERABILITY:	Development requiring planning permission	TREND:	Declining
DESIGNATION:  Scheduled Monument (No.1006192)  CONDITION:  Generally unsatisfactory with major localised problems  PRINCIPAL VULNERABILITY:  Extensive animal burrowing  TREND:  Declining  CONTACT:  Principal Heritage at Risk Adviser  0117 975 0700  SITE NAME:  Northover House, late Roman cemetery, Ilchester  DESIGNATION:  Scheduled Monument (No.1006128)  CONDITION:  Generally unsatisfactory with major localised problems  PRINCIPAL VULNERABILITY:  Scrub/tree growth  TREND:  Declining  OWNERTYPE  Local authority  TREND:  Principal Heritage at Risk Adviser  0117 975 0700  SITE NAME:  Pill Bridge, Ilchester  DESIGNATION:  Scheduled Monument (No.1006214)  CONDITION:  Generally satisfactory but with significant localised problem  PRINCIPAL VULNERABILITY:  Deterioration - in need of management  TREND:  Declining  OWNERTYPE  Local authority  CONTACT:  Principal Heritage at Risk Adviser	OWNER TYPE:	Private	CONTACT:	
PRINCIPAL VULNERABILITY: Extensive animal burrowing TREND: Declining OWNERTYPE: Private CONTACT: Principal Heritage at Risk Adviser 0117 975 0700  SITE NAME: Northover House, late Roman cemetery, Ilchester  DESIGNATION: Scheduled Monument (No.1006128) CONDITION: Generally unsatisfactory with major localised problems  PRINCIPAL VULNERABILITY: Scrub/tree growth TREND: Declining OWNERTYPE: Local authority CONTACT: Principal Heritage at Risk Adviser 0117 975 0700  SITE NAME: Pill Bridge, Ilchester  DESIGNATION: Scheduled Monument (No.1006214) CONDITION: Generally satisfactory but with significant localised problems  PRINCIPAL VULNERABILITY: Deterioration - in need of management TREND: Declining  OWNERTYPE: Local authority CONTACT: Principal Heritage at Risk Adviser	SITE NAME:	Low Ham Roman villa, High Ham		
OWNER TYPE  Private  Private  Northover House, late Roman cemetery, Ilchester  DESIGNATION:  Scheduled Monument (No.1006128)  PRINCIPAL VULNERABILITY:  DESIGNATION:  Scheduled Monument (No.1006128)  Scrub/tree growth  TREND:  Declining  OWNER TYPE:  Principal Heritage at Risk Adviser  0117 975 0700  SITE NAME:  Pill Bridge, Ilchester  DESIGNATION:  Scheduled Monument (No.1006214)  DESIGNATION:  Scheduled Monument (No.1006214)  CONDITION:  Generally unsatisfactory with major localised problems  Principal Heritage at Risk Adviser  0117 975 0700  SITE NAME:  Pill Bridge, Ilchester  DESIGNATION:  Scheduled Monument (No.1006214)  CONDITION:  Generally satisfactory but with significant localised problem  PRINCIPAL VULNERABILITY:  Deterioration - in need of management TREND:  Declining OWNER TYPE:  Local authority  CONTACT:  Principal Heritage at Risk Adviser	DESIGNATION:	Scheduled Monument (No.1006192)	CONDITION:	·
Northover House, late Roman cemetery, Ilchester  DESIGNATION: Scheduled Monument (No.1006128) CONDITION: Generally unsatisfactory with major localised problems  PRINCIPAL VULNERABILITY: Scrub/tree growth TREND: Declining  OWNER TYPE: Local authority CONTACT: Principal Heritage at Risk Adviser  0117 975 0700  SITE NAME: Pill Bridge, Ilchester  DESIGNATION: Scheduled Monument (No.1006214) CONDITION: Generally satisfactory but with significant localised problem principal vulnerability: Deterioration - in need of management TREND: Declining  OWNER TYPE: Local authority CONTACT: Principal Heritage at Risk Adviser	PRINCIPAL VULNERABILITY:	Extensive animal burrowing	TREND:	Declining
DESIGNATION:  Scheduled Monument (No.1006128)  CONDITION:  Generally unsatisfactory with major localised problems  PRINCIPAL VULNERABILITY:  Declining  CONTACT:  Principal Heritage at Risk Adviser  0117 975 0700  SITE NAME:  Pill Bridge, Ilchester  DESIGNATION:  Scheduled Monument (No.1006214)  CONDITION:  Generally satisfactory but with significant localised problem  PRINCIPAL VULNERABILITY:  Deterioration - in need of management  TREND:  Declining  OWNER TYPE:  Declining  OWNER TYPE:  Local authority  CONTACT:  Principal Heritage at Risk Adviser	OWNER TYPE:	Private	CONTACT:	
with major localised problems  PRINCIPAL VULNERABILITY: Scrub/tree growth TREND: Declining  OWNER TYPE: Local authority CONTACT: Principal Heritage at Risk Adviser  0117 975 0700  SITE NAME: Pill Bridge, Ilchester  DESIGNATION: Scheduled Monument (No.1006214) CONDITION: Generally satisfactory but with significant localised problem  PRINCIPAL VULNERABILITY: Deterioration - in need of management TREND: Declining  OWNER TYPE: Local authority CONTACT: Principal Heritage at Risk Adviser	SITE NAME:	Northover House, late Roman cemetery, liche	ester	
PRINCIPAL VULNERABILITY:  Scrub/tree growth  TREND:  Declining  CONTACT:  Principal Heritage at Risk Adviser  0117 975 0700  SITE NAME:  Pill Bridge, Ilchester  DESIGNATION:  Scheduled Monument (No.1006214)  PRINCIPAL VULNERABILITY:  Deterioration - in need of management  OWNER TYPE:  Local authority  TREND:  Declining  CONDITION:  Generally satisfactory but with significant localised problem  Declining  OWNER TYPE:  Declining  CONTACT:  Principal Heritage at Risk Adviser	DESIGNATION:	Scheduled Monument (No.1006128)	CONDITION:	·
OWNER TYPE:  Local authority  CONTACT: Principal Heritage at Risk Adviser 0117 975 0700  SITE NAME: Pill Bridge, Ilchester  DESIGNATION: Scheduled Monument (No.1006214)  CONDITION: Generally satisfactory but with significant localised problem PRINCIPAL VULNERABILITY: Deterioration - in need of management  TREND: Declining OWNER TYPE: Local authority  CONTACT: Principal Heritage at Risk Adviser	PRINCIPAL VULNERABILITY:	Scrub/tree growth	TREND:	
DESIGNATION: Scheduled Monument (No.1006214) CONDITION: Generally satisfactory but with significant localised problem PRINCIPAL VULNERABILITY: Deterioration - in need of management TREND: Declining OWNERTYPE: Local authority CONTACT: Principal Heritage at Risk Adviser	OWNER TYPE:	Local authority	CONTACT:	, –
but with significant localised problem PRINCIPAL VULNERABILITY: Deterioration - in need of management TREND: Declining OWNERTYPE: Local authority CONTACT: Principal Heritage at Risk Adviser	SITE NAME:	Pill Bridge, llchester		
OWNERTYPE: Local authority contact: Principal Heritage at Risk Adviser	DESIGNATION:	Scheduled Monument (No.1006214)	CONDITION:	·
	PRINCIPAL VULNERABILITY:	Deterioration - in need of management	TREND:	<u> </u>
	OWNER TYPE:	Local authority	CONTACT:	

#### PRIORITY (FOR BUILDINGS)

- A Immediate risk of further rapid deterioration or loss of fabric; no solution agreed.
- B Immediate risk of further rapid deterioration or loss of fabric; solution agreed but not yet implemented.
- C Slow decay; no solution agreed.
- D Slow decay; solution agreed but not yet implemented.
- E Under repair or in fair to good repair, but no user identified; or under threat of vacancy with no obvious new user (applicable only to buildings capable of beneficial use).
- F Repair scheme in progress and (where applicable) end use or user identified; functionally redundant buildings with new use agreed but not yet implemented.

NOTE: 2011 priority categories are given in brackets.

#### ABBREVIATIONS

CA Conservation Area
LB Listed Building
LPA Local Planning Authority
NP National Park
RPG Registered Park and Garden
SM Scheduled Monument
UA Unitary Authority
WHS World Heritage Site

SITE NAME:	Roman villa north of Stowey Hill, Pitney		
DESIGNATION:	Scheduled Monument (No.1006183)	CONDITION:	Extensive significant problems
PRINCIPAL VULNERABILITY:	Arable ploughing	TREND:	Declining
OWNER TYPE:	Private	CONTACT:	Principal Heritage at Risk Adviser
			0117 975 0700
SITE NAME:	Melbury Roman villa, Somerton		
DESIGNATION:	Scheduled Monument (No.1002954)	CONDITION:	Extensive significant problems
PRINCIPAL VULNERABILITY:	Arable clipping	TREND:	Declining
OWNER TYPE:	Private	CONTACT:	Principal Heritage at Risk Adviser
			0117 975 0700
SITE NAME:	Large multivallate hillfort and associated ear	rthworks at South	n Cadbury, South Cadbury
DESIGNATION:	Scheduled Monument (No.1011980)	CONDITION:	Generally satisfactory
			but with significant localised problems
PRINCIPAL VULNERABILITY:	Scrub/tree growth	TREND:	Stable
	D : .		D ' ' 111 '

SITE NAME:	Large multivallate hillfort and associated earthw	orks at South	Cadbury, South Cadbury
DESIGNATION:	Scheduled Monument (No.1011980)	CONDITION:	Generally satisfactory but with significant localised problems
PRINCIPAL VULNERABILITY:	Scrub/tree growth	TREND:	Stable
OWNER TYPE:	Private	CONTACT:	Principal Heritage at Risk Adviser 0117 975 0700

SITE NAME:	Chessels Roman villa, West Coker		
DESIGNATION:	Scheduled Monument (No.1006186)	CONDITION:	Extensive significant problems
PRINCIPAL VULNERABILITY:	Arable ploughing	TREND:	Declining
OWNER TYPE:	Private	CONTACT:	Principal Heritage at Risk Adviser
			0117 975 0700



SITE NAME:	Redlynch Park, Bruton/Shepton Montague
DESIGNATION:	Registered Park and Garden Grade II,
	also 9 LBs
CONDITION:	Generally unsatisfactory
	with major localised problems
VULNERABILITY:	Medium
TREND:	Stable
OWNER TYPE:	Private, multiple owners

Formerly the principal seat of the earls of Ilchester, Redlynch is a large landscape park near Wincanton.
The main house has gone and the stables and ancillary buildings are now in multiple ownership. The majority of the parkland planting has disappeared, boundary walls and estate railings are in poor repair and there are ongoing development pressures. More positively, a CI8 Gothic gatehouse, The Towers, has been repaired and is no longer at risk.



SITE NAME:	Cricket House, Cricket St. Thomas/Winsham
DESIGNATION:	Registered Park and Garden Grade II*
	also 8 LBs
CONDITION:	Generally satisfactory
	but with significant localised problems
VULNERABILITY:	Medium
TREND:	Stable
OWNER TYPE:	Mixed, multiple owners

CI8 landscape park and pleasure grounds surrounding listed mansion, partly by Soane. Pressure for development from large hotel and farm diversification. However, encouragingly, parts of the park are being restored through Natural England's Environmental Stewardship scheme.

Contact: Principal Heritage at Risk Adviser 0117 975 0700

Contact: Principal Heritage at Risk Adviser 0117 975 0700



SITE NAME:	Hazlegrove House, Queen Camel/Sparkford

DESIGNATION: Registered Park and Garden Grade II, also 3 LBs

CONDITION: Generally satisfactory

but with minor localised problems

VULNERABILITY: Medium Stable

OWNER TYPE: Mixed, multiple owners

CI8 landscape park with formal garden in front of house. Avenues and veteran parkland trees survive, with some replanting. Main house in use as a school. Area close to house subject to development for a range of school facilities. Sports pitches encroaching into parkland. Park bisected by main road in 1980s, severing lodge from drive.

Contact: Principal Heritage at Risk Adviser 0117 975 0700

#### PRIORITY (FOR BUILDINGS)

- A Immediate risk of further rapid deterioration or loss of fabric; no solution agreed.
- Immediate risk of further rapid deterioration or loss of fabric; solution agreed but not yet implemented.
- C Slow decay; no solution agreed.
- D Slow decay; solution agreed but not yet implemented.
- Under repair or in fair to good repair, but no user identified; or under threat of vacancy with no obvious new user (applicable only to buildings capable of beneficial use).
- Repair scheme in progress Repair scheme in progress and (where applicable) end use or user identified; functionally redundant buildings with new use agreed but not yet implemented.


NOTE: 2011 priority categories are given in brackets.

#### **ABBREVIATIONS**

CA LB LPA NP RPG SM Conservation Area Conservation Area Listed Building Local Planning Authority National Park Registered Park and Garden Scheduled Monument Unitary Authority World Heritage Site

SITE NAME:	Misterton		
DESIGNATION:	Conservation Area	CONDITION:	Poor
VULNERABILITY:	Medium	TREND:	Deteriorating
CONTACT:	Adron Duckworth (LPA) 01935 462 595	NEW ENTRY?:	No

#### TAUNTON DEANE



Sandhill Park, SITE NAME: Bishops Lydeard

DESIGNATION: Listed Building Grade II\* Fair CONDITION: Vacant OCCUPANCY: B (D) PRIORITY OWNER TYPE: Private

Country house c1720. An application for conversion of the house to apartments and construction of enabling development in its grounds is still under discussion. A fire in 2011 caused serious damage to the roof structure and top floor. The building has now been scaffolded with a temporary roof structure while discussions on its repair continue.

Contact: Principal Heritage at Risk Adviser 0117 975 0700



Gatehouse at Cothelstone Manor, SITE NAME: Cothelstone

DESIGNATION: Listed Building Grade I, CA, RPG II Poor CONDITION: N/A OCCUPANCY: D (D) PRIORITY: OWNERTYPE: Private

A mid CI6 gatehouse. Part of a much larger estate. Consent has been granted for use as holiday let with associated repairs, but this has not been implemented. However, the Vivat Trust are investigating leasing the building for a similar purpose.

Contact: Principal Heritage at Risk Adviser 0117 975 0700



Cloth finishing works at Tone Mills, SITE NAME: north range, Langford Budville

Listed Building Grade II\* DESIGNATION: Poor CONDITION: N/A OCCUPANCY: PRIORITY: B (A) OWNERTYPE: Private

A near-complete example of a CI9 cloth dyeing and finishing works which developed between cl830 and c1920. An application for new development on the adjoining grease works site has been approved and will provide funding for the conversion and repair of some of the buildings to enable their reuse for cloth making purposes.

Contact: Principal Heritage at Risk Adviser 0117 975 0700



SITE NAME: Castle House, The Castle, Castle Green, Taunton DESIGNATION: Listed Building Grade I, SM, CA

CONDITION: Poor Vacant OCCUPANCY: C(C)PRIORITY: Trust OWNER TYPE:

CI7 house, within castle courtyard but in separate occupation, incorporating medieval fabric. Its former use as workshop and administrative building for the museum has ceased and it is now vacant. The building has been leased by Somerset Building Preservation Trust who have prepared a scheme for its reuse for educational and holiday let purposes and have raised funding. The castle is not at risk.

Contact: Principal Heritage at Risk Adviser 0117 975 0700



Tonedale Mills (west complex), SITE NAME: Wellington

DESIGNATION: Listed Building Grade II\* CONDITION: Part occupied OCCUPANCY: PRIORITY A(A)OWNERTYPE: Private

Western complex of an integrated multi-component wool textile factory, now largely disused. Consent granted for mixed use redevelopment of the complex. Works halted on site in 2008 and owners went into receivership leaving some buildings in a very vulnerable condition. Site has been sold. Discussions underway with new owners. Consent for a revised flood alleviation scheme will be required from Environment Agency.

Contact: Principal Heritage at Risk Adviser 0117 975 0700

#### Two crosses in St Mary's churchyard, Bishop's Lydeard

	, , ,	•	
DESIGNATION:	Scheduled Monument (No.1016708)	CONDITION:	Generally unsatisfactory
			with major localised problems
PRINCIPAL VULNERABILITY:	Deterioration - in need of management	TREND:	Declining
OWNER TYPE:	Private	CONTACT:	Principal Heritage at Risk Adviser
			0117 975 0700

#### PRIORITY (FOR BUILDINGS)

- Immediate risk of further rapid deterioration or loss of fabric; no solution agreed.
- Immediate risk of further rapid deterioration or loss of fabric; solution agreed but not yet implemented.
- C Slow decay; no solution agreed.
- D Slow decay; solution agreed but not yet implemented.
- Under repair or in fair to good repair, but no user identified; or under threat of vacancy with no obvious new user (applicable only to buildings capable of beneficial use).
- Repair scheme in progress Repair scheme in progress and (where applicable) end use or user identified; functionally redundant buildings with new use agreed but not yet implemented.

#### NOTE: 2011 priority categories are given in brackets

## **ABBREVIATIONS**

CA LB LPA NP RPG SM Conservation Area Conservation Area Listed Building Local Planning Authority National Park Registered Park and Garden Scheduled Monument Unitary Authority World Heritage Site


Scheduled Monument (No.1019846) control of C	SITE NAME:	Two groups of World War II pillboxes in the of the former airfield of RAF Culmhead, Tric		
PRINCIPLY VALUE AND PRIVATE  Deterioration - in need of management  Private  Two World War II air traffic control buildings, 620m west and 560m WSW of Whitewall Corner, on the former airfield of RAF Culmhead, Trickey Warren, Churchstanton  Scheduled Monument (No. 1019845)  Deterioration - in need of management  Private  Deterioration - in need of management  Deterioration - in need of management  Trickey Warren, Churchstanton  Deterioration - in need of management  Trickey Warren, Churchstanton  Deterioration - in need of management  Trickey Warren Farm, Churchstanton  Scheduled Monument (No. 1020492)  Deterioration - in need of management  Trickey Warren Farm, Churchstanton  Deterioration - in need of management  Trickey Warren Farm, Churchstanton  Deterioration - in need of management  Trickey Warren Farm, Churchstanton  Deterioration - in need of management  Trickey Warren Farm, Churchstanton  Deterioration - in need of management  Trickey Warren Farm, Churchstanton  Deterioration - in need of management  Trickey Warren Farm, Churchstanton  Deterioration - in need of management  Trickey Warren Farm, Churchstanton  Deterioration - in need of management  Trickey Warren Farm, Churchstanton  Deterioration - in need of management  Trickey Warren Farm, Churchstanton  Deterioration - in need of management  Trickey Warren Farm, Churchstanton  Deterioration - in need of management  Trickey Warren Farm, Churchstanton  Deterioration - in need of management  Trickey Warren Farm, Churchstanton  Deterioration - in need of management  Trickey Warren  Deterioration - in need of management  Tr	DESIGNATION:		•	
Device Principal Heritage at Risk Adviser 0117 975 0700  Two World War II air traffic control buildings, 620m west and 560m WSW of Whitewall Corner, on the former airfield of RAF Culmhead, Trickey Warren, Churchstanton Scheduled Monument (No. 1019845) control with major localised problems Private Private COMPACT  World War II fighter pens and other airfield remains and defences of the former airfield of RAF Culm at Trickey Warren Farm, Churchstanton  Scheduled Monument (No. 1020492) control Generally unsatisfactory with major localised problems  The World War II fighter pens and other airfield remains and defences of the former airfield of RAF Culm at Trickey Warren Farm, Churchstanton  Scheduled Monument (No. 1020492) control Generally unsatisfactory with major localised problems  Private Control Tribac Control Tribac Declaring  Scheduled Monument (No. 1015086) control Tribac Control Declaring  Scheduled Monument (No. 1015086) control Generally satisfactory but with significant localised problems  Scheduled Monument (No. 1015086) control Generally satisfactory but with significant localised problems  Private Bowl barrow at the west end of Cothelstone Hill, 825m NNE of St Agnes' Well, Cothelstone  Scheduled Monument (No. 1015085) control Generally satisfactory  but with significant localised problems  Scheduled Monument (No. 1015087) control Generally satisfactory  but with significant localised problems  Scheduled Monument (No. 1015087) control Generally satisfactory  but with significant localised problems  World War II fighter pens and other airfield remains and defences of the former airfield of RAF Culm  Tribace Scheduled Monument (No. 1015087) control Generally satisfactory  but with significant localised problems  Scheduled Monument (No. 1015087) control Generally satisfactory  but with significant localised problems  Scheduled Monument (No. 1015080) control Generally satisfactory  but with significant localised problems  Scheduled Monument (No. 1015080) control Generally satisfactory  but with significa				but with significant localised problems
Two World War III air traffic control buildings, 620m west and 560m WSW of Whitewall Corner, on the former airfield of RAF Culmhead, Trickey Warren, Churchstanton  Scheduled Monument (No.1019845)  Deterioration – in need of management  Private  Deterioration – in need of management  Deterioration – in need of management  Detering  World War II fighter pens and other airfield remains and defences of the former airfield of RAF Culm at Trickey Warren Farm, Churchstanton  Scheduled Monument (No.1020492)  Detering  World War II fighter pens and other airfield remains and defences of the former airfield of RAF Culm at Trickey Warren Farm, Churchstanton  Scheduled Monument (No.1020492)  Detering  Deterin	PRINCIPAL VULNERABILITY:	-	TREND:	8
on the former airfield of RAF Culmhead, Trickey Warren, Churchstanton Scheduled Monument (No.1019845) CONDITION Scheduled Monument (No.1019845) CONDITION With major localised problems Deterioration - in need of management TREND Declining Private CONTROL Principal Heritage at Risk Adviser 0117 975 0700  World War II fighter pens and other airfield remains and defences of the former airfield of RAF Culm at Trickey Warren Farm, Churchstanton Scheduled Monument (No.1020492) CONDITION Scheduled Monument (No.1020492) CONDITION With major localised problems Private CONTROL Principal Heritage at Risk Adviser 0117 975 0700  Bowl barrow and folly ruins on Cothelstone Hill, Ikm north east of St Agnes' Well, Cothelstone Decidualized Scheduled Monument (No.1015086) CONDITION Scheduled Monument (No.1015087) CONDITION Scheduled Monument (No.1015080) CONDITION Scheduled Mon	OWNER TYPE:	Private	CONTACT:	
with major localised problems  Private  Deterioration - in need of management  TRAND  Detering  Private  Detering  TRAND  Detering  Private  Detering  TRAND  Detering  Detering  TRAND  Detering  Private  Detering  Private  Detering  Private  Detering  Private  Detering  Private  Detering  Private  Detering  Detering  Private  Declining  Private  Private  Private  Private  Private  Private  Private  Declining  Private  Private  Private  Private  Declining  Private  Private  Private  Declining  Private  Private  Pri	SITE NAME:			
World War II fighter pens and other airfield remains and defences of the former airfield of RAF Culm at Trickey Warren Farm, Churchstanton  Scheduled Monument (No.1020492)  CONDITION  Generally unsatisfactory with major localised problems  Private  Deterioration - in need of management  Deterioration - in need of stages - in nex	DESIGNATION:	Scheduled Monument (No.1019845)	CONDITION:	
World War II fighter pens and other airfield remains and defences of the former airfield of RAF Culm at Trickey Warren Farm, Churchstanton  BESIGNATION: Scheduled Monument (No.1020492) CONDITION: Generally unsatisfactory with major localised problems  PERSIONAL VOLKEWABLETY: Deterioration - in need of management TREND Declining  Devine Private CONTACT: Principal Heritage at Risk Adviser 0117 975 0700  WIE NAME: Bowl barrow and folly ruins on Cothelstone Hill, Ikm north east of St Agnes' Well, Cothelstone  DESIGNATION: Scheduled Monument (No.1015086) CONDITION: Generally satisfactory but, with significant localised problems  TREND Stable  CONNECT: Principal Heritage at Risk Adviser 0117 975 0700  STEENAME: Bowl barrow at the west end of Cothelstone Hill, 825m NNE of St Agnes' Well, Cothelstone  DESIGNATION: Scheduled Monument (No.1015085) CONDITION: Generally satisfactory but with significant localised problems  TREND Stable  DEMONATIVE: Metal detecting TREND Stable  DEMONATIVE: Local authority CONTACT: Principal Heritage at Risk Adviser 0117 975 0700  WIE NAME: Bowl barrow on Cothelstone Hill, 1.07km north east of St Agnes' Well, Cothelstone  DESIGNATION: Scheduled Monument (No.1015087) CONTACT: Principal Heritage at Risk Adviser 0117 975 0700  WIE NAME: Bowl barrow on Cothelstone Hill, 1.07km north east of St Agnes' Well, Cothelstone  DESIGNATION: Scheduled Monument (No.1015087) CONTACT: Principal Heritage at Risk Adviser 0117 975 0700  WIE NAME: Bowl barrow on Cothelstone Hill, 885m NNE of St Agnes' Well, Cothelstone  DESIGNATION: Scheduled Monument (No.1015090) CONTACT: Principal Heritage at Risk Adviser 0117 975 0700  WIE NAME: Bowl barrow on Cothelstone Hill, 885m NNE of St Agnes' Well, Cothelstone  DESIGNATION: Scheduled Monument (No.1015090) CONTACT: Principal Heritage at Risk Adviser 0117 975 0700  WIE NAME: Bowl barrow on Cothelstone Hill, 885m NNE of St Agnes' Well, Cothelstone  DESIGNATION: Scheduled Monument (No.1015090) CONTACT: Principal Heritage at Risk Adviser 0117 975 0700	PRINCIPAL VULNERABILITY:	Deterioration - in need of management	TREND:	
At Trickey Warren Farm, Churchstanton  Scheduled Monument (No.1020492) CONDITION  Generally unsatisfactory with major localised problems  Private  Private  Private  Bowl barrow and folly ruins on Cothelstone Hill, Ikm north east of St Agnes' Well, Cothelstone  Scheduled Monument (No.1015086)  Stable  CONTACT:  Principal Heritage at Risk Adviser  Ol 17 975 0700  STE NAME:  Bowl barrow at the west end of Cothelstone Hill, 825m NNE of St Agnes' Well, Cothelstone  Scheduled Monument (No.1015085)  Stable  OWNERTYPE:  Local authority  Metal detecting  TERND: Stable  OWNERTYPE:  Local authority  Scheduled Monument (No.1015087)  Scheduled Monument (No.1015087	OWNER TYPE:	Private	CONTACT:	
With major localised problems Deterioration - in need of management Deterioration - in need of management Deterioration - in need of management Developing	SITE NAME:		remains and def	ences of the former airfield of RAF Culm
Designation Private  Bowl barrow and folly ruins on Cothelstone Hill, Ikm north east of St Agnes' Well, Cothelstone  Designation Scheduled Monument (No.1015086)  CONDITION Designation Stable  CONDITION Stable  CONDITION Stable  CONDITION Stable  CONDITION Stable  CONTINCT: Principal Heritage at Risk Adviser  O117 975 0700  SITE NAME  Bowl barrow at the west end of Cothelstone Hill, 825m NNE of St Agnes' Well, Cothelstone  Designation Scheduled Monument (No.1015085)  CONDITION Stable  CONTINCT: Principal Heritage at Risk Adviser  O117 975 0700  SITE NAME  Bowl barrow on Cothelstone Hill, 1.07km north east of St Agnes' Well, Cothelstone  DESIGNATION Scheduled Monument (No.1015087)  CONTINCT: Principal Heritage at Risk Adviser  O117 975 0700  SITE NAME  Bowl barrow on Cothelstone Hill, 1.07km north east of St Agnes' Well, Cothelstone  DESIGNATION Scheduled Monument (No.1015087)  CONDITION Generally satisfactory  but with significant localised problems  FRENCIPAL VALNERABLITY: Metal detecting TREND: Stable  CONNECTIVE Stable  DESIGNATION Scheduled Monument (No.1015087)  CONDITION Generally satisfactory  but with significant localised problems  TREND: Stable  CONNECTIVE Designation of St Agnes' Well, Cothelstone  DESIGNATION ON THE BOWL BARROW ON COTHESTONE Hill, 885m NNE of St Agnes' Well, Cothelstone  DESIGNATION ON COTHESTONE  Bowl barrow on Cothelstone Hill, 885m NNE of St Agnes' Well, Cothelstone  DESIGNATION ON COTHESTONE  Bowl barrow on Cothelstone Hill, 885m NNE of St Agnes' Well, Cothelstone  DESIGNATION ON COTHESTONE  Bowl barrow on Cothelstone Hill, 885m NNE of St Agnes' Well, Cothelstone  DESIGNATION ON COTHESTONE  DESIGNATION ON COT	DESIGNATION:	Scheduled Monument (No.1020492)	CONDITION:	
Bowl barrow and folly ruins on Cothelstone Hill, Ikm north east of St Agnes' Well, Cothelstone DESIGNATION Scheduled Monument (No.1015086) CONDITION Generally satisfactory but with significant localised problems Stable DESIGNATION Metal detecting TREND: Stable DESIGNATION: CONTACT: Principal Heritage at Risk Adviser 0117 975 0700  STE NAME Bowl barrow at the west end of Cothelstone Hill, 825m NNE of St Agnes' Well, Cothelstone DESIGNATION: Scheduled Monument (No.1015085) CONDITION: Generally satisfactory but with significant localised problems PRINCIPAL VILINERABILITY: Metal detecting TREND: Stable CONNERTYPE: Local authority CONTACT: Principal Heritage at Risk Adviser 0117 975 0700  STE NAME: Bowl barrow on Cothelstone Hill, I.07km north east of St Agnes' Well, Cothelstone DESIGNATION: Scheduled Monument (No.1015087) CONDITION: Generally satisfactory but with significant localised problems PRINCIPAL VILINERABILITY: Metal detecting TREND: Stable  CONNERTYPE: Local authority CONTACT: Principal Heritage at Risk Adviser 0117 975 0700  STE NAME: Bowl barrow on Cothelstone Hill, 885m NNE of St Agnes' Well, Cothelstone  DESIGNATION: Scheduled Monument (No.1015950) CONDITION: Generally satisfactory but with significant localised problems Stable  DESIGNATION: Scheduled Monument (No.1015950) CONDITION: Generally satisfactory but with significant localised problems TREND: Stable  DESIGNATION: Metal detecting TREND: Stable	PRINCIPAL VULNERABILITY:	Deterioration - in need of management	TREND:	8
Scheduled Monument (No.1015086)  CONDITION: Generally satisfactory but with significant localised problems PRINCIPAL VILLERABLITY: Metal detecting TREND: Stable  OWNERT TIPE: Local authority CONTACT: Principal Heritage at Risk Adviser 0117 975 0700  SITE NAME: Bowl barrow at the west end of Cothelstone Hill, 825m NNE of St Agnes' Well, Cothelstone  DESIGNATION: Scheduled Monument (No.1015085)  CONDITION: Generally satisfactory but with significant localised problems  PRINCIPAL VILLERABLITY: Metal detecting TREND: Stable  OWNER TIPE: Local authority CONTACT: Principal Heritage at Risk Adviser 0117 975 0700  SITE NAME: Bowl barrow on Cothelstone Hill, 1.07km north east of St Agnes' Well, Cothelstone  DESIGNATION: Scheduled Monument (No.1015087) CONDITION: Generally satisfactory but with significant localised problems  PRINCIPAL VILLERABLITY: Metal detecting TREND: Stable  OWNER TIPE: Local authority CONTACT: Principal Heritage at Risk Adviser 0117 975 0700  SITE NAME: Bowl barrow on Cothelstone Hill, 885m NNE of St Agnes' Well, Cothelstone  DESIGNATION: Scheduled Monument (No.1015950) CONDITION: Generally satisfactory but with significant localised problems  PRINCIPAL VILLERABLITY: ONTACT: Principal Heritage at Risk Adviser 0117 975 0700  SITE NAME: Bowl barrow on Cothelstone Hill, 885m NNE of St Agnes' Well, Cothelstone  DESIGNATION: Scheduled Monument (No.1015950) CONDITION: Generally satisfactory but with significant localised problems  PRINCIPAL VILLERABLITY: Metal detecting TREND: Stable  OWNER TIPE: Stable  OWNER TIPE: Principal Heritage at Risk Adviser	OWNER TYPE:	Private	CONTACT:	
Dut with significant localised problems RRINCIPAL WULNERABLITY: Metal detecting  Metal detecting  Metal detecting  Metal detecting  TREND: Stable  CONTACT: Principal Heritage at Risk Adviser 0117 975 0700  STE NAME: Bowl barrow at the west end of Cothelstone Hill, 825m NNE of St Agnes' Well, Cothelstone  DESIGNATION: Scheduled Monument (No.1015085)  CONDITION: Generally satisfactory but with significant localised problems  RRINCIPAL WULNERABLITY: Metal detecting  TREND: Stable  DESIGNATION: Scheduled Monument (No.1015087)  CONTACT: Principal Heritage at Risk Adviser 0117 975 0700  STE NAME: Bowl barrow on Cothelstone Hill, 1.07km north east of St Agnes' Well, Cothelstone  DESIGNATION: Scheduled Monument (No.1015087)  CONDITION: Generally satisfactory but with significant localised problems  RRINCIPAL WULNERABLITY: Metal detecting  TREND: Stable  OWNERTYPE: Local authority  CONTACT: Principal Heritage at Risk Adviser 0117 975 0700  STE NAME: Bowl barrow on Cothelstone Hill, 885m NNE of St Agnes' Well, Cothelstone  DESIGNATION: Scheduled Monument (No.1015950)  CONDITION: Generally satisfactory but with significant localised problems  RRINCIPAL WULNERABLITY: Generally satisfactory but with significant localised problems  RRINCIPAL WULNERABLITY: Generally satisfactory but with significant localised problems  RRINCIPAL WULNERABLITY: Metal detecting  TREND: Stable  OWNERTYPE: Local authority  CONTACT: Principal Heritage at Risk Adviser	SITE NAME:	Bowl barrow and folly ruins on Cothelstone	Hill, Ikm north	east of St Agnes' Well, Cothelstone
DESIGNATION STEENAME:  Bowl barrow at the west end of Cothelstone Hill, 825m NNE of St Agnes' Well, Cothelstone  Bowl barrow at the west end of Cothelstone Hill, 825m NNE of St Agnes' Well, Cothelstone  DESIGNATION Scheduled Monument (No.1015085)  CONDITION Generally satisfactory but with significant localised problems  RRINCIPAL VILLINERABILITY:  Metal detecting TREND:  Stable  CONTACT: Principal Heritage at Risk Adviser  0117 975 0700  SITE NAME:  Bowl barrow on Cothelstone Hill, 1.07km north east of St Agnes' Well, Cothelstone  DESIGNATION:  Scheduled Monument (No.1015087)  CONDITION: Generally satisfactory but with significant localised problems  PRINCIPAL VILLIERABILITY:  Metal detecting TREND: Stable  CONTACT: Principal Heritage at Risk Adviser  0117 975 0700  SITE NAME:  Bowl barrow on Cothelstone Hill, 885m NNE of St Agnes' Well, Cothelstone  DESIGNATION:  Scheduled Monument (No.1015950)  CONDITION: Generally satisfactory but with significant localised problems  PRINCIPAL VILLIERABILITY: Metal detecting TREND: Stable  CONTACT: Principal Heritage at Risk Adviser  ONTACT: Principal Heritage at Risk Adviser  ONTACT: Principal Heritage at Risk Adviser	DESIGNATION:	Scheduled Monument (No.1015086)	CONDITION:	·
Bowl barrow at the west end of Cothelstone Hill, 825m NNE of St Agnes' Well, Cothelstone  DESIGNATION: Scheduled Monument (No.1015085) CONDITION: Generally satisfactory but with significant localised problems  PRINCIPAL VULNERABILITY: Metal detecting TREND: Stable  OWNERTYPE Local authority CONTACT: Principal Heritage at Risk Adviser  0117 975 0700  STEE NAME: Bowl barrow on Cothelstone Hill, 1.07km north east of St Agnes' Well, Cothelstone  DESIGNATION: Scheduled Monument (No.1015087) CONDITION: Generally satisfactory but with significant localised problems  PRINCIPAL VULNERABILITY: Metal detecting TREND: Stable  OWNERTYPE Local authority CONTACT: Principal Heritage at Risk Adviser  0117 975 0700  STEE NAME: Bowl barrow on Cothelstone Hill, 885m NNE of St Agnes' Well, Cothelstone  DESIGNATION: Scheduled Monument (No.1015950) CONDITION: Generally satisfactory but with significant localised problems  PRINCIPAL VULNERABILITY: Metal detecting TREND: Stable  DESIGNATION: Scheduled Monument (No.1015950) CONDITION: Generally satisfactory but with significant localised problems  PRINCIPAL VULNERABILITY: Metal detecting TREND: Stable  OWNERTYPE Local authority CONTACT: Principal Heritage at Risk Adviser	PRINCIPAL VULNERABILITY:	~	TREND:	
DESIGNATION:  Scheduled Monument (No.1015085)  CONDITION: Generally satisfactory but with significant localised problems  PRINCIPAL VULNERABILITY: Metal detecting  TREND: Stable  DESIGNATION: SCHE NAME: Bowl barrow on Cothelstone Hill, 1.07km north east of St Agnes' Well, Cothelstone  DESIGNATION: Scheduled Monument (No.1015087)  CONDITION: Generally satisfactory but with significant localised problems  PRINCIPAL VULNERABILITY: Metal detecting  TREND: Stable  OWNER TYPE: Local authority  CONTACT: Principal Heritage at Risk Adviser 0117 975 0700  SITE NAME: Bowl barrow on Cothelstone Hill, 885m NNE of St Agnes' Well, Cothelstone  DESIGNATION: CONDITION: Generally satisfactory but with significant localised problems  PRINCIPAL VULNERABILITY: DESIGNATION: Scheduled Monument (No.1015950)  CONDITION: Generally satisfactory but with significant localised problems  PRINCIPAL VULNERABILITY: Metal detecting TREND: Stable  OWNER TYPE: Local authority  Metal detecting TREND: Stable  OWNER TYPE: CONTACT: Principal Heritage at Risk Adviser	OWNER TYPE:	Local authority	CONTACT:	, ,
BOWL BATTOPE  BOWL BATTOPE  BOWL BATTOPE  BOWL BATTOPE  BOWL BATTOW ON COTHEISTONE  BOWL BATTOWN ON COTHEISTONE	SITE NAME:	Bowl barrow at the west end of Cothelston	e Hill, 825m NN	E of St Agnes' Well, Cothelstone
OWNER TYPE  Local authority  CONTACT: Principal Heritage at Risk Adviser 0117 975 0700  SITE NAME: Bowl barrow on Cothelstone Hill, 1.07km north east of St Agnes' Well, Cothelstone  DESIGNATION: Scheduled Monument (No.1015087)  CONDITION: Generally satisfactory but with significant localised problems  PRINCIPAL VULNERABILITY: Metal detecting  TREND: Stable  CONTACT: Principal Heritage at Risk Adviser 0117 975 0700  SITE NAME: Bowl barrow on Cothelstone Hill, 885m NNE of St Agnes' Well, Cothelstone  DESIGNATION: Scheduled Monument (No.1015950)  CONDITION: Generally satisfactory but with significant localised problems  PRINCIPAL VULNERABILITY: Metal detecting  TREND: Stable  OWNER TYPE  Local authority  CONTACT: Principal Heritage at Risk Adviser	DESIGNATION:	Scheduled Monument (No.1015085)	CONDITION:	·
Bowl barrow on Cothelstone Hill, I.07km north east of St Agnes' Well, Cothelstone  DESIGNATION: Scheduled Monument (No.1015087) CONDITION: Generally satisfactory but with significant localised problems  PRINCIPAL VULNERABILITY: Metal detecting TREND: Stable  CONTACT: Principal Heritage at Risk Adviser  0117 975 0700  SITE NAME: Bowl barrow on Cothelstone Hill, 885m NNE of St Agnes' Well, Cothelstone  DESIGNATION: Scheduled Monument (No.1015950) CONDITION: Generally satisfactory but with significant localised problems  PRINCIPAL VULNERABILITY: Metal detecting TREND: Stable  OWNER TYPE: Local authority CONTACT: Principal Heritage at Risk Adviser  OTHER NAME: PRINCIPAL VULNERABILITY: Metal detecting TREND: Stable  OWNER TYPE: Local authority CONTACT: Principal Heritage at Risk Adviser	PRINCIPAL VULNERABILITY:	Metal detecting	TREND:	
DESIGNATION:  Scheduled Monument (No.1015087)  CONDITION:  Generally satisfactory but with significant localised problems  PRINCIPAL VULNERABILITY:  Metal detecting  TREND:  Stable  CONTACT:  Principal Heritage at Risk Adviser 0117 975 0700  SITE NAME:  Bowl barrow on Cothelstone Hill, 885m NNE of St Agnes' Well, Cothelstone  DESIGNATION:  Scheduled Monument (No.1015950)  CONDITION:  Generally satisfactory but with significant localised problems  PRINCIPAL VULNERABILITY:  Metal detecting  TREND:  Stable  OWNER TYPE:  Local authority  CONTACT:  Principal Heritage at Risk Adviser	OWNER TYPE:	Local authority	CONTACT:	
but with significant localised problems  PRINCIPAL VULNERABILITY: Metal detecting  TREND: Stable  CONTACT: Principal Heritage at Risk Adviser  0117 975 0700  SITE NAME: Bowl barrow on Cothelstone Hill, 885m NNE of St Agnes' Well, Cothelstone  DESIGNATION: Generally satisfactory but with significant localised problems  PRINCIPAL VULNERABILITY: Metal detecting  TREND: Stable  OWNER TYPE: Local authority  Dut with significant localised problems  Scheduled Monument (No.1015950)  TREND: Stable  CONTACT: Principal Heritage at Risk Adviser	SITE NAME:	Bowl barrow on Cothelstone Hill, I.07km no	orth east of St Ag	gnes' Well, Cothelstone
DESIGNATION:  Designation:  Metal detecting  Metal detecting  Designation:  Local authority  CONTACT:  Principal Heritage at Risk Adviser  0117 975 0700  Principal Heritage at Risk Adviser  0117 975 0700  Condition:  Generally satisfactory but with significant localised problems  PRINCIPAL VULNERABILITY:  Metal detecting  TREND:  Stable  CONTACT:  Principal Heritage at Risk Adviser	DESIGNATION:	Scheduled Monument (No.1015087)	CONDITION:	
Bowl barrow on Cothelstone Hill, 885m NNE of St Agnes' Well, Cothelstone  DESIGNATION: Scheduled Monument (No.1015950) CONDITION: Generally satisfactory but with significant localised problems  PRINCIPAL VULNERABILITY: Metal detecting TREND: Stable  OWNER TYPE: Local authority CONTACT: Principal Heritage at Risk Adviser	PRINCIPAL VULNERABILITY:	9	TREND:	
DESIGNATION: Scheduled Monument (No.1015950) CONDITION: Generally satisfactory but with significant localised problems PRINCIPAL VULNERABILITY: Metal detecting TREND: Stable DOWNER TYPE: CONTACT: Principal Heritage at Risk Adviser	OWNER TYPE:	Local authority	CONTACT:	
but with significant localised problems PRINCIPAL VULNERABILITY: Metal detecting TREND: Stable OWNER TYPE: Local authority CONTACT: Principal Heritage at Risk Adviser	SITE NAME:	Bowl barrow on Cothelstone Hill, 885m NN	IE of St Agnes' V	√ell, Cothelstone
PRINCIPAL VULNERABILITY: Metal detecting TREND: Stable OWNER TYPE: CONTACT: Principal Heritage at Risk Adviser	DESIGNATION:	Scheduled Monument (No.1015950)	CONDITION:	
· · · · · · · · · · · · · · · · · · ·	PRINCIPAL VULNERABILITY:	Metal detecting	TREND:	Stable
	OWNER TYPE:	Local authority	CONTACT:	-

- A Immediate risk of further rapid deterioration or loss of fabric; no solution agreed.

  B Immediate risk of further rapid deterioration or loss of fabric; solution agreed but not yet implemented.
- C Slow decay; no solution agreed.
- D Slow decay; solution agreed but not yet implemented.
- E Under repair or in fair to good repair, but no user identified; or under threat of vacancy with no obvious new user (applicable only to buildings capable of beneficial use).
- F Repair scheme in progress and (where applicable) end use or user identified; functionally redundant buildings with new use agreed but not yet implemented.

SITE NAME:	Norton Camp large univallate hillfort, Nor	ton Fitzwarren	
DESIGNATION:	Scheduled Monument (No.1008467)	CONDITION:	Extensive significant problems
PRINCIPAL VULNERABILITY:	Arable ploughing	TREND:	Stable
OWNER TYPE:	Private	CONTACT:	Principal Heritage at Risk Adviser
			0117 975 0700
SITE NAME:	Camp south of Manor Farm, Wiveliscombe	:	
DESIGNATION:	Scheduled Monument (No.1006167)	CONDITION:	Extensive significant problems
PRINCIPAL VULNERABILITY:	Arable ploughing	TREND:	Declining
OWNER TYPE:	Private	CONTACT:	Principal Heritage at Risk Adviser 0117 975 0700

#### **WEST SOMERSET**



Remains of Chantry at Kilve, SITE NAME: Sea Lane, Kilve DESIGNATION: Listed Building Grade II\*, SM Very bad CONDITION: N/A OCCUPANCY: A(A)OWNERTYPE: Private

Early CI4, with later medieval additions. Formerly believed to be remains of collegiate dwelling of chantry priests. An English Heritage survey has shown that the ruins are part of an important manorial complex. English Heritage funded emergency repairs were undertaken 2010, with more works undertaken 2011. EH has funded a conservation plan which includes options for reuse. Some works will be progressing in 2012.

Contact: Principal Heritage at Risk Adviser 0117 975 0700



SITE NAME: Church of the Blessed Virgin Mary, Brompton Ralph

DESIGNATION: Listed Place of Worship Grade II\* CONDITION: Very bad B (New entry) PRIORITY: OWNER TYPE: Religious organisation

Church dates from CI5 but has undergone many changes. It was largely rebuilt in the CI8 and the tower restored. North aisle added in 1841 and further restoration in 1881. All roofs, covered with common slate, are leaking and require repair. A grant was offered in 2011 towards the repair of the roofs.

Contact: Principal Heritage at Risk Adviser 0117 975 0700

SITE NAME:	Clatworthy hillfort, Clatworthy		
DESIGNATION:	Scheduled Monument (No.1006149)	CONDITION:	Generally satisfactory
			but with significant localised problems
PRINCIPAL VULNERABILITY:	Scrub/tree growth	TREND:	Declining
OWNER TYPE:	Private	CONTACT:	Principal Heritage at Risk Adviser
			0117 975 0700

SITE NAME:	Four cairns on Hurley Beacon, Crowcombe		
DESIGNATION:	Scheduled Monument (No.1017218)	CONDITION:	Generally satisfactory
			but with significant localised problems
PRINCIPAL VULNERABILITY:	Other	TREND:	Declining
OWNER TYPE:	Private	CONTACT:	Principal Heritage at Risk Adviser
			0117 975 0700

SITE NAME:	Barrow and cairn cemetery on Black Hill, 490m north west of Crowcombe Park Gate, Holford		
DESIGNATION:	Scheduled Monument (No.1019381)	CONDITION:	Generally satisfactory
			but with significant localised problems
PRINCIPAL VULNERABILITY:	Moderate vehicle damage/erosion	TREND:	Declining
OWNER TYPE:	Private	CONTACT:	Principal Heritage at Risk Adviser
			0117 975 0700

#### PRIORITY (FOR BUILDINGS)

- A Immediate risk of further rapid deterioration or loss of fabric; no solution agreed.
- Immediate risk of further rapid deterioration or loss of fabric; solution agreed but not yet implemented.
- C Slow decay; no solution agreed.
- D Slow decay; solution agreed but not yet implemented.
- Under repair or in fair to good repair, but no user identified; or under threat of vacancy with no obvious new user (applicable only to buildings capable of beneficial use).
- Repair scheme in progress Repair scheme in progress and (where applicable) end use or user identified; functionally redundant buildings with new use agreed but not yet implemented.

NOTE: 2011 priority categories are given in brackets.


## **ABBREVIATIONS**

CA LB LPA NP RPG SM UA WHS Conservation Area Conservation Area Listed Building Local Planning Authority National Park Registered Park and Garden Scheduled Monument Unitary Authority World Heritage Site

SITE NAME:	Dowsborough hillfort and associated round barrow, Holford				
DESIGNATION:	Scheduled	Monument (No.1010494)	CONDITION:	Generally satisfactory	
				but with significant localised problems	
PRINCIPAL VULNERABILITY:	Moderate	vehicle damage/erosion	TREND:	Declining	
OWNER TYPE:	Private		CONTACT:	Principal Heritage at Risk Adviser 0117 975 0700	
SITE NAME:	Entrenchm	ent on Heydon Hill, Huish Cham	npflower		
DESIGNATION:	Scheduled	Monument (No.1006173)	CONDITION:	Generally satisfactory but with significant localised problems	
PRINCIPAL VULNERABILITY:	Arable plou	ughing	TREND:	Declining	
OWNER TYPE:	Private		CONTACT:	Principal Heritage at Risk Adviser 0117 975 0700	
SITE NAME:	Four medieval fish weirs 500m east of the Harbour, Minehead			d	
DESIGNATION:	Scheduled	Monument (No.1020017)	CONDITION:	Generally satisfactory but with significant localised problems	
PRINCIPAL VULNERABILITY:	Vandalism		TREND:	Declining	
OWNER TYPE:	Private		CONTACT:	Principal Heritage at Risk Adviser 0117 975 0700	
SITE NAME:	Stringston	churchyard cross, Stringston			
DESIGNATION:	Scheduled	Monument (No.1006171)	CONDITION:	Generally satisfactory but with significant localised problems	
PRINCIPAL VULNERABILITY:	Deteriorati	on - in need of management	TREND:	Declining	
OWNER TYPE:	Private		CONTACT:	Principal Heritage at Risk Adviser 0117 975 0700	
	SITE NAME:	St Audries (House), West Quantoxhead	mansion, to	s and pleasure grounds, surrounding a CI9 gether with parkland developed from the d improved in the mid CI9. St Audries has	
	DESIGNATION:	Registered Park and Garden Grad	de II, had a succe	ession of institutional uses; derelict former	
		also 16 LBs		dings remain in the walled garden. The parklulivated and few parkland trees survive.	
	CONDITION:	Generally unsatisfactory with major localised problems		it Audries house and gardens are in use as	
	VULNERABILITY:				
	TREND:	Stable			

#### SOUTH GLOUCESTERSHIRE (UA)

SITE NAME:



Edward Somerset, Hawkesbury DESIGNATION: Listed Building Grade II\*, CA Poor CONDITION: N/A OCCUPANCY: PRIORITY: C(C)OWNERTYPE: Private

Monument to Lord Robert

OWNERTYPE: Mixed, multiple owners

A tall tapering stone tower ashlar monument by Lewis Vulliamy dated 1846. Repairs needed at high-level to cast iron balcony and stonework.

Contact: Principal Heritage at Risk Adviser 0117 975 0700

Contact: Principal Heritage at Risk Adviser 0117 975 0700

#### PRIORITY (FOR BUILDINGS)

- A Immediate risk of further rapid deterioration or loss of fabric; no solution agreed.

  Immediate risk of further rapid deterioration or loss of fabric; solution agreed but not yet implemented.
- C Slow decay; no solution agreed.
- D Slow decay; solution agreed but not yet implemented.
- E Under repair or in fair to good repair, but no user identified; or under threat of vacancy with no obvious new user (applicable only to buildings capable of beneficial use).
- F Repair scheme in progress and (where applicable) end use or user identified; functionally redundant buildings with new use agreed but not yet implemented.

NOTE: 2011 priority categories are given in brackets.

#### **ABBREVIATIONS**

Conservation Area
Listed Building
Local Planning Authority
National Park
Registered Park and Garden
Scheduled Monument
Unitary Authority
World Heritage Site CA LB LPA NP RPG SM UA WHS



SITE NAME: Ragged Castle or Keeper's Lodge,
Badminton Park,
Hawkesbury

DESIGNATION: Listed Building Grade II\*, RPG I

CONDITION: Poor
OCCUPANCY: Vacant
PRIORITY: C (C)
OWNER TYPE: Private

Folly Castle. Set on motte at end of a main drive from Badminton House. Circa 1750 by Thomas Wright of Durham. Largely hidden by trees. Shell of structure is in poor condition. Interior has been lost. The council is in discussion with the owners regarding the repair and stabilisation of the walls. There has been clearance of vegetation on and around the structure.

Contact: Principal Heritage at Risk Adviser 0117 975 0700



SITE NAME: Whitfields Tabernacle, Park Road.

Kingswood

DESIGNATION: Listed Building Grade I, CA

CONDITION: Very bad OCCUPANCY: Vacant PRIORITY: A (A)
OWNER TYPE: Private

Former chapel, built in 1741. The building has been redundant for many years and a fire has placed the building in an even more vulnerable position. The owners have recently withdrawn their application for redevelopment of the site and revised schemes are under discussion.

Contact: Principal Heritage at Risk Adviser 0117 975 0700



SITE NAME: Brandy Bottom Colliery, Pucklechurch

DESIGNATION: Scheduled Monument

CONDITION: Very bad OCCUPANCY: N/A PRIORITY: D (D)
OWNER TYPE: Company

A former CI9 steam-powered colliery built on the site of CI8 colliery. The Avon Industrial Buildings Trust have commissioned an historical study of the site to inform future work. They are currently undertaking vegetation clearance and minor repairs to stabilise the structures.

Contact: Principal Heritage at Risk Adviser 0117 975 0700



Coach House and stables north east of Oxwick Farmhouse,
Oxwick Lane, Yate, Wickwar

DESIGNATION: Listed Building Grade II\*

CONDITION: Very bad

occupancy: N/A

PRIORITY: E (E)

OWNER TYPE: Private

Coach house and stables, built 1722 in a mannered provincial baroque. The building has recently changed hands and an extensive repair programme has been agreed and is ongoing. The building is under a temporary roof.

Contact: Principal Heritage at Risk Adviser 0117 975 0700



Oxwick Farmhouse,
Oxwick Lane,
Yate, Wickwar

DESIGNATION: Listed Building Grade II\*

condition: Poor

occupancy: Part occupied

PRIORITY: C (C)

OWNER TYPE: Private

Farmhouse dated 1722, in flamboyant artisan mannerist/baroque style. Part occupied. Vacant part has serious decay of floor structures and in areas is unsafe, but emergency repairs have commenced. Discussions over full repair are ongoing.

Contact: Principal Heritage at Risk Adviser 0117 975 0700



SITE NAME: Church of St James the Great, Church Road, Westerleigh

DESIGNATION: Listed Place of Worship Grade I

condition: Listed Place of Vvorsnip Grade

PRIORITY: F (B)

owner type: Religious organisation

Large church with distinctive tall tower at the edge of the village of Westerleigh. The roofs are covered with a local sandstone slate, many slates are slipped or missing. It is especially bad over the porch which now has a tarpaulin cover. The north valley gutter is a temporary repair, now leaking, that imperils the nave and aisle roofs. A Repair Grant for Places of Worship for repair of the roofs has been offered and repairs will be undertaken in 2012.

Contact: Principal Heritage at Risk Adviser 0117 975 0700

SITE	NIAME

#### Round barrow on Barrow Hill, Bitton

DESIGNATION:	Scheduled Monument (No.1004521)	CONDITION:	Extensive significant problems
PRINCIPAL VULNERABILITY:	Moderate animal burrowing	TREND:	Declining
OWNER TYPE:	Private	CONTACT:	Principal Heritage at Risk Adviser
			0117 975 0700

#### PRIORITY (FOR BUILDINGS)

- A Immediate risk of further rapid deterioration or loss of fabric; no solution agreed.
- B Immediate risk of further rapid deterioration or loss of fabric; solution agreed but not yet implemented.
- C Slow decay; no solution agreed.
- D Slow decay; solution agreed but not yet implemented.
- E Under repair or in fair to good repair, but no user identified; or under threat of vacancy with no obvious new user (applicable only to buildings capable of beneficial use).
- Repair scheme in progress and (where applicable) end use or user identified; functionally redundant buildings with new use agreed but not yet implemented.

#### NOTE: 2011 priority categories are given in brackets.

# ABBREVIATIONS CA Conservation Area LB Listed Building LPA Local Planning Authority NP National Park RPG Registered Park and Garden SM Scheduled Monument UA Unitary Authority WHS World Heritage Site

SITE NAME:	Roman villa at Cromhall north west of Tapwell Bridge, Cromhall			
DESIGNATION:	Scheduled Monument (No.1003045)	CONDITION:	Extensive significant problems	
PRINCIPAL VULNERABILITY:	Arable ploughing	TREND:	Declining	
OWNER TYPE:	Private	CONTACT:	Principal Heritage at Risk Adviser	
			0117 975 0700	
SITE NAME:	Starveall long barrow, Hawkesbury			
DESIGNATION:	Scheduled Monument (No.1002473)	CONDITION:	Extensive significant problems	
PRINCIPAL VULNERABILITY:	Extensive stock erosion	TREND:	Declining	
OWNER TYPE:	Private	CONTACT:	Principal Heritage at Risk Adviser	
			0117 975 0700	
SITE NAME:	Hillfort and associated Romano-British occ	upation at Little A	bbey, Alveston, Thornbury	
DESIGNATION:	Scheduled Monument (No.1010803)	CONDITION:	Generally satisfactory	
			but with significant localised problems	
PRINCIPAL VULNERABILITY:	Other	TREND:	Declining	
OWNER TYPE:	Private	CONTACT:	Principal Heritage at Risk Adviser	
011111111111111111111111111111111111111			0117 975 0700	

20	

DESIGNATION:

OWNER TYPE:

PRINCIPAL VULNERABILITY:

SITE NAME:	Stoke Park, Stoke Gifford
DESIGNATION:	Registered Park and Garden Grade II,
	also CA, II LBs, I SM
CONDITION:	Generally unsatisfactory
	with major localised problems
VULNERABILITY:	Medium
TREND:	Improving
OWNER TYPE:	Mixed, multiple owners

Scheduled Monument (No.1021404)

Arable ploughing

Private

Dramatic location on a hill overlooking the city of Bristol. Mid C18 park laid out around crenellated Dower House. Park embellished by monuments and eye-catchers. Now bisected by the M32 motorway. Setting compromised by dense residential development. Park under pressure from heavy and occasionally anti-social use. Future now appears more settled following acquisition by Bristol City Council in 2010.

Extensive significant problems

Principal Heritage at Risk Adviser

Declining

0117 975 0700

CONDITION:


TREND:

CONTACT:

Contact: Principal Heritage at Risk Adviser 0117 975 0700

SITE NAME:	Warmley, Siston		
DESIGNATION:	Conservation Area	CONDITION:	Very bad
VULNERABILITY:	Low	TREND:	No significant change
CONTACT:	Rebecca Anthony (LPA) 01454 863 465	NEW ENTRY?:	No
SITE NAME:	Whitfield Tabernacle		
SITE NAME: DESIGNATION:	Whitfield Tabernacle Conservation Area	CONDITION:	Very bad
		CONDITION: TREND:	Very bad Unknown
DESIGNATION:	Conservation Area		,

#### SWINDON (UA)



	Emlyn Square, Swindon
DESIGNATION:	Listed Building Grade II*, CA
CONDITION:	Poor
OCCUPANCY:	Vacant
PRIORITY:	C (A)
OWNER TYPE:	Company

The Mechanics Institute,

Mechanics Institute, 1853-1855; now vacant. Outstanding example at heart of railway village. The council served an urgent works notice on the owner in 2009 and implemented works in 2010 to secure the building. The shell of the building has been stabilised.

Contact: Principal Heritage at Risk Adviser 0117 975 0700

#### PRIORITY (FOR BUILDINGS)

- A Immediate risk of further rapid deterioration or loss of fabric; no solution agreed.
- B Immediate risk of further rapid deterioration or loss of fabric; solution agreed but not yet implemented.
- C Slow decay; no solution agreed.
- D Slow decay; solution agreed but not yet implemented.

SITE NAME:

- E Under repair or in fair to good repair, but no user identified; or under threat of vacancy with no obvious new user (applicable only to buildings capable of beneficial use).
- F Repair scheme in progress and (where applicable) end use or user identified; functionally redundant buildings with new use agreed but not yet implemented.

NOTE: 2011 priority categories are given in brackets.

#### ABBREVIATIONS

CA Conservation Area
LB Listed Building
LPA Local Planning Authority
NP National Park
RPG Registered Park and Garden
SM Scheduled Monument
UA Unitary Authority
WHS World Heritage Site



Chain Test House, SITE NAME: Rodbourne Road,

Swindon

DESIGNATION: Listed Building Grade II\*, CA

Poor CONDITION: Vacant OCCUPANCY:

PRIORITY: D (D) OWNERTYPE: Company A rare example of a railway chain testing house, 1873. Building currently vacant and in poor condition. Now part of application for mixed use development.

Contact: Principal Heritage at Risk Adviser 0117 975 0700



SITE NAME: Church of St Mary, Church Lane. Lydiard Tregoze

DESIGNATION: Listed Place of Worship Grade I

CONDITION: Very bad PRIORITY: F (B)

OWNER TYPE: Religious organisation

Church dates from CI3, with CI5, CI7 and CI9 phases. Restored C20. Exceptional interior with high quality monuments, wall and ceiling paintings from C13-C19. Roof to St John's Chapel is leaking and has a damaged painted ceiling. Rainwater goods and drainage throughout building are defective and damaging medieval wall paintings. A Repair Grant for Places of Worship has been offered for roof repairs. Works due to start in 2012.

Contact: Principal Heritage at Risk Adviser 0117 975 0700

		30.1.0001.1	melpai rielitage at rustriterise. erit 770 e
Bowl barrow 280m north of Downs Barn, Bishopstone			
DESIGNATION:	Scheduled Monument (No.1010419)	CONDITION:	Generally unsatisfactory with major localised problems
PRINCIPAL VULNERABILITY:	Arable clipping	TREND:	Declining
OWNER TYPE:	Private	CONTACT:	Principal Heritage at Risk Adviser 0117 975 0700
SITE NAME:	Bowl barrow on Hinton Downs, Bishopsto	ne	
DESIGNATION:	Scheduled Monument (No.1010461)	CONDITION:	Generally unsatisfactory with major localised problems
PRINCIPAL VULNERABILITY:	Extensive animal burrowing	TREND:	Declining
OWNER TYPE:	Private	CONTACT:	Principal Heritage at Risk Adviser 0117 975 0700
SITE NAME:	Bowl barrow Ikm west of Sheppard's Farm	Dairy, Chiseldon	
DESIGNATION:	Scheduled Monument (No.1012439)	CONDITION:	Extensive significant problems
PRINCIPAL VULNERABILITY:	Moderate animal burrowing	TREND:	Declining
OWNER TYPE:	Private	CONTACT:	Principal Heritage at Risk Adviser 0117 975 0700
SITE NAME:	Disc barrow on Burderop Down, Ikm nort	h east of Upper H	lerdswick Farm, Chiseldon
DESIGNATION:	Scheduled Monument (No.1010457)	CONDITION:	Generally unsatisfactory
			with major localised problems
PRINCIPAL VULNERABILITY:	Extensive vehicle damage/erosion	TREND:	Declining
OWNER TYPE:	Private	CONTACT:	Principal Heritage at Risk Adviser 0117 975 0700
SITE NAME:	Field system and earthwork enclosure on l	Burderop Down, C	Chiseldon
DESIGNATION:	Scheduled Monument (No.1016383)	CONDITION:	Generally satisfactory but with significant localised problems
PRINCIPAL VULNERABILITY:	Extensive vehicle damage/erosion	TREND:	Declining
OWNER TYPE:	Private	CONTACT:	Principal Heritage at Risk Adviser 0117 975 0700

#### PRIORITY (FOR BUILDINGS)

- A Immediate risk of further rapid deterioration or loss of fabric; no solution agreed.
- B Immediate risk of further rapid deterioration or loss of fabric; solution agreed but not yet implemented.
- C Slow decay; no solution agreed.
- D Slow decay; solution agreed but not yet implemented.
- E Under repair or in fair to good repair, but no user identified; or under threat of vacancy with no obvious new user (applicable only to buildings capable of beneficial use).
- F Repair scheme in progress Repair scheme in progress and (where applicable) end use or user identified; functionally redundant buildings with new use agreed but not yet implemented.

NOTE: 2011 priority categories are given in brackets.

#### **ABBREVIATIONS**

CA LB LPA NP RPG SM UA WHS Conservation Area Conservation Area Listed Building Local Planning Authority National Park Registered Park and Garden Scheduled Monument Unitary Authority World Heritage Site

	Site of Roman town, west of Wanborough	House, Covinghan	1
DESIGNATION:	Scheduled Monument (No.1004684)	CONDITION:	Generally unsatisfactory with major localised problems
PRINCIPAL VULNERABILITY:	Other	TREND:	Unknown
DWNER TYPE:	Private	CONTACT:	Principal Heritage at Risk Adviser 0117 975 0700
SITE NAME:	Four Highworth circles I50m north east of	Pickett's Copse, H	lighworth
DESIGNATION:	Scheduled Monument (No.1016386)	CONDITION:	Extensive significant problems
PRINCIPAL VULNERABILITY:	Arable ploughing	TREND:	Declining
OWNER TYPE:	Private	CONTACT:	Principal Heritage at Risk Adviser 0117 975 0700
SITE NAME:	Highworth circle 520m north west of Nort	th Leaze Farm, Hig	hworth
DESIGNATION:	Scheduled Monument (No.1016382)	CONDITION:	Extensive significant problems
PRINCIPAL VULNERABILITY:	Arable ploughing	TREND:	Declining
OWNER TYPE:	Private	CONTACT:	Principal Heritage at Risk Adviser 0117 975 0700
SITE NAME:	Three Highworth circles 600m east of Nor	th Leaze Farm, Hi	ghworth
DESIGNATION:	Scheduled Monument (No.1018221)	CONDITION:	Extensive significant problems
PRINCIPAL VULNERABILITY:	Arable ploughing	TREND:	Stable
OWNER TYPE:	Private	CONTACT:	Principal Heritage at Risk Adviser 0117 975 0700
SITE NAME:	Bowl barrow 700m south west of Liddingto	on Warren Farm, L	iddington
DESIGNATION:	Scheduled Monument (No.1009634)	CONDITION:	Generally satisfactory but with significant localised problems
PRINCIPAL VULNERABILITY:	Arable clipping	TREND:	Declining
OWNER TYPE:	Private	CONTACT:	Principal Heritage at Risk Adviser 0117 975 0700
SITE NAME:	Liddington Castle, Liddington		
DESIGNATION:	Scheduled Monument (No.1016312)	CONDITION:	Generally satisfactory
			but with significant localised problems
PRINCIPAL VULNERABILITY:	Extensive stock erosion	TREND:	Declining
	Extensive stock erosion Private	TREND: CONTACT:	Declining Principal Heritage at Risk Adviser 0117 975 0700
OWNER TYPE:		CONTACT:	Principal Heritage at Risk Adviser 0117 975 0700
PRINCIPAL VULNERABILITY:  OWNER TYPE:  SITE NAME:  DESIGNATION:	Private  Long barrow 700m north of Liddington Wa  Scheduled Monument (No.1009631)	CONTACT:	Principal Heritage at Risk Adviser 0117 975 0700
OWNER TYPE: SITE NAME: DESIGNATION:	Private  Long barrow 700m north of Liddington Wa	CONTACT: rren Farm, Lidding	Principal Heritage at Risk Adviser 0117 975 0700  gton  Generally unsatisfactory with major localised problems Declining
OWNER TYPE: SITE NAME:	Private  Long barrow 700m north of Liddington Wa  Scheduled Monument (No.1009631)	CONTACT:  Tren Farm, Lidding  CONDITION:	Principal Heritage at Risk Adviser 0117 975 0700  gton  Generally unsatisfactory with major localised problems
OWNER TYPE:  SITE NAME:  DESIGNATION:  PRINCIPAL VULNERABILITY:	Private  Long barrow 700m north of Liddington Wa Scheduled Monument (No.1009631)  Arable clipping	CONTACT:  TREND:  CONTACT:	Principal Heritage at Risk Adviser 0117 975 0700  gton  Generally unsatisfactory with major localised problems Declining Principal Heritage at Risk Adviser 0117 975 0700
OWNER TYPE:  SITE NAME:  DESIGNATION:  PRINCIPAL VULNERABILITY:  OWNER TYPE:	Private  Long barrow 700m north of Liddington Wa Scheduled Monument (No.1009631)  Arable clipping Private	CONTACT:  TREND:  CONTACT:	Principal Heritage at Risk Adviser 0117 975 0700  gton  Generally unsatisfactory with major localised problems Declining Principal Heritage at Risk Adviser 0117 975 0700  Generally unsatisfactory
OWNER TYPE:  SITE NAME:  DESIGNATION:  PRINCIPAL VULNERABILITY:  OWNER TYPE:  SITE NAME:  DESIGNATION:	Private  Long barrow 700m north of Liddington Was Scheduled Monument (No.1009631)  Arable clipping Private  Remains of Holy Rood Church, The Lawn, Control of Monument (No.1018057)	CONTACT:  CONDITION:  TREND:  CONTACT:  CONTACT:  CONDITION:	Principal Heritage at Risk Adviser 0117 975 0700  gton  Generally unsatisfactory with major localised problems Declining Principal Heritage at Risk Adviser 0117 975 0700  Generally unsatisfactory with major localised problems
OWNER TYPE:  SITE NAME:  DESIGNATION:  PRINCIPAL VULNERABILITY:  OWNER TYPE:  SITE NAME:	Private  Long barrow 700m north of Liddington Was Scheduled Monument (No.1009631)  Arable clipping Private  Remains of Holy Rood Church, The Lawn, Company Com	CONTACT:  I.Tren Farm, Lidding  CONDITION:  TREND:  CONTACT:  Old Town, Swindon	Principal Heritage at Risk Adviser 0117 975 0700  gton  Generally unsatisfactory with major localised problems Declining Principal Heritage at Risk Adviser 0117 975 0700  Generally unsatisfactory

- A Immediate risk of further rapid deterioration or loss of fabric; no solution agreed.

  B Immediate risk of further rapid deterioration or loss of fabric; solution agreed but not yet implemented.
- C Slow decay; no solution agreed.
- D Slow decay; solution agreed but not yet implemented.
- E Under repair or in fair to good repair, but no user identified; or under threat of vacancy with no obvious new user (applicable only to buildings capable of beneficial use).
- F Repair scheme in progress and (where applicable) end use or user identified; functionally redundant buildings with new use agreed but not yet implemented.

NOTE: 2011 priority categories are given in brackets.

### ABBREVIATIONS

SITE NAME:	Bowl barrow I50m north of Half Moon Wood, Wanborough		
DESIGNATION:	Scheduled Monument (No.1011811)	CONDITION:	Extensive significant problems
PRINCIPAL VULNERABILITY:	Arable ploughing	TREND:	Unknown
OWNER TYPE:	Private	CONTACT:	Principal Heritage at Risk Adviser 0117 975 0700

SITE NAME:	Bowl barrow 850m north west of North F	arm, Wanborough	
DESIGNATION:	Scheduled Monument (No.1016381)	CONDITION:	Extensive significant problems
PRINCIPAL VULNERABILITY:	Arable ploughing	TREND:	Unknown
OWNER TYPE:	Private	CONTACT:	Principal Heritage at Risk Adviser 0117 975 0700

### TORBAY (UA)



SITE NAME:	Lupton House (Gramercy Hall School), Brixham
DESIGNATION:	Listed Building Grade II*, RPG II*
CONDITION:	Poor
OCCUPANCY:	Part occupied
PRIORITY:	D (D)
OWNER TYPE:	Trust

CI8 and CI9 country house remodelled by G Wightwick cl840, with extensive ancillary buildings and fine Italianate Garden. Altered after a fire in 1928. In use as school from mid C20 to 2004. A charitable trust have acquired the House and are undertaking holding repairs. English Heritage have grant aided works to the garden structures, whilst plans for the repair and re-use of the House are discussed.

Contact: Principal Heritage at Risk Adviser 0117 975 0700



Torbay Cinema, Torbay Road, Paignton	
DESIGNATION: Listed Building Grade II*	
condition: Fair	
occupancy: Vacant	
priority: C (C)	
owner type: Company	

Cinema, licensed in 1912. An extremely well preserved example of an early purpose-built cinema. The building closed in the late 1980s and the Devon Historic Buildings Trust, in conjunction with the National Trust, are in discussion with the current owner about the re-use of the building.

Contact: Principal Heritage at Risk Adviser 0117 975 0700



Ilsham Manor Oratory, SITE NAME: Ilsham Road, Ilsham, Torquay

DESIGNATION: Listed Building Grade II\*

Poor CONDITION: Vacant OCCUPANCY: A(A)

OWNER TYPE: Educational Body

Redundant oratory, part of the demolished medieval Ilsham Manor. Neglected and in poor condition, the chapel has no current use.

Contact: Principal Heritage at Risk Adviser 0117 975 0700

	1			
1				
			1 2	ğ
		1	-	d
	2		No.	

SITE NAME:	Ashhole Cavern, Torbay		
DESIGNATION:	Scheduled Monument (No.1019133)	CONDITION:	Generally satisfactory
			but with significant localised problems
PRINCIPAL VULNERABILITY:	Vandalism	TREND:	Declining
OWNER TYPE:	Private	CONTACT:	Principal Heritage at Risk Adviser
			0117 975 0700

SITE NAME:	Prehistoric field system at Walls Hill, Torbay		
DESIGNATION:	Scheduled Monument (No.1019134)	CONDITION:	Generally satisfactory
			but with significant localised problems
PRINCIPAL VULNERABILITY:	Moderate visitor erosion	TREND:	Declining
OWNER TYPE:	Local authority	CONTACT:	Principal Heritage at Risk Adviser
			0117 975 0700

### PRIORITY (FOR BUILDINGS)

- A Immediate risk of further rapid deterioration or loss of fabric; no solution agreed.
- Immediate risk of further rapid deterioration or loss of fabric; solution agreed but not yet implemented.
- C Slow decay; no solution agreed.
- D Slow decay; solution agreed but not yet implemented.
- Under repair or in fair to good repair, but no user identified; or under threat of vacancy with no obvious new user (applicable only to buildings capable of beneficial use).
- Repair scheme in progress Repair scheme in progress and (where applicable) end use or user identified; functionally redundant buildings with new use agreed but not yet implemented.

NOTE: 2011 priority categories are given in brackets.

### **ABBREVIATIONS**

CA LB LPA NP RPG SM UA WHS Conservation Area Conservation Area Listed Building Local Planning Authority National Park Registered Park and Garden Scheduled Monument Unitary Authority World Heritage Site

SITE NAME:	St Michael's Chapel, Chapel Hill, Torbay		
DESIGNATION:	Scheduled Monument (No.1019131)	CONDITION:	Extensive significant problems
PRINCIPAL VULNERABILITY:	Collapse	TREND:	Stable
OWNER TYPE:	Local authority	CONTACT:	Principal Heritage at Risk Adviser
			0117 975 0700



SITE NAME:	Oldway Mansion
DESIGNATION:	Registered Park and Garden Grade II, also 12 LBs
CONDITION:	Generally satisfactory

Local Authority, single owner

Formal gardens laid out to complement a grand house inspired by the palace of Versailles. Built by the Singer sewing machine dynasty, the property has been in local authority ownership for many years. The grounds have been stéadily rationalised and simplified. Permission has been granted (spring 2012) for mixed use development, including a hotel and housing. The consented scheme incorporates some landscape restoration.

Contact: Principal Heritage at Risk Adviser 0117 975 0700



Princess Gardens SITE NAME: and Royal Terrace Gardens

Stable

DESIGNATION: Registered Park and Garden Grade II, also part in CA, 4 LBs

Generally satisfactory

but with significant localised problems VULNERABILITY: Medium

OWNER TYPE: Local Authority, single owner

Stable

Important formal Victorian seaside park with later phases and additions. Ongoing structural problems relating to seafront location. Proposals for major development on Princess Gardens appear to have been shelved. After a long period when it was closed to the public, Rock Walk has been subject to a major programme of rock stabilisation and redesign, and reopened.

Contact: Principal Heritage at Risk Adviser 0117 975 0700

9:17	- trans	V
10-	S	113.60
N/S		

SITE NAME:

### **Brixham Town**

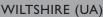
CONDITION:

TREND:

DESIGNATION:	Conservation Area	CONDITION:	Very bad
VULNERABILITY:	Low	TREND:	No significant change
CONTACT:	Hal Bishop (LPA) 01803 207787	NEW ENTRY?:	No

SITE NAME:	Torquay Harbour

DESIGNATION:	Conservation Area	CONDITION:	Very bad
VULNERABILITY:	Low	TREND:	Improving significantly
CONTACT:	Hal Bishop (LPA) 01803 207787	NEW ENTRY?:	No





SITE NAME:	Gay's Cave and Diamond
	(Amesbury Abbey), Amesbury

DESIGNATION: Listed Building Grade II\*, WHS, CA, RPG II\*

Fair CONDITION: N/A OCCUPANCY: C(C)PRIORITY OWNERTYPE: Private Gay's Cave or Seat, circa 1734-38, with gateway and wrought iron gates, attributed to Henry Flitcroft, and situated on the axis of Amesbury Abbey and tumulus beyond the River Avon. Some of the shrubbery has been cleared; however, the Diamond pattern paths are overgrown and unrecognisable. One gate has been removed from the Grotto and it is suffering from vandalism and neglect.

Contact: Principal Heritage at Risk Adviser 0117 975 0700



Rudloe Manor, SITE NAME: Box

DESIGNATION: Listed Building Grade II\*, CA CONDITION: Poor Vacant OCCUPANCY: B (B) PRIORITY: OWNERTYPE: Company

Late CI7 manor house surrounded by ancillary buildings including a grade II listed barn. The house was part of a larger MOD site which was vacated in 1998. The house has remained vacant. The current owners have consent for a residential scheme with enabling development. Work expected to start 2012.

Contact: Principal Heritage at Risk Adviser 0117 975 0700

### PRIORITY (FOR BUILDINGS)

- Immediate risk of further rapid deterioration or loss of fabric; no solution agreed.
- Immediate risk of further rapid deterioration or loss of fabric; solution agreed but not yet implemented.
- C Slow decay; no solution agreed.
- D Slow decay; solution agreed but not yet implemented.
- Under repair or in fair to good repair, but no user identified; or under threat of vacancy with no obvious new user (applicable only to buildings capable of beneficial use).
- Repair scheme in progress Repair scheme in progress and (where applicable) end use or user identified; functionally redundant buildings with new use agreed but not yet implemented.

### NOTE: 2011 priority categories are given in brackets.

# ABBREVIATIONS

CA LB LPA NP RPG SM Conservation Area Conservation Area Listed Building Local Planning Authority National Park Registered Park and Garden Scheduled Monument Unitary Authority World Heritage Site



SITE NAME:	Buildings to the rear of the Lansdowne Hotel, The Strand, Calne

DESIGNATION: Listed Building Grade II\*, CA

condition: Poor occupancy: Vacant Priority: C (C)

OWNER TYPE:

Private

Former coach house, stable and brewhouse to rear of Lansdowne Arms Hotel. Buildings range from mid C17 to mid C19. Condition of roofs and coverings are continuing to degenerate leading to further internal decay. Urgent Works Notices have previously been complied with; however, the condition of these buildings continues to decline. The property has new owners who have indicated an intent to use the buildings.

Contact: Principal Heritage at Risk Adviser 0117 975 0700



Former hangars at Yatesbury Airfield, Cherhill,

Compton Bassett

DESIGNATION: Listed Building Grade II\*, CA

condition: Good occupancy: Part occupied

PRIORITY: E (A)

OWNER TYPE: Private

Two aircraft hangars, built circa 1917 as part of a training centre. Two hangars from the first years of military flying. One hangar has been repaired, though there is no current end use. Consent has been granted to demolish the second hangar.

Contact: Principal Heritage at Risk Adviser 0117 975 0700



SITE NAME: Devizes Castle, Devizes

DESIGNATION: Listed Building Grade I, SM

CONDITION: Very bad OCCUPANCY: N/A
PRIORITY: A (A)

OWNERTYPE: Private

Grade I house, I842, sited on top of a Norman motte and encircling moat. Site included on the register because of the precarious condition of the motte, though the Victorian house is occupied and in fair condition.

Contact: Principal Heritage at Risk Adviser 0117 975 0700



Former Law Courts
and County Police Station,
Northgate Street, Devizes

DESIGNATION: Listed Building Grade II\*, CA

Company

CONDITION: Very bad OCCUPANCY: Vacant PRIORITY: D (C)

OWNER TYPE:

Law courts and police station, 1835. Wind and weathertight. Interior has been gutted. Several schemes have been granted consent, including residential use and a nightclub, but none have been implemented. Planning permission and listed building consent granted in 2012 for a new residential scheme.

Contact: Principal Heritage at Risk Adviser 0117 975 0700



STE NAME: Stable block to Tottenham House, Great Bedwyn

DESIGNATION: Listed Building Grade II\*, RPG II\*
CONDITION: Poor
OCCUPANCY: Vacant

PRIORITY: B (B)

OWNERTYPE: Private

Impressive stable block of 1818, by Thomas Cundy, located 150 metres north-north-west of Tottenham House. Consent for conversion to residential use granted early 1990s but not implemented. Consent has been granted for conversion into a spa, in association with a hotel in the main house. The condition of the building is declining.

Contact: Principal Heritage at Risk Adviser 0117 975 0700



SITE NAME: Tottenham House, Great Bedwyn

DESIGNATION: Listed Building Grade I, RPG II\*

OCCUPANCY: Vacant PRIORITY: B (B)
OWNER TYPE: Private

Country house, 1825, by Thomas Cundy, situated in park, developed from C15 to C17 and landscaped by Lancelot 'Capability' Brown in the 1760s. Previously used as a preparatory school (from the 1950s). The consent for conversion to an hotel has yet to be implemented. However, the fabric is vulnerable to the elements and continues to decline.

Contact: Principal Heritage at Risk Adviser 0117 975 0700

### PRIORITY (FOR BUILDINGS)

- A Immediate risk of further rapid deterioration or loss of fabric; no solution agreed.
- B Immediate risk of further rapid deterioration or loss of fabric; solution agreed but not yet implemented.
- C Slow decay; no solution agreed.
- D Slow decay; solution agreed but not yet implemented.
- E Under repair or in fair to good repair, but no user identified; or under threat of vacancy with no obvious new user (applicable only to buildings capable of beneficial use).
- F Repair scheme in progress and (where applicable) end use or user identified; functionally redundant buildings with new use agreed but not yet implemented.

NOTE: 2011 priority categories are given in brackets.

### ABBREVIATIONS

CA Conservation Area
LB Listed Building
LPA Local Planning Authority
NP National Park
RPG Registered Park and Garden
SM Scheduled Monument
UA Unitary Authority
WHS WOrld Heritage Site



SITE NAME:	Early wing at Brook Hall,
	Brokerswood,

Heywood DESIGNATION: Listed Building Grade |

Poor CONDITION: Vacant OCCUPANCY: A(A)

An important CI5 lodging range, attached to the grade II listed house which contains some medieval remnants. Continued decay of building since support scaffolding erected in 2002. Local Planning Authority served second Urgent Works Notice March 2012 to extend support scaffold and protect openings. Discussions for reuse ongoing.

Contact: Principal Heritage at Risk Adviser 0117 975 0700



Chapel at Knowle House, SITE NAME:

Private

Early CI5 former chapel in curtilage of a listed house. In poor condition and needs some work and repair. Little Bedwyn

DESIGNATION: Scheduled Monument Poor CONDITION: N/A C(C)PRIORITY: OWNERTYPE: Private

Contact: Principal Heritage at Risk Adviser 0117 975 0700

Timber-framed building, CI5 to CI6, upgraded to II\*



93 and 94 Bradenstoke, SITE NAME: Lyneham

DESIGNATION: Listed Building Grade II\*, CA CONDITION: Fair Vacant OCCUPANCY: E (E) PRIORITY: OWNERTYPE: Private

in 2002. Last known use as a private residence but is now unoccupied. The council is monitoring the condition. Listed building consent was granted in 2010 for some repair works.



SITE NAME: Medieval undercroft at Bradenstoke Priory, Bradenstoke, Lyneham

Scheduled Monument DESIGNATION: CONDITION: Poor

N/A C(C)PRIORITY-Private OWNER TYPE:

CI4 undercroft to priory. The building above removed in 1920s to the United States of America by Randolph Hearst. The undercroft has been propped with grant aid from English Heritage, to prevent collapse. There has been recent clearance of scrub and re-pointing. Gradual improvement but more to do to stabilise overall.

Contact: Principal Heritage at Risk Adviser 0117 975 0700

Contact: Principal Heritage at Risk Adviser 0117 975 0700



The Red House at Eastwell Manor, SITE NAME: Eastwell Road, Potterne

DESIGNATION: Listed Building Grade II CONDITION: Poor

N/A OCCUPANCY: C (C) PRIORITY-OWNERTYPE: Private Red brick garden building, built circa 1700. One of several buildings on this site that are presently disused and in a decaying condition. An Enforcement Notice has been served in respect of unauthorised alterations. An appeal was lodged by the owner but was rejected by the planning inspector.

Contact: Principal Heritage at Risk Adviser 0117 975 0700



SITE NAME: Littlecote Roman Villa, Ramsbury

**DESIGNATION: Scheduled Monument** Poor CONDITION: N/A

PRIORITY: C(C)OWNERTYPE: Company Roman Villa, CI to C4 AD. The owners have erected a new permanent cover over the mosaic. English Heritage is working with the owners over a long term management plan for the site including its future repair.

Contact: Principal Heritage at Risk Adviser 0117 975 0700

### PRIORITY (FOR BUILDINGS)

- Immediate risk of further rapid deterioration or loss of fabric; no solution agreed.
- Immediate risk of further rapid deterioration or loss of fabric; solution agreed but not yet implemented.
- C Slow decay; no solution agreed.
- D Slow decay; solution agreed but not yet implemented.
- Under repair or in fair to good repair, but no user identified; or under threat of vacancy with no obvious new user (applicable only to buildings capable of beneficial use).
- Repair scheme in progress Repair scheme in progress and (where applicable) end use or user identified; functionally redundant buildings with new use agreed but not yet implemented.

NOTE: 2011 priority categories are given in brackets

# ABBREVIATIONS

CA LB LPA NP RPG SM Conservation Area Conservation Area Listed Building Local Planning Authority National Park Registered Park and Garden Scheduled Monument UA WHS Unitary Authority World Heritage Site



SITE NAME:	Chapel, immediately north
	of Pythouse, Pythouse Park,
	West Tisbury

DESIGNATION: Listed Building Grade II\* Very bad CONDITION:

Vacant OCCUPANCY: A(A)OWNER TYPE: Private Former private chapel to country house circa 1827. Built by John Bennett of Pythouse for his wife nee Lucy Lambert of Boyton. The chapel is derelict and overgrown and the stonework has been vandalised. The building is now scaffolded. Some of the vegetation has been removed and a repair schedule is being prepared.

Contact: Principal Heritage at Risk Adviser 0117 975 0700



SITE NAME: Phipps Mausoleum, Westbury Cemetery, Bratton Road, Westbury

DESIGNATION: Listed Building Grade II\*

Very bad CONDITION: N/A C(C)PRIORITY:

Late 9 privately owned mausoleum, within a local authority municipal cemetery.

	OWNERTYPE: Private	Contact: Pr	incipal Heritage at Risk Adviser 0117 975 0700
SITE NAME:	Banjo enclosure 480m south west of Chelden	e, Aldbourne	
DESIGNATION:	Scheduled Monument (No.1017363)	CONDITION:	Extensive significant problems
PRINCIPAL VULNERABILITY:	Arable ploughing	TREND:	Unknown
OWNER TYPE:	Private	CONTACT:	Principal Heritage at Risk Adviser 0117 975 0700
SITE NAME:	Lewisham Castle, Aldbourne		
DESIGNATION:	Scheduled Monument (No.1017364)	CONDITION:	Generally satisfactory
			but with significant localised problems
PRINCIPAL VULNERABILITY:	Arable clipping	TREND:	Unknown
OWNER TYPE:	Private	CONTACT:	Principal Heritage at Risk Adviser
			0117 975 0700
SITE NAME:	Bowl barrow 800m south east of Tanhill Penn	ing, All Canning	s
DESIGNATION:	Scheduled Monument (No.1013023)	CONDITION:	Generally unsatisfactory
			with major localised problems
PRINCIPAL VULNERABILITY:	Arable clipping	TREND:	Unknown
OWNER TYPE:	Private	CONTACT:	Principal Heritage at Risk Adviser
			0117 975 0700
SITE NAME:	Two bowl barrows 400m south of Tanhill Pen	ning, All Cannin	gs

DESIGNATION: Scheduled Monument (No.1013024)  CONDITION: Generally satisfactory but with significant localised problems  PRINCIPAL VULNERABILITY: Arable clipping  TREND: Unknown  OWNER TYPE: Government or Agency  CONTACT: Principal Heritage at Risk Adviser	5112 1 4 4 12.		5g, 7 G	5-
PRINCIPAL VULNERABILITY: Arable clipping trend: Unknown OWNER TYPE: Government or Agency contact: Principal Heritage at Risk Adviser	DESIGNATION:	Scheduled Monument (No.1013024)	CONDITION:	Generally satisfactory
OWNERTYPE: Government or Agency contact: Principal Heritage at Risk Adviser				but with significant localised problems
	PRINCIPAL VULNERABILITY:	Arable clipping	TREND:	Unknown
0117 075 0700	OWNER TYPE:	Government or Agency	CONTACT:	Principal Heritage at Risk Adviser
0117 7/3 0/00				0117 975 0700

SITE NAME:	Earth Burgh (or Eorth Burh) north west of New	Town Farm,	Alton
DESIGNATION:	Scheduled Monument (No.1004717)	CONDITION:	Generally satisfactory
			but with significant localised problems
PRINCIPAL VULNERABILITY:	Extensive animal burrowing	TREND:	Declining
OWNER TYPE:	Private	CONTACT:	Principal Heritage at Risk Adviser
			0117 975 0700

### PRIORITY (FOR BUILDINGS)

- A Immediate risk of further rapid deterioration or loss of fabric; no solution agreed.
- B Immediate risk of further rapid deterioration or loss of fabric; solution agreed but not yet implemented.
- C Slow decay; no solution agreed.
- D Slow decay; solution agreed but not yet implemented.
- E Under repair or in fair to good repair, but no user identified; or under threat of vacancy with no obvious new user (applicable only to buildings capable of beneficial use).
- F Repair scheme in progress Repair scheme in progress and (where applicable) end use or user identified; functionally redundant buildings with new use agreed but not yet implemented.

NOTE: 2011 priority categories are given in brackets.

### **ABBREVIATIONS**

CA LB LPA NP RPG SM UA WHS Conservation Area Listed Building Local Planning Authority National Park Registered Park and Garden Scheduled Monument Unitary Authority World Heritage Site Conservation Area

SITE NAME:	Two Saxon boundary stones 450yds (410m	) west of New Tov	vn, Alton
DESIGNATION:	Scheduled Monument (No.1005646)	CONDITION:	Unknown
PRINCIPAL VULNERABILITY:	Other	TREND:	Unknown
OWNER TYPE:	Private	CONTACT:	Principal Heritage at Risk Adviser 0117 975 0700
SITE NAME:	Wermere pond, Alvediston		
DESIGNATION:	Scheduled Monument (No.1004774)	CONDITION:	Generally unsatisfactory with major localised problems
PRINCIPAL VULNERABILITY:	Arable clipping	TREND:	Declining
OWNER TYPE:	Private	CONTACT:	Principal Heritage at Risk Adviser 0117 975 0700
SITE NAME:	A bell barrow and two bowl barrows east part of a linear round barrow cemetery, Ar		Countess Farm:
DESIGNATION:	Scheduled Monument (No.1010331)	CONDITION:	Generally satisfactory
DESIGNATION:	Scheduled Fioridifient (140.1010551)	CONDITION:	but with significant localised problems
PRINCIPAL VULNERABILITY:	Scrub/tree growth	TREND:	Stable
OWNER TYPE:	Private Private	CONTACT:	Principal Heritage at Risk Adviser
			0117 975 0700
SITE NAME:	Bell barrow 550m east of New Barn, Earl's	Farm Down, Ame	sbury
DESIGNATION:	Scheduled Monument (No.1009872)	CONDITION:	Generally unsatisfactory with major localised problems
PRINCIPAL VULNERABILITY:	Arable ploughing	TREND:	Declining
OWNER TYPE:	Private	CONTACT:	Principal Heritage at Risk Adviser 0117 975 0700
SITE NAME:	Bowl barrow 170m south east of Strangway	s on Countess Fa	rm, Amesbury
DESIGNATION:	Scheduled Monument (No.1009145)	CONDITION:	Extensive significant problems
	Arable ploughing	TREND:	Declining
PRINCIPAL VULNERABILITY:  OWNER TYPE:	Private	CONTACT:	Principal Heritage at Risk Adviser
OWNER TIPE.	Tivate	CONTACT.	0117 975 0700
SITE NAME:	Bowl barrow 400m SSE of Strangways on 0	Countess Farm. Ar	nesbury
DECIGNATION !	Scheduled Monument (No.1021348)		•
DESIGNATION:	Arable ploughing	CONDITION:	Extensive significant problems Unknown
PRINCIPAL VULNERABILITY: OWNER TYPE:	Private	TREND: CONTACT:	Principal Heritage at Risk Adviser
	2011	F	
SITE NAME:	Bowl barrow 60m west of A345 on Count	ess Farm, Amesbu	
DESIGNATION:	Scheduled Monument (No.1009141)	CONDITION:	Extensive significant problems
PRINCIPAL VULNERABILITY:	Arable ploughing	TREND:	Unknown
OWNER TYPE:	Private	CONTACT:	Principal Heritage at Risk Adviser 0117 975 0700
SITE NAME:	Henge monument 400m south of Stoneher	nge Cottages, Ame	sbury
DESIGNATION:	Scheduled Monument (No.1012376)	CONDITION:	Extensive significant problems
PRINCIPAL VULNERABILITY:	Arable ploughing	TREND:	Unknown
	Private	CONTACT:	Principal Heritage at Risk Adviser
OWNER TYPE:	1 I Ivale	CONTACT.	I HICIPALLI ICHTAGE AL MISK AUVISCI

- A Immediate risk of further rapid deterioration or loss of fabric; no solution agreed.

  B Immediate risk of further rapid deterioration or loss of fabric; solution agreed but not yet implemented.
- C Slow decay; no solution agreed.
- D Slow decay; solution agreed but not yet implemented.
- E Under repair or in fair to good repair, but no user identified; or under threat of vacancy with no obvious new user (applicable only to buildings capable of beneficial use).
- F Repair scheme in progress and (where applicable) end use or user identified; functionally redundant buildings with new use agreed but not yet implemented.

### ABBREVIATIONS

SITE NAME:	Linear boundary earthwork 250m west of	Stockport, Amesb	ury
DESIGNATION:	Scheduled Monument (No.1015689)	CONDITION:	Extensive significant problems
PRINCIPAL VULNERABILITY:	Arable ploughing	TREND:	Unknown
OWNER TYPE:	Private	CONTACT:	Principal Heritage at Risk Adviser 0117 975 0700
SITE NAME:	Linear boundary earthwork on Amesbury	Down west of Sto	ck Bottom, Amesbury
DESIGNATION:	Scheduled Monument (No.1015218)	CONDITION:	Generally unsatisfactory with major localised problems
PRINCIPAL VULNERABILITY:	Arable ploughing	TREND:	Unknown
OWNER TYPE:	Private	CONTACT:	Principal Heritage at Risk Adviser 0117 975 0700
SITE NAME:	Pond barrow 400m south east of Strangwa	ys, Amesbury	
DESIGNATION:	Scheduled Monument (No.1009136)	CONDITION:	Extensive significant problems
PRINCIPAL VULNERABILITY:	Arable ploughing	TREND:	Unknown
OWNER TYPE:	Private	CONTACT:	Principal Heritage at Risk Adviser 0117 975 0700
SITE NAME:	Pond barrow 480m west of Olddown Barn	on Amesbury Do	wn, Amesbury
DESIGNATION:	Scheduled Monument (No.1015027)	CONDITION:	Unknown
PRINCIPAL VULNERABILITY:	Arable ploughing	TREND:	Unknown
OWNER TYPE:	Private	CONTACT:	Principal Heritage at Risk Adviser 0117 975 0700
SITE NAME:	Three bell barrows 300m north east of Ne	ew Barn, Earl's Farr	m Down, Amesbury
DESIGNATION:	Scheduled Monument (No.1009572)	CONDITION:	Generally unsatisfactory with major localised problems
PRINCIPAL VULNERABILITY:	Arable ploughing	TREND:	Stable
OWNER TYPE:	Private	CONTACT:	Principal Heritage at Risk Adviser 0117 975 0700
SITE NAME:	Settlement east of Ashtonfield (Cotswold (	Community), Ashto	on Keynes
DESIGNATION:	Scheduled Monument (No.1004691)	CONDITION:	Extensive significant problems
PRINCIPAL VULNERABILITY:	Arable ploughing	TREND:	Unknown
OWNER TYPE:	Local authority	CONTACT:	Principal Heritage at Risk Adviser 0117 975 0700
SITE NAME:	A henge, four Bronze Age barrows and par	t of a Roman road	1 500m south west of Fox Covert, Avebu
DESIGNATION:	Scheduled Monument (No.1007491)	CONDITION:	Extensive significant problems
PRINCIPAL VULNERABILITY:	Arable ploughing	TREND:	Unknown
OWNER TYPE:	Government or Agency	CONTACT:	Principal Heritage at Risk Adviser 0117 975 0700
OWNERTHE			
	Beckhampton round barrow cemetery I50	m north east of th	e 'Waggon and Horses', Avebury
SITE NAME:	Beckhampton round barrow cemetery 150 Scheduled Monument (No.1008221)	m north east of th	Generally satisfactory but with significant localised problems
SITE NAME:  DESIGNATION:  PRINCIPAL VULNERABILITY:	·		Generally satisfactory

- A Immediate risk of further rapid deterioration or loss of fabric; no solution agreed.

  B Immediate risk of further rapid deterioration or loss of fabric; solution agreed but not yet implemented.
- C Slow decay; no solution agreed.
- D Slow decay; solution agreed but not yet implemented.
- E Under repair or in fair to good repair, but no user identified; or under threat of vacancy with no obvious new user (applicable only to buildings capable of beneficial use).
- F Repair scheme in progress and (where applicable) end use or user identified; functionally redundant buildings with new use agreed but not yet implemented.

SITE NAME:	Bell barrow forming part of a round barrow on Overton Hill, Avebury	w cemetery 400m	north east of West Kennett Farm
DESIGNATION:	Scheduled Monument (No.1008099)	CONDITION:	Generally satisfactory but with significant localised problems
PRINCIPAL VULNERABILITY:	Vandalism	TREND:	Declining
DWNER TYPE:	Private	CONTACT:	Principal Heritage at Risk Adviser
		251111211	0117 975 0700
SITE NAME:	Bowl barrow 200m south of Green Street forming part of a round barrow cemetery		
DESIGNATION:	Scheduled Monument (No.1008110)	CONDITION:	Extensive significant problems
PRINCIPAL VULNERABILITY:	Arable ploughing	TREND:	Unknown
DWNER TYPE:	Private	CONTACT:	Principal Heritage at Risk Adviser 0117 975 0700
SITE NAME:	Bowl barrow 50m south of The Sanctuary round barrow cemetery, Avebury	on Overton Hill, fo	orming part of the Seven Barrow Hill
DESIGNATION:	Scheduled Monument (No.1007489)	CONDITION:	Generally satisfactory
	,		but with significant localised problems
PRINCIPAL VULNERABILITY:	Extensive animal burrowing	TREND:	Unknown
DWNER TYPE:	Private	CONTACT:	Principal Heritage at Risk Adviser
			0117 975 0700
SITE NAME:	Bowl barrow 770m south west of the junction		
designation:	forming part of a round barrow cemetery Scheduled Monument (No.1008107)	on Avebury Down	Avebury Extensive significant problems
DESIGNATION: PRINCIPAL VULNERABILITY:	forming part of a round barrow cemetery Scheduled Monument (No.1008107) Arable ploughing	on Avebury Down  CONDITION:  TREND:	Avebury  Extensive significant problems  Unknown
designation:	forming part of a round barrow cemetery Scheduled Monument (No.1008107)	on Avebury Down	Avebury Extensive significant problems
DESIGNATION: PRINCIPAL VULNERABILITY:	forming part of a round barrow cemetery Scheduled Monument (No.1008107) Arable ploughing	on Avebury Down  CONDITION:  TREND:  CONTACT:	Extensive significant problems Unknown Principal Heritage at Risk Adviser
DESIGNATION: PRINCIPAL VULNERABILITY: DWNER TYPE:	forming part of a round barrow cemetery Scheduled Monument (No.1008107) Arable ploughing Private  Bowl barrow 900m SSE of Green Bank, Avenue	on Avebury Down  CONDITION:  TREND:  CONTACT:	Avebury Extensive significant problems Unknown Principal Heritage at Risk Adviser 0117 975 0700
DESIGNATION: PRINCIPAL VULNERABILITY: DWNER TYPE: SITE NAME:	forming part of a round barrow cemetery Scheduled Monument (No.1008107) Arable ploughing Private	on Avebury Down  CONDITION:  TREND:  CONTACT:	Extensive significant problems Unknown Principal Heritage at Risk Adviser
DESIGNATION: PRINCIPAL VULNERABILITY: DWNER TYPE: SITE NAME: DESIGNATION:	forming part of a round barrow cemetery Scheduled Monument (No.1008107) Arable ploughing Private  Bowl barrow 900m SSE of Green Bank, Ave Scheduled Monument (No.1014029)	on Avebury Down  CONDITION:  TREND:  CONTACT:  ebury  CONDITION:	Extensive significant problems Unknown Principal Heritage at Risk Adviser 0117 975 0700  Extensive significant problems Unknown
DESIGNATION: PRINCIPAL VULNERABILITY: DWNER TYPE: SITE NAME: DESIGNATION: PRINCIPAL VULNERABILITY:	forming part of a round barrow cemetery Scheduled Monument (No.1008107) Arable ploughing Private  Bowl barrow 900m SSE of Green Bank, Ave Scheduled Monument (No.1014029) Arable ploughing	on Avebury Down  CONDITION: TREND: CONTACT:  ebury  CONDITION: TREND:	Extensive significant problems Unknown Principal Heritage at Risk Adviser 0117 975 0700  Extensive significant problems
DESIGNATION: PRINCIPAL VULNERABILITY: DWNER TYPE: SITE NAME: DESIGNATION: PRINCIPAL VULNERABILITY:	forming part of a round barrow cemetery Scheduled Monument (No.1008107) Arable ploughing Private  Bowl barrow 900m SSE of Green Bank, Ave Scheduled Monument (No.1014029) Arable ploughing	on Avebury Down  CONDITION: TREND: CONTACT:  ebury  CONDITION: TREND: CONTACT:	Extensive significant problems Unknown Principal Heritage at Risk Adviser 0117 975 0700  Extensive significant problems Unknown Principal Heritage at Risk Adviser 0117 975 0700
DESIGNATION: PRINCIPAL VULNERABILITY: DWNER TYPE:  SITE NAME: DESIGNATION: PRINCIPAL VULNERABILITY: DWNER TYPE:	forming part of a round barrow cemetery of Scheduled Monument (No.1008107)  Arable ploughing  Private  Bowl barrow 900m SSE of Green Bank, Ave. Scheduled Monument (No.1014029)  Arable ploughing  Private  Bowl barrow forming part of a Bronze Age.	on Avebury Down  CONDITION: TREND: CONTACT:  ebury  CONDITION: TREND: CONTACT:	Extensive significant problems Unknown Principal Heritage at Risk Adviser 0117 975 0700  Extensive significant problems Unknown Principal Heritage at Risk Adviser 0117 975 0700
DESIGNATION: PRINCIPAL VULNERABILITY: DWNER TYPE:  SITE NAME: DESIGNATION: PRINCIPAL VULNERABILITY: DWNER TYPE:	forming part of a round barrow cemetery of Scheduled Monument (No.1008107)  Arable ploughing  Private  Bowl barrow 900m SSE of Green Bank, Ave.  Scheduled Monument (No.1014029)  Arable ploughing  Private  Bowl barrow forming part of a Bronze Age on Overton Hill, Avebury	condition: TREND: CONTACT:  ebury  CONDITION: TREND: CONTACT:	Extensive significant problems Unknown Principal Heritage at Risk Adviser 0117 975 0700  Extensive significant problems Unknown Principal Heritage at Risk Adviser 0117 975 0700  north east of West Kennett Farm Generally satisfactory
DESIGNATION: PRINCIPAL VULNERABILITY: DWNER TYPE:  SITE NAME: DESIGNATION: PRINCIPAL VULNERABILITY: DWNER TYPE:	forming part of a round barrow cemetery of Scheduled Monument (No.1008107)  Arable ploughing  Private  Bowl barrow 900m SSE of Green Bank, Ave.  Scheduled Monument (No.1014029)  Arable ploughing  Private  Bowl barrow forming part of a Bronze Age on Overton Hill, Avebury	condition: TREND: CONTACT:  ebury  CONDITION: TREND: CONTACT:	Extensive significant problems Unknown Principal Heritage at Risk Adviser 0117 975 0700  Extensive significant problems Unknown Principal Heritage at Risk Adviser 0117 975 0700  north east of West Kennett Farm
DESIGNATION: PRINCIPAL VULNERABILITY: DWNER TYPE:  SITE NAME: DESIGNATION: DWNER TYPE:  SITE NAME: DESIGNATION:	forming part of a round barrow cemetery of Scheduled Monument (No.1008107)  Arable ploughing  Private  Bowl barrow 900m SSE of Green Bank, Ave. Scheduled Monument (No.1014029)  Arable ploughing  Private  Bowl barrow forming part of a Bronze Age on Overton Hill, Avebury  Scheduled Monument (No.1008100)	condition:  TREND:  CONTACT:  CONTACT:  CONTACT:  contact:  contact:  contact:  contact:	Extensive significant problems Unknown Principal Heritage at Risk Adviser 0117 975 0700  Extensive significant problems Unknown Principal Heritage at Risk Adviser 0117 975 0700  morth east of West Kennett Farm  Generally satisfactory but with significant localised problems
DESIGNATION: PRINCIPAL VULNERABILITY: DWNER TYPE:  DESIGNATION: PRINCIPAL VULNERABILITY: DESIGNATION: DESIGNATION: PRINCIPAL VULNERABILITY:	forming part of a round barrow cemetery of Scheduled Monument (No.1008107)  Arable ploughing  Private  Bowl barrow 900m SSE of Green Bank, Ave. Scheduled Monument (No.1014029)  Arable ploughing  Private  Bowl barrow forming part of a Bronze Age on Overton Hill, Avebury  Scheduled Monument (No.1008100)  Vandalism	condition: TREND: CONDITION: TREND: CONTACT:  contact:	Extensive significant problems Unknown Principal Heritage at Risk Adviser 0117 975 0700  Extensive significant problems Unknown Principal Heritage at Risk Adviser 0117 975 0700  north east of West Kennett Farm Generally satisfactory but with significant localised problems Declining
DESIGNATION: PRINCIPAL VULNERABILITY: DWNER TYPE:  DESIGNATION: PRINCIPAL VULNERABILITY: DESIGNATION: DESIGNATION: PRINCIPAL VULNERABILITY:	forming part of a round barrow cemetery of Scheduled Monument (No.1008107)  Arable ploughing  Private  Bowl barrow 900m SSE of Green Bank, Ave. Scheduled Monument (No.1014029)  Arable ploughing  Private  Bowl barrow forming part of a Bronze Age on Overton Hill, Avebury  Scheduled Monument (No.1008100)  Vandalism	condition: TREND: CONDITION: TREND: CONTACT:  contact:  contact:  contact:  contact:  contact:  contact:  contact:	Extensive significant problems Unknown Principal Heritage at Risk Adviser 0117 975 0700  Extensive significant problems Unknown Principal Heritage at Risk Adviser 0117 975 0700  north east of West Kennett Farm Generally satisfactory but with significant localised problems Declining Principal Heritage at Risk Adviser 0117 975 0700
DESIGNATION: PRINCIPAL VULNERABILITY: DWNER TYPE:  DESIGNATION: PRINCIPAL VULNERABILITY: DESIGNATION: DESIGNATION: PRINCIPAL VULNERABILITY: DWNER TYPE:	forming part of a round barrow cemetery of Scheduled Monument (No.1008107)  Arable ploughing  Private  Bowl barrow 900m SSE of Green Bank, Ave. Scheduled Monument (No.1014029)  Arable ploughing  Private  Bowl barrow forming part of a Bronze Age on Overton Hill, Avebury  Scheduled Monument (No.1008100)  Vandalism  Private  Bowl barrow immediately west of the Ridge	condition: TREND: CONDITION: TREND: CONTACT:  contact:  contact:  contact:  contact:  contact:  contact:  contact:	Extensive significant problems Unknown Principal Heritage at Risk Adviser 0117 975 0700  Extensive significant problems Unknown Principal Heritage at Risk Adviser 0117 975 0700  north east of West Kennett Farm Generally satisfactory but with significant localised problems Declining Principal Heritage at Risk Adviser 0117 975 0700
DESIGNATION: PRINCIPAL VULNERABILITY: DWNER TYPE:  SITE NAME: DESIGNATION: PRINCIPAL VULNERABILITY: DWNER TYPE:  DESIGNATION: PRINCIPAL VULNERABILITY: DWNER TYPE:  DESIGNATION: DWNER TYPE:	forming part of a round barrow cemetery of Scheduled Monument (No.1008107) Arable ploughing Private  Bowl barrow 900m SSE of Green Bank, Ave. Scheduled Monument (No.1014029) Arable ploughing Private  Bowl barrow forming part of a Bronze Age on Overton Hill, Avebury Scheduled Monument (No.1008100)  Vandalism Private  Bowl barrow immediately west of the Ridg Avebury	condition: TREND: CONDITION: TREND: CONTACT:	Extensive significant problems Unknown Principal Heritage at Risk Adviser 0117 975 0700  Extensive significant problems Unknown Principal Heritage at Risk Adviser 0117 975 0700  north east of West Kennett Farm Generally satisfactory but with significant localised problems Declining Principal Heritage at Risk Adviser 0117 975 0700  east of its junction with Green Street,
DESIGNATION: PRINCIPAL VULNERABILITY: DWNER TYPE:  DESIGNATION: PRINCIPAL VULNERABILITY: DWNER TYPE:  DESIGNATION: PRINCIPAL VULNERABILITY: DWNER TYPE:  DESIGNATION: DESIGNATION: DESIGNATION: DESIGNATION:	forming part of a round barrow cemetery of Scheduled Monument (No.1008107) Arable ploughing Private  Bowl barrow 900m SSE of Green Bank, Ave. Scheduled Monument (No.1014029) Arable ploughing Private  Bowl barrow forming part of a Bronze Age on Overton Hill, Avebury Scheduled Monument (No.1008100)  Vandalism Private  Bowl barrow immediately west of the Ridg Avebury Scheduled Monument (No.1008500)	condition:  TREND: CONTACT:  ebury  CONDITION: TREND: CONTACT:	Extensive significant problems Unknown Principal Heritage at Risk Adviser 0117 975 0700  Extensive significant problems Unknown Principal Heritage at Risk Adviser 0117 975 0700  north east of West Kennett Farm Generally satisfactory but with significant localised problems Declining Principal Heritage at Risk Adviser 0117 975 0700  east of its junction with Green Street, Extensive significant problems

- A Immediate risk of further rapid deterioration or loss of fabric; no solution agreed.

  B Immediate risk of further rapid deterioration or loss of fabric; solution agreed but not yet implemented.
- C Slow decay; no solution agreed.
- D Slow decay; solution agreed but not yet implemented.
- E Under repair or in fair to good repair, but no user identified; or under threat of vacancy with no obvious new user (applicable only to buildings capable of beneficial use).

	Earthwork enclosure 950m SSE of Manor F	arm, Avebury	
DESIGNATION:	Scheduled Monument (No.1014031)	CONDITION:	Extensive significant problems
PRINCIPAL VULNERABILITY:	Arable ploughing	TREND:	Unknown
OWNER TYPE:	Private	CONTACT:	Principal Heritage at Risk Adviser
			0117 975 0700
SITE NAME:	Group of six round barrows forming part of 400m north east of West Kennett Farm, A		emetery
DESIGNATION:	Scheduled Monument (No.1008102)	CONDITION:	Generally satisfactory
			but with significant localised problems
PRINCIPAL VULNERABILITY:	Vandalism	TREND:	Declining
OWNER TYPE:	Private	CONTACT:	Principal Heritage at Risk Adviser 0117 975 0700
SITE NAME:	Pair of round barrows 400m west of the R	idgeway, forming p	art of a round barrow cemetery
DESIGNIATION!	situated on Avebury Down, Avebury Scheduled Monument (No.1008075)	CONDITION:	Extensive significant problems
DESIGNATION: PRINCIPAL VULNERABILITY:	Extensive animal burrowing	TREND:	Declining
OWNER TYPE:	Private	CONTACT:	Principal Heritage at Risk Adviser
OWNERTH E.	Timate	CONTROL.	0117 975 0700
SITE NAME:	Pair of round barrows forming part of the 400m north east of West Kennett Farm, A		barrow cemetery
DESIGNATION:	Scheduled Monument (No.1008101)	CONDITION:	Extensive significant problems
PRINCIPAL VULNERABILITY:	Arable ploughing	TREND:	Unknown
OWNER TYPE:	Private	CONTACT:	Principal Heritage at Risk Adviser
			0117 975 0700
SITE NAME:	Remains of 'Falkner's Circle', a Neolithic sto	one circle 180m ea	st of the West Kennet Avenue, Avebury
	Scheduled Monument (No.1008109)	CONDITION:	Extensive significant problems
DESIGNATION:			
	Arable ploughing	TREND:	Declining
PRINCIPAL VULNERABILITY:	,	TREND: CONTACT:	Declining Principal Heritage at Risk Adviser 0117 975 0700
PRINCIPAL VULNERABILITY: OWNER TYPE:	Arable ploughing Private	CONTACT:	Principal Heritage at Risk Adviser 0117 975 0700
PRINCIPAL VULNERABILITY: OWNER TYPE: SITE NAME:	Arable ploughing Private  Round barrow cemetery 400m south of Av	contact: rebury henge mon	Principal Heritage at Risk Adviser 0117 975 0700  ument on Waden Hill, Avebury
PRINCIPAL VULNERABILITY: OWNER TYPE: SITE NAME:	Arable ploughing Private	CONTACT:	Principal Heritage at Risk Adviser 0117 975 0700  ument on Waden Hill, Avebury  Generally unsatisfactory
PRINCIPAL VULNERABILITY:  OWNER TYPE:  SITE NAME:  DESIGNATION:	Arable ploughing Private  Round barrow cemetery 400m south of Av Scheduled Monument (No.1008216)	contact: rebury henge mon	Principal Heritage at Risk Adviser 0117 975 0700  ument on Waden Hill, Avebury
PRINCIPAL VULNERABILITY:  OWNER TYPE:  SITE NAME:  DESIGNATION:  PRINCIPAL VULNERABILITY:	Arable ploughing Private  Round barrow cemetery 400m south of Av	contact:  vebury henge mon	Principal Heritage at Risk Adviser 0117 975 0700  ument on Waden Hill, Avebury  Generally unsatisfactory with major localised problems
PRINCIPAL VULNERABILITY:  OWNER TYPE:  SITE NAME:  DESIGNATION:  PRINCIPAL VULNERABILITY:	Arable ploughing Private  Round barrow cemetery 400m south of Av Scheduled Monument (No.1008216)  Arable ploughing	rebury henge mon CONDITION: TREND:	Principal Heritage at Risk Adviser 0117 975 0700  ument on Waden Hill, Avebury  Generally unsatisfactory with major localised problems Declining
PRINCIPAL VULNERABILITY:  OWNER TYPE:  SITE NAME:  DESIGNATION:  PRINCIPAL VULNERABILITY:  OWNER TYPE:	Arable ploughing Private  Round barrow cemetery 400m south of Av Scheduled Monument (No.1008216)  Arable ploughing	rebury henge mon Condition: TREND: CONTACT:	Principal Heritage at Risk Adviser 0117 975 0700  ument on Waden Hill, Avebury  Generally unsatisfactory with major localised problems Declining Principal Heritage at Risk Adviser 0117 975 0700
PRINCIPAL VULNERABILITY:  OWNER TYPE:  SITE NAME:  DESIGNATION:  PRINCIPAL VULNERABILITY:  OWNER TYPE:	Arable ploughing Private  Round barrow cemetery 400m south of Av Scheduled Monument (No.1008216)  Arable ploughing Private	rebury henge mon Condition: TREND: CONTACT:	Principal Heritage at Risk Adviser 0117 975 0700  ument on Waden Hill, Avebury  Generally unsatisfactory with major localised problems Declining Principal Heritage at Risk Adviser 0117 975 0700
PRINCIPAL VULNERABILITY:  OWNER TYPE:  SITE NAME:  DESIGNATION:  PRINCIPAL VULNERABILITY:  OWNER TYPE:	Arable ploughing Private  Round barrow cemetery 400m south of Av Scheduled Monument (No.1008216)  Arable ploughing Private  Ten barrows forming part of Fox Covert ro	rebury henge monicondition:  TREND: CONTACT:	Principal Heritage at Risk Adviser 0117 975 0700  ument on Waden Hill, Avebury  Generally unsatisfactory with major localised problems Declining Principal Heritage at Risk Adviser 0117 975 0700  etery, West Down, Avebury
PRINCIPAL VULNERABILITY:  OWNER TYPE:  SITE NAME:  DESIGNATION:  PRINCIPAL VULNERABILITY:  OWNER TYPE:  SITE NAME:  DESIGNATION:	Arable ploughing Private  Round barrow cemetery 400m south of Av Scheduled Monument (No.1008216)  Arable ploughing Private  Ten barrows forming part of Fox Covert ro	rebury henge monicondition:  TREND: CONTACT:	Principal Heritage at Risk Adviser 0117 975 0700  ument on Waden Hill, Avebury  Generally unsatisfactory with major localised problems Declining Principal Heritage at Risk Adviser 0117 975 0700  etery, West Down, Avebury  Generally unsatisfactory
PRINCIPAL VULNERABILITY:  OWNER TYPE:  SITE NAME:  DESIGNATION:  PRINCIPAL VULNERABILITY:  OWNER TYPE:  DESIGNATION:  PRINCIPAL VULNERABILITY:	Arable ploughing Private  Round barrow cemetery 400m south of Av Scheduled Monument (No.1008216)  Arable ploughing Private  Ten barrows forming part of Fox Covert re Scheduled Monument (No.1008293)	rebury henge monicondition:  TREND: CONTACT:  contact:	Principal Heritage at Risk Adviser 0117 975 0700  ument on Waden Hill, Avebury  Generally unsatisfactory with major localised problems Declining Principal Heritage at Risk Adviser 0117 975 0700  etery, West Down, Avebury  Generally unsatisfactory with major localised problems Declining Principal Heritage at Risk Adviser
PRINCIPAL VULNERABILITY:  OWNER TYPE:  SITE NAME:  DESIGNATION:  PRINCIPAL VULNERABILITY:  OWNER TYPE:  DESIGNATION:  PRINCIPAL VULNERABILITY:	Arable ploughing Private  Round barrow cemetery 400m south of Av Scheduled Monument (No.1008216)  Arable ploughing Private  Ten barrows forming part of Fox Covert ro Scheduled Monument (No.1008293)  Extensive animal burrowing	CONTACT:  rebury henge monicondition:  TREND:  CONTACT:  contact:  contact:  trend:  trend:	Principal Heritage at Risk Adviser 0117 975 0700  ument on Waden Hill, Avebury  Generally unsatisfactory with major localised problems Declining Principal Heritage at Risk Adviser 0117 975 0700  etery, West Down, Avebury  Generally unsatisfactory with major localised problems Declining
PRINCIPAL VULNERABILITY:  OWNER TYPE:  SITE NAME:  DESIGNATION:  PRINCIPAL VULNERABILITY:  OWNER TYPE:  DESIGNATION:  PRINCIPAL VULNERABILITY:  OWNER TYPE:	Arable ploughing Private  Round barrow cemetery 400m south of Av Scheduled Monument (No.1008216)  Arable ploughing Private  Ten barrows forming part of Fox Covert ro Scheduled Monument (No.1008293)  Extensive animal burrowing	rebury henge monicondition:  TREND: CONTACT:  CONTACT:  TREND: CONDITION:  TREND: CONTACT:	Principal Heritage at Risk Adviser 0117 975 0700  ument on Waden Hill, Avebury  Generally unsatisfactory with major localised problems  Declining  Principal Heritage at Risk Adviser 0117 975 0700  etery, West Down, Avebury  Generally unsatisfactory with major localised problems  Declining  Principal Heritage at Risk Adviser 0117 975 0700
PRINCIPAL VULNERABILITY:  OWNER TYPE:  SITE NAME:  DESIGNATION:  PRINCIPAL VULNERABILITY:  OWNER TYPE:  DESIGNATION:  PRINCIPAL VULNERABILITY:  OWNER TYPE:  SITE NAME:  OWNER TYPE:	Arable ploughing Private  Round barrow cemetery 400m south of Av Scheduled Monument (No.1008216)  Arable ploughing Private  Ten barrows forming part of Fox Covert ro Scheduled Monument (No.1008293)  Extensive animal burrowing Private	rebury henge monicondition:  TREND: CONTACT:  CONTACT:  TREND: CONDITION:  TREND: CONTACT:	Principal Heritage at Risk Adviser 0117 975 0700  ument on Waden Hill, Avebury  Generally unsatisfactory with major localised problems  Declining  Principal Heritage at Risk Adviser 0117 975 0700  etery, West Down, Avebury  Generally unsatisfactory with major localised problems  Declining  Principal Heritage at Risk Adviser 0117 975 0700
DESIGNATION: PRINCIPAL VULNERABILITY: OWNER TYPE:  SITE NAME: DESIGNATION:  PRINCIPAL VULNERABILITY: OWNER TYPE:  SITE NAME: DESIGNATION:  PRINCIPAL VULNERABILITY: OWNER TYPE:  SITE NAME: DESIGNATION:  DESIGNATION:	Arable ploughing Private  Round barrow cemetery 400m south of Av Scheduled Monument (No.1008216)  Arable ploughing Private  Ten barrows forming part of Fox Covert re Scheduled Monument (No.1008293)  Extensive animal burrowing Private  West Kennet Avenue and an earthwork bar	CONTACT:  rebury henge moniconduction:  TREND: CONTACT:  contact:  TREND: CONTACT:  TREND: CONTACT:	Principal Heritage at Risk Adviser 0117 975 0700  ument on Waden Hill, Avebury  Generally unsatisfactory with major localised problems Declining Principal Heritage at Risk Adviser 0117 975 0700  etery, West Down, Avebury  Generally unsatisfactory with major localised problems Declining Principal Heritage at Risk Adviser 0117 975 0700  ennett Farm, Avebury
PRINCIPAL VULNERABILITY:  OWNER TYPE:  SITE NAME:  DESIGNATION:  PRINCIPAL VULNERABILITY:  OWNER TYPE:  SITE NAME:  DESIGNATION:  PRINCIPAL VULNERABILITY:  OWNER TYPE:	Arable ploughing Private  Round barrow cemetery 400m south of Av Scheduled Monument (No.1008216)  Arable ploughing Private  Ten barrows forming part of Fox Covert re Scheduled Monument (No.1008293)  Extensive animal burrowing Private  West Kennet Avenue and an earthwork bar	CONTACT:  rebury henge moniconduction:  TREND: CONTACT:  contact:  TREND: CONTACT:  TREND: CONTACT:	Principal Heritage at Risk Adviser 0117 975 0700  ument on Waden Hill, Avebury  Generally unsatisfactory with major localised problems Declining Principal Heritage at Risk Adviser 0117 975 0700  etery, West Down, Avebury  Generally unsatisfactory with major localised problems Declining Principal Heritage at Risk Adviser 0117 975 0700  ennett Farm, Avebury  Generally satisfactory but with significant localised problems Declining
PRINCIPAL VULNERABILITY:  OWNER TYPE:  SITE NAME:  DESIGNATION:  SITE NAME:  DESIGNATION:  PRINCIPAL VULNERABILITY:  OWNER TYPE:  SITE NAME:  DESIGNATION:  SITE NAME:  DESIGNATION:	Arable ploughing Private  Round barrow cemetery 400m south of Av Scheduled Monument (No.1008216)  Arable ploughing Private  Ten barrows forming part of Fox Covert ro Scheduled Monument (No.1008293)  Extensive animal burrowing Private  West Kennet Avenue and an earthwork bar Scheduled Monument (No.1015547)	CONTACT:  rebury henge monicolorization:  TREND: CONTACT:  contact:  contact:  trend: CONDITION:  TREND: CONTACT:	Principal Heritage at Risk Adviser 0117 975 0700  ument on Waden Hill, Avebury  Generally unsatisfactory with major localised problems Declining Principal Heritage at Risk Adviser 0117 975 0700  etery, West Down, Avebury  Generally unsatisfactory with major localised problems Declining Principal Heritage at Risk Adviser 0117 975 0700  ennett Farm, Avebury  Generally satisfactory but with significant localised problems

- PRIORITY (FOR BUILDINGS)

  A Immediate risk of further rapid deterioration or loss of fabric; no solution agreed.

  B Immediate risk of further rapid deterioration or loss of fabric; solution agreed but not yet implemented.
- C Slow decay; no solution agreed.
- D Slow decay; solution agreed but not yet implemented.
- E Under repair or in fair to good repair, but no user identified; or under threat of vacancy with no obvious new user (applicable only to buildings capable of beneficial use).
- F Repair scheme in progress and (where applicable) end use or user identified; functionally redundant buildings with new use agreed but not yet implemented.

## NOTE: 2011 priority categories are given in brackets.

CA LB LPA NP RPG SM UA WHS

SITE NAME:	West Kennett Farm palisaded enclosures, A	Avebury	
DESIGNATION:	Scheduled Monument (No.1015157)	CONDITION:	Extensive significant problems
PRINCIPAL VULNERABILITY:	Arable ploughing	TREND:	Unknown
OWNER TYPE:	Private	CONTACT:	Principal Heritage at Risk Adviser 0117 975 0700
SITE NAME:	Grovely Ditch, Barford St Martin		
DESIGNATION:	Scheduled Monument (No.1005584)	CONDITION:	Generally unsatisfactory with major localised problems
PRINCIPAL VULNERABILITY:	Arable ploughing	TREND:	Unknown
OWNER TYPE:	Private	CONTACT:	Principal Heritage at Risk Adviser 0117 975 0700
SITE NAME:	Berwick Coombe Ditch, Berwick St John		
DESIGNATION:	Scheduled Monument (No.1005587)	CONDITION:	Generally satisfactory but with minor localised problems
PRINCIPAL VULNERABILITY:	Arable clipping	TREND:	Declining
OWNER TYPE:	Private	CONTACT:	Principal Heritage at Risk Adviser 0117 975 0700
SITE NAME:	Bowl barrow west of Rotherley Wood, 750	m WNW of Park	Cottage, Berwick St John
DESIGNATION:	Scheduled Monument (No.1020464)	CONDITION:	Extensive significant problems
PRINCIPAL VULNERABILITY:	Arable ploughing	TREND:	Unknown
OWNER TYPE:	Private	CONTACT:	Principal Heritage at Risk Adviser 0117 975 0700
SITE NAME:	Winkelbury Hill earthworks, Berwick St Jo	hn	
DESIGNATION:	Scheduled Monument (No.1005585)	CONDITION:	Generally unsatisfactory with major localised problems
PRINCIPAL VULNERABILITY:	Arable ploughing	TREND:	Unknown
OWNER TYPE:	Private	CONTACT:	Principal Heritage at Risk Adviser 0117 975 0700
SITE NAME:	Winkelbury Hill round barrows, Berwick S	t John	
DESIGNATION:	Scheduled Monument (No.1003002)	CONDITION:	Extensive significant problems
PRINCIPAL VULNERABILITY:	Arable ploughing	TREND:	Unknown
OWNER TYPE:	Private	CONTACT:	Principal Heritage at Risk Adviser 0117 975 0700
SITE NAME:	Bell barrow situated between Bishop's Can	nings Down and E	aston Down, Bishops Cannings
DESIGNATION:	Scheduled Monument (No.1013229)	CONDITION:	Extensive significant problems
PRINCIPAL VULNERABILITY:	Arable ploughing	TREND:	Unknown
OWNER TYPE:	Government or Agency	CONTACT:	Principal Heritage at Risk Adviser 0117 975 0700
SITE NAME:	Bowl barrow 1070m NNW of Baltic Farm forming part of a barrow cemetery on North Down, Bishops Cannings		
DESIGNATION:	Scheduled Monument (No.1013772)	CONDITION:	Extensive significant problems
PRINCIPAL VULNERABILITY:	Arable ploughing	TREND:	Unknown
OWNER TYPE:	Government or Agency	CONTACT:	Principal Heritage at Risk Adviser 0117 975 0700

- A Immediate risk of further rapid deterioration or loss of fabric; no solution agreed.

  B Immediate risk of further rapid deterioration or loss of fabric; solution agreed but not yet implemented.
- C Slow decay; no solution agreed.
- D Slow decay; solution agreed but not yet implemented.
- E Under repair or in fair to good repair, but no user identified; or under threat of vacancy with no obvious new user (applicable only to buildings capable of beneficial use).
- F Repair scheme in progress and (where applicable) end use or user identified; functionally redundant buildings with new use agreed but not yet implemented.

### ABBREVIATIONS

SITE NAME:	Bowl barrow I50m east of the wireless station on Morgan's Hill, Bishops Cannings			
DESIGNATION:	Scheduled Monument (No.1014040)	CONDITION:	Extensive significant problems	
PRINCIPAL VULNERABILITY:	Arable ploughing	TREND:	Unknown	
OWNER TYPE:	Government or Agency	CONTACT:	Principal Heritage at Risk Adviser 0117 975 0700	
SITE NAME:	Bowl barrow 300m east of Furze Knoll, Bis	shops Cannings		
DESIGNATION:	Scheduled Monument (No.1013068)	CONDITION:	Extensive significant problems	
PRINCIPAL VULNERABILITY:	Arable ploughing	TREND:	Unknown	
OWNER TYPE:	Government or Agency	CONTACT:	Principal Heritage at Risk Adviser 0117 975 0700	
SITE NAME:	Bowl barrow 550m north east of Baltic Fai	rm, Bishops Cannii	ngs	
DESIGNATION:	Scheduled Monument (No.1012629)	CONDITION:	Extensive significant problems	
PRINCIPAL VULNERABILITY:	Arable ploughing	TREND:	Unknown	
OWNER TYPE:	Government or Agency	CONTACT:	Principal Heritage at Risk Adviser 0117 975 0700	
SITE NAME:	Bowl barrow 840m north east of Baltic Fa	rm, Bishops Cannii	ngs	
DESIGNATION:	Scheduled Monument (No.1013066)	CONDITION:	Extensive significant problems	
PRINCIPAL VULNERABILITY:	Arable ploughing	TREND:	Unknown	
OWNER TYPE:	Government or Agency	CONTACT:	Principal Heritage at Risk Adviser 0117 975 0700	
SITE NAME:	Bowl barrow 950m SSW of Beckhampton on Horton Down, Bishops Cannings	Plantation, forming	part of a round barrow cemetery	
DESIGNATION:	Scheduled Monument (No.1012983)	CONDITION:	Extensive significant problems	
PRINCIPAL VULNERABILITY:	Arable ploughing	TREND:	Unknown	
OWNER TYPE:	Government or Agency	CONTACT:	Principal Heritage at Risk Adviser 0117 975 0700	
SITE NAME:	Bowl barrow at east end of Morgan's Hill, l	Bishops Cannings		
DESIGNATION:	Scheduled Monument (No.1013070)	CONDITION:	Extensive significant problems	
PRINCIPAL VULNERABILITY:	Arable ploughing	TREND:	Unknown	
OWNER TYPE:	Government or Agency	CONTACT:	Principal Heritage at Risk Adviser 0117 975 0700	
SITE NAME:	Bowl barrow situated 500m SSW of Sheph	erds' Shore, Bisho	ps Cannings	
DESIGNATION:	Scheduled Monument (No.1013756)	CONDITION:	Extensive significant problems	
PRINCIPAL VULNERABILITY:	Arable ploughing	TREND:	Unknown	
OWNER TYPE:	Government or Agency	CONTACT:	Principal Heritage at Risk Adviser	
			0117 975 0700	
SITE NAME:	Eleven round barrows 1000m north of Balt			
	and a probable enclosed Iron Age farmstea		, -	
DESIGNATION:	Scheduled Monument (No.1013773)	CONDITION:	Generally unsatisfactory with major localised problems	
PRINCIPAL VULNERABILITY:	Extensive animal burrowing	TREND:	Declining	
OWNER TYPE:	Government or Agency	CONTACT:	Principal Heritage at Risk Adviser	
	8-11-7		0117 975 0700	

- A Immediate risk of further rapid deterioration or loss of fabric; no solution agreed.

  B Immediate risk of further rapid deterioration or loss of fabric; solution agreed but not yet implemented.
- C Slow decay; no solution agreed.
- D Slow decay; solution agreed but not yet implemented.
- E Under repair or in fair to good repair, but no user identified; or under threat of vacancy with no obvious new user (applicable only to buildings capable of beneficial use).
- F Repair scheme in progress and (where applicable) end use or user identified; functionally redundant buildings with new use agreed but not yet implemented.

### ABBREVIATIONS

SITE NAME:	Enclosed Iron Age farmstead 450m south o	of Down Barn on E	Bishop's Cannings Down, Bishops Cannir
DESIGNATION:	Scheduled Monument (No.1013230)	CONDITION:	Extensive significant problems
PRINCIPAL VULNERABILITY:	Arable ploughing	TREND:	Unknown
OWNER TYPE:	Government or Agency	CONTACT:	Principal Heritage at Risk Adviser 0117 975 0700
SITE NAME:	Four bowl barrows forming part of a ceme Bishops Cannings	etery 270m east of	long barrow on Roughridge Hill,
DESIGNATION:	Scheduled Monument (No.1014027)	CONDITION:	Extensive significant problems
PRINCIPAL VULNERABILITY:	Arable ploughing	TREND:	Unknown
OWNER TYPE:	Government or Agency	CONTACT:	Principal Heritage at Risk Adviser 0117 975 0700
SITE NAME:	Group of small enclosures on Horton Dov Bishops Cannings	wn, 910m north eas	st of Easton Down long barrow,
DESIGNATION:	Scheduled Monument (No.1014561)	CONDITION:	Extensive significant problems
PRINCIPAL VULNERABILITY:	Arable ploughing	TREND:	Unknown
OWNER TYPE:	Government or Agency	CONTACT:	Principal Heritage at Risk Adviser 0117 975 0700
SITE NAME:	Group of three bowl barrows 250m north	east of Shepherds	' Shore, Bishops Cannings
DESIGNATION:	Scheduled Monument (No.1013232)	CONDITION:	Extensive significant problems
PRINCIPAL VULNERABILITY:	Arable ploughing	TREND:	Unknown
OWNER TYPE:	Government or Agency	CONTACT:	Principal Heritage at Risk Adviser 0117 975 0700
SITE NAME:	Kitchen Barrow: a long barrow on Kitchen	Barrow Hill, Bisho	pps Cannings
DESIGNATION:	Scheduled Monument (No.1012519)	CONDITION:	Generally unsatisfactory
	` '		with major localised problems
PRINCIPAL VULNERABILITY:	Extensive animal burrowing	TREND:	Declining
OWNER TYPE:	Government or Agency	CONTACT:	Principal Heritage at Risk Adviser 0117 975 0700
SITE NAME:	Linear earthworks forming part of a field s	ystem on Bishop's	Cannings Down, Bishops Cannings
DESIGNATION:	Scheduled Monument (No.1013233)	CONDITION:	Generally satisfactory but with significant localised problems
PRINCIPAL VULNERABILITY:	Arable ploughing	TREND:	Unknown
OWNER TYPE:	Government or Agency	CONTACT:	Principal Heritage at Risk Adviser 0117 975 0700
SITE NAME:	Long barrow 650m WSW of Shepherds' Sh	nore, Bishops Cann	ings
DESIGNATION:	Scheduled Monument (No.1014030)	CONDITION:	Extensive significant problems
PRINCIPAL VULNERABILITY:	Arable ploughing	TREND:	Unknown
OWNER TYPE:	Government or Agency	CONTACT:	Principal Heritage at Risk Adviser 0117 975 0700
SITE NAME:	Long barrow on Easton Down, Bishops Ca	nnings	
DESIGNATION:	Scheduled Monument (No.1013366)	CONDITION:	Generally satisfactory but with significant localised problems
PRINCIPAL VULNERABILITY:	Extensive animal burrowing	TREND:	Declining
OWNER TYPE:	Government or Agency	CONTACT:	Principal Heritage at Risk Adviser 0117 975 0700

- A Immediate risk of further rapid deterioration or loss of fabric; no solution agreed.

  B Immediate risk of further rapid deterioration or loss of fabric; solution agreed but not yet implemented.
- C Slow decay; no solution agreed.
- D Slow decay; solution agreed but not yet implemented.
- E Under repair or in fair to good repair, but no user identified; or under threat of vacancy with no obvious new user (applicable only to buildings capable of beneficial use).
- F Repair scheme in progress and (where applicable) end use or user identified; functionally redundant buildings with new use agreed but not yet implemented.

SITE NAME:	Long barrow on Horton Down, Bishops C	annings	
DESIGNATION:	Scheduled Monument (No.1013141)	CONDITION:	Extensive significant problems
PRINCIPAL VULNERABILITY:	Arable ploughing	TREND:	Unknown
OWNER TYPE:	Government or Agency	CONTACT:	Principal Heritage at Risk Adviser 0117 975 0700
SITE NAME:	Roundway Hill Farm round barrows, Bisho	ps Cannings	
DESIGNATION:	Scheduled Monument (No.1004773)	CONDITION:	Extensive significant problems
PRINCIPAL VULNERABILITY:	Arable ploughing	TREND:	Declining
OWNER TYPE:	Private	CONTACT:	Principal Heritage at Risk Adviser 0117 975 0700
SITE NAME:	Saucer barrow 600m west of Beckhampton	n Buildings, Bishop	s Cannings
DESIGNATION:	Scheduled Monument (No.1012193)	CONDITION:	Extensive significant problems
PRINCIPAL VULNERABILITY:	Arable ploughing	TREND:	Unknown
OWNER TYPE:	Government or Agency	CONTACT:	Principal Heritage at Risk Adviser
SITE NAME:	Saucer barrow on North Down, Bishops C	Cannings	
DESIGNATION:	Scheduled Monument (No.1012627)	CONDITION:	Extensive significant problems
PRINCIPAL VULNERABILITY:	Arable ploughing	TREND:	Unknown
OWNER TYPE:	Government or Agency	CONTACT:	Principal Heritage at Risk Adviser 0117 975 0700
SITE NAME:	Square enclosure 350m north of Wansdyk	e on Bishop's Canı	nings Down, Bishops Cannings
DESIGNATION:	Scheduled Monument (No.1013231)	CONDITION:	Extensive significant problems
PRINCIPAL VULNERABILITY:	Arable ploughing	TREND:	Unknown
OWNER TYPE:	Government or Agency	CONTACT:	Principal Heritage at Risk Adviser 0117 975 0700
SITE NAME:	Two saucer barrows and a pair of bowl bar forming part of a round barrow cemetery		
DESIGNATION:	Scheduled Monument (No.1012982)	CONDITION:	Extensive significant problems
PRINCIPAL VULNERABILITY:	Arable clipping	TREND:	Unknown
OWNER TYPE:	Government or Agency	CONTACT:	Principal Heritage at Risk Adviser 0117 975 0700
SITE NAME:	Croucheston Down Barn round barrow, Bi	ishopstone	
DESIGNATION:	Scheduled Monument (No.1004772)	CONDITION:	Extensive significant problems
PRINCIPAL VULNERABILITY:	Arable ploughing	TREND:	Declining
	Private	CONTACT:	Principal Heritage at Risk Adviser
OWNER TYPE:			0117 975 0700
OWNER TYPE:			
	Knighton Roman road (stretching from Re	ddish Gore to rese	ervoir), Bishopstone
OWNER TYPE:  SITE NAME:  DESIGNATION:	Knighton Roman road (stretching from Red Scheduled Monument (No.1003728)	ddish Gore to rese	ervoir), Bishopstone  Generally unsatisfactory  with major localised problems
SITE NAME:			Generally unsatisfactory

- A Immediate risk of further rapid deterioration or loss of fabric; no solution agreed.

  B Immediate risk of further rapid deterioration or loss of fabric; solution agreed but not yet implemented.
- C Slow decay; no solution agreed.
- D Slow decay; solution agreed but not yet implemented.
- E Under repair or in fair to good repair, but no user identified; or under threat of vacancy with no obvious new user (applicable only to buildings capable of beneficial use).
- F Repair scheme in progress and (where applicable) end use or user identified; functionally redundant buildings with new use agreed but not yet implemented.

### ABBREVIATIONS

SITE NAME:	Bowl barrow 85m north of Bishopstrow H	ouse, Bishopstrow	′
designation:	Scheduled Monument (No.1019507)	CONDITION:	Generally unsatisfactory with major localised problems
PRINCIPAL VULNERABILITY:	Extensive animal burrowing	TREND:	Declining
OWNER TYPE:	Private	CONTACT:	Principal Heritage at Risk Adviser 0117 975 0700
ITE NAME:	Enclosure and linear earthworks between	Bishopstrow Dow	n and South Down Sleight, Bishopstr
DESIGNATION:	Scheduled Monument (No.1010283)	CONDITION:	Generally unsatisfactory with major localised problems
PRINCIPAL VULNERABILITY:	Extensive vehicle damage/erosion	TREND:	Declining
OWNER TYPE:	Government or Agency	CONTACT:	Principal Heritage at Risk Adviser 0117 975 0700
SITE NAME:	Woodminton Down round barrow, Bower	Chalke	
DESIGNATION:	Scheduled Monument (No.1003729)	CONDITION:	Extensive significant problems
PRINCIPAL VULNERABILITY:	Arable ploughing	TREND:	Unknown
OWNER TYPE:	Private	CONTACT:	Principal Heritage at Risk Adviser 0117 975 0700
SITE NAME:	Corton long barrow, Boyton		
DESIGNATION:	Scheduled Monument (No.1010518)	CONDITION:	Generally unsatisfactory with major localised problems
PRINCIPAL VULNERABILITY:	Scrub/tree growth	TREND:	Declining
OWNER TYPE:	Private	CONTACT:	Principal Heritage at Risk Adviser 0117 975 0700
SITE NAME:	Long barrow 250m east of Boyton Field Ba	ırn, Boyton	
DESIGNATION:	Scheduled Monument (No.1010520)	CONDITION:	Extensive significant problems
PRINCIPAL VULNERABILITY:	Arable clipping	TREND:	Unknown
OWNER TYPE:	Private	CONTACT:	Principal Heritage at Risk Adviser 0117 975 0700
SITE NAME:	Scrubbed Oak enclosure and linear bounda	ary earthwork, Boy	yton
DESIGNATION:	Scheduled Monument (No.1017713)	CONDITION:	Generally unsatisfactory with major localised problems
PRINCIPAL VULNERABILITY:	Plant growth	TREND:	Declining
OWNER TYPE:	Private	CONTACT:	Principal Heritage at Risk Adviser 0117 975 0700
SITE NAME:	Bowl barrow on Cold Kitchen Hill, 740m r	north east of Seagr	ram's Barn, Brixton Deverill
DESIGNATION:	Scheduled Monument (No.1016908)	CONDITION:	Generally unsatisfactory with major localised problems
PRINCIPAL VULNERABILITY:	Arable ploughing	TREND:	Unknown
OWNER TYPE:	Private	CONTACT:	Principal Heritage at Risk Adviser 0117 975 0700
SITE NAME:	Bowl barrow on Cold Kitchen Hill, 910m n	orth east of Seagr	am's Barn, Brixton Deverill
DESIGNATION:	Scheduled Monument (No.1016909)	CONDITION:	Extensive significant problems
PRINCIPAL VULNERABILITY:	Arable ploughing	TREND:	Unknown
OWNER TYPE:	Private	CONTACT:	Principal Heritage at Risk Adviser 0117 975 0700
RIORITY (FOR BUILDINGS)			ABBREVIATIONS

- A Immediate risk of further rapid deterioration or loss of fabric; no solution agreed.

  B Immediate risk of further rapid deterioration or loss of fabric; solution agreed but not yet implemented.
- C Slow decay; no solution agreed.
- D Slow decay; solution agreed but not yet implemented.
- E Under repair or in fair to good repair, but no user identified; or under threat of vacancy with no obvious new user (applicable only to buildings capable of beneficial use).
- F Repair scheme in progress and (where applicable) end use or user identified; functionally redundant buildings with new use agreed but not yet implemented.

## NOTE: 2011 priority categories are given in brackets.

### ABBREVIATIONS

SITE NAME:	Long barrow on Pertwood Down, I400m n	orth west of Low	er Pertwood, Brixton Deverill
DESIGNATION:	Scheduled Monument (No.1010463)	CONDITION:	Generally satisfactory
			but with significant localised problems
PRINCIPAL VULNERABILITY:	Extensive animal burrowing	TREND:	Declining
OWNER TYPE:	Private	CONTACT:	Principal Heritage at Risk Adviser
			0117 975 0700
TITE NAME:	Knowle Hill round barrow, Broad Chalke		
DESIGNATION:	Scheduled Monument (No.1003033)	CONDITION:	Extensive significant problems
PRINCIPAL VULNERABILITY:	Arable ploughing	TREND:	Unknown
OWNER TYPE:	Private	CONTACT:	Principal Heritage at Risk Adviser
			0117 975 0700
SITE NAME:	Round barrow 860yds (786m) south east o	of Knighton Hill Bu	ildings, Broad Chalke
DESIGNATION:	Scheduled Monument (No.1004771)	CONDITION:	Generally unsatisfactory
			with major localised problems
PRINCIPAL VULNERABILITY:	Arable clipping	TREND:	Declining
OWNER TYPE:	Private	CONTACT:	Principal Heritage at Risk Adviser
			0117 975 0700
SITE NAME:	Roman road in Spye Park, Bromham		
DESIGNATION:	Scheduled Monument (No.1003010)	CONDITION:	Generally unsatisfactory
			with major localised problems
RINCIPAL VULNERABILITY:	Arable clipping	TREND:	Improving
OWNER TYPE:	Private	CONTACT:	Principal Heritage at Risk Adviser
			0117 975 0700
SITE NAME:	Bell barrow 770m north west of New Barr	n, Bulford	
DESIGNATION:	Scheduled Monument (No.1015216)	CONDITION:	Generally unsatisfactory
			with major localised problems
RINCIPAL VULNERABILITY:	Arable clipping	TREND:	Unknown
OWNER TYPE:	Private	CONTACT:	Principal Heritage at Risk Adviser
			0117 975 0700
ITE NAME:	Bowl barrow: one of a group of round barr	ows south of Bulf	ord, Bulford
DESIGNATION:	Scheduled Monument (No.1009564)	CONDITION:	Generally unsatisfactory
	·		with major localised problems
PRINCIPAL VULNERABILITY:	Arable ploughing	TREND:	Declining
OWNER TYPE:	Government or Agency	CONTACT:	Principal Heritage at Risk Adviser
			0117 975 0700
SITE NAME:	Bowl barrow: one of a group of round barr	rows south of Bulf	ord, Bulford
DESIGNATION:	Scheduled Monument (No.1009605)	CONDITION:	Generally unsatisfactory
Color Willow	Saledaled Floridine (140.1007003)	CONDITION.	with major localised problems
	Arable ploughing	TREND:	Declining
RINCIPAL VUI NFRABII ITY:			
PRINCIPAL VULNERABILITY:  DWNER TYPE:	Government or Agency	CONTACT:	Principal Heritage at Risk Adviser

- A Immediate risk of further rapid deterioration or loss of fabric; no solution agreed.

  B Immediate risk of further rapid deterioration or loss of fabric; solution agreed but not yet implemented.
- C Slow decay; no solution agreed.
- D Slow decay; solution agreed but not yet implemented.
- E Under repair or in fair to good repair, but no user identified; or under threat of vacancy with no obvious new user (applicable only to buildings capable of beneficial use).
- F Repair scheme in progress and (where applicable) end use or user identified; functionally redundant buildings with new use agreed but not yet implemented.

ITE NAME:	Bowl barrow: one of a group of round barr	rows south of Bulf	ord, Bulford
DESIGNATION:	Scheduled Monument (No.1009545)	CONDITION:	Extensive significant problems
RINCIPAL VULNERABILITY:	Arable ploughing	TREND:	Declining
OWNER TYPE:	Government or Agency	CONTACT:	Principal Heritage at Risk Adviser
			0117 975 0700
TE NAME:	Bowl barrow: one of a group of round barr	rows south of Bulf	ord, Bulford
DESIGNATION:	Scheduled Monument (No.1009602)	CONDITION:	Extensive significant problems
RINCIPAL VULNERABILITY:	Arable ploughing	TREND:	Declining
OWNER TYPE:	Government or Agency	CONTACT:	Principal Heritage at Risk Adviser 0117 975 0700
ITE NAME:	Bowl barrow: one of a group of round barr	rows south of Bulf	ord, Bulford
DESIGNATION:	Scheduled Monument (No.1009604)	CONDITION:	Extensive significant problems
RINCIPAL VULNERABILITY:	Arable ploughing	TREND:	Declining
WNER TYPE:	Government or Agency	CONTACT:	Principal Heritage at Risk Adviser 0117 975 0700
ITE NAME:	Nuthills Roman villa, Calne Without		
DESIGNATION:	Scheduled Monument (No.1004723)	CONDITION:	Extensive significant problems
RINCIPAL VULNERABILITY:	Arable ploughing	TREND:	Declining
OWNER TYPE:	Private	CONTACT:	Principal Heritage at Risk Adviser 0117 975 0700
			0117 973 0700
ITE NAME:	Long barrow 240m south west of Green B	arrow Farm, Castl	
ITE NAME: DESIGNATION:	Long barrow 240m south west of Green B Scheduled Monument (No.1018419)	arrow Farm, Castl	
			e Combe
DESIGNATION:	Scheduled Monument (No.1018419)	CONDITION:	e Combe  Extensive significant problems  Declining
DESIGNATION: RINCIPAL VULNERABILITY:	Scheduled Monument (No.1018419)  Arable ploughing	CONDITION: TREND: CONTACT:	e Combe  Extensive significant problems  Declining  Principal Heritage at Risk Adviser  0117 975 0700
DESIGNATION: RINCIPAL VULNERABILITY: DWNER TYPE:	Scheduled Monument (No.1018419) Arable ploughing Private	CONDITION: TREND: CONTACT:	e Combe  Extensive significant problems  Declining  Principal Heritage at Risk Adviser  0117 975 0700
DESIGNATION: RINCIPAL VULNERABILITY: DWNER TYPE: ITE NAME:	Scheduled Monument (No.1018419) Arable ploughing Private  Bowl barrow 190m north east of Nolands 1	condition: TREND: CONTACT: Farm, Yatesbury, Cl	e Combe  Extensive significant problems Declining Principal Heritage at Risk Adviser 0117 975 0700  herhill Extensive significant problems Unknown
DESIGNATION: RINCIPAL VULNERABILITY: DWINER TYPE:  ITE NAME: DESIGNATION:	Scheduled Monument (No.1018419) Arable ploughing Private  Bowl barrow 190m north east of Nolands I Scheduled Monument (No.1015808)	condition:  TREND:  CONTACT:  Farm, Yatesbury, Cl	e Combe  Extensive significant problems Declining Principal Heritage at Risk Adviser 0117 975 0700  herhill Extensive significant problems Unknown
DESIGNATION: RINCIPAL VULNERABILITY: DWNER TYPE:  ITE NAME: DESIGNATION: RINCIPAL VULNERABILITY:	Scheduled Monument (No.1018419) Arable ploughing Private  Bowl barrow 190m north east of Nolands I Scheduled Monument (No.1015808) Arable ploughing	condition: TREND: CONTACT:  Farm, Yatesbury, Cl CONDITION: TREND: CONTACT:	e Combe  Extensive significant problems Declining Principal Heritage at Risk Adviser 0117 975 0700  herhill  Extensive significant problems Unknown Principal Heritage at Risk Adviser 0117 975 0700
DESIGNATION: RINCIPAL VULNERABILITY: DWNER TYPE:  ITE NAME: DESIGNATION: RINCIPAL VULNERABILITY: DWNER TYPE:	Scheduled Monument (No.1018419) Arable ploughing Private  Bowl barrow 190m north east of Nolands I Scheduled Monument (No.1015808) Arable ploughing Private	condition: TREND: CONTACT:  Farm, Yatesbury, Cl CONDITION: TREND: CONTACT:	e Combe  Extensive significant problems Declining Principal Heritage at Risk Adviser 0117 975 0700  herhill  Extensive significant problems Unknown Principal Heritage at Risk Adviser 0117 975 0700
DESIGNATION: RINCIPAL VULNERABILITY: DWNER TYPE:  ITE NAME: DESIGNATION: RINCIPAL VULNERABILITY: DWNER TYPE:	Scheduled Monument (No.1018419) Arable ploughing Private  Bowl barrow 190m north east of Nolands I Scheduled Monument (No.1015808) Arable ploughing Private  Bowl barrow 350m north east of White H	CONDITION: TREND: CONTACT:  Farm, Yatesbury, Cl CONDITION: TREND: CONTACT:  Orse Plantation, C	e Combe  Extensive significant problems Declining Principal Heritage at Risk Adviser 0117 975 0700  herhill  Extensive significant problems Unknown Principal Heritage at Risk Adviser 0117 975 0700  herhill  Generally unsatisfactory
ESIGNATION:  RINCIPAL VULNERABILITY:  WHER TYPE:  TE NAME:  ESIGNATION:  TE NAME:  TE NAME:  TE NAME:  ESIGNATION:  TE NAME:  TE NAME:  ESIGNATION:	Scheduled Monument (No.1018419) Arable ploughing Private  Bowl barrow 190m north east of Nolands I Scheduled Monument (No.1015808) Arable ploughing Private  Bowl barrow 350m north east of White H Scheduled Monument (No.1010134)	CONDITION: TREND: CONTACT:  Farm, Yatesbury, Cl CONDITION: TREND: CONTACT:  orse Plantation, C CONDITION:	e Combe  Extensive significant problems Declining Principal Heritage at Risk Adviser 0117 975 0700  herhill  Extensive significant problems Unknown Principal Heritage at Risk Adviser 0117 975 0700  herhill  Generally unsatisfactory with major localised problems
DESIGNATION: RINCIPAL VULNERABILITY: DWNER TYPE:  ITE NAME: DESIGNATION: RINCIPAL VULNERABILITY: DWNER TYPE:  ITE NAME: DESIGNATION:	Scheduled Monument (No.1018419) Arable ploughing Private  Bowl barrow 190m north east of Nolands I Scheduled Monument (No.1015808) Arable ploughing Private  Bowl barrow 350m north east of White H Scheduled Monument (No.1010134)  Arable clipping	CONDITION: TREND: CONTACT:  Farm, Yatesbury, Cl CONDITION: TREND: CONTACT:  orse Plantation, C CONDITION: TREND:	e Combe  Extensive significant problems Declining Principal Heritage at Risk Adviser 0117 975 0700  herhill  Extensive significant problems Unknown Principal Heritage at Risk Adviser 0117 975 0700  herhill  Generally unsatisfactory with major localised problems Declining
DESIGNATION: RINCIPAL VULNERABILITY: DWNER TYPE:  ITE NAME: DESIGNATION: RINCIPAL VULNERABILITY: DESIGNATION: RINCIPAL VULNERABILITY: PESIGNATION: RINCIPAL VULNERABILITY:	Scheduled Monument (No.1018419) Arable ploughing Private  Bowl barrow 190m north east of Nolands I Scheduled Monument (No.1015808) Arable ploughing Private  Bowl barrow 350m north east of White H Scheduled Monument (No.1010134)  Arable clipping	CONDITION: TREND: CONTACT:  Farm, Yatesbury, Cl CONDITION: TREND: CONTACT:  Orse Plantation, C CONDITION: TREND: CONTACT:	e Combe  Extensive significant problems Declining Principal Heritage at Risk Adviser 0117 975 0700  herhill  Extensive significant problems Unknown Principal Heritage at Risk Adviser 0117 975 0700  herhill  Generally unsatisfactory with major localised problems Declining Principal Heritage at Risk Adviser
DESIGNATION: RINCIPAL VULNERABILITY: DWNER TYPE:  ITE NAME: DESIGNATION: RINCIPAL VULNERABILITY: DWNER TYPE:  ITE NAME: DESIGNATION: RINCIPAL VULNERABILITY: DWNER TYPE:	Scheduled Monument (No.1018419) Arable ploughing Private  Bowl barrow 190m north east of Nolands I Scheduled Monument (No.1015808) Arable ploughing Private  Bowl barrow 350m north east of White H Scheduled Monument (No.1010134)  Arable clipping Private	CONDITION: TREND: CONTACT:  Farm, Yatesbury, Cl CONDITION: TREND: CONTACT:  Orse Plantation, C CONDITION: TREND: CONTACT:	e Combe  Extensive significant problems Declining Principal Heritage at Risk Adviser 0117 975 0700  herhill  Extensive significant problems Unknown Principal Heritage at Risk Adviser 0117 975 0700  herhill  Generally unsatisfactory with major localised problems Declining Principal Heritage at Risk Adviser
DESIGNATION: RINCIPAL VULNERABILITY: DWNER TYPE:  ITE NAME: DESIGNATION: RINCIPAL VULNERABILITY: DWNER TYPE:  ITE NAME: DESIGNATION: RINCIPAL VULNERABILITY: DWNER TYPE:	Scheduled Monument (No.1018419) Arable ploughing Private  Bowl barrow 190m north east of Nolands II Scheduled Monument (No.1015808) Arable ploughing Private  Bowl barrow 350m north east of White H Scheduled Monument (No.1010134)  Arable clipping Private  Bowl barrow 700m south east of Field Bar	CONDITION: TREND: CONTACT:  Farm, Yatesbury, Cl CONDITION: TREND: CONTACT:  Orse Plantation, C CONDITION: TREND: CONTACT:	e Combe  Extensive significant problems Declining Principal Heritage at Risk Adviser 0117 975 0700  herhill  Extensive significant problems Unknown Principal Heritage at Risk Adviser 0117 975 0700  herhill  Generally unsatisfactory with major localised problems Declining Principal Heritage at Risk Adviser 0117 975 0700
DESIGNATION: RINCIPAL VULNERABILITY: DWNER TYPE:  ITE NAME: DESIGNATION: RINCIPAL VULNERABILITY: DWNER TYPE:  ITE NAME: DESIGNATION: RINCIPAL VULNERABILITY: DWNER TYPE:	Scheduled Monument (No.1018419) Arable ploughing Private  Bowl barrow 190m north east of Nolands II Scheduled Monument (No.1015808) Arable ploughing Private  Bowl barrow 350m north east of White H Scheduled Monument (No.1010134)  Arable clipping Private  Bowl barrow 700m south east of Field Barrow Scheduled Monument (No.1015937)	CONDITION: TREND: CONTACT:  Farm, Yatesbury, Cl  CONDITION: TREND: CONTACT:  Orse Plantation, C  CONDITION: TREND: CONTACT:	e Combe  Extensive significant problems Declining Principal Heritage at Risk Adviser 0117 975 0700  herhill  Extensive significant problems Unknown Principal Heritage at Risk Adviser 0117 975 0700  herhill  Generally unsatisfactory with major localised problems Declining Principal Heritage at Risk Adviser 0117 975 0700  Extensive significant problems

- A Immediate risk of further rapid deterioration or loss of fabric; no solution agreed.

  B Immediate risk of further rapid deterioration or loss of fabric; solution agreed but not yet implemented.
- C Slow decay; no solution agreed.
- D Slow decay; solution agreed but not yet implemented.
- E Under repair or in fair to good repair, but no user identified; or under threat of vacancy with no obvious new user (applicable only to buildings capable of beneficial use).
- F Repair scheme in progress and (where applicable) end use or user identified; functionally redundant buildings with new use agreed but not yet implemented.

CA LB LPA NP RPG SM UA WHS

Arable ploughing Private Connect Principal Heritage at Risk Adviser 0117 975 0700  Bowl Barrow, part of the round barrow cemetery south of Codford Down, Codford Connections of Codford Down, Codford Code of	SITE NAME:	Fussell's long barrow, Clarendon Park		
менения манежения менения мен	DESIGNATION:	Scheduled Monument (No.1005611)	CONDITION:	Extensive significant problems
Bowl Barrow, part of the round barrow cemetery south of Codford Down, Codford  DEGISTATION.  Scheduled Monument (No.1016557)  CONDITION  Private  Three bowl barrows in Colerne Park, 450m north of Keeper's Cottage, Colerne  DEGISTATION.  Scheduled Monument (No.1010758)  Scheduled Monument (No.1010758)  CONDITION  Private  Three bowl barrows in Colerne Park, 450m north of Keeper's Cottage, Colerne  DEGISTATION.  Scheduled Monument (No.1010758)  CONDITION  Private  Three bowl barrow on Wick Down, Collingbourne Ducis  DESIGNATION.  Scheduled Monument (No.1012510)  CONDITION  Scheduled Monument (No.1012510)  CONDITION  Generally unsatisfactory with major localised problems  Private  Bowl barrow on Wick Down, Collingbourne Ducis  DESIGNATION.  Scheduled Monument (No.1012510)  CONDITION  Generally unsatisfactory with major localised problems  Unknown  U	PRINCIPAL VULNERABILITY:	Arable ploughing	TREND:	Unknown
Extensive significant problems  Private CONTACT. Principal Heritage at Risk Adviser ONNERTIFE  Three bowl barrows in Colerne Park, 450m north of Keeper's Cottage, Colerne DISCONATION. Scheduled Monument (No.1010758)  CONTACT. Principal Heritage at Risk Adviser O117 975 0700  Three bowl barrows in Colerne Park, 450m north of Keeper's Cottage, Colerne DISCONATION. Scheduled Monument (No.1010758)  CONDITION. Generally unsatisfactory with major localised problems Unknown ONNERTIFE  Bowl barrow on Wick Down, Collingbourne Ducis  Stename. Bowl barrow on Wick Down, Collingbourne Ducis  Scheduled Monument (No.1012510)  CONDITION. Generally unsatisfactory with major localised problems Unknown ONNERTIFE  Bowl barrow on Wick Down, Collingbourne Ducis  CONTICT. Private  CONTICT. Private  CONTICT. Private  CONTICT. Private  CONTICT. Private  Bowl barrow 650m east of Summer Down Farm, Collingbourne Kingston  CONTICT. Private  CONTICT. Private  CONTICT. Private  Bowl barrow 650m east of Summer Down Farm, Collingbourne Kingston  CONTICT. Private  CONTICT.	OWNER TYPE:	Private	CONTACT:	
Private Private CONTROL Unknown ONNERTIVE Private CONTROL Unknown ONNERTIVE Private CONTROL Unknown ONNERTIVE Private CONTROL Principal Heritage at Risk Adviser O117 975 0700  STEENAME Three bowl barrows in Colerne Park, 450m north of Keeper's Cottage, Colerne Generally unsatisfactory with major localised problems Unknown CONTROL Private Unknown Private Unknown Private Unknown Private Unknown Private Unknown Private Private CONTROL Private Private CONTROL Private Private Unknown Unknown Private Unknown Private Unknown Private Unknown Private Unknown Private Unknown Private Unknown Unknown Unknown Unknown Unknown Private Unknown Private Unknown Un	SITE NAME:	Bowl Barrow, part of the round barrow ce	metery south of C	Codford Down, Codford
Private CONTRET Principal Heritage at Risk Adviser 0117 975 0700  STENAMS: Three bowl barrows in Colerne Park, 450m north of Keeper's Cottage, Colerne  Scheduled Monument (No.1010758) CONDITION: Generally unsatisfactory with major localised problems  Marable clipping TREND: Unknown  Private CONTRET: Private CONTRET: Private Private  Scheduled Monument (No.1012510) CONDITION: Generally unsatisfactory with major localised problems  MINIORIAN CONTRET: Private CONTRET: Private Private Private CONTRET: Private Private Private Private Private CONTRET: Private Privat	DESIGNATION:	Scheduled Monument (No.1016557)	CONDITION:	Extensive significant problems
Three bowl barrows in Colerne Park, 450m north of Keeper's Cottage, Colerne  DESCNATION  Scheduled Monument (No.1010758)  CONDINE  Arable clipping  TREND  CONDINE  Private  Bowl barrow on Wick Down, Collingbourne Ducis  DESCNATION  Scheduled Monument (No.1012510)  CONDINE  Bowl barrow on Wick Down, Collingbourne Ducis  DESCNATION  Scheduled Monument (No.1012510)  CONDINE  Private  Bowl barrow on Wick Down, Collingbourne Ducis  DESCNATION  Scheduled Monument (No.1012510)  CONDINE  Private  CONTACT  Principal Heritage at Risk Adviser  Unknown  Principal Heritage at Risk Adviser  0117 975 0700  Arable clipping  TREND  CONTACT  Principal Heritage at Risk Adviser  0117 975 0700  TREND  CONTACT  Private  CONTACT  Principal Heritage at Risk Adviser  0117 975 0700  TREND  CONTACT  OTTO 975 0700  TREND  CONTACT  Principal Heritage at Risk Adviser  0117 975 0700  TREND  CONTACT  Principal Heritage at Risk Adviser  0117 975 0700  TREND  CONTACT  Principal Heritage at Risk Adviser  0117 975 0700  TREND  CONTACT  Principal Heritage at Risk Adviser  0117 975 0700  TREND  CONTACT  Principal Heritage at Risk Adviser  0117 975 0700  TREND  CONTACT  Principal Heritage at Risk Adviser  0117 975 0700  TREND  CONTACT  Principal Heritage at Risk Adviser  0117 975 0700  TREND  CONTACT  Principal Heritage at Risk Adviser  0117 975 0700  TREND  CONTACT  Principal Heritage at Risk Adviser  0117 975 0700  TREND  CONTACT  Principal Heritage at Risk Adviser  0117 975 0700  TREND  CONTACT  Principal Heritage at Risk Adviser  OTHER DESCNATION  CONTACT  Principal Heritage at	PRINCIPAL VULNERABILITY:		TREND:	
Scheduled Monument (No.1010758)  CONDITION: Generally unsatisfactory with major localised problems  Arable clipping TIBENS: Unknown  Private CONTRACT: Principal Heritage at Risk Adviser 0117 975 0700  Bowl barrow on Wick Down, Collingbourne Ducis  BESTENAME: Bowl barrow on Wick Down, Collingbourne Ducis  DESIGNATION: Scheduled Monument (No.1012510)  CONDITION: Generally unsatisfactory with major localised problems  Private CONTRACT: Principal Heritage at Risk Adviser 0117 975 0700  Bowl barrow 650m east of Summer Down Farm, Collingbourne Kingston  DESIGNATION: Scheduled Monument (No.1012544)  CONDITION: Generally unsatisfactory with major localised problems  PRINCIPAL VULNERABILITY: Arable clipping TIBENS: Unknown  Private CONTRACT: Principal Heritage at Risk Adviser 0117 975 0700  STEENAME: Crowdown Clump earthwork (Godsbury), Collingbourne Kingston  DESIGNATION: Scheduled Monument (No.1004759)  CONTRACT: Principal Heritage at Risk Adviser 0117 975 0700  STEENAME: Crowdown Clump earthwork (Godsbury), Collingbourne Kingston  DESIGNATION: Scheduled Monument (No.1004759)  CONTRACT: Principal Heritage at Risk Adviser 0117 975 0700  STEENAME: Two bowl barrows 400m south of Summer Down Farm, Collingbourne Kingston  DESIGNATION: Scheduled Monument (No.1012518)  CONTRACT: Principal Heritage at Risk Adviser 0117 975 0700  Two bowl barrows 400m south of Summer Down Farm, Collingbourne Kingston  DESIGNATION: Scheduled Monument (No.1012518)  CONDITION Generally satisfactory but with significant localised problem on the principal Heritage at Risk Adviser 0117 975 0700  Two bowl barrows 400m south of Summer Down Farm, Collingbourne Kingston  DESIGNATION: Scheduled Monument (No.1012518)  CONDITION Generally satisfactory but with significant localised problem Private  CONTRACT: Principal Heritage at Risk Adviser	OWNER TYPE:	Private	CONTACT:	
With major localised problems OWNERTIFIE  Private  Private  Bowl barrow on Wick Down, Collingbourne Ducis  DESIGNATION  Scheduled Monument (No.1012510)  CONTACT:  Principal Heritage at Risk Adviser 0117 975 0700  Generally unsatisfactory with major localised problems  Private  Private  Private  Private  Bowl barrow 650m east of Summer Down Farm, Collingbourne Kingston  DESIGNATION  Scheduled Monument (No.1012544)  CONTACT:  Principal Heritage at Risk Adviser 0117 975 0700  TREND: Unknown  OWNERTIFIE  Bowl barrow 650m east of Summer Down Farm, Collingbourne Kingston  DESIGNATION:  Scheduled Monument (No.1012544)  CONTACT: Principal Heritage at Risk Adviser 0117 975 0700  TREND: Unknown  OWNERTIFIE  Private  CONTACT: Principal Heritage at Risk Adviser 0117 975 0700  STENAME  CONTACT: Principal Heritage at Risk Adviser 0117 975 0700  STENAME  CONTACT: Principal Heritage at Risk Adviser 0117 975 0700  STENAME  CONTACT: Principal Heritage at Risk Adviser 0117 975 0700  STENAME  CONTACT: Principal Heritage at Risk Adviser 0117 975 0700  STENAME  Two bowl barrows 400m south of Summer Down Farm, Collingbourne Kingston  DESIGNATION: Scheduled Monument (No.1012518)  CONTACT: Principal Heritage at Risk Adviser 0117 975 0700  TREND: DESIGNATION: Scheduled Monument (No.1012518)  CONTACT: Principal Heritage at Risk Adviser 0117 975 0700  TREND: DESIGNATION: Scheduled Monument (No.1012518)  CONTACT: Principal Heritage at Risk Adviser 0117 975 0700  TREND: Unknown  Generally unsatisfactory with major localised problems  TREND: DESIGNATION: Scheduled Monument (No.1012518)  CONTACT: Principal Heritage at Risk Adviser 0117 975 0700  TREND: Unknown  Generally satisfactory but with significant localised problems  RENORMANULINERABUTY: Arable clipping  TREND: Unknown  Private	SITE NAME:	Three bowl barrows in Colerne Park, 450n	n north of Keeper	's Cottage, Colerne
Arable clipping TREND: Unknown OWNERTHE: Private CONTACE: Principal Heritage at Risk Adviser 0117 975 0700  SITE NAME: Bowl barrow on Wick Down, Collingbourne Ducis  SESCHANION: Scheduled Monument (No.1012510) CONDITION: Generally unsatisfactory with major localised problems  PRINCIPAL VILINERABILITY: Arable clipping TREND: Unknown OWNERTHE: Private CONTACE: Principal Heritage at Risk Adviser 0117 975 0700  SITE NAME: Bowl barrow 650m east of Summer Down Farm, Collingbourne Kingston  DESCRIPTION: Scheduled Monument (No.1012544) CONDITION: Generally unsatisfactory with major localised problems  PRINCIPAL VILINERABILITY: Arable clipping TREND: Unknown OWNERTHE: Private CONTACE: Principal Heritage at Risk Adviser 0117 975 0700  SITE NAME: Crowdown Clump earthwork (Godsbury), Collingbourne Kingston  DESCRIPTION: Generally unsatisfactory with major localised problems  PRINCIPAL VILINERABILITY: ON THE CONTACE: Principal Heritage at Risk Adviser 0117 975 0700  SITE NAME: Crowdown Clump earthwork (Godsbury), Collingbourne Kingston  DESCRIPTION: Declining OWNERTHE: Private  Two bowl barrows 400m south of Summer Down Farm, Collingbourne Kingston  DESCRIPTION: Generally satisfactory but with significant localised problems  PRINCIPAL VILINERABILITY: Arable clipping TREND: Unknown  PR	DESIGNATION:	Scheduled Monument (No.1010758)	CONDITION:	· · · · · · · · · · · · · · · · · · ·
Private Private Private Principal Heritage at Risk Adviser 0117 975 0700  Settename: Bowl barrow on Wick Down, Collingbourne Ducis  Designation: Scheduled Monument (No.1012510) condition: Generally unsatisfactory with major localised problems  Private Pr				,
Bowl barrow on Wick Down, Collingbourne Ducis  DESIGNATION: Scheduled Monument (No.1012510) CONDTION: Generally unsatisfactory with major localised problems  PRINCIPLA VULNERABILITY: Arable clipping TREND: Unknown  OWNER TIPE: Bowl barrow 650m east of Summer Down Farm, Collingbourne Kingston  DESIGNATION: Scheduled Monument (No.1012544) CONDTION: Generally unsatisfactory with major localised problems  PRINCIPLA VULNERABILITY: Arable clipping TREND: Unknown  OWNER TIPE: Crowdown Clump earthwork (Godsbury), Collingbourne Kingston  DESIGNATION: Scheduled Monument (No.1004759) CONDTION: Generally unsatisfactory with major localised problems  PRINCIPLA VULNERABILITY: Arable clipping TREND: Designation: Generally unsatisfactory with major localised problems  PRINCIPLA VULNERABILITY: Arable clipping TREND: Designation: Generally unsatisfactory with major localised problems  PRINCIPLA VULNERABILITY: Arable clipping TREND: Designation: Generally unsatisfactory with major localised problems  PRINCIPLA VULNERABILITY: Arable clipping TREND: Designation: Generally unsatisfactory but with significant localised problems  DESIGNATION: Scheduled Monument (No.1004759) CONTACT: Principal Heritage at Risk Adviser 0117 975 0700	PRINCIPAL VULNERABILITY:	• • •	TREND:	
Scheduled Monument (No.1012510)  CONDITION: Generally unsatisfactory with major localised problems  PRINCIPAL VULNERABILITY: Arable clipping  Bowl barrow 650m east of Summer Down Farm, Collingbourne Kingston  BESIGNATION: Scheduled Monument (No.1012544)  CONTACT: Principal Heritage at Risk Adviser 0117 975 0700  BESIGNATION: Scheduled Monument (No.1012544)  CONDITION: Generally unsatisfactory with major localised problems  PRINCIPAL VULNERABILITY: Arable clipping  TREND: Unknown  CONTACT: Principal Heritage at Risk Adviser 0117 975 0700  Crowdown Clump earthwork (Godsbury), Collingbourne Kingston  DESIGNATION: Scheduled Monument (No.1004759)  CONDITION: Generally unsatisfactory with major localised problems  PRINCIPAL VULNERABILITY: Arable clipping  TREND: Declining  CONTACT: Principal Heritage at Risk Adviser 0117 975 0700  TREND: Declining  CONTACT: Principal Heritage at Risk Adviser 0117 975 0700  THEND: ONTACT: Principal Heritage at Risk Adviser 0117 975 0700  TWO bowl barrows 400m south of Summer Down Farm, Collingbourne Kingston  DESIGNATION: Scheduled Monument (No.1012518)  CONDITION: Generally satisfactory but with significant localised problems  FRINCIPAL VULNERABILITY: Arable clipping  TREND: Unknown  CONTACT: Principal Heritage at Risk Adviser 0117 975 0700	OWNER TYPE:	Private	CONTACT:	
With major localised problems PRINCIPAL WULNERABILITY: Arable clipping TIMEND: Unknown OWNERTITYPE Private CONTACT: Principal Heritage at Risk Adviser 0117 975 0700  STE NAME: Bowl barrow 650m east of Summer Down Farm, Collingbourne Kingston  DESIGNATION: Scheduled Monument (No.1012544) CONDITION: Generally unsatisfactory with major localised problems  PRINCIPAL WULNERABILITY: Arable clipping TIMEND: Unknown  OWNERTITYPE Private CONTACT: Principal Heritage at Risk Adviser 0117 975 0700  STE NAME: Crowdown Clump earthwork (Godsbury), Collingbourne Kingston  DESIGNATION: Scheduled Monument (No.1004759) CONDITION: Generally unsatisfactory with major localised problems  PRINCIPAL WULNERABILITY: Arable clipping TIMEND: Declining OWNERTITYPE Private CONTACT: Principal Heritage at Risk Adviser 0117 975 0700  STE NAME: Two bowl barrows 400m south of Summer Down Farm, Collingbourne Kingston  DESIGNATION: Scheduled Monument (No.1012518) CONDITION: Generally satisfactory but with significant localised problems  PRINCIPAL WULNERABILITY: Arable clipping TIMEND: Unknown  OWNERTITYPE Private CONTACT: Principal Heritage at Risk Adviser  PRINCIPAL WULNERABILITY: Arable clipping TIMEND: Unknown  OWNERTITYPE Private CONTACT: Principal Heritage at Risk Adviser	SITE NAME:	Bowl barrow on Wick Down, Collingbourn	e Ducis	
PRINCIPAL VULNERABILITY: Arable clipping TREND: Unknown OWNERTYPE Private CONTACT: Principal Heritage at Risk Adviser 0117 975 0700  SITE NAME: Bowl barrow 650m east of Summer Down Farm, Collingbourne Kingston  DESIGNATION: Scheduled Monument (No.1012544) CONDITION: Generally unsatisfactory with major localised problems  PRINCIPAL VULNERABILITY: Arable clipping TREND: Unknown  OWNERTYPE Private CONTACT: Principal Heritage at Risk Adviser 0117 975 0700  SITE NAME: Crowdown Clump earthwork (Godsbury), Collingbourne Kingston  DESIGNATION: Scheduled Monument (No.1004759) CONDITION: Generally unsatisfactory with major localised problems  DESIGNATION: Scheduled Monument (No.1004759) CONDITION: Generally unsatisfactory with major localised problems  Declining  OWNERTYPE Private CONTACT: Principal Heritage at Risk Adviser 0117 975 0700  SITE NAME: Two bowl barrows 400m south of Summer Down Farm, Collingbourne Kingston  DESIGNATION: Scheduled Monument (No.1012518) CONDITION: Generally satisfactory but with significant localised problems  PERINCIPAL VULNERABILITY: Arable clipping TREND: Unknown  OWNERTYPE Private CONTACT: Principal Heritage at Risk Adviser  OWNERTYPE Private CONTACT: Principal Heritage at Risk Adviser	DESIGNATION:	Scheduled Monument (No.1012510)	CONDITION:	Generally unsatisfactory
Bowl barrow 650m east of Summer Down Farm, Collingbourne Kingston  DESIGNATION: Scheduled Monument (No.1012544) CONDITION: Generally unsatisfactory with major localised problems  Private CONTACT: Principal Heritage at Risk Adviser  OTTACT: OTTACT: OTTACT: Principal Heritage at Risk Adviser  OTTACT: OT				with major localised problems
Bowl barrow 650m east of Summer Down Farm, Collingbourne Kingston  DESIGNATION: Scheduled Monument (No.1012544) CONDITION: Generally unsatisfactory with major localised problems  PRINCIPAL VULNERABULTY: Arable clipping TERND: Unknown  DWNERTTYPE Private CONTACT: Principal Heritage at Risk Adviser  0117 975 0700  CTOWNOWN Clump earthwork (Godsbury), Collingbourne Kingston  DESIGNATION: Scheduled Monument (No.1004759) CONDITION: Generally unsatisfactory with major localised problems  PRINCIPAL VULNERABULTY: Arable clipping TERND: Declining  DWNERTTYPE Private CONTACT: Principal Heritage at Risk Adviser  0117 975 0700  Two bowl barrows 400m south of Summer Down Farm, Collingbourne Kingston  DESIGNATION: Scheduled Monument (No.1012518) CONDITION: Generally satisfactory but with significant localised problems  DESIGNATION: Scheduled Monument (No.1012518) CONDITION: Generally satisfactory but with significant localised problems  DESIGNATION: Arable clipping TERND: Unknown  DWNERTTYPE Private CONTACT: Principal Heritage at Risk Adviser  DWNERTTYPE Private CONTACT: Principal Heritage at Risk Adviser	PRINCIPAL VULNERABILITY:	Arable clipping	TREND:	
DESIGNATION:  Scheduled Monument (No.1012544)  CONDITION:  Generally unsatisfactory with major localised problems  PRINCIPAL VULNERABILITY:  Arable clipping  TREND:  Unknown  OUNTACT:  Principal Heritage at Risk Adviser  0117 975 0700  SITE NAME:  Crowdown Clump earthwork (Godsbury), Collingbourne Kingston  DESIGNATION:  Scheduled Monument (No.1004759)  CONDITION:  Generally unsatisfactory with major localised problems  PRINCIPAL VULNERABILITY:  Arable clipping  TREND:  Declining  OWNERTYPE:  Private  Two bowl barrows 400m south of Summer Down Farm, Collingbourne Kingston  DESIGNATION:  Scheduled Monument (No.1012518)  CONDITION:  Generally unsatisfactory with major localised problems  PRINCIPAL VULNERABILITY:  ON TREND:  Declining  OUNTACT:  Principal Heritage at Risk Adviser  0117 975 0700  Two bowl barrows 400m south of Summer Down Farm, Collingbourne Kingston  DESIGNATION:  Scheduled Monument (No.1012518)  CONDITION:  Generally satisfactory but with significant localised problems  PRINCIPAL VULNERABILITY:  Arable clipping  TREND:  Unknown  OWNERTYPE:  Private  CONTACT:  Principal Heritage at Risk Adviser	OWNER TYPE:	Private	CONTACT:	
PRINCIPAL VULNERABILITY: Arable clipping TREND: Unknown OWNER TYPE Private CONTACT: Principal Heritage at Risk Adviser 0117 975 0700  SITE NAME: Crowdown Clump earthwork (Godsbury), Collingbourne Kingston  DESIGNATION: Scheduled Monument (No.1004759) CONDITION: Generally unsatisfactory with major localised problems  PRINCIPAL VULNERABILITY: Arable clipping TREND: Declining  OWNER TYPE Private CONTACT: Principal Heritage at Risk Adviser 0117 975 0700  SITE NAME: Two bowl barrows 400m south of Summer Down Farm, Collingbourne Kingston  DESIGNATION: Scheduled Monument (No.1012518) CONDITION: Generally satisfactory but with significant localised problems  PRINCIPAL VULNERABILITY: Arable clipping TREND: Unknown  OWNER TYPE Private CONTACT: Principal Heritage at Risk Adviser	SITE NAME:	Bowl barrow 650m east of Summer Down	Farm, Collingbou	rne Kingston
PRINCIPAL VULNERABILITY: Arable clipping TREND: Unknown OWNERTYPE Private CONTACT: Principal Heritage at Risk Adviser 0117 975 0700  SITE NAME: Crowdown Clump earthwork (Godsbury), Collingbourne Kingston  DESIGNATION: Scheduled Monument (No.1004759) CONDITION: Generally unsatisfactory with major localised problems  PRINCIPAL VULNERABILITY: Arable clipping TREND: Declining  OWNERTYPE: Private CONTACT: Principal Heritage at Risk Adviser 0117 975 0700  SITE NAME: Two bowl barrows 400m south of Summer Down Farm, Collingbourne Kingston  DESIGNATION: Scheduled Monument (No.1012518) CONDITION: Generally satisfactory but with significant localised problems  PRINCIPAL VULNERABILITY: Arable clipping TREND: Unknown  OWNERTYPE: Private CONTACT: Principal Heritage at Risk Adviser	DESIGNATION:	Scheduled Monument (No.1012544)	CONDITION:	·
OWNERTYPE Private Contact: Principal Heritage at Risk Adviser 0117 975 0700  SITE NAME: Crowdown Clump earthwork (Godsbury), Collingbourne Kingston  DESIGNATION: Scheduled Monument (No.1004759) CONDITION: Generally unsatisfactory with major localised problems  PRINCIPAL VULNERABILITY: Arable clipping TREND: Declining OWNERTYPE Private CONTACT: Principal Heritage at Risk Adviser 0117 975 0700  SITE NAME: Two bowl barrows 400m south of Summer Down Farm, Collingbourne Kingston  DESIGNATION: Scheduled Monument (No.1012518) CONDITION: Generally satisfactory but with significant localised problems  PRINCIPAL VULNERABILITY: Arable clipping TREND: Unknown  OWNERTYPE Private Private Private Private Principal Heritage at Risk Adviser	PRINICIPAL VI II NIERARII ITY	Arable clipping	TRENID:	,
SITE NAME:  Crowdown Clump earthwork (Godsbury), Collingbourne Kingston  DESIGNATION:  Scheduled Monument (No.1004759)  CONDITION:  Generally unsatisfactory with major localised problems  PRINCIPAL VULNERABILITY:  Arable clipping  TREND:  Declining  CONTACT:  Principal Heritage at Risk Adviser  0117 975 0700  SITE NAME:  Two bowl barrows 400m south of Summer Down Farm, Collingbourne Kingston  DESIGNATION:  Scheduled Monument (No.1012518)  CONDITION:  Generally satisfactory but with significant localised problem  PRINCIPAL VULNERABILITY:  Arable clipping  TREND:  Unknown  OWNER TYPE:  Private  CONTACT:  Principal Heritage at Risk Adviser				
DESIGNATION:  Scheduled Monument (No.1004759)  CONDITION:  Generally unsatisfactory with major localised problems  PRINCIPAL VULNERABILITY:  Arable clipping  TREND:  Declining  CONTACT:  Principal Heritage at Risk Adviser  0117 975 0700  Two bowl barrows 400m south of Summer Down Farm, Collingbourne Kingston  DESIGNATION:  Scheduled Monument (No.1012518)  CONDITION:  Generally unsatisfactory  Principal Heritage at Risk Adviser  0117 975 0700  TWO bowl barrows 400m south of Summer Down Farm, Collingbourne Kingston  DESIGNATION:  Scheduled Monument (No.1012518)  CONDITION:  Generally unsatisfactory  Principal Heritage at Risk Adviser  OUTROWN  OWNER TYPE:  Private  CONTACT:  Principal Heritage at Risk Adviser				
with major localised problems  PRINCIPAL VULNERABILITY: Arable clipping TREND: Declining  OWNER TYPE: Private CONTACT: Principal Heritage at Risk Adviser  0117 975 0700  SITE NAME: Two bowl barrows 400m south of Summer Down Farm, Collingbourne Kingston  DESIGNATION: Generally satisfactory but with significant localised problem  PRINCIPAL VULNERABILITY: Arable clipping TREND: Unknown  OWNER TYPE: Private CONTACT: Principal Heritage at Risk Adviser	SITE NAME:	Crowdown Clump earthwork (Godsbury),	Collingbourne Ki	ngston
OWNER TYPE:  Private  CONTACT:  Principal Heritage at Risk Adviser 0117 975 0700  SITE NAME:  Two bowl barrows 400m south of Summer Down Farm, Collingbourne Kingston  DESIGNATION:  Scheduled Monument (No.1012518)  CONDITION:  Generally satisfactory but with significant localised problem  PRINCIPAL VULNERABILITY:  Arable clipping  TREND:  Unknown  OWNER TYPE:  Private  CONTACT:  Principal Heritage at Risk Adviser	DESIGNATION:	Scheduled Monument (No.1004759)	CONDITION:	,
Two bowl barrows 400m south of Summer Down Farm, Collingbourne Kingston  DESIGNATION: Scheduled Monument (No.1012518) CONDITION: Generally satisfactory but with significant localised problem  PRINCIPAL VULNERABILITY: Arable clipping TREND: Unknown  OWNER TYPE: Private CONTACT: Principal Heritage at Risk Adviser	PRINCIPAL VULNERABILITY:	Arable clipping	TREND:	
DESIGNATION:  Scheduled Monument (No.1012518)  CONDITION:  Generally satisfactory but with significant localised problem PRINCIPAL VULNERABILITY:  Arable clipping  TREND:  Unknown  OWNER TYPE:  Principal Heritage at Risk Adviser	OWNER TYPE:	Private	CONTACT:	
but with significant localised problem PRINCIPAL VULNERABILITY: Arable clipping trend: Unknown OWNER TYPE: CONTACT: Principal Heritage at Risk Adviser	SITE NAME:	Two bowl barrows 400m south of Summer	Down Farm, Col	lingbourne Kingston
PRINCIPAL VULNERABILITY: Arable clipping trend: Unknown  OWNER TYPE: CONTACT: Principal Heritage at Risk Adviser	DESIGNATION:	Scheduled Monument (No.1012518)	CONDITION:	Generally satisfactory
OWNERTYPE: Private CONTACT: Principal Heritage at Risk Adviser				but with significant localised problems
	PRINCIPAL VULNERABILITY:	Arable clipping	TREND:	
	OWNER TYPE:	Private	CONTACT:	Principal Heritage at Risk Adviser 0117 975 0700

- A Immediate risk of further rapid deterioration or loss of fabric; no solution agreed.

  B Immediate risk of further rapid deterioration or loss of fabric; solution agreed but not yet implemented.
- C Slow decay; no solution agreed.
- D Slow decay; solution agreed but not yet implemented.
- E Under repair or in fair to good repair, but no user identified; or under threat of vacancy with no obvious new user (applicable only to buildings capable of beneficial use).
- F Repair scheme in progress and (where applicable) end use or user identified; functionally redundant buildings with new use agreed but not yet implemented.

SITE NAME:	Bowl barrow 430m north west of Northdo	own Barn, Coomb	e Bissett
DESIGNATION:	Scheduled Monument (No.1017705)	CONDITION:	Extensive significant problems
PRINCIPAL VULNERABILITY:	Arable ploughing	TREND:	Unknown
OWNER TYPE:	Private	CONTACT:	Principal Heritage at Risk Adviser 0117 975 0700
SITE NAME:	Bowl barrow on Little Toyd Down, 650m s	outh west of Grim	ns Lodge Farm, Coombe Bissett
DESIGNATION:	Scheduled Monument (No.1015704)	CONDITION:	Extensive significant problems
PRINCIPAL VULNERABILITY:	Arable ploughing	TREND:	Unknown
OWNER TYPE:	Private	CONTACT:	Principal Heritage at Risk Adviser 0117 975 0700
SITE NAME:	Moated site and surrounding earthwork er	iclosure, 100m sou	th of Chelworth Farm, Cricklade
DESIGNATION:	Scheduled Monument (No.1013353)	CONDITION:	Generally unsatisfactory with major localised problems
PRINCIPAL VULNERABILITY:	Dumping	TREND:	Declining
OWNER TYPE:	Private	CONTACT:	Principal Heritage at Risk Adviser 0117 975 0700
SITE NAME:	Long barrow on Ashmore Down, 775m no	rth of Ashgrove C	ottages, Donhead St Mary
DESIGNATION:	Scheduled Monument (No.1015938)	CONDITION:	Generally unsatisfactory with major localised problems
PRINCIPAL VULNERABILITY:	Extensive animal burrowing	TREND:	Declining
OWNER TYPE:	Private	CONTACT:	Principal Heritage at Risk Adviser 0117 975 0700
SITE NAME:	Clearbury Down round barrow, Downton		
DESIGNATION:	Scheduled Monument (No.1003003)	CONDITION:	Extensive significant problems
PRINCIPAL VULNERABILITY:	Arable ploughing	TREND:	Unknown
OWNER TYPE:	Private	CONTACT:	Principal Heritage at Risk Adviser 0117 975 0700
SITE NAME:	Long barrow 600yds (550m) south east of	Vanity, Downton	
DESIGNATION:	Scheduled Monument (No.1003004)	CONDITION:	Generally satisfactory but with significant localised problems
PRINCIPAL VULNERABILITY:	Extensive vehicle damage/erosion	TREND:	Declining
OWNER TYPE:	Private	CONTACT:	Principal Heritage at Risk Adviser 0117 975 0700
SITE NAME:	Wick Down round barrow, Downton		
DESIGNATION:	Scheduled Monument (No.1004776)	CONDITION:	Extensive significant problems
PRINCIPAL VULNERABILITY:	Arable ploughing	TREND:	Unknown
OWNER TYPE:	Private	CONTACT:	Principal Heritage at Risk Adviser 0117 975 0700
SITE NAME:	Ogbury camp, Durnford		
DESIGNATION:	Scheduled Monument (No.1005677)	CONDITION:	Generally satisfactory but with significant localised problems
PRINCIPAL VULNERABILITY:	Arable ploughing	TREND:	Improving
OWNER TYPE:	Private	CONTACT:	Principal Heritage at Risk Adviser 0117 975 0700

- A Immediate risk of further rapid deterioration or loss of fabric; no solution agreed.

  B Immediate risk of further rapid deterioration or loss of fabric; solution agreed but not yet implemented.
- C Slow decay; no solution agreed.
- D Slow decay; solution agreed but not yet implemented.
- E Under repair or in fair to good repair, but no user identified; or under threat of vacancy with no obvious new user (applicable only to buildings capable of beneficial use).
- F Repair scheme in progress and (where applicable) end use or user identified; functionally redundant buildings with new use agreed but not yet implemented.

## NOTE: 2011 priority categories are given in brackets.

# ABBREVIATIONS CA LB LPA NP RPG SM UA WHS

OWNERTYPE  Private  Bowl barrow 200m north of East Kennett long barrow forming part of a cemetery, East Kennett DESIGNATION  Scheduled Monument (No.1014038)  CONDITION  Extensive significant problems Unknown OWNERTYPE  Private  CONTROLE  Frincipal Heritage at Risk Adviser 0117 975 0700  STEINAME  Easton Clump settlement, Easton  DESIGNATION  Scheduled Monument (No.1004761)  CONDITION  Extensive significant problems  Declining  Private  CONTROLE  Principal Heritage at Risk Adviser 0117 975 0700  STEINAME  Easton Clump settlement, Easton  DESIGNATION  Scheduled Monument (No.1004761)  CONDITION  Extensive significant problems  Declining  OWNERTYPE  Private  CONTROLE  Principal Heritage at Risk Adviser 0117 975 0700  Extensive significant problems  DESIGNATION  Extensive significant problems  DESIGNATION  Extensive significant problems  Unknown  DESIGNATION  Extensive significant problems  DESIGNATION  Extensive significant problems  Unknown  DESIGNATION  Extensive significant problems  Unknown  DESIGNATION  Extensive significant problems  Unknown  OUT 975 0700  Extensive significant problems  Unknown  DESIGNATION  Extensive significant problems  DESIGNATION  Extensive significant problems  DESIGNATION  Extensive significant problems  Declining  Private  Declining  Private  Declining  Private  Barrow on Fifield Down 700yds (640m) ESE of North Barn, Ebbesborne Wake  DESIGNALULAREABELTY:  Declining  Declining  Private Declining  Declining  Private Declining  Declining	SITE NAME:	Nine round barrows forming a round barro 400m north of the eastern end of The Curs		
Extensive animal burrowing mean Improving Covernment or Agency covernment or Extensive animal burrowing covernment. Government or Agency covernment or Extensive animal burrowing covernment. Principal Heritage at Risk Adviser 0117 975 0700.  Bowl barrow 120m west of East Kennett long barrow forming part of a cemetery, East Kennett or Covernment. Principal Heritage at Risk Adviser 0117 975 0700.  Bowl barrow 200m east of East Kennett long barrow forming part of a barrow cemetery, East Kennet 0117 975 0700.  Bowl barrow 200m east of East Kennett long barrow forming part of a barrow cemetery, East Kennet or 0117 975 0700.  Bowl barrow 200m east of East Kennett long barrow forming part of a barrow cemetery, East Kennet or 0117 975 0700.  Bowl barrow 200m east of East Kennett long barrow forming part of a cemetery, East Kennet or 0117 975 0700.  Bowl barrow 200m north of East Kennett long barrow forming part of a cemetery, East Kennet or 0117 975 0700.  Bowl barrow 200m north of East Kennett long barrow forming part of a cemetery, East Kennet or 0117 975 0700.  Bowl barrow 200m north of East Kennett long barrow forming part of a cemetery, East Kennett or 0117 975 0700.  Bowl barrow 200m north of East Kennett long barrow forming part of a cemetery, East Kennett or 0117 975 0700.  Bowl barrow 200m north of East Kennett long barrow forming part of a cemetery, East Kennett or 0117 975 0700.  Bowl barrow 200m north of East Kennett long barrow forming part of a cemetery, East Kennett or 0117 975 0700.  Bowl barrow 200m north of East Kennett long barrow forming part of a cemetery, East Kennett or 0117 975 0700.  Bowl barrow 200m north of East Kennett long barrow forming part of a cemetery, East Kennett or 0117 975 0700.  Bowl barrow 200m north of East Kennett long barrow forming part of a cemetery, East Kennett or 0117 975 0700.  Bowl barrow 200m north of East Kennett long barrow forming part of a cemetery, East Kennett or 0117 975 0700.  Bowl barrow 200m north of East Kennett long barrow forming part of a cemetery, East Ke	DESIGNATION:	Scheduled Monument (No.1009067)	CONDITION:	
Bowl barrow 120m west of East Kennett long barrow forming part of a cemetery, East Kennett Description of Private	PRINCIPAL VULNERABILITY:	Extensive animal burrowing	TREND:	
Scheduled Monument (No.1014035) conditions. Extensive significant problems owners and a construction of the provide service of the provid	OWNER TYPE:		CONTACT:	
Arable ploughing Private CONDECT Principal Heritage at Risk Adviser 0117 975 0700  Bowl barrow 200m east of East Kennett long barrow forming part of a barrow cemetery, East Kennett Description	SITE NAME:	Bowl barrow I20m west of East Kennett Ior	ng barrow forming	g part of a cemetery, East Kennett
Residence of the control of the cont	DESIGNATION:	Scheduled Monument (No.1014035)	CONDITION:	Extensive significant problems
Bowl barrow 200m east of East Kennett long barrow forming part of a barrow cemetery, East Kennet Separation  Scheduled Monument (No.1014036)  Arable ploughing  TRED: Unknown  Private  Private  Bowl barrow 200m north of East Kennett long barrow forming part of a cemetery, East Kennett Content of the Private of 117 975 0700  Scheduled Monument (No.1014038)  CONDITION  Scheduled Monument (No.1014038)  CONDITION  Frivate  CONDITION  Private  Private  CONTENT  Private  Easton Clump settlement, Easton  Scheduled Monument (No.1004761)  CONDITION  Scheduled Monument (No.1004761)  CONDITION  Frivate  CONTENT  Private  Private  CONTENT  Private  Round barrow on Easton Down, Easton  Scheduled Monument (No.1005693)  CONTENT  Private  Round barrow on Easton Down, Easton  Scheduled Monument (No.1005693)  CONTENT  Private  Round barrow on Easton Down, Easton  Scheduled Monument (No.1005693)  CONTENT  Private  Round barrow on Easton Down, Easton  Scheduled Monument (No.1005693)  CONTENT  Private  Round barrow on Easton Down, Easton  Scheduled Monument (No.1005693)  CONTENT  Private  Round Barrow on Easton Down, Easton  Downskitting  Private  Round Barrow on Easton Down, Easton  Document  Extensive significant problems  Document  Private  Private  Round Barrow on Easton  Private  Round Barrow on Easton  Round Barrow on Easton  Private  Round Barrow on Easton  Round Barrow on Easto	PRINCIPAL VULNERABILITY:	Arable ploughing	TREND:	Unknown
Scheduled Monument (No.1014036) CONDITION EXTENSIVE BOWLD barrow 200m north of East Kennett long barrow forming part of a cemetery, East Kennett DESIGNATION  Scheduled Monument (No.1014038) CONDITION EXTENSIVE BOWLD barrow 200m north of East Kennett long barrow forming part of a cemetery, East Kennett DESIGNATION  Scheduled Monument (No.1014038) CONDITION EXTENSIVE UNknown Private  CONTACT: Principal Heritage at Risk Adviser 0117 975 0700  Extensive significant problems Unknown Private  CONTACT: Principal Heritage at Risk Adviser 0117 975 0700  Extensive significant problems Unknown O117 975 0700  Extensive significant problems CONTACT: Principal Heritage at Risk Adviser 0117 975 0700  Extensive significant problems CONTACT: Principal Heritage at Risk Adviser 0117 975 0700  Extensive significant problems CONTACT: Principal Heritage at Risk Adviser 0117 975 0700  Extensive significant problems CONTACT: Principal Heritage at Risk Adviser 0117 975 0700  Extensive significant problems CONTACT: Principal Heritage at Risk Adviser 0117 975 0700  Extensive significant problems CONTACT: Principal Heritage at Risk Adviser 0117 975 0700  Extensive significant problems CONTACT: Principal Heritage at Risk Adviser 0117 975 0700  Extensive significant problems CONTACT: Principal Heritage at Risk Adviser 0117 975 0700  Extensive vehicle damage/erosion TEND: DEClining CONTACT: Principal Heritage at Risk Adviser 0117 975 0700  Extensive vehicle damage/erosion TEND: DEClining CONTACT: Principal Heritage at Risk Adviser 0117 975 0700  Extensive vehicle damage/erosion TEND: DEClining CONTACT: Principal Heritage at Risk Adviser 0117 975 0700  Extensive vehicle damage/erosion TEND: DEClining CONTACT: Principal Heritage at Risk Adviser 0117 975 0700  Extensive vehicle damage/erosion TEND: DEClining CONTACT: DEClining CONTACT: DEClining CONTACT: DEClining CONTACT: DECLINIONAL VEHICLE STATE STAT	OWNER TYPE:	Private	CONTACT:	
Arable ploughing TREND: Unknown Principal Heritage at Risk Adviser O117 975 0700  BITE NAME: Bowl barrow 200m north of East Kennett long barrow forming part of a cemetery, East Kennett DESCNATION Scheduled Monument (No.1014038) CONDITION: Extensive significant problems Unknown Principal Heritage at Risk Adviser O117 975 0700  BITE NAME: Easton Clump settlement, Easton DESCNATION Scheduled Monument (No.1004761) CONDITION: Extensive significant problems DESCNATION Scheduled Monument (No.1004761) CONDITION: Extensive significant problems DESCNATION Principal Heritage at Risk Adviser O117 975 0700  BITE NAME: Round barrow on Easton Down, Easton DESCNATION: Principal Heritage at Risk Adviser O117 975 0700  BITE NAME: Round barrow on Easton Down, Easton DESCNATION: Extensive significant problems DESCNATION: Principal Heritage at Risk Adviser O117 975 0700  BITE NAME: Round barrow on Easton Down, Easton DESCNATION: Extensive significant problems Unknown DescNATION: Principal Heritage at Risk Adviser O117 975 0700  BITE NAME: Medieval moated site and Romano-British settlement at White Walls Wood, Easton Grey DescNATION: Extensive significant problems DescNATION: Extensive significant problems DescNATION: Declining	SITE NAME:	Bowl barrow 200m east of East Kennett Ior	g barrow forming	g part of a barrow cemetery, East Kennett
Private CONTACT: Principal Heritage at Risk Adviser 0117 975 0700  SITE NAME: Bowl barrow 200m north of East Kennett long barrow forming part of a cemetery, East Kennett Designation: Scheduled Monument (No.1014038) CONDITION: Extensive significant problems Private CONTACT: Principal Heritage at Risk Adviser 0117 975 0700  SITE NAME: Easton Clump settlement, Easton  Estensive significant problems Private CONTACT: Principal Heritage at Risk Adviser 0117 975 0700  Extensive significant problems Private CONTACT: Principal Heritage at Risk Adviser 0117 975 0700  Extensive significant problems Private CONTACT: Principal Heritage at Risk Adviser 0117 975 0700  Extensive significant problems Private CONTACT: Principal Heritage at Risk Adviser 0117 975 0700  Extensive significant problems Private CONTACT: Principal Heritage at Risk Adviser 0117 975 0700  Extensive significant problems Private CONTACT: Principal Heritage at Risk Adviser 0117 975 0700  Extensive significant problems Private CONTACT: Principal Heritage at Risk Adviser 0117 975 0700  Extensive significant problems Private CONTACT: Principal Heritage at Risk Adviser 0117 975 0700  Extensive significant problems Private CONTACT: Principal Heritage at Risk Adviser 0117 975 0700  Extensive significant problems Private Desconation Private CONTACT: Principal Heritage at Risk Adviser 0117 975 0700  Extensive significant problems Private Desconation Private Pri	DESIGNATION:	Scheduled Monument (No.1014036)	CONDITION:	Extensive significant problems
Bowl barrow 200m north of East Kennett long barrow forming part of a cemetery. East Kennett  Besichations: Scheduled Monument (No.1014038) CONDITION Extensive significant problems  PRINCIPLA VULNERABLITY: Arable ploughing TIREND: Unknown  CONTRATTYPE: Private CONTRACT: Principal Heritage at Risk Adviser  OI 17 975 0700  STIE NAME: Easton Clump settlement, Easton  SECHEMANE: Scheduled Monument (No.1004761) CONDITION: Extensive significant problems  PRINCIPLA VULNERABLITY: OWNER TYPE  Private CONTACT: Principal Heritage at Risk Adviser  OI 17 975 0700  STIE NAME: Round barrow on Easton Down, Easton  SECHEMANE: Scheduled Monument (No.1005693) CONDITION: Extensive significant problems  PRINCIPLA VULNERABLITY: OWNER TYPE  Private CONTACT: Principal Heritage at Risk Adviser  OI 17 975 0700  STIE NAME: Medieval moated site and Romano-British settlement at White Walls Wood, Easton Grey  DESIGNATION: Scheduled Monument (No.1013354) CONDITION: Extensive significant problems  PRINCIPLA VULNERABLITY: OWNERTHEE Private  Medieval moated site and Romano-British settlement at White Walls Wood, Easton Grey  DESIGNATION: Scheduled Monument (No.1013354) CONDITION: Extensive significant problems  PRINCIPLA VULNERABLITY: DESCRIPTION: Extensive vehicle damage/erosion TIREND: Declining  OWNERTHEE Barrow on Fifield Down 700yds (640m) ESE of North Barn, Ebbesborne Wake  DESIGNATION: Scheduled Monument (No.1003744) CONDITION: Generally satisfactory but with significant localised problems  PRINCIPLA VULNERABLITY: Arable clipping TIREND: Declining	PRINCIPAL VULNERABILITY:	,	TREND:	
Scheduled Monument (No.1014038) CONDITION Extensive significant problems  Arable ploughing TREND: Unknown  DESIGNATION: Private CONTACT: Principal Heritage at Risk Adviser  0117 975 0700  STEINAME: Easton Clump settlement, Easton  DESIGNATION: Scheduled Monument (No.1004761) CONDITION: Extensive significant problems  PRINCIPLY VALUEBRABILITY: Arable ploughing TREND: Declining  OWNERTYPE: Private CONTACT: Principal Heritage at Risk Adviser  0117 975 0700  STEINAME: Round barrow on Easton Down, Easton  DESIGNATION: Scheduled Monument (No.1005693) CONDITION: Extensive significant problems  PRINCIPLY VALNERABILITY: Arable ploughing TREND: Unknown  OWNERTYPE: Private CONTACT: Principal Heritage at Risk Adviser  0117 975 0700  STEINAME: Medieval moated site and Romano-British settlement at White Walls Wood, Easton Grey  DESIGNATION: Scheduled Monument (No.1013354) CONDITION: Extensive significant problems  PRINCIPLY VALNERABILITY: Declining  OWNERTYPE: Private CONTACT: Principal Heritage at Risk Adviser  0117 975 0700  STEINAME: Barrow on Fifield Down 700yds (640m) ESE of North Barn, Ebbesborne Wake  DESIGNATION: Scheduled Monument (No.1003744) CONDITION: Generally satisfactory  But with significant localised problems  DESIGNATION: Arable clipping TREND: Declining	OWNER TYPE:	Private	CONTACT:	,
Arable ploughing TREND: Unknown OWNERTIFE: Private CONTACT: Principal Heritage at Risk Adviser 0117 975 0700  SITE NAME: Easton Clump settlement, Easton  DESIGNATION: Scheduled Monument (No.1004761) CONDITION: Extensive significant problems  PRINCIPAL VALUERABILITY: Arable ploughing TREND: Declining OWNERTIFE: Private CONTACT: Principal Heritage at Risk Adviser 0117 975 0700  SITE NAME: Round barrow on Easton Down, Easton  DESIGNATION: Scheduled Monument (No.1005693) CONDITION: Extensive significant problems  PRINCIPAL VALUERABILITY: Arable ploughing TREND: Unknown  OWNERTIFE: Private CONTACT: Principal Heritage at Risk Adviser 0117 975 0700  SITE NAME: Medieval moated site and Romano-British settlement at White Walls Wood, Easton Grey  DESIGNATION: Scheduled Monument (No.1013354) CONDITION: Extensive significant problems  PRINCIPAL VALUERABILITY: Extensive vehicle damage/erosion TREND: Declining OWNERTIFE: Private  Barrow on Fifield Down 700yds (640m) ESE of North Barn, Ebbesborne Wake  DESIGNATION: Scheduled Monument (No.1003744) CONDITION: Generally satisfactory but with significant localised problems  PRINCIPAL VALUERABILITY: Arable clipping TREND: Declining  Declining  DESIGNATION: Scheduled Monument (No.1003744) TREND: Declining	SITE NAME:	Bowl barrow 200m north of East Kennett lo	ong barrow formi	ng part of a cemetery, East Kennett
Private  Easton Clump settlement, Easton  STE NAME  Easton Clump settlement, Easton  DESIGNATION:  Scheduled Monument (No.1004761)  CONDITION:  Extensive significant problems  PRINCIPAL VALHERABILITY:  Arable ploughing  TREND:  DESIGNATION:  STE NAME  ROund barrow on Easton Down, Easton  DESIGNATION:  Scheduled Monument (No.1005693)  CONDITION:  Extensive significant problems  Private  Round barrow on Easton Down, Easton  DESIGNATION:  Scheduled Monument (No.1005693)  CONDITION:  Extensive significant problems  PRINCIPAL VALHERABILITY:  OWNER TYPE  Private  Redieval moated site and Romano-British settlement at White Walls Wood, Easton Grey  DESIGNATION:  STE NAME:  Medieval moated site and Romano-British settlement at White Walls Wood, Easton Grey  DESIGNATION:  Scheduled Monument (No.1013354)  CONDITION:  Extensive significant problems  Private  Private  CONTACT:  Principal Heritage at Risk Adviser  0117 975 0700  STE NAME:  Barrow on Fifield Down 700yds (640m) ESE of North Barn, Ebbesborne Wake  DESIGNATION:  Scheduled Monument (No.1003744)  CONDITION:  Generally satisfactory  but with significant localised problems  PRINCIPAL VALHERABILITY:  Declining  CONDITION:  Generally satisfactory  but with significant localised problems  PRINCIPAL VALHERABILITY:  Declining	DESIGNATION:	Scheduled Monument (No.1014038)	CONDITION:	Extensive significant problems
Easton Clump settlement, Easton  DESIGNATION: Scheduled Monument (No.1004761) CONDITION: Extensive significant problems  PRINCIPAL VULNERABLITY: Arable ploughing TREND: Declining OWNER TYPE Private  Round barrow on Easton Down, Easton  SETE NAME ROUND BARROWS  Scheduled Monument (No.1005693) CONDITION: Extensive significant problems  DESIGNATION: Declining TREND: Declining OWNER TYPE Private  Round barrow on Easton Down, Easton  Scheduled Monument (No.1005693) CONDITION: Extensive significant problems  Designation: Declining OWNER TYPE Private  Medieval moated site and Romano-British settlement at White Walls Wood, Easton Grey  DESIGNATION: Declining DOWNER TYPE Private Private Private Private Private OWNER TYPE Private Private OWNER TYPE OWNER TYPE Private OWNER TYPE OWNER TYPE Private OWNER TYPE Pr	PRINCIPAL VULNERABILITY:	Arable ploughing	TREND:	Unknown
PRINCIPAL VULNERABILITY:  Arable ploughing  Private  Round barrow on Easton Down, Easton  Designatione  Scheduled Monument (No.1005693)  STERNAME  Round barrow on Easton Down, Easton  DESIGNATIONE  Scheduled Monument (No.1005693)  CONTACT:  Principal Heritage at Risk Adviser 0117 975 0700  STERNAME  Round barrow on Easton Down, Easton  DESIGNATIONE  Scheduled Monument (No.1005693)  CONDITIONE  Scheduled Monument (No.1005693)  CONTACT:  Principal Heritage at Risk Adviser 0117 975 0700  STERNAME  Medieval moated site and Romano-British settlement at White Walls Wood, Easton Grey  DESIGNATIONE  Scheduled Monument (No.1013354)  CONDITIONE  Extensive significant problems  OWNERTYPE  Private  Medieval moated site and Romano-British settlement at White Walls Wood, Easton Grey  DESIGNATIONE  Scheduled Monument (No.1013354)  CONDITIONE  Extensive significant problems  Declining  OWNERTYPE  Private  CONTACT:  Principal Heritage at Risk Adviser 0117 975 0700  STERNAME  Barrow on Fifield Down 700yds (640m) ESE of North Barn, Ebbesborne Wake  DESIGNATIONE  Scheduled Monument (No.1003744)  CONDITIONE  Generally satisfactory but with significant localised problems  PRINCIPAL VULNERABILITY:  Arable clipping  TREND:  Declining	OWNER TYPE:	Private	CONTACT:	
PRINCIPAL VULNERABILITY: Arable ploughing TREND: Declining OWNERTYPE: Private CONTACT: Principal Heritage at Risk Adviser 0117 975 0700  SITE NAME: Round barrow on Easton Down, Easton DESIGNATION: Scheduled Monument (No.1005693) CONDITION: Extensive significant problems PRINCIPAL VULNERABILITY: Arable ploughing TREND: Unknown OWNERTYPE: Private CONTACT: Principal Heritage at Risk Adviser 0117 975 0700  SITE NAME: Medieval moated site and Romano-British settlement at White Walls Wood, Easton Grey DESIGNATION: Scheduled Monument (No.1013354) CONDITION: Extensive significant problems PRINCIPAL VULNERABILITY: Extensive vehicle damage/erosion TREND: Declining OWNERTYPE: Private CONTACT: Principal Heritage at Risk Adviser 0117 975 0700  SITE NAME: Barrow on Fifield Down 700yds (640m) ESE of North Barn, Ebbesborne Wake  DESIGNATION: Scheduled Monument (No.1003744) CONDITION: Generally satisfactory but with significant localised problems PRINCIPAL VULNERABILITY: Arable clipping TREND: Declining  OWNERTYPE: Declining	SITE NAME:	Easton Clump settlement, Easton		
Private  Round barrow on Easton Down, Easton  Scheduled Monument (No.1005693)  STEENAME:  Round barrow on Easton Down, Easton  Scheduled Monument (No.1005693)  CONDITION:  Extensive significant problems  Unknown  ONTACT:  Principal Heritage at Risk Adviser  O117 975 0700  STEENAME:  Medieval moated site and Romano-British settlement at White Walls Wood, Easton Grey  DESIGNATION:  Scheduled Monument (No.1013354)  CONDITION:  Extensive significant problems  PRINCIPAL VULNERABILITY:  Extensive vehicle damage/erosion  TREND:  Declining  OWNERTYPE  Principal Heritage at Risk Adviser  O117 975 0700  STEENAME:  Barrow on Fifield Down 700yds (640m) ESE of North Barn, Ebbesborne Wake  DESIGNATION:  Scheduled Monument (No.1003744)  CONDITION:  Generally satisfactory  but with significant localised problems  PRINCIPAL VULNERABILITY:  Arable clipping  TREND:  Declining	DESIGNATION:	Scheduled Monument (No.1004761)	CONDITION:	Extensive significant problems
Round barrow on Easton Down, Easton  Scheduled Monument (No.1005693)  CONDITION: Extensive significant problems  PRINCIPAL VULNERABILITY: Arable ploughing  TREND: Unknown  OUT 7975 0700  TREND: Unknown  OUT 7975 0700  TREND: Principal Heritage at Risk Adviser  0117 975 0700  TREND: Principal Heritage at Risk Adviser  0117 975 0700  TREND: Extensive significant problems  CONDITION: Extensive significant problems  PRINCIPAL VULNERABILITY: Extensive vehicle damage/erosion  TREND: Declining  OWNER TYPE  Private  CONTACT: Principal Heritage at Risk Adviser  0117 975 0700  TREND: Declining  CONTACT: Principal Heritage at Risk Adviser  0117 975 0700  TREND: ONDITION: Generally satisfactory  but with significant localised problems  PRINCIPAL VULNERABILITY: Arable clipping  TREND: Declining	PRINCIPAL VULNERABILITY:	Arable ploughing	TREND:	9
Scheduled Monument (No.1005693)  CONDITION: Extensive significant problems  PRINCIPAL VULNERABILITY: Arable ploughing  TREND: Unknown  CONTACT: Principal Heritage at Risk Adviser  0117 975 0700  Medieval moated site and Romano-British settlement at White Walls Wood, Easton Grey  DESIGNATION: Scheduled Monument (No.1013354)  DESIGNATION: Extensive significant problems  PRINCIPAL VULNERABILITY: Declining  OWNER TYPE: Private  CONTACT: Principal Heritage at Risk Adviser  0117 975 0700  SITE NAME: Barrow on Fifield Down 700yds (640m) ESE of North Barn, Ebbesborne Wake  DESIGNATION: Scheduled Monument (No.1003744)  CONDITION: Generally satisfactory but with significant localised problems  PRINCIPAL VULNERABILITY: Arable clipping  TREND: Declining	OWNER TYPE:	Private	CONTACT:	
PRINCIPAL VULNERABILITY: Arable ploughing TREND: Unknown OWNER TYPE: Private CONTACT: Principal Heritage at Risk Adviser 0117 975 0700  Medieval moated site and Romano-British settlement at White Walls Wood, Easton Grey  DESIGNATION: Scheduled Monument (No.1013354) CONDITION: Extensive significant problems  PRINCIPAL VULNERABILITY: Extensive vehicle damage/erosion TREND: Declining OWNER TYPE: Private CONTACT: Principal Heritage at Risk Adviser 0117 975 0700  SITE NAME: Barrow on Fifield Down 700yds (640m) ESE of North Barn, Ebbesborne Wake  DESIGNATION: Scheduled Monument (No.1003744) CONDITION: Generally satisfactory but with significant localised problems  PRINCIPAL VULNERABILITY: Arable clipping TREND: Declining	SITE NAME:	Round barrow on Easton Down, Easton		
Private  Medieval moated site and Romano-British settlement at White Walls Wood, Easton Grey  DESIGNATION:  Scheduled Monument (No.1013354)  Extensive significant problems  Private  Private  CONTACT:  Principal Heritage at Risk Adviser  0117 975 0700  Extensive significant problems  Private  CONTACT:  Principal Heritage at Risk Adviser  Declining  OWNER TYPE:  Private  CONTACT:  Principal Heritage at Risk Adviser  0117 975 0700  SITE NAME:  Barrow on Fifield Down 700yds (640m) ESE of North Barn, Ebbesborne Wake  DESIGNATION:  Scheduled Monument (No.1003744)  CONDITION:  Generally satisfactory  but with significant localised problems  PRINCIPAL VULNERABILITY:  Arable clipping  TREND:  Declining	DESIGNATION:	Scheduled Monument (No.1005693)	CONDITION:	Extensive significant problems
Medieval moated site and Romano-British settlement at White Walls Wood, Easton Grey  DESIGNATION: Scheduled Monument (No.1013354) CONDITION: Extensive significant problems  PRINCIPAL VULNERABILITY: Extensive vehicle damage/erosion TREND: Declining  OWNER TYPE: Private CONTACT: Principal Heritage at Risk Adviser  0117 975 0700  SITE NAME: Barrow on Fifield Down 700yds (640m) ESE of North Barn, Ebbesborne Wake  DESIGNATION: Scheduled Monument (No.1003744) CONDITION: Generally satisfactory  but with significant localised problems  PRINCIPAL VULNERABILITY: Arable clipping TREND: Declining	PRINCIPAL VULNERABILITY:	Arable ploughing	TREND:	
DESIGNATION: Scheduled Monument (No.1013354) CONDITION: Extensive significant problems PRINCIPAL VULNERABILITY: Extensive vehicle damage/erosion TREND: Declining OWNER TYPE: Private CONTACT: Principal Heritage at Risk Adviser 0117 975 0700  SITE NAME: Barrow on Fifield Down 700yds (640m) ESE of North Barn, Ebbesborne Wake  DESIGNATION: Generally satisfactory but with significant localised problems PRINCIPAL VULNERABILITY: Arable clipping TREND: Declining	OWNER TYPE:	Private	CONTACT:	
PRINCIPAL VULNERABILITY: Extensive vehicle damage/erosion TREND: Declining OWNERTYPE: Private CONTACT: Principal Heritage at Risk Adviser 0117 975 0700  SITE NAME: Barrow on Fifield Down 700yds (640m) ESE of North Barn, Ebbesborne Wake  DESIGNATION: Generally satisfactory but with significant localised problems PRINCIPAL VULNERABILITY: Arable clipping TREND: Declining	SITE NAME:	Medieval moated site and Romano-British s	ettlement at Whi	te Walls Wood, Easton Grey
OWNER TYPE:  Private  CONTACT:  Principal Heritage at Risk Adviser 0117 975 0700  SITE NAME:  Barrow on Fifield Down 700yds (640m) ESE of North Barn, Ebbesborne Wake  DESIGNATION:  Scheduled Monument (No.1003744)  CONDITION:  Generally satisfactory but with significant localised problems  PRINCIPAL VULNERABILITY:  Arable clipping  TREND:  Declining	DESIGNATION:	Scheduled Monument (No.1013354)	CONDITION:	Extensive significant problems
Barrow on Fifield Down 700yds (640m) ESE of North Barn, Ebbesborne Wake  DESIGNATION: Scheduled Monument (No.1003744) CONDITION: Generally satisfactory but with significant localised problems  PRINCIPAL VULNERABILITY: Arable clipping TREND: Declining	PRINCIPAL VULNERABILITY:	Extensive vehicle damage/erosion	TREND:	9
DESIGNATION: Scheduled Monument (No.1003744) CONDITION: Generally satisfactory but with significant localised problems PRINCIPAL VULNERABILITY: Arable clipping TREND: Declining	OWNER TYPE:	Private	CONTACT:	
PRINCIPAL VULNERABILITY: Arable clipping trend: Declining  but with significant localised problems  Declining	SITE NAME:	Barrow on Fifield Down 700yds (640m) ESE	of North Barn, I	Ebbesborne Wake
	DESIGNATION:	Scheduled Monument (No.1003744)	CONDITION:	
OWNERTYPE: Private contact: Principal Heritage at Risk Adviser	PRINCIPAL VI II NIERABII ITY	Arable clipping	TREND:	Declining
	TRINCIPAL VOLINEIVABILITY.	· · · -		
		Private	CONTACT:	Principal Heritage at Risk Adviser 0117 975 0700

- A Immediate risk of further rapid deterioration or loss of fabric; no solution agreed.

  B Immediate risk of further rapid deterioration or loss of fabric; solution agreed but not yet implemented.
- C Slow decay; no solution agreed.
- D Slow decay; solution agreed but not yet implemented.
- E Under repair or in fair to good repair, but no user identified; or under threat of vacancy with no obvious new user (applicable only to buildings capable of beneficial use).
- F Repair scheme in progress and (where applicable) end use or user identified; functionally redundant buildings with new use agreed but not yet implemented.

	Edington Priory (site of), Edington		
DESIGNATION:	Scheduled Monument (No.1004709)	CONDITION:	Generally satisfactory but with significant localised problems
PRINCIPAL VULNERABILITY:	Collapse	TREND:	Stable
OWNER TYPE:	Private	CONTACT:	Principal Heritage at Risk Adviser
SVINCIVITIE.	Tivaco	CONTROL.	0117 975 0700
SITE NAME:	Long barrow, Tinhead Hill, Edington		
DESIGNATION:	Scheduled Monument (No.1009783)	CONDITION:	Generally unsatisfactory with major localised problems
PRINCIPAL VULNERABILITY:	Extensive natural erosion	TREND:	Declining
OWNER TYPE:	Government or Agency	CONTACT:	Principal Heritage at Risk Adviser 0117 975 0700
SITE NAME:	Barrow Clump, bowl barrow, east of Abling	ton, Figheldean	
DESIGNATION:	Scheduled Monument (No.1009697)	CONDITION:	Extensive significant problems
PRINCIPAL VULNERABILITY:	Extensive animal burrowing	TREND:	Declining
OWNER TYPE:	Government or Agency	CONTACT:	Principal Heritage at Risk Adviser 0117 975 0700
SITE NAME:	Three round barrows west of Netheravon	Aerodrome, Fittle	ton
DESIGNATION:	Scheduled Monument (No.1010192)	CONDITION:	Generally unsatisfactory with major localised problems
PRINCIPAL VULNERABILITY:	Extensive animal burrowing	TREND:	Declining
OWNER TYPE:	Government or Agency	CONTACT:	Principal Heritage at Risk Adviser 0117 975 0700
SITE NAME:	Bowl barrow 540m north of Woodbine Ba	rn, Fonthill Bishop	
DESIGNATION:	Scheduled Monument (No.1015943)	CONDITION:	Generally unsatisfactory with major localised problems
PRINCIPAL VULNERABILITY:	Arable clipping	TREND:	Unknown
	Arable clipping Private	TREND: CONTACT:	Unknown Principal Heritage at Risk Adviser 0117 975 0700
OWNER TYPE:	11 0	CONTACT:	Principal Heritage at Risk Adviser
OWNER TYPE: SITE NAME:	Private	CONTACT:	Principal Heritage at Risk Adviser 0117 975 0700  Generally unsatisfactory
OWNER TYPE: SITE NAME: DESIGNATION:	Private  Bowl barrow 100m north of Great Botley C	Contact:	Principal Heritage at Risk Adviser 0117 975 0700
PRINCIPAL VULNERABILITY:  OWNER TYPE:  SITE NAME:  DESIGNATION:  PRINCIPAL VULNERABILITY:  OWNER TYPE:	Bowl barrow 100m north of Great Botley C Scheduled Monument (No.1012301)	CONTACT:  Copse, Grafton  CONDITION:	Principal Heritage at Risk Adviser 0117 975 0700  Generally unsatisfactory with major localised problems
OWNER TYPE:  SITE NAME:  DESIGNATION:  PRINCIPAL VULNERABILITY:  OWNER TYPE:	Bowl barrow 100m north of Great Botley C Scheduled Monument (No.1012301) Arable clipping	CONTACT:  Copse, Grafton  CONDITION:  TREND:  CONTACT:	Principal Heritage at Risk Adviser 0117 975 0700  Generally unsatisfactory with major localised problems Declining Principal Heritage at Risk Adviser 0117 975 0700
OWNER TYPE:  SITE NAME:  DESIGNATION:  PRINCIPAL VULNERABILITY:	Bowl barrow 100m north of Great Botley C Scheduled Monument (No.1012301)  Arable clipping Private	CONTACT:  Copse, Grafton  CONDITION:  TREND:  CONTACT:	Principal Heritage at Risk Adviser 0117 975 0700  Generally unsatisfactory with major localised problems Declining Principal Heritage at Risk Adviser 0117 975 0700  afton Generally unsatisfactory
OWNER TYPE:  SITE NAME:  DESIGNATION:  PRINCIPAL VULNERABILITY:  OWNER TYPE:	Bowl barrow 100m north of Great Botley C Scheduled Monument (No.1012301)  Arable clipping Private  Great Botley Copse long barrow, and disc b	CONTACT:  Copse, Grafton  CONDITION:  TREND:  CONTACT:  Darrow near it, Gr	Principal Heritage at Risk Adviser 0117 975 0700  Generally unsatisfactory with major localised problems Declining Principal Heritage at Risk Adviser 0117 975 0700

- A Immediate risk of further rapid deterioration or loss of fabric; no solution agreed.

  B Immediate risk of further rapid deterioration or loss of fabric; solution agreed but not yet implemented.
- C Slow decay; no solution agreed.
- D Slow decay; solution agreed but not yet implemented.
- E Under repair or in fair to good repair, but no user identified; or under threat of vacancy with no obvious new user (applicable only to buildings capable of beneficial use).
- F Repair scheme in progress and (where applicable) end use or user identified; functionally redundant buildings with new use agreed but not yet implemented.

SITE NAME:	North Hill round barrows, Grafton		
DESIGNATION:	Scheduled Monument (No.1004746)	CONDITION:	Extensive significant problems
PRINCIPAL VULNERABILITY:	Arable ploughing	TREND:	Unknown
OWNER TYPE:	Private	CONTACT:	Principal Heritage at Risk Adviser 0117 975 0700
SITE NAME:	Romano-British kilns I50yds (I35m) SSW of To	ottenham Hous	e, Great Bedwyn
DESIGNATION:	Scheduled Monument (No.1004706)	CONDITION:	Generally unsatisfactory with major localised problems
PRINCIPAL VULNERABILITY:	Development requiring planning permission	TREND:	Stable
OWNER TYPE:	Private	CONTACT:	Principal Heritage at Risk Adviser 0117 975 0700
SITE NAME:	Grovely Castle and earthworks north of Grov	ely Wood, Gre	at Wishford
DESIGNATION:	Scheduled Monument (No.1005604)	CONDITION:	Generally unsatisfactory with major localised problems
PRINCIPAL VULNERABILITY:	Arable ploughing	TREND:	Unknown
OWNER TYPE:	Private	CONTACT:	Principal Heritage at Risk Adviser 0117 975 0700
SITE NAME:	Bowl barrow 340m east of Holly Bush Farm, 0	Grittleton	
DESIGNATION:	Scheduled Monument (No.1018418)	CONDITION:	Extensive significant problems
PRINCIPAL VULNERABILITY:	Arable ploughing	TREND:	Unknown
OWNER TYPE:	Private	CONTACT:	Principal Heritage at Risk Adviser 0117 975 0700
SITE NAME:	Medieval settlement immediately north west o	of Upper Littled	ott Farm, Hilmarton
DESIGNATION:	Scheduled Monument (No.1018420)	CONDITION:	Generally satisfactory but with significant localised problems
PRINCIPAL VULNERABILITY:	Extensive stock erosion	TREND:	Declining
OWNER TYPE:	Private	CONTACT:	Principal Heritage at Risk Adviser 0117 975 0700
SITE NAME:	Bell barrow 250m NNE of the sports ground: north west of Idmiston Down, Idmiston	one of a group	of round barrows
DESIGNATION:	Scheduled Monument (No.1013971)	CONDITION:	Generally unsatisfactory with major localised problems
PRINCIPAL VULNERABILITY:	Arable clipping	TREND:	Declining
OWNER TYPE:	Government or Agency	CONTACT:	Principal Heritage at Risk Adviser 0117 975 0700
SITE NAME:	Bell barrow, bowl barrow and section of hollo	w way 600m N	INW of Long Orchard, Idmiston
DESIGNATION:	Scheduled Monument (No.1013983)	CONDITION:	Generally unsatisfactory with major localised problems
PRINCIPAL VULNERABILITY:	Extensive animal burrowing	TREND:	Declining
OWNER TYPE:	Government or Agency	CONTACT:	Principal Heritage at Risk Adviser 0117 975 0700

- A Immediate risk of further rapid deterioration or loss of fabric; no solution agreed.

  B Immediate risk of further rapid deterioration or loss of fabric; solution agreed but not yet implemented.
- C Slow decay; no solution agreed.
- D Slow decay; solution agreed but not yet implemented.
- E Under repair or in fair to good repair, but no user identified; or under threat of vacancy with no obvious new user (applicable only to buildings capable of beneficial use).

Bowl barrow 260m SSE of the southern corner of Moll Harris's Clump: one of a group of round barrows on Porton Down, Idmiston  Scheduled Monument (No.1014096)  CONDITION  FREACHS VALHERARITY  CONDITION  FREACHS VALHERARITY  Government or Agency  STIT NAME:  Bowl barrow 440m SSW of the southern corner of Moll Harris's Clump: one of a group of round barrows on Porton Down, Idmiston  Conditions  Constitution  Scheduled Monument (No.1014094)  CONDITION  CONDITION  CONDITION  CONDITION  CONDITION  CONDITION  CONDITION  Conditions  Conditions  Conditions  Conditions  Constitution  Conditions  C	SITE NAME:	Bell barrow, three bowl barrows and gas te	sting trenches on	Idmiston Down, Idmiston
Declaring Covernment or Agency countries.  Bowl barrow 260m SSE of the southern corner of Moll Harris's Clump: one of a group of round barrows on Porton Down, Idmiston  Scheduled Monument (No. 1014096) controls  Generally unsatisfactory with major localised problems  Declaring Covernment or Agency countries.  Bowl barrow 440m SSW of the southern corner of Moll Harris's Clump: one of a group of round barrows on Porton Down, Idmiston  DOWNATIVE.  Bowl barrow 440m SSW of the southern corner of Moll Harris's Clump: one of a group of round barrows on Porton Down, Idmiston  Scheduled Monument (No. 1014094) controls  Scheduled Monument (No. 1014094) controls  Government or Agency contract  Fortensive animal burrowing review Declining  Fortensive animal burrowing review Declining  Government or Agency contract  Fortensive animal burrowing review Declining  Government or Agency contract  Fortensive animal burrowing review Declining  Government or Agency contract  Bowl barrow 530m SSW of the southern corner of Moll Harris's Clump: one of a group of round barrows on Porton Down, Idmiston  Contract  Bowl barrow 530m SSW of the southern corner of Moll Harris's Clump: one of a group of round barrows on Porton Down, Idmiston  Scheduled Monument (No. 1014092) contract  Fortensive animal burrowing review Declining  Contract  Fortensive animal burrowing review Declining  Fortensive Authorities  Government or Agency contract  Fortensive animal burrowing review Declining  Fortensive Authorities  Government or Agency contract  Fortensive Advised problems  Declining  Government or Agency contract  Fortensive Advised problems  Declining  Fortensive animal burrowing review Principal Heritage at Risk Advise  0117 975 0700  Fortensive Advised problems  Declining  Fortensive Advised problems  Declining  Fortensive Advised problems  Declining  Fortensive Advised problems  Declining  Fortensive Advised p	DESIGNATION:	Scheduled Monument (No.1014818)	CONDITION:	· · · · · · · · · · · · · · · · · · ·
Bowl barrow 260m SSE of the southern corner of Moll Harris's Clump: one of a group of round barrows on Porton Down, Idmiston  Scheduled Monument (No.1014096)  Scheduled Monument or Agency  Scheduled Monument (No.1014097)  Scheduled Monument (No.1014098)  Scheduled Monument (No.1014098)  Scheduled Monument (No.1014099)  Scheduled	PRINCIPAL VULNERABILITY:	Extensive animal burrowing	TREND:	
one of a group of round barrows on Porton Down, Idmiston Scheduled Monument (No.1014096) Scheduled Monument (No.1014096) Scheduled Monument (No.1014096) Scheduled Monument (No.1014096) Scheduled Monument (No.1014094) Scheduled Monument (No.1014095) Scheduled Monument (No.1014095) Scheduled Monument (No.1014095) Scheduled Monument (No.1014096) Sched	OWNER TYPE:	Government or Agency	CONTACT:	Principal Heritage at Risk Adviser 0117 975 0700
With major localised problems Government or Agency	SITE NAME:			
Government or Agency  CONTACT: Principal Heritage at Risk Advise 0117 975 0700  Princi	DESIGNATION:	• •		Generally unsatisfactory
Bowl barrow 440m SSW of the southern corner of Moll Harris's Clump: one of a group of round barrows on Porton Down, Idmiston  BESCAMICHE  Scheduled Monument (No.1014094)  Extensive animal burrowing  BEND  CONTROL  Principal Heritage at Risk Advise 0117 975 0700  STEINAME  Bowl barrow 530m SSW of the southern corner of Moll Harris's Clump: one of a group of round barrows on Porton Down, Idmiston  DESCAMION  Scheduled Monument (No.1014092)  CONTROL  Generally unsatisfactory with major localised problems  PRINCIPLAGUAREABURY  Extensive animal burrowing  TEND  GOVERNMENTE  Bowl barrow 535m SSW of the southern corner of Moll Harris's Clump: one of a group of round barrows on Porton Down, Idmiston  DESCAMION  Scheduled Monument (No.1014093)  EXTENME  Bowl barrow 535m SSW of the southern corner of Moll Harris's Clump: one of a group of round barrows on Porton Down, Idmiston  DESCAMION  Scheduled Monument (No.1014093)  EXTENME  Bowl barrow 535m SSW of the southern corner of Moll Harris's Clump: one of a group of round barrows on Porton Down, Idmiston  DESCAMION  Scheduled Monument (No.1014093)  CONTROL  Generally unsatisfactory with major localised problems  DESCAMION  CONTROL  Fincipal Heritage at Risk Advise 0117 975 0700  SCHENAME  Bronze Age enclosure and two bowl barrows 520m north east of Moll Harris's Clump on Idmiston Down, Idmiston  DESCAMION  Scheduled Monument (No.1014819)  CONTROL  CONTROL  Generally unsatisfactory with major localised problems  DESCAMION  Scheduled Monument (No.1014819)  Extensive animal burrowing  TEND  CONTROL  Fincipal Heritage at Risk Advise 0117 975 0700  STENME  Long barrow 140m WSW of the Battery Hill triangulation point, Idmiston  DESCAMION  Scheduled Monument (No.1014089)  CONTROL  Fincipal Heritage at Risk Advise 0117 975 0700  CONTROL  Fincipal Heritage at Risk Advise 0117 975 0700  DESCAMION  Scheduled Monument (No.1014089)  CONTROL  Fincipal Heritage at Risk Advise 0117 975 0700  DESCAMION  CONTROL  Fincipal Heritage at Risk Advise 0117 975 0700  DESCAMION  CONTROL  CONTROL  F	PRINCIPAL VULNERABILITY:	Extensive animal burrowing	TREND:	Declining
DESIGNATION: Scheduled Monument (No.1014094) CONDITION Generally unsatisfactory with major localised problems  PRINCIPAL VULNERABULY: Extensive animal burrowing TREND: Declining  OWNER THEE Government or Agency CONTACT: Principal Heritage at Risk Advise 0117 975 0700  STEINAME: Bowl barrow 530m SSW of the southern corner of Moll Harris's Clump: one of a group of round barrows on Porton Down, Idmiston  DESIGNATION: Scheduled Monument (No.1014092) CONDITION Generally unsatisfactory with major localised problems  PRINCIPAL VULNERABULY: Extensive animal burrowing TREND: Declining  OWNER THEE Bowl barrow 535m SSW of the southern corner of Moll Harris's Clump: one of a group of round barrows on Porton Down, Idmiston  DESIGNATION: Scheduled Monument (No.1014093) CONDITION Generally unsatisfactory with major localised problems  DESIGNATION: Scheduled Monument (No.1014093) CONDITION Generally unsatisfactory with major localised problems  DESIGNATION: Scheduled Monument (No.1014093) CONDITION Generally unsatisfactory with major localised problems  DESIGNATION: Scheduled Monument (No.1014819) CONDITION Generally unsatisfactory with major localised problems  DESIGNATION: Scheduled Monument (No.1014819) CONDITION Generally unsatisfactory with major localised problems  DESIGNATION: Scheduled Monument (No.1014819) CONDITION Generally unsatisfactory with major localised problems  DESIGNATION: Scheduled Monument (No.1014819) CONDITION Generally unsatisfactory with major localised problems  DESIGNATION: Scheduled Monument (No.1014819) CONDITION Generally unsatisfactory with major localised problems  DESIGNATION: Scheduled Monument (No.1014089) CONDITION Generally unsatisfactory with major localised problems  DESIGNATION: Scheduled Monument (No.1014089) CONDITION Generally unsatisfactory with major localised problems  DESIGNATION: Scheduled Monument (No.1014089) CONDITION Generally unsatisfactory with major localised problems  DESIGNATION: Scheduled Monument (No.1014089) CONDITION Generally unsatisfactory with major localised pro	OWNER TYPE:	Government or Agency	CONTACT:	Principal Heritage at Risk Adviser 0117 975 0700
With major localised problems Declining OWNERTYPE  Sovernment or Agency  Declining Government or Agency  Declining Frincipal Heritage at Risk Advise 0117 975 0700  Bowl barrow \$30m SSW of the southern corner of Moll Harris's Clump: one of a group of round barrows on Porton Down, Idmiston Designation Scheduled Monument (No.1014092) CONDITION: Generally unsatisfactory with major localised problems Declining OWNERTYPE: Government or Agency  Declining Government or Agency  TREND: Declining OWNERTYPE: Government or Agency  Declining OWNERTYPE: Bowl barrow \$35m SSW of the southern corner of Moll Harris's Clump: one of a group of round barrows on Porton Down, Idmiston Designation Scheduled Monument (No.1014093) CONDITION: Generally unsatisfactory with major localised problems PRINCIPAL VILLERABUTY: Declining OWNERTYPE: Government or Agency  Declining OWNERTYPE: Bronze Age enclosure and two bowl barrows \$20m north east of Moll Harris's Clump on Idmiston Down, Idmiston Designation Des	SITE NAME:			•
Government or Agency  Government or Agency  Government or Agency  Bowl barrow 530m SSW of the southern corner of Moll Harris's Clump: one of a group of round barrows on Porton Down, Idmiston  DESIGNATION:  Scheduled Monument (No.1014092)  CONDITION: Generally unsatisfactory with major localised problems  PRINCIPAL VALNERABILITY: Government or Agency  CONTACT: Principal Heritage at Risk Advise 0117 975 0700  STE NAME  Bowl barrow 535m SSW of the southern corner of Moll Harris's Clump: one of a group of round barrows on Porton Down, Idmiston  DESIGNATION: Scheduled Monument (No.1014093)  CONDITION: Generally unsatisfactory with major localised problems  PRINCIPAL VALNERABILITY: Government or Agency  CONTACT: Principal Heritage at Risk Advise 0117 975 0700  STE NAME  Bronze Age enclosure and two bowl barrows 520m north east of Moll Harris's Clump on Idmiston Down, Idmiston  DESIGNATION: Scheduled Monument (No.1014819)  CONDITION: Generally unsatisfactory with major localised problems  PRINCIPAL VALNERABILITY: Government or Agency  CONTACT: Principal Heritage at Risk Advise 0117 975 0700  STE NAME  Long barrow I40m WSW of the Battery Hill triangulation point, Idmiston  DESIGNATION: Scheduled Monument (No.1014089)  CONTACT: Principal Heritage at Risk Advise 0117 975 0700  STE NAME  Long barrow I40m WSW of the Battery Hill triangulation point, Idmiston  DESIGNATION: Scheduled Monument (No.1014089)  CONTACT: Principal Heritage at Risk Advise 0117 975 0700  STE NAME  Long barrow I40m WSW of the Battery Hill triangulation point, Idmiston  DESIGNATION: Scheduled Monument (No.1014089)  CONTACT: Principal Heritage at Risk Advise 0117 975 0700  STE NAME  CONTACT: Principal Heritage at Risk Advise 0117 975 0700	DESIGNATION:	Scheduled Monument (No.1014094)	CONDITION:	
Bowl barrow 530m SSW of the southern corner of Moll Harris's Clump: one of a group of round barrows on Porton Down, Idmiston  BESCHARTION.  Scheduled Monument (No.1014092)  CONDITION Scheduled Monument (No.1014092)  CONDITION Scheduled Monument (No.1014092)  CONDITION With major localised problems  PRINCIPAL VALINERABILITY:  Extensive animal burrowing  TREND: DESCHARTION:  STE NAME:  Bowl barrow 535m SSW of the southern corner of Moll Harris's Clump: one of a group of round barrows on Porton Down, Idmiston  DESCHARTION:  Scheduled Monument (No.1014093)  CONDITION:  Extensive animal burrowing  TREND: Deschartion:  Extensive animal burrowing  TREND: Deschartion:  Generally unsatisfactory with major localised problems  PRINCIPAL VALINERABILITY: Deschartion:  Government or Agency  CONTACT: Principal Heritage at Risk Advise 0117 975 0700  STE NAME:  Bronze Age enclosure and two bowl barrows 520m north east of Moll Harris's Clump on Idmiston Down, Idmiston  DESCHARTION: Scheduled Monument (No.1014819)  CONDITION: Generally unsatisfactory with major localised problems  PRINCIPAL VALINERABILITY: DESCHARTION: Scheduled Monument (No.1014819)  CONDITION: Generally unsatisfactory with major localised problems  PRINCIPAL VALINERABILITY: Deschartion: Scheduled Monument (No.1014819)  CONDITION: Generally unsatisfactory with major localised problems  PRINCIPAL VALINERABILITY: GOVERNMENTIPE  Long barrow I40m WSW of the Battery Hill triangulation point, Idmiston  DESGNATION: Scheduled Monument (No.1014089)  CONDITION: Generally unsatisfactory with major localised problems  PRINCIPAL VALINERABILITY: CONDITION: Generally unsatisfactory with major localised problems  PRINCIPAL VALINERABILITY: Desclining  GOVERNMENTIPE  GOVERNMENTIPE  GOVERNMENTIPE  GOVERNMENTIPE  GOVERNMENTIPE  PRINCIPAL VALINERABILITY: Descharice  PRINCIPAL VALINERABILITY: Descharice  PRINCIPAL VALINERABILITY: Descharice  PRINCIPAL VALINERABILITY: Descharice  GOVERNMENTIPE  BOWL BRINCIPAL VALINERABILITY: Descharice  PRINCIPAL VALINERABILITY: Descharice  GOVERNMENT	PRINCIPAL VULNERABILITY:		TREND:	<u> </u>
DESIGNATION:  Scheduled Monument (No.1014092)  Scheduled Monument (No.1014092)  Scheduled Monument (No.1014092)  STENAME  Bowl barrow 535m SSW of the southern corner of Moll Harris's Clump: one of a group of round barrows on Porton Down, Idmiston  DESIGNATION:  Scheduled Monument (No.1014093)  SCHEDULE STENAME  Brincipal Worker Type  Bowl barrow 535m SSW of the southern corner of Moll Harris's Clump: one of a group of round barrows on Porton Down, Idmiston  DESIGNATION:  Scheduled Monument (No.1014093)  SCHEDULE STENAME  Bronze Age enclosure and two bowl barrows 520m north east of Moll Harris's Clump on Idmiston Down, Idmiston  DESIGNATION:  Scheduled Monument (No.1014819)  Scheduled Monument (No.1014089)  Scheduled	OWNER TYPE:	Government or Agency	CONTACT:	
With major localised problems PRINCIPAL VULNERABILITY: Extensive animal burrowing OWNERTITYE  Bowl barrow 535m SSW of the southern corner of Moll Harris's Clump: one of a group of round barrows on Porton Down, Idmiston  DESIGNATION: Scheduled Monument (No.1014093) CONDITION: Generally unsatisfactory with major localised problems  PRINCIPAL VULNERABILITY: Extensive animal burrowing TREND: Declining OWNERTITYE  Bronze Age enclosure and two bowl barrows 520m north east of Moll Harris's Clump on Idmiston Down, Idmiston  DESIGNATION: Scheduled Monument (No.1014819) CONDITION: Generally unsatisfactory with major localised problems  PRINCIPAL VULNERABILITY: Extensive animal burrowing TREND: Declining OWNERTITYE  CONDITION: Generally unsatisfactory with major localised problems  PRINCIPAL VULNERABILITY: Extensive animal burrowing TREND: Declining OWNERTITYE  CONTACT: Principal Heritage at Risk Advise 0117 975 0700  STEENAME  Long barrow I40m WSW of the Battery Hill triangulation point, Idmiston  DESIGNATION: Scheduled Monument (No.1014089) CONDITION: Generally unsatisfactory with major localised problems  PRINCIPAL VULNERABILITY: ON TAGE: Principal Heritage at Risk Advise 0117 975 0700  STEENAME  Long barrow I40m WSW of the Battery Hill triangulation point, Idmiston  DESIGNATION: Scheduled Monument (No.1014089) CONDITION: Generally unsatisfactory with major localised problems  PRINCIPAL VULNERABILITY: ON TAGE: Principal Heritage at Risk Advise 0117 975 0700  STEENAME  CONDITION: Principal Heritage at Risk Advise 0117 975 0700  STEENAME  CONDITION: Principal Heritage at Risk Advise 0117 975 0700	SITE NAME:			
Government or Agency  CONTACT: Principal Heritage at Risk Advise 0117 975 0700  SITE NAME: Bowl barrow 535m SSW of the southern corner of Moll Harris's Clump: one of a group of round barrows on Porton Down, Idmiston  DESIGNATION: Scheduled Monument (No.1014093)  CONDITION: Generally unsatisfactory with major localised problems  PRINCIPAL VULNERABILITY: Extensive animal burrowing  TREND: Declining  OWNERTYPE: Government or Agency  STEENAME: Bronze Age enclosure and two bowl barrows 520m north east of Moll Harris's Clump on Idmiston Down, Idmiston  DESIGNATION: Scheduled Monument (No.1014819)  CONDITION: Generally unsatisfactory with major localised problems  PRINCIPAL VULNERABILITY: Extensive animal burrowing  TREND: Declining  CONTACT: Principal Heritage at Risk Advise 0117 975 0700  STEENAME: Long barrow I40m WSW of the Battery Hill triangulation point, Idmiston  DESIGNATION: Scheduled Monument (No.1014089)  CONDITION: Generally unsatisfactory with major localised problems  PRINCIPAL VULNERABILITY: Extensive animal burrowing  TREND: Declining  DESIGNATION: Scheduled Monument (No.1014089)  CONDITION: Generally unsatisfactory with major localised problems  PRINCIPAL VULNERABILITY: Extensive animal burrowing  TREND: Declining  OWNERTYPE: Government or Agency  CONTACT: Principal Heritage at Risk Advise	DESIGNATION:	Scheduled Monument (No.1014092)	CONDITION:	, , , , , , , , , , , , , , , , , , ,
Bowl barrow 535m SSW of the southern corner of Moll Harris's Clump: one of a group of round barrows on Porton Down, Idmiston  DESIGNATION: Scheduled Monument (No.1014093) CONDITION: Generally unsatisfactory with major localised problems  PRINCIPAL VULNERABILITY: Extensive animal burrowing TREND: Declining  OWNERTYPE Government or Agency CONTACT: Principal Heritage at Risk Advise 0117 975 0700  STIE NAME: Bronze Age enclosure and two bowl barrows 520m north east of Moll Harris's Clump on Idmiston Down, Idmiston  DESIGNATION: Scheduled Monument (No.1014819) CONDITION: Generally unsatisfactory with major localised problems  PRINCIPAL VULNERABILITY: Extensive animal burrowing TREND: Declining  OWNERTYPE Government or Agency CONTACT: Principal Heritage at Risk Advise 0117 975 0700  STIE NAME: Long barrow I40m WSW of the Battery Hill triangulation point, Idmiston  DESIGNATION: Scheduled Monument (No.1014089) CONDITION: Generally unsatisfactory with major localised problems  PRINCIPAL VULNERABILITY: Extensive animal burrowing TREND: Declining  DESIGNATION: Scheduled Monument (No.1014089) CONDITION: Generally unsatisfactory with major localised problems  PRINCIPAL VULNERABILITY: Extensive animal burrowing TREND: Declining  OWNERTYPE Government or Agency CONTACT: Principal Heritage at Risk Advise	PRINCIPAL VULNERABILITY:	Extensive animal burrowing	TREND:	ĕ
One of a group of round barrows on Porton Down, Idmiston  DESIGNATION:  Scheduled Monument (No.1014093)  Scheduled Monument (No.1014093)  CONDITION:  Generally unsatisfactory with major localised problems  PRINCIPAL VULNERABILITY:  Extensive animal burrowing  TREND:  Declining  OWNER TYPE:  Government or Agency  CONTACT:  Principal Heritage at Risk Advise 0117 975 0700  SITE NAME:  Bronze Age enclosure and two bowl barrows 520m north east of Moll Harris's Clump on Idmiston Down, Idmiston  DESIGNATION:  Scheduled Monument (No.1014819)  CONDITION:  Generally unsatisfactory with major localised problems  PRINCIPAL VULNERABILITY:  Extensive animal burrowing  TREND:  Declining  OWNER TYPE:  Long barrow I40m WSW of the Battery Hill triangulation point, Idmiston  DESIGNATION:  Scheduled Monument (No.1014089)  CONDITION:  Generally unsatisfactory with major localised problems  PRINCIPAL VULNERABILITY:  Extensive animal burrowing  TREND:  Declining  OWNER TYPE:  CONDITION:  Generally unsatisfactory with major localised problems  PRINCIPAL VULNERABILITY:  Extensive animal burrowing  TREND:  Declining  OWNER TYPE:  Fixensive animal burrowing  TREND:  Declining  OWNER TYPE:  Principal Heritage at Risk Advise	OWNER TYPE:	Government or Agency	CONTACT:	
With major localised problems PRINCIPAL VULNERABILITY: Extensive animal burrowing TREND: Declining OWNERTYPE: Government or Agency CONTACT: Principal Heritage at Risk Advise 0117 975 0700  SITE NAME: Bronze Age enclosure and two bowl barrows 520m north east of Moll Harris's Clump on Idmiston Down, Idmiston  DESIGNATION: Scheduled Monument (No.1014819) CONDITION: Generally unsatisfactory with major localised problems  PRINCIPAL VULNERABILITY: Extensive animal burrowing TREND: Declining OWNERTYPE: Government or Agency CONTACT: Principal Heritage at Risk Advise 0117 975 0700  SITE NAME: Long barrow I40m WSW of the Battery Hill triangulation point, Idmiston  DESIGNATION: Scheduled Monument (No.1014089) CONDITION: Generally unsatisfactory with major localised problems  PRINCIPAL VULNERABILITY: Extensive animal burrowing TREND: Declining OWNERTYPE: Government or Agency CONTACT: Principal Heritage at Risk Advise  PRINCIPAL VULNERABILITY: Extensive animal burrowing TREND: Declining OWNERTYPE: Government or Agency CONTACT: Principal Heritage at Risk Advise	SITE NAME:			
PRINCIPAL VULNERABILITY: Extensive animal burrowing TREND: Declining OWNER TYPE: Government or Agency contact: Principal Heritage at Risk Advise 0117 975 0700  SITE NAME: Bronze Age enclosure and two bowl barrows 520m north east of Moll Harris's Clump on Idmiston Down, Idmiston  DESIGNATION: Scheduled Monument (No.1014819) CONDITION: Generally unsatisfactory with major localised problems PRINCIPAL VULNERABILITY: Extensive animal burrowing TREND: Declining OWNER TYPE: Government or Agency CONTACT: Principal Heritage at Risk Advise 0117 975 0700  SITE NAME: Long barrow I40m WSW of the Battery Hill triangulation point, Idmiston  DESIGNATION: Scheduled Monument (No.1014089) CONDITION: Generally unsatisfactory with major localised problems PRINCIPAL VULNERABILITY: Extensive animal burrowing TREND: Declining OWNER TYPE: Government or Agency CONTACT: Principal Heritage at Risk Advise	DESIGNATION:	Scheduled Monument (No.1014093)	CONDITION:	, , ,
Bronze Age enclosure and two bowl barrows 520m north east of Moll Harris's Clump on Idmiston Down, Idmiston  DESIGNATION: Scheduled Monument (No.1014819) CONDITION: Generally unsatisfactory with major localised problems  PRINCIPAL VULNERABILITY: Extensive animal burrowing TREND: Declining  OWNER TYPE: Government or Agency CONTACT: Principal Heritage at Risk Advise 0117 975 0700  SITE NAME: Long barrow I40m WSW of the Battery Hill triangulation point, Idmiston  DESIGNATION: Scheduled Monument (No.1014089) CONDITION: Generally unsatisfactory with major localised problems  PRINCIPAL VULNERABILITY: Extensive animal burrowing TREND: Declining  OWNER TYPE: Government or Agency CONTACT: Principal Heritage at Risk Advise	PRINCIPAL VULNERABILITY:	Extensive animal burrowing	TREND:	
OR Idmiston Down, Idmiston  DESIGNATION: Scheduled Monument (No.1014819)  Extensive animal burrowing  OWNER TYPE: Extensive animal burrowing  TREND: Declining  CONTACT: Principal Heritage at Risk Advise 0117 975 0700  SITE NAME: Long barrow I40m WSW of the Battery Hill triangulation point, Idmiston  DESIGNATION: Scheduled Monument (No.1014089)  PRINCIPAL VULNERABILITY: Extensive animal burrowing  TREND: Declining  OWNER TYPE: Government or Agency  CONDITION: Generally unsatisfactory with major localised problems  PRINCIPAL VULNERABILITY: Extensive animal burrowing  TREND: Declining  OWNER TYPE: Government or Agency  CONTACT: Principal Heritage at Risk Advise	OWNER TYPE:	Government or Agency	CONTACT:	Principal Heritage at Risk Adviser 0117 975 0700
with major localised problems  PRINCIPAL VULNERABILITY: Extensive animal burrowing TREND: Declining  OWNER TYPE: Government or Agency CONTACT: Principal Heritage at Risk Advise  0117 975 0700  SITE NAME: Long barrow I40m WSW of the Battery Hill triangulation point, Idmiston  DESIGNATION: Scheduled Monument (No.1014089) CONDITION: Generally unsatisfactory  with major localised problems  PRINCIPAL VULNERABILITY: Extensive animal burrowing TREND: Declining  OWNER TYPE: Government or Agency CONTACT: Principal Heritage at Risk Advise	SITE NAME:		ws 520m north ea	st of Moll Harris's Clump
OWNERTYPE: Government or Agency CONTACT: Principal Heritage at Risk Advise 0117 975 0700  SITE NAME: Long barrow I40m WSW of the Battery Hill triangulation point, Idmiston  DESIGNATION: Scheduled Monument (No.1014089) CONDITION: Generally unsatisfactory with major localised problems  PRINCIPAL VULNERABILITY: Extensive animal burrowing TREND: Declining  OWNER TYPE: Government or Agency CONTACT: Principal Heritage at Risk Advise	designation:	Scheduled Monument (No.1014819)	CONDITION:	
DESIGNATION:  Long barrow I40m WSW of the Battery Hill triangulation point, Idmiston  DESIGNATION:  Scheduled Monument (No.1014089)  CONDITION:  Generally unsatisfactory with major localised problems  PRINCIPAL VULNERABILITY:  Extensive animal burrowing  TREND:  Declining  OWNER TYPE:  Government or Agency  CONTACT:  Principal Heritage at Risk Advise	PRINCIPAL VULNERABILITY:	Extensive animal burrowing	TREND:	0
DESIGNATION: Scheduled Monument (No.1014089) CONDITION: Generally unsatisfactory with major localised problems  PRINCIPAL VULNERABILITY: Extensive animal burrowing TREND: Declining  OWNER TYPE: Government or Agency CONTACT: Principal Heritage at Risk Advise	OWNER TYPE:	Government or Agency	CONTACT:	Principal Heritage at Risk Adviser 0117 975 0700
with major localised problems  PRINCIPAL VULNERABILITY: Extensive animal burrowing TREND: Declining  OWNER TYPE: Government or Agency CONTACT: Principal Heritage at Risk Advise	SITE NAME:	Long barrow I40m WSW of the Battery Hi	II triangulation po	int, Idmiston
PRINCIPAL VULNERABILITY: Extensive animal burrowing trend: Declining owner type: Government or Agency contact: Principal Heritage at Risk Advise	DESIGNATION:	Scheduled Monument (No.1014089)	CONDITION:	•
	PRINCIPAL VULNERABILITY:	Extensive animal burrowing	TREND:	Declining
	OWNER TYPE:	Government or Agency	CONTACT:	Principal Heritage at Risk Adviser 0117 975 0700

- A Immediate risk of further rapid deterioration or loss of fabric; no solution agreed.

  B Immediate risk of further rapid deterioration or loss of fabric; solution agreed but not yet implemented.
- C Slow decay; no solution agreed.
- D Slow decay; solution agreed but not yet implemented.
- E Under repair or in fair to good repair, but no user identified; or under threat of vacancy with no obvious new user (applicable only to buildings capable of beneficial use).
- F Repair scheme in progress and (where applicable) end use or user identified; functionally redundant buildings with new use agreed but not yet implemented.

SITE NAME:	Saucer barrow 400m north east of the spor north west of Idmiston Down, Idmiston	rts ground: one of	a group of round barrows
designation:	Scheduled Monument (No.1013970)	CONDITION:	Generally unsatisfactory with major localised problems
PRINCIPAL VULNERABILITY:	Extensive animal burrowing	TREND:	Declining
OWNER TYPE:	Government or Agency	CONTACT:	Principal Heritage at Risk Adviser 0117 975 0700
SITE NAME:	Two bowl barrows 265m south of the south part of a group of round barrows on Porton		ll Harris's Clump:
DESIGNATION:	Scheduled Monument (No.1014095)	CONDITION:	Generally unsatisfactory with major localised problems
PRINCIPAL VULNERABILITY:	Extensive animal burrowing	TREND:	Declining
OWNER TYPE:	Government or Agency	CONTACT:	Principal Heritage at Risk Adviser 0117 975 0700
SITE NAME:	Two disc barrows and two bowl barrows 90 on Idmiston Down, Idmiston	00m north of Moll	Harris's Clump
DESIGNATION:	Scheduled Monument (No.1015557)	CONDITION:	Generally unsatisfactory with major localised problems
PRINCIPAL VULNERABILITY:	Extensive animal burrowing	TREND:	Declining
OWNER TYPE:	Government or Agency	CONTACT:	Principal Heritage at Risk Adviser
		23.1	0117 975 0700
SITE NAME:	Barrow north east of Mere Down Farm, Kir	ngston Deverill	
DESIGNATION:	Scheduled Monument (No.1003005)	CONDITION:	Extensive significant problems
PRINCIPAL VULNERABILITY:	Arable ploughing	TREND:	Unknown
OWNER TYPE:	Private	CONTACT:	Principal Heritage at Risk Adviser 0117 975 0700
SITE NAME:	Bowl barrow I40m west of Cleeve, Kingston	n Deverill	
DESIGNATION:	Scheduled Monument (No.1015805)	CONDITION:	Extensive significant problems
PRINCIPAL VULNERABILITY:	Arable ploughing	TREND:	Unknown
OWNER TYPE:	Private	CONTACT:	Principal Heritage at Risk Adviser 0117 975 0700
SITE NAME:	Bowl barrow 1480m east of Keysley Farm, K	Kingston Deverill	
DESIGNATION:	Scheduled Monument (No.1019738)	CONDITION:	Extensive significant problems
PRINCIPAL VULNERABILITY:	Arable ploughing	TREND:	Declining
OWNER TYPE:	Private	CONTACT:	Principal Heritage at Risk Adviser 0117 975 0700
SITE NAME:	Bowl barrow 200m south west of Keysley F	arm, Kingston Dev	verill
DESIGNATION:	Scheduled Monument (No.1010405)	CONDITION:	Generally unsatisfactory with major localised problems
PRINCIPAL VULNERABILITY:	Arable clipping	TREND:	Unknown
OWNER TYPE:	Private	CONTACT:	Principal Heritage at Risk Adviser 0117 975 0700
SITE NAME:	Bowl barrow 670m SSE of Kingston Dairy, R	Kingston Deverill	
DESIGNATION:	Scheduled Monument (No.1016903)	CONDITION:	Extensive significant problems
PRINCIPAL VULNERABILITY:	Arable ploughing	TREND:	Declining
OWNER TYPE:	Private	CONTACT:	Principal Heritage at Risk Adviser 0117 975 0700
PRIORITY (FOR BUILDINGS)  A Immediate risk of further rapid	D Slow decay; solution agreed F Repair scheme in	n progress NOTE	ABBREVIATIONS CA Conservation Area

- PRIORITY (FOR BUILDINGS)

  A Immediate risk of further rapid deterioration or loss of fabric; no solution agreed.

  B Immediate risk of further rapid deterioration or loss of fabric; solution agreed but not yet implemented.
- C Slow decay; no solution agreed.
- D Slow decay; solution agreed but not yet implemented.
- E Under repair or in fair to good repair, but no user identified; or under threat of vacancy with no obvious new user (applicable only to buildings capable of beneficial use).
- F Repair scheme in progress and (where applicable) end use or user identified; functionally redundant buildings with new use agreed but not yet implemented.

NOTE: 2011 priority categories are given in brackets.

	Bowl barrow 700m south west of Keysley F	arm, Kingston De	everill	
DESIGNATION:	Scheduled Monument (No.1010406)	CONDITION:	Generally unsatisfactory with major localised problems	
RINCIPAL VULNERABILITY:	Arable clipping	TREND:	Declining	
OWNER TYPE:	Private	CONTACT:	Principal Heritage at Risk Adviser 0117 975 0700	
ITE NAME:	Bowl barrow 735m SSE of Kingston Dairy,	Kingston Deverill		
DESIGNATION:	Scheduled Monument (No.1019605)	CONDITION:	Extensive significant problems	
PRINCIPAL VULNERABILITY:	Arable ploughing	TREND:	Declining	
OWNER TYPE:	Private	CONTACT:	Principal Heritage at Risk Adviser 0117 975 0700	
ITE NAME:	Bowl barrow east of Court Hill Plantation, Kingston Deverill			
DESIGNATION:	Scheduled Monument (No.1010403)	CONDITION:	Generally satisfactory but with significant localised problems	
PRINCIPAL VULNERABILITY:	Extensive animal burrowing	TREND:	Declining	
OWNER TYPE:	Private	CONTACT:	Principal Heritage at Risk Adviser 0117 975 0700	
SITE NAME:	Bowl barrow on Keysley Down, 250m west	of the A350 War	minster-Shaftesbury Road, Kingston Deve	
DESIGNATION:	Scheduled Monument (No.1013877)	CONDITION:	Generally unsatisfactory with major localised problems	
PRINCIPAL VULNERABILITY:	Extensive animal burrowing	TREND:	Declining	
OWNER TYPE:	Private	CONTACT:	Principal Heritage at Risk Adviser 0117 975 0700	
SITE NAME:	Romano-Celtic temple 300m south west of	Keysley Farm, Ki	ngston Deverill	
DECICA IATION I	Scheduled Monument (No.1016907)	CONDITION:	Extensive significant problems	
DESIGNATION:		CONDITION.		
	Arable ploughing	TREND:	Unknown	
PRINCIPAL VULNERABILITY:			- :	
PRINCIPAL VULNERABILITY: DWNER TYPE:	Arable ploughing	TREND:	Unknown Principal Heritage at Risk Adviser	
PRINCIPAL VULNERABILITY:  DWNER TYPE:  SITE NAME:	Arable ploughing Private  The Park round barrow, Kingston Deverill Scheduled Monument (No.1005595)	TREND:	Unknown Principal Heritage at Risk Adviser 0117 975 0700  Generally unsatisfactory with major localised problems	
RINCIPAL VULNERABILITY:  DWNER TYPE:  ITE NAME:  DESIGNATION:  PRINCIPAL VULNERABILITY:	Arable ploughing Private  The Park round barrow, Kingston Deverill Scheduled Monument (No.1005595)  Arable ploughing	TREND: CONTACT:  CONDITION:  TREND:	Unknown Principal Heritage at Risk Adviser 0117 975 0700  Generally unsatisfactory with major localised problems Unknown	
PRINCIPAL VULNERABILITY:  DWNER TYPE:  SITE NAME:  DESIGNATION:  PRINCIPAL VULNERABILITY:	Arable ploughing Private  The Park round barrow, Kingston Deverill Scheduled Monument (No.1005595)	TREND: CONTACT:  CONDITION:	Unknown Principal Heritage at Risk Adviser 0117 975 0700  Generally unsatisfactory with major localised problems	
PRINCIPAL VULNERABILITY:  DWNER TYPE:  SITE NAME:  DESIGNATION:  PRINCIPAL VULNERABILITY:  DWNER TYPE:	Arable ploughing Private  The Park round barrow, Kingston Deverill Scheduled Monument (No.1005595)  Arable ploughing	TREND: CONTACT:  CONDITION:  TREND: CONTACT:	Unknown Principal Heritage at Risk Adviser 0117 975 0700  Generally unsatisfactory with major localised problems Unknown Principal Heritage at Risk Adviser 0117 975 0700	
PRINCIPAL VULNERABILITY:  DWNER TYPE:  SITE NAME:  DESIGNATION:  PRINCIPAL VULNERABILITY:  DWNER TYPE:	Arable ploughing Private  The Park round barrow, Kingston Deverill Scheduled Monument (No.1005595)  Arable ploughing Private  Moated site and fishponds south east of Rounds Scheduled Monument (No.1013876)	TREND: CONTACT:  CONDITION:  TREND: CONTACT:	Unknown Principal Heritage at Risk Adviser 0117 975 0700  Generally unsatisfactory with major localised problems Unknown Principal Heritage at Risk Adviser 0117 975 0700  ck Generally satisfactory but with significant localised problems	
RINCIPAL VULNERABILITY:  DWNER TYPE:  ITE NAME:  DESIGNATION:  DWNER TYPE:  ITE NAME:  DESIGNATION:	Arable ploughing Private  The Park round barrow, Kingston Deverill Scheduled Monument (No.1005595)  Arable ploughing Private  Moated site and fishponds south east of Rounds Scheduled Monument (No.1013876)  Plant growth	TREND: CONTACT:  CONDITION: TREND: CONTACT:	Unknown Principal Heritage at Risk Adviser 0117 975 0700  Generally unsatisfactory with major localised problems Unknown Principal Heritage at Risk Adviser 0117 975 0700  ck Generally satisfactory but with significant localised problems Declining	
PRINCIPAL VULNERABILITY:  DOWNER TYPE:  SITE NAME:  DESIGNATION:  DWINER TYPE:  SITE NAME:  DESIGNATION:  PRINCIPAL VULNERABILITY:  DESIGNATION:	Arable ploughing Private  The Park round barrow, Kingston Deverill Scheduled Monument (No.1005595)  Arable ploughing Private  Moated site and fishponds south east of Rounds Scheduled Monument (No.1013876)	TREND: CONTACT:  CONDITION: TREND: CONTACT:  CONTACT:  CONDITION:	Unknown Principal Heritage at Risk Adviser 0117 975 0700  Generally unsatisfactory with major localised problems Unknown Principal Heritage at Risk Adviser 0117 975 0700  ck Generally satisfactory but with significant localised problems	
PRINCIPAL VULNERABILITY:  DOWNER TYPE:  SITE NAME:  DESIGNATION:  PRINCIPAL VULNERABILITY:  DOWNER TYPE:  SITE NAME:  DESIGNATION:  PRINCIPAL VULNERABILITY:  DOWNER TYPE:	Arable ploughing Private  The Park round barrow, Kingston Deverill Scheduled Monument (No.1005595)  Arable ploughing Private  Moated site and fishponds south east of Rounds Scheduled Monument (No.1013876)  Plant growth	TREND: CONTACT:  CONDITION:  TREND: CONTACT:  Owden Farm, Lacoo CONDITION:  TREND:	Unknown Principal Heritage at Risk Adviser 0117 975 0700  Generally unsatisfactory with major localised problems Unknown Principal Heritage at Risk Adviser 0117 975 0700  ck Generally satisfactory but with significant localised problems Declining Principal Heritage at Risk Adviser	
PRINCIPAL VULNERABILITY: DOWNER TYPE:  SITE NAME: DESIGNATION: PRINCIPAL VULNERABILITY: DOWNER TYPE:  SITE NAME: DESIGNATION: PRINCIPAL VULNERABILITY: DOWNER TYPE:	Arable ploughing Private  The Park round barrow, Kingston Deverill Scheduled Monument (No.1005595)  Arable ploughing Private  Moated site and fishponds south east of Ro Scheduled Monument (No.1013876)  Plant growth Private	TREND: CONTACT:  CONDITION:  TREND: CONTACT:  Owden Farm, Lacoo CONDITION:  TREND:	Unknown Principal Heritage at Risk Adviser 0117 975 0700  Generally unsatisfactory with major localised problems Unknown Principal Heritage at Risk Adviser 0117 975 0700  ck Generally satisfactory but with significant localised problems Declining Principal Heritage at Risk Adviser	
PRINCIPAL VULNERABILITY:  DOWNER TYPE:  SITE NAME:  DESIGNATION:  PRINCIPAL VULNERABILITY:  DOWNER TYPE:	Arable ploughing Private  The Park round barrow, Kingston Deverill Scheduled Monument (No.1005595)  Arable ploughing Private  Moated site and fishponds south east of Ro Scheduled Monument (No.1013876)  Plant growth Private  Settlement south east of Latton, Latton	TREND: CONTACT:  CONDITION: TREND: CONTACT:  Owden Farm, Lacor CONDITION: TREND: CONTACT:	Unknown Principal Heritage at Risk Adviser 0117 975 0700  Generally unsatisfactory with major localised problems Unknown Principal Heritage at Risk Adviser 0117 975 0700  ck  Generally satisfactory but with significant localised problems Declining Principal Heritage at Risk Adviser 0117 975 0700	

- A Immediate risk of further rapid deterioration or loss of fabric; no solution agreed.

  B Immediate risk of further rapid deterioration or loss of fabric; solution agreed but not yet implemented.
- C Slow decay; no solution agreed.
- D Slow decay; solution agreed but not yet implemented.
- E Under repair or in fair to good repair, but no user identified; or under threat of vacancy with no obvious new user (applicable only to buildings capable of beneficial use).
- F Repair scheme in progress and (where applicable) end use or user identified; functionally redundant buildings with new use agreed but not yet implemented.

## NOTE: 2011 priority categories are given in brackets.

# ABBREVIATIONS

Mineral extraction / related subsidence more Declaring Private Control Principal Heritage at Risk Adviser 0117 975 0700  Medieval pottery kins, Milford Farm, Laverstock  Description of Private Control Principal Heritage at Risk Adviser 0117 975 0700  Medieval pottery kins, Milford Farm, Laverstock  Description of Private Control Principal Heritage at Risk Adviser 0117 975 0700  Description of Private Control Private Control Principal Heritage at Risk Adviser 0117 975 0700  Description of Private Control Principal Heritage at Risk Adviser 0117 975 0700  Description of Private Control Principal Heritage at Risk Adviser 0117 975 0700  Description of Private Control Principal Heritage at Risk Adviser 0117 975 0700  Description of Private Control Principal Heritage at Risk Adviser 0117 975 0700  Description of Private Control Principal Heritage at Risk Adviser 0117 975 0700  Description of Private Control Principal Heritage at Risk Adviser 0117 975 0700  Description of Private Control Principal Heritage at Risk Adviser 0117 975 0700  Description of Private Control Principal Heritage at Risk Adviser 0117 975 0700  Description of Private Control Principal Heritage at Risk Adviser 0117 975 0700  Description of Private Control Principal Heritage at Risk Adviser 0117 975 0700  Description of Private Control Principal Heritage at Risk Adviser 0117 975 0700  Description of Private Control Principal Heritage at Risk Adviser 0117 975 0700  Description of Private Control Principal Heritage at Risk Adviser 0117 975 0700  Description of Private Control Principal Heritage at Risk Adviser 0117 975 0700  Description of Private Control Principal Heritage at Risk Adviser 0117 975 0700  Description of Private Control Private Control Principal Heritage at Risk Adviser 0117 975 0700  Description of Private Control Private Control Principal Heritage at Risk Adviser 0117 975 0700  Description of Private Control	SITE NAME:	Settlement west of Latton, Latton		
Private   Private   Private   Private   Private   Principal Heritage at Risk Adviser   0117 975 0700	DESIGNATION:	Scheduled Monument (No.1004689)	CONDITION:	Extensive significant problems
Medieval pottery klins, Milford Farm, Laverstock  Scheduled Monument (No.1003252) CONATION Extensive significant problems  Arable ploughing INSAN CONTROL Principal Heritage at Risk Adviser 0117 975 0700  Bell barrow on Rook Hill, 200m west of Pertwood Wood, Longbridge Deverill  DUMENTIAL SCHEDULED PRINCIPLE CONTROL Principal Heritage at Risk Adviser 0117 975 0700  Arable clipping INSAN CONTROL Principal Heritage at Risk Adviser 0117 975 0700  TOTAL SCHEDULE AND CONTROL PRINCIPLE PR	PRINCIPAL VULNERABILITY:	Mineral extraction / related subsidence	TREND:	Declining
Scheduled Monument (No.1003252) CONDINCE  Private  Bell barrow on Rook Hill, 200m west of Pertwood Wood, Longbridge Deverill  Scheduled Monument (No.1010470) CONDINCE  Private  Bell barrow on Rook Hill, 200m west of Pertwood Wood, Longbridge Deverill  Scheduled Monument (No.1010470) CONDINCE  Private  Scheduled Monument (No.1010470) CONDINCE  Private  CONDINCE  Private  CONDINCE  Round barrow south west of Parsonage Down, Longbridge Deverill  BERGANICHE  Round barrow south west of Parsonage Down, Longbridge Deverill  BERGANICHE  BERGANICHE  Round barrow south west of Parsonage Down, Longbridge Deverill  BERGANICHE  BERGANICHE  Round barrow south west of Parsonage Down, Longbridge Deverill  BERGANICHE  BERGANICHE  Round barrow south west of Parsonage Down, Longbridge Deverill  BERGANICHE  BERGANICHE  ROUND BARROW  Arable ploughing  Private  CONDINCE  Private  CONDINCE  Bettensive significant problems  Extensive significant problems  Bettensive significant problems  CONDINCE  Private  CON	OWNER TYPE:	Private	CONTACT:	, –
Private Privat	SITE NAME:	Medieval pottery kilns, Milford Farm, Lavers	tock	
Private  Bell barrow on Rook Hill, 200m west of Pertwood Wood, Longbridge Deverill  DESIGNATION  Scheduled Monument (No.1010470)  CONDITION  Scheduled Monument (No.1010470)  CONDITION  Arable clipping  TISPAD  Unknown  Private  Round barrow south west of Parsonage Down, Longbridge Deverill  Basicianation  Scheduled Monument (No.1005622)  CONDITION  Arable ploughing  TISPAD  Unknown  Unknown  Unknown  Unknown  Unknown  Private  CONTRET  Private  Long barrow 600m north of Hebden Farm, Luckington  DESIGNATION  Scheduled Monument (No.1010395)  CONTRET  Private  Designation  Scheduled Monument (No.1010395)  CONTRET  Private  Enclosure on the summit of Rodmead Hill, Malden Bradley with Yarnfield  CONTRET  Private  Enclosure on the summit of Rodmead Hill, Malden Bradley with Yarnfield  CONTRET  Private  Enclosure on the summit of Rodmead Hill, Malden Bradley with Yarnfield  CONTRET  Private  Enclosure on the summit of Rodmead Hill, Malden Bradley with Yarnfield  CONTRET  CONTRET  Private  Enclosure on the summit of Rodmead Hill, Malden Bradley with Yarnfield  CONTRET  CONTRET  Private  Enclosure on the summit of Rodmead Farm, Malden Bradley with Yarnfield  CONTRET  CONTRET  Private  CONTRET  Two saucer barrows 775m south east of Rodmead Farm, Malden Bradley with Yarnfield  TREADME  Two saucer barrows 775m south east of Rodmead Farm, Malden Bradley with Yarnfield  CONTRET  The CONTRET  Private  CONTRET  Private  CONTRET  Private  CONTRET  Private  CONTRET  Private  CONTRET  Private  Private  CONTRET  Private  CONTRET  Private  Private  CONTRET  Private  CONTRET  Private  CONTRET  Private  CONTRET  Private  Private  CONTRET  Private  CONTRET  Private  CONTRET  Private  Private  CONTRET  Private  Private  Private  CONTRET  Private  Private  CONTRET  Private  Private  Private  CONTRET  Private  Privat	DESIGNATION:	Scheduled Monument (No.1003252)	CONDITION:	Extensive significant problems
Bell barrow on Rook Hill, 200m west of Pertwood Wood, Longbridge Deverill  CEGICANTION:  Scheduled Monument (No.1010470)  CONDITION:  Arable clipping  TREND  Unknown  DIVINORY  Private  CONTACT:  Principal Heritage at Risk Adviser 0117 975 0700  CONDITION:  Extensive significant problems  CONTACT:  Principal Heritage at Risk Adviser 0117 975 0700  CONDITION:  CONDITION:  CONDITION:  CONDITION:  CONDITION:  CONDITION:  CONDITION:  CONDITION:  CONTACT:  Principal Heritage at Risk Adviser 0117 975 0700  CONTACT:  Principal Heritage at Risk Adviser 0117 975 0700  CONTACT:  Principal Heritage at Risk Adviser 0117 975 0700  CONTACT:  Principal Heritage at Risk Adviser 0117 975 0700  CONTACT:  Principal Heritage at Risk Adviser 0117 975 0700  CONTACT:  Principal Heritage at Risk Adviser 0117 975 0700  CONTACT:  Principal Heritage at Risk Adviser 0117 975 0700  CONTACT:  Principal Heritage at Risk Adviser 0117 975 0700  CONTACT:  Principal Heritage at Risk Adviser 0117 975 0700  CONTACT:  Principal Heritage at Risk Adviser 0117 975 0700  CONTACT:  CONTACT:  CONTACT:  Principal Heritage at Risk Adviser 0117 975 0700  CONTACT:	PRINCIPAL VULNERABILITY:	Arable ploughing	TREND:	
Scheduled Monument (No.1010470)  Scheduled Monument (No.1010470)  Scheduled Monument (No.1010470)  Scheduled Monument (No.1010470)  Scheduled Monument (No.1005622)  Scheduled Monument (No.10105622)  Scheduled Monument (No.1010395)  Scheduled Monument (No.1017704)  Scheduled Monument (No.1017697)	OWNER TYPE:	Private	CONTACT:	
with major localised problems White major localised problems Unknown Private P	SITE NAME:	Bell barrow on Rook Hill, 200m west of Per	rtwood Wood, Lo	ngbridge Deverill
Private Private CONTACT: Principal Heritage at Risk Adviser 0117 975 0700  SITE NAME: Round barrow south west of Parsonage Down, Longbridge Deverill  DESIGNATION: Scheduled Monument (No.1005622) CONDITION: Extensive significant problems  Arable ploughing TREND: Unknown  Private CONTACT: Principal Heritage at Risk Adviser 0117 975 0700  SITE NAME: Long barrow 600m north of Hebden Farm, Luckington  DESIGNATION: Scheduled Monument (No.1010395) CONDITION: Extensive significant problems  FRINCIPAL VULNERABILITY: Arable ploughing TREND: Stable  DESIGNATION: Scheduled Monument (No.1010395) CONDITION: Extensive significant problems  FRINCIPAL VULNERABILITY: Arable clipping TREND: Scheduled Monument (No.1017704) CONDITION: Generally satisfactory but with significant localised problems  DESIGNATION: Scheduled Monument (No.1017704) CONDITION: Generally satisfactory but with significant localised problems  DESIGNATION: Scheduled Monument (No.1017697) CONDITION: Private Pr	DESIGNATION:	Scheduled Monument (No.1010470)	CONDITION:	
Round barrow south west of Parsonage Down, Longbridge Deverill  DESIGNATION: Scheduled Monument (No.1005622) CONDITION: Arable ploughing TIREND: Unknown Principal Heritage at Risk Adviser 0117 975 0700  DESIGNATION: Scheduled Monument (No.1010395) DESIGNATION: Scheduled Monument (No.1010395) DESIGNATION: Scheduled Monument (No.1010395) DESIGNATION: Private DOWNERTYPE Private DOWNERTYPE Private DESIGNATION: Scheduled Monument (No.1017704) DESIGNATION: DESIG	PRINCIPAL VULNERABILITY:	Arable clipping	TREND:	Unknown
Scheduled Monument (No.1005622)  CONDITION  Extensive significant problems  Arable ploughing  TREND  Unknown  Private  CONTACT:  Principal Heritage at Risk Adviser 0117 975 0700  STENANCE:  Long barrow 600m north of Hebden Farm, Luckington  DESIGNATION:  Scheduled Monument (No.1010395)  CONDITION:  Extensive significant problems  TREND  Stable  CONTACT:  Principal Heritage at Risk Adviser 0117 975 0700  STENANCE:  Private  CONTACT:  Principal Heritage at Risk Adviser 0117 975 0700  STENANCE:  Enclosure on the summit of Rodmead Hill, Maiden Bradley with Yarnfield  CONDITION:  SCHEDULE With significant localised problems  DUNINGWALLIANS ADVISED  DUNINGWALLIANS ADVISED  PRIVATE  CONTACT:  Principal Heritage at Risk Adviser 0117 975 0700  STENANCE:  Two saucer barrows 775m south east of Rodmead Farm, Maiden Bradley with Yarnfield  DESIGNATION:  STENANCE:  Two saucer barrows 775m south east of Rodmead Farm, Maiden Bradley with Yarnfield  DESIGNATION:  STENANCE:  Two saucer barrows 775m south east of Rodmead Farm, Maiden Bradley with Yarnfield  DESIGNATION:  STENANCE:  Two saucer barrows 775m south east of Rodmead Farm, Maiden Bradley with Yarnfield  DESIGNATION:  STENANCE:  Two saucer barrows 775m south east of Rodmead Farm, Maiden Bradley with Yarnfield  DESIGNATION:  STENANCE:  DINTON Extensive significant problems  TREND:  Unknown  ONNERTYPE:  Private  Bohune Down round barrow, Manningford  Scheduled Monument (No.103036)  CONDITION:  Extensive significant problems  TREND:  Unknown  OUNTACT:  Principal Heritage at Risk Adviser  0117 975 0700	OWNER TYPE:	Private	CONTACT:	, – –
Arable ploughing TREND: Unknown  Private CONTACT: Principal Heritage at Risk Adviser  O117 975 0700  STEINAME Long barrow 600m north of Hebden Farm, Luckington  DESIGNATION: Scheduled Monument (No.1010395)  STEINAME CONTACT: Principal Heritage at Risk Adviser  O117 975 0700  STEINAME Private CONTACT: Principal Heritage at Risk Adviser  O117 975 0700  STEINAME Enclosure on the summit of Rodmead Hill, Maiden Bradley with Yarnfield  DESIGNATION: Scheduled Monument (No.1017704)  CONDITION: Generally satisfactory  but with significant localised problems  OWNERTYPE: Private CONTACT: Principal Heritage at Risk Adviser  O117 975 0700  STEINAME TYPE: Private CONTACT: Principal Heritage at Risk Adviser  O117 975 0700  STEINAME TYPE: Two saucer barrows 775m south east of Rodmead Farm, Maiden Bradley with Yarnfield  DESIGNATION: Scheduled Monument (No.1017697)  CONTACT: Principal Heritage at Risk Adviser  O117 975 0700  STEINAME Scheduled Monument (No.1017697)  CONTACT: Principal Heritage at Risk Adviser  O117 975 0700  STEINAME Bohune Down round barrow, Manningford  DESIGNATION: Scheduled Monument (No.103036)  SCHEDURG VALUERBREITY: Arable ploughing TREND: Unknown  OWNERTYPE: Private CONTACT: Principal Heritage at Risk Adviser  O117 975 0700	SITE NAME:	Round barrow south west of Parsonage Do	wn, Longbridge D	Deverill
Arable ploughing TREND: Unknown  Private CONTACT: Principal Heritage at Risk Adviser  O117 975 0700  STEINAME Long barrow 600m north of Hebden Farm, Luckington  DESIGNATION: Scheduled Monument (No.1010395)  STEINAME CONTACT: Principal Heritage at Risk Adviser  O117 975 0700  STEINAME Private CONTACT: Principal Heritage at Risk Adviser  O117 975 0700  STEINAME Enclosure on the summit of Rodmead Hill, Maiden Bradley with Yarnfield  DESIGNATION: Scheduled Monument (No.1017704)  CONDITION: Generally satisfactory  but with significant localised problems  OWNERTYPE: Private CONTACT: Principal Heritage at Risk Adviser  O117 975 0700  STEINAME TYPE: Private CONTACT: Principal Heritage at Risk Adviser  O117 975 0700  STEINAME TYPE: Two saucer barrows 775m south east of Rodmead Farm, Maiden Bradley with Yarnfield  DESIGNATION: Scheduled Monument (No.1017697)  CONTACT: Principal Heritage at Risk Adviser  O117 975 0700  STEINAME Scheduled Monument (No.1017697)  CONTACT: Principal Heritage at Risk Adviser  O117 975 0700  STEINAME Bohune Down round barrow, Manningford  DESIGNATION: Scheduled Monument (No.103036)  SCHEDURG VALUERBREITY: Arable ploughing TREND: Unknown  OWNERTYPE: Private CONTACT: Principal Heritage at Risk Adviser  O117 975 0700	DESIGNATION:	Scheduled Monument (No.1005622)	CONDITION:	Extensive significant problems
Long barrow 600m north of Hebden Farm, Luckington  Scheduled Monument (No.1010395)  CONDITION: Extensive significant problems  Private  Private  CONTACT: Principal Heritage at Risk Adviser  O117 975 0700  STENAME: Enclosure on the summit of Rodmead Hill, Maiden Bradley with Yarnfield  DESIGNATION: Scheduled Monument (No.1017704)  CONDITION: Generally satisfactory but with significant localised problems  Private  Private  CONTACT: Principal Heritage at Risk Adviser  O117 975 0700  STENAME: ONDITION: Generally satisfactory but with significant localised problems  Private  CONTACT: Principal Heritage at Risk Adviser  O117 975 0700  Two saucer barrows 775m south east of Rodmead Farm, Maiden Bradley with Yarnfield  DESIGNATION: Scheduled Monument (No.1017697)  CONDITION: Extensive significant problems  PRINCIPAL VILLIERABLITY: Arable ploughing  TREND: Unknown  DEVINICAL VILLIERABLITY: Arable ploughing  TREND: Unknown  Private  CONTACT: Principal Heritage at Risk Adviser  O117 975 0700  STENAME: Bohune Down round barrow, Manningford  DESIGNATION: Scheduled Monument (No.1003036)  CONDITION: Extensive significant problems  OBSIGNATION: Scheduled Monument (No.1003036)  CONDITION: Extensive significant problems  TREND: Unknown  OTHER MAIL OF THE PRINC: Unknown  DESIGNATION: Scheduled Monument (No.1003036)  CONDITION: Extensive significant problems  TREND: Unknown  DESIGNATION: Scheduled Monument (No.1003036)  CONDITION: Extensive significant problems  TREND: Unknown  DESIGNATION: OND TREND: Unknown  DESIGNATION: Private CONTACT: Principal Heritage at Risk Adviser	PRINCIPAL VULNERABILITY:		TREND:	
Scheduled Monument (No.1010395)  CONDITION: Extensive significant problems  Private Stable  CONTACT: Principal Heritage at Risk Adviser 0117 975 0700  Enclosure on the summit of Rodmead Hill, Maiden Bradley with Yarnfield  DESIGNATION: Scheduled Monument (No.1017704)  CONDITION: Generally satisfactory but with significant localised problems  PRINCIPAL VALNERABILITY: Arable clipping TREND: Unknown  CONTACT: Principal Heritage at Risk Adviser 0117 975 0700  ETE NAME: Two saucer barrows 775m south east of Rodmead Farm, Maiden Bradley with Yarnfield  DESIGNATION: Scheduled Monument (No.1017697)  EXTEND: Unknown  DESIGNATION: Scheduled Monument (No.1017697)  CONDITION: Extensive significant problems  PRINCIPAL VALNERABILITY: Arable ploughing TREND: Unknown  DOWNER TYPE: Principal Heritage at Risk Adviser 0117 975 0700  EXTENSIVE Bohune Down round barrow, Manningford  Settensive: Scheduled Monument (No.1003036)  EXTENSIVE Bohune Down round barrow, Manningford  DESIGNATION: Scheduled Monument (No.1003036)  EXTENSIVE Bohune Down round barrow, Manningford  Extensive significant problems 0117 975 0700  EXTENSIVE Bohune Down round barrow, Manningford  DESIGNATION: Scheduled Monument (No.1003036)  EXTENSIVE Bohune Down round barrow, Manningford  EXTENSIVE Bohune Down round barrow, Manningford  DESIGNATION: Scheduled Monument (No.1003036)  EXTENSIVE Unknown  ONTACT: Principal Heritage at Risk Adviser  ONTACT: Principal Heritage at Risk Adviser	OWNER TYPE:	Private	CONTACT:	, –
Arable ploughing TREND: Stable OWNERTYPE Private CONTACT: Principal Heritage at Risk Adviser 0117 975 0700  SITE NAME: Enclosure on the summit of Rodmead Hill, Maiden Bradley with Yarnfield  DESIGNATION: Scheduled Monument (No.1017704) CONDITION: Generally satisfactory but with significant localised problems  PRINCIPAL VULNERABILITY: Arable clipping TREND: Unknown  OWNERTYPE Private CONTACT: Principal Heritage at Risk Adviser 0117 975 0700  SITE NAME: Two saucer barrows 775m south east of Rodmead Farm, Maiden Bradley with Yarnfield  DESIGNATION: Scheduled Monument (No.1017697) CONDITION: Extensive significant problems  PRINCIPAL VULNERABILITY: Arable ploughing TREND: Unknown  OWNERTYPE Private CONTACT: Principal Heritage at Risk Adviser 0117 975 0700  SITE NAME: Bohune Down round barrow, Manningford  DESIGNATION: Scheduled Monument (No.1003036) CONDITION: Extensive significant problems  OFFINAL CONTACT: Principal Heritage at Risk Adviser 0117 975 0700  SITE NAME: Bohune Down round barrow, Manningford  DESIGNATION: Scheduled Monument (No.1003036) CONDITION: Extensive significant problems  PRINCIPAL VULNERABILITY: Arable ploughing TREND: Unknown  OWNERTYPE Private CONTACT: Principal Heritage at Risk Adviser  OWNERTYPE Private CONTACT: Principal Heritage at Risk Adviser	SITE NAME:	Long barrow 600m north of Hebden Farm,	Luckington	
Private Contact: Principal Heritage at Risk Adviser 0117 975 0700  SITE NAME: Enclosure on the summit of Rodmead Hill, Maiden Bradley with Yarnfield  DESIGNATION: Scheduled Monument (No.1017704) CONDITION: Generally satisfactory but with significant localised problems  PRINCIPAL VULNERABILITY: Arable clipping TREND: Unknown  OWNERTYPE: Private CONTACT: Principal Heritage at Risk Adviser  0117 975 0700  SITE NAME: Two saucer barrows 775m south east of Rodmead Farm, Maiden Bradley with Yarnfield  DESIGNATION: Scheduled Monument (No.1017697) CONDITION: Extensive significant problems  PRINCIPAL VULNERABILITY: Arable ploughing TREND: Unknown  OWNERTYPE: Private CONTACT: Principal Heritage at Risk Adviser  0117 975 0700  SITE NAME: Bohune Down round barrow, Manningford  DESIGNATION: Scheduled Monument (No.1003036) CONDITION: Extensive significant problems  PRINCIPAL VULNERABILITY: Arable ploughing TREND: Unknown  DESIGNATION: Scheduled Monument (No.1003036) CONDITION: Extensive significant problems  PRINCIPAL VULNERABILITY: Arable ploughing TREND: Unknown  DESIGNATION: Scheduled Monument (No.1003036) CONDITION: Extensive significant problems  PRINCIPAL VULNERABILITY: Arable ploughing TREND: Unknown  OWNERTYPE: Private CONTACT: Principal Heritage at Risk Adviser	DESIGNATION:	Scheduled Monument (No.1010395)	CONDITION:	Extensive significant problems
Enclosure on the summit of Rodmead Hill, Maiden Bradley with Yarnfield  DESIGNATION: Scheduled Monument (No.1017704) CONDITION: Generally satisfactory but with significant localised problems  PRINCIPAL VULNERABILITY: Arable clipping TREND: Unknown  OWNER TYPE Private CONTACT: Principal Heritage at Risk Adviser  0117 975 0700  SITE NAME: Two saucer barrows 775m south east of Rodmead Farm, Maiden Bradley with Yarnfield  DESIGNATION: Scheduled Monument (No.1017697) CONDITION: Extensive significant problems  PRINCIPAL VULNERABILITY: Arable ploughing TREND: Unknown  OWNER TYPE Private CONTACT: Principal Heritage at Risk Adviser  0117 975 0700  SITE NAME: Bohune Down round barrow, Manningford  DESIGNATION: Scheduled Monument (No.1003036) CONDITION: Extensive significant problems  OUT ON TACT: Principal Heritage at Risk Adviser  0117 975 0700  SITE NAME: Bohune Down round barrow, Manningford  DESIGNATION: Scheduled Monument (No.1003036) CONDITION: Extensive significant problems  PRINCIPAL VULNERABILITY: Arable ploughing TREND: Unknown  OWNER TYPE Private CONTACT: Principal Heritage at Risk Adviser  OUNDITION: Extensive significant problems  PRINCIPAL VULNERABILITY: Arable ploughing TREND: Unknown  OWNER TYPE Private CONTACT: Principal Heritage at Risk Adviser	PRINCIPAL VULNERABILITY:	Arable ploughing	TREND:	
DESIGNATION:  Scheduled Monument (No.1017704)  CONDITION:  Generally satisfactory but with significant localised problems but with significant localised problems owner type:  Private  Two saucer barrows 775m south east of Rodmead Farm, Maiden Bradley with Yarnfield  DESIGNATION:  Scheduled Monument (No.1017697)  CONDITION:  Extensive significant problems  PRINCIPAL VULNERABILITY:  Arable ploughing  TREND:  Unknown  OWNER TYPE:  Private  CONTACT:  Principal Heritage at Risk Adviser  0117 975 0700  SITE NAME:  Bohune Down round barrow, Manningford  DESIGNATION:  Scheduled Monument (No.1003036)  CONDITION:  Extensive significant problems  0117 975 0700  Extensive significant problems  OUT 975 0700  DESIGNATION:  Scheduled Monument (No.1003036)  CONDITION:  Extensive significant problems  OUT 975 0700  DESIGNATION:  DESIGNATION:  Scheduled Monument (No.1003036)  DESIGNATION:  PURNOWN  OWNER TYPE:  Private  CONTACT:  Principal Heritage at Risk Adviser  OURNOWN  OWNER TYPE:  Private  Private  Private  Private  Private  Principal Heritage at Risk Adviser  OURNOWN  OWNER TYPE:  Principal Heritage at Risk Adviser	OWNER TYPE:	Private	CONTACT:	, -
but with significant localised problems PRINCIPAL VULNERABILITY: Arable clipping TREND: Unknown OWNER TYPE Private CONTACT: Principal Heritage at Risk Adviser 0117 975 0700  SITE NAME: Two saucer barrows 775m south east of Rodmead Farm, Maiden Bradley with Yarnfield  DESIGNATION: Scheduled Monument (No.1017697) CONDITION: Extensive significant problems PRINCIPAL VULNERABILITY: Arable ploughing TREND: Unknown OWNER TYPE Private CONTACT: Principal Heritage at Risk Adviser 0117 975 0700  SITE NAME: Bohune Down round barrow, Manningford  DESIGNATION: Scheduled Monument (No.1003036) CONDITION: Extensive significant problems PRINCIPAL VULNERABILITY: Arable ploughing TREND: Unknown OWNER TYPE Private CONTACT: Principal Heritage at Risk Adviser	SITE NAME:	Enclosure on the summit of Rodmead Hill, I	Maiden Bradley w	ith Yarnfield
OWNERTYPE Private CONTACT: Principal Heritage at Risk Adviser 0117 975 0700  Two saucer barrows 775m south east of Rodmead Farm, Maiden Bradley with Yarnfield  DESIGNATION: Scheduled Monument (No.1017697) CONDITION: Extensive significant problems  PRINCIPAL VULNERABILITY: Arable ploughing TREND: Unknown  OWNER TYPE: Private CONTACT: Principal Heritage at Risk Adviser 0117 975 0700  SITE NAME: Bohune Down round barrow, Manningford  DESIGNATION: Scheduled Monument (No.1003036) CONDITION: Extensive significant problems  PRINCIPAL VULNERABILITY: Arable ploughing TREND: Unknown  OWNER TYPE: Private CONTACT: Principal Heritage at Risk Adviser	DESIGNATION:	Scheduled Monument (No.1017704)	CONDITION:	Generally satisfactory but with significant localised problems
Two saucer barrows 775m south east of Rodmead Farm, Maiden Bradley with Yarnfield  DESIGNATION: Scheduled Monument (No.1017697) CONDITION: Extensive significant problems  PRINCIPAL VULNERABILITY: Arable ploughing TREND: Unknown  DOWNER TYPE: Private CONTACT: Principal Heritage at Risk Adviser  0117 975 0700  BOHUME Down round barrow, Manningford  DESIGNATION: Scheduled Monument (No.1003036) CONDITION: Extensive significant problems  PRINCIPAL VULNERABILITY: Arable ploughing TREND: Unknown  DOWNER TYPE: Private CONTACT: Principal Heritage at Risk Adviser	PRINCIPAL VULNERABILITY:	Arable clipping	TREND:	
DESIGNATION: Scheduled Monument (No.1017697) CONDITION: Extensive significant problems  PRINCIPAL VULNERABILITY: Arable ploughing TREND: Unknown  OWNER TYPE: Private CONTACT: Principal Heritage at Risk Adviser  0117 975 0700  Bohune Down round barrow, Manningford  DESIGNATION: Scheduled Monument (No.1003036) CONDITION: Extensive significant problems  PRINCIPAL VULNERABILITY: Arable ploughing TREND: Unknown  OWNER TYPE: Private CONTACT: Principal Heritage at Risk Adviser	OWNER TYPE:	Private	CONTACT:	
PRINCIPAL VULNERABILITY: Arable ploughing TREND: Unknown OWNER TYPE: Private CONTACT: Principal Heritage at Risk Adviser 0117 975 0700  SITE NAME: Bohune Down round barrow, Manningford  DESIGNATION: Scheduled Monument (No.1003036) CONDITION: Extensive significant problems PRINCIPAL VULNERABILITY: Arable ploughing TREND: Unknown OWNER TYPE: Private CONTACT: Principal Heritage at Risk Adviser	SITE NAME:	Two saucer barrows 775m south east of Ro	odmead Farm, Mai	den Bradley with Yarnfield
OWNER TYPE:  Private  CONTACT:  Principal Heritage at Risk Adviser 0117 975 0700  SITE NAME:  Bohune Down round barrow, Manningford  DESIGNATION:  Scheduled Monument (No.1003036)  CONDITION:  Extensive significant problems PRINCIPAL VULNERABILITY:  Arable ploughing  TREND:  Unknown  OWNER TYPE:  Private  CONTACT:  Principal Heritage at Risk Adviser	DESIGNATION:	Scheduled Monument (No.1017697)	CONDITION:	Extensive significant problems
Bohune Down round barrow, Manningford  DESIGNATION: Scheduled Monument (No.1003036) CONDITION: Extensive significant problems  PRINCIPAL VULNERABILITY: Arable ploughing TREND: Unknown  DOWNER TYPE: Private CONTACT: Principal Heritage at Risk Adviser	PRINCIPAL VULNERABILITY:	Arable ploughing	TREND:	
DESIGNATION: Scheduled Monument (No.1003036) CONDITION: Extensive significant problems  PRINCIPAL VULNERABILITY: Arable ploughing TREND: Unknown  OWNER TYPE: Private CONTACT: Principal Heritage at Risk Adviser	OWNER TYPE:	Private	CONTACT:	, –
PRINCIPAL VULNERABILITY: Arable ploughing TREND: Unknown owner type: Private contact: Principal Heritage at Risk Adviser	SITE NAME:	Bohune Down round barrow, Manningford		
PRINCIPAL VULNERABILITY: Arable ploughing TREND: Unknown owner type: Private contact: Principal Heritage at Risk Adviser	DESIGNATION:	Scheduled Monument (No.1003036)	CONDITION:	Extensive significant problems
	PRINCIPAL VULNERABILITY:		TREND:	
0117 975 0700	OWNER TYPE:		CONTACT:	Principal Heritage at Risk Adviser
				0117 975 0700

- A Immediate risk of further rapid deterioration or loss of fabric; no solution agreed.

  B Immediate risk of further rapid deterioration or loss of fabric; solution agreed but not yet implemented.
- C Slow decay; no solution agreed.
- D Slow decay; solution agreed but not yet implemented.
- E Under repair or in fair to good repair, but no user identified; or under threat of vacancy with no obvious new user (applicable only to buildings capable of beneficial use).
- F Repair scheme in progress and (where applicable) end use or user identified; functionally redundant buildings with new use agreed but not yet implemented.

SITE NAME:	Two bowl barrows north of Rowbury Lane, Market Lavington			
DESIGNATION:	Scheduled Monument (No.1012191)	CONDITION:	Extensive significant problems	
PRINCIPAL VULNERABILITY:	Arable ploughing	TREND:	Unknown	
OWNER TYPE:	Private	CONTACT:	Principal Heritage at Risk Adviser 0117 975 0700	
SITE NAME:	Bowl barrow 190m north east of Burton Fa	arm, Mere		
DESIGNATION:	Scheduled Monument (No.1017711)	CONDITION:	Generally unsatisfactory with major localised problems	
PRINCIPAL VULNERABILITY:	Arable clipping	TREND:	Unknown	
OWNER TYPE:	Government or Agency	CONTACT:	Principal Heritage at Risk Adviser 0117 975 0700	
SITE NAME:	Bowl barrow 760m north west of The Dov	wn House, Mere		
DESIGNATION:	Scheduled Monument (No.1016300)	CONDITION:	Generally unsatisfactory with major localised problems	
PRINCIPAL VULNERABILITY:	Arable clipping	TREND:	Declining	
OWNER TYPE:	Government or Agency	CONTACT:	Principal Heritage at Risk Adviser 0117 975 0700	
SITE NAME:	Pond Bottom round barrow, Mere			
DESIGNATION:	Scheduled Monument (No.1005620)	CONDITION:	Extensive significant problems	
RINCIPAL VULNERABILITY:	Arable ploughing	TREND:	Unknown	
OWNER TYPE:	Private	CONTACT:	Principal Heritage at Risk Adviser 0117 975 0700	
SITE NAME:	Two round barrows in Chaddenwick Furze	, Mere		
DESIGNATION:	Scheduled Monument (No.1015945)	CONDITION:	Extensive significant problems	
PRINCIPAL VULNERABILITY:	Arable clipping	TREND:	Improving	
OWNER TYPE:	Private	CONTACT:	Principal Heritage at Risk Adviser 0117 975 0700	
SITE NAME:	Black Field Roman site, Mildenhall			
DESIGNATION:	Scheduled Monument (No.1004726)	CONDITION:	Extensive significant problems	
PRINCIPAL VULNERABILITY:	Arable ploughing	TREND:	Declining	
OWNER TYPE:	Private	CONTACT:	Principal Heritage at Risk Adviser 0117 975 0700	
SITE NAME:	Bowl barrow 800m south east of Ogbourn	e St Andrew Farm	, Mildenhall	
DESIGNATION:	Scheduled Monument (No.1012296)	CONDITION:	Generally satisfactory but with significant localised problems	
PRINCIPAL VULNERABILITY:	Arable clipping	TREND:	Stable	
OWNER TYPE:	Private	CONTACT:	Principal Heritage at Risk Adviser 0117 975 0700	
SITE NAME:	Camp on Forest Hill, Mildenhall			
	C	CONDITION	Extensive significant problems	
DESIGNATION:	Scheduled Monument (No.1004697)	CONDITION:	Extensive significant problems	
DESIGNATION: PRINCIPAL VULNERABILITY:	Arable ploughing	TREND:	Declining Declining	

- A Immediate risk of further rapid deterioration or loss of fabric; no solution agreed.

  B Immediate risk of further rapid deterioration or loss of fabric; solution agreed but not yet implemented.
- C Slow decay; no solution agreed.
- D Slow decay; solution agreed but not yet implemented.
- E Under repair or in fair to good repair, but no user identified; or under threat of vacancy with no obvious new user (applicable only to buildings capable of beneficial use).
- F Repair scheme in progress and (where applicable) end use or user identified; functionally redundant buildings with new use agreed but not yet implemented.

with mujor localised problems Declining Declin	SITE NAME:	Bowl barrow: one of three round barrows	west of The Belt,	Milston
Declaring Covernment or Agency Covernment Covernment or Agency Covernment Covernment or Agency Covernment Cov	DESIGNATION:	Scheduled Monument (No.1009636)	CONDITION:	· · · · · · · · · · · · · · · · · · ·
Bowl barrow 200m north east of Everleigh Ashes, Milton Lilbourne  Scheduled Monument (No.1009543)  CONSTRUCT  Scheduled Monument (No.1009543)  CONSTRUCT  CONSTRUCT  Principal Heritage at Risk Adviser OTT NAME  Roman tile and brick kiln site 1000yds (900m) west of Tidling Corner, Minety  CONSTRUCT  Principal Heritage at Risk Adviser OTT NAME  Roman tile and brick kiln site 1000yds (900m) west of Tidling Corner, Minety  CONSTRUCT  Principal Heritage at Risk Adviser OTT NAME  Roman tile and brick kiln site 1000yds (900m) west of Tidling Corner, Minety  CONSTRUCT  Principal Heritage at Risk Adviser OTT NAME  Arable ploughing  Private  CONTACT  Principal Heritage at Risk Adviser OTT 975 0700  Extensive significant problems  Scheduled Monument (No.1018391)  CONSTRUCT  Principal Heritage at Risk Adviser OTT 975 0700  Extensive significant problems  Private  CONTACT  Principal Heritage at Risk Adviser OTT 975 0700  Extensive significant problems  Private  CONTACT  Principal Heritage at Risk Adviser OTT 975 0700  Extensive significant problems  CONTACT  Principal Heritage at Risk Adviser OTT 975 0700  Extensive significant problems  Private  CONTACT  Principal Heritage at Risk Adviser OTT 975 0700  Extensive significant problems  CONTACT  Principal Heritage at Risk Adviser OTT 975 0700  Extensive significant problems  Extensive significant problems  Private  CONTACT  Principal Heritage at Risk Adviser OTT 975 0700  Extensive significant problems  Extensiv	PRINCIPAL VULNERABILITY:	Extensive animal burrowing	TREND:	Declining
Scheduled Monument (No.1009543)  CONSTITUTE  Private  Roman tile and brick kiln site 1000yds (900m) west of Tidling Corner, Minety  Scheduled Monument (No.1004702)  CONSTITUTE  Private  Roman tile and brick kiln site 1000yds (900m) west of Tidling Corner, Minety  Scheduled Monument (No.1004702)  CONSTITUTE  Private  Roman tile and brick kiln site 1000yds (900m) west of Tidling Corner, Minety  Scheduled Monument (No.1004702)  CONSTITUTE  Private  Roman tile and brick kiln site 1000yds (900m) west of Tidling Corner, Minety  Scheduled Monument (No.1004702)  CONSTITUTE  Bowl barrow 900m north of Down Farm, Nettleton  Scheduled Monument (No.1018391)  CONSTITUTE  Private  CONTROL  Private  CONTROL  Private  CONTROL  Private  CONTROL  Private  CONTROL  Private  Long barrow 400m north west of Fox Covert, Nettleton  Scheduled Monument (No.1010396)  CONTROL  Scheduled Monument (No.1010396)  CONTROL  Private	OWNER TYPE:	Government or Agency	CONTACT:	
but with significant localised problems Device Private Control Unknown Private Control Private Stable Private Control Private Control Private Control Private Private Control Private Control Private Private Control Private Stable Private Control Private Private Control Private Stable Private Stable Private Control Private Stable Private Stable Private Contro	SITE NAME:	Bowl barrow 200m north east of Everleigh	Ashes, Milton Lilb	oourne
Roman tile and brick kiln site 1000yds (900m) west of Tidling Corner, Minery  Roman tile and brick kiln site 1000yds (900m) west of Tidling Corner, Minery  Roman tile and brick kiln site 1000yds (900m) west of Tidling Corner, Minery  Roman tile and brick kiln site 1000yds (900m) west of Tidling Corner, Minery  Roman tile and brick kiln site 1000yds (900m) west of Tidling Corner, Minery  Roman tile and brick kiln site 1000yds (900m) west of Tidling Corner, Minery  Roman tile and brick kiln site 1000yds (900m) west of Tidling Corner, Minery  Roman tile and brick kiln site 1000yds (900m) west of Tidling Corner, Minery  Roman tile and brick kiln site 1000yds (900m) west of Tidling Corner, Minery  Roman tile and brick kiln site 1000yds (900m) west of Tidling Corner, Minery  Roman tile and brick kiln site 1000yds (900m) west of Tidling Corner, Minery  Roman tile and brick kiln site 1000yds (900m) west of Tidling Corner, Minery  Roman tile and brick kiln site 1000yds (900m) west of Tidling Corner, Minery  Roman tile and brick kiln site 1000yds (900m) west of Tidling Corner, Minery  Roman tile and brick kiln site 1000yds (900m) west of Tidling Corner, Minery  Roman tile and brick kiln site 1000yds (900m) west of Tidling Corner, Minery  Roman tile and brick kiln site 1000yds (900m) west of Tidling Corner, Minery  Roman tile and brick kiln site 1000yds (900m) west of Tidling Corner, Minery  Roman tile and brick kiln site 1000yds (900m) west of Tidling Corner, Minery  Roman tile and brick kiln site 1000yds (900m) west of Tidling Corner, Minery  Roman tile and brick kiln site 1000yds (900m) west of Tidling Corner, Minery  Roman tile and brick kiln site 1000yds (900m) west of Tidling Corner, Minery  Roman tile and brick kiln site 1000yds (900m) west of Tidling Corner, Minery  Roman tile and brick kiln site 1000yds (900m) west of Tidling Corner, Minery  Roman tile and brick kiln site 1000yds (900m) west of Tidling Corner, Minery  Roman tile and brick kiln site 1000yds (900m) west of Tidling Corner, Minery  Roman tile and bri	designation:	Scheduled Monument (No.1009543)	CONDITION:	Generally satisfactory but with significant localised problems
ROMANDE Scheduled Monument (No.1004702) CONDITION Extensive significant problems STATIONAL Scheduled Monument (No.1004702) CONDITION Extensive significant problems STATIONAL Private CONTACT Principal Heritage at Risk Adviser 0117 975 0700  STENAME Bowl barrow 900m north of Down Farm, Nettleton  SECONDON Scheduled Monument (No.1018391) CONDITION Extensive significant problems  STATIONAL PRIVATE CONTACT Principal Heritage at Risk Adviser 0117 975 0700  STENAME CONTACT Principal Heritage at Risk Adviser 0117 975 0700  STENAME Long barrow 400m north west of Fox Covert, Nettleton  SECONDON Scheduled Monument (No.1010396) CONDITION Extensive significant problems  STENAME Long barrow 400m north west of Fox Covert, Nettleton  SECONDON Scheduled Monument (No.1010396) CONDITION Extensive significant problems  PRIVATE CONTACT Principal Heritage at Risk Adviser 0117 975 0700  STENAME Long barrow 500m north of Lugbury Farm, Nettleton  SECONDON Scheduled Monument (No.1010397) CONDITION Generally unsatisfactory with major localised problems  SECONDON Scheduled Monument (No.1010397) CONDITION Generally unsatisfactory with major localised problems  STENAME Long barrow 500m north of Lugbury Farm, Nettleton  SECONDON Scheduled Monument (No.1010397) CONDITION Generally unsatisfactory with major localised problems  STENAME CONTACT Principal Heritage at Risk Adviser 0117 975 0700  STENAME Early medieval settlement, palace, church and Bronze Age ring ditches 340m east of Cowage Farm, Nettleton  SECONDON Scheduled Monument (No.1018389) CONDITION Extensive significant problems  STENAME Bowl barrow: one of a group of dispersed barrows south east of Norton Plantation, Norton Bavant  STENAME Bowl barrow: one of a group of dispersed barrows south east of Norton Plantation, Norton Bavant  STENAME Bowl barrow: one of a group of dispersed barrows south east of Norton Plantation, Norton Bavant  STENAME Government or Agency CONTACT Principal Heritage at Risk Adviser	PRINCIPAL VULNERABILITY:	Arable clipping	TREND:	Unknown
Scheduled Monument (No.1004702) CONDITION  FRENCIPIL VALISTRATURE  Scheduled Monument (No.1018391)  STATE NAME  Bowl barrow 900m north of Down Farm, Nettleton  Scheduled Monument (No.1018391)  STATE NAME  CONTROL  Arable ploughing  TREND  STABLE  Private  CONTROL  Principal Heritage at Risk Adviser 0117 975 0700  Extensive significant problems  Stable  Private  Scheduled Monument (No.1018391)  CONTROL  Private  CONTROL  Private  CONTROL  Scheduled Monument (No.1010396)  Scheduled Monument (No.1010396)  Scheduled Monument (No.1010396)  Scheduled Monument (No.1010396)  Scheduled Monument (No.1010397)  STABLE  CONTROL  Principal Heritage at Risk Adviser 0117 975 0700  Extensive significant problems  Declining  Private  CONTROL  Principal Heritage at Risk Adviser 0117 975 0700  STABLE  Scheduled Monument (No.1010397)  CONTROL  Scheduled Monument (No.1010397)  Scheduled Monument (No.1010399)  Scheduled Monument (	OWNER TYPE:	Private	CONTACT:	
Arable ploughing TREND: Stable Private Private CONTACT: Principal Heritage at Risk Adviser 0117 975 0700  Bowl barrow 900m north of Down Farm, Nettleton  Basicianation: Scheduled Monument (No.1018391) conditions: Stable TREND: Stable  Private Private CONTACT: Principal Heritage at Risk Adviser 0117 975 0700  But NAME: Downerment (No.1018391) conditions: Stable CONTACT: Principal Heritage at Risk Adviser 0117 975 0700  But NAME: Long barrow 400m north west of Fox Covert, Nettleton  Basicianation: Scheduled Monument (No.1010396) conditions: Extensive significant problems  Basicianation: Arable ploughing TREND: Declining  Declining  Private CONTACT: Principal Heritage at Risk Adviser 0117 975 0700  But NAME: Long barrow 500m north of Lugbury Farm, Nettleton  Basicianation: Scheduled Monument (No.1010397) conditions  Busicianation: Scheduled Monument (No.1018389) conditions  Busicianation: Scheduled Monument (No.109830) conditions  Busicianations  Busicianations  Busicianations  Busicianations  Busicianations  Busicianations  Busicianat	SITE NAME:	Roman tile and brick kiln site 1000yds (900	m) west of Tidling	g Corner, Minety
Private Bowl barrow 900m north of Down Farm, Nettleton  Scheduled Monument (No.1018391) conditions  Scheduled Monument (No.1018391) conditions  Scheduled Monument (No.1018391) conditions  Stable  Private Private Contact Principal Heritage at Risk Adviser 0117 975 0700  Site Name: Long barrow 400m north west of Fox Covert, Nettleton  Scheduled Monument (No.1010396) conditions  Scheduled Monument (No.1010396) conditions  Scheduled Monument (No.1010396) contact  Private Private Contact  Private Private  Contact  Principal Heritage at Risk Adviser 0117 975 0700  Site Name: Long barrow 500m north of Lugbury Farm, Nettleton  Scheduled Monument (No.1010397) conditions  Scheduled Monument (No.10103980) conditions  Scheduled Monument (No.1009830) conditions  Scheduled	DESIGNATION:	Scheduled Monument (No.1004702)	CONDITION:	Extensive significant problems
Bowl barrow 900m north of Down Farm, Nettleton  SESONATION Scheduled Monument (No.1018391) CONDITION. Extensive significant problems  MINICIPLYLUDER/ABUTY: Arable ploughing THENDS  SESONATION Private CONTYCE: Principal Heritage at Risk Adviser 0117 975 0700  Long barrow 400m north west of Fox Covert, Nettleton  SESONATION Scheduled Monument (No.1010396) CONDITION. Extensive significant problems  PRINCEM VULNERABILITY: Arable ploughing THENDS  STENAME Long barrow 500m north of Lugbury Farm, Nettleton  SESONATION Scheduled Monument (No.1010397) CONDITION. Generally unsatisfactory with major localised problems  SENDERAL VULNERABILITY: Arable ploughing THENDS Stable  CONTECT: Principal Heritage at Risk Adviser 0117 975 0700  STENAME CONTECT: Principal Heritage at Risk Adviser 0117 975 0700  STENAME CONTECT: Principal Heritage at Risk Adviser 0117 975 0700  STENAME CONTECT: Principal Heritage at Risk Adviser 0117 975 0700  STENAME Early medieval settlement, palace, church and Bronze Age ring ditches 340m east of Cowage Farm, N  SECONATION Scheduled Monument (No.1018389) CONDITION Extensive significant problems  PRINCIPL VULNERABILITY: Arable ploughing TREND Unknown  Scheduled Monument (No.1018389) CONDITION Extensive significant problems  PRINCIPL VULNERABILITY: Arable ploughing TREND Unknown  OWNER TYPE BOWL BARNOW: One of a group of dispersed barrows south east of Norton Plantation, Norton Bavant  SEGONATION Scheduled Monument (No.109830) CONDITION. Extensive significant problems  SEGONATION Scheduled Monument (No.1009830) CONDITION. Extensive significant problems  SEGONATION Scheduled Monument (No.1009830) CONDITION. Extensive significant problems  SEGONATION. Arable ploughing TREND Stable  SOVENER TYPE GOVERNMENT: Arable ploughing TREND	PRINCIPAL VULNERABILITY:	Arable ploughing	TREND:	
Scheduled Monument (No.1018391)  Arable ploughing  Arable ploughing  Private  CONTINCE  CONTINCE	OWNER TYPE:	Private	CONTACT:	
Arable ploughing TREND: Stable  Private CONTACT: Principal Heritage at Risk Adviser 0117 975 0700  STENAMIE: Long barrow 400m north west of Fox Covert, Nettleton  SESSIONATION: Scheduled Monument (No.1010396) CONDITION: Extensive significant problems  Private Private Declining  Private Private Declining  Private Private Private  Long barrow 500m north of Lugbury Farm, Nettleton  SESSIONATION: Scheduled Monument (No.1010397) CONDITION: Generally unsatisfactory  with major localised problems  PRINCIPAL VULNERABILITY: Arable ploughing TREND: Stable  Private Private Private Private CONTACT: Principal Heritage at Risk Adviser  0117 975 0700  STENAMIE: Early medieval settlement, palace, church and Bronze Age ring ditches 340m east of Cowage Farm, N  SESSIONATION: Scheduled Monument (No.1018389) CONDITION: Extensive significant problems  PRINCIPAL VULNERABILITY: Arable ploughing TREND: Unknown  SCHEDIAL VULNERABILITY: Arable ploughing TREND: Unknown  Private CONTACT: Principal Heritage at Risk Adviser  0117 975 0700  STENAMIC: Bowl barrow: one of a group of dispersed barrows south east of Norton Plantation, Norton Bavant  CONTACT: Principal Heritage at Risk Adviser  0117 975 0700  STENAMIC: Bowl barrow: one of a group of dispersed barrows south east of Norton Plantation, Norton Bavant  CONTACT: Principal Heritage at Risk Adviser  0117 975 0700  STENAMIC: Bowl barrow: one of a group of dispersed barrows south east of Norton Plantation, Norton Bavant  CONTACT: Principal Heritage at Risk Adviser  OTHER DECENTACT: Principal Heritage at Risk Adviser	SITE NAME:	Bowl barrow 900m north of Down Farm, N	Nettleton	
Designation Scheduled Monument (No.1010396)  Set Name:  Long barrow 400m north west of Fox Covert, Nettleton  Scheduled Monument (No.1010396)  Scheduled Monument (No.1010396)  Scheduled Monument (No.1010396)  Scheduled Monument (No.1010397)  Set Name:  Long barrow 500m north of Lugbury Farm, Nettleton  Scheduled Monument (No.1010397)  Set Scheduled Monument (No.1010397)  Set Scheduled Monument (No.1010397)  Scheduled Monument (No.1010397)  Stable  Scheduled Monument (No.1010397)  Stable  Scheduled Monument (No.1010397)  Stable  Scheduled Monument (No.1010397)  Stable  Stable  Scheduled Monument (No.1010397)  Stable  Stable  Frivate  Scheduled Monument (No.1018389)  Scheduled Monument	DESIGNATION:	Scheduled Monument (No.1018391)	CONDITION:	Extensive significant problems
Long barrow 400m north west of Fox Covert, Nettleton  Scheduled Monument (No.1010396)  CONDITION: Extensive significant problems  Private CONTACT: Principal Heritage at Risk Adviser  O117 975 0700  DESCRIPTION: CONTACT: Principal Heritage at Risk Adviser  O117 975 0700  DESCRIPTION: CONTACT: Principal Heritage at Risk Adviser  O117 975 0700  DESCRIPTION: CONTACT: Principal Heritage at Risk Adviser  O117 975 0700  DESCRIPTION: CONTACT: Principal Heritage at Risk Adviser  O117 975 0700  DESCRIPTION: CONTACT: Principal Heritage at Risk Adviser  O117 975 0700  DESCRIPTION: CONTACT: Principal Heritage at Risk Adviser  O117 975 0700  DESCRIPTION: CONTACT: Principal Heritage at Risk Adviser  O117 975 0700  DESCRIPTION: CONTACT: Principal Heritage at Risk Adviser  O117 975 0700  DESCRIPTION: CONTACT: Principal Heritage at Risk Adviser  O117 975 0700  DESCRIPTION: CONTACT: Principal Heritage at Risk Adviser  O117 975 0700  DESCRIPTION: CONTACT: Principal Heritage at Risk Adviser  O117 975 0700  DESCRIPTION: CONTACT: Principal Heritage at Risk Adviser  O117 975 0700  DESCRIPTION: CONTACT: Principal Heritage at Risk Adviser  O117 975 0700  DESCRIPTION: CONTACT: Principal Heritage at Risk Adviser  O117 975 0700  DESCRIPTION: CONTACT: Principal Heritage at Risk Adviser  O117 975 0700	PRINCIPAL VULNERABILITY:	Arable ploughing	TREND:	
Scheduled Monument (No.1010396)  CONDITION: Extensive significant problems  Private Declining  Declining  Private Private CONTACT: Principal Heritage at Risk Adviser  0117 975 0700  Description Heritage at Risk Adviser  0117 975 0700  Description Heritage at Risk Adviser  0117 975 0700  Description Heritage Adviser  Description Heritage A	OWNER TYPE:	Private	CONTACT:	
Arable ploughing TREND: Declining  Private CONTACT: Principal Heritage at Risk Adviser 0117 975 0700  BITE NAME: Long barrow 500m north of Lugbury Farm, Nettleton  Scheduled Monument (No.1010397) CONDITION: Generally unsatisfactory with major localised problems  Private CONTACT: Principal Heritage at Risk Adviser  OUT 975 0700  STE NAME: Arable ploughing TREND: Stable  DOWNERTYPE Private CONTACT: Principal Heritage at Risk Adviser 0117 975 0700  STE NAME: Early medieval settlement, palace, church and Bronze Age ring ditches 340m east of Cowage Farm, N  DESIGNATION: Scheduled Monument (No.1018389) CONDITION: Extensive significant problems  PRINCIPAL VULNERABILITY: Arable ploughing TREND: Unknown  DOWNERTYPE Private CONTACT: Principal Heritage at Risk Adviser 0117 975 0700  STE NAME: Bowl barrow: one of a group of dispersed barrows south east of Norton Plantation, Norton Bavant  DESIGNATION: Scheduled Monument (No.1009830) CONDITION: Extensive significant problems  OFFICIAL PRIVATE Scheduled Monument (No.1009830) CONDITION: Extensive significant problems  STE NAME: Bowl barrow: one of a group of dispersed barrows south east of Norton Plantation, Norton Bavant  DESIGNATION: Scheduled Monument (No.1009830) CONDITION: Extensive significant problems  STE NAME: Government or Agency CONTACT: Principal Heritage at Risk Adviser	SITE NAME:	Long barrow 400m north west of Fox Cov	ert, Nettleton	
Private  CONTACT: Principal Heritage at Risk Adviser 0117 975 0700  Long barrow 500m north of Lugbury Farm, Nettleton  Scheduled Monument (No.1010397)  CONDITION: Generally unsatisfactory with major localised problems  Private  Private  CONTACT: Principal Heritage at Risk Adviser 0117 975 0700  STENAME: Early medieval settlement, palace, church and Bronze Age ring ditches 340m east of Cowage Farm, Noesignation: Scheduled Monument (No.1018389)  CONDITION: Extensive significant problems  Private  CONTACT: Principal Heritage at Risk Adviser 0117 975 0700  STENAME: Early medieval settlement, palace, church and Bronze Age ring ditches 340m east of Cowage Farm, Noesignation: Scheduled Monument (No.1018389)  CONDITION: Extensive significant problems  Private  CONTACT: Principal Heritage at Risk Adviser 0117 975 0700  STENAME: Bowl barrow: one of a group of dispersed barrows south east of Norton Plantation, Norton Bavant obscionation: Scheduled Monument (No.1009830)  CONDITION: Extensive significant problems  Scheduled Monument (No.1009830)  CONDITION: Extensive significant problems  Scheduled Monument (No.1009830)  CONDITION: Extensive significant problems  PRINCIPAL VULNERABILITY: Arable ploughing  TREND: Stable  CONTACT: Principal Heritage at Risk Adviser	DESIGNATION:	Scheduled Monument (No.1010396)	CONDITION:	Extensive significant problems
STE NAME:  Long barrow 500m north of Lugbury Farm, Nettleton  DESIGNATION:  Scheduled Monument (No.1010397)  CONDITION:  Generally unsatisfactory with major localised problems  PRINCIPAL VULNERABILITY:  Arable ploughing  TREND:  Stable  Principal Heritage at Risk Adviser  0117 975 0700   BITE NAME:  Early medieval settlement, palace, church and Bronze Age ring ditches 340m east of Cowage Farm, No.  DESIGNATION:  Scheduled Monument (No.1018389)  CONDITION:  Extensive significant problems  PRINCIPAL VULNERABILITY:  Arable ploughing  TREND:  Unknown  DOWNERTYPE:  Private  CONTACT:  Principal Heritage at Risk Adviser  0117 975 0700   BITE NAME:  Bowl barrow: one of a group of dispersed barrows south east of Norton Plantation, Norton Bavant  DESIGNATION:  Scheduled Monument (No.1009830)  CONDITION:  Extensive significant problems  OFFINCIPAL VULNERABILITY:  Arable ploughing  TREND:  Scheduled Monument (No.1009830)  CONDITION:  Extensive significant problems  TREND:  Stable  DESIGNATION:  Scheduled Monument (No.1009830)  CONDITION:  Extensive significant problems  TREND:  Stable  DESIGNATION:  Scheduled Monument (No.1009830)  CONDITION:  Extensive significant problems  TREND:  Stable  DESIGNATION:  Scheduled Monument (No.1009830)  CONDITION:  Extensive significant problems  TREND:  PRINCIPAL VULNERABILITY:  Arable ploughing  TREND:  Stable  DESIGNATION:  PRINCIPAL VULNERABILITY:  Arable ploughing  TREND:  PRINCIPAL VULNERABILITY:  Arable ploughing  TREND:  Stable  DESIGNATION:  PRINCIPAL VULNERABILITY:  Arable ploughing  TREND:  PRINCIPAL VULNERABILITY:  Ara	PRINCIPAL VULNERABILITY:		TREND:	0
Scheduled Monument (No.1010397)  Scheduled Monument (No.1010397)  CONDITION: Generally unsatisfactory with major localised problems  PRINCIPAL VULNERABILITY: Arable ploughing  TREND: Stable  CONTACT: Principal Heritage at Risk Adviser  0117 975 0700  Extensive significant problems  PRINCIPAL VULNERABILITY: Arable ploughing  TREND: Unknown  DWNER TYPE: Private  CONTACT: Principal Heritage at Risk Adviser  0117 975 0700  BOWNER TYPE: Private  CONTACT: Principal Heritage at Risk Adviser  0117 975 0700  BOWNER TYPE: Bowl barrow: one of a group of dispersed barrows south east of Norton Plantation, Norton Bavant  DESIGNATION: Scheduled Monument (No.1009830)  CONDITION: Extensive significant problems  OBSIGNATION: Scheduled Monument (No.1009830)  CONDITION: Extensive significant problems  PRINCIPAL VULNERABILITY: Arable ploughing  TREND: Stable  DOWNER TYPE: Government or Agency  CONTACT: Principal Heritage at Risk Adviser	OWNER TYPE:	Private	CONTACT:	
With major localised problems  Arable ploughing  TREND:  Stable  CONTACT:  Principal Heritage at Risk Adviser 0117 975 0700  Early medieval settlement, palace, church and Bronze Age ring ditches 340m east of Cowage Farm, Nobesichation:  Scheduled Monument (No.1018389)  CONDITION:  Extensive significant problems  Principal Heritage at Risk Adviser  OUNKnown  CONTACT:  Principal Heritage at Risk Adviser 0117 975 0700  Bowl barrow: one of a group of dispersed barrows south east of Norton Plantation, Norton Bavant  Designation:  Scheduled Monument (No.1009830)  CONDITION:  Extensive significant problems 0117 975 0700  Extensive significant problems TREND:  Scheduled Monument (No.1009830)  CONDITION:  Extensive significant problems  TREND:  Stable  DOWNERTYPE:  Government or Agency  CONTACT:  Principal Heritage at Risk Adviser	SITE NAME:	Long barrow 500m north of Lugbury Farm	, Nettleton	
Private Contact: Principal Heritage at Risk Adviser 0117 975 0700  Early medieval settlement, palace, church and Bronze Age ring ditches 340m east of Cowage Farm, Notesignation: Scheduled Monument (No.1018389) condition: Extensive significant problems  Private Private Contact: Principal Heritage at Risk Adviser 0117 975 0700  Estensive significant problems  Contact: Principal Heritage at Risk Adviser 0117 975 0700  Estensive significant problems  Contact: Principal Heritage at Risk Adviser 0117 975 0700  Estensive significant problems  Contact: Scheduled Monument (No.1009830) condition: Extensive significant problems  Contact: Principal Heritage at Risk Adviser 0117 975 0700  Estensive significant problems  Contact: Principal Heritage at Risk Adviser 0117 975 0700	DESIGNATION:	, ,	CONDITION:	· · · · · · · · · · · · · · · · · · ·
Early medieval settlement, palace, church and Bronze Age ring ditches 340m east of Cowage Farm, Noesignation:  Scheduled Monument (No.1018389)  CONDITION: Extensive significant problems  Private Unknown  Private Contact: Principal Heritage at Risk Adviser  0117 975 0700  Bowl barrow: one of a group of dispersed barrows south east of Norton Plantation, Norton Bavant  Designation: Scheduled Monument (No.1009830)  CONDITION: Extensive significant problems  Private Scheduled Monument (No.1009830)  CONDITION: Extensive significant problems  Principal Vulnerability: Arable ploughing  Trend: Stable  CONTACT: Principal Heritage at Risk Adviser	PRINCIPAL VULNERABILITY:	·	TREND:	
DESIGNATION: Scheduled Monument (No.1018389) CONDITION: Extensive significant problems PRINCIPAL VULNERABILITY: Arable ploughing TREND: Unknown DWNER TYPE: Private CONTACT: Principal Heritage at Risk Adviser 0117 975 0700  Bowl barrow: one of a group of dispersed barrows south east of Norton Plantation, Norton Bavant DESIGNATION: Scheduled Monument (No.1009830) CONDITION: Extensive significant problems PRINCIPAL VULNERABILITY: Arable ploughing TREND: Stable DWNER TYPE: Government or Agency CONTACT: Principal Heritage at Risk Adviser	OWNER TYPE:	Private	CONTACT:	,
PRINCIPAL VULNERABILITY: Arable ploughing TREND: Unknown  DWNER TYPE: Private CONTACT: Principal Heritage at Risk Adviser  0117 975 0700  Bowl barrow: one of a group of dispersed barrows south east of Norton Plantation, Norton Bavant  DESIGNATION: Scheduled Monument (No.1009830) CONDITION: Extensive significant problems  PRINCIPAL VULNERABILITY: Arable ploughing TREND: Stable  DWNER TYPE: Government or Agency CONTACT: Principal Heritage at Risk Adviser	SITE NAME:	Early medieval settlement, palace, church as	nd Bronze Age rin	g ditches 340m east of Cowage Farm, N
Private CONTACT: Principal Heritage at Risk Adviser 0117 975 0700  Bowl barrow: one of a group of dispersed barrows south east of Norton Plantation, Norton Bavant Designation: Scheduled Monument (No.1009830) CONDITION: Extensive significant problems Principal Vulnerability: Arable ploughing TREND: Stable Downer Type: Government or Agency CONTACT: Principal Heritage at Risk Adviser	DESIGNATION:	Scheduled Monument (No.1018389)	CONDITION:	Extensive significant problems
Bowl barrow: one of a group of dispersed barrows south east of Norton Plantation, Norton Bavant DESIGNATION: Scheduled Monument (No.1009830) CONDITION: Extensive significant problems PRINCIPAL VULNERABILITY: Arable ploughing TREND: Stable DOWNER TYPE: Government or Agency CONTACT: Principal Heritage at Risk Adviser	PRINCIPAL VULNERABILITY:		TREND:	
DESIGNATION: Scheduled Monument (No.1009830) CONDITION: Extensive significant problems PRINCIPAL VULNERABILITY: Arable ploughing TREND: Stable DOWNER TYPE: Government or Agency CONTACT: Principal Heritage at Risk Adviser	OWNER TYPE:	Private	CONTACT:	
PRINCIPAL VULNERABILITY: Arable ploughing trend: Stable  OWNER TYPE: Government or Agency contact: Principal Heritage at Risk Adviser	SITE NAME:	Bowl barrow: one of a group of dispersed	barrows south eas	et of Norton Plantation, Norton Bavant
OWNER TYPE: Government or Agency contact: Principal Heritage at Risk Adviser	DESIGNATION:	Scheduled Monument (No.1009830)	CONDITION:	Extensive significant problems
	PRINCIPAL VULNERABILITY:	,	TREND:	
	OWNER TYPE:	Government or Agency	CONTACT:	

- A Immediate risk of further rapid deterioration or loss of fabric; no solution agreed.

  B Immediate risk of further rapid deterioration or loss of fabric; solution agreed but not yet implemented.
- C Slow decay; no solution agreed.
- D Slow decay; solution agreed but not yet implemented.
- E Under repair or in fair to good repair, but no user identified; or under threat of vacancy with no obvious new user (applicable only to buildings capable of beneficial use).
- F Repair scheme in progress and (where applicable) end use or user identified; functionally redundant buildings with new use agreed but not yet implemented.

DESIGNATION: PRINCIPAL VULNERABILITY:	Round barrow on the south side of Cotley	Hill, Norton Bava	nt
DDINICIDAL VI II NIEDADII ITV	Scheduled Monument (No.1009835)	CONDITION:	Extensive significant problems
FRINCIPAL VOLNERABILITI.	Arable ploughing	TREND:	Declining
OWNER TYPE:	Government or Agency	CONTACT:	Principal Heritage at Risk Adviser 0117 975 0700
SITE NAME:	Barrow on Coombe Down, 1070yds (980m	) north east of Up	oper Poughcombe, Ogbourne St Andro
DESIGNATION:	Scheduled Monument (No.1005670)	CONDITION:	Generally unsatisfactory with major localised problems
PRINCIPAL VULNERABILITY:	Arable clipping	TREND:	Declining
OWNER TYPE:	Private	CONTACT:	Principal Heritage at Risk Adviser 0117 975 0700
SITE NAME:	Barrow on Smeathe's Ridge, Ogbourne St A	Andrew	
DESIGNATION:	Scheduled Monument (No.1005679)	CONDITION:	Extensive significant problems
PRINCIPAL VULNERABILITY:	Arable ploughing	TREND:	Unknown
OWNER TYPE:	Private	CONTACT:	Principal Heritage at Risk Adviser 0117 975 0700
SITE NAME:	Bell barrow 200m north of Rockley Plantat	ion, Ogbourne St	Andrew
DESIGNATION:	Scheduled Monument (No.1012195)	CONDITION:	Extensive significant problems
RINCIPAL VULNERABILITY:	Extensive animal burrowing	TREND:	Declining
OWNER TYPE:	Private	CONTACT:	Principal Heritage at Risk Adviser 0117 975 0700
SITE NAME:	Bowl barrow 375m east of Wick Bottom B	Sarn, Ogbourne St	Andrew
DESIGNATION:	Scheduled Monument (No.1015814)	CONDITION:	Extensive significant problems
PRINCIPAL VULNERABILITY:	Arable ploughing	TREND:	Declining
OWNER TYPE:	Private	CONTACT:	Principal Heritage at Risk Adviser 0117 975 0700
SITE NAME:	Bowl barrow 630m north east of Wick Bo	ttom Barn, Ogbou	rne St Andrew
DESIGNATION:	Scheduled Monument (No.1015803)	CONDITION:	Extensive significant problems
	Arable ploughing	TREND:	Declining
RINCIPAL VULNERABILITY:			
	Private	CONTACT:	Principal Heritage at Risk Adviser 0117 975 0700
OWNER TYPE:	Private  Bowl barrow and a saucer barrow 200m no		0117 975 0700
OWNER TYPE: SITE NAME:			0117 975 0700
OWNER TYPE: IITE NAME: DESIGNATION:	Bowl barrow and a saucer barrow 200m no	orth of Rockley Pl	antation, Ogbourne St Andrew  Extensive significant problems Declining
PRINCIPAL VULNERABILITY:  OWNER TYPE:  SITE NAME:  DESIGNATION:  PRINCIPAL VULNERABILITY:  OWNER TYPE:	Bowl barrow and a saucer barrow 200m no Scheduled Monument (No.1012197)	orth of Rockley Pl	0117 975 0700  antation, Ogbourne St Andrew  Extensive significant problems
OWNER TYPE:  SITE NAME:  DESIGNATION: PRINCIPAL VULNERABILITY:	Bowl barrow and a saucer barrow 200m no Scheduled Monument (No.1012197) Extensive animal burrowing	CONDITION: TREND: CONTACT:	antation, Ogbourne St Andrew  Extensive significant problems Declining Principal Heritage at Risk Adviser 0117 975 0700
OWNER TYPE:  SITE NAME:  DESIGNATION:  PRINCIPAL VULNERABILITY:  OWNER TYPE:  SITE NAME:	Bowl barrow and a saucer barrow 200m no Scheduled Monument (No.1012197) Extensive animal burrowing Private	CONDITION: TREND: CONTACT:	antation, Ogbourne St Andrew  Extensive significant problems Declining Principal Heritage at Risk Adviser 0117 975 0700
OWNER TYPE:  SITE NAME:  DESIGNATION:  PRINCIPAL VULNERABILITY:  OWNER TYPE:	Bowl barrow and a saucer barrow 200m not scheduled Monument (No.1012197) Extensive animal burrowing Private  Ogbourne Maizey Down round barrow, Og	CONDITION: TREND: CONTACT:	antation, Ogbourne St Andrew Extensive significant problems Declining Principal Heritage at Risk Adviser 0117 975 0700

- A Immediate risk of further rapid deterioration or loss of fabric; no solution agreed.

  B Immediate risk of further rapid deterioration or loss of fabric; solution agreed but not yet implemented.
- C Slow decay; no solution agreed.
- D Slow decay; solution agreed but not yet implemented.
- E Under repair or in fair to good repair, but no user identified; or under threat of vacancy with no obvious new user (applicable only to buildings capable of beneficial use).
- F Repair scheme in progress and (where applicable) end use or user identified; functionally redundant buildings with new use agreed but not yet implemented.

SITE NAME:	Round barrow 750yds (690m) south east of	of Smeathe's Planta	ition, Ogbourne St Andrew	
designation:	Scheduled Monument (No.1004733)	CONDITION:	Generally unsatisfactory with major localised problems	
PRINCIPAL VULNERABILITY:	Arable clipping	TREND:	Declining	
OWNER TYPE:	Private	CONTACT:	Principal Heritage at Risk Adviser 0117 975 0700	
SITE NAME:	Round barrow SSE of Greenland Camp, Or	rcheston		
DESIGNATION:	Scheduled Monument (No.1010023)	CONDITION:	Generally unsatisfactory with major localised problems	
PRINCIPAL VULNERABILITY:	Extensive animal burrowing	TREND:	Declining	
OWNER TYPE:	Government or Agency	CONTACT:	Principal Heritage at Risk Adviser 0117 975 0700	
SITE NAME:	Round barrow cemetery 320m south east of Down Farm, Pewsey			
DESIGNATION:	Scheduled Monument (No.1016779)	CONDITION:	Generally unsatisfactory with major localised problems	
PRINCIPAL VULNERABILITY:	Arable clipping	TREND:	Declining	
OWNER TYPE:	Private	CONTACT:	Principal Heritage at Risk Adviser 0117 975 0700	
SITE NAME:	The Spectacles, Pewsey			
DESIGNATION:	Scheduled Monument (No.1005638)	CONDITION:	Generally unsatisfactory with major localised problems	
PRINCIPAL VULNERABILITY:	Arable ploughing	TREND:	Declining	
OWNER TYPE:	Private	CONTACT:	Principal Heritage at Risk Adviser 0117 975 0700	
SITE NAME:	Long barrow, Winterbourne, Pitton and Far	·ley		
DESIGNATION:	Scheduled Monument (No.1005623)	CONDITION:	Extensive significant problems	
PRINCIPAL VULNERABILITY:	Arable ploughing	TREND:	Unknown	
OWNER TYPE:	Private	CONTACT:	Principal Heritage at Risk Adviser 0117 975 0700	
SITE NAME:	Moated site 300m north-east of Potterne F	Park Farm, Pottern	ne	
DESIGNATION:	Scheduled Monument (No.1012152)	CONDITION:	Generally unsatisfactory with major localised problems	
PRINCIPAL VULNERABILITY:	Extensive animal burrowing	TREND:	Declining	
OWNER TYPE:	Private	CONTACT:	Principal Heritage at Risk Adviser 0117 975 0700	
SITE NAME:	Bell barrow 350m south west of Barbury B	Barn, Preshute		
DESIGNATION:	Scheduled Monument (No.1012190)	CONDITION:	Extensive significant problems	
PRINCIPAL VULNERABILITY:	Extensive animal burrowing	TREND:	Declining	
OWNER TYPE:	Private	CONTACT:	Principal Heritage at Risk Adviser 0117 975 0700	
SITE NAME:	Bowl barrow 300m east of Ivy House Farm	n, Preshute		
DESIGNATION:	Scheduled Monument (No.1012294)	CONDITION:	Extensive significant problems	
PRINCIPAL VULNERABILITY:	Arable ploughing	TREND:	Unknown	
OWNER TYPE:	Private	CONTACT:	Principal Heritage at Risk Adviser 0117 975 0700	
RIORITY (FOR BUILDINGS)			ABBREVIATIONS	

- A Immediate risk of further rapid deterioration or loss of fabric; no solution agreed.

  B Immediate risk of further rapid deterioration or loss of fabric; solution agreed but not yet implemented.
- C Slow decay; no solution agreed.
- D Slow decay; solution agreed but not yet implemented.
- E Under repair or in fair to good repair, but no user identified; or under threat of vacancy with no obvious new user (applicable only to buildings capable of beneficial use).
- F Repair scheme in progress and (where applicable) end use or user identified; functionally redundant buildings with new use agreed but not yet implemented.

## NOTE: 2011 priority categories are given in brackets.

### ABBREVIATIONS

CA LB LPA NP RPG SM UA WHS

DESIGNATION:	Group of round barrows on Rough Hill, Pre	eshute	
	Scheduled Monument (No.1003034)	CONDITION:	Extensive significant problems
PRINCIPAL VULNERABILITY:	Arable ploughing	TREND:	Declining
OWNER TYPE:	Private	CONTACT:	Principal Heritage at Risk Adviser
			0117 975 0700
SITE NAME:	Preshute Down field system, Preshute		
DESIGNATION:	Scheduled Monument (No.1004763)	CONDITION:	Extensive significant problems
PRINCIPAL VULNERABILITY:	Arable ploughing	TREND:	Declining
OWNER TYPE:	Private	CONTACT:	Principal Heritage at Risk Adviser 0117 975 0700
SITE NAME:	Sharpridge field system, Preshute		
DESIGNATION:	Scheduled Monument (No.1004764)	CONDITION:	Extensive significant problems
PRINCIPAL VULNERABILITY:	Arable ploughing	TREND:	Declining
OWNER TYPE:	Private	CONTACT:	Principal Heritage at Risk Adviser 0117 975 0700
CITE NIAME.	Membury Camp (part in West Berkshire (L	IA)) Ramshury	
SITE NAME:			Canavally
DESIGNATION:	Scheduled Monument (No.1002994)	CONDITION:	Generally unsatisfactory
	Amble clipping	-n	with major localised problems
PRINCIPAL VULNERABILITY:	Arable clipping Private	TREND:	Unknown Principal Heritage at Risk Adviser
OWNER TYPE:	rrivate	CONTACT:	0117 975 0700
SITE NAME:	Bowl barrow 450m north of Cross Droves	, Shalbourne	
DESIGNATION:	Scheduled Monument (No.1012274)	CONDITION:	Extensive significant problems
PRINCIPAL VULNERABILITY:	Arable ploughing	TREND:	Declining
OWNER TYPE:	Private	CONTACT	Principal Heritage at Risk Adviser
OWINER TIPE.		CONTACT:	0117 975 0700
	Long barrow on Smay Down, 300m east of		0117 975 0700
SITE NAME:	· ·		0117 975 0700 Ibourne
site name: Designation:	Long barrow on Smay Down, 300m east of Scheduled Monument (No.1010467) Arable ploughing	The Hassock, Sha	0117 975 0700
SITE NAME:  DESIGNATION:  PRINCIPAL VULNERABILITY:  OWNER TYPE:	Scheduled Monument (No.1010467)	The Hassock, Sha	0117 975 0700  Ibourne  Extensive significant problems
SITE NAME:  DESIGNATION:  PRINCIPAL VULNERABILITY:	Scheduled Monument (No.1010467)  Arable ploughing	The Hassock, Sha  CONDITION:  TREND:  CONTACT:	0117 975 0700  Ibourne  Extensive significant problems Unknown Principal Heritage at Risk Adviser
SITE NAME:  DESIGNATION:  PRINCIPAL VULNERABILITY:  OWNER TYPE:  SITE NAME:	Scheduled Monument (No.1010467) Arable ploughing Private	The Hassock, Sha  CONDITION:  TREND:  CONTACT:	Ibourne  Extensive significant problems Unknown Principal Heritage at Risk Adviser 0117 975 0700  Generally unsatisfactory
DESIGNATION:  PRINCIPAL VULNERABILITY:  DWNER TYPE:  SITE NAME:  DESIGNATION:	Scheduled Monument (No.1010467) Arable ploughing Private  Wansdyke: Daniel's Lane section, Shalbourn Scheduled Monument (No.1005594)	The Hassock, Sha  CONDITION:  TREND:  CONTACT:  e	Ibourne  Extensive significant problems Unknown Principal Heritage at Risk Adviser 0117 975 0700  Generally unsatisfactory with major localised problems
DESIGNATION: DESIGNATION: DESIGNATION: DESIGNATION: DESIGNATION:	Scheduled Monument (No.1010467) Arable ploughing Private  Wansdyke: Daniel's Lane section, Shalbourn	The Hassock, Sha  CONDITION:  TREND:  CONTACT:  e  CONDITION:  TREND:	Ibourne  Extensive significant problems Unknown Principal Heritage at Risk Adviser 0117 975 0700  Generally unsatisfactory with major localised problems Declining
SITE NAME:  DESIGNATION:  PRINCIPAL VULNERABILITY:  OWNER TYPE:	Scheduled Monument (No.1010467) Arable ploughing Private  Wansdyke: Daniel's Lane section, Shalbourn Scheduled Monument (No.1005594)  Arable clipping	The Hassock, Sha  CONDITION:  TREND:  CONTACT:  e	Ibourne  Extensive significant problems Unknown Principal Heritage at Risk Adviser 0117 975 0700  Generally unsatisfactory with major localised problems
DESIGNATION: PRINCIPAL VULNERABILITY: OWNER TYPE:  SITE NAME: DESIGNATION: PRINCIPAL VULNERABILITY: OWNER TYPE:	Scheduled Monument (No.1010467) Arable ploughing Private  Wansdyke: Daniel's Lane section, Shalbourn Scheduled Monument (No.1005594)  Arable clipping	The Hassock, Sha  CONDITION:  TREND:  CONTACT:  e  CONDITION:  TREND:	Ibourne  Extensive significant problems Unknown Principal Heritage at Risk Adviser 0117 975 0700  Generally unsatisfactory with major localised problems Declining Principal Heritage at Risk Adviser
SITE NAME:  DESIGNATION:  PRINCIPAL VULNERABILITY:  OWNER TYPE:  SITE NAME:  DESIGNATION:  PRINCIPAL VULNERABILITY:	Scheduled Monument (No.1010467) Arable ploughing Private  Wansdyke: Daniel's Lane section, Shalbourn Scheduled Monument (No.1005594)  Arable clipping Private	The Hassock, Sha  CONDITION:  TREND:  CONTACT:  e  CONDITION:  TREND:	Ibourne  Extensive significant problems Unknown Principal Heritage at Risk Adviser 0117 975 0700  Generally unsatisfactory with major localised problems Declining Principal Heritage at Risk Adviser
SITE NAME:  DESIGNATION:  PRINCIPAL VULNERABILITY:  OWNER TYPE:  SITE NAME:  DESIGNATION:  PRINCIPAL VULNERABILITY:  OWNER TYPE:	Scheduled Monument (No.1010467) Arable ploughing Private  Wansdyke: Daniel's Lane section, Shalbourn Scheduled Monument (No.1005594)  Arable clipping Private  Newton Barrow, South Newton	The Hassock, Sha  CONDITION:  TREND:  CONTACT:  e  CONDITION:  TREND:  CONTACT:	Ibourne  Extensive significant problems Unknown Principal Heritage at Risk Adviser 0117 975 0700  Generally unsatisfactory with major localised problems Declining Principal Heritage at Risk Adviser 0117 975 0700  Generally satisfactory
DESIGNATION:  PRINCIPAL VULNERABILITY:  OWNER TYPE:  SITE NAME:  DESIGNATION:  PRINCIPAL VULNERABILITY:  OWNER TYPE:  SITE NAME:  DESIGNATION:	Scheduled Monument (No.1010467) Arable ploughing Private  Wansdyke: Daniel's Lane section, Shalbourn Scheduled Monument (No.1005594)  Arable clipping Private  Newton Barrow, South Newton Scheduled Monument (No.1005687)	The Hassock, Sha  CONDITION:  TREND:  CONTACT:  e  CONDITION:  TREND:  CONTACT:	Ibourne  Extensive significant problems Unknown Principal Heritage at Risk Adviser 0117 975 0700  Generally unsatisfactory with major localised problems Declining Principal Heritage at Risk Adviser 0117 975 0700  Generally satisfactory but with significant localised problems

- A Immediate risk of further rapid deterioration or loss of fabric; no solution agreed.

  B Immediate risk of further rapid deterioration or loss of fabric; solution agreed but not yet implemented.
- C Slow decay; no solution agreed.
- D Slow decay; solution agreed but not yet implemented.
- E Under repair or in fair to good repair, but no user identified; or under threat of vacancy with no obvious new user (applicable only to buildings capable of beneficial use).
- F Repair scheme in progress and (where applicable) end use or user identified; functionally redundant buildings with new use agreed but not yet implemented.

SITE NAME:	Earthwork enclosure on Milk Hill, Stanton	St Bernard	
DESIGNATION:	Scheduled Monument (No.1004735)	CONDITION:	Generally unsatisfactory with major localised problems
PRINCIPAL VULNERABILITY:	Extensive animal burrowing	TREND:	Declining
OWNER TYPE:	Government or Agency	CONTACT:	Principal Heritage at Risk Adviser 0117 975 0700
SITE NAME:	Stapleford Castle, Stapleford		
DESIGNATION:	Scheduled Monument (No.1005686)	CONDITION:	Extensive significant problems
PRINCIPAL VULNERABILITY:	Arable ploughing	TREND:	Declining
OWNER TYPE:	Private	CONTACT:	Principal Heritage at Risk Adviser 0117 975 0700
SITE NAME:	Barrow north of 'The Spectacles', Steeple L	angford	
DESIGNATION:	Scheduled Monument (No.1004742)	CONDITION:	Extensive significant problems
PRINCIPAL VULNERABILITY:	Arable ploughing	TREND:	Unknown
OWNER TYPE:	Private	CONTACT:	Principal Heritage at Risk Adviser 0117 975 0700
SITE NAME:	Bowl barrow 240m east of The Penning, St	eeple Langford	
DESIGNATION:	Scheduled Monument (No.1015025)	CONDITION:	Extensive significant problems
PRINCIPAL VULNERABILITY:	Arable ploughing	TREND:	Unknown
OWNER TYPE:	Private	CONTACT:	Principal Heritage at Risk Adviser 0117 975 0700
SITE NAME:	Deptford Down round barrow, Steeple Lan	gford	
DESIGNATION:	Scheduled Monument (No.1005615)	CONDITION:	Extensive significant problems
PRINCIPAL VULNERABILITY:	Arable ploughing	TREND:	Unknown
OWNER TYPE:	Private	CONTACT:	Principal Heritage at Risk Adviser 0117 975 0700
SITE NAME:	East Castle, Steeple Langford		
DESIGNATION:	Scheduled Monument (No.1005599)	CONDITION:	Generally unsatisfactory
			with major localised problems
RINCIPAL VULNERABILITY:	Arable clipping	TREND:	Declining
WNER TYPE:	Private	CONTACT:	Principal Heritage at Risk Adviser 0117 975 0700
SITE NAME:	Little Langford round barrow, north of Upp	oer Farm Down, St	teeple Langford
DESIGNATION:	Scheduled Monument (No.1005605)	CONDITION:	Generally unsatisfactory with major localised problems
PRINCIPAL VULNERABILITY:	Arable clipping	TREND:	Declining
OWNER TYPE:	Private	CONTACT:	Principal Heritage at Risk Adviser 0117 975 0700
SITE NAME:	Round barrow 230yds (210m) north west o	of New Field Plant	ation, Steeple Langford
DESIGNATION:	Scheduled Monument (No.1004725)	CONDITION:	Extensive significant problems
PRINCIPAL VULNERABILITY:	Arable ploughing	TREND:	Unknown
OWNER TYPE:	Private	CONTACT:	Principal Heritage at Risk Adviser
			0117 975 0700

- A Immediate risk of further rapid deterioration or loss of fabric; no solution agreed.

  B Immediate risk of further rapid deterioration or loss of fabric; solution agreed but not yet implemented.
- C Slow decay; no solution agreed.
- D Slow decay; solution agreed but not yet implemented.
- E Under repair or in fair to good repair, but no user identified; or under threat of vacancy with no obvious new user (applicable only to buildings capable of beneficial use).
- F Repair scheme in progress and (where applicable) end use or user identified; functionally redundant buildings with new use agreed but not yet implemented.

### ABBREVIATIONS

SITE NAME:	Orchard Castle, Stourton with Gasper				
DESIGNATION:	Scheduled Monument (No.1005639)	CONDITION:	Generally unsatisfactory with major localised problems		
PRINCIPAL VULNERABILITY:	Deterioration - in need of management	TREND:	Declining		
DWNER TYPE:	Private	CONTACT:	Principal Heritage at Risk Adviser 0117 975 0700		
SITE NAME:	Bell barrow 350m north of Haydon Farm, Su	ıtton Veny			
DESIGNATION:	Scheduled Monument (No.1010517)	CONDITION:	Extensive significant problems		
PRINCIPAL VULNERABILITY:	Arable ploughing	TREND:	Unknown		
OWNER TYPE:	Private	CONTACT:	Principal Heritage at Risk Adviser 0117 975 0700		
SITE NAME:	Bell barrow on Parsonage Down, I.3km sout	Bell barrow on Parsonage Down, I.3km south east of Lord's Hill Farm, Sutton Veny			
DESIGNATION:	Scheduled Monument (No.1016677)	CONDITION:	Generally satisfactory but with significant localised problems		
PRINCIPAL VULNERABILITY:	Arable clipping	TREND:	Declining		
OWNER TYPE:	Private	CONTACT:	Principal Heritage at Risk Adviser 0117 975 0700		
SITE NAME:	Bowl barrow on Littlecombe Down, Sutton	Veny			
DESIGNATION:	Scheduled Monument (No.1005683)	CONDITION:	Extensive significant problems		
PRINCIPAL VULNERABILITY:	Arable ploughing	TREND:	Declining Declining		
OWNER TYPE:	Private	CONTACT:	Principal Heritage at Risk Adviser 0117 975 0700		
SITE NAME:	Pair of bowl barrows 1050m NNW of Pertw	ood Wood, Sutto	on Veny		
DESIGNATION:	Scheduled Monument (No.1019739)	CONDITION:	Extensive significant problems		
PRINCIPAL VULNERABILITY:	Arable ploughing	TREND:	Unknown		
OWNER TYPE:	Private	CONTACT:	Principal Heritage at Risk Adviser 0117 975 0700		
SITE NAME:	Fosbury camp, Tidcombe and Fosbury				
DESIGNATION:	Scheduled Monument (No.1005682)	CONDITION:	Generally satisfactory		
	,		but with significant localised problems		
			D 1: 1		
PRINCIPAL VULNERABILITY:	Localised/limited stock erosion	TREND:	Declining		
	Localised/limited stock erosion Private	TREND: CONTACT:	Principal Heritage at Risk Adviser 0117 975 0700		
OWNERTYPE:		CONTACT:	Principal Heritage at Risk Adviser		
PRINCIPAL VULNERABILITY:  OWNER TYPE:  SITE NAME:  DESIGNATION:	Bowl barrow south east of Sidbury Hill, Tidw Scheduled Monument (No.1010022)	CONTACT:	Principal Heritage at Risk Adviser		
OWNER TYPE: SITE NAME: DESIGNATION:	Bowl barrow south east of Sidbury Hill, Tidw Scheduled Monument (No.1010022) Extensive animal burrowing	contact:	Principal Heritage at Risk Adviser 0117 975 0700  Generally unsatisfactory with major localised problems Declining		
OWNERTYPE: SITE NAME:	Bowl barrow south east of Sidbury Hill, Tidw Scheduled Monument (No.1010022)	contact:  vorth  condition:	Principal Heritage at Risk Adviser 0117 975 0700  Generally unsatisfactory with major localised problems		
OWNER TYPE:  SITE NAME:  DESIGNATION:  PRINCIPAL VULNERABILITY:	Bowl barrow south east of Sidbury Hill, Tidw Scheduled Monument (No.1010022) Extensive animal burrowing	CONTACT:  vorth  CONDITION:  TREND:	Principal Heritage at Risk Adviser 0117 975 0700  Generally unsatisfactory with major localised problems Declining Principal Heritage at Risk Adviser		
OWNER TYPE:  SITE NAME:  DESIGNATION:  PRINCIPAL VULNERABILITY:  OWNER TYPE:	Bowl barrow south east of Sidbury Hill, Tidw Scheduled Monument (No.1010022) Extensive animal burrowing Government or Agency	CONTACT:  vorth  CONDITION:  TREND:	Principal Heritage at Risk Adviser 0117 975 0700  Generally unsatisfactory with major localised problems Declining Principal Heritage at Risk Adviser 0117 975 0700  Generally satisfactory		
OWNER TYPE:  SITE NAME:  DESIGNATION:  PRINCIPAL VULNERABILITY:  OWNER TYPE:  SITE NAME:	Bowl barrow south east of Sidbury Hill, Tidw Scheduled Monument (No.1010022)  Extensive animal burrowing Government or Agency  Castle Ditches camp, Tisbury	vorth  CONDITION:  TREND:  CONTACT:	Principal Heritage at Risk Adviser 0117 975 0700  Generally unsatisfactory with major localised problems Declining Principal Heritage at Risk Adviser 0117 975 0700		

- A Immediate risk of further rapid deterioration or loss of fabric; no solution agreed.

  B Immediate risk of further rapid deterioration or loss of fabric; solution agreed but not yet implemented.
- C Slow decay; no solution agreed.
- D Slow decay; solution agreed but not yet implemented.
- E Under repair or in fair to good repair, but no user identified; or under threat of vacancy with no obvious new user (applicable only to buildings capable of beneficial use).
- F Repair scheme in progress and (where applicable) end use or user identified; functionally redundant buildings with new use agreed but not yet implemented.

## NOTE: 2011 priority categories are given in brackets.

# ABBREVIATIONS

SITE NAME:	Romano-British villa complex 330m north	west of Queen Co	een Court Farm,Tockenham		
DESIGNATION:	Scheduled Monument (No.1017015)	CONDITION:	Extensive significant problems		
PRINCIPAL VULNERABILITY:	Arable ploughing	TREND:	Unknown		
OWNER TYPE:	Private	CONTACT:	Principal Heritage at Risk Adviser		
			0117 975 0700		
SITE NAME:	Bowl barrow on Woodley Down 675m NN	NE of Ashmore Far	m,Tollard Royal		
DESIGNATION:	Scheduled Monument (No.1020465)	CONDITION:	Extensive significant problems		
PRINCIPAL VULNERABILITY:	Arable ploughing	TREND:	Unknown		
OWNER TYPE:	Private	CONTACT:	Principal Heritage at Risk Adviser 0117 975 0700		
SITE NAME:	Casterley Camp and associated monument	s, Upavon			
DESIGNATION:	Scheduled Monument (No.1010074)	CONDITION:	Extensive significant problems		
PRINCIPAL VULNERABILITY:	Arable ploughing	TREND:	Declining		
OWNER TYPE:	Government or Agency	CONTACT:	Principal Heritage at Risk Adviser 0117 975 0700		
SITE NAME:	Two saucer barrows 250m west of John's P	Planting, Upton Lov	vell		
DESIGNATION:	Scheduled Monument (No.1007564)	CONDITION:	Extensive significant problems		
PRINCIPAL VULNERABILITY:	Arable ploughing	TREND:	Unknown		
OWNER TYPE:	Private	CONTACT:	Principal Heritage at Risk Adviser 0117 975 0700		
SITE NAME:	Bowl barrow 500m south of Upton Scudan	nore, Upton Scuda	more		
DESIGNATION:	Scheduled Monument (No.1010398)	CONDITION:	Generally satisfactory but with significant localised problems		
PRINCIPAL VULNERABILITY:	Arable clipping	TREND:	Declining		
OWNER TYPE:	Private	CONTACT:	Principal Heritage at Risk Adviser 0117 975 0700		
SITE NAME:	Barrow I/4 mile (400m) north west of Will	loughby Hedge,W	est Knoyle		
DESIGNATION:	Scheduled Monument (No.1005666)	CONDITION:	Generally satisfactory but with significant localised problems		
PRINCIPAL VULNERABILITY:	Arable clipping	TREND:	Declining		
OWNER TYPE:	Private	CONTACT:	Principal Heritage at Risk Adviser 0117 975 0700		
SITE NAME:	Bowl barrow in The Belt, 350m north east of Hill Barn, West Overton				
DESIGNATION:	Scheduled Monument (No.1019901)	CONDITION:	Generally unsatisfactory with major localised problems		
PRINCIPAL VULNERABILITY:	Extensive animal burrowing	TREND:	Declining		
OWNER TYPE:	Private	CONTACT:	Principal Heritage at Risk Adviser 0117 975 0700		
SITE NAME:	Bowl barrow 100m north of Rox Hill Clum	p,Wilsford cum L	ake		
DESIGNATION:	Scheduled Monument (No.1013813)	CONDITION:	Extensive significant problems		
PRINCIPAL VULNERABILITY:	Arable ploughing	TREND:	Unknown		
OWNER TYPE:	Private	CONTACT:	Principal Heritage at Risk Adviser		
			0117 975 0700		

- A Immediate risk of further rapid deterioration or loss of fabric; no solution agreed.

  B Immediate risk of further rapid deterioration or loss of fabric; solution agreed but not yet implemented.
- C Slow decay; no solution agreed.
- D Slow decay; solution agreed but not yet implemented.
- E Under repair or in fair to good repair, but no user identified; or under threat of vacancy with no obvious new user (applicable only to buildings capable of beneficial use).
- F Repair scheme in progress and (where applicable) end use or user identified; functionally redundant buildings with new use agreed but not yet implemented.

# ABBREVIATIONS

ITE NAME:	Bowl barrow 250m south of Westfield Far	m buildings,Wilsfo	ord cum Lake
DESIGNATION:	Scheduled Monument (No.1010835)	CONDITION:	Extensive significant problems
PRINCIPAL VULNERABILITY:	Arable ploughing	TREND:	Unknown
OWNER TYPE:	Private	CONTACT:	Principal Heritage at Risk Adviser 0117 975 0700
SITE NAME:	Bowl barrow 350m south west of Norman	nton Gorse,Wilsfo	rd cum Lake
DESIGNATION:	Scheduled Monument (No.1013812)	CONDITION:	Extensive significant problems
PRINCIPAL VULNERABILITY:	Arable ploughing	TREND:	Unknown
OWNER TYPE:	Private	CONTACT:	Principal Heritage at Risk Adviser 0117 975 0700
ITE NAME:	Bowl barrow 400m west of Normanton G	orse,Wilsford cun	n Lake
DESIGNATION:	Scheduled Monument (No.1010831)	CONDITION:	Extensive significant problems
PRINCIPAL VULNERABILITY:	Arable ploughing	TREND:	Unknown
DWNER TYPE:	Private	CONTACT:	Principal Heritage at Risk Adviser 0117 975 0700
TITE NAME:	Bowl barrow 450m east of The Diamond s	south of the A303,	Wilsford cum Lake
DESIGNATION:	Scheduled Monument (No.1011709)	CONDITION:	Extensive significant problems
PRINCIPAL VULNERABILITY:	Arable ploughing	TREND:	Unknown
DWNER TYPE:	Private	CONTACT:	Principal Heritage at Risk Adviser 0117 975 0700
ITE NAME:	Bowl barrow 50m south west of Rox Hill 0	Clump,Wilsford cu	ım Lake
ite name: Designation:	Bowl barrow 50m south west of Rox Hill ( Scheduled Monument (No.1010836)	Clump, Wilsford cu	ım Lake  Extensive significant problems
		·	
DESIGNATION:	Scheduled Monument (No.1010836)	CONDITION:	Extensive significant problems
DESIGNATION: PRINCIPAL VULNERABILITY:	Scheduled Monument (No.1010836) Arable ploughing	CONDITION: TREND: CONTACT:	Extensive significant problems Unknown Principal Heritage at Risk Adviser 0117 975 0700
DESIGNATION: PRINCIPAL VULNERABILITY: DWNER TYPE:	Scheduled Monument (No.1010836) Arable ploughing Private	CONDITION: TREND: CONTACT:	Extensive significant problems Unknown Principal Heritage at Risk Adviser 0117 975 0700
DESIGNATION: PRINCIPAL VULNERABILITY: DWNER TYPE:  SITE NAME:	Scheduled Monument (No.1010836) Arable ploughing Private  Bowl barrow south of the A303 and north	CONDITION: TREND: CONTACT: west of Normant	Extensive significant problems Unknown Principal Heritage at Risk Adviser 0117 975 0700  on Gorse, Wilsford cum Lake
DESIGNATION: PRINCIPAL VULNERABILITY: DWNER TYPE:  SITE NAME: DESIGNATION:	Scheduled Monument (No.1010836) Arable ploughing Private  Bowl barrow south of the A303 and north Scheduled Monument (No.1010832)	CONDITION: TREND: CONTACT:  west of Normant CONDITION:	Extensive significant problems Unknown Principal Heritage at Risk Adviser 0117 975 0700  on Gorse, Wilsford cum Lake Extensive significant problems
DESIGNATION: PRINCIPAL VULNERABILITY: DWNER TYPE:  ITE NAME: DESIGNATION: PRINCIPAL VULNERABILITY:	Scheduled Monument (No.1010836) Arable ploughing Private  Bowl barrow south of the A303 and north Scheduled Monument (No.1010832) Arable ploughing	CONDITION: TREND: CONTACT:  west of Normant  CONDITION: TREND: CONTACT:	Extensive significant problems Unknown Principal Heritage at Risk Adviser 0117 975 0700  on Gorse, Wilsford cum Lake Extensive significant problems Unknown Principal Heritage at Risk Adviser 0117 975 0700
DESIGNATION:  PRINCIPAL VULNERABILITY:  DWNER TYPE:  ITE NAME:  DESIGNATION:  PRINCIPAL VULNERABILITY:  DWNER TYPE:	Scheduled Monument (No.1010836) Arable ploughing Private  Bowl barrow south of the A303 and north Scheduled Monument (No.1010832) Arable ploughing Private  Pond barrow south of the A303 and 400m	CONDITION: TREND: CONTACT:  west of Normant  CONDITION: TREND: CONTACT:	Extensive significant problems Unknown Principal Heritage at Risk Adviser 0117 975 0700  on Gorse, Wilsford cum Lake Extensive significant problems Unknown Principal Heritage at Risk Adviser 0117 975 0700
DESIGNATION:  PRINCIPAL VULNERABILITY:  DWNER TYPE:  INTE NAME:  DESIGNATION:  PRINCIPAL VULNERABILITY:  DWNER TYPE:  INTE NAME:	Scheduled Monument (No.1010836) Arable ploughing Private  Bowl barrow south of the A303 and north Scheduled Monument (No.1010832) Arable ploughing Private  Pond barrow south of the A303 and 400m Wilsford cum Lake	CONDITION: TREND: CONTACT:  west of Normant CONDITION: TREND: CONTACT:  west of Normant	Extensive significant problems Unknown Principal Heritage at Risk Adviser 0117 975 0700  on Gorse, Wilsford cum Lake Extensive significant problems Unknown Principal Heritage at Risk Adviser 0117 975 0700  on Gorse containing the 'Wilsford Shate
DESIGNATION:  PRINCIPAL VULNERABILITY:  DWNER TYPE:  DIFFE NAME:  DESIGNATION:  DWNER TYPE:  DESIGNATION:  DESIGNATION:	Scheduled Monument (No.1010836) Arable ploughing Private  Bowl barrow south of the A303 and north Scheduled Monument (No.1010832) Arable ploughing Private  Pond barrow south of the A303 and 400m Wilsford cum Lake Scheduled Monument (No.1010833)	CONDITION: TREND: CONTACT:  west of Normant CONDITION: TREND: CONTACT:  west of Normant CONDITION:	Extensive significant problems Unknown Principal Heritage at Risk Adviser 0117 975 0700  on Gorse, Wilsford cum Lake Extensive significant problems Unknown Principal Heritage at Risk Adviser 0117 975 0700  on Gorse containing the 'Wilsford Share Extensive significant problems
DESIGNATION:  PRINCIPAL VULNERABILITY:  DWNIER TYPE:  SITE NAME:  DESIGNATION:  PRINCIPAL VULNERABILITY:  DESIGNATION:  PRINCIPAL VULNERABILITY:  DESIGNATION:	Scheduled Monument (No.1010836) Arable ploughing Private  Bowl barrow south of the A303 and north Scheduled Monument (No.1010832) Arable ploughing Private  Pond barrow south of the A303 and 400m Wilsford cum Lake Scheduled Monument (No.1010833) Arable ploughing	CONDITION: TREND: CONTACT:  west of Normant CONDITION: TREND: CONTACT:  west of Normant CONDITION: TREND: CONTACT:	Extensive significant problems Unknown Principal Heritage at Risk Adviser 0117 975 0700  on Gorse, Wilsford cum Lake Extensive significant problems Unknown Principal Heritage at Risk Adviser 0117 975 0700  on Gorse containing the 'Wilsford Shafe Extensive significant problems Unknown Principal Heritage at Risk Adviser 0117 975 0700
DESIGNATION: PRINCIPAL VULNERABILITY: DWNER TYPE:  JITE NAME: DESIGNATION: PRINCIPAL VULNERABILITY: DWNER TYPE:  JUSTIC NAME: DESIGNATION: PRINCIPAL VULNERABILITY: DWNER TYPE:  DESIGNATION: PRINCIPAL VULNERABILITY: DWNER TYPE:	Scheduled Monument (No.1010836) Arable ploughing Private  Bowl barrow south of the A303 and north Scheduled Monument (No.1010832) Arable ploughing Private  Pond barrow south of the A303 and 400m Wilsford cum Lake Scheduled Monument (No.1010833) Arable ploughing Private  Seven bowl barrows and a pond barrow fo 200m north of The Diamond on Wilsford I	CONDITION: TREND: CONTACT:  west of Normant CONDITION: TREND: CONTACT:  west of Normant CONDITION: TREND: CONTACT:	Extensive significant problems Unknown Principal Heritage at Risk Adviser 0117 975 0700  on Gorse, Wilsford cum Lake Extensive significant problems Unknown Principal Heritage at Risk Adviser 0117 975 0700  on Gorse containing the 'Wilsford Sha' Extensive significant problems Unknown Principal Heritage at Risk Adviser 0117 975 0700
DESIGNATION: PRINCIPAL VULNERABILITY: DWNER TYPE:	Scheduled Monument (No.1010836) Arable ploughing Private  Bowl barrow south of the A303 and north Scheduled Monument (No.1010832) Arable ploughing Private  Pond barrow south of the A303 and 400m Wilsford cum Lake Scheduled Monument (No.1010833) Arable ploughing Private  Seven bowl barrows and a pond barrow fo	CONDITION: TREND: CONTACT:  west of Normant  CONDITION: TREND: CONTACT:  west of Normant  CONDITION: TREND: CONTACT:	Extensive significant problems Unknown Principal Heritage at Risk Adviser 0117 975 0700  on Gorse, Wilsford cum Lake Extensive significant problems Unknown Principal Heritage at Risk Adviser 0117 975 0700  on Gorse containing the 'Wilsford Sha' Extensive significant problems Unknown Principal Heritage at Risk Adviser 0117 975 0700
DESIGNATION: PRINCIPAL VULNERABILITY: DWNER TYPE:  DESIGNATION: PRINCIPAL VULNERABILITY: DWNER TYPE:  DESIGNATION: PRINCIPAL VULNERABILITY: DWNER TYPE:  DESIGNATION: DWNER TYPE:	Scheduled Monument (No.1010836) Arable ploughing Private  Bowl barrow south of the A303 and north Scheduled Monument (No.1010832) Arable ploughing Private  Pond barrow south of the A303 and 400m Wilsford cum Lake Scheduled Monument (No.1010833) Arable ploughing Private  Seven bowl barrows and a pond barrow fo 200m north of The Diamond on Wilsford II Scheduled Monument (No.1010834)	CONDITION: TREND: CONTACT:  west of Normant  CONDITION: TREND: CONTACT:  west of Normant  CONDITION: TREND: CONTACT:  contact:	Extensive significant problems Unknown Principal Heritage at Risk Adviser 0117 975 0700  on Gorse, Wilsford cum Lake Extensive significant problems Unknown Principal Heritage at Risk Adviser 0117 975 0700  on Gorse containing the 'Wilsford Sha Extensive significant problems Unknown Principal Heritage at Risk Adviser 0117 975 0700  or Containing the 'Wilsford Sha Extensive significant problems Unknown Principal Heritage at Risk Adviser 0117 975 0700

- A Immediate risk of further rapid deterioration or loss of fabric; no solution agreed.

  B Immediate risk of further rapid deterioration or loss of fabric; solution agreed but not yet implemented.
- C Slow decay; no solution agreed.
- D Slow decay; solution agreed but not yet implemented.
- E Under repair or in fair to good repair, but no user identified; or under threat of vacancy with no obvious new user (applicable only to buildings capable of beneficial use).
- F Repair scheme in progress and (where applicable) end use or user identified; functionally redundant buildings with new use agreed but not yet implemented.

SITE NAME:	Horse Barrow, Winterbourne		
esignation:	Scheduled Monument (No.1005610)	CONDITION:	Generally unsatisfactory with major localised problems
PRINCIPAL VULNERABILITY:	Arable clipping	TREND:	Declining
OWNER TYPE:	Government or Agency	CONTACT:	Principal Heritage at Risk Adviser 0117 975 0700
ITE NAME:	Bowl barrow 350m north west of Greenla	nd Farm,Winterbo	ourne Stoke
DESIGNATION:	Scheduled Monument (No.1010892)	CONDITION:	Extensive significant problems
PRINCIPAL VULNERABILITY:	Arable ploughing	TREND:	Unknown
OWNER TYPE:	Private	CONTACT:	Principal Heritage at Risk Adviser 0117 975 0700
ITE NAME:	Bowl barrow 830m south west of Greenland	nds Bungalow, east	t of Shrewton, Winterbourne Stoke
DESIGNATION:	Scheduled Monument (No.1015217)	CONDITION:	Extensive significant problems
PRINCIPAL VULNERABILITY:	Arable ploughing	TREND:	Stable
OWNER TYPE:	Private	CONTACT:	Principal Heritage at Risk Adviser 0117 975 0700
ITE NAME:	Bronze Age enclosure and bowl barrow 100 on Winterbourne Stoke Down, Winterbou		arrow Cross Roads
DESIGNATION:	Scheduled Monument (No.1011048)	CONDITION:	Extensive significant problems
RINCIPAL VULNERABILITY:	Arable ploughing	TREND:	Unknown
OWNER TYPE:	Private	CONTACT:	Principal Heritage at Risk Adviser 0117 975 0700
SITE NAME:	Disc barrow and pond barrow 350m NNV	V of Greenland Fa	rm,Winterbourne Stoke
DESIGNATION:	Scheduled Monument (No.1010891)	CONDITION:	Extensive significant problems
RINCIPAL VULNERABILITY:	Arable ploughing	TREND:	Unknown
OWNER TYPE:	Private	CONTACT:	Principal Heritage at Risk Adviser 0117 975 0700
SITE NAME:	Bell barrow and bowl barrow 500m NNW	of Long Orchard,	Winterslow
DESIGNATION:	Scheduled Monument (No.1013984)	CONDITION:	Generally unsatisfactory with major localised problems
PRINCIPAL VULNERABILITY:	Extensive animal burrowing	TREND:	Declining
OWNER TYPE:	Government or Agency	CONTACT:	Principal Heritage at Risk Adviser 0117 975 0700
SITE NAME:	Bowl barrow 750m NNE of Easton Down	Farm, Winterslow	
DESIGNATION:	Scheduled Monument (No.1013986)	CONDITION:	Generally unsatisfactory with major localised problems
PRINCIPAL VULNERABILITY:	Extensive animal burrowing	TREND:	Declining
DWNER TYPE:	Government or Agency	CONTACT:	Principal Heritage at Risk Adviser
			0117 975 0700
SITE NAME:	Heale Hill round barrows and earthworks,	Woodford	
DESIGNATION:	Scheduled Monument (No.1005609)	CONDITION:	Generally unsatisfactory with major localised problems
PRINCIPAL VULNERABILITY:	Arable clipping	TREND:	Stable
	Private	CONTACT:	Principal Heritage at Risk Adviser

- A Immediate risk of further rapid deterioration or loss of fabric; no solution agreed.

  B Immediate risk of further rapid deterioration or loss of fabric; solution agreed but not yet implemented.
- C Slow decay; no solution agreed.
- D Slow decay; solution agreed but not yet implemented.
- E Under repair or in fair to good repair, but no user identified; or under threat of vacancy with no obvious new user (applicable only to buildings capable of beneficial use).
- F Repair scheme in progress and (where applicable) end use or user identified; functionally redundant buildings with new use agreed but not yet implemented.

NOTE: 2011 priority categories are given in brackets.

### ABBREVIATIONS

SITE NAME:	Bowl barrow I75m west of Square Copse: part of the Square Copse barrow cemetery, Wootton Rivers		
DESIGNATION:	Scheduled Monument (No.1013352)	CONDITION:	Extensive significant problems
PRINCIPAL VULNERABILITY:	Arable ploughing	TREND:	Declining
OWNER TYPE:	Government or Agency	CONTACT:	Principal Heritage at Risk Adviser 0117 975 0700

SITE NAME:	Bowl barrow 275m west of Square Copse: part of	of the Square	Copse barrow cemetery, Wootton Rivers
DESIGNATION:	Scheduled Monument (No.1013364)	CONDITION:	Extensive significant problems
PRINCIPAL VULNERABILITY:	Arable ploughing	TREND:	Declining
OWNER TYPE:	Government or Agency	CONTACT:	Principal Heritage at Risk Adviser 0117 975 0700



Tottenham House and Savernake
Forest, Burbage and Savernake,
Savernake/Burbage/Great Bedwyn/
Little Bedwyn/Mildenhall

DESIGNATION: Registered Park and Garden Grade II\*, also 20 LBs, 7 SMs

CONDITION: Extensive significant problems

VULNERABILITY: High
TREND: Declining

OWNER TYPE: Mixed, multiple owners

Extensive landscape of rides linking Savernake Forest with ornamental parkland and pleasure grounds around the house. Exemplifies the work of Burlington, Brown, Cundy and others. Main house has planning permission for hotel development, including building over Brown's walled garden and laying out a golf course in the park. Forestry Commission manages Savernake Forest on a long lease.

Contact: Principal Heritage at Risk Adviser 0117 975 0700

SITE NAME:	Pewsey - Wilcot Road		
DESIGNATION:	Conservation Area	CONDITION:	Poor
VULNERABILITY:	Medium	TREND:	Deteriorating
CONTACT:	Helen Garside (LPA) 01380 724911	NEW ENTRY?:	No

### WILTSHIRE (UA) / NEW FOREST (NP)

SITE NAME:	Barrows in Bath Hole and Bury Hill Plantations, Redlynch		
DESIGNATION:	Scheduled Monument (No.1004754)	CONDITION:	Generally unsatisfactory
			with major localised problems
PRINCIPAL VULNERABILITY:	Forestry	TREND:	Declining
OWNER TYPE:	Private	CONTACT:	Principal Heritage at Risk Adviser
			0117 975 0700

- A Immediate risk of further rapid deterioration or loss of fabric; no solution agreed.
- B Immediate risk of further rapid deterioration or loss of fabric; solution agreed but not yet implemented.
- C Slow decay; no solution agreed.
- D Slow decay; solution agreed but not yet implemented.
- E Under repair or in fair to good repair, but no user identified; or under threat of vacancy with no obvious new user (applicable only to buildings capable of beneficial use).
- F Repair scheme in progress and (where applicable) end use or user identified; functionally redundant buildings with new use agreed but not yet implemented.



This document is one in a series of publications produced as part of English Heritage's national Heritage at Risk programme. More information about Heritage at Risk and other titles in the series can be found at www.english-heritage.org.uk/risk

HERITAGE AT RISK

Published September 2012 by English Heritage I Waterhouse Square, 138-142 Holborn, London ECIN 2ST