NPS Form 10-900 (Rev. 8-86)	NR LISTED AUG. 16, 1994 OMB NO. 1024-0018
Tnited States Department of the Interior	
NATIONAL REGISTER OF HISTORIC PLACES REGISTRATION FORM	
1. Name of Property	
historic name: <u>Attwood-Hopson House</u>	
other name/site number: <u>N/A</u>	
2. Location street & number: <u>N. of State Hwy. 8</u>	
not fo	or publication: <u>N/A</u>
city/town: <u>New_Edinburg</u>	vicinity: <u>N/A</u>
state: <u>AR</u> county: <u>Cleveland</u> code: <u>AR 02</u>	5 zip code: <u>71660</u>
3. Classification	
Ownership of Property: Private	
Category of Property: <u>Building</u>	
Number of Resources within Property:	
Contributing Noncontributing	
buildings sites structures objects Total Number of contributing resources previously listed in Number of contributing resources previously listed in	the National
Register: <u>N/A</u> Name of related multiple property listing: <u>N/A</u>	

0

Ń

4. State/Federal Agency Certification	
As the designated authority under the No of 1986, as amended, I hereby certify to request for determination of eligibility standards for registering properties in Historic Places and meets the procedura set forth in 36 CFR Part 60. In my oping does not meet the National Register sheet	hat this <u>X</u> nomination <u></u> y meets the documentation the National Register of l and professional requirements nion, the property <u>X</u> meets
Conta d Shat	7 5 24
Signature of certifying official	7-5-94 Date
<u>Arkansas Historic Preservation Program</u> State or Federal agency and bureau	
blues of reactar agency and bureau	
In my opinion, the property meets Register criteria See continuation	does not meet the National n sheet.
Signature of commenting or other offici	al Date
State or Federal agency and bureau	
5. National Park Service Certification	
	======================================
I, hereby certify that this property is entered in the National Register See continuation sheet.	
I, hereby certify that this property is entered in the National Register See continuation sheet. determined eligible for the	
I, hereby certify that this property is entered in the National Register See continuation sheet. determined eligible for the National Register	
I, hereby certify that this property is entered in the National Register See continuation sheet. determined eligible for the	
I, hereby certify that this property is entered in the National Register See continuation sheet. determined eligible for the National Register See continuation sheet. determined not eligible for the National Register	· · · · · · · · · · · · · · · · · · ·
I, hereby certify that this property is entered in the National Register See continuation sheet. determined eligible for the National Register See continuation sheet. determined not eligible for the	· · · · · · · · · · · · · · · · · · ·
I, hereby certify that this property is entered in the National Register See continuation sheet. determined eligible for the National Register See continuation sheet. determined not eligible for the National Register removed from the National Register	· · · · · · · · · · · · · · · · · · ·
I, hereby certify that this property is entered in the National Register See continuation sheet. determined eligible for the National Register See continuation sheet. determined not eligible for the National Register	· · · · · · · · · · · · · · · · · · ·
I, hereby certify that this property is entered in the National Register See continuation sheet. determined eligible for the National Register See continuation sheet. determined not eligible for the National Register removed from the National Register	· · · · · · · · · · · · · · · · · · ·
I, hereby certify that this property is entered in the National Register See continuation sheet. determined eligible for the National Register See continuation sheet. determined not eligible for the National Register removed from the National Register other (explain)	Signature of Keeper Date of Action
I, hereby certify that this property is entered in the National Register See continuation sheet. determined eligible for the National Register See continuation sheet. See continuation sheet. determined not eligible for the National Register removed from the National Register	Signature of Keeper Date of Action
I, hereby certify that this property is entered in the National Register See continuation sheet. See continuation sheet. See continuation sheet. determined not eligible for the National Register removed from the National Register other (explain) 6. Function or Use	Signature of Keeper Date of Action
<pre>I, hereby certify that this property is entered in the National Register See continuation sheet. See continuation sheet. See continuation sheet. determined not eligible for the National Register removed from the National Register other (explain)</pre>	Signature of Keeper Date of Action
I, hereby certify that this property is entered in the National Register See continuation sheet. See continuation sheet. See continuation sheet. determined not eligible for the National Register removed from the National Register other (explain) 6. Function or Use	Signature of Keeper Date of Action
<pre>I, hereby certify that this property is entered in the National Register See continuation sheet. determined eligible for the National Register See continuation sheet. determined not eligible for the National Register removed from the National Register other (explain)</pre>	Signature of Keeper Date of Action Sub: Single Dwelling

Architectu	ral Classification:			
Craftsman				
1.11				
Other Desc	ription: <u>N/A</u>			
Materials:	foundation <u>Brick</u> walls <u>Weatherboard</u>	roof other <u>C</u>	<u>Asphalt</u> oncrete	
Describe p sheet.	resent and historic	: physical appe	arance	<u>X_</u> See contin
8. Stateme Certifying	nt of Significance official has consi o other properties:	dered the sign	********	
Applicable	National Register	Criteria: <u>C</u>		
Criteria C	onsiderations (Exce	eptions): <u>N/A</u>		
Areas of S	ignificance: <u>Archit</u>	ecture		
*				
	·			
Period(s)	of Significance:	.917		
	of Significance: <u>1</u> t Dates: <u>N/A</u>			
Significar	t Dates: <u>N/A</u> t Person(s): <u>N/A</u>			-
Significar Significar	t Dates: <u>N/A</u> t Person(s): <u>N/A</u>			-

State significance of property, and justify criteria, criteria considerations, and areas and periods of significance noted above. \underline{X} See continuation sheet.

9. Major Bibliographical References
<u>X</u> See continuation sheet.
Previous documentation on file (NPS):
<pre>preliminary determination of individual listing (36 CFR 67) has been requested. previously listed in the National Register previously determined eligible by the National Register designated a National Historic Landmark recorded by Historic American Buildings Survey # recorded by Historic American Engineering Record #</pre>
Primary Location of Additional Data:
X State historic preservation office Other state agency Federal agency Local government University Other Specify Repository:
10. Geographical Data
Acreage of Property: <u>Approximately two</u>
UTM References: Zone Easting Northing Zone Easting Northing
A <u>15</u> <u>570300</u> <u>3735570</u> B C D
See continuation sheet.

Verbal Boundary Description: ____ See continuation sheet.

Beginning at northwest corner of New Edinburg, run North 48 degrees West 150 feet; thence North 41 degrees West 188 feet to place of beginning; thence North 49 degrees East 235 feet; thence South 63 degree East 15 feet; thence North 27 degree East 268 feet; thence North 60 degree West 192 feet; thence South 47 degree West 400 feet; thence South 42 degree East 235 feet to place of beginning.

Boundary Justification: ____ See continuation sheet.

This boundary includes the house, well house, and all of the property _____ historically associated with this resource that retains its integrity.

11. Form Prepared By
Name/Title: Patrick Zollner, National Register Historian
Organization:Arkansas Historic Preservation Program Date:06/21/94
Street & Number:323 Center, 1600 Tower Bldg. Telephone:(501) 324-9880
City or Town: Little Rock State:AR ZIP: 72201

United States Department of the Interior National Park Service

National Register of Historic Places Continuation Sheet

Section number _____ Page ____

Summary

The Attwood-Hopson House is a one-and-a-half story wood-frame residence that was originally constructed c. 1890 in the Queen Anne style, but was converted to its current appearance in 1917 to reflect the Craftsman style of architecture then in vogue. The interior remains largely in its c. 1890 state. A c. 1890 associated well house is also included in the nomination. Located north of State Highway 8 in New Edinburg, the Attwood-Hopson House is in excellent condition.

Elaboration

The Attwood-Hopson House is a one-and-a-half story wood-frame residence that was originally constructed c. 1890 in an exuberant interpretation of the Queen Anne Free Classic Style. In 1917, however, it was radically remodeled to its current Craftsman appearance in order to reflect the latest architectural style. A continuous foundation composed of the original brick piers and a cast-concrete porch floor that was poured in 1917 supports the rectangular-plan structure. The exterior walls are clad with simple-drop novelty siding, and the composition-shingled roof is of a gable-on-hip design with a shed-roof dormer on each elevation. In addition, the roofline is continued, with a break, on three elevations to form the wrap-around porch, thus creating a dual-pitched hipped roof and a vaguely French Colonial-style effect. On both the dormers and the main roofline, exposed rafter tails are employed to enhance the Craftsman effect. Although originally (c.1890) containing at least three, and probably four, brick chimneys, none are now extant.

The wrap-around porch begins on the front, or southwestern, elevation and is supported by five simple box columns on this side. Underneath, the facade is symmetrically arranged with a central entrance composed of a half-glazed single-leaf door with matching half-glazed sidelights. A pair of two-over-two double-hung windows is located to either side of this entrance. The dormers are identically constructed and differ only in fenestration. While the two side elevation dormers feature five juxtaposed four-over-one double-hung windows, the two end elevations contain four of the four-over-four windows. Otherwise, only a small bracket is used on each end of the dormer for ornamentation.

Continuing around to the long southeastern elevation, the wrap-around porch requires six additional columns in addition to the shared corner column. It is similarly configured with a central entrance that features a half-glazed, nine-pane door that is flanked by half-glazed sidelights with a three-pane transom. To the southwest there are two two-over-two doublehung windows, while the wall to the northeast contains an additional single-leaf entrance and NPS Form 10-900-a (8-86)

t

United States Department of the Interior National Park Service

National Register of Historic Places Continuation Sheet

Section number ____ Page ____

a familiar two-over-two window.

The rear, or northeastern, elevation contains yet another central entrance that is identical to the one on the southeastern elevation, but is fenestrated like the front elevation with flanking pairs of two-over-two windows. In addition to the shared corner porch column, there is one more box column, and three of the c.1890 Tuscan columns resting upon brick piers. A later shed roof extends from the wrap-around section to form a carport.

The northwestern elevation, which does not have the wrap-around porch, is symmetrically arranged and features a small, below-the-roofline, shed-roof porch in the center of the elevation that is supported by two box columns. Underneath, a half-glazed, single-leaf door with transom only is situated between two two-over-two windows. Four more identical windows complete the fenestration on this elevation.

Colonial Revival-style detailing is found in the interior and is most prominently displayed on two mantelpieces. The living room piece is more ornate and features a two-tiered design with two Tuscan columns on the lower half and two Ionic columns (non-fluted) flanking the upper mirror. The bedroom mantel also contains an upper mirror, which is oval as opposed to rectangular, but less detailed with only two narrower Tuscan columns for both sections. Otherwise, there are French doors and a stairway consisting of a square newel post and turned balusters. The door and window moldings are of the familiar, projecting-crown type. The Attwood-Hopson House also has the distinction of being the first residence in New Edinburg to be wired for electricity when constructed. Power was provided by an exterior Delco house.

A c. 1890 well house is also included in the nomination. Located across from the southeastern elevation's central entrance, the lattice and frame well house is covered by a composition-shingled, gable-on-hip roof and features an arched entrance (with conventional door) facing the northwest (toward the house). The well house's historic integrity is documented in a picture taken shortly after construction of the main house. Only the original roof cresting and wood shingles are missing.

Located north of State Highway 8 in New Edinburg, the Attwood-Hopson House is currently owned by Jack and Lisa Hopson and is in excellent condition.

United States Department of the Interior National Park Service

National Register of Historic Places Continuation Sheet

Section number _____ Page ____

Summary

NPS Form 10-900-a

The Attwood-Hopson House is being nominated under Criterion C with local significance as as an unusual interpretation of the Craftsman style of architecture.

Elaboration

Cleveland County was created on April 17, 1873, though it was first named Dorsey County in honor of Stephen W. Dorsey, a United States Senator from Arkansas at the time. Dorsey, however, lost favor with the Arkansas populace, and in 1885, the name was changed to Cleveland in honor of the just-elected president.

When the first courthouse at Toledo burned in 1889, New Edinburg, which had a population of 200, was in the running to receive the county seat along with Rison, Kingsland, and Beasley's Switch. After the first election failed to net a majority for any of the towns, a second election was held with Rison winning by a small margin.

At about this time, W. D. Attwood erected his splendid Queen Anne Free Classic-style residence in New Edinburg. Attwood was an early merchant in town and built the first brick store, the Attwood Mercantile Store, which was adjacent to his house and now replaced by a newer building. In 1917, the house was converted to its current appearance under the tutelage of the builder, Emmett Moseley. It is understood that the occupants were merely trying to stay abreast of current architectural fashion.

Due to its conversion from an earlier building form, the Attwood-Hopson House is an unusual representative of the Craftsman era in Arkansas and a prominent example of this style in New Edinburg. For these reasons, it is being nominated under Criterion C with local significance.

United States Department of the Interlor . National Park Service

National Register of Historic Places Continuation Sheet

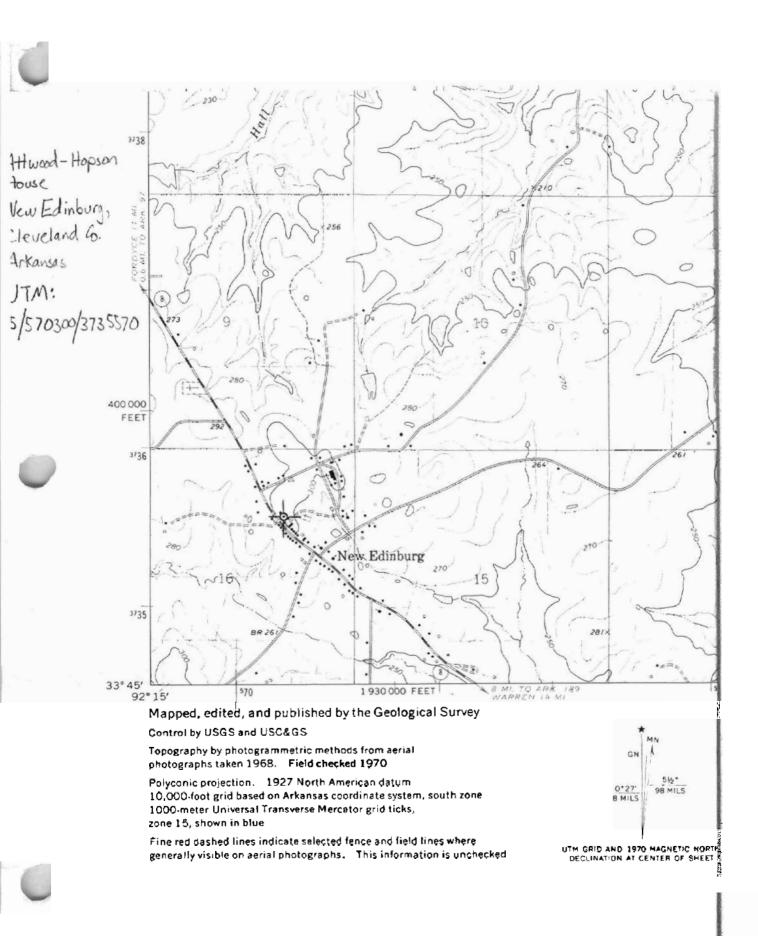
Section number _____ Page ____


Bibliography


Herndon, Dallas T. Annals of Arkansas. The Historical Record Association: Little Rock, 1947. Vol. 2.

Information submitted by Lisa Hopson, September 1993.


The Goodspeed Biographical and Historical Memoirs of Southern Arkansas. Chicago, Nashville, and St. Louis: The Goodspeed Publishing Co., 1890.



























Ó

