BUREAU OF LAND MANAGEMENT NEVADA STATE OFFICE



GUIDELINES AND STANDARDS FOR ARCHAEOLOGICAL INVENTORY

BLM NEVADA

January 2012 - Fifth Edition

GUIDELINES AND STANDARDS FOR ARCHAEOLOGICAL INVENTORY

Approved by:

/s/ Rex McKnight, Acting for State Director, Nevada

UNITED STATES DEPARTMENT OF INTERIOR BUREAU OF LAND MANAGEMENT NEVADA STATE OFFICE

Fifth Edition January 2012

Frontpiece: Stylized Mountain Sheep Horns Petroglyph, Elko District

1.	Introductio	on	1
2.	Roles and 2.1 2.2 2.3 2.4	Responsibilities BLM Land Use Applicant Permittees Archaeologists	3 3 4 5 5
3.	The BLM 3.1 3.2 3.3 3.4 3.5 3.6 3.7 3.8 3.9 3.10 3.11 3.12 3.13 3.14	Nevada Section 106 Process Land Use Application Native American Consultation Cultural Resource Inventory Needs Assessment Fieldwork Authorization Literature Review & Background Research Archaeological Inventory—General Class III Inventory Site Recording Form Preliminary Report Inventory Results - Negative & Isolate Reports Inventory Results - Negative & Isolate Reports Inventory Results - Site Report Format Draft Report Final Report What Are A Contractor's Responsibilities If An Inventory Is Started But The Land Use Applicant Ceases Payment Prior to BLM Accepting A Final Report?	6 6 7 8 9 10 12 14 15 18 19 20
9. 10 11 12 13	Appendix Appendix Appendix Appendix Appendix Appendix Appendix Appendix Appendix	 A - Law & Policy B - Cultural Resource Use Permits C - GIS Requirements D - Project Authorization Form E - Nevada IMACS, Negative & Isolate Report Forms F - BLM Nevada GPS Standards G - Mapping Standards H - Illustration Standards I - Historic Context Development J - Contractor's Report Review Form K - Glossary of Terms 	21 24 32 33 37 40 42 43 46 47

Contents

1. Introduction

These Guidelines set the archaeological inventory standards established by BLM Nevada in order to assist BLM and its permittees (e.g., contract archaeologists) in complying with federal laws on cultural resources protection. The purpose of these Guidelines is to assist in achieving consistency in the manner in which inventories are conducted for archaeological sites, as well as in the recording and reporting of the results of those inventories. This consistency should reduce the amount of time BLM archaeologists spend reviewing reports and consulting with the Nevada State Historic Preservation Office (SHPO).

The Nevada BLM has developed these standards to complete inventory, recording, evaluation, and reporting of archaeological resources associated with federal undertakings regardless of land ownership, as well as for lands managed by BLM Nevada for projects that are not federal undertakings, such as Notices of Intent under the 3809 regulations, that result in archaeological inventory. All parties (proponents, contract archaeologists, and BLM staff) involved in land uses, actions, or undertakings should be thoroughly familiar with these Guidelines and will comply with them. Adherence to these Guidelines is a primary stipulation for maintaining compliance with Cultural Resource Use Permits issued by the Nevada State Office (NSO). These standards have been developed in consultation with the SHPO and Indian Tribes.

The BLM is responsible for completing the Section 106 process whenever there is an undertak-

ing or an authorization with potential for effects on *historic properties* (i.e., those eligible for inclusion in the National Register of Historic Places). The purpose of cultural resource inventory and site evaluation is to allow the BLM to make informed decisions on multiple-use lands and take into account effects to historic properties. As appropriate, these decisions are made in consultation with the SHPO, the Advisory Council on Historic Preservation (ACHP), Indian tribes, and local and state governments, among others.

Inventory to identify and evaluate potential effects to historic properties affected by a land use application on BLM-administered lands is often an early step in the Section 106 process. Federal undertakings cannot be authorized until the Section 106 process is completed. These Guidelines are comprehensive instructions for conducting archaeological resource inventories on BLMadministered lands in Nevada, but they are not intended to serve as comprehensive instructions for complying with all relevant components to the Section 106 process.

(From BLM Manual 8100.06: Policy)

A. Cultural resources are recognized as fragile, irreplaceable resources with potential public and scientific uses, representing an important and integral part of our Nation's heritage.

B. The BLM manages cultural resources under its jurisdiction or control according to their relative importance, protecting against impairment, destruction, and inadvertent loss, and encouraging and accommodating the uses determined appropriate through planning and public participation.

C. Apart from certain considerations derived from specific cultural resource statutes, management of cultural resources on the public lands is primarily based on FLP-MA (see .O3H), and is governed by the same multiple use principles and the same planning and decision making processes as are followed in managing other public land resources.

1. Introduction

General procedures for complying with the National Historic Preservation Act (NHPA) are found in the Nevada State Protocol Agreement (Protocol); policy guiding consultation with Indian Tribes can be found in BLM Manual H-8120-1, as well as a multitude of other laws, regulations, and policies listed in Appendix A. Guidelines for conducting architectural inventories can be found on pages 12-13, as well as by contacting the SHPO's office and consulting the SHPO's website. Guidelines for completing ethnographic studies, including qualifications and reporting, may be obtained from the BLM NSO and local BLM District Offices.

These Guidelines are organized to show the steps required to complete the archaeological resource inventory process, starting with a land use application and continuing through the production of an archaeological report. Requirements and procedures for obtaining a cultural resource use permit can be found in Appendix B; GIS requirements are found in Appendix C; the Project Authorization form is Appendix D; required forms for resource documentation and reporting (Nevada IMACS, Isolate Report Form, and Negative Report Form) can be found in Appendix E; Digital Data Standards can be found in Appendix F; mapping standards are found in Appendix G; illustration standards are found in Appendix H; Historic Context development

A principle purpose of the Guidelines is to meet responsibilities spelled out in the NHPA:

Section **106**: The head of any Federal agency having direct or indirect jurisdiction over a proposed Federal or federally assisted undertaking in any State and the head of any Federal department or independent agency having authority to license any undertaking shall, prior to the approval of the expenditure of any Federal funds on the undertaking or prior to the issuance of any license, as the case may be, take into account the effect of the undertaking on any district, site, building, structure, or object that is included in or eligible for inclusion in the National Register.

Section 112(*a*)(1)(*A*): Each Federal agency that is responsible for the protection of historic resources, including archaeological resources pursuant to this Act or any other law shall ensure all actions taken by employees or contractors of such agency shall meet professional standards under regulations developed by the Secretary in consultation with the Council, other affected agencies, and the appropriate professional societies of the disciplines involved, specifically archaeology, architecture, conservation, history, landscape architecture, and planning. standards are found in Appendix I; a suggested Contractor Report Review Form is Appendix J; and a glossary of terms can be found in Appendix K.



Walking Box Ranch, Southern Nevada District. Listed on the National Register of Historic Places.

2. Roles and Responsibilities

2.1 BLM

Cultural Resources Specialist (CRS):

The BLM CRS is responsible for advising managers on implementing these Guidelines to ensure that all parties to a land use application comply with them. The CRS advises managers on the intensity and extent of inventory required for the proposed action (through a Cultural Inventory Needs Assessment); reviews and recommends Project Authorization stipulations to conduct field work; reviews the products of the inventory and any treatment plan generated for the undertaking; and recommends approval or revision of reports, site records, and treatment plans.

The CRS is also responsible for advising managers on consulting with the SHPO to ensure compliance with the Protocol. Consultation may be required at any stage in the land use approval process depending on the extent of deviations from these Guidelines, the significance of the resources affected, and the nature of potential effects.

The CRS consults with BLM managers to define the Area of Potential Effect (APE), based on knowledge of the field office resources, data from tribes, and use of other documents including the Protocol, the BLM Manual Series 8100, and NEPA Handbook H-1790-1. The APE defines the area in which historic properties must be identified, so that effects to any identified properties can be assessed. A cultural resources APE may be defined as a larger area than the proponent's project area in order to protect cultural resources, and may include analysis of direct, indirect, and cumulative effects (see, for example, NEPA Handbook H-1790-1, pp. 56-58). The standard for the identification of archaeological resources is a Class III inventory of the direct effects APE. Deviations from Class III may be approved by the BLM in consultation with SHPO.

The BLM CRS is also responsible for monitoring the quality of work performed by contract archaeologists, maintaining BLM standards of performance as set forth in these Guidelines, and reporting results of this monitoring to BLM managers, the NSO, archaeological permittees, and others as appropriate.

Managers:

The BLM Manager is responsible for overall direction of the cultural resources program at the District or Field Office level. He or she is also responsible for making submissions to the SHPO and the ACHP as needed for compliance with the Protocol and the Section 106 process.

The BLM Manager is responsible for government to government consultation with tribal entities. BLM managers are also responsible for making decisions, within his or her delegated authority, concerning cultural resources inventory, evaluation, and treatment, for determining effects and treatments, and for ensuring that the potential effects of all actions on cultural resources are adequately considered prior to authorizing actions.

Nevada State Office Deputy Preservation Officer:

The BLM Nevada Cultural Resources Lead, also known as the Deputy Preservation Officer, is located in the NSO in Reno. The Cultural Resources Lead issues permits, assists in settling

2. Roles and Responsibilities

disputes, strives for consistency in cultural resources management practices among BLM offices, and helps ensure the implementation of policy generated from the Washington Office, as well as the NSO through the BLM Nevada State Director.

District or Field Office:

Project Authorizations, signed by a BLM Manager, are issued at the District or Field Office level. Project Authorizations are required prior to a permittee beginning inventory. A permit issued by the NSO is required prior to a consultant submitting a Project Authorization to a BLM Office.

2.2 Land Use Applicant

The land use applicant (proponent), with certain exceptions, pays for cultural resource inventories and all related costs for actions on BLM lands that may include surface disturbing activities or transfer of title from Federal ownership. For actions involving both BLM and non-BLM lands, inventories of the non-BLM lands may also be required. When the BLM is responsible for inventory, such as mining Notices of Intent, proponents can voluntarily fund cultural resource inventories.

The proponent is responsible for obtaining permission to conduct cultural resource inventories on non-BLM lands affected by the proposed action, including private property or any other Federal lands that may be part of the land use application.

The proponent is responsible for providing accurate 1:24,000 scale USGS maps (and, if required by a BLM District, GIS shapefiles) of the proposed project area to the BLM CRS. The proponent may be required to clearly mark the APE on the ground by staking, flagging or some other visible means in advance of cultural resource inventories as insurance against GIS inaccuracies. If visible marking prior to inventory is not done, and doubts subsequently arise about the location of the inventoried ground, re-inventory may be required before the project can proceed. For linear projects, flags must be clearly visible from one point to the next from either direction.

The proponent is also responsible for complying with all stipulations in any BLM approved treatment plan relating to the proposed action, and with certain exceptions is responsible for funding and implementing the treatment plan.



Las Vegas & Tonopah Railroad Depot, Rhyolite; Tonopah Field Office

2. Roles and Responsibilities

2.3 Permittees:

Permittees are responsible for obtaining a BLM Cultural Resource Use Permit (CRUP) from the NSO prior to initiating field work. Each level of archaeological work required by the proposed action (e.g., surface inventory, limited testing and collecting, data recovery and removal of artifacts) requires a specific permit. Appendix B contains further details and instructions about each type of permit issued by the NSO.

2.4 Archaeologists:

All archaeologists who work on BLM-administered lands in Nevada are responsible for conducting inventories in compliance with these Guidelines.

Archaeologists are responsible for each of the following:

- Creation of a complete and up-to-date prehistoric and historic overview
- Identifying and documenting archaeological resources
- Reporting on these findings as outlined in these Guidelines
- Obtaining Smithsonian site numbers from SHPO
- Evaluating properties for eligibility on the National Register of Historic Places (NRHP) within an appropriate Historic Context
- Estimating the potential effects of the action on historic properties
- Evaluating the feasibility of avoidance to protect and preserve cultural resources, including historic properties, within the APE
- Recommending additional work steps, e.g., testing, data recovery requirements etc.



Pony Express monument, Ely District

3.1 Land Use Application

The proponent is responsible for submitting a land use application package that contains all necessary information to facilitate the Section 106 compliance process and Native American consultation. Unless otherwise approved by BLM, archaeological inventory is not initiated prior to BLM's acceptance of a complete application. Information should include, but is not limited to:

- Project area shown on location maps (at a minimum BLM Land Status 1:100,000 scale and USGS topographic 1:24,000, unless otherwise agreed upon by BLM), provided in hard copy and as pdf
- GIS shapefile of project area, unless BLM agrees that a shapefile from the proponent is unnecessary (Appendix C contains GIS requirements)
- Complete description of the undertaking
- Anticipated duration of project

The BLM will determine an APE based on information in the application. For archaeological resources, the minimal APE will be those areas where ground disturbance may be reasonably anticipated by BLM based on the kinds of activities proposed in the application. The overall APE may be larger depending on the kinds of cultural resources that may be subject to effects from the proposed activities, such as potential visual or audible resource effects to setting along a National Historic Trail.

3.2 Native American Consultation

In general, BLM Nevada's consultation process follows BLM Handbook H-8120-1, and any other guidance issued by the Washington Office or NSO. Upon receipt of the land use application the BLM will introduce the project into the Native American consultation process. The BLM manager will initiate the government to government communication, as necessary, following applicable laws, regulations, executive orders, and policies summarized in Appendix A. The BLM remains responsible for conducting tribal consultation, and usually does not assign or delegate consultation to other federal agencies unless specified under a Programmatic Agree-

ment. Ethnographers may be authorized to assist in data collection that has relevance to the consultation process. To comply with BLM's 8150 Manual, ethnographers should be approved by BLM prior to the initiation of field studies.

The Native American consultation process is tailored to meet the nature of the project and the tribes and BLM offices involved. Tribal participation in the section 106 process, including the use of tribal monitors, is designed to identify properties of cultural or religious significance, as well as to offer solutions to eliminate or reduce potential adverse effects,



Old Spanish Trail marker, Mormon Mesa-Virgin Hill, Southern Nevada District

consistent with practices and policies in BLM Manuals 8120 and H-8120-1.

3.3 Cultural Resource Inventory Needs Assessment

The Cultural Resource Inventory Needs Assessment (CRINA) evaluates the need and extent of cultural resource inventory required for a proposed project. The CRINA may provide an initial estimation of the kinds and density of cultural resources within the APE; Native American consultation requirements; and the extent of public involvement in the section 106 process. Changes to a project may necessitate reanalysis using a CRINA and may result in additional time.

Based on the project description and the APE defined by the BLM District, the CRS will recommend to management the appropriate resource specialists needed and the appropriate level of archaeological inventory (no inventory, Class I, reconnaissance, Class II, or Class III; see glossary for definitions) and provide justification for this recommendation. Additional cultural resource specialists may include architectural historians, historians, and ethnographers.

The CRS oversees the completion of the CRINA, after which it is given to the District or Field Office Manager (BLM Manager) for concurrence and signature. The document is then sent to the SHPO for notification. The SHPO may concur, request to consult, request additional time to review, or allow for a default "no response" within time frames established in the Protocol.

3.4 Project Authorization

The Project Authorization request may be submitted by the permittee once the CRINA has been signed by the BLM Manager. The request should be submitted at least two weeks prior to conducting field work. Fieldwork may not commence until the Project Authorization is signed by the appropriate BLM Manager. It is important to note that the terms of the Project Authorization cannot be violated without risking revocation of the CRUP. In addition to the Project Authorization request form (Appendix D), the following data must be included if the request is to be granted:

- A description of the anticipated work schedule (e.g., fieldwork dates)
- Description of proposed project and fieldwork to be completed, including acreage
- Identification of key personnel (i.e., Principal Investigator, Crew Chief(s))
- 1:24,000 maps of areas to be inventoried, including land status

Email provides the most expedient method of submitting and processing the Project Authorization.



Recording historic mining cabin, ca. 1860-1900, Carson City District

Changes to key personnel and/or significant changes to the anticipated work schedule must be approved by the BLM or the Project Authorization will be considered invalid. Conducting field work without a valid Project Authorization may be considered grounds for revocation of the CRUP.

BLM may require additional stipulations regarding the information sources to be used, acceptable field work conditions, off-road travel limitations, fire restrictions, etc.; these stipulations will be documented on the approved Project Authorization.

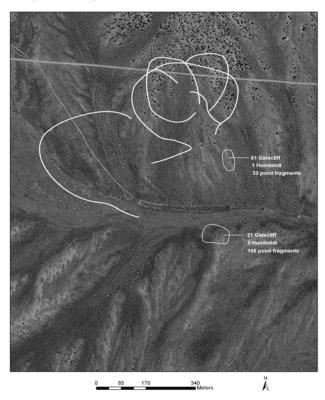
BLM may require an archival research report to be submitted prior to authorization of fieldwork in order to ensure that personnel on large or complex projects may be adequately briefed about inventory expectations and the types of resources likely to be encountered during inventory.

3.5 Prehistoric and Historic Overview

The purpose of the prehistoric and historic overview (literature review and background research; see also page 15) is to create a series of expectations regarding the nature of the archaeological resources likely to be encountered in order to determine the archaeological inventory effort required. At a minimum, the prehistoric and historic overview will seek relevant data within a one mile radius of the exterior boundary of the proposed APE, or as stipulated by the BLM, and will compile information from the following sources:

- Nevada Cultural Resources Inventory System (NVCRIS) database
- District or Field-level cultural resources database and files
- General Land Office (GLO) maps (all available editions)
- Master Title Plat (MTP) records
- USGS Historical Quadrangle Georeferenced maps, if available
- Pertinent articles, books, theses, dissertations, websites or other publically available research that are either relevant to the proposed project area or relevant to known resources within the project area

The BLM may stipulate that additional sources be consulted, depending on the nature of the project and the APE. The BLM may also stipulate that the search radius be extended depending upon the results of the literature review, background research, and government-togovernment consultation (e.g., identification and significance of a telegraph line may require more than a one mile radius).



Complex of antelope traps and ancient kill spots, Elko District

The results of all source inquiries shall be incorporated into the final report regardless of whether those inquiries resulted in useable data (e.g., if a search of the GLO maps shows no potential for archaeological resources then it should be stated which maps were consulted but contained no relevant information). Unless otherwise stipulated in the CRINA or the Project Authorization *all* archaeological resources or potential archaeological resources are to be considered in the prehistoric and historic overview, and an effort will be made to locate all such identified or possible resources within the APE during the archaeological inventory.

3.6 Archaeological Inventory—General

There are basic logistical and environmental conditions under which archaeological field work should be performed.

Logistical Needs Common to all Archaeological Inventories

• Notify the BLM that fieldwork is commencing. This step is critical to ensuring the safety of the crew (especially during fire season) and is required to show compliance with the Project Authorization.

Environmental Requirements Common to all Inventories

- Sufficient ground visibility. No more than 25% of the APE can be obscured by conditions such as snow cover. If thick vegetation is adversely affecting ground visibility, then the field archaeologist should immediately consult with the BLM regarding how to proceed.
- Adverse weather conditions. Site conditions may be such that trampling, increased erosion, or other adverse effects may arise from inventory and/or site recordation. This may arise, for example, shortly after rains have saturated the ground surface. Professional judgment should be used to ensure that the inventory does not damage or threaten the preservation of cultural resources. The BLM may contact field crews and advise them to cease inventory if it is believed that trampling, vehicle tracks, etc. may damage cultural resources due to saturated ground or other adverse conditions.



Remains of historic ranching wagon, Winnemucca District

3.7 Class III Inventory

Class III inventory is the standard to locate and record archaeological resources having exposed indications in the APE. To be considered a Class III Inventory, the inventory must:

- Thoroughly cover the area of potential ground disturbance on foot, with a series of close interval parallel pedestrian transects not to exceed 30 meters in separation. As appropriate and approved by the BLM Manager based on recommendations from the CRS, narrower separations may be required to identify particular kinds of expected or known archaeological resources in an area.
- The surface of the APE must be available for adequate visual inspection (i.e., snow cover or other surface obscuring materials do not exceed 25% of open ground).
- Be preceded by a prehistoric and historic overview that is acceptable to BLM.
- Previously recorded properties will be treated as follows:
- \Rightarrow If the site was recorded less than 10 years ago, or if the site was recorded more than 10 years ago but is considered adequate by the BLM CRS (in the latter case SHPO will be notified in advance of the survey), then no site updates are required. However, the site needs to be reported in the site summary and eligibility recommendations sections of the report, and be included on all appropriate maps.
- \Rightarrow If a site revisit indicates there is no change in the character of a site, then a brief narrative stating this fact will be presented in the report; the report will also state whether the site has had additional site form updates previous to the most recent record; the most recent site form will be included with the site records attached to the report.
- \Rightarrow If a site revisit indicates that the character of a site has changed (e.g., ground disturbance, presence of previously unrecorded artifact types and features, site boundary changes, etc.), then a new site form will be prepared. The report will also reflect this updated information.
- \Rightarrow If a site that is being revisited has never had an IMACS form completed, then a full recording of the site on a Nevada IMACS form is required.
- \Rightarrow If a previously recorded site cannot be relocated, then the IMACS form will be updated to reflect this new information and attached to the report.
- Attempt to define a finite site boundary. Boundaries must be established for sites contained within the APE. In some cases, sites may extend for hundreds of meters outside of the APE. In these cases, the contractor is to contact the BLM immediately. The extent of inventory outside the APE and the extent to which sites are to be recorded outside of the APE will be determined by the BLM, or as defined in the Protocol, or as defined in specific


documents such as Programmatic Agreements (PAs) or Memorandum of Agreements (MOAs). By documenting site boundaries beyond an APE, options for avoidance outside of a proposed APE may be better evaluated.

- An APE is defined early in the identification process, but the APE may be modified by BLM; for examples, when resources can be avoided under terms of the Protocol, if threatened or endangered species are discovered during fieldwork, or if the proposed action changes. Documentation for the undertaking will contain maps of both the original APE and the redefined APE, along with the basis for the redefinition. Documentation will also include site records and maps for all resources located in the initial inventory and subsequently excluded from the APE through redesign (including deletion) as well as all resources within the redefined APE.
- Provide complete and accurate site records for all new cultural resources recorded.
- Produce a report acceptable to the BLM.

Deviations from Class III standards (e.g., Class II sample survey) may be approved, on a caseby-case basis, by the BLM Office having jurisdiction in consultation with SHPO. Approval must be obtained prior to initiating field work through the CRINA process. A detailed justification for adopting alternative field methods, and an inventory plan, must be provided to the BLM Office when requesting deviations from the Class III standard and be included in the draft and

final inventory report. The proponents failure to allow sufficient lead time for a Class III inventory will not be considered adequate justification for completing less than the Class III standard.

> Tybo kiln, Battle Mountain District



3.8 Site Recording Form

The Nevada Intermountain Antiquities Computer System (IMACS) Form is used to document most archaeological sites (Appendix E; see *Architectural Resources*, below, for procedures for recording historic structures). Minimum data to be included in site documentation includes:

- Location
- Function (where possible)
- Cultural Affiliation (where possible)
- Chronology (where possible)
- Site dimensions (historic sites/features in standard measurements (feet, inches etc.); prehistoric resources in metric (meters, centimeters etc.)
- Description of artifacts, features, artifact concentrations, and internal spatial patterning
- Environmental setting
- Depth potential and how it was estimated
- Site condition (integrity)
- BLM and Smithsonian site numbers assigned to each site

Appendix E contains the Nevada IMACS Form, instructions for filling out the form, and a more detailed description of minimum data requirements. Digital data standards, mapping standards, and illustration standards to be used during data collection are detailed in Appendices F, G, and H, respectively.

Linear Features:

There are specific data requirements that apply to historic linear features, as outlined in the Protocol. Historic linear features often possess varying states of preservation, and their recordation can be problematical because they often extend well outside of an APE. As a result, and unless previously agreed to by the BLM in consultation with SHPO, the recording of historic linear features shall extend 100 meters beyond the APE boundaries. The site form for a historic linear feature will include:

- Location and Boundaries
- Description, including dimensions of the feature and any identified associated features, each of which shall be recorded and described
- Setting, or the degree of alteration of the surrounding landscape past the period of use of the feature

Historic linear features as a whole may be eligible for the NRHP, but they often possess various levels of integrity along their route. As a result, individual segments within the APE should be recorded and evaluated as to whether they retain sufficient integrity to convey significance (i.e., are eligible to the NRHP) or have lost integrity and no longer convey significance (i.e., are ineligible to the NRHP) to the overall eligibility of the feature.

Architectural Features:

The recording of architectural resources must be completed by personnel who have the qualifications listed below, as set forth in the Protocol. However, minimal recordation of architectural resources may be completed by Crew Chiefs or Principal Investigators permitted for historic period resources, and included in the report, pending more complete recordation by qualified

architectural historians. Additional guidelines for conducting architectural inventories can be obtained by contacting the SHPO's office and consulting the SHPO's website.

The standards for an architectural historian and subsequent reporting requirements are:

Personnel Qualifications

graduate degree in American history, architectural history, historic preservation, or related field

expertise in historic site surveying

working knowledge of architectural styles related to the resources encountered

• Reporting Requirements

documentation shall use the SHPO's Historic Resources Inventory Form (HRIF); contact SHPO for the latest version of the HRIF

a separate, stand-alone report documenting the architectural resources shall accompany the standard report



Bonneville Estates Rockshelter, Elko District



Prince Mine to Pioche shortline railroad, Caliente Field Office

3.9 Preliminary Report

In most cases, a letter (or summary) report is required by contractors five working days after completion of field work. This report may be submitted via email, mail, or hand delivery depending on the requirements of the BLM Office. At the discretion of the BLM CRS or manager, the letter report requirement may be waived if indicated as such on the Project Authorization.

The letter report will include the following:

- A draft site location map (including temporary site numbers, site boundaries, and isolated artifacts) for the entire project
- A draft map showing inventoried areas and direct effects APE for the entire project
- A table including all sites and isolates, including: site type (e.g. historic, prehistoric, multicomponent) and preliminary NRHP eligibility recommendations (if newly recorded) or established eligibility determinations (if previously recorded); the latter includes previously recorded sites that could be relocated
- Shapefiles for all inventory areas and cultural resources documented showing extent and boundaries of each
- Preliminary assessment of potential effects

3.10 Inventory Results—Negative & Isolate Reports

Inventories that result in negative findings or the discovery of isolated artifacts only shall be reported using the Cultural Resource Negative Report or Cultural Resource Isolate Report, respectively (Appendix E). GPS, mapping, and illustration standards detailed in appendices F-H apply.



Agave roasting pit, Southern Nevada District

3.11 Inventory Results - Site Report Format

Details of the format for reporting inventory that results in site recordation is contained below. Each inventory report will include the following sections:

- 1. Administrative Summary 2. Project Description
- 3. Prehistoric and Historic Overview
- 4. Historic Context
- 5. Environmental Background
- 6. Expectations
- 7. Field Methods
- 8. Results of the Inventory
- 9. Eligibility Recommendations
- 10. Management Recommendations
- 11. Conclusions
- 12. Bibliography
- 13. Appendices

1. The Administrative Summary provides a brief overview of the project as a whole. The summary should describe the undertaking, total acreage surveyed (including a breakdown of public and private land surveyed), summarize the number of sites documented and the number of sites recommended as eligible and ineligible, summarize the nature of historic properties within the project area, and provide recommendations for the preservation of cultural resources within the APE.

2. The *Project Description* provides a full description of the undertaking including proponent, description of the undertaking (including project dimension, duration, land status, legal description, county, and dates of fieldwork), identification of the APE, and level of inventory completed.

3. The Prehistoric and Historic Overview (i.e. literature search) consists of an archival review of pertinent data sources (e.g., BLM reports, published articles and books, ethnographic literature) appropriate to the project area. Based on these data, an overview of the preHistoric Contexts contain three basic elements:

Research Themes are broad topics addressed through scientific analysis of data recoverable through pedestrian inventory and through more detailed future scientific investigations. Research Themes can encompass prehistoric or historic demography, culture contact, chronology, subsistence, early 20th century mining, large-game hunting strategies, etc.

Research Questions are specific, scientifically relevant questions that address the research themes. For example, under a Subsistence Theme, relevant research questions could include: (1) do changes in subsistence patterns through time suggest that foragers in the region broadened or restricted their diet in relation to changing climatic patterns?; (2) when do we see initial evidence for communal largegame hunting? etc.

Data Requirements are characteristics sites must possess in order to address and answer specific research questions. For example, for the first research question above, sites should contain evidence such as fire-affected rock in a depositional microenvironment that may preserve faunal remains or macrobotanical remains that may be recoverable through further research efforts.

historic, historic, and ethnographic knowledge of the region scaled to the size and scope of the project is presented.

4. The *Historic Context* serves as the basis for making eligibility determinations. The historic context addresses significant research questions relevant to the sites recorded in the APE (see Appendix I). A historic context will be developed for the site types encountered within the APE (e.g., historic mining, historic roads, railroad grade, prehistoric campsites etc.). The scope of the Historic Contexts will be scaled to the size and complexity of the project and the resources encountered. Each site's potential to answer specific research questions will be considered in determining site eligibility, and must be documented in the site evaluations.

5. The *Environmental Background* provides the parameters of the landscape that limit or allow cultural use (such as geology, past and present vegetation and hydrology patterns, landscape islands, past cultural modifications, etc.). This information may be obtained through field observations, GIS data layers, and other research sources.

6. The *Expectations* section briefly describes the type and density of artifacts, sites, and features anticipated to be encountered during the survey based on the information gathered during the Overview research, discussions with BLM archaeologists, and the archaeologists own working knowledge of the region.

7. The *Field Methods* describe the inventory methodology used (e.g., Class II, Class III) to collect data and record sites.

8. The *Results of the Inventory* provides the body of the archaeological data findings from the fieldwork. Each cultural resource will be described, with tables used to summarize large quantities of sites or other cultural data. Detail of the data should be in the site form attached to the report, but enough information should be provided in the report to support the eligibility recommendations.

9. The *Eligibility Recommendations* provide recommendations and justifications for the eligibility of all cultural resources identified in inventory records or located during the inventory. All archaeological sites are to be assessed for significance in the draft and final inventory reports with reference to the developed Historic Contexts. Significance is determined by applying the criteria for inclusion in the National Register of Historic Places (36 CFR 60.4). Sites may be significant at a local, regional, or national level, and this should be discussed as appropriate.

As defined in regulations (36 CFR 60.4) a property is eligible for the National Register if it:

1. is at least 50 years old;

2. retains integrity of location, design, setting, materials, workmanship, feeling, and association; and

3. has one or all of the following characteristics:

a. association with events that have made a significant contribution to the broad patterns of our history; or

b. association with the lives of persons significant in our past; or

c. embodies the distinctive characteristics of a type, period, or method of construction, or represents the work of a master, or possess high artistic values, or represents a significant, distinguishable entity whose components may lack individual distinction; or

d. has yielded, or may be likely to yield, information important to prehistory or history.

The Section 106 process requires the BLM to determine if properties are eligible for the NRHP. In limited cases (e.g., further site testing is warranted), the label "unevaluated" for inclusion in the NRHP may be used. All determinations (eligible or ineligible, **and in rare cases**, unevaluated) are subject to Section 106 consultation requirements found in the Protocol, or in 36 CFR 800, as appropriate. Permittees should attempt to complete NRHP recommendations based on surface-only archaeological inventory information whenever possible.

10. The *Management Recommendations* evaluate effects to NRHP listed, eligible, and unevaluated sites, making suggestions for avoiding, minimizing, or reducing any potential adverse effects. These could include, but are not limited to, avoidance measures, fencing, project redesign, monitoring, and mitigation (data recovery) if avoidance is not possible. Monitoring recommenda-

Effect Determination

Effect means an alteration to the characteristics of a historic property qualifying it for inclusion in or eligibility for the NRHP.

The permittee will recommend to BLM what effect the proposed action would have on each property located during the inventory. The permittee shall make this assessment for each site in the APE regardless of recommended eligibility for the NRHP as the BLM may make final determinations of eligibility that differ from those of the permittee.

Findings of effect follow 36CFR800.4 and 800.5, while definition of effects follows 36CFR800.16.

tions could include pre- and post- project construction, including long-term agreements that BLM develops under a specific MOA or PA.

Findings of Effect:

Based on the permittee's recommendations of NRHP eligibility, the report should state that there are **no historic properties affected** if either (a) there are no recommended historic properties or (b) the permittee recommends there are historic properties present but that the undertaking will have no effect on them. If the permittee is recommending that historic properties are present but that they will not be affected, the basis for that determination will be presented.

An **adverse effect** is found when it may alter, directly or indirectly, any of the characteristics of a historic property that qualify the property for inclusion in the NRHP in a manner that diminishes the integrity of the property's location, design, setting, materials, workmanship, feeling, or association. A summary of some adverse effects to historic properties includes, but is not limited to: physical destruction or damage; removal of the property from its historic location; change of the character of the property's use or of physical features within the property's setting that contribute to its historic significance; introduction of visual, atmospheric or audible elements that diminish the integrity of the property's significant historic features; neglect of a property which causes its deterioration, except where such neglect and deterioration are recognized qualities of a property of religious and cultural significance to an Indian tribe; transfer, lease, or sale of property out of Federal ownership or control without adequate and legally enforceable restrictions or conditions to ensure long-term preservation of the property's historic significance.

For an archaeological resource identified as a historic property, important information is typically preserved in a combination of factors involving location, materials and worksmanship, but especially association, which provides horizontal and vertical context to artifacts and features that is used in interpreting the past. Direct effects to archaeological resources as historic properties are expected to diminish this association and thereby qualify as adverse effects.

A finding of **no adverse effect** generally pertains when the criteria of adverse effects are not met. Archaeological data recovery as a means to mitigate anticipated damage or destruction of a historic property through excavation or collection does not qualify for a finding of no adverse effect. A no adverse effect finding generally involves means for preservation, rehabilitation, restoration and/or reconstruction, as those are defined in 36 CFR 68.2 and accompanying guidance, and usually pertains to buildings and structures identified as historic properties.

11. The *Summary/Discussion/Conclusions* summarize the survey, results of inventory, numbers of eligible and ineligible sites recorded, eligibility recommendations, and management recommendations.

12. The *Bibliography* shall reference all citations in the text, including printed manuscripts, websites, and other results from archival research. Style follows *American Antiquity*.

13. The *Appendices* shall include complete site records, isolate location information (isolate table and maps), and a complete photo log of all photos digitally submitted. Minimum data to include in the photo log can be found in Appendix H. Other appendices may include additional supporting maps, and archival documents in support of an Historic Context.

3.12 Draft Report

The draft report is to be written as though it is the final report, including all maps, tables, figures, works cited, and site records. **BLM expects that the need for revisions to the draft report is minimal.** A need for major revisions or an inordinate number of editorial mistakes to the draft report will be seen as unacceptable, and may jeopardize a permit, as well as result in the report being "unreviewable" until it is written to meet the standards outlined herein.

The Draft Report Package will include the following:

- Full report (submit a minimum one hard copy and one digital copy that is compatible with Microsoft and/or Adobe software, unless prior arrangements have been made with a BLM Office regarding submission standards)
- Site forms (including BLM site numbers and Smithsonian Trinomial site numbers (the latter issued by SHPO), and any associated field/temporary numbers; submit a minimum one hard copy and one digital copy that is compatible with Microsoft and/or Adobe software, unless prior arrangements have been made with a District Office regarding submission standards)
- List of isolates, including isolate numbers issued by the BLM District Office
- GIS shapefiles of all inventoried areas, site boundaries (polyline and polygon shapefiles) and isolates (point shapefiles)

• All project photos on archival quality disk in TIFF file formats (see also Appendix H). Printed photos must be included in reports and site forms; do not simply reference the disk containing the electronic copies of photos.

Unless otherwise approved by the BLM or stated in policy guidance (e.g., Geothermal IM), the draft report will be submitted no more than 60 days after the completion of fieldwork. The BLM will have a minimum of 30 calendar days in which to review reports and inform the permittee if the BLM accepts the report as is, accepts it with editorial modifications, rejects the report pending substantive changes, or that the BLM needs further review time (see Appendix J for a suggested contractor report review form). Corrections must be returned to the BLM with-in 30 days of receipt of BLM comments, unless prior arrangements have been made with a BLM District office.

3.13 Final Report

All reports must be submitted to the BLM in at least one bound hardcopy, one unbound hardcopy, and two digital copies (see Appendix H). In some cases more copies may be required, depending on the BLM administrative unit involved, the nature of the land use action, the significance of the findings, and tribal data sharing agreements. The proponent or non-BLM archaeologist is to consult with the District or Field Office to determine the number of additional copies needed. The permittee is responsible to provide the BLM with the necessary numbers of copies needed for the purposes of consultation, record keeping, data sharing, etc.



The BLM is responsible for providing the SHPO with the results of the inventory for Section 106 purposes.

The permittee must obtain the permission of the BLM before submitting copies of the report to the proponent. If granted, the proponent must obtain permission from the BLM prior to distributing copies of the report to any other individual, or-ganization, group, or agency. The products of the cultural resource inventory are the property of the BLM. BLM may use current data sharing agreements to distribute copies of the report to others (e.g., tribes, state and local governments, proponents, etc.).

Fort Sage Drift Fence, evidence of prehistoric large game hunting, Carson City District

3.14 What Are A Contractor's Responsibilities If An Inventory Is Started But The Land Use Applicant Ceases Payment Prior To BLM Accepting A Final Report?

In some cases, the BLM is informed by a permittee that a land use applicant will no longer provide the funds necessary to complete reporting tasks following completion of Class III inventory on BLM-managed lands. In these circumstances, a report that details the results of the inventory is to be prepared by the permittee, to be submitted to BLM within 30 days following fieldwork. This report shall be considered a letter report, and it will contain copies (including digital copies, as appropriate) of all records, including notes, photographs, site records etc. completed up to that point in which the permittee's services were terminated by the land use applicant. Included with these materials shall be a map of the surveyed area, the mapped locations of sites and at least one UTM point for each site recorded with corresponding field site numbers, as well as a brief summary of each site. No recommendations of eligibility for the NRHP are required, but they may be offered. This letter report would not result in a Section 106-compliant report.

BLM may incorporate the information into their District report records, but the letter report would not be sent to SHPO, nor incorporated into the Statewide Inventory. Further, permittees may not deliver or share any results of the inventory with any other party except BLM, as these constitute confidential federal records managed under authority of the BLM; the BLM will determine any further distribution. Permittees will not submit a copy of the letter report, maps, etc. to any land use applicant, nor will they share the results with another cultural resources contractor without prior BLM authorization. If released by BLM, a second contractor may use the letter report to aid in development of a future completed report for a project, but that contractor would need to decide to either incorporate the data "as is" and take responsibility for its accuracy and contents, or repeat the survey and recordation using the letter report as a guide. Any shortcomings found as a result of use of the original letter report data will be the responsibility of the new contractor to rectify, including a repeat of Class III inventory if determined necessary by BLM.

A land use applicant who terminates the services of a permittee may substantially increase the amount of time and cost required to produce a Section-106 compliant report, and therefore would substantially increase the amount of time before any Notices-to-Proceed could be issued for a project.

Section of the California Emigrant Trail, Elko District



Appendix A

Law and Policy

Federal laws and policy directives applicable to cultural resources management include the following:

Antiquities Act of 1906 (P.L. 59-209; 34 Stat. 225; 16 U.S.C. 432, 433) provides for the protection of cultural resources on federal lands through criminal sanctions against excavation, injury, or destruction of cultural resources without permission. It provides for permits to authorize scholarly use, and the designation of national monuments. Implemented at 43 CFR Part 3.

Historic Sites Act of 1935 (P.L. 74-292; Stat. 666; 16 U.S.C. 461) declares national policy to identify and preserve "historic sites, buildings, objects and antiquities" of national significance, authorizes the National Historic Landmark (NHL) program and provided a foundation for the later creation of the National Register of Historic Places (NRHP). Implementation of the NHL program is at 36 CFR Part 65.

National Historic Preservation Act of 1966 (P.L. 89-665; 80 Stat. 915; 16 U.S.C. 470, as amended), or NHPA, requires Federal agencies to take into account the effect of their actions on cultural resources and afford the Council an opportunity to comment on actions prior to them being authorized (implemented through regulations of the Council at 36 CFR Part 800). Also extends the policy in the Historic Sites Act to include properties of State and local significance and to non-Federal properties; establishes the NRHP and how to list properties on the NRHP (implemented at 36 CFR Part 60 and Part 63); and federal agency responsibilities of inventory, nomination, protection, and preservation at Section 110 and Section 112(a).

National Environmental Policy Act of 1969 (P.L. 91-190; 83 Stat. 852; 42 U.S.C. 4321), or NEPA, directs Federal agencies to consider cultural resources in fostering environmental quality and preservation. Implemented by regulations found at 40 CFR 1500-1508.

Executive Order 11593, May 31, 1971 directs Federal agencies to locate and inventory all cultural resources under their jurisdiction and to ensure that actions do not inadvertently affect significant cultural resources. Also direct agencies to consider effects of an action on non -Federal lands.

Archeological and Historic Preservation Act (P.L. 94-291; 16 U.S.C.469) directs Federal Agencies to undertake recovery, protection, and preservation measures to preserve data that would be lost as a result of authorizing an action. Both this act and NHPA led to government-wide regulations for the curation and care of Federal archeological collections and associated records (implemented at 36 CFR Part 79).

<u>Appendix A</u>

Federal Land Policy & Management Act of 1976 (P.L. 94-579; 90 Stat. 2743; 43 U.S.C. 1701), or FLPMA, is the "organic" law governing the BLM. It directs the BLM to establish a clear policy of long-term retention and professional management of the lands including scientific, historical, and archaeological resources within the framework of mul-

tiple-use management. FLPMA and BLM Resource Management Plans are a primary basis for the BLM managing cultural resources on public lands.

American Indian Religious Freedom Act of 1978 (P.L. 95-341; 92 Stat. 469; 42 U.S.C. 1996), or AIRFA, requires Federal agencies to, prior to actions being authorized, take into account the effect of the undertaking on Native American traditional beliefs, practices, and access to sacred sites and natural resources.

Archaeological Resources Protection Act of 1979 (P.L. 96-95; 93 Stat. 721; 16 U.S.C. 470aa et seq.; as amend-

ed), or ARPA, establishes definitions, permit requirements, and provides civil and felony-level criminal penalties for the unauthorized excavation, removal, damage, alteration, defacement, or an attempt to excavate, remove, damage, alter, or deface any archaeological resource of more than 100 years old on public or tribal lands. This act overlaps with and partially supersedes the Antiquities Act. It is implemented by uniform regulations and departmental regulations, both at 43 CFR Part 7and 36 CFR Part 296).

The Policy Manual Series includes:

8100 – The Foundations for Managing Cultural Resources

8110 – Identifying and Evaluating Cultural Resources

8120 – Tribal Consultation under Cultural Resource Authorities

H-8120-1 – Handbook on Tribal Consultation

8130 – Planning For Uses of Cultural Resources

8140 - Protection Cultural Resources

8150 – Permitting Uses of Cultural Resources

8160 – Preserving Museum Collections (Reserved)

8170 – Interpreting Cultural Resources for the Public

Native American Graves Protection and Repatriation Act of 1990 (P.L. 101 -601; 104 Stat. 3048; 25 U.S.C. 3001; as amended), or NAGPRA, establishes rights of Indian tribes and Native Hawaiian organizations to claim ownership of certain items including human remains, funerary objects, sacred objects, and objects of cultural patrimony on Federal lands and in federally-funded museums. Implemented by regulations found at 43 CFR 10.

Executive Order 13007, May 24, 1996: directs Federal agencies to accommodate access to and ceremonial use of Indian sacred sites by practitioners, and to protect the physical integrity of such sites. It also directs agencies to maintain the confidentiality of sacred sites.

Appendix A

Executive Order 13287, March 5, 2003 orders Federal agencies to lead protection, enhancement, and contemporary use of historic properties under Federal ownership. It establishes more accountability for agencies with regard to inventories and stewardship.

The 1997 National Programmatic Agreement among the BLM, the National Conference of SHPOs, and the Council, or nPA, gives the BLM considerable autonomy in the implementation of its responsibilities under the NHPA, especially those regarding compliance with Section 106. The nPA effectively supplants, with some exceptions, the applicability of the Council government-wide regulations (36 CFR Part 800), and replaces them with the BLM Manual Series and a state-specific Protocol Agreement.

The 2009 State Protocol Agreement between the Bureau of Land Management, Nevada and the Nevada State Historic Preservation Office for Implementing the National Historic Preservation Act Protocol (as amended), or Protocol, sets out the terms and conditions, goals and objectives, under which BLM would operate the cultural resources program in the State of Nevada. This Protocol also defines the circumstances when and how BLM would consult the SHPO, and/or the Council over specific activities.

BLM Policy Manual Series 8100-8170, or "8100 Manual", provides BLM managers and staff with a general summary guidance for managing cultural resources in a uniform BLM process.



Before restoration

After restoration

Restoration of the Griswold Cabins, Ely District

Cultural Resource Use Permits (CRUP)

All persons conducting archaeological field work on BLM lands in Nevada are required to hold a valid CRUP prior to beginning field work. Permits issued by BLM Nevada pertain only to lands administered by BLM Nevada; lands administered by other BLM state offices (e.g., northwestern Nevada is administered by BLM California through the Surprise and Alturas field offices) or other federal agencies require permits from those entities. Actions involving private or State lands may require a Nevada Antiquities Permit issued by the Nevada State Museum for archaeological work on non-BLM lands. A copy of a current and valid curation agreement with a facility with standards for long-term curatorial services and meeting requirements of Code of Federal Regulations Part 79, Curation of Federally-owned and Administered Archaeological Collections is also required prior to the issuance of a CRUP. The BLM may designate a specific repository for curation and may require a permittee to obtain a curation agreement from that repository.

CRUPs are issued by the BLM NSO. Currently, the authority to sign and issue CRUPs on BLM lands in Nevada has been delegated to the State Archaeologist.

Permit Types

There are three types of permits issued by the Nevada State Office:

1. **Survey and Recordation Permits** authorize archaeological surface inventory to identify, evaluate, record, or conduct similar non-impacting studies of cultural properties, which will not involve excavation, or removal of material remains or other disturbance of cultural properties. This type of permit will be the standard working permit for contract archaeologists involved in inventories. A survey and recordation permit will normally allow sufficient information collection to make an eligibility determination. Inventories involving a three phase inventory design (initial survey, testing, data recovery) will require a different permit for each phase.

2. Limited Testing and/or Collection Permits authorize small-scale testing and/or systematic collection and removal of artifacts. These permits allow limited testing to better understand or define the significance or research potential of a cultural property. Testing and collection will be limited in such a way that the significance or research potential of the property is not substantially diminished.

3. Excavation and/or Removal Permits authorize excavation and/or removal of material remains at a greater scale than described above, with the result that the significance or research potential of a cultural property or properties may be substantially altered.

Research, testing plans or treatment plans that include limited testing, artifact collection, excavation, or removal of artifacts will require additional information from the BLM District or Field office in which the work is going to occur prior to the NSO issuing Limited Testing and/ or Collection Permits or Excavation and/or Removal Permits:

- The BLM Manager's written determination whether the proposed permit issuance may pose possible harm to, or destruction of, sites on public land with tribal religious or cultural importance; indicating whether appropriate tribes have been given a minimum 30-day notification of pending permit issuance, including the date of notification to tribes; a list of notified tribes; any stipulation(s) that the BLM Manager has determined should be built into the permit as mitigation measure(s)
- A copy of a signed MOA addressing adverse effects relating to excavation and/or removal
- A copy of the treatment plan
- A copy of the correspondence from SHPO indicating concurrence with the treatment plan (for Section 106 purposes)

Application Procedures

A BLM permit application package can be obtained through the BLM NSO State Archaeologist or Associate State Archaeologist, Bureau of Land Management, Nevada State Office, 1340 Financial Blvd., Reno, NV 89502-7147. One copy of the completed application should be mailed to the BLM NSO at least four weeks prior to beginning field work. NSO staff examines each application upon receipt to determine if the filing meets all requirements. Applications lacking necessary information or required documentation in support of an information item will be withheld from further review until the needed information or documentation is provided. When missing information has been requested but not received within 10 working days, the application may be closed and the applicant notified.

There are 3 general types of requests received by NSO involving permits:

1. **Application for a new CRUP**. In these cases, a complete application would include (a) the CRUP application itself; (b) summary of applicants' abilities to carry out the work requested; (c) resumes of all individuals to be considered for permitting at the Principal Investigator (PI) or Crew Chief (CC) level; (d) work time documentation tables for all proposed PIs and CCs; (e) copy of current curation agreement; and (f) copy of current Nevada State Antiquities Permit if the area of cultural resources investigation is known or likely to affect private or non-federal public lands. Permits for cultural resources investigations on Indian lands or on other federally administered lands than BLM must be obtained from other federal agencies than BLM.

2. **Application for Permit Renewal**. The request for permit renewal must be submitted in writing, and must be requested by the Permit Administrator. Renewal requests must include: (a) request for renewal on company letterhead; (b) for survey/recordation permits, a list of all projects undertaken under the existing permit during the previous period of authorization, and the status of the fieldwork and/or reports associated with each project; for ARPA permits involving removal of artifacts, the status of the testing or excavation report and anticipated timeframe for its completion, as well as status of the collected artifacts, including any curation receipts received; (c) copy of current curation agreement; and (d) copy of current Nevada

Antiquities Permit, as appropriate. Renewal requests should also include any status changes in company contact information (e.g., change in address, telephone numbers, email addresses), as well as any requested changes in personnel (deletions or additions of PIs or CCs from the permit). Any requested additions or reclassifications of personnel to the permit must also include copies of resumes and work time documentation tables.

3. **Request for Permit Modification**. Permit modification requests can be sent via regular mail or by email, and must be requested in writing by the Permit Administrator. Modifications generally involve either deletions or additions of key personnel (PIs and CCs) to the permit. Any requested additions of personnel to the permit must also include copies of resumes and work time documentation tables. Requests may be sent via e-mail, but the Permit Administrator's written letter of request must also be sent in hard copy.

Permit Qualifications

Permit Administrator is responsible for carrying out the terms and conditions of the permit and otherwise complying with legal requirements applicable to the permitted activity. This individual must be legally empowered to obligate the applicant organization, and must sign the application. If the individual(s) named as permit administrator(s) in the application are not also named as a PI or CC, they do not have to be professionally qualified as an archaeologist, anthropologist, historian, or architect.

Principal Investigators are responsible for planning, supervising, and overseeing field projects, including responsibility for the professional quality of resource evaluations and recommendations. A PI must have been previously determined by BLM as qualified to make recommendations of NRHP eligibility or treatment for the resources involved in the permit type or application; NRHP recommendations from unqualified PIs will not be accepted by BLM and may result in adverse actions against the permittee. PIs have primary accountability for technical completeness and competence of work conducted under the permit. They are responsible for developing work plans or research designs, for performance of field supervisors, for selection standards and limitations on work assignments of crew members, for analysis and interpretation of field data, for integrating field work results into comparative regional perspective, and for approving reports prior to sending them to the BLM for final approval.

In addition, PIs demonstrate:

- Graduate degree or BA + 24 months experience in a similar position
- Competence in archaeological method and theory
- Ability to plan, organize, and supervise the activities requested
- 16 months of Cultural Resources Management experience, including 4 months in similar cultural contexts and environmental settings as identified by BLM (see work time documentation requirements below for qualifications to work under the capacity of a PI for prehistoric and historic resources)

Crew Chiefs are responsible for carrying out field projects. CCs are responsible for the technical quality of field operations, for direct on-site supervision of all aspects of field work and data gathering, for proposing resource evaluations and recommendations for further treatment, and for preparing field records and descriptive reports.

In addition, CCs demonstrate:

- BA + 12 months experience in a similar position or 30 months of supervised experience
- Competence in field methods including recording and evaluating sites
- Ability to supervise
- 4 months experience in similar cultural contexts and environmental settings as identified by BLM (see work time documentation requirements below for qualifications to work under the capacity of a CC for prehistoric and historic resources)

Work time documentation tables list the previous Great Basin experience (and related areas) of proposed PIs and CCs. BLM Nevada permits individuals to work in the capacity of a PI or CC on prehistoric period resources on a District-by-District basis, based on subareas, because of the varying types of cultural resources and ecological conditions found across the state (see Table 1 below). As a result, requested PIs and CCs should demonstrate a minimum of four months experience working in each of the northern, western, central, southern, and eastern regions of the state, as shown in the Great Basin volume, Handbook of North American Indians (Jennings 1986, Figure 1), in order to be permitted on a Statewide basis for prehistoric resources. As mentioned above, the BLM may qualify people by district rather than on a statewide based on more limited experience (see Table 1 below).

BLM Nevada permits individuals to work under the capacity of a PI or CC on historic period archaeological resources on a Statewide basis if they demonstrate experience in archaeological resources representative of the historic period of the Great Basin (e.g., ranches, industrial mining sites, homesteads, irrigation systems, mining towns, etc.) totaling a minimum of 12 months either within or outside of the Great Basin (see Table 1 below).

Any application which fails to meet minimum qualifying criteria specified above, either upon initial receipt or through failure to respond adequately to a request for missing information, may be rejected.

Table 1. Experience required for CC or PI permit status, BLM Nevada

					Prehistoric			Historic
	Education	Work Experience	Northern Subarea	Western Subarea	Central Subarea	Southern Subarea	Eastern Subarea	
PI	Graduate degree or BA + 24 months	16 months	4 months	4 months	4 months	4 months	4 months	12 months
CC	BA + 12 months or 30 months supervised	12 months	4 months	4 months	4 months	4 months	4 months	12 months

GIS Requirements

• Submit a polygon shapefile of the inventory area/areas; shapefile can have multiple rows of inventory shapes

- Submit a polygon shapefile of site boundaries for all positive inventories
- Submit an isolate point shapefile if isolates are present
- Clearly label shapefiles so that users can tell which dataset is inventory, which is sites, and which is isolates. Include the report number in the shapefile name

• GIS data will be submitted in an ESRI-compatible format (shapefile, file geodatabase, personal geodatabase) and will meet the minimum standard described here

• Datum used shall be UTM Zone 11 N NAD 83

The following attributes are minimum requirements. More detailed data may also be submitted as long as the minimum requirements are met. Guidance for each type of data is provided below.

INVENTORIES

Submit one or more polygons representing the inventoried area or areas.

	REQUIRED INVENTORY POLYGON ATTRIBUTES						
Attribute	Naming Conven- tion	Field Type	Examples	Character Limit			
Agency Report Number	LEADAGRNUM	text or string	1-1235	10			
Report Title	TITLE	text or string	Class III Inventory for the Rocky Hills Exploration Project, Some County, NV	200			
Date of Report	REPORTDATE	date	3/15/2011	MM/DD/YYYY			
Name of Re- porting Organi- zation	IMACS_REC	text or string	Guidelines Archaeological Inventories, Inc.	200 Must be same as shown on Permit			
Report Author	AUTHOR	text or string	Bob Smith	50			
Project De- scription	DESC_RPT	text or string	 Class III 200 acre block Class III 150 acre block /linear Class III 3280 acres. Block, access roads, and drill pads 	200			
Shapefile Description	DESC_SHA	text or string	Digitized in ArcMap from proponent project maps	100			

<u>SITES</u>

Submit *only the site boundaries* within the site polygon dataset. Features or concentrations within sites may be submitted as one or more separate shapefiles, if desired. Linear features such as roads, canals, and railroad grades should be submitted as polygons that represent their actual width.

REQUIRED SITE POLYGON ATTRIBUTES					
Attribute	Naming Conven- tion	Field Type	Example	Character limit	
Smithsonian Site Number	GISLABEL	text or string	EK12345	25	
Agency Site Number	SITENUM1	text or string	03-1234	25	
Field Number	OTHERIDNUM	text or string	ZZ-3, ZX3, Z3	25	
Age	AGE	text or string	(use only the following) PREHISTORIC HISTORIC PREHISTORIC/ HISTORIC ETHNOHISTORIC	25	
Description	DESC_	text or string	Lithic scatter with groundstone	150	
Recording Organization	IMACS_REC	text or string	BLM, JOHN DOE ASSOC.	2	
Date Recorded	IMACS_DATE	date	3/15/2011	MM/DD/YYYY	
Recommended NRHP Eligi- bility	IMACS_NRHP	text or string	(use only the following) ELIGIBLE A, B, C, AND/OR D NOT ELIGIBLE UNEVALUATED	15	
Agency Report Number	LEADAGRNUM	text or string	1-1234	10	
Shapefile Description (how was shapefile produced?)	DESC_SHAP	text or string	Trimble GeoXM, corrected	100	



Lime kilns near Dayton, Carson City District

<u>Isolates</u>

Submit point data for isolates. There is currently no BLM statewide naming convention for isolates, so it is important that all isolate data are associated with an Agency Report Number. Before submitting final data, check with the appropriate BLM office to see if there is a district naming requirement for isolates.

REQUIRED ISOLATE POINT ATTRIBUTES						
Attribute	Naming Convention	Field Type	Example	Character limit		
Agency Report Num- ber	LEADAGRNUM	text or string	1-1234	10		
Isolate Number	ISOLATE	text or string	I-1 Iso-Z1 Isolate ZZ1	25		
Age	AGE	text or string	PREHISTORIC HISTORIC PREHISTORIC/ HISTORIC ETHNOHISTORIC UNKNOWN	25		
Description	DESC_	text or string	Red chert flake Hole-in-top can Fallen claim post Projectile point base, Humboldt Aqua glass bottle base, "A.B.CO"	150		

GIS Requirements: Examples

Example of a completed Inventory Attribute table:


LEADAGRNUM	TITLE	RE- PORTDATE	IMACS_REC	AU- THOR	DESC_RPT	DESC_SHA
1-2345	Class III Inventory for the Lovely Canyon Explora- tion Project, Some County, NV	3/15/2011	Guidelines Archaeological Inventories, Inc.	Bob Smith	200 acre block survey for miner- als exploration	Area digitized in ArcMap from propo- nent project maps
1-2346	Class III Cultural Resources Invento- ry for the Wild West ROW, Some County, NV	5/09/2010	BLM	J. Doe	15 acre linear survey near Wild West cutoff, ROW 50 meters wide	Polygon created in field using Thales Mobile Mapper running ArcPad 8

Example of a completed Site Attribute table:

GISLA- BEL	SITENU- M1	SITENUM2	AGE	DESC_	IMACS_REC	IMACS_DAT E	IMACS_NRH P	LEADAG- RNUM	DESC_SH AP
CH1235	1-2323	GAI-1	PREHIS- TORIC	Lithic scatter	Guidelines Archaeologi- cal Invento- ries, Inc.	5/26/2008	Eligible	1-2659	Trimble GeoXM
EK4321	3-2121	GAI-2	PREHIS- TORIC	Lithic Scatter with 5 Elko Points	Guidelines Archaeologi- cal Invento- ries, Inc.	5/26/2008	Eligible	1-2659	Trimble GeoXT
WP5678	32-2525	GAI-3	HISTORIC	3 Sani- tary Cans	Guidelines Archaeologi- cal Invento- ries, Inc.	5/26/2008	Not Eligible	1-2659	Trimble GeoXM

Example of a completed Isolate Attribute table:

LEADAGRNUM	ISOLATE	AGE	DESC_
1-2345	Isolate ZZ1	PREHISTORIC	Obsidian flake
1-2345	Isolate ZZ2	HISTORIC	Sanitary Can
1-2345	Isolate ZZ3	PREHISTORIC	White chert Elko corner-notched projectile point base



"Kane Man" petroglyph panel, Tonopah Field Office

UNITED STATES DEPARTMENT OF THE INTERIOR BUREAU OF LAND MANAGEMENT

PROJECT AUTHORIZATION FOR CULTURAL RESOURCES INVESTIGATIONS

To Conduct Specific Cultural Resource Work under the Authority of a Cultural Resources Use Permit Issued by the Bureau of Land Management, Nevada Pursuant to Sec. 302(b) of P.L. 94-579, October 21, 1976, 43 U.S.C. 1732 and Sec. 4 of P.L. 96-95, October 31, 1979, 16 U.S.C. 470cc

1. Institution Requesting Authorization: Name:	2. Cultural Resource Use Permit: Number: N-
Address:	Expiration Date:
Phone: e-mail:	3. District Control Number (BLM Use Only):

4. Legal Description of Project Area (Attach Map)

- 5. Project Proponent: Type of Project:
- 6. Nature of Proposed Cultural Resources Work (check all that apply to this authorization):
 | Records Search only (no field work)
 | Non-Collection Survey/Recordation
 | Survey and Limited Testing
 | Excavation and/or Removal

7. Person in General Charge (Principal Investigator)

8. Person(s) in Direct Charge of Work (Crew Chief(s))

9. Beginning Date(s):	10. Ending Date(s) (including report submission):

11. Special Stipulations or Other Conditions (BLM Use Only)

(Attach Additional Pages as Needed)

12. Requestor's Signature:	13. Approved:	
Title:	Title:	
Date:	Date:	

The Individual named in item 8 above shall be present during any conduct of fieldwork authorized herein. NV 8150-1 (March 1985)

Appendix E

Eligibility: Unevaluated Not eligible Eligib	ble Criteria: A_B_C_D_	_by: concur:			
NEVADA IMACS SITE FORM					
 Administrative and Environmental Data 1. State Site No: 26 3. BLM Site No: 5. Temporary/Field Site No: 6. BLM Report No: 	 County: Project Name: 				
 7. Site/Property Name: 8. Site Class: Prehistoric Historic Ethnohistoric Site area: x m/ft Depth of Cultural Fill: 	Historic Theme/Affiliation: Age:	Dating Method:			
9. Site description:					
National Register Justification:					
 Elevation: Township/Range (to quarter section only): Meridian: Mt. Diablo/7 Land Owner: Photographs (attach photo log): Recorded by: Date: Distance to Permanent Water: Type: Geographic Unit: Depositional Context: 		e: nd Field Office: zation:			

Artifact Summary: Record all culturally modified materials and artifacts (including but not limited to: projectile points, bifaces, debitage, groundstone, beads, FCR, textiles, glass, cans, ceramics, etc.) using IMACS USER'S GUIDE categories.

Count	Density m ²	Material	Artifact	Comments

 m^2

Area:

Feature Description

Feature Dimensions: X m/ft Feature Type: Feature Description (dimensions, materials, physical attributes, etc.)

Artifacts Directly Associated with Feature:

Attachments: 7.5 minute USGS Location Map; Site Sketch Map; photographs

Appendix E

NEVADA IMACS SITE FORM RECORDING INSTRUCTIONS

The Nevada IMACS Site Form is the standard form for recording archaeological resources and comprises the data dictionary for purposes of GIS integration.

How to complete the Nevada IMACS Site Form: All numbers on the form are the required data fields. The **IMACS User's Guide**, Sections 310-Part A, Administrative Data, 320-Part B, Prehistoric Site Data, and 330-Part C, Historic Site Data contain detailed instructions for filling out these fields.

Site Description: A concise, detailed narrative of the site type, site size, artifact numbers and types, features, artifact concentrations, and depositional context. Included may be notations of the relationship or uniqueness of the site compared to other sites in the region. Historic and prehistoric sites will be recorded, described and mapped in terms of the artifacts present (i.e., number and types of tin cans, bottles, wood and metal debris, features, structures). Citations for diagnostic historic artifacts will be included in both the report and site forms. Structures and buildings will be recorded utilizing the SHPO HRIF form. Cairns/prospects without associated artifacts will be recorded as isolates with location information documented utilizing NAD 83 UTMs.

National Register Justification: Follow the National Register of Historic Places standards for evaluating sites using the criteria a-d (see Side Bar, page 16); each of these criteria must be addressed for each site The significance of a site can be evaluated and justified only when it is evaluated within an historic context (see Appendix I). Sites determined eligible may be further defined as significant at the Local, State, or National level.

Artifact Summary: The table will include the count and density per m² for all artifacts: debitage, tools, bifaces, and all historic and prehistoric culturally modified materials. Debitage, tools, and bifaces should be listed by material type, and described by color, luster, etc., if applicable. The **IMACS User's Guide** provides a valuable listing of artifact types and features.

Feature Description: Include the dimensions, area feature type, description, sketch map if applicable, and photographs.

Photographs and Photo Logs: At least two overview site photographs, displaying different aspects, of each site recorded. Features should be photographed, including petroglyphs/ pictographs, stone circles, foundations, hearths, etc. Project photo logs associated with each site will be submitted with the appropriate site form. Photos will be printed at a minimum 3×5 inch (best at 4×6 inch) and submitted on $8 \times 1/2$ by 11 inch pages with descriptions beneath the photos (see Appendix H for photo quality standards).

Attachments: 7.5 minute location map with scale, north arrow, map name and date, and Township/Range/Section; site sketch map; photographs.

Appendix E

UNITED STATES DEPARTMENT OF THE INTERIOR BUREAU OF LAND MANAGEMENT CULTURAL RESOURCES INVENTORY NEGATIVE REPORT

BLM Office:	BLM Report Number:	
Organization/Field Crew:		
Project Name and Description:		
Project Area: acres		
Legal Description:		
County: _ Map Reference:		
UTM Reference:		
Records Check:BLM Records;NVCRIS;	_NR List;State Archive;Other	
Results of Previous Inventories:		
Recorded and Unrecorded Sites:		
Expectation:		
Inventory Date(s):		
Inventory Type:		
Findings: No cultural resources were encountered during the inventory.		

ATTACH CLEAN REPRODUCIBLE 7.5' MAP(S) SHOWING AREA OF POTENTIAL EFFECT AND AREA INVENTORIED

Prepared By:	Date:	
Approved By:	Date:	

Appendix E

UNITED STATES DEPARTMENT OF THE INTERIOR BUREAU OF LAND MANAGEMENT CULTURAL RESOURCES INVENTORY ISOLATE REPORT

BLM Office:	BLM Report Number:
Organization/Field Crew:	
Project Name and Description:	
Project Area: acres	
Legal Description:	
County: _ Map Reference:	
UTM Reference:	
Records Check:BLM Records;NVCRIS;	_NR List; _State Museum; _Other
Results of Previous Inventories:	
Recorded and Unrecorded Sites:	
Expectation:	
Inventory Date(s):	
Inventory Type:	
Findings: No cultural resources other than isolates	were encountered during the survey.
{Attach table displaying isolate numbers, description {Attach 7.5' map(s) showing locations of isolates re-	
ATTACH CLEAN REPRODUCIB AREA OF POTENTIAL EFFECT	

Prepared By:	Date:
Approved By:	Date:

Appendix F

F.1 BLM GPS Standards

UNITED STATES DEPARTMENT OF THE INTERIOR BUREAU OF LAND MANAGEMENT WASHINGTON, D.C. 20240

October 20, 2003

In Reply Refer To: 8100 (240)P

EMS TRANSMISSION 10/22/2003 Instruction Memorandum No. 2004-020 Expires: 09/30/2005

To: All Field Officials

From: Assistant Director, Renewable Resources & Planning

Subject: Guidance for Recording Cultural and Paleontological Resource Locations for the Bureau of Land Management (BLM) using Global Positioning System (GPS) Technology DD: 04/01/2004

Program Areas: Cultural and Paleontological Resources

Purpose: The purpose of this guidance is to provide a minimum set of requirements for recording cultural and paleontological resource locations for the BLM using GPS technology. The GPS has become a major tool for Geographic Information System (GIS) and traditional mapping applications. The use of GPS technology to record all site locations for the BLM shall be required within six months from issuance of this Instruction Memorandum.

The main objective of this guidance is to improve the overall reliability of site location information recorded by field archaeologists, paleontologists, and other specialists working within the BLM or working on lands administered by the BLM, including contractors; and support the standardization and expansion of GIS applications for cultural and paleontological resource management.

Policy and Action: This guidance is intended to produce overall cultural and paleontological resource location data with a mean error of +/-12.5 meters or less, at a 95 percent confidence level. The mean error requirement is consistent with the National Map Accuracy Standard for 1:24,000 scale quadrangles and Federal Geographic Data Committee (FGDC) reporting requirements. This accuracy can be achieved with a variety of contemporary GPS equipment. Appropriate equipment is defined as GPS technology that meets the accuracy standard.

Cultural resources shall be located by reporting a minimum of one GPS-observed coordinate taken in the approximate estimated visible center (centroid) of the resource. The centroid need not be perfectly central to a site, but it must lie in the site's approximate center for map-plotting purposes. Multiple coordinates shall be used to define the approximate centerline of a linear resource (e.g. trail), if field judgment suggests that a single centroid is insufficient to record its location. More points, lines or polygons may be taken for other mapping purposes, including recording project area boundaries, site datums or markers, or internal attributes. Applicability of this standard for recording isolated finds shall be a state-level decision.

Appendix F

Paleontological resources shall be located according to the guidelines set forth in the BLM Handbook H-8270-1, General Procedural Guidance For Paleontological Resource Management, Ch. II A(4) and Ch. IV P(1) and expressed in Universal Transverse Mercator (UTM) North American Datum 1983 (NAD83) coordinates. Points may be used to identify discrete sites or isolates; lines or polygons may be used to delineate site or project boundaries.

Archaeological resource locations shall be reported in an appropriate, identified, coordinate system. The BLM's standard for coordinates is Universal Transverse Mercator, North American Datum 1983 (NAD83); whenever possible, coordinates should be reported using the NAD83 values. However, standards may differ between States and in collaboration with State historic preservation offices; consequently, all reported coordinates must clearly identify the coordinate system used.

In situations where GPS observations are not practical or possible due to geography, vegetation, satellite availability, or the presence of hazardous materials, the recorder should locate the resource using GPS offset equipment and capabilities, map coordinates, or a combination of GPS and other techniques. Such non-GPS methods must be described in the site or project area record.

The GPS observations will be reported on the appropriate part of a resource recording form, in the narrative description of the resource, or both, and include the following information:

- The UTM coordinates with the UTM zone should be reported. For all coordinates, the datum reference must be reported.
- The coordinate system for observations should be recorded in an obvious way (e.g. "UTM Zone 10 NAD83 centroid coordinate: N4986000 E302000 meters")
- If the error terms for a given coordinate are known, then the probable error must also be recorded in narrative (e.g., "GPS observations were differentially processed to an average error of less than 5m root mean standard deviation [RMS]").
- Receiver type, correction status, length of observation and number of observation points, position dilution of precision (PDOP), and horizontal error estimates must be recorded with the location whenever GPS equipment and software provides such information.

Discrepancies between GPS locations and USGS quadrangle locations should be noted on the site record. Because GPS locations are mathematically precise coordinates, a point plotted from GPS may appear to be in an incorrect location on a USGS quadrangle.

This is a minimum standard and should not be used to lessen any applicable State, agency or Federal standard or reduce site location accuracy from conventional mapping methods. There will be situations where more accurate location information is desirable, or required. For instance, District Offices may apply more stringent standards for intra-site mapping, excavation unit and datum locations. In all instances, the most accurate and capable equipment available shall be used to meet the needs of the types of data that are being recorded, even if it exceeds the accuracy suggested in this guidance. Appropriate GPS experts within District and Field Offices should be consulted as needed.

Timeframe: This minimum requirement for recording cultural and paleontological resource locations for BLM using GPS technology is in effect on April 1, 2004.

Contact: Please contact either Marilyn Nickels, at (202) 452-0331, or Linda Clark, at (208) 756-5460 with any questions.

Signed by: James G. Kenna Acting Assistant Director Renewable Resources and Planning Authenticated by: Barbara J. Brown Policy & Records Group, WO-560

Appendix F

F.2 GPS Accuracy Standards for Archaeological Inventory in BLM Nevada: Further Guidance

Under most circumstances the accuracy requirement for a dataset would help determine the type of GPS/GNSS (Global Positioning System/Global Navigation Satellite System) receiver that would be used on a project. For the most part accuracy standards do not reflect the collecting capability of modern technology or provide the necessary accuracy to stand up to internal or external scrutiny.

The software that is used on a GPS/GNSS receiver to collect data and the corresponding office component also plays an important part in determining the correct receiver to use on a project. The final accuracy of collected data will depend on the software that is used to collect the data and how it is processed.

The collection of GPS-generated data and its corresponding accuracy can be classified as a series of "accuracy bands". Depending upon the data being collected, GPS receivers and software may provide accuracy within the following bands:

Accuracy band at 95% confidence level
<0.5 m
0.5m – 1m
1m – 3m
3m – 5m
>5m

There are several factors that would have to be considered to determine the band that a receiver would fall within. These would include the GPS/GNSS chip design and capability, real time differential correction capability, post-processed differential correction capability, signals tracked, and field data collection software.

As a minimum standard, GPS-generated data should be collected, processed, and reported within the 3m-5m accuracy band for site and isolate locations (including site boundaries), and within the 1m-3m accuracy band for mapping individual artifacts, features, and other items within site boundaries for the purposes of generating a detailed site sketch map. GPS units and software that perform post-processed or real time differential correction is required to achieve these accuracy band standards.

<u>Appendix G</u>

Mapping Standards

Mapping data provides spatial relationships of cultural resource data not easily transmitted through text or photographs. Three types of plan-view maps are used in cultural resources reports and site forms: project location maps, site and isolate location maps, and site sketch maps.

Project location maps show the inventory area and the APE without displaying site and isolate locations. These maps may appear in the body of the report, and may become public. Two scales of project maps will be included: (1) at 1;100,000 or larger scale, in order to show the location of the project in relation to the broader region; and (2) 1:24,000 scale USGS maps.

ALL maps (including sketch maps) will contain the following information (and will be submitted on 8.5" x 11" or 11" x 17" paper):

- Source map used (e.g. USGS 7.5' Spruce Mountain, 2003)
- Scale
- North arrow
- Township/Range/Section
- Datum (NAD 83)
- BLM Report number
- Site boundary or Isolate point (GIS shapefile from the field)
- Relation of sites and isolates to APE boundary

A complete set of site and isolate location maps using the 7.5' USGS maps need to be provided in each report; individual site location and sketch maps will also be included with each site form. Site and isolate location maps for the report, as well as for site records will appear only in detachable confidential appendices and will not appear in the body of the report. Similarly, UTMs, legal descriptions, etc. of sites will not appear in the body of the report but only in the confidential appendices.

1:24,000 scale maps will be produced on paper at 1:24,000 scale; do not submit 1:24,000 scale maps that have been reduced.

Sketch maps should convey information about the site at an appropriate scale. This information provides a visual reference for information provided elsewhere in the report and site form.


> Crescent mill, Caliente Field Office



Appendix G

A sketch map will include the following information:

- Features (as lines or polygons, as appropriate), such as hearths, canals, etc.
- Locations of internal spatial patterning (e.g., concentrations of artifacts and/or features)
- Natural features on the landscape within the site boundaries
- Prehistoric: Tools, bifaces and features (see glossary) numbered if more than one of each is present; if applicable, features should be shown using a line or polygon, as appropriate
- Historic: Artifact concentrations, features, any artifacts called out (e.g. makers' marks, embossing, unique or distinctive items, etc.) in the site form or report
- Author (archaeologist responsible for data shown on map)
- Date of data collection in field



Cobre Antelope Trap, Elko District



Historic horse trap, Battle Mountain District

<u>Appendix H</u>

Illustration Standards

At a minimum, all artifact and feature photographs will be of sufficient quality to document the essential diagnostic elements of the artifact/feature. To achieve this goal, the following data requirements must be met in order for a site to be considered fully documented:

Artifact and feature photographs shall meet the following data criteria:

- Images will be taken using a camera with 10 megapixels or better resolution
- Images will be captured in Tag Image File Format (TIFF). If TIFF option is not available on the camera itself then JPG files may be converted to TIFF provided nothing about the image is modified
- Images will be reproduced at a minimum size of 3 x 5 inches using 600 dpi
- All images will contain an easily interpretable scale (metric for prehistoric artifacts and standard [US English Measurement] for historic artifacts)
- Minimum perspective photographs of **prehistoric artifacts**: Front and back, minimally, and ideally profile, if practicable
- Minimum perspective photographs of **historic artifacts**: representative sample of each makers' marks on site, all distinguishing characteristics (e.g. pattern, vessel form, etc.)
- If the aforementioned data criteria and critical elements cannot be met using digital photography then the artifact(s) in question will be sketched by hand in order to meet these requirements

Artifact photographs shall convey the following critical elements:

- Length, width, thickness (in metric for prehistoric artifacts; standard for historic artifacts)
- Material type and color (may require additional written notations)
- Flaking scars (where applicable)
- Presence or absence of re-working (where applicable)
- Use-wear, polish, or other evidence of use (where applicable, e.g. groundstone)

Artifact image descriptions will contain:

- Dimensions (length, width, thickness)
- Assigned artifact number (if more than one is present)
- Raw material
- Artifact type
- Smithsonian Site number OR isolate number
- BLM report number
- UTM coordinates in NAD 83

Submission Requirements:

All digital images will be submitted in an acceptable electronic format, including archival quality CDs and DVDs, in addition to the print copies included with the report and site forms. Photo logs are to be submitted with reports. Minimum data to include in the photo log, which is to be attached to the report as an Appendix, include description, UTM, BLM report number, site number, direction, and date.

Appendix I

Historic Context Development

The structure and relative content of historic and prehistoric contexts should be similar, but the lack of written historic records can make development of contexts for prehistoric sites more difficult than those for historic sites. At a minimum, however, both contexts must consider the possibility that sites qualify under NRHP criteria other than "d", and provide nominal evaluation standards for each of the four criteria, a-d.

The following is an example of a developed Historic Context under criteriod "d", taken from the SWIP South (ON Line) Treatment Plan written by SWCA (Cannon et al. 2010). Only the first theme is reproduced here to serve as an example.

Prehistoric Research Themes

"Based on previously conducted research and an understanding of the Great Basin subareas, seven research themes may be potentially addressed during this study and inventory. These include:

Chronology and cultural affiliation Settlement patterns and subsistence strategies The organization of technology Population movement and trade Trade Systems Ideology and worldview Environmental reconstruction and adaptations

Chronology and Cultural Affiliation

Within the Great Basin, prehistoric chronology is a topic of much research and concern; often because many other research issues and themes require a temporal affiliation (Elston 1990). The Nevada State Historic Preservation Plan (Elston et al. 1992) proposes the following questions: What are the principal artifactual time-markers that can help establish a periodization of the cultural history of the study area? What dates do they reflect? What other aspects of the archaeological record may serve to signal temporal subdivisions of the cultural sequence?

Chronologies often lack adequate controls or are poorly defined, based on a lack of sites with datable stratigraphic contexts and a lack of stratigraphic contexts in association with artifacts in context, including projectile points (McGuire et al. 2004). Sites with temporal data can be used to date sites, refine chronologies (projectile points and ceramics), define period-specific components, and compare and test typologies within the Great Basin. This project is especially useful for this research issue due to the long, linear nature of the project area and its location within the Eastern and Western Great Basin and the Snake River Plain and its proximity to Brown's Bench Obsidian Source.

Basic temporal affiliations and geographic ranges have been in place in the Great Basin for projectile points for years, however, differences in the age estimates and typological schemes developed for individual localities have remained a significant problem (Amick 1999; McGuire et al. 2004). The debate between the Long and Short chronologies centers on the age of Elko series and split stemmed projectile points;

Appendix I

these points appear to be as much as 5,000 years older in the Bonneville Basin (eastern Great Basin) than they are in the Lahontan Basin (western Great Basin) (Hockett 1995). Although it was believed that sufficient data would rectify this situation, it is now obvious that age and use of specific point types varied across the Great Basin, sometimes considerably (Basgall and Hall 1996; Beck 1999; McGuire et al. 2004; Delacorte 2008). The debate between Long and Short chronologies can no longer be dismissed as sampling or interpretation issues, as it appears to reflect a real distinction between the two areas (Hockett 1995). It appears that most of the project falls within general constraints of the Short Chronology, based on the discrete, relatively narrow time frames for Gatecliff and Elko series projectile points at Pie Creek (McGuire et al. 2004) and James Creek (Eltson and Budy 1990). Most recently, the sequence has been adopted by Hockett and Murphy (2009) in their study of prehistoric antelope drive features in the Elko area. Further typological and temporal refinements is needed for all time periods, for example, some sites contain Eastgate points or Rosegate points exclusively while other sites contain a mixture (Hockett 2007b). Furthermore, if DSN points are associated with northward and eastward expansion of Numic populations (Delacorte 2008; Hildebrandt and King 2002), there may be significantly later dates in more northern areas.

Eastern Idaho lies near the intersection of the Great Basin, Columbia Plateau and the Great Plains; as such, projectile points in this area show similarities and may have been given differing names (Holmer 1995, 2009). For example, some Plains style points (i.e., Avonlea) have been misclassified as Great Basin types (i.e. DSN) (Holmer 1995). Based on Holmer (1995), a generalized chronology for this area has been proposed and has been updated (Holmer 2009) based on analysis of over 500 points with approximately 100 radiometric dates from 17 sites. Further analysis and projectile points may tighten this chronology, referred to as the Eastern Idaho Data Base.

Although obsidian hydration studies have historically been undertaken in the southwestern Great Basin, local hydration chronologies for the northern and central Great Basin have become more prevalent. Brown's Bench obsidian has been used successfully to date sites (Hockett 1996a). Hockett (1995) has produced a relative hydration sequence for this source group; a quantity of data is sufficiently large enough to calculate a provisional hydration rate by correlation with the mean and/or maximum age esti-

mates of the points. However, this type of rate has proven to be imprecise at times; a number of radiocarbon/hydration pairings from stratigraphically controlled contexts can be used to establish and strengthen the hydration rate for Browns Bench, and possibly for known sources in Idaho.

Ceramic chronologies within the Great Basin are also not well understood, in part due to the variability in local materials used in production and the relatively small amount of ceramics recovered to date. Fremont ceramics includes at least five cultural variants (see Section 2); the Great Salt Lake variant is most likely to be found in the project area, as it extends from the Great Salt Lake to southern Idaho and northeastern Nevada (Madsen 1986); it is a good temporal marker of the Late Archaic, as it appears to date between 1450 and 650 BP (Madsen 1986). Paiute-Shoshone



Historic Chinese bowl, Battle Mountain District

<u>Appendix I</u>

brown ware, also called Intermountain brown ware (Pippen 1986) is located throughout the majority of the Great Basin; the project area corresponds to Western Shoshone lands (Tuohy 1973). Although not absolute, brown ware appears to have arrived in Western Shoshone lands after 500 BP (Eerkens 2004; Rhode 1994; Pippen 1986) and as such is a good temporal marker in the area.

Eligible Sites would:

- 1. Contain an unmixed assemblage of typeable projectile points (e.g. Desert Series) or other chronometrically sensitive artifacts along with independently datable material (e.g. charcoal, obsidian, ceramics, fire-cracked rock, etc.) that can address research issues such as the Long vs. Short Chronology debate or add to the Eastern Idaho Data Base discussed above, or:
- 2. Have stratified deposits likely to contain datable artifacts or features (projectile points, ceramics, obsidian, etc.) or:
- 3. Be able to address issues of the reliability of less often used dating techniques such as obsidian hydration, thermoluminescence, archeomagnetism, etc. This would require that a site contain artifacts appropriate for the technique being tested (e.g. obisidan, ceramics, FCR, thermal features with high clay content) as well as comparative material known to produce accurate dates such as charcoal for C-14 dating or wood for dendrochronological dating. Additionally sites would have to contain horizontally or vertically stratified unmixed deposits or represent single occupations or:
- 4. Address outstanding chronological issues pertaining to time periods or site types that are poorly understood. For example, given their relative rarity, most sites containing Western Stemmed points or Large Side-notched points would be recommended eligible even if the site condition is less than optimal or,:
- 5. Contain typeable obsidian projectile points that can be analyzed to further define source chronologies."

Appendix J

UNITED STATES DEPARTMENT OF INTERIOR BUREAU OF LAND MANAGEMENT [BLM] OFFICE

BLM Report No .:

Contractor's Report No .:

Report Title:

Date Received:

Project Proponent:

Permit Holder:

EA/Serial No .:

- [] This report has been reviewed and accepted; no further actions are required of the contractor.
- This report has been reviewed and found acceptable subject to the modifications listed [] below:
- This report is unacceptable. Please revise following the BLM Guidelines, 5th Edition. []
- [] This report has not been reviewed; additional review time is required.

Contractor's Eligibility Recommendations:

BLM Comments on Eligibility Recommendations:

General Comments on the Draft Report:

Reviewed by: _____ (Archaeologist)

Date:

Date:

Approved by: ______(BLM Manager)

Appendix K

Glossary of Terms

area of potential effect is the geographic area or areas within which an undertaking may directly or indirectly cause changes in the character or use of historic properties, if such properties exist

artifact human made, not natural; any object that shows evidence of human manufacture, modification, or use. In common usage, normally refers to portable prehistoric items such as implements made of stone, bone, pottery, or other durable material

biface flaked stone that has been chipped or worked on two sides or faces; bifaces may be further classified as tools, cores, preforms, or blanks; a biface may have been used as a cutting, scraping, engraving, drilling, or chopping tool, or it may represent an artifact that was in the process of being manufactured into a tool

class I existing information inventory: a study of published and unpublished documents, records, files, registers, and other sources, resulting in analysis and synthesis of all reasonably available data; Class I inventories encompass prehistoric, historic, and ethnological/sociological elements, and are in large part chronicles of past land uses; they may have major relevance to current land use decisions

class II probabilistic field survey; a statistically based sample survey designed to help characterize the probable density, diversity, and distribution of archaeological properties in a large area by interpreting the results of surveying limited and discontinuous portions of the target area

class III intensive field survey; a continuous, intensive survey of an entire target area, aimed at locating and recording all archaeological properties that have surface indications, by walking close-interval parallel transects until the area has been thoroughly Examined; Class III methods vary geographically, conforming to the prevailing standards for the region involved

core stone which serves as the parent material or nucleus from which flakes are removed by the application of controlled force

feature a type of material remain that cannot be removed from a site such as roasting pits, fire hearths, house floors or post molds

historic the period of time that is after Native American contact with non-native groups

historic context are statements that provide the basis for evaluating significance and integrity of cultural resources; they provide the foundations for decisions about survey and the identification, evaluation and treatment of historic properties

historic property means any prehistoric or historic district, site, building, structure or object included in, or eligible for inclusion in, the National Register of Historic Places

<u>Appendix K</u>

inventory a term used to refer to both a record of cultural resources known to occur within a defined geographic area, and the methods used in developing the record; depending on intended applications for the data, inventories may be based on (a) compilation and synthesis of previously recorded cultural resource data from archival, library, and other indirect sources; (b) systematic examinations of the land surface and natural exposures of the subsurface (survey) for indications of past human activity as represented by artificial modifications of the land and/or the presence of artifacts; and (c) the use of interviews and related means of locating and describing previously unrecorded or incompletely documented cultural resources, including those that may not be identifiable through physical examination

isolate or isolated artifact a single artifact that is spatially discrete from any other artifacts by a minimum distance of 30 meters; a single artifact broken into two or more pieces (e.g., broken historic-aged bottle or broken prehistoric ceramic vessel) may be recorded as an isolated artifact as long as no other artifacts or features are associated within 30m of the artifact

isolated feature a single feature unassociated with other features or artifact scatters (30 meters minimum distance) that are undateable (e.g., prospect pit, adit, shaft); features with unique construction, distinctive qualities, or that can be dated may be listed in tabular form (designated by number, description, and location) and need not be recorded on an IMACS form but they must be evaluated for eligibility to the National Register

prehistoric the period of time that is prior to Native American contact with non-native groups

projectile point a term for sharp implements that were hafted to darts, spears or arrows

reconnaissance survey field survey that is less systematic, less intensive, or otherwise does not fully meet inventory standards; reconnaissance surveys may be useful for checking class I inventory or class II survey conclusions, or for developing recommendations about further survey needs in previously unsurveyed areas; other terms sometimes applied to similar kinds of survey include "judgmental," "intuitive," "opportunistic," and "purposive"

shapefile geospatial vector data format for Geographic Information Systems (GIS) software; spatially describe points, polylines, and polygons

site a place where human activity occurred and material remains were deposited; in BLM Nevada, a site is defined as any location containing two or more artifacts or features that are spaced no more than 30 meters apart

survey (see inventory)

tool a device or implement used to carry out specific tasks or functions

undertaking means a project, activity, or program funded in whole or in part under the direct or indirect jurisdiction of a Federal agency, including those carried out on behalf of a Federal agency; those carried out with Federal financial assistance; and those requiring a Federal permit, license or approval