United States Department of the Interior National Park Service

ational Register of Historic Places Registration Form

This form is for use in nominating or requesting determinations for individual properties and districts. See instructions in How to Complete the National Register of Historic Places Registration Form (National Register Bulletin 16A). Complete each item by marking "x" in the appropriate box or by entering the information requested. If an item does not apply to the property being documented, enter "N/A" for "not applicable." For functions, architectural classification, materials, and areas of significance, enter only categories and subcategories from the instructions. Place additional entries and narrative items on continuation sheets (NPS Form 10-900a). Use a typewriter, word processor, or computer, to complete all items.

storic name Griffin Auto Company	Building					
her names/site number UN0069						
nei names/site number 211003						
Location						
reet & number 117 E. Locust Street					not for p	ublication
						icinity
ty or town El Dorado						
ate Arkansas code	AR county	Union	code	139	zip code	71730
State/Federal Agency Certification						
nationally statewide locally. (Se	200	4/04	6/01			
Signature of certifying official/Title Arkansas Historic Preservation Pr State or Federal agency and bureau In my opinion, the property meets documents.)	ogram	H/OH Date	/6/	on sheet fo	or additional	
Signature of certifying official/Title Arkansas Historic Preservation	ogram	H/OH Date	See Continuation	on sheet fo	or additional	
Signature of certifying official/Title Arkansas Historic Preservation	ogram	Date,	See Continuation	on sheet fo	or additional	
Signature of certifying official/Title Arkansas Historic Preservation Pr State or Federal agency and bureau In my opinion, the property meets documents.) Signature of certifying official/Title	ogram Des not meet the Nation	Date,	See Continuation	on sheet fo	or additional	
Signature of certifying official/Title Arkansas Historic Preservation Pr State or Federal agency and bureau In my opinion, the property meets do comments.) Signature of certifying official/Title State or Federal agency and bureau National Park Service Certification hereby certify that the property is:	ogram Des not meet the Nation	Date,	See Continuation	on sheet fo	or additional	Date of Action
Signature of certifying official/Title Arkansas Historic Preservation Pr State or Federal agency and bureau In my opinion, the property meets documents.) Signature of certifying official/Title State or Federal agency and bureau National Park Service Certification thereby certify that the property is: entered in the National Register.	ogram Des not meet the Nation	Date,	See Continuation	on sheet fo	or additional	Date of Actio
Signature of certifying official/Title Arkansas Historic Preservation	ogram Des not meet the Nation	Date,	See Continuation	on sheet fo	or additional	Date of Actio
Signature of certifying official/Title Arkansas Historic Preservation Pr State or Federal agency and bureau In my opinion, the property meets documents.) Signature of certifying official/Title State or Federal agency and bureau National Park Service Certification hereby certify that the property is: entered in the National Register. See continuation sheet determined eligible for the National Register. See continuation sheet	ogram Des not meet the Nation	Date,	See Continuation	on sheet fo	or additional	Date of Actio
Signature of certifying official/Title Arkansas Historic Preservation	ogram Des not meet the Nation	Date,	See Continuation	on sheet fo	or additional	Date of Action
Signature of certifying official/Title Arkansas Historic Preservation	ogram Des not meet the Nation	Date,	See Continuation	on sheet for	or additional	Date of Action

Griffin Auto Company Build	ding	Union County, Arkansas County and State			
5. Classification			-		
wnership of Property Check as many boxes as apply)	Category of Property (Check only one box)	Number of Resources v (Do not include previously list	within Property ted resources in count.)		
private	☑ building(s)☐ district	Contributing	Noncontributing		
public-State	site	1	1	buildings	
public-Federal	structure			sites	
	object			structures	
		1	1	objects Total	
Name of related multiple p Enter "N/A" if property is not par	property listing t of a multiple property listing.)	Number of Contribution in the National Register	ng resources previously	y listed	
Arkansas Highway and Transp	ortation Era Architecture, 1910-1965	N/A	_		
6. Function or Use					
Historic Functions (Enter categories from instruction	s)	Current Functions (Enter categories from instructions)			
COMMERCE/TRADE: spe	ecialty store	COMMERCE/TRADE: specialty store			
TRANSPORTATION: road	d related	TRANSPORTATION:	road related		
7. Description			·		
Architectural Classificati	on	Materials			
(Enter categories from instruction		(Enter categories from instru			
Commercial Style		foundation CONCR	EIE		
		walls BRICK			
		roof ASPHALT	-		
		other TERRA COT	TA		

Narrative Description
(Describe the historic and current condition of the property on one or more continuation sheets.)
SEE CONTINUATION SHEET

Name of Property	Union County, Arkansas County and State	
8. Statement of Significance		
Applicable National Register Criteria Mark "x" in one or more boxes for the criteria qualifying the property for National Register listing.)	Levels of Significance (local, state, national) local	
A Property is associated with events that have made a significant contribution to the broad patterns of our history.	Areas of Significance (Enter categories from instructions) ARCHITECTURE TRANSPORTATION	
B Property is associated with the lives of persons significant in our past.		
C Property embodies the distinctive characteristics of a type, period, or method of construction or represents the work of a master, or possesses high artistic values, or represents a significant and distinguishable entity whose components lack individual distinction.	Period of Significance 1928-1951	
D Property has yielded, or is likely to yield, information important in prehistory or history.		
Criteria Considerations (Mark "x" in all the boxes that apply.) Property is:	Significant Dates 1928, c. 1948	
 A owned by a religious institution or used for religious purposes. B removed from its original location. 	Significant Person (Complete if Criterion B is marked) N/A	
C moved from its original location. D a cemetery.	Cultural Affiliation (Complete if Criterion D is marked) N/A	
☐ E a reconstructed building, object, or structure.		
F a commemorative property	Architect/Builder	
G less than 50 years of age or achieved significance within the past 50 years.	UNKNOWN	

Narrative Statement of Significance (Explain the significance of the property on one or more continuation sheets.)

SEE CONTINUATION SHEET

mpany Build	ding			inty, Arkansas	
4	•		County and S	State	
Jor Bibliographical	References				
ibliography	sources used in preparing this form or	n one or more continuation she	ets.)		
revious documentation o preliminary determinat CFR 67) has been requ previously listed in the Previously determined Register designated a National in recorded by Historic A	n file (NPS): ion of individual listing (36 uested National Register eligible by the National	Primary location State Historic Other State Ag Federal Agence Local Governi University Other Name of repositor	of additiona Preservation gency by ment	Il data: Office	
# recorded by Historic A Record #	merican Engineering				
olk's El Dorado City Dire	ectory, vol 1928-9. R.L. Polk &	Co. Dallas, Texas. 1928	3.		
Friffin Auto Company Bro	chures, El Dorado, Arkansas.	1939, 1945, 1951.			
	ado, Arkansas. New York: Sand				
			1005		
iebs, Chester H. Main Str	eet to Miracle Mile. Little, Bro	wn and Company, Bosto	n.1985.		
Mary Jo Oliver, owner of t	he property. El Dorado, Interv	view by Amy Bennett, 12	January 200)1.	
0. Geographical Data					
v. Geographical Data					
Acreage of Property	Approximately 3.75 acres.				
UTM References Place additional UTM reference	s on a continuation sheet.)				
1 15 531465	3674420		3	- F-A	Northing
Zone Easting	Northing		Zone 4	Easting	Northing
				See continuation sheet	
Commencing at the South South line of Locust Stree thence northwesterly alon	property on a continuation sheet.) west Corner of Block 20 of the t for a point of point of beginn g said wire fence 123.0 feet; th i.0 feet; thence North 74 degree ing, said tract being a part of L	ence south along wire fe	et; thence So nce and fenc et: thence No	e extended 59.0 forth 310.0 feet; th	eet; thence West ence East 121.0
	ere selected on a continuation sheet.)				
The nominated property i	ncludes the entire parcel histor	ically associated with the	Griffin Aut	o Company.	
11. Form Prepared By					
name/title Amy Benne	ett/Survey Historian				
	s Historic Preservation Program	m	date	3/14/01	
	0 Tower Bldg., 323 Center Str		telephone	(501) 324-98	74
city or town Little Re		state	Arkansas	zip code	72201
21.7 01 10 11.11					

Griffin Auto	Company	Building	
Name of Proper	tv		

United States Department of the Interior National Park Service

National Register of Historic Places Continuation Sheet

Section number	7	Page	1

SUMMARY

The Griffin Auto Company Building is located at 117 E. Locust, only two blocks from El Dorado's Courthouse square and within three blocks of all major highways. Its boxy, symmetrical massing is divided into three sections: a filling station, showroom, and maintenance/storage area. The open-drive filling station is the most ornamental section and is given a Mediterranean influence by the use of the terra cotta, tapestry brick and a blind arcade of colonnettes. Several original interior features distinguish the showroom including the tile floor, terra cotta mantelpiece, and the wrought iron balustrade with brass hand rail that graces the stairs and mezzanine. A barrel vaulted roof covers the more austere rear portion of the building, containing the service department, the maintenance areas, and the storage areas of the basement. Despite some deterioration and its adaptive reuse, the building looks much like it did when it opened in October 1928.

ELABORATION

Located at 117 E. Locust, the 1928 Griffin Auto Company Building is a fine example of a car dealership building of no particular architectural a genre, but with a discernible Mediterranean influence. The building's surface pattern ornamentation, and relatively lavish interior, applied to a rather boxy plan mark it as an architectural transition from the traditional "store front" showrooms to the streamlined "super service stations."

Despite its utilitarian usage, and reinforced concrete construction, the Griffin Auto Company Building makes use of a variety of surface ornamentation on its prominent elevations. The filling station portion contains the most decorative details including a glazed terra cotta blind arcade that wraps around two sides of the building, and buff/brown tapestry brick. Glazed white terra cotta blocks decorate the square columns that support the large openings for the car shelter. The area above the shelter is broken up into decorative horizontal bands that utilize tapestry brick, cornices of white terra cotta, and a blind arcade of Corinthian colonnettes.

The filling station and showroom are shielded from the elements by a flat roof covered by a built-up tar system behind a parapet. The walls above the open filling station are faced with tapestry brick and glazed terra cotta, whereas, the walls of the show room are plain red brick. This section rests on a continuous concrete foundation without a basement.

The barrel vault that covers the service department is hidden from view by a small raised parapet. A wood paneled garage door decorated by a pair of collonnettes and three brick arches visually links this portion with the filling station. Inside a metal truss ceiling allows for an interior clear of supporting posts. Large multi-paned metal windows and skylights help light the enormous space.

Griffin A	uto Comp	any Buildin	g
Name of D	mnerty		

United States Department of the Interior

National Park Service

National Register of Historic Places Continuation Sheet

Section number 7 Page 2

Underneath the service department is a full raised basement with massive reinforced concrete columns that give support to the upper story, and provide storage space.

Considering the variety of ownership, alterations to the building have been minimal. Exterior alterations consist of the replacement of some windows and the main door, the infilling of one showroom window, the removal of the original light fixtures on the car shelter ceiling, the elimination of the large glass and wood parts cabinet, and the removal of the gas pumps. Sometime between 1929 and the 1940s, a large wooden car parking garage with false brick front was constructed and then lost to fire.

Filling Station and Showroom

The north and east, or principle, elevations are visible from Locust and S. Jefferson Streets. Three large square columns and two pilasters frame the drive of the filling station. The area above the opening for the car shelter is broken up into ornamental horizontal bands. The decorative bands include a terra cotta cornice over the openings for the car shelter, a lattice pattern of tapestry brick, a string of terra cotta punctuated by corbels, a blind arcade of collonnettes with a variation of a basket weave pattern decorating the wall between them, and plain cornice of terra cotta topping the wall. Originally, metal exterior lamps were positioned on each exterior side of the massive square columns; however, today the only lamp that remains on the exterior of the building is over the garage door of the service area.

Underneath the car shelter, the walls are accented by tile wainscoting. The north wall is fenestrated by original metal eight-beside-eight casement windows, a large two-over-two window, and a pair of large stationary windows with transoms. Entry into the building is accomplished by two single-leaf brass doors and a modern aluminum and glass double-leaf door with a transom.

Interior of the Showroom

Early historic photographs of the showroom give a glimpse of an interior more akin to a hotel lobby. Decorative elements included tiled floors, marble baseboards, a beautiful wrought iron balustrade with brass hand rail, stenciled patterns along the ceilings, and even a set of wicker furniture positioned over an intricately patterned rug. In photographs from the late 1940s and early 1950s, the furniture is gone and replaced by additional cars and bouquets of flowers; however, the fixtures of the room remain intact.

The interior of the showroom offers high ceilings with a mezzanine on the east side. The tiled floors are peppered with motifs (oak leaf, fleur-de-lis, and flower just to name a few) that are very similar to the tile that graces the third floor of the Union County Courthouse. A wrought iron balustrade with brass rail makes an impressive outline for

Griffin	Auto	Company	Building	
Name of	Proper	tv		

United States Department of the Interior

National Park Service

National Register of Historic Places Continuation Sheet

Section number	7	Page	3	
Section number	,	1 ago	-	

mezzanine and stairs. Originally, the mezzanine housed offices and a large safe. Paperwork was transferred from one part of the building to the other through a pneumatic tube system. Currently, the mezzanine is used for storage and the rear of the showroom space is sub-divided by office partitions that do not reach ceiling height. Hanging from the ceiling are six operable Emerson ceiling fans that have consecutive engine numbers.

Both interior bathrooms were fitted with tile lined showers. The "Lady's Lounge" was the most lavish. The sitting area was decorated with a cozy gas log fireplace with a glazed terra cotta mantel. At some point in the past, the sitting area was converted into an office, and the mantel received a coat of white paint to cover the chips and stains to its original finish.

Interior of the Service Area

The large floor space of the service department is unbroken by structural supports, because of metal trusses and a barrel vaulted roof. The space is lighted by electric lights, several large metal frame windows on the south, east and west elevations and three skylights.

The basement area matches the dimensions of the service department. The majority of the space is open storage; however, part of the area is divided into three large vaults. According to oral tradition, one vault was designated for each of the three Griffin brothers.

East elevation

The east wall runs the entire length of the building. The wall is stuccoed except for the portion that rises above the roofline to form a parapet. On the parapet a ghost sign indicates the words "Griffin Auto Co." The fenestration on this elevation is composed of six-beside-six and eight-beside-eight casement windows with obscured wire glass panes. A small projection near the northeast corner accommodated an exterior restroom that now lacks both a door and a roof. Entry into the interior is gained by a flight of stairs leading to a double-leaf metal door. Heavy equipment and vehicles can be loaded into the service area by way of three large garage doors located along the south portion of this elevation.

Rear Elevation

The rear façade parallels the railroad tracks. The wall constructed of red brick, and a coating of stucco denotes the raised basement. The elevation is fenestrated on the first floor by four eighty-four-light metal windows with panes in the center that crank outward to allow for ventilation. One window has been infilled, but the rest are in relatively good condition. Below, the fenestration of the raised basement is composed of seven twenty-four-light metal windows. A large opening near the southeast corner of the basement provided easy access for railroad shipments of

Griffin Auto	Company	Building
Name of Proper	tv	

United States Department of the Interior

National Park Service

National Register of Historic Places Continuation Sheet

Section number	7	Page	4	

automobiles and other supplies. A photograph dating to the late 1940s or early 1950s shows a railroad tank car sitting on the tracks to the southeast of the building.

Ancillary Structures

East of the main building is an 8,000 square foot lot that once held a horse stable and riding. The 1929 Sandborn map shows a large gable roof horse stable sitting in the middle of the lot with a circular riding pen directly to the east. An aerial photograph from circa1945 also shows the roof horse stable and circular riding pen. By the time another aerial photograph was taken circa 1950, the ancillary structure has been removed and the space is filled by used vehicles and a small shed-roofed building. Since 1985 a large gable metal roofed open -sided structure has been used to store recreational vehicles and other equipment. This structure is non-contributing to this nomination.

Griffin	Auto	Company	Building	
Name of	Proper	ty		

Union County,	Arkansas
County and State	

United States Department of the Interior lational Park Service

National Register of Historic Places Continuation Sheet

Page	1	
	Page	Page 1

SUMMARY

The Griffin Auto Company Building derives its transitional architectural appearance from the application of traditional ornamentation onto a plan and construction type that solved the problems of selling and servicing automobiles. As the best example of a building designed as a full-service car dealership in the city of El Dorado, the Griffin Auto Company Building is being nominated under Criterion C with local significance. The building also qualifies under Criterion A for the role it played in automobile culture in Arkansas. The nomination is being submitted under the multiple property listing "Arkansas Highway and Transportation Era Architecture, 1910-1965" in conjunction with the historic context "Arkansas Highway History and Architecture, 1910-1965."

ELABORATION

The three brothers (William, Tom and Carl) who eventually founded the Griffin Auto Company came from North Carolina in 1899 and settled in Union County. They started a livery stable business. As Chester Liebs points out in Main Street to Miracle Mile, "These first dealerships. . . were eagerly snapped up by Main Street businessmen, especially those already engaged in selling and servicing horse-age transportation. Horse-less carriages went up for sale at livery stables, blacksmith shops, and carriage and bicycle shops across the county." In 1915, as the popularity of the automobile increased, the Griffin Brothers decided to branch out into the automobile business and became a franchise of the Ford Motor Company.

In 1926 (two years after the beginning of the oil boom), they gave up the franchise and developed an amusement park one mile east of El Dorado named Willow Lake. This venture did not last long though, and in the fall of 1927, the Griffin brothers began constructing the Griffin Auto Company Building on Locust Street at the south end of Washington Street. As stated in a brochure dated 1939, "This building was completed and the Griffin Auto Company reopened in October, 1928, with a filling station and automobile shop." Instead of re-securing the Ford franchise, the brothers chose to contract with Buick Motor Company. In 1931, they kept the contract Buick and added Chevrolet. They also secured many other lines of automobile products, and increased their business hours until they could boast:

"The Griffin Auto Company now stands ready at all times to serve the needs of the motoring public through any of its number departments with courteous attendants, factory trained mechanics, and the will to serve as its creed."

Griffin	Auto	Company	Building	
Name of	Proper	ty		

Union	County,	Arkansas	
County	and State		

United States Department of the Interior National Park Service

National Register of Historic Places Continuation Sheet


Section number 8 Page 2


The business also included an 8,000 square feet lot to the east of the main building. The space not only included a used car lot, but also a horse stable and riding pen. The stable and pen were used to sell, trade and buy horses. As indicated by promotional aerial photographs, the stable was removed in the late 1940s.


The Griffin Auto Company changed location circa1960, moving to the corner of West Avenue and Hillsboro. The businesses that utilized the building since that time made good use of the large space. The first business to relocate in the building was Turpin Wickes Building Supply. The next business to move into the Griffin Auto Company Building was Glenn Marine, which used the space to sell boats. Since 1982 the building as been owned by Kenneth and Mary Jo Oliver who own the El Dorado Glass and Mirror Company.

Significance


The Griffin Auto Company Building is the finest high-style car dealership building within the city of El Dorado. In spite of the alterations suffered, its tapestry brick, white terra cotta, and blind arcade combine with the other details to preserve its original architectural character and identity. For these reasons, the Griffin Auto Company Building is being nominated under Criterion C with local significance. The building also qualifies under Criterion A for the role in the played in automobile culture in Arkansas. The nomination is being submitted under the multiple property listing "Arkansas Highway and Transportation Era Architecture, 1910-1965" in conjunction with the historic context "Arkansas Highway History and Architecture, 1910-1965."






























Commence of the second of the



A STATE OF THE PERSON OF THE P



EL DORADO WEST QUADRANGLE ARKANSAS-UNION CO. 7.5 MINUTE SERIES (TOPOGRAPHIC) NW/4 EL DORADO 15' QUADRANGLE HAMPTON 25 MI. 92°37'30" 1 800 000 FEET CALION 9 MI. 33°15' 40' Nugulf/ Drive-in 167 Theate wage Disposal (15 210 000 FEET Municipal Solf Course El Dorado Country Club Fairground . 3677 Radio Oil Tower () Wello 23 EDMONDS Mellor Park 250-3676 Park hame Park Hugh Goodwin Hosp DORADO 218 28 26 Post Office I Griffin Auto Company Union Co., AR UTM Reference: 15/531465/3674420 ranch) 1 12'30" 10/ 35 T 17 S