

Haifa

Area of Jurisdiction and Residents December 2011



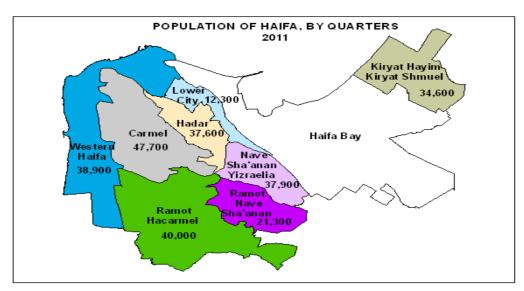
Land area of jurisdiction (sq.km)	65.2	
Population density (persons per sq.km)	4,146	
% of population of Israel	3.5	
Haifa population	270,300	100%
Jews and others	242,500	90%
Arabs	27,800	10%
Immigrants since 1990	61,200	22.6%
No.of households	105,200	

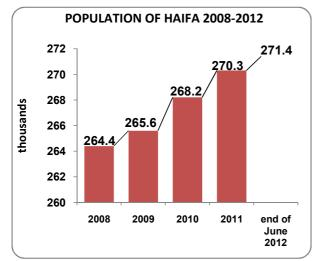
Climate

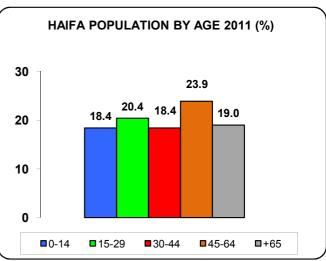
Multi-annual Average Temperatures (°C, 1999-2009)

Maximum (July) 28.8 Minimum (January) 9.5

Multi-annual Average Precipitation (1981-2010) 539 mm



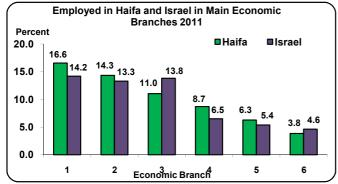


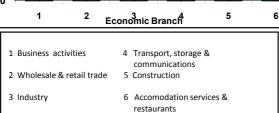


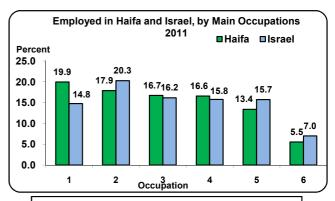
Data collected and processed by the Dept. of Research & Statistical Information, Strategic Planning and Research Unit, Haifa Municipality Additional information available at Haifa Municipal website: http://www.haifa.muni.il


Employment 2011

Total number of employed persons in Haifa in 2011: 172,200 (54% of them are residents of Haifa) Percent of unemployed persons of total civilian workforce in Haifa in 2011: 5.4%









Education (2011/12)

	No. of students
Municipal kindergartens	5,538
Elementary schools	21,093
Junior high schools	7,182
Senior high schools	12,105
Teacher training institutes (2010/11)	6,800
Universities & colleges (2010/11)	36,200

40% of aged 20+ in Haifa have an academic degree

Medical Centers

There are 3 university-affiliated research medical centers (Rambam, Bnai Zion, Carmel)

Highest Dipl		in the Large Cities	 Second or third academic degree
20.5%	12.4%	15.1%	■ First academic degree
19.7%	13.9%	24.6%	Non-academic
14.5%	23.4%	15.7%	secondary Matheulation certificate
20.1%	22.2%	20.9%	
12.0%		8.9%	Secondary school diplom
13.3%	19.7%	14.8%	Other diploma
Haifa	Jerusalem	Tel Aviv-Yafo	

Culture & Leisure

Municpal theatre, Symphonic orchestra, Educational Zoo, 19 municipal libraries

Museums: Haifa Museum of Art, Tikotin Museum of Japanese Art, National Maritime Museum, Haifa City Museum, Mane-Katz Museum, Museum of Architecture, Hecht Museum, MADATECH-Israel National Museum of Science 6 public beaches (2.7 km long) 59 sport halls, 54 sport fields, 236 public parks

Tourism 2011

Tourist hotels	12
Rooms	1,244
No. of Nights (thousands)	507.6
of which	
Nights by Israelis	53.3%
Nights by tourists	46.7%
% Bed occupancy	52.6%
% Room occupancy	68.1%

Port of Haifa 2011

3,503
203
12,332
10,239
288,724

Housing 2011

No.of apartments (thousands)	113.9
Avg. area of apt. (sq.m.)	81.9
Avg. no. of persons per apt.	2.4

Housing units under construction during the years 2006-2011*

Year	Units
2006	486
2007	424
2008	339
2009	370
2010	446
2011	1,065

* Source: Engineering Administration. Haifa Municipality

Data collected and processed by the Research and Statistics Information Department, Strategic Planning and Research Unit, Haifa Municipality Additional information available on Haifa Municipality website: http://www.haifa.muni.il