- 1. DUBLIN LAKE HISTORIC DISTRICT
- 2. Dublin, N.H. 03444. Cheshire County.
- 3. Historic district of occupied properties, both privately and publicly owned, comprised entirely of residences, seasonal cottages and two clubhouses.
- 4. Multiple Ownership. (See continuation sheets.)
- 5. Location of Legal Description. Same as overall nomination.

Town of Dublin Assessors Property Map and Lot numbers appear in upper right hand corner (Item #22) of all Individual Inventory forms.

- 6. Prior Surveys. Same as overall nomination.
- 7. Description. (See continuation sheets.)
- 8. Significance. (See continuation sheets.)
- 9. <u>Bibliographical References</u>. Same as overall nomination.
- 10. Geographical Data:
  - A. Acreage: 660 plus 239 water: 899
  - B. UTM References:

F	Z18	E738-050	N4756-495
G	Z18	E736-400	N4753-695
Н	Z18	E738-795	N4753-145
J	Z18	E739-600	N4754-725

#### C. Verbal Boundary Description.

The Dublin Lake District boundary generally follows a line uniformly setback 1000 feet from the shore of Dublin Lake (corresponding to the line extablished in the 1926 Conservation easement) with one indentation to accommodate the Dublin Village District boundary, and four additions to include architecturally and historically significant properties that were integral parts of the late 19th - early 20th century summer colony centered on Dublin Lake.

The boundary is as follows: Commencing at Route 101 at a point 1000 feet east of Dublin Lake, thence south and west on the 1000-foot setback line to the 390,000 East coordinate (N.H. Grid system), thence west along the 1520 foot elevation on the south side of Lone Tree Hill to the 387,800 East coordinate (N.H. grid system), thence again west on the 1000 foot setback line to its intersection with a line paralleling Old Marlboro Road at a distance of 600 feet to

#### 1. DUBLIN LAKE HISTORIC DISTRICT (page 2)

its south, thence westerly along said paralleling line to the western boundary of Mary McKee (6-7), then north on said boundary of Mrs. McKee to Old Marlboro Road, then west on the north curb of Old Marlboro Road to the western boundary of Peter Carleton, then due north on an arbitrary line to a point 700 feet north of Old Marlboro Road, then east on a line paralleling Old Marlboro Road at a distance of 700 feet to its north, to its intersection with the 1000 foot setback line, then north on the 1000 foot setback line to its intersection with Route 101, thence due north 800 feet on an arbitrary line from said intersection, and then due east on an arbitrary line to the eastern boundary of Martha A. Blagden (The Cantlin place, 6-59B), thence south on said boundary to the 1000 foot setback line, then easterly on the 1000 foot setback line to its intersection with a line paralleling the Old Harrisville Road at a distance of 400 feet to its west, then northerly along said paralleling line to the Dublin-Harrisville town line, then east on the town line to a point 600 feet east of the abandoned town road now used as the driveway for "High Wells" (property of Albert B. Wolfe), then southerly on a line paralleling said driveway and Old Harrisville Road (south of its intersection with the driveway) at a distance of 600 feet to their east, to the northern boundary of Frederick and Barbara Utley (6-50), then east along said boundary and south on the eastern boundaries of the Utleys and Gordon and Alice Van Campen (6-47) to the 1000 foot setback line, then east and south on the 1000 foot setback line to the northern boundary of Ellen Kennelly (15-20), then west on said boundary of Mrs. Kennelly to the intersection of Old Common Road and Old Pound Road, then across said intersection to the Old Town Pound, then along the northern, western and southern sides of the Town Pound to Old Pound Road, then south on the west curb of Old Pound Road to Route 101, then east on the north curb of Route 101 to the point of commencement.

Boundaries of the nominated district are indicated by black line on attached map. D. Boundary Justification

The composition of the Dublin Lake Historic District is based upon our architectural and historic resources inventory, careful physical observation, research into local zoning and property lines, and consultation with professional architectural historians, as well as town officials.

1926 Conservation Easement. At the suggestion of the NHHPO the boundaries as submitted November 1982 were reduced to conform more closely with the Conservation Easement of October 30, 1926, by which over 50 owners placed restrictive covenants in their deeds excluding commercial or non-conforming uses within 1000 feet of Dublin Lake. (This 1000 foot perimeter was extended in the 1967 Dublin zoning ordinance, to 1500 feet.)

Eligibility. The district was declared eligible 3/26/82 under the term "Latin Quarter" Historic District, defined by the 1000 foot perimeter, with a southern extension at the 1600 elevation line to include "Lone Tree Hill" (#110), the contributing 1900 Copley Greene house.

"Latin Quarter" is not a correct name for the district as a whole and is therefore not being used in this nomination. It applied only to the locale on part of the south shore of the lake--roughly from #108 through #116--and the term appears to have died out after 1900. (History of Dublin, page 609.)

#### DUBLIN LAKE HISTORIC DISTRICT (page 3)

1000 Foot Perimeter. While recognizing the pioneering significance of the 1926 Easement and the usefulness of the 1000 foot perimeter as a guideline, a rigid adherence to it does not represent an accurate edge for an integrated historic district. (The line, in fact, was an arbitrary one, devised after the district's period of greatest significance and its purpose was not recognition of historic properties or their evolutionary growth pattern.) This evolutionary pattern of historical and architectural development in the lake area, reflected in Dublin's unique concentration of late 19th and early 20th century resort styles, in combination with the cultural evolution of its artistic and intellectual community and its outstanding scenic qualities, were the determining factors in drawing district boundaries.

Consideration was also given to the "unspoiled" visual aspects, the wooded hillsides interspersed with occasional open fields, that are common to the area within the 1000 ft. line, as well as large areas beyond it (nearly the whole western half of Dublin except for portions of Route 101).

Five variations, therefore, were made in the 1000 ft. perimeter line, including the "Lone Tree Hill" southern extension (already declared eligible) but with a slight variation in the elevation line, from 1600 to 1520 ft. (as there is a "switchback" in the higher line). The other 3 extensions and 1 indentation are justified as follows:

- 1. Eastern indentation to leave the Town Pound (#90) and a small area east of the Old Pound Road (comprising part of the "minister's lot") in the Village Historic District, because of the strong historical identification of these elements with the early evolution of the Dublin village/Old Common settlement, and because of little visual significance to the Lake District.
- 2. Old Marlborough Road extension (southwest) with setback lines to encompass contiguous properties that formed an integral part of the cultural and architectural development of the lake area summer colony, including: "Redwood Cottage" (#123 1873), oldest surviving house associated with the summer resort, and later with historian Ernest Henderson; Architect Henry Vaughan's "The Thistles" (#126 1888) built for composer George Luther Foote the same year as such comparable cottages as Peabody & Stearns' Leighton house (#131) or artist Abbott Thayer's house (on site of #116-A); "Road's End" (#125 1900) built for architectural historian John Osborne Sumner, and stylistically related to the C. A. Platt houses in the district (#107 & 135); and Prof. Henderson's "Owlwood" (#122 1902) and studiocottage (#121 1912) both in the cultural context of the district.
- 3. Daniel K. Catlin House extension (northwest). The 1000 ft. line comes to within a few feet of this house. This property (#135 1908) is not only an integral part of the Catlin family estate complex (#133, 133-A, 134), still remaining in the same family, but is an outstanding example of Charles A. Platt's union of Georgian Revival and Italian Renaissance styles, built at the peak of the Dublin Lake summer colony. The edge has been drawn to include its beautifully integrated landscaping of terracing and open slopes to the west of the house.

#### DUBLIN LAKE HISTORIC DISTRICT (page 4)

4. Old Harrisville Road extension (north), with setbacks east (600 ft.) and west (400 ft.) of the road, comprises the oldest summer colony settlement in Dublin and is thus essential to the integrity of the district if any sense of cultural or architectural continuity is to be observed. It encompasses the properties of the inter-related Boston families who pioneered the colony and built its first summer cottages: Mrs. J. S. C. Greene (site of first summer cottage 1872), Gen. Crowninshield (#139 - 1878) whose property extended north to the Harris-ville town line; and the Osgood family, in whose "Flint Cottage" (#138 - 1878) may be seen an unaltered example of the earliest vernacular summer architecture. Furthermore, the spread of the colony in the 1880's to the south shore ("Latin Quarter") and along the north side is directly traceable to their influence, and thus this locale may be seen as the "seedbed" of the Dublin summer resort.

This cultural and architectural association is reinforced by later summer homes identified with key figures in the Dublin Lake resort community. They include sculptor George Gray Barnard (studio at #138); poetess Amy Lowell (owner of #139, 1900-1925); artist Martha Silsbee, whose 1913 house (#141) shares the same Italianate influences as her cousin Corinna Smith's "Loon Point" (1112); biographer Mrs. Schuyler van Renssalaer and Ambassador von Sternberg, tenants at Eugenia Frothingham's "High Wells" (#142), one of the colony's outstanding architectural examples with strong stylistic similarities to #131 and 133. The Coolidge house (#140) is of the same Georgian Revival style and scale--and probably by the same architect (C. A. Platt)--as #107 and #135.

Further reinforcing this identification with the Lake District as a whole are such visual elements as the same "unspoiled" natural topography of woodland and hillside and the views to the lake and mountain from nearly all these houses.

The contributing buildings in this extension were declared eligible under the designation "Beech Hill Summer Home District" (5/21/82). However, designation of this locale as a separate "Beech Hill" district—based upon a collection of summer homes in isolation from the lake area as a whole—is superfluous, as it both fragments the "summer colony" and disregards its historic evolutionary patterns and its collective cultural and architectural fabric. The north extension, therefore, embodying this locale and representing the "roots" of the summer colony, is essential to the integrity of the Lake District.

The boundaries of the north extension, reaching the Harrisville Town Line on the north (the limit of this Multiple Resource area), and the setback lines from Old Harrisville Road, 600 ft. on the east and 400 ft. on the west, are closer to the contributing buildings (and thus contain less vacant land) than those declared eligible under the so-called "Beech Hill" district (1000 ft. on the east and up to 1600 ft. on the west). The exception on the east of a nearly right-angle "jog" following the Crowninshield-Utley (#139) property line, is identical to that declared eligible under the "Beech Hill" designation.

(The arbitrary boundary lines used in extensions #2 Old Marlborough Road, and #3 Daniel K. Catlin house, and #4 Old Harrisville Road were drawn to include the contributing buildings and their immediate grounds and adjacent natural setting, but exclude over 100 acres of vacant land on the same properties. These vacant back areas do not contribute significantly to the character of the district.)

Dublin Lake District page 5

# 4. Ownership:

## DUBLIN LAKE DISTRICT

# List of Properties and Owners

(Note: All addresses - Dublin, N.H. 03444 Except where stated)

Map		•
No.	NAME OF PROPERTY	<u>OWNER</u>
106	Dublin Lake Club c 1901 Lake Road East	Dublin Lake Club % David Howe, Pres.
106A	Town Cemetery & Hearse House Old Common Rd/Old Pound Rd/Rte. 101	Town of Dublin P.O. Box 277
106B	Boathouse Rte. 101	Beech Hill Hospital, Inc. P.O. Box 254
1060	Dublin Women's Club Rte. 101	Dublin Women's Club P.O. Box 121
i 06 D	Boathouse Off Rte. 101	Russell & Glenna Eaves P.O. Box 143
106E	Boathouse Off Rte. 101	Louise Shonk Kelly P.O. Box 83
106 F	Boathouse Off Rte. 101	Paul Lehmann Trust P.O. Box 77
1066	Boathouse Off Rte. 101	Aimee Lamb 310 Berkeley Street Boston, Mass. 02116
106H	Boathouse/Shed Off Rte. 101	Dublin School
106 I	Boathouse Off Rte. 101	Peter Carleton Indian Mountain School Lakevile, Conn. 06039
106J	Lake Shore Off Rte. 101	Elizabeth Pool P.O. Box 276
106K	Boathouse Off Rte. 101	Mary Brush Clark Estate % Hill & Barlow Trust & Estates Dept. 225 Franklin Street Boston, Mass. 02110

<u>No.</u>	NAME OF PROPERTY	OWNER
107	SKyhill & barn c 1898 Lake Rd. East	Jane S. Young P.O. Box 281
107A	T.H. Cabot Land (6-18) Lake Rd. East	T.H. Cabot P.O. Box 137
107B	Wykeham-Fiennes House c 1953 Lake Rd. East	Mrs. Rufus Hale 983 Memorial Dr. Cambridge, Mass. 02138
107C	Boathouse Lake Rd. East	Jane S. Young P.O. Box 281
107D	The Match Box 1891-92 Lake Rd. East	Ellis Hanson P.O. Box 41
107E	Gowing-Lee Cottage 1894 Lake Rd. East	Henry & Joan Lee 90 Mt. Vernon St. Boston, Mass. 02108
107 F	Jolley Cottage Lake Rd. East	Elmer Jolley 180 Meadowbrook Rd. Weston, Mass. 02193
1 0 7G	Seaver-Fletcher House c 1955 Lake Rd. East	Georgia Seaver Fletcher Lake Rd.
108	Glimpsewood c 1890 Lake Rd. East	Mrs. C. Ervin McKeen 4 Governor Sq. Peterborough, N.H. 03458
108A	Hampers land (6-15) Lake Rd. East	Dr. Constantine Hampers P.O. Box Z
108B	2 Lake Shore lots (11-1 & 10-18) Lake Rd. East	Dublin Lake Club % David Howe, Pres.
1080	Lake Shor€ (10-16) Lake Rd. South	T.H. Cabot P.O. Box 137
108D	Lake Shor <b>c</b> (10-17) Lake Rd. South	P.W. Trumbull P.O. Box 351 Boston, Mass. 02101
108E	Lake Rd. South	William & Susan Barker P.O. Box 101
108 F	Boathouse Lake Rd. South	Luette S. Eaton Susan R. Von Stade P.O. Box 107

No.	NAME OF PROPERTY	OWNER
109	Hill Cottage 1882 Lake Rd. South	Nathan F. & Perry Anable Alice A. Root P.O. Box 226
109A	Hewitt House 1966 Lake Rd. South	Peter & Luan Hewitt 8 Jenckes St. Providence, R.I. 02906
109B	Barker House 1953-54 Lake Rd. South	William & Susan Barker P.O. Box 101
110	Lone Tree Hill 1900 Off Lake Rd. South	F. Coit Johnson P.O. Box 396
111 .	Belle Greene House c 1915 and land (10-22) and	Lyneham Croker Trustees Kendall F. Mills, Esq. 73 Tremont St. Room 1034 Boston, Mass. 02108
111A	Lilac Cottage c 1900 Off Lake Rd. South	Eunice Crocker Wold P.O. Box E
1118	Augustus Crocker House 1965 and land (10-23A) and land there (1965) Lake Rd. South	Dr. Augustus & Julie Crocker Lake Rd.
112	Loon Point c 1896-1903 Lake Rd. South	Samuel W. & Jessie Hale P.O. Box 509 Islamorada, Fla. 33036
	S.W. Hale House at Loon Point 1975 Lake Rd. South	Samuel W. & Jessie Hale P.O. Box 509 Islamorada, Fla. 33036
1126	Boathouse Lake Rd. South	Mr. & Mrs. H.S. Payson Rowe 110 Coolidge Hill Rd. Cambridge, Mass. 02138
112 <b>D</b>	Boathouse Lake Rd. South	C. Richard Mac Grath 213 E. 62nd St. New York, N.Y. 10021
112 <b>E</b>	Boathouse Lake Rd. South	Peter Brooks P.O. Box 99
●112 <b>F</b>	Bathhouse <del>kake shore</del> (10-6) Lake Rd. South	George B. Foote P.O. Box 405
( <sub>112-B</sub>	Bathhouse & Lakeshore (10-10,10-11 Lake Rd. South 10-12	Contoocook, N.H. 03229 Dr. Augustus Crocker Lake Road

No.	NAME OF PROPERTY	OWNER
112 <b>6</b>	Lake shore (10-5) Lake Rd. South	Dr. William Glenn 685 Forest Rd. New Haven, Conn. 06515
112 <b>H</b>	Boathouse (10-4) Lake Rd.South	C.R. Trowbridge P.O. Box A
112 <b>T</b>	Lake shore (10-3) Lake Rd. South	Mr. & Mrs. Clinton B. Yeomans P.O. Box 314
112 <b>J</b>	Lake Rd. South	Mary Brush Clark Estate % Hill & Barlow Trust & Estates Dept. 225 Franklin St. Boston, Mass. 02110
112 <b>K</b>	Boathouse (10-1) Lake Rd. South	A.R. James Gla <b>nd</b> or, County Cork, Ireland
113	Skywood/Mrs Greene 1882 Lake Rd. South	Mr. & Mrs. H.S. Payson Rowe 110 Coolidge Hill Rd. Cambridge, Mass. 02138
114	Spruce House 1890 Lake Rd. South	Mr. & Mrs. H.S. Payson Rowe 110 Coolidge Hill Rd. Cambridge, Mass. 02138
114A	Kinyon land (6-13) Off Lake Rd. South	Charles W. Kinyon Dorothy Kinyon 34 Browns Grove Scotsville, N.Y. 14546
115	Caldwell-Troupe House 1882/1911 and Studio-Barn Lake Rd. South	C. Richard Mac Grath 213 E. 62nd St. New York, N.Y. 10021
116	M.A. Greene House & Studio-Barn 1882/1890 Lake Rd. South	Mr. & Mrs. Clinton B. Yeomans P.O. Box 314
116A <sub>.</sub>	A.R. James House c 1952 Off Lake Rd. South	A.R. James Gl <b>and</b> or, County Cork, Ireland

N	Λ	
11	U	

### NAME OF PROPERTY

# OWNER

	Note: Numbers 117-119 are being by their owners under the	g nominated separately e Morse Farm Complex.
117	Outlet Farm/Morse Homestead 1760/1822. (Includes the Farm Cottage c 1930 Lake Rd. South	Louisa C. Spencer Grenville Clark, Jr. 133 E. 64th St. New York, N.Y. 10021
117A	Clark Lake shore (9-3) Lake Rd. South	Grenville Clark, Jr. 125 High St. 11th Flo Boston, Mass. 02110
117B	Spencer Lake shore (9-2) Lake Rd. West	Louisa C. Spencer 133 E. 64th St. New York, N.Y. 10021
117C	Spencer land (9-4) Lake Rd. West	Same as above
117 D	small Bridge, at outlet 1912	Town of Dublin
118	Peter Morse Homestead 1793 Lake Rd. South	Louisa C. Spencer 133 E. 64th St. New York, N.Y. 10021
119	Old Grist Mill 1767 Lake Rd. South	Same as above
120	Five Maples 1793 Old Marlboro Rd.	Same as above
121	Henderson Cottage 1912 Old Marlboro Rd.	Frances Henderson 34 Bradbury St. Cambridge, Mass. 0213
121A	Edith Henderson Studio c 1970 Old Marlboro Rd.	Edith Henderson Same as above
122	Owlwood 1902 Old Marlboro Rd.	Peter & Esther Brooks P.O. Box 99
123	Redwood Cottage c 1873-74 Old Marlboro Rd.	Mr. & Mrs. Julien McKe P.O. Box 196

No.	NAME OF PROPERTY	OWNER
	Note: Number 124 is no longer i	n the district boundaries.
124	Morse Sawmill c 1765 Off Old Marlboro Rd.	Frances & Edith Henderson 34 Bradbury St. Cambridge, Mass. 02138
125	Road's End 1900 Old Marlboro Rd.	Peter Carleton Indian Mountain School Lakeville, Conn. 06039
126	The Thistles 1888 Old Marlboro Rd.	C.R. Trowbridge P.O. Box A
127	Pinehurst 1886 Mauran Rd. (Off Lake Rd. West)	Herbert <del>Lisabel</del> Pratt P.O. Box 240
127A	Boat Landing (12-9) and Conservation Land Lake Rd. West	Town of Dublin P.O. Box 277
128	Homewood Farm house : 1899 Mauran Rd. (Off Lake Rd. West)	Mrs. Herbert <del>&amp; Isabel</del> Pratt P.O. Box 240
129	Bangs/Lionberger Cottage 1887/1899 Mauran Rd. (Off Lake Rd. West)	Same as above
130	Homewood 1900 Lake Rd. West	Mr. & Mrs. John Reiss P.O. Box 284
130A	Boathouse Lake Rd. West	Same as above
1 30B	Von Stade House, shed & land (12-4) Lake Rd. West	Mr. & Mrs. F.S. Von Stade, Jr. P.O. Box 268
1300	Boathouse & lake shore (12-6) Lake Rd. West	Same as above
1300	Wright House Lake Rd. West	Mr. & Mrs. Thomas P. Wright P.O. Box 100
130E	Lake shore (13-5) Lake Rd. West	Same as above
131	Redtop/Morelands 1888 Lake Rd. West	Loring Catlin 51 Clapboard Ridge Rd. Greenwich, Conn. 06830

No.	NAME OF PROPERTY	OWNER
131A	Brewster Cottage Lake Rd. West	Richard Mika Country Living 170 Main St. Salem, N.H. 03077
131B	Boathouse Lake Rd. West	Same as above
132	1831 Brick House 1831 Lake Rd. West/Rte. 101	Gen. Isaac D. & Julia White P.O. Box X
132A	Boathouse Lake Rd. West	Same as above
132B	Dark Pond land (6-61) Off Lake Rd. West	Dark Pond, Inc. P.O. Box 100
133	Cotlin House & Barn 1889 Lake Rd. North (Rte. 101)	Mrs. Thomas P. Blagden Lakeville, Conn. 06039
133A	Blagden Studio, Cottage & Land (6-59) Lake Rd. North (Rte. 101)	Mrs. Thomas P. Blogden Mrs. Anne Blodgett Lakeville, Conn. 06039
133B	2 Blagden Boathouses Lake Rd. North (Rte. 101)	Mrs. Thomas P. Blogden Lakeville, Conn. 06039
134	Parker Barn & Cottage 1883 Lake Rd. North (Rte. 101)	Benton Grant, Jr. 25 Orchard Dr. Saďdle River, N.J. 07458
135	D.K. Catlin House c 1889 Off Lake Rd. North (Rte. 101)	Mrs. Benton H. Grant 126 Chestnut Hill Rd. Stanford, Conn. 06903
135A	Land (6-59 F) Lake Rd. North (Rte. 101)	Same as above
1 36	Owl's Nest 1884 Meryman Rd.	Eugenia K. Latchis Meryman Rd.
136A	Lochstead & barn Meryman Rd.	Same as above
137	Fair <b>v,</b> iew 1885 Meryman Rd.	Mrs. Richard Meryman P.O. Box 236
137A	Buck House Meryman Rd.	Richard Buck P.O. Box 311

No.	NAME OF PROPERTY	OWNER
138 ·	Flint Cottage c 1878 Old Harrisville Rd.	Charles & Aline Cook Old Harrisville Rd.
138A	Boathouse Lake Rd. North (Rte. 101)	Justine Eaton Old Harrisville Rd.
138B	Boathouse Lake Rd. North (Rte. 101)	Louise Thoron Mac Veagh % Mrs. V.I. Toumanoff 3313 O St. NW Washington, D.C. 20007
1380	Boathouse Lake Rd. North (Rte. 101)	Frederick & Barbara Utley P.O. Box 386
138D	Boathouse Lake Rd. North (Rte. 101)	Lucy Stein <b>e</b> rt P.O. Box 164
138E	Lake shore lots (14-8,9) Lake Rd. North (Rte. 101)	Eugenia K. Latchis Meryman Rd.
138 F	Lake shore lot (14-7) Lake Rd. North (Rte. 101)	Mrs. Richard Meryman P.O. Box 236
138G	Lake shore lot (14-6) Lake Rd. North (Rte. 101)	Richard Buck P.O. Box 311
138Н	Boathouse Lake Rd. North (Rte. 101)	Mrs. Lucius Thayer 27 Estabrook Rd. W. Newton, Mass. 02165
1381	<b>3</b> Lake shore lots (14-1, 4,3) Lake Rd. North (Rte. 101)	Dublin Lake Club % David Howe, Pres.
138J.	Boathouse Lake Rd. North (Rte. 101)	Dr. James Meath P.O. Box 257
139	Crowninshield-Lowell House 1878-83 Off Old Harrisville Rd.	Frederick & Barbara Utley P.O. Box 386
139A	Land only (14-16) Old Harrisville Rd.	Nancy Burrage 10 Sibley Ct. Cambridge, Mass. 02138
139B	George Stewart House Old Harrisville Rd.	Gordon & Nancy Van Campen P.O. Box 242
139C	Land only (6-47A) Old Common Rd.	Marietta Dewey 23 Chemin des Etroubl 1213 Onex Geneva, Switzerland

# 

<u>No.</u>	NAME OF PROPERTY	OWNER
1 39 D	Land only (6-47B) Old Harrisville Rd/ Common Rd.	Gordon & Nancy Van Campen P.O. Box 242
139E	Land only Old Common Rd.	Mark & Rebecca Young 1694 Beacon St. Brookline, Mass 02146
139 F	Sewall/Mann land Old Common Rd.	John O.B. Sewall 6314 Evermay Rd. McLean, Va. 22101
140	Coolidge House 1900 Old Harrisville Rd.	Franklin & Mary Ellen Moore Redtop Farm Southampton, N.Y. 11958
140A	Barnstable Old Harrisville Rd.	Same as above
140B	Lucy Steinert House Old Harrisville Rd.	Lucy Steinert P.O. Box 164
141	Rolf-Silsbee House 1887-1913 Old Harrisville Rd.	Yankee, Inc. Main St.
141A	Land only (6-52) Old Harrisville Rd.	BTS Trust % Lorna S. Trowbridge P.O. Box A
142	High We <b>U</b> s 1899 Off Old Harrisville Rd.	Albert B. Wolfe 28 Bradbury St. Cambridge, Mass. 02138
143	Rand House, Barn 1917 / and Cottage Old Harrisville Rd.	Frederick & Justine Eaton Old Harrisville Rd.
143A	Land only (6-56) Old Harrisville Rd.	Same as above

#### DUBLIN LAKE HISTORIC DISTRICT (page 14)

#### 7. Description:

The Dublin Lake District embraces the area surrounding Dublin Lake and extends along the Old Marlborough and Old Harrisville Roads. It contains some 45 architecturally and historically significant buildings (plus compatible outbuildings and some 10 contributing small boathouses), forming a homogeneous collection of late 19th and early 20th-century resort architecture. All the nominated buildings—with a few exceptions as will be noted—were constructed as summer "cottages" between the late 1870's and the mid-1920's. The Victorian era Shingle Style and the Georgian Revival Style predominate, both in vernacular forms and in more elaborated variants drawn from historical sources. While some of the houses have been "updated" (for example, shingle surfaces painted white), few have undergone major alterations, other than conversion to year-round use. (About half are now year-round residences.) The district is entirely residential, except for the Dublin Lake Club (#106 - 1901) open in the summers only, the small seasonal lakeshore bath and boathouses, and the small 18th-century Eli Morse Grist Mill.

This last named structure is among the few contributing exceptions to the district's summer cottage architecture. The others are the 1822 brick Morse Homestead at "Outlet Farm" and its complex of outbuildings (#117-119), the adjacent small frame Peter Morse farmhouse (#120 - 18th c.), and the 1831 brick Gleason - I. D. White farmhouse (#132).

The district comprises what is commonly regarded as the most scenic area of Dublin, with spectacular views of Mount Monadnock, its foothills, and the lake itself. The area is heavily wooded with indigenous hardwoods and evergreens, and most of the houses are located in the woods and on the slopes at irregular distances back from the roads. They are nearly all sited for maximum privacy and for picturesque views of the lake and mountain. Few are fully visible in summer. There are intervals of open rolling fields on the west side of the lake and along the Old Marlborough and Old Harrisville Roads.

The density of the district is irregular, varying from the widely-spaced properties (of almost estate-like proportions) on large acreage, mostly on the west, to the more modest cottages, on 2 or 3 acres, largely on the east and south.

The district also includes trails to Mount Monadnock, which commence within the area; walled and formal gardens adjacent to some of the houses (though most of these are now abandoned, simplified or reduced in scale); the outdoor Italian theatre (Teatro Bambino) at Loon Point (#112); and a dam at the outlet of the lake.

Intrusions. There are presently no architectural intrusions in the district, but N.H. Route 101 bisects the district and runs the length of the north shore of the lake. The heavy traffic it has generated in recent years unquestionably constitutes an intrusive effect on what was heretofore a secluded place of quiet sylvan beauty.

Arrangement and Numbering. All buildings in the district, as well as separately owned parcels of land (with no buildings), are addressed in the accompanying individual survey forms, numbers DLD 106 through DLD 143. Numbers without letter suffixes all designate contributing properties. Non-contributing properties were added later, and thus have suffixed numbers (109-A, 138-B, etc.). There are, however, among these added properties some smaller, less visually obvious buildings, which on re-examination were evaluated as contributing on the basis of architectural style, period and integrity. These additional contributing

#### DUBLIN LAKE HISTORIC DISTRICT (page 15)

buildings are:

107-D. "The Matchbox"

107-E. Gowing-Lee Cottage

133-A. Catlin estate outbuildings

136-A. The Barn at Lochstead

140-A. "Barnstable"

143-A. The Barn at Eaton-Rand place.

Also the following small boathouses:

106-B through 106-K. Complex north of the Dublin Lake Club, the 3 largest of which date to c. 1910.

107-C. Young boathouse

130-A. "Homewood" boathouse

131-B. Leighton-Brewster boathouse

133-B. Catlin estate boathouse

Also contributing is the Town Cemetery and small "hearse house" (106-A). Wooded and open land areas (with no buildings) in separate property lots may be regarded as contributing to the visual character and feeling of the district and part of its natural scenic background. These include 107-A; 108-A through 108-E; fractional acres in the 112-B - 112-J complex: 117-A - 117-C; 127-A; 130-E; 132-B; 135-A; 139-A; 139-C - 139-F; 141-A; 143-A.

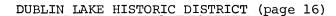
Contributing Properties. On the individual forms, contributing properties are treated as a whole, that is, the main house and outbuildings are addressed together and given a single number — rather than outbuildings being enumerated separately (unless they are on a separate property lot). For example, #106, Dublin Lake Club includes the main clubhouse as well as the smaller outbuildings or 107, "Skyhill" covers the main house and the barn and studio cottage.

Boat and Bathhouses. Bordering Dublin Lake are approximately 30 small structures (many no larger than a small tool shed), nearly all of dark stained or weathered wood surfaces, and often hidden by trees (and thus unobtrusive). Many are owned by persons living outside the district and could not be addressed as outbuildings. As they fall into contiguous groups, however, the best solution seemed to be to handle them as small complexes, with an overall summary on the inventory sheet, plus brief descriptions and ownership of each given on continuation sheets. The few exceptions (immediately across the road from the main property) have been treated individually.

These complexes, along with some tiny contiguous vacant lakeside lots, fall into 4 groups: 106-B through 106-K on the east shore; 108-B through 108-F, and 112-B through 112-J on the south shore; and 138-A through 138-J on the north shore.

Non-Contributing Properties. While these small bathhouse groupings are expressions of the evolving Dublin Lake summer colony, are built of natural wooden materials, and are largely inconspicuous amongst the wooded terrain, their size and lack of any well-defined architectural style make them mostly non-contributing, except for the 106-B - 106-K group. See individual forms.

Non-contributing also are approximately 17 recent summer and year-round houses, built since World War II, of which 14 are new, 2 are reconstructed in an altered style (#107-F and 114-A), and 1 has a large modern addition and outbuilding (#111-A). The character of these properties has not changed to any extent since the district's period of significance.



It is noteworthy, however, that rather than having an intrusive effect, these buildings fit into the established evolutionary patterns of the summer colony—in their ample scale, in careful siting in secluded areas with views of lake or mountain, in use of wooden materials and architectural styles contemporary to the period, and in the employment of architects to design most of the houses. They range from the formal Neo-Georgian of designer T. H. Cabot's Wykeham-Fiennes house (#107-B), to the modernist styles of Boston architect James Hopkins (#111-A), Harvard-trained A. R. James (#109-B, 116-A, 130-B), Connecticut architect Willis Mills (#112-A), or the avant-garde "Shed Roof Vernacular" of Cambridge architect Allen More (#130-D). (This prevalence of new designs by architects extends as well to additions and remodeling of older contributing buildings by post-modernist architects Robert A. M. Stern [#131] and Richard Monahon [#141 and the barn at #107]).

Furthermore the majority of these houses have been built by families long identified with the Dublin summer colony, some going back a century, thus tending to reinforce the cultural continuity of the district.

Non-contributing houses, all addressed individually, and in numerical sequence, are as follows:

		·
107-B 107-F	Wykeham-Fiennes house Jolley cottage	Lake Road, east
107-G	<b>4</b> 5	п
109-A	"Tree House"	Off Lake Road, south
109-B	Barker house	п
111-A	"Lilac Cottage"	tt
111-B	"Crockern Tor"	11
112-A	S. W. Hale house	Lake Road, south
114-A	Kinyon House	Off Lake Road, south
116-A	A. R. James house	н
121-A	Edith Henderson cottage	Old Marlborough Road
130-B	"Crow Hill"	Lake Road, west
130-D	Wright house	· 11
136 <b>-</b> A	"Lochstead" (house)	Lake Road, north (101)
137-A	Buck house	Meryman Road
139-B	George Stewart house	Old Harrisville Road
140-B	Lucy Steinert house	11

#### 8. Significance

The Lake District comprises the heart of the Dublin summer colony which developed and flourished from c. 1875 to the onset of the Great Depression, c. 1930. It is set in an area of remarkable scenic beauty on the hilly approaches to Mt. Monadnock, and contains an exceptional collection of well-preserved late 19th and early 20th-century summer cottage architecture, much of it the work of nationally known architects. Furthermore it is identified with many notable figures in American literary, political and artistic life who summered here in the period. Despite the recent intrusion of heavy traffic on State Route 101, the alteration of some buildings and the loss of others, the district retains today the physical characteristics and much of the ambiance of



#### DUBLIN LAKE HISTORIC DISTRICT (page 17)

its period of greatest significance. (It continues to attract a permanent though somewhat reduced summer population, and most of the "winterized" houses are occupied by families of former summer residents.)

Until the last quarter of the 19th century, the district was almost entirely agricultural, consisting of a handful of large widely-spaced farms around the lake and its access roads. Of these farms, only 3 remain: the Peter Morse cottage (#120 - 1793); the brick Federal-Greek Revival Gleason-I.D. White farmhouse (#132 - 1831); and the Federal style, hipped-roof, brick Mores Homestead (#117 - 1822) at Outlet Farm. The last also comprises what is possibly the earliest surviving building in Dublin--now the 1-story frame west wing-said to have been build c. 1760 by Alexander Scott. The Morse Homestead, opened to summer boarders in 1857, is also the district's only surviving building identified with the thriving summer boarding house period (c. 1850-1880) which preceded--and led to--the development of the permanent summer colony.

But the district's overriding importance is manifested in the concentration of summer cottage architecture perhaps unequalled in the state.

Although the first summer cottage of 1872 (built on the north side of the lake by Mrs. J. C. Copley Greene) is no longer standing, the earliest phase of this architecture is represented by nearby Flint Cottage (#138 - 1878) in a simple vernacular style and Greek Revival in feeling. The earlier portions of the neighboring Shingle Style Crowninshield-Lowell house (#139), built the same year, also reflect this phase, as does the main block of "Redwood Cottage" (#123).

From this small nucleus on the lake's north side, the summer colony expanded rapidly during the decade of the 1880's. Its first impetus came in 1882 by the sale of the large Phillips Farm (almost the whole south shore) to Mrs. Greene, who that year began building the summer cottages that were to become known as the "Latin Quarter." The Latin Quarter, named for its concentration of artists and writers, reflects the local vernacular style in its earliest dwellings (e.g., "Hill Cottage" #109), but the architecture quickly evolved into characteristic Victorian Shingle Style modes as the decade progressed. Among its builders and leaders were author-musician Margaret Pearmain Osgood (#115 - 1882 and #113 - 1890); painter-naturalist Abbott H. Thayer (1888 - house now gone); Col Thomas Wentworth Higginson, the literary biographer (#108 - 1890); the artist Joseph Lindon Smith at Loon Point (#112 - begun in 1890); and explorer-geologist Raphael Pumpelly.

Almost simultaneously, development occurred elsewhere around the lake, as represented, for example, by the massive, fully-developed Shingle Style Leighton-Brewster House (#131 - 1888), and the monumental proto-Georgian Revival Catlin house (#133 - 1890), both designed by Peabody & Stearns; and "The Thistles" (#126 - 1889) designed in the Shingle Style by English-born architect Henry Vaughan.

After a lull in building activity during the 1890's--due to economic depression--came a resurgence at the turn of the century and lasting for a decade. This period introduced a more cosmopolitan architecture, often on a grand scale



#### DUBLIN LAKE HISTORIC DISTRICT (page 18)

and characterized by historically correct detailing from Classical, Renaissance and Tudor sources. It is apparent in such examples as the elaborated and picturesque Shingle Style of "High Wells" (#142 - 1899); or J. L. Mauran's "Homewood" in the Shingle Style with Tudor and Gothic motifs (#130 - 1901).

The Georgian Revival style, fully fledged, and with Italian Renaissance overtones appears in Joseph Lindon Smith's Loon Point house of 1903 (#112) and in the architect Charles A. Platt's beautifully integrated and proportioned D. K. Catlin house (#135 - 1908), one of three Platt houses in the district. (Of almost pure Italian Renaissance inspiration is Raphael Pumpelly's stucco and pantile roofed Studio of 1912 (#104), designed by Walter Atherton on the periphery of the district.)

The introduction of a more cosmopolitan architecture was accompanied by a more diverse and cosmopolitan summer population. The period from 1900 to the First World War may be regarded as Dublin's high point as a summer resort, certainly in terms of the group of notable (now historical) figures it attracted. In addition to such earlier pioneer colonists as Pumpelly, Higginson, and the artists J. L. Smith, Abbott Thayer and George deForest Brush, the roster reads like a "Who's Who", among whom were Mark Twain, President Taft, cabinet officers Franklin MacVeagh and E. A. Hitchcock, the British, German and Japanese ambassadors and their entourages, Amy Lowell, Jane Addams, William James, John Singer Sargent, Henry Adams, and Isabella Stewart Gardner. There were many other notable artists, writers and public figures. Many of them built or owned summer cottages, others leased them for a season or more—as noted on the attached inventory sheets.

Although wealth provided the underpinnings of this society, especially after 1900, it was to a large degree an "aristocracy of merit" rather than money, based on a mutuality of interest--primarily in the arts, literature and scholar-ship--among congenial people, many of whom were accomplished in their own right and had achieved recognition in their own fields. While the cultural tradition continued after the First World War, it never matched the vitality or brilliance of this period. If architecture is an indicator, it is noteworthy that, no great summer houses on a large scale were built in the district after World War I.

The architecture of the post-World War II period, comprising approximately 17 new summer and year-round houses (non-contributing due to their recent construction) tends to reinforce the already established patterns of summer colony development, both in quality of architecture (most of the new houses are by talented contemporary architects), and their ownership largely by families long associated with Dublin.

The small boat and bathhouses ( of which can be classified as non-contributing) are relatively large in numbers, but are so small in scale--often hidden by trees and their dark surfaces blending into the wooded landscape--that they are inconspicuous in the overall context of the district.

The secluded locations of these non-contributing buildings, their setting among the woods and hills, combined with the much larger group of older

#### DUBLIN LAKE HISTORIC DISTRICT (page 19)

contributing buildings, in no way detracts from the overall architectural quality of the Dublin Lake district.

Exempted Properties, all addressed on individual inventory forms, comprise 3 houses that were moved: #118, the Peter Morse farmhouse--part of the overall Eli Morse farm complex moved in 1926 but retaining its architectural integrity and compatibly sited; #123 "Redwood Cottage," last moved over 80 years ago, but this factor outweighed by its importance as the oldest surviving structure associated with the summer colony, and retention of its basic architectural integrity; and #127 "Pinehurst," moved about 1900, but fully retaining its unaltered Shingle Style appearance in a thoroughly compatible setting.

The Lake District's cultural heritage, in combination with its outstanding scenic and natural qualities, and above all its remarkable architectural legacy, give it a place of unique significance in New Hampshire, if not the entire New England region.

Clara	1-1-4	C
Cites	nire	County

1. Historic Name (s)				22. Map & Lot No.
	LIN LAKE CLUB			(3.6.5.
Original Owner Dublin Lake Club, Inc.			15 _ 3 (16.5 acres)  23. Original Range/Lot	
Present Name				
same	е			V - 11 - #2  24. U.S.G. S. Quadrant (15'/75')
3. Owner's Name	<del></del>	<del></del>		Monadnock
same	e			25, UTM, Reference
4. Owner's Address		<del></del>		
	lin, N.H. 03444			1 8 7 3 9 0 8 4 7 5 4 2 7
5. Location	<del></del>			Zone Easting Northing
	e Road			26. Zoning: Rural □ Village □
6. Open to Public	7. Visible from road	8. Ownership		27. Prehistoric Site Object
Yes No X	Yes No X	Private		Historic Site Structure
9. Local Contact/Organization		Local	П	Building X
· · · · · · · · · · · · · · · · · · ·	ntion Commission	<b>!</b>		28. Significance Evaluation
Dublin Conserv	ration Commissio	Institutional	X	20. Significance Evaluation
	آ			CO. Thomas
		1. Architect J.L. M		29. Theme Summer & art colony
		oseph Lindon Sm	ith?	Architocturo
	١,	<ol> <li>Builder</li> <li>F.W. Stevens</li> </ol>	• Boston	Secondary
	<del> </del>		,	Other
	1	3. Date 1901–02		30, Endangered Yes X
	<u> </u>		···	No
	1	4. Style "Resort rust	ic"	31. Original Site 🔯 Moved 🗆
	1	5. Original Use Club hous	e	32. Major Alterations & Date
	1	6. Present Use Club hous	<del></del> е	West porch glassed in at later date.
	1	7. Condition		
	_	9000		33. Owner Questionnaire Completed □
18. Description		xterior good		•
roof reaches out ported by rough early French bui	to shelter a broad square columns. The lding in the Missi- height main room co h (1863-1950). The	d verandah on t he whole is rem ssippi Valley, ontains interio	he north iniscent although r wall d	rds, its broad double hipped and west sides, and is sup- of a Chinese pavilion or even probably not intentional. Recorations by the artist Jo- d (facing the lake) and above is (See continuation sheet.)
10 History - 2 2 2 1 1	1 1 1 1 1 1 1 1 1 1 1 1 1 1 1 1 1 1 1 1	1.7	1000	L Dall' Tal Glal a la la
as a recreationa for members of the founders were are George Haven Put 1965. Under the teur theatrical served, no meals	l area (including a he summer colony, the summer colony, the summer colony, the summer by the summer colony, the summer colony, the summer colony col	a beach, bathhomany of whom di Smith and his tary and ruling Smiths and othe ctures - and si the convention	d not ow wife Cor spirit rs the e mplicity al count	
mountain resort of the formers included George deForest	architecturesimp he summer colony f Mark Twain, Amy L	le, rustic, yet rom 1901 on, wh owell, Viscount er, Henry Adams	still of sti	of-the-century American classical in feeling. The ers, lecturers, or per- Sir Cecil Spring-Rice, by Draper and other leading ctical life.
21. Source of Information	<del> </del>	<del></del>		34. Prepared by:
History of Dubli				WM/WLB
/ Smith, Corinna L	indon, Memo to Dan	iel Catlin <b>,</b> 9/4	/61	
Smith, Corinna L Wolfe, A.B., Gli 7/6/76	indon, Interesting mpses of Lake Club	People. Origins & Ear	ly Days,	
	nscript, 7/7/02, 8,	/19/02	,	36. Date 8/13/79

37. PHOTO L. SHONK

JUNE 1980

Roll No.

Picture No.

facine Bouth

I verify that the appearance of this structure gas not changed since the photos was taken.

W. Baulan 4/83

FRONT

SIDE

FROM

TENNIS COURTS

PHOTO: DPW 11/81 91630-10 FACING NORTH

BEYOND ARE BOATHOUSES (106-6, 106 I, 106K)

#### 18. Description (continued)

The Dublin Lake Club is secluded in a largely wooded tract of 16-1/2 acres bordered by the lake (on west), Route 101 (on north) and Lake Road (on east). In addition to the clubhouse, it consists of a complex of small 1-story frame outbuildings, all with dark surfaces, and recreational facilities, including tennis courts on the north, sloping lawns, and a wide beach on the lake shore. The outbuildings consist of:

A complex of dark green clapboarded bathhouses in rows, just to the north of the beach area.

A small gabled tool house southeast of the clubhouse.

Dublin Sailing Club boathouse, a gabled 1-story "rustic" pine-sided building, to the south on the lakeshore. Next to it is a smaller dark wooden shed for storing sailing equipment.

Boat storage shed, in woods n.e. of the Sailing Club boathouse, is rectangular open-front shed for storing boats.

Small 2-seater privy, well secluded in the woods.

DUBLIN, NEW HAMPSHIRE: HISTORIC RESOURCES INVENTORY

Cheshire County

011

1. Historic Name (s) DIDT TN	CEMEMEDY C 11731	DCE UOIICE	22. Map & Lot No. (7.56 acre	s and
DORLIN	CEMETERY & HEAD	KDE HUUDE .	15-15, 16 1.99 acre	
			23. Original Range/Lot	
Present Name Dublin	Cemetery & Hear	rse House	VI-11 24. U.S.G. S. Quadrant (15'/75')	
3. Owner's Name			Monadnock	
Town o	f Dublin		25, UTM Reference	
4. Owner's Address PO Box	277, Dublin, N	н 03444	1   8   7         4   7     4   7     7	lorthing
5. Location	D1 011	D1 D1	26. Zoning: Rural □ Village □	
The state of the s	ommon Road, Old	8. Ownership	27. Prehistoric Site Object	<del></del>
	s X No	Private	Historic Site X Structure	
9. Local Contact/Organization		Local	Building	
Dublin Conservati	on Commission	State Institutional	28. Significance Evaluation	
10. Site Plan with North Arrow	11.	Architect	29. Theme Town life	
	12.	Builder	Secondary Townscape	
	<u></u>		Other	<del>7</del>
	13.	C. 1770	30, Endangered Yes X	
	14.	Style	No No 31. Original Site ☑ Moved □	<del></del>
		· 		
	15.	Original Use Cemetery	32. Major Alterations & Date	
	16.	Present Use		•
	17	Same Condition	-	
<b>\</b>	Inte		33. Owner Questionnaire Completed D	
	Inte	rior erior Good gular in area, is bot	33. Owner Questionnaire Completed □  unded by Route 101 on the Rd. Set on gently sloping	
Dublin's town cemetery west, the Old Pound Rd ing Dublin Lake on wes by stonewalls. It is (interrupted only by R Dublin, and thus visua	, roughly triand ., and lower end t, the gravestor included in the oute 101), and illy part of the	gular in area, is bound of the Old Common Innes interspersed with Lake District because is most visible from Lake District. On the		land, factordered e lake roaching d. is smal
Dublin's town cemetery west, the Old Pound Rd ing Dublin Lake on wes by stonewalls. It is (interrupted only by R Dublin, and thus visua gabled white clapboard  19. History Dublin's town "Burial-1764, when they also wwas not built till 177 William Greenwood, who the north side, but th	, roughly triand, and lower end t, the gravestor included in the oute 101), and ally part of the "Hearse House"  field or "Gravoted to build the built the meetic e cemetery gradue.	gular in area, is bound of the Old Common of the Old Common of the District because is most visible from Lake District. On the Canada (shed) with no window veyard" was established first meetinghouse oldest surviving storinghouse and died in	unded by Route 101 on the Rd. Set on gently sloping h trees and shrubbery, and se it virtually borders the Lake Road North (101) appropriate the Lake Road North (101) appropriate and west to encompass the Road Set on two woods are sin the cemetery is that 1782. The earliest grave and west to encompass the	land, factorized bordered e lake roaching d. is small ded acres.  ieters in though it of swere on
Dublin's town cemetery west, the Old Pound Rd ing Dublin Lake on wes by stonewalls. It is (interrupted only by R Dublin, and thus visua gabled white clapboard Dublin's town "Burjal-1764, when they also was not built till 177 William Greenwood, who the north side, but th area. The first lands Out of its early town cent	field or "Gravoted to built the meetic e cemetery graducaping (tree-place)	gular in area, is bound of the Old Common in the interspersed with Lake District because is most visible from Lake District. On the (shed) with no window veyard" was established first meetinghouse oldest surviving storinghouse and died in ually expanded south anting) was done in the contest of the contest	unded by Route 101 on the Rd. Set on gently sloping h trees and shrubbery, and se it virtually borders the Lake Road North (101) approached by a vote of the propre across Old Common Road (mes in the cemetery is that 1782. The earliest grave and west to encompass the 1840.  Id, and originally part age, Old common, and rically associated with	land, factorized bordered e lake roaching d. is smalded acres.  ieters in though it of swere on
Dublin's town cemetery west, the Old Pound Rd ing Dublin Lake on wes by stonewalls. It is (interrupted only by R Dublin, and thus visua gabled white clapboard Dublin's town "Burial-1764, when they also was not built till 177 William Greenwood, who the north side, but th area. The first lands Dublin's only town bur of its early town cent town pound of which the evolution of the e	field or "Gravoted to built the meetic e cemetery graducaping (tree-place)	gular in area, is bound of the Old Common in the interspersed with Lake District because is most visible from Lake District. On the (shed) with no window veyard" was established first meetinghouse oldest surviving storinghouse and died in ually expanded south anting) was done in the contest of the contest	unded by Route 101 on the Rd. Set on gently sloping h trees and shrubbery, and se it virtually borders the Lake Road North (101) appropriately appropriately as a vote of the proprie across Old Common Road (nes in the cemetery is that 1782. The earliest grave and west to encompass the 1840.  Id, and originally part age, Old common, and rically associated with f the Lake District.	land, factorized bordered e lake roaching d. is small ded acres.  ieters in though it tof swere on present
Dublin's town cemetery west, the Old Pound Rd ing Dublin Lake on wes by stonewalls. It is (interrupted only by R Dublin, and thus visua gabled white clapboard Dublin's town "Burial-1764, when they also was not built till 177 William Greenwood, who the north side, but th area. The first lands Out of its early town cent town pound of which the evolution of the e	field or "Gravoted to built the meetic e cemetery graducaping (tree-place)	gular in area, is bound of the Old Common in the interspersed with Lake District because is most visible from Lake District. On the (shed) with no window veyard" was established first meetinghouse oldest surviving storinghouse and died in ually expanded south anting) was done in the contest of the contest	unded by Route 101 on the Rd. Set on gently sloping h trees and shrubbery, and se it virtually borders the Lake Road North (101) approached by a vote of the propre across Old Common Road (mes in the cemetery is that 1782. The earliest grave and west to encompass the 1840.  Id, and originally part age, Old common, and rically associated with	land, factoring to bordered e lake roaching d. is small ded acres.  ieters in though it tof swere on present
Dublin's town cemetery west, the Old Pound Rd ing Dublin Lake on wes by stonewalls. It is (interrupted only by R Dublin, and thus visua gabled white clapboard  19. History Dublin's town "Burial-1764, when they also vwas not built till 177 William Greenwood, who the north side, but tharea. The first lands  20. Significance Dublin's only town bur of its early town cent town pound of which the evolution of the e	field or "Gravoted to built the meetic e cemetery graducaping (tree-place)	gular in area, is bound of the Old Common in the interspersed with Lake District because is most visible from Lake District. On the (shed) with no window veyard" was established first meetinghouse oldest surviving storinghouse and died in ually expanded south anting) was done in the contest of the contest	unded by Route 101 on the Rd. Set on gently sloping h trees and shrubbery, and se it virtually borders the Lake Road North (101) approached by a vote of the propre across Old Common Road (mes in the cemetery is that 1782. The earliest grave and west to encompass the 1840.  Id, and originally part age, Old common, and rically associated with f the Lake District.	land, factor bordered e lake roaching d. is small ded acres.  ieters in though it tof swere on present
Dublin's town cemetery west, the Old Pound Rd ing Dublin Lake on wes by stonewalls. It is (interrupted only by R Dublin, and thus visua gabled white clapboard Dublin's town "Burial-1764, when they also was not built till 177 William Greenwood, who the north side, but th area. The first lands Out of its early town cent town pound of which the evolution of the e	field or "Gravoted to built the meetic e cemetery graducaping (tree-place)	gular in area, is bound of the Old Common in the interspersed with Lake District because is most visible from Lake District. On the (shed) with no window veyard" was established first meetinghouse oldest surviving storinghouse and died in ually expanded south anting) was done in the contest of the contest	unded by Route 101 on the Rd. Set on gently sloping h trees and shrubbery, and se it virtually borders the Lake Road North (101) approached by a vote of the propre across Old Common Road (nes in the cemetery is that 1782. The earliest grave and west to encompass the 1840.  Id, and originally part age, Old common, and rically associated with f the Lake District.  34. Prepared by:  WLB/NC	land, fac bordered e lake roaching d. is smal ded acres.  ieters in though it t of s were on present  PHOTO over

37. PHOTO W. BAUHAN 4/83

Roll No.

Picture No.

Direction

FACING EAST

CEMETERY FROM LAKE RD. NORTH ROUTE 101

PART OF CEMETERY & HEARSE HOUSE

W. BAUHAN 4/83 AO 9 FACING North

Cheshire County

1. Historic Name (s)			Cheshire County	
1. Historic Name (s)			22. Map & Lot No. 15-4 through 15-13  See continuation sheet)	
Original Owner			23. Original Range/Lot	
<sup>o</sup> resent Name				
10 lakeside boa	thouses includir	24. U.S.G. S. Quadrant (15'/75')		
3. Owner's Name		Monadnock		
Multiple - see	continuation she	eet.	25, UTM Reference	
4. Owner's Address			1   1   8   7	
11 11	() I'		Zone Easting Northing	
5. Location			26. Zoning: Rural □ Village □	
Off Rte. 101, E				
6. Open to Public  Yes No X	7. Visible from road	B. Ownership	27. Prehistoric Site Object	
Yes No X  9. Local Contact/Organization	Yes X No		Historic Site Structure	
		Local	Building X	
Dublin Conserv	vation Commiss	sion State Institutional	28. Significance Evaluation	
0. Site Plan with North Arrow		11. Architect	29. Theme	
			Primary Summer colony	
		12. Builder	Secondary	
			Other	
		13. Date	30. Endangered Yes	
			No	
		14. Style	31. Original Site  Moved	
		15. Original Use Boat houses	32. Major Alterations & Date	
		16. Present Use Boat houses	·	
	. *	17. Condition	<del></del>	
		Interior	20 0	
A complex of small than 1/2 acre) bord	lering the east :	side of Dublin Lake, be	33. Owner Questionnaire Completed   11 contiguous parcels of land (less etween Route 101 on the north and	
A complex of small than 1/2 acre) bord the property of the All are frame build poses (for small boible by dirt road o	lering the east of Dublin Lake Cludings, built at coat storage, character Route 101, with the coat storage.	bathhouses on very small side of Dublin Lake, be ub (#106) on the south or near the water's edonging rooms, etc.). All ith dirt footpaths lead	ll contiguous parcels of land (less etween Route 101 on the north and .  ge, and used for recreational pur- ll are partially wooded, and access-	
than 1/2 acre) bord the property of the All are frame build poses (for small bo	lering the east of Dublin Lake Cludings, built at coat storage, character Route 101, with the coat storage.	bathhouses on very small side of Dublin Lake, be ub (#106) on the south or near the water's edonging rooms, etc.). All ith dirt footpaths lead	ll contiguous parcels of land (less etween Route 101 on the north and .  ge, and used for recreational pur- ll are partially wooded, and access-	
A complex of small than 1/2 acre) bord the property of the All are frame build poses (for small boible by dirt road of See continuation sh	lering the east of Dublin Lake Cludings, built at coat storage, character Route 101, with the coat storage.	bathhouses on very small side of Dublin Lake, be ub (#106) on the south or near the water's edonging rooms, etc.). All ith dirt footpaths lead	ll contiguous parcels of land (less etween Route 101 on the north and .  ge, and used for recreational pur- ll are partially wooded, and access-	
A complex of small than 1/2 acre) bord the property of the All are frame build poses (for small bound be by dirt road of See continuation shall. History  20. Significance A complex of minial setting, architect development of sum Taken overall, the vernacular example its landscape which	lering the east see Dublin Lake Clusterings, built at content of Route 101, where the company of ture, mostly should be complex is content of the complex of	bathhouses on very small side of Dublin Lake, be to the south or near the water's edonging rooms, etc.). As ith dirt footpaths lead and descriptions.  ingled vernacular cottale with summer colony lee the early 20th centurity to buildings among them	ages, in wooded lakeside houses, and associated with ry.  s preponderance of small (106-D & 106-F), and district's period of	
A complex of small than 1/2 acre) bord the property of the All are frame build poses (for small bound be by dirt road of the continuation shall be continuated as a complex of miniated by the continuation of sum taken overall, the vernacular example its landscape which	dering the east see Dublin Lake Clubings, built at contract to the last storage, character for owners and the last storage, character for owners and the last storage compared to the last storage complex is contest to the last significance.	bathhouses on very small side of Dublin Lake, be to the south or near the water's edonging rooms, etc.). As ith dirt footpaths lead and descriptions.  ingled vernacular cottale with summer colony lee the early 20th centurity to buildings among them	ages, in wooded lakeside houses, and associated with ry.  s preponderance of small (106-D & 106-F), and (1ess etween Route 101 on the north and . (1ess etween Route 101 on the north and access-ding to the north access	
A complex of small than 1/2 acre) bord the property of the All are frame build poses (for small both by dirt road of the continuation shall be by dirt road of the continuation shall	dering the east see Dublin Lake Clubings, built at contract to the last storage, character for owners and the last storage, character for owners and the last storage compared to the last storage complex is contest to the last significance.	bathhouses on very small side of Dublin Lake, be to the south or near the water's edonging rooms, etc.). As ith dirt footpaths lead and descriptions.  ingled vernacular cottale with summer colony lee the early 20th centurity to buildings among them	ages, in wooded lakeside houses, and associated with ry. s preponderance of small (106-D & 106-F), and district's period of 34. Prepared by:	
complex of small than 1/2 acre) bord the property of the all are frame build poses (for small both be by dirt road of the continuation shaded by dirting a continuation of the continuation shaded by direct of information shaded by direct of inform	dering the east see Dublin Lake Clubings, built at contract to the last storage, character for owners and the last storage, character for owners and the last storage compared to the last storage complex is contest to the last significance.	bathhouses on very small side of Dublin Lake, be to the south or near the water's edonging rooms, etc.). As ith dirt footpaths lead and descriptions.  ingled vernacular cottale with summer colony lee the early 20th centurity to buildings among them	ages, in wooded lakeside houses, and associated with ry.  s preponderance of small (106-D & 106-F), and district's period of  34. Prepared by: WLB/NC  35. Organization  WLB/NC	
A complex of small than 1/2 acre) bord the property of the All are frame build poses (for small both by dirt road of the continuation shall be by dirt road of the continuation shall	dering the east see Dublin Lake Clubings, built at contract to the last storage, character for owners and the last storage, character for owners are ture, mostly shown as complex is compared to the last significance.	bathhouses on very small side of Dublin Lake, be to the south or near the water's edonging rooms, etc.). As ith dirt footpaths lead and descriptions.  ingled vernacular cottale with summer colony lee the early 20th centurity to buildings among them	ages, in wooded lakeside houses, and associated with ry. s preponderance of small (106-D & 106-F), and district's period of  11 contiguous parcels of land (less etween Route 101 on the north and of lakeside houses, and ascess-ding to the buildings.  PHOTO over the state of small of lakeside houses, and associated with ry. Some preponderance of small of lakeside houses, and associated with ry. Some preponderance of small of lakeside houses, and associated with ry. Some preponderance of small of lakeside houses, and associated with ry. Some preponderance of small of lakeside houses, and associated with ry. Some preponderance of small of lakeside houses, and associated with ry. Some preponderance of small of lakeside houses, and associated with ry. Some preponderance of small of lakeside houses, and associated with ry. Some preponderance of small of lakeside houses, and associated with ry. Some preponderance of small of lakeside houses, and associated with ry. Some preponderance of small of lakeside houses, and associated with ry. Some preponderance of small of lakeside houses, and associated with ry. Some preponderance of small of lakeside houses, and associated with ry. Some preponderance of small of lakeside houses, and associated with ry. Some preponderance of small of lakeside houses, and associated with ry. Some preponderance of small of lakeside houses, and associated with ry. Some preponderance of small of lakeside houses, and associated with ry. Some preponderance of small of lakeside houses, and associated with ry. Some preponderance of small of lakeside houses, and associated with ry. Some preponderance of small of lakeside houses, and associated with ry. Some preponderance of small of lakeside houses, and associated with ry. Some preponderance of small of lakeside houses, and associated with ry. Some preponderance of small of lakeside houses, and associated with ry. Some preponderance of small of lakeside houses, and associated with ry. Some preponderance of small of lakeside houses, and associated hou	

37. PHOTO N.ANABLE 12/82

Roll No. AF

Picture No. 8

Direction FACLING Northeast - Photo taken from canoe

BOATHOUSE COMPLEX (106 B-K). VISIBLE ARE;
WOMENS CLUB 106-C (with beach of left)
LAMB BOATHOUSE 106-G
CARLETON BOATHOUSE 106-T,
CLARK BOATHOUSE 106-K
AT RIGHT ARE SHEDS AND SLIDE (ON BEACH)
OF DUBLIN LAKE CLUB

ABOVE, AT RIGHT, IS SPUR HOUSE #91, OUTSIDE DISTRICT

0.

#### 106-B. Beech Hill bathhouse (Lot No. 15-13; Acreage: .13)

Beech Hill Hospital, P.O. Box 254, Dublin 03444

Tiny gabled square changing house, board siding, set on narrow strip around "The Cove". Low shrubbery and blueberry bushes. C. 1920-30.

106-C. Dublin Women's Club Beachhouse (Lot No. 15-12, Acreage: .38)

Dublin Women's Club, PO Box 121, Dublin, 03444

c. 1910, 1-1/2-story, 3-room, shingled cottage with gable end facing lake and extending over porch, above which is large multipaned window. Set between lake and road fronting on beach. Former Backus-Sewall boathouse, acquired 1941 by Women's Club and primary community recreation area on Dublin Lake and the only swimming area. Most prominent in this complex of lake front buildings. Two small gabled sheds on property.

106-D. Eaves Boathouse (Lot No. 15-11, Acreage: .06)

Russell & Glenna Eaves, PO Box 143, Dublin 03444

c. 1969 small red-stained dodecahedron with low sloped roof and glass door and deck on lake side.

106-E. Louise Shonk Kelly Boathouse (Lot No. 15010, Acreage: .06)

Mrs. Louise Shonk Kelly, PO Box 83, Dublin 03444

Two small hipped roof dark boarded bathhouses with red trim and small windows; enclosed by board fences. Wooden dock. a. 1920

106-F. Lehmann Boathouse (Lot No. 15-9. Acreage: .1)

Paul and Nancy Lehmann, PO Box 77, Dublin, 03444

Long narrow gabled boat-bathhouse, gray stained board and batten, 6-pane windows, 2 wide doors, and deck on west. Recent, c.1965, but compatible.

106-G. Lamb Boathouse (Lot No. 15-8. Acreage: .04)

Miss Aimee Lamb, 310 Berkeley St., Boston, Mass. 12016

c. 1910 clapboarded boathouse, gable over porch which projects over water. Dark stained. 6/6 windows. Curving patterns of applied boards on east gable end gives half timbered effect. Next to largest boathouse in this group (2 stories on lake side).

106-H. Dublin School Shed (Lot No. 15-7. Acreage: .03)

Dublin School, Dublin, N.H. 03444

Tiny square shingled shed with gable roof. Once a pump shed. c.1935 or earlier,

- 106-I. Carleton Boathouse (Lot No. 15-06. Acreage: .03)

  Peter Carleton, Indian Mt. School, Lakeville, Conn. 06039

  Small one-story boathouse with dark-stained shingles, gable roof onheast and hipped on west above a screened porch, small dock on the lake side. 0.1920's,
- 106-J. Pool lakeside lot (Lot No. 15-5. Acreage: .07)

  Elizabeth Pool, PO Box 276, Dublin, NH 03444

  Small wooded rectangular lot on lake shore, with a tiny (the size of a sentry box) wooden changing shed on southeast corner. c. 1920,
- 106-K. Clark Boathouse (Lot No. 15-4. Acreage: .03)

  M. B. Clark Estate, 225 Franklin St., Boston, Mass. 02110

  c. 1910, 1-story, Shingle Style boathouse, with gable end extending over lakeside porch, from which extends new short wooden dock. Small 6-pane windows. Red stained shingle walls with green trim. Very small wooded lot.

chove esekgar factor

_	· · · · · · · · · · · · · · · · · · ·		Citesiale Count
1. Historic Name (s)	UPHAM HOUSE/"CEDAR HEI	IGHTS"	22. Map & Lot No. 11 - 7 (7.5 acres)
Original Owner			23. Original Range/Lot
Present Name	SKY HILL		V - 11 - 7
3. Owner's Name		<del></del>	24. U.S.G. S. Quadrant (15'/75')
S. Owner s Hame	Jane Stewart Young		Monadnock 25. UTM. Reference
4. Owner's Address	Lake Rd., Dublin, N.H.	03444	1 8 7 3 9 1 7 4 7 5 3 9 0  Zone Easting Northing
5. Location	Lake Road - East		26. Zoning: Rural □ Village □
i. Open to Public	7. Visible from road	8. Ownership	27. Prehistoric Site Object
Yes No X	Yes X No	Private	Historic Site Structure
9. Local Contact/Organia	ation	Local	Building X
Dublin Cons	servation Commission	State Institutional	28. Significance Evaluation
	11.	Architect Charles A. Platt	29. Theme Primary Architecture
	12.	Builder	Secondary Summer colony Other
	13.	Date	30. Endangered Yes
		1898	No X
	14.	Style Georgian Revival	31. Original Site≭K Moved □
	15.	Original Use Summer Residence	32. Major Alterations & Date
		Present Use Year-round residence	1921-Reconstruction after fire
_	17.	Condition	1
	<b>)</b>	ario-	
	Inte	mor	33. Owner Questionnaire Completed □K

"Skyhill," situated on a partially cleared wooded hillside east of Lake Road comprising 7-1/2 acres, consists of a complex of buildings, including the main house, set back on the hillside, plus a converted stable-cottage and a small barn, both set near the road in the woods. Long circular driveway to house.

Across the road is a 2-1/2-acre wooded tract fronting on the lake, with a small boathouse on the lake shore. (See  $107-\pounds$ .) (See continuation sheet.)

Built as a summer residence in 1898 by Susan Upham, a Boston spinster, and occupied by her until 1926. Badly damaged by fire in 1921, and subsequently reconstructed as before. Although plans have not been located, it is a firm tradition of owners (past and present) that the architect was Charles A. Platt (1861-1933), and the house bears the hallmarks of his work: i.e., Italian overtones; interplay of building with formal landscaping; treatment of wall surfaces; etc. The house was later owned by Mr. and Mrs. Guy Currier (1926); Boston physician Dr. Francis Weille; and acquired in 1977 by present owner, who has restored house and gardens and converted it to year-round residence.

วก	Sign	ific	
40.	2141	,,,,,	ai 10 6

Unusual and well-preserved neo-Georgian house, almost certainly designed by distinguished American architect Charles A. Platt, leading exponent of the Georgian Revival in the early 20th century. (One of five Platt houses in Dublin, see "Beech Hill", #92, Grant-Catlin, #135, "Spur House", #91, and Moore-Coolidge house, #140). Part of a complex including compatible outbuildings.

over

21.	Source of Information
	History of Dublin, p. 636
	Cooke, G. W., New England Magazine, Aug., 1899.
	Allison, Hildreth, "So Well Remembered" (ms.)
	Withey, Biog. Dict. of American Architects, p. 475
	Steinert, Lucy Currier, interview 9/16/80

34, Prepai	ed by:
W	M/WLB/LS
35. Organ	ization
36. Date	12/22/78 & 10/22/80

37. PHOTO L. Shon K 11/79 I verify that the appearance of this structure Roll No. F gas not changed since the photo was taken.

Picture No. 7Direction FICING VYEST

HOUSE - MAIN ENTRANCE

P.L. BAUHAN 1/12/83 AJ 1 FACING SOUTH

#### 18. Description (continued)

Rectangular, 2-1/2-story hipped roof house, set high on a hillside, with overhanging eaves, 3 hipped dormers (front and back), and a pair of large whitewashed brick chimneys; 6/6 fenestration. Wall surfaces are of horizontal bevel-edged boards, a hallmark of C. A. Platt's work in Dublin (see "Beech Hill"). 2-story kitchen wing extends to north. Above front entrance and flanking it is a pergola, which is unusual in that it has double porch columns set in antis in Palladian fashion. On the west side French doors lead to two pergolas, set on a broad terrace, surrounded by balustraded walls, with a view to Dublin Lake. Formerly pergolas extended around the south side, which gives on to a formal garden (gardens restored by present owner, 1978-79). Just north of the house is a small frame 1-car garage.

#### Stable-Cottage "Skyhill"

On a lower elevation, nearer the road, is the small 1-1/2-story, vernacular style, frame stable, built c. 1900 and converted to residential use (with some updating) c. 1978 by architect Richard Monahon. Original board and batten surfaces on all but the north side, which has new board siding, a cross-gable projection overhanging the barn (now garage) door, and a recessed entry with new glass door and double casement. Most original 6/6 windows survive, except for new angled casements in gable ends, and on the south is a new gable-roof porch open to the east. Before conversion this was leased to Dublin Walking and Riding Club as a horse stable. The high quality of the recent renovations has not compromised integrity.

#### Small barn at "Skyhill"

North of stable, near main driveway to house is small 1-1/2 story, gabled, rectangular barn with dark green vertical board siding and 6-pane windows. Early 20th c. vintage vernacular style compatible with nearby structures.

PHOTO B. HARRIS 4/83 AN-6 FACING SOUTH

1. Historic Name (s)			
			22. Map & Lot No. 6 - 18 (14.5 acres in district)
Original Owner			23. Original Range/Lot
Present Name CABOT-PUMP:	ELLY LAND (no b	ouildings)	24 110 0 0 0 1 1 1 1 1 1 1 1 1 1 1 1 1 1
3. Owner's Name			24. U.S.G. S. Quadrant (15'/75')  Monadnock
T. H. Cabot, Jr.			25, UTM, Reference
	37, Dublin, NH	03444	1   8   7           4   7
5. Location  Lake Road 1	East (east side	e)	26. Zoning: Rural
5. Open to Public 7. Visi	ble from road	8. Ownership	27. Prehistoric Site Object
Yes No X Yes	X No	Private	Historic Site Structure
9. Local Contact/Organization		Local	Building
Dublin Conservatio	n Commission	State	28. Significance Evaluation
D. Site Plan with North Arrow	11. /	Architect	29. Theme
			Primary Scenic ~ visual
	12. E	Builder	Secondary
			Other
	13. [	Jate	30. Endangered Yes
	14. 5	Style	31. Original Site  Moved
		2-1-1-1-1	
	15. 0	Original Use	32. Major Alterations & Date
	16. F	Present Use	
	17. C	Condition	
	Exte		33. Owner Questionr∵re Completed □
TALLE DILLERY IT I IN TOTAL - MILLS	sery narawood g	1 11 CIII   W - CII DOING	white pine, on lower slope of Snow
Hill facing Dublin Lake This land is part of land 14.5 acres within distribution  History Acquired in the mid-1886	rger tract owne	On the south is the	ne Wykeham-Fiennes property (107-B).
Hill facing Dublin Lake This land is part of land 14.5 acres within distribution  History Acquired in the mid-1886	rger tract owne	On the south is the	ne Wykeham-Fiennes property (107-B). mpelly family.
Hill facing Dublin Lake This land is part of la: 14.5 acres within distr	rger tract owne	On the south is the	ne Wykeham-Fiennes property (107-B). mpelly family.
Hill facing Dublin Lake This land is part of land 14.5 acres within distribution  History Acquired in the mid-1886 is the present owner.  Discriptions  Wooded space that is part and within the 1000 foothers.	rger tract ownerict.  O's by Professor  rt of the visuat easement peri	On the south is the d by the Cabot-Pum or Raphael Pumpelly al character and commeter. Its scenic	ne Wykeham-Fiennes property (107-B). mpelly family.
Hill facing Dublin Lake This land is part of land 14.5 acres within distribute  History Acquired in the mid-1886 is the present owner.  Disprificance Wooded space that is parand within the 1000 food unchanged since period of the space of t	rger tract ownerict.  O's by Professor  rt of the visuat easement peri	On the south is the d by the Cabot-Pum or Raphael Pumpelly al character and commeter. Its scenic	ne Wykeham-Fiennes property (107-B).  Inpelly family.  In whose grandson, T. H. Cabot, Jr.  In ontinuity of the district, character remains relatively over
Hill facing Dublin Lake This land is part of land 14.5 acres within distributed History Acquired in the mid-1886 is the present owner.  O Significance Wooded space that is parand within the 1000 food unchanged since period of the source of Information	rger tract ownerict.  O's by Professor  rt of the visual teasement periof greatest sign	On the south is the d by the Cabot-Pum or Raphael Pumpelly al character and commeter. Its scenic	ne Wykeham-Fiennes property (107-B).  Inpelly family.  In whose grandson, T. H. Cabot, Jr.  In ontinuity of the district, character remains relatively over over
Hill facing Dublin Lake This land is part of land 14.5 acres within distributed History Acquired in the mid-1886 is the present owner.  O Significance Wooded space that is parand within the 1000 food unchanged since period of the source of Information	rger tract ownerict.  O's by Professor  rt of the visual teasement periof greatest sign	On the south is the d by the Cabot-Pum or Raphael Pumpelly al character and commeter. Its scenic	ne Wykeham-Fiennes property (107-B).  Inpelly family.  In whose grandson, T. H. Cabot, Jr.  In ontinuity of the district, character remains relatively over over over  34. Prepared by:  WLB/NC/DW
Hill facing Dublin Lake This land is part of land 14.5 acres within distribute  History Acquired in the mid-1886 is the present owner.  Significance Wooded space that is parand within the 1000 food unchanged since period of	rger tract ownerict.  O's by Professor  rt of the visual teasement periof greatest sign	On the south is the d by the Cabot-Pum or Raphael Pumpelly al character and commeter. Its scenic	ne Wykeham-Fiennes property (107-B).  Inpelly family.  In whose grandson, T. H. Cabot, Jr.  In ontinuity of the district, character remains relatively over over

Roll No.	
Picture No.	
Direction	

1. Historic Name (s)		22. Map & Lot No.
Original Owner T. H. Cabot, Jr.	15 - 2	
Present Name	23. Original Range/Lot	
WYKEHAM-FIENNES HOUSE		24. U.S.G. S. Quadrant (15'/75')
3. Owner's Name Mrs. Rufus Hale		Monadnock
		25, UTM Reference
4. Owner's Address 983 Memorial Drive, Cambridg	e, MA 02138	1 8 7 1 1 4 7 1 1
5. Location	e, MA 02130	Zone Easting Northing
Lake Road, East (east side)		26. Zoning: Rural 💢 Village 🗆
6. Open to Public 7. Visible from road	8. Ownership	27. Prehistoric Site Object
Yes No X Yes X No	Private	X Historic Site Structure
9. Local Contact/Organization	Local	Building
Dublin Conservation Commiss		28. Significance Evaluation
	Institutional	
10. Site Plan with North Arrow	11. Architect	29. Theme
	T. H. Cabot,	
	12. Builder T. H. Cabot,	Jr. Other
	13. Date	30. Endangered Yes
	1953	No
	14. Style	31. Original Site ☑ Moved □
	Neo-Georgian	
	15. Original Use	32. Major Alterations & Date
	Residence	
	16. Present Use	
	Residence	
_	17. Condition	
·	Interior	33. Owner Questionnaire Completed □
A prominent feature is the hipped window in the 3-bay facade. Most aflat-roofed screened porch conne	-roof entrance p ly 8/8 windows, cts the house to	tic of its builder, T.H. Cabot (see #33 et. pavilion set beneath a circular diamond-pane larger framed on 1st floor. To the rear, o a hipped-roof 2-car garage of same style ation below Snow Hill and off Lake Road to
T. Mindasyd Cabot, Jr., this one "spec" house. Finally sold in 19 after married Maj. Cecil Wingfiel	erected in 1953, 58 to his sister d-Stratford-Twis ng wall and had	ouses built in Dublin by designer-builder, as his only effort (unsuccessful) at a Pauline Cabot Metcalf, who shortly therestle wykeham. Fiennes. Cabot personally the living room mantle-piece constructed (see #149).
20. Significance Example of works of local designe Raphael Pumpelly, showing his Geo Maj. Cecil Wingfield-Stratford-Tw "Nogs".) Recent house compatibl Non-Contributing	rgian mode. (Fo istle Wykeham-Fi	ormer home of the late iennes, otherwise known as over
21. Source of Information		34. Prepared by:
Dublin Invoice and Taxes		WM/WLB/DR :
Interview T.H. Cabot, Jr. 5/1/80		35. Organization
		55. Organization
		36. Date 8/13/79 and 1/20/83

DUBLIN, NEW HAMPSHIRE: HISTORIC RESOURCES INVENTORY 37. PHOTO P.L. BAUHAN 1/83

Roll No.

ATO

Picture No. 107 B.

Direction Side view/facing north east

FRONT ENTRANCE AT RIGHT

Cheshire County

DUBLIN NEV	N HAMPSHIRE:	HISTORIC	RESOURCES	INVENTORY

1. Historic Name (s)		22. Map & Lot No. 11 - 5	
Original Owner		23. Original Range/Lot	
<sup>o</sup> resent Name			
JANE YOUNG BOATHOUSE  3. Owner's Name  Jane Young  4. Owner's Address  P. O. Box 281, Dublin, NH 03444		24. U.S.G. S. Quadrant (15'/75')	
		Monadnock	
		25, UTM Reference	
		1 8 7     4 7	
Location		Zone Easting Northing	
off Lake Road, East (west si	do)	26. Zoning: Rural □ Village □	
Open to Public 7. Visible from roa		27. Prehistoric Site Object	
Yes No X Yes N	o X Private	X Historic Site Structure	
. Local Contact/Organization	Local	Building X	
Dublin Conservation Comm	ission State	28. Significance Evaluation	
	Institutional		
Site Plan with North Arrow	11. Architect	29. Theme	
		Primary Summer Colony	
	12. Builder	Secondary	
		Other	
	early 20th centu	30. Endangered Yes	
	14. Style   "Colonial"	31. Original Site □ Moved □	
	15. Original Use	72	
	Boathouse	32. Major Alterations & Date	
	16. Present Use		
	Boathouse	· ·	
	17. Condition		
	Interior	33. Owner Questionnaire Completed □	
	Exterior Good	Sec. Swiller Questionnaire Completed	
edge, and reached by a footpat  - 9. History  Built in early 20th century fo	h. r lakeside recreation	cluded wooded location at water's  by owners of #107, and has remained	
attached to that property sinc	e chen.		
Miniature seasonal lakeside co colony and compatible with its property "Skyhill" #107.		h evolution of Dublin summer Extension of the contributing over	
Course of Information		24 Parameters	
. Source of Information	•	34. Prepared by:	
Dublin Town Reports (tax lists	)	WLB/NC .	
•		35. Organization	
		36. Date 2/23/83	

PHOTO	
Roll No.	
Picture No.	
Direction	

1. Historic Name (s) "THE MATCHBOX"		22. Map & Lot No. 11 - 4 (1.26 acres)
Original Owner George H. Colony		23. Original Range/Lot
Present Name		V - 11 - 3
"THE MATCHBOX"	<del></del>	24. U.S.G. S. Quadrant (15'/75')
3. Owner's Name		Monadnock
Ellis Hanson	· · · · · · · · · · · · · · · · · · ·	25, UTM Reference
4. Owner's Address		1   1   8   7
P. O. Box 41, Dub	lin, NH 03444	Zone Easting Northing
5. Location		26. Zoning: Rural⊠ Village □
Lake Road East (we. Open to Public 7. Visible from road	st side)  8. Ownership	O. Brahina in Cian
Yes No y Yes y No	Private X	27. Prehistoric Site Object  Historic Site Structure
3. Local Contact/Organization	Local	Building
Dublin Conservation Commiss		28. Significance Evaluation
Dubilin conservation commis	Institutional	
. Site Plan with North Arrow	11. Architect	29. Theme
		Primary Summmer Colony
	12. Builder	Secondary
		Other
	13. Date	30. Endangered Yes
	1892	No X
	14. Style	31. Original SiteXi Moved □
	Victorian Vernacular	
	15. Original Use	32. Major Alterations & Date
	Summer Cottage	
	16. Present Use	1981 - Renovation
	Residence 17. Condition	
	Interior	20 00000
	Exterior Excellent	33. Owner Questionnaire Completed ☆
and brackets, extending around the 2 gabled dormers and a jerkinhead the verandah. Clapboard surfaces skylight on addition. Beneath the modern open wooden deck. North og History  According to Town History, built in 1910 by Dr.Burton C. Russell,	e lake side facade and on the lakeside extend below and mostly 6/2 we verandah is a lattice f the house is a lattice in 1892 for George H. Calso of Keene, who used r. Russell's daughter S who sold it in 1981 to	gables. Colony of Keene, N.H. and acquired d it as a seasonal fishing camp and Susan Wesselhoeft Russell Pell, and the present owners. (Formerly a
O. Significance Well-preserved late Victorian per	iod summer cottage, ide	entified with the heyday of Renoto
the summer colony and owned for or its permanent home in Dublin. Res present owners.	ver 70 years by "summer	family which has made
1. Source of Information		34. Prepared by:
History of Dublin, p. 636	5	WLB/DR
	•	35. Organization
	•	36. Date 1/10/83

# DUBLIN, NEW HAMPSHIRE: HISTORIC RESOURCES INVENTORY 37. PHOTO PL BAUHAN, 1-12-83

Roll No. Picture No. 107 D

1-12-83 PHOTO: P.L. BAUHAN A J 2 107)

1. Historic Name (s) GOWING COTTAGE (& C	GUEST	COTTAGE)		22. Map & Lot No. 11 - 3 (.97 acres)
Original Owner Clesson E. Gowing				23. Original Range/Lot
Present Name				V - 11 - 4
				24. U.S.G. S. Quadrant (15'/75')
3. Owner's Name Henry and Joan Lee				Monadnock
4. Owner's Address				25 UTM Reference     1   8   7
90 Mt. Vernon Street, Boston, MA	A 02	108		1   8   7
5. Location				26. Zoning: Rural 🌣 Village 🗆
Lake Road East (west side)		<del></del>		
. Open to Public 7. Visible from road  Yes No X Yes X No		8. Ownership Private	$\mathbf{x}$	27. Prehistoric Site Object Historic Site Structure
9. Local Contact/Organization		Local		Historic Site Structure  Building X
Dublin Conservation Commiss	sion	State	П	28. Significance Evaluation
Busilii Goldel Va Tell Goldinii Be		Institutional		
). Site Plan with North Arrow	11. A	architect		29. Theme
				Primary Summer Colony
	12. B	uilder		Secondary
	13. D			30. Endangered Yes
	L	1894		No X
	14. S			31. Original Site ⊠ Moved □
		hingle		
	1	original Use		32. Major Alterations & Date
		ummer Cottage		Renovation of cottage, 1972
	1	ummer Residence		Renovation of coccage, 1972
		ondition		
	Interi	or		33. Owner Questionnaire Completed 🛭
3. Description	Exter	ior Good		
and the lake, on a steep wooded so The house retains its original dan painted windows, predominately 2/2 Gambrel roof extends over west ver	lope, rk su 2, pl randa osure for il th	below road leverfaces (clapboar us larger window h, joining north at back end of Clesson E. Gowin e 1920's. Prese	el.  cds h  ws on  n and  sout	lakeside, and south bay window. I south verandah roofs to form The verandah. Lake facade (see revery Tho owned a house in the village Towner is educator and chairman of
property at that time.				
0. Significance				
Late Victorian Shingle Style summed dark color scheme, with only minor later styles, blend unobtrusively feeling and color scheme.	r alt	erations. The s	small	er buildings, though of PHOTO
1. Source of Information				34. Prepared by:
				1
History of Dublin, p. 636				WLB/DR
				35. Organization
				36. Date 1/10/83

37. PHOTO P. Banhan 1/12/83

Picture No. 4 Direction Last, Lake side

VIEW FROM LAKE

#### 18. Description (cont'd.)

features a partly recessed wide-gabled dormer giving on to a small screened porch, and the verandah bases are enclosed with new "novelty" siding and small 1/1 windows. On the east is a shed-roofed open entry porch connected by means of open wooden steps to small detached cottage on upper level.

This 1-story upper cottage, recently remodeled, consists of 2 shed-roofed clapboard pavilions with modern single-pane and clerestory windows and two small balconies facing the lake. Color scheme matches house.

Guest cottage through the woods to the south (not visible in the summer) is a small 1-story clapboarded Colonial style guest cottage with tiny wing. It has small 6/6 windows, dark wall surfaces, and sliding glass doors opening on to a lakeside terrace.

		_	_	
Ch	est	iire	Coi	intv

Original Owner  Original Owner  Jolley Cottage  3. Owner's Name Elmer Jolley  4. Owner's Address  180 Meadowbrook Rd., Weston, Mass. 02193  5. Location  Lake Rd. East (West side)  7. Visible from road Yes X No Private Yes No X Yes X No Private Local  Dublin Conservation Commission  Dublin Conservation Commission  Diste Plan with North Arrow  11. Architect  12. Builder  13. Date C. 1935  14. Style  15. Original Use Summer cottage  16. Present Use Residence 17. Condition Interior Exterior good  3. Description  Although its outline is low, with low-pitched gable roof, covered with barked log slabs, is actually 2 stories in he the lake facade is a 1-story modern shed-roofed extension	22. Map & Lot No. 11-2 (.36 acres)  23. Original Range/Lot  24. U.S.G. S. Quadrant (15'/75')
Jolley Cottage  3. Owner's Name Elmer Jolley  4. Owner's Address  180 Meadowbrook Rd., Weston, Mass. 02193  5. Location  Isake Rd. East (West side)  6. Open to Public Yes No X Yes X No Private Local  Dublin Conservation Commission  Dublin Conservation Commission  Distributional  11. Architect  12. Builder  13. Date C. 1935  14. Style  15. Original Use Summer cottage  16. Present Use Residence 17. Condition Interior Exterior good  3. Description  Although its outline is low, with low-pitched gable roof, covered with barked log slabs, is actually 2 stories in he the lake facade is a 1-story modern shed-roofed extension	24. U.S.G. S. Quadrant (15'/75')  Monadnock  25. UTM Reference  1 8 7 4 7 4 7 4 7 4 7 7 7 7 7 7 7 7 7 7 7
Jolley Cottage  3. Owner's Name  Elmer Jolley  4. Owner's Address  180 Meadowbrook Rd., Weston, Mass. 02193  5. Location  Laske Rd. East (West side)  6. Open to Public  Yes No X  Yes X No  9. Local Contact/Organization  Dublin Conservation Commission  Conservation Commission  3. Site Plan with North Arrow  11. Architect  12. Builder  13. Date  C. 1935  14. Style  15. Original Use Summer cottage  16. Present Use Residence  17. Condition Interior Exterior good  3. Description  Although its outline is low, with low-pitched gable roof, covered with barked log slabs, is actually 2 stories in he the lake facade is a 1-story modern shed-roofed extension	Monadnock  25. UTM Reference  1 8 7 4 7 4 7 4 7 4 7 4 7 6 6 7 7 7 7 8 7 8 7 8 7 8 7 8 7 8 7 8
Elmer Jolley  4. Owner's Address  180 Meadowbrook Rd., Weston, Mass. 02193  5. Location  Linke Rd. East (West side)  7. Visible from road Yes X No Private Local  Local Contect/Organization  Dublin Conservation Commission  Dublin Conservation Commission  State Institutional  11. Architect  12. Builder  13. Date C. 1935  14. Style  15. Original Use Summer cottage  16. Present Use Residence  17. Condition Interior Exterior good  3. Description  Although its outline is low, with low-pitched gable roof, covered with barked log slabs, is actually 2 stories in he the lake facade is a 1-story modern shed-roofed extension	Monadnock  25. UTM Reference  1 8 7 4 7 4 7 4 7 4 7 4 7 6 7 7 7 7 7 7 7 7
Elmer Jolley  4. Owner's Address  180 Meadowbrook Rd., Weston, Mass. 02193  5. Location  Lake Rd. East (West side)  7. Visible from road Yes No X Yes X No Private Local  State Institutional  11. Architect  12. Builder  13. Date C. 1935  14. Style  15. Original Use Summer cottage 16. Present Use Residence 17. Condition Interior Exterior good  3. Description Although its outline is low, with low-pitched gable roof, covered with barked log slabs, is actually 2 stories in hethe lake facade is a 1-story modern shed-roofed extension	25. UTM Reference    1   8   7
180 Meadowbrook Rd., Weston, Mass. 02193  5. Location    Ligke Rd. East (West side)	26. Zoning: Rural  Village    27. Prehistoric Site Object Historic Site Structure Building X  28. Significance Evaluation  29. Theme Primary Secondary Other  30. Endangered Yes No X  31. Original Site  Moved    32. Major Alterations & Date
Lighte Rd. East (West side)	Zone Easting Northing  26. Zoning: Rural Village   27. Prehistoric Site Object Historic Site Structure Building X  28. Significance Evaluation  29. Theme Primary Secondary Other  30. Endangered Yes No X  31. Original Site Moved   32. Major Alterations & Date
Lake Rd. East (West side)  7. Visible from road Yes No X Yes X No Private  9. Local Contect/Organization Dublin Conservation Commission  Dublin North Arrow  11. Architect  12. Builder  13. Date C. 1935  14. Style  15. Original Use Summer cottage  16. Present Use Residence 17. Condition Interior Exterior good  3. Description Although its outline is low, with low-pitched gable roof, covered with barked log slabs, is actually 2 stories in he the lake facade is a 1-story modern shed-roofed extension	27. Prehistoric Site Object Historic Site Structure Building X  28. Significance Evaluation  29. Theme Primary Secondary Other  30. Endangered Yes No X  31. Original Site & Moved   32. Major Alterations & Date C. 1970 remodeling  33. Owner Questionnaire Completed
Open to Public   7. Visible from road   8. Ownership   Private   Local   State   Institutional	Historic Site Structure Building X  28. Significance Evaluation  29. Theme Primary Secondary Other  30. Endangered Yes No X  31. Original Site & Moved   32. Major Alterations & Date C. 1970 remodeling  33. Owner Questionnaire Completed
Yes No X Yes X No Private  9. Local Contact/Organization Dublin Conservation Commission  Dublin Conservation Commission  11. Architect  12. Builder  13. Date C. 1935  14. Style  15. Original Use Summer cottage  16. Present Use Residence  17. Condition Interior Exterior good  3. Description Although its outline is low, with low-pitched gable roof, covered with barked log slabs, is actually 2 stories in he the lake facade is a 1-story modern shed-roofed extension	Historic Site Structure Building X  28. Significance Evaluation  29. Theme Primary Secondary Other  30. Endangered Yes No X  31. Original Site  Moved   32. Major Alterations & Date
Dublin Conservation Commission  Dublin Conservation Commission  11. Architect  12. Builder  13. Date  C. 1935  14. Style  15. Original Use Summer cottage  16. Present Use Residence  17. Condition Interior Exterior good  3. Description Although its outline is low, with low-pitched gable roof, covered with barked log slabs, is actually 2 stories in he the lake facade is a 1-story modern shed-roofed extension	Building X  28. Significance Evaluation  29. Theme Primary Secondary Other  30. Endangered Yes No X  31. Original Site  Moved   32. Major Alterations & Date C. 1970 remodeling  33. Owner Questionnaire Completed
Dublin Conservation Commission  Distributional  11. Architect  12. Builder  13. Date  C. 1935  14. Style  15. Original Use Summer cottage  16. Present Use Residence 17. Condition Interior Exterior good  3. Description  Although its outline is low, with low-pitched gable roof, covered with barked log slabs, is actually 2 stories in he the lake facade is a 1-story modern shed-roofed extension	28. Significance Evaluation  29. Theme Primary Secondary Other  30. Endangered Yes No X  31. Original Site & Moved    32. Major Alterations & Date
Dublin Conservation Commits Solid Institutional  11. Architect  12. Builder  13. Date	29. Theme Primary Secondary Other  30. Endangered Yes No X  31. Original Site & Moved   32. Major Alterations & Date C. 1970 remodeling  33. Owner Questionnaire Completed
12. Builder  13. Date  14. Style  15. Original Use Summer cottage  16. Present Use Residence  17. Condition Interior Exterior good  3. Description  Although its outline is low, with low-pitched gable roof, covered with barked log slabs, is actually 2 stories in he the lake facade is a 1-story modern shed-roofed extension	Primary Secondary Other  30. Endangered Yes No X  31. Original Site & Moved    32. Major Alterations & Date c. 1970 remodeling  33. Owner Questionnaire Completed
13. Date  C. 1935  14. Style  15. Original Use Summer cottage  16. Present Use Residence  17. Condition Interior Exterior good  3. Description  Although its outline is low, with low-pitched gable roof, covered with barked log slabs, is actually 2 stories in he the lake facade is a 1-story modern shed-roofed extension	Secondary Other  30. Endangered  No X  31. Original Site  Moved   32. Major Alterations  Date  c. 1970 remodeling  33. Owner Questionnaire Completed
13. Date  C. 1935  14. Style  15. Original Use Summer cottage  16. Present Use Residence  17. Condition Interior Exterior good  3. Description  Although its outline is low, with low-pitched gable roof, covered with barked log slabs, is actually 2 stories in he the lake facade is a 1-story modern shed-roofed extension	Other  30. Endangered Yes No X  31. Original Site 2 Moved   32. Major Alterations & Date C. 1970 remodeling  33. Owner Questionnaire Completed
c. 1935  14. Style  15. Original Use Summer cottage  16. Present Use Residence 17. Condition Interior Exterior good  3. Description Although its outline is low, with low-pitched gable roof, covered with barked log slabs, is actually 2 stories in he the lake facade is a 1-story modern shed-roofed extension	30. Endangered  Yes  No X  31. Original Site  Moved   32. Major Alterations & Date  C. 1970 remodeling  33. Owner Questionnaire Completed
c. 1935  14. Style  15. Original Use Summer cottage  16. Present Use Residence 17. Condition Interior Exterior good  3. Description Although its outline is low, with low-pitched gable roof, covered with barked log slabs, is actually 2 stories in he the lake facade is a 1-story modern shed-roofed extension	No X  31. Original Site 20 Moved   32. Major Alterations & Date  c. 1970 remodeling  33. Owner Questionnaire Completed
14. Style  15. Original Use Summer cottage  16. Present Use Residence 17. Condition Interior Exterior good  3. Description Although its outline is low, with low-pitched gable roof, covered with barked log slabs, is actually 2 stories in he the lake facade is a 1-story modern shed-roofed extension	31. Original Site 20 Moved   32. Major Alterations & Date c. 1970 remodeling  33. Owner Questionnaire Completed
15. Original Use Summer cottage  16. Present Use Residence 17. Condition Interior Exterior good  3. Description Although its outline is low, with low-pitched gable roof, covered with barked log slabs, is actually 2 stories in he the lake facade is a 1-story modern shed-roofed extension	32. Major Alterations & Date c. 1970 remodeling  33. Owner Questionnaire Completed
Summer cottage  16. Present Use Residence  17. Condition Interior Exterior good  3. Description Although its outline is low, with low-pitched gable roof, covered with barked log slabs, is actually 2 stories in he the lake facade is a 1-story modern shed-roofed extension	c. 1970 remodeling  33. Owner Questionnaire Completed
16. Present Use Residence 17. Condition Interior Exterior good 3. Description Although its outline is low, with low-pitched gable roof, covered with barked log slabs, is actually 2 stories in he the lake facade is a 1-story modern shed-roofed extension	33. Owner Questionnaire Completed □
Residence  17. Condition Interior Exterior good  3. Description Although its outline is low, with low-pitched gable roof, covered with barked log slabs, is actually 2 stories in he the lake facade is a 1-story modern shed-roofed extension	
17. Condition Interior Exterior good  3. Description Although its outline is low, with low-pitched gable roof, covered with barked log slabs, is actually 2 stories in he the lake facade is a 1-story modern shed-roofed extension	
Interior Exterior good  3. Description Although its outline is low, with low-pitched gable roof, covered with barked log slabs, is actually 2 stories in he the lake facade is a 1-story modern shed-roofed extension	
Exterior good  B. Description  Although its outline is low, with low-pitched gable roof, covered with barked log slabs, is actually 2 stories in he the lake facade is a 1-story modern shed-roofed extension	
B. Description Although its outline is low, with low-pitched gable roof, covered with barked log slabs, is actually 2 stories in he the lake facade is a 1-story modern shed-roofed extension	this rustic lakeside cottage
horizontal boarding beneath a range of modern windows. Sm road (west) side, inset screened porch on the south, and m boarded outbuildings to the north, and one bathhouse on so The house is set on a narrow wooded lot between the road and bordered by low stone walls on the road side.  9. History  Site of the early (c. 1900) Bancroft cottage, rebuilt by a updated and remodeled c. 1970.	(formerly a porch) covered with all single-pane windows on the assive stone chimney. Two small buth, all 1-story and gabled roofed. d and the lake (to its west),
O Significance  Log surfaces give a "rustic" feeling to this recent lakesi blend with the forest surroundings.	de summer cottage and PHOTO over
1. Source of Information	34. Prepared by:
Dublin Town Reports (tax records)	FEE D (DD
DUDITIE TO 111 TO POT CO / COMM TO CO PAC/	WLB/DR

36. Date

1/10/83

# DUBLIN, NEW HAMPSHIRE: HISTORIC RESOURCES INVENTORY 37. PHOTO P. Bauhan 1/12/83 Roll No. Picture No. 6 Direction West

HOUSE FROM ROAD VIEVY

Cheshire County

			,
Historic Name (s)			22. Map & Lot No. 11 - 8
Original Owner			23. Original Range/Lot
Present Name SEAVE	R HOUSE		
Oursele Name	· · · · · · · · · · · · · · · · · · ·		24. U.S.G. S. Quadrant (15'/75')
Owner's Name Georg	ia Seaver Fletche:	r	Monadnock 25, UTM. Reference
Owner's Address	Road, Dublin, NH	03444	1   8   7
5. Location	-100117 -111		Zone Easting Northing  26. Zoning: Rural
Lake Road Ea	st (east side)		Lonning, Nurar L. Village L.
i	7. Visible from road	8. Ownership	Z7. Prehistoric Site Object
Yes No X	Yes No X	Private	Historic Site Structure
S. Local Contact/Organization	dia Gamaiasia	Local	Building X
Dublin Conserva	ttion Commission	Institutional	28. Significance Evaluation
0. Site Plan with North Arrow	11.	Architect	29. Theme
	ļ <u>.</u>	G.H. Cabot/G. Seav	er Primary
	12.	Builder	Secondary
			Other
	13.	Date	30. Endangered Yes
	14	c. 1955 Style	No
	'-	Colonial Revival	31. Original Site → Moved □
	15	Original Use	32. Major Alterations & Date
		Residence	
	16	Present Use	
	-	Residence	
	·	Condition erior	
		terior	33. Owner Questionnaire Completed □
block below and hor and exposed rafters which also features angles a heavy wood onto a wide wooden balcony extends alo North of house is a 19. History  Designer-builder T. first husband in de	izontal board sur: . Main entrance, large exterior co en pergola. On th porch (on 2nd floo ng west side, fact single-entry, from H. Cabot, Jr. col- sign and building	Faces above. Low- a paneled and gla oncrete block chim ne south side 2 ti or) and a paved br ing Dublin Lake. ame 2-car garage w laborated with his of this home c. 1	on, built on two levels, painted concret pitched gable roof, overhanging eaves zed doorway, is on upper level (east) ney, and extending from it at right ers of large full-length windows open ick terrace below. A narrow wooden Interior contains large studio room. ith gable roof.  daughter (the present owner) and her 955. An artist herself, she is the ughter of Raphael Pumpelly.
Italianate overtone latter hallmarks of Dublin art colony b	s (pergolas, terra T.H. Cabot's buil ut recent date mal	aces, eaves and pa Ldings in Dublin.	(glassed areas on south) and inted concrete block), the Identified with ongoing over ibuting.
Dublin Invoice and	Taxes		WLB/DR
Owner			35. Organization
			35. Organization

36. Date

1/10/83

37. PHOTO P.L. BAUHAN

Roll No.

Picture No. 107 G

Direction

Side view facing north

GARDEN SIDE (HTUBE)

PHOTO B. HARRIS 4/83 AN - 8 FACING S.W.

FRONT ELEVATION (EAST)

Cheshire County

1. Historic Name (s)	GLIMPSEWOOD		22. Map & Lot No. 11 - 19
Original Owner	Thomas Wentworth Hi	gginson	23. Original Range/Lot
sent Name		<del></del>	V - 12 - 9
	GLIMPSEWOOD	·	24. U.S.G. S. Quadrant (15'/75')
3. Owner's Name			Monadnock
	Mrs. C. Ervin McKee	n	25, UTM Reference
4. Owner's Address	4 Governor Square,	Peterborough, NH 02458	7 3 8 7 9 4 7 5 3 8 2 Zone Easting Northing
5. Location	Lake Road		26. Zoning: Rural
6. Open to Public	7. Visible from road	8. Ownership	27. Prehistoric Site Object
Yes No X	Yes X No	Private	Historic Site Structure
9. Local Contact/Organiz	ation	Local	Building X
Dublin Cons	servation Commiss	ion State Institutional	28. Significance Evaluation
- 1		11. Architect	29. Theme
			Primary American Literature
		12. Builder	Secondary <u>Cultural</u>
			Other Summer Colony
		13. Date	30. Endangered Yes
		1890	No X
		14. Style Shingle Style	31. Original Site XIX Moved □
		15. Original Use Summer Residence	32. Major Alterations & Date
		16. Present Use Year round Residence	
		17. Condition	1
		Interior good	33. Owner Questionnaire Completed □
18. Description	·	1	

Modest 2-story frame house of L-shaped plan, (part of which is an ell added later) with shingles above and clapboards below. Double windows prevail with 4/4 and 6/6 sash, and above the front door is a projecting bay with triple window. Original "natural" shingle surfaces have been modernized and painted white. House is in a wooded setting near Dublin Lake in secluded location. Across the drive, just to southwest, is a l-story white clapboarded 3-car garage with 6/6 windows (formerly carriage shed).

19. History

See continuation sheet

20.	Significance	Tr		_
	Typical of more modest summer cottages, Glimpsewood was visited by various literati, artists, and others who made this section of town known as "Latin Quarter" (for example, Mark Twain). Higginson was a major figure in the Dublin artists' and writers' colony.		PHOTO Over	
21 V	Source of Information A.M. Wells. Dear Preceptor, Life & Times of Thos. Wentworth Higginson, Boston, 1963.			
•	History of Dublin, pp. 636, 304, 550 Allison, Dublin Days, pp. 103-106			-
	Brooks, Van Wyck. New England: Indian summer, pp. 128-133 36. Date 2/10/79			-

Roll No Pictura No Direction	front	58270 19A. Afacing eas	has not char	•	photosväärtaker Ocubaci 4/	1.

D.P. W

PHOTO: D.P.W 1-82

# 16

Himpsewood garage / front facing south

#### **CONTINUATION SHEET**



# History

Built in 1890 by Col. Thomas Wentworth Higginson (1823-1911), a major American literary figure (edited the works of Emily Dickinson and biographies of Longfellow and Whittier); Unitarian clergyman, abolitionist (commanded the first Negro regiment in the Civil War); early advocate of women's rights, and friend of Emerson, Thoreau, and Hawthorne, et al. Higginson provided an important link between the early literary visitors to Monadnock (Emerson, Thoreau et al.) and the permanent colony at the end of the century. Like Prof. Raphael Pumpelly (see #104) he abandoned Newport for the simpler life of Dublin, where he summered for a decade before building this cottage. Higginson's wife, Mary Thatcher, was a poet and author in her own right. Until his death "Glimpsewood" was visited by many artists, writers, and other prominent people of the day.

Cheshire County

1. Historic Name (s)	<del></del>	Chestine Count
1. Historic Name (s)		22. Map & Lot No. 6 - 15 (8.7 acres in district)
Original Owner		23. Original Range/Lot
Present Name HAMPERS LAND (no bui	ldings)	
3. Owner's Name		24. U.S.G. S. Quedrent (15'/75')  Monadnock
Dr. Constantine and	Joyce Hampers	25, UTM, Reference
P.O. Box Z, Dublin,	NH 03444	1   8   7       4   7
5. Location Lake Road East (east	side)	26. Zoning: Rural칩 Village 🏻
Open to Public 7. Visible from road	8. Ownership	27. Prehistoric Site Object
Yes No X Yes X No	Private	X Historic Site Structure
9. Local Contact/Organization	Local	Building
Dublin Conservation Commis	sion State Institutional	28. Significance Evaluation
. Site Plan with North Arrow	11. Architect	29. Theme
	<u> </u>	Primary Scenic - Visual
	12. Builder	Secondary
	13. Date	30. Endangered Yes
		No
	14. Style	31. Original Site □ Moved □
	15. Original Use	32. Major Alterations & Date
		Major Alterations & Date
	16. Present Use	
	17. Condition	·
	17. Condition	20 Owner Ower times in Owner times
	Exterior	33. Owner Questionnaire Completed □
lies outside the Lake District. cel lies between "Glimpsewood" (# small pond to the right of the st	Heavily wooded with 108) and Hill Cottagone gate posts.	ands near the hilltop to the east and hemlock, pine and hardwoods, the parge (#109) properties. There is a very
Wooded area, small pond and drive visual character and continuity of perimeter. Except for stone post period of greatest significance.	of the district, and	within 1000 feet easement
. Source of Information		34. Prepared by:
Dublin Town Reports (tax lists)		
		WLB/NC/DW
	•	WLB/NC/DW 35. Organization

Roll No.	
Picture No.	
Direction	

# (BATHHOUSE 108-F NON-CONTRIBUTING) DLD 108 DUBLIN, NEW HAMPSHIRE: HISTORIC RESOURCES INVENTORY

DLD 108-B - 108-F

				22. Map & Lot No.   10-14 through 10-18, plus	11-1
Original Owner				23. Original Range/Lot	(.45 acr
<sup>o</sup> resent Name	<del></del>				
6 small lakeside lots with on	e bathh	ouse		24. U.S.G. S. Quadrant (15'/75')	
3. Owner's Name				Monadnock	
Multiple - see reverse side.				25, UTM, Reference	
4. Owner's Address				1   8   7       4   7     2   Nor	thing
Lake Road, South (North side)				26. Zoning: Rural □ Village □	
6 Open to Public 7. Visible from road		8. Ownership	<u></u>	27. Prehistoric Site Object	
Yes No X , Yes X No		Private	x	Historic Site Structure	
9. Local Contact/Organization		Local	H	Building X	
Dublin Conservation Commi	ssion	State Institutional		28. Significance Evaluation	
10. Site Plan with North Arrow	11. A	Architect		29. Theme	•
	L			Primary	-
	12. B	Builder	•	Secondary	_
	ļ			Other	
	13. 0	Date		30. Endangered Yes	
				No	<del></del>
	14. S	tyle		31. Original Site   Moved	
	15. C	Original Use		32. Major Alterations & Date	
	16. P	resent Use			•
	17. C	Condition			
	Interi	ior		33. Owner Questionnaire Completed □	
A group of 6 contiguous very between Lake Road South and t	he wate	Lakeside lots, or er's edge, and l	betwee	e of which stands a small ba en the Jolley Cottage (#107-	-F) and
A group of 6 contiguous very	small I he wate ). The	lakeside lots, or ser's edge, and le lots are part. The largest lot	betwee ially	of which stands a small baen the Jolley Cottage (#107-wooded, and the bathhouse i	-F) and Is
A group of 6 contiguous very between Lake Road South and t the Loon Point property (#112 reached by footpath off the r or less.	small I he wate ). The	lakeside lots, or ser's edge, and le lots are part. The largest lot	betwee ially	of which stands a small baen the Jolley Cottage (#107-wooded, and the bathhouse i	-F) and Is
A group of 6 contiguous very between Lake Road South and t the Loon Point property (#112 reached by footpath off the r or less.  SEE REVERSE SIDE for Owners a	small I he wate ). The	lakeside lots, or ser's edge, and le lots are part. The largest lot	betwee ially	of which stands a small baen the Jolley Cottage (#107-wooded, and the bathhouse i	-F) and Is
A group of 6 contiguous very between Lake Road South and t the Loon Point property (#112 reached by footpath off the r or less.  SEE REVERSE SIDE for Owners a	small I he wate ). The	lakeside lots, or ser's edge, and le lots are part. The largest lot	betwee ially	of which stands a small baen the Jolley Cottage (#107-wooded, and the bathhouse i	-F) and Ls
A group of 6 contiguous very between Lake Road South and t the Loon Point property (#112 reached by footpath off the r or less.  SEE REVERSE SIDE for Owners a	small I he wate ). The	lakeside lots, or ser's edge, and le lots are part. The largest lot	betwee ially	of which stands a small baen the Jolley Cottage (#107-wooded, and the bathhouse i	-F) and Is
A group of 6 contiguous very between Lake Road South and t the Loon Point property (#112 reached by footpath off the r or less.  SEE REVERSE SIDE for Owners a	small I he wate ). The	lakeside lots, or ser's edge, and le lots are part. The largest lot	betwee ially	of which stands a small baen the Jolley Cottage (#107-wooded, and the bathhouse i	-F) and Ls
A group of 6 contiguous very between Lake Road South and t the Loon Point property (#112 reached by footpath off the r or less.  SEE REVERSE SIDE for Owners a	small I he wate ). The	lakeside lots, or ser's edge, and le lots are part. The largest lot	betwee ially	of which stands a small baen the Jolley Cottage (#107-wooded, and the bathhouse i	-F) and Ls
A group of 6 contiguous very between Lake Road South and t the Loon Point property (#112 reached by footpath off the r or less.  SEE REVERSE SIDE for Owners a	small I he wate ). The	lakeside lots, or ser's edge, and le lots are part. The largest lot	betwee ially	of which stands a small baen the Jolley Cottage (#107-wooded, and the bathhouse i	-F) and Ls
A group of 6 contiguous very between Lake Road South and t the Loon Point property (#112 reached by footpath off the r or less.  SEE REVERSE SIDE for Owners a	small I he wate ). The	lakeside lots, or ser's edge, and le lots are part. The largest lot	betwee ially	of which stands a small baen the Jolley Cottage (#107-wooded, and the bathhouse i	-F) and Is
A group of 6 contiguous very between Lake Road South and t the Loon Point property (#112 reached by footpath off the r or less.  SEE REVERSE SIDE for Owners a	small I he wate ). The	lakeside lots, or ser's edge, and le lots are part. The largest lot	betwee ially	of which stands a small baen the Jolley Cottage (#107-wooded, and the bathhouse i	-F) and Is
A group of 6 contiguous very between Lake Road South and t the Loon Point property (#112 reached by footpath off the r or less.  SEE REVERSE SIDE for Owners a	small I he wate ). The	lakeside lots, or ser's edge, and le lots are part. The largest lot	betwee ially	of which stands a small baen the Jolley Cottage (#107-wooded, and the bathhouse i	-F) and Is
A group of 6 contiguous very between Lake Road South and t the Loon Point property (#112 reached by footpath off the r or less.  SEE REVERSE SIDE for Owners a	small I he wate ). The	lakeside lots, or ser's edge, and le lots are part. The largest lot	betwee ially	of which stands a small baen the Jolley Cottage (#107-wooded, and the bathhouse i	-F) and Ls
A group of 6 contiguous very between Lake Road South and t the Loon Point property (#112 reached by footpath off the r or less. SEE REVERSE SIDE for Owners a  19. History  20. Significance Wooded strip of lakeshore lan with summer colony buildings	small I he wate ). The oad. The nd Desc	a small wooden	between ially is 1, bathlal back	e of which stands a small been the Jolley Cottage (#107-wooded, and the bathhouse in 1/4 acre and the rest all one in 1/4 acre and t	-F) and Is
A group of 6 contiguous very between Lake Road South and the Loon Point property (#112 reached by footpath off the ror less.  SEE REVERSE SIDE for Owners a see Side for Owners a see Reverse Side for Owners a see Reverse Side for Owners a see Reverse Side for Owners a see Side for Owner	small I he water oad. The oad. The oad of the oad	a small wooden the district's element is the	bathlal perio	nouse that is compatible ekground. The landscape of greatest significations, new, but of good	-F) and is e-tenth
A group of 6 contiguous very between Lake Road South and the Loon Point property (#112 reached by footpath off the ror less.  SEE REVERSE SIDE for Owners a	small I he water oad. The oad. The oad of the oad	a small wooden the district's element is the	bathlal perio	nouse that is compatible ekground. The landscape od of greatest signifinouse, new, but of good traditions of its	FHOTO
A group of 6 contiguous very between Lake Road South and the Loon Point property (#112 reached by footpath off the ror less.  SEE REVERSE SIDE for Owners a see Side for Owners a see Reverse Side for Owners a see Reverse Side for Owners a see Reverse Side for Owners a see Side for Owner	small I he water oad. The oad. The oad of the oad	a small wooden the district's element is the	bathlal perio	nouse that is compatible ekground. The landscape of greatest significations, new, but of good	FHOTO
between Lake Road South and the Loon Point property (#112 reached by footpath off the ror less.  SEE REVERSE SIDE for Owners a  19. History  20. Significance  Wooded strip of lakeshore lan with summer colony buildings has not significantly altered cance. The only "non-contrib architectural quality, combining architect, A. R. James.	small I he water oad. The oad. The oad of the oad	a small wooden the district's element is the	bathlal perio	nouse that is compatible ekground. The landscape od of greatest signifinouse, new, but of good traditions of its	FHOTO
A group of 6 contiguous very between Lake Road South and the Loon Point property (#112 reached by footpath off the ror less.  SEE REVERSE SIDE for Owners a see Reverse Side for Owners a with summer colony buildings has not significantly altered cance. The only "non-contribution architectural quality, combining architect, A. R. James.  1. Source of Information	small I he water oad. The oad. The oad of the oad	a small wooden the district's element is the	bathlal paric	nouse that is compatible ekground. The landscape od of greatest signifinouse, new, but of good traditions of its  34. Prepared by:	FHOTO

37. PHOTO W.L. Bauhan 4/83
Roll No. <u>AO</u>

Picture No. 23
Direction Facing N.W.

180-F Eaton-Von Stade Bathhouse

- Two small lakeside lots (No. 10-18 and 11-1; acreages: .25 and .1)

  Dublin Lake Club (same owner as #106)

  Two small lots owned by the Dublin Lake Club on lakeshore, partially wooded. No buildings
- 108-C Cabot Lakeside lot (No. 10-16; Acreage: .01)

  T. H. Cabot, Jr. (owner of #107A)

  Tiny piece of lakeshore property, partially wooded. No buildings.
- 108-D <u>Trumbull lakeside lot</u> (No. 10-17; acreage: .01)

  (Pumpelly Trustees)

  Tiny strip of wooded lakeshore property. No buildings.
- 108-E Barker lakeside lot (No. 10-15; acreage: .02)
  William and Susan Barker, P.O. Box 101, Dublin, N.H. 03444.
  Small strip of wooded lakeshore property with no buildings.
- Luette Eaton and Susan R. Von Stade, P.O. Box 107

  Small modern 1-story narrow rectangular bathhouse with vertical redwood siding, its gable roof broken by an open interval between the two sections. Small single-pane windows beneath eaves. Designed by Dublin architect, A. R. James, c. 1970.

3/13/79

Cheshire	County
----------	--------

1. Historic Name (s) "HILL COTTAGE"	22. Map & Lot No.	
Mrs. J.S. Copley Gre	ene/Prof. H.B. Hill	10 - 21 23. Original Range/Lot
Present Name	V - 12 - #8	
	24. U.S.G. S. Quadrant (15'/75')	
3. Owner's Name Nathaniel Anable	Monadnock	
4. Owner's Address  Lake Rd., Dublin, N.	25, UTM, Reference 1   8   7   3   8   6   2   4   7   5   3   7   3	
5. Location		Zone Easting Northing  26. Zoning: Rural⊠ Village □
Off Lake Road, South		- Lonning, Rutaras Village L
6. Open to Public 7. Visible from road	8. Ownership	27. Prehistoric Site Object
Yes No X Yes No X  9. Local Contact/Organization	Private	Historic Site Structure Building X
Dublin Conservation Commiss		28. Significance Evaluation
	11. Architect	29. Theme
		Primary Summer & Artists' Colony
	12. Builder	Secondary Education Other
	13. Date	30. Endangered Yes
	1882	No X
	14. Style	31. Original Site ⊠ Moved □
	Farmhouse/Vernacular 15. Original Use	32- Major Alterations & Date
	Summer cottage	Addition c.1920's-30's.
	16. Present Use	Torn down 1980.
·	Residence	-
	Interior	33. Owner Questionnaire Completed 哲
	Exterior fair	
S.E. of house, with stained boar	d surfaces, and large s being renovated and sou	I frame studio (now workshop) to studio window which breaks cornice on ath gable-end has been covered by ang, overlooking Dublin Lake.
9. History		
See continuation sheet		
*		
in the second se		
20. Significance		
One of the original cottages of ment of artists & intellectuals et. al.), and summer home of Ame	(Abbott Thayer, J. Lind	don Smith, T.W. Higginson, PHOTO
21. Source of Information		34. Prepared by:
See continuation sheet		WLB/WM
		35. Organization
	•	36. Date 3/1 3/79

DUBLIN, NEW HAMPSHIRE: HISTORIC RESOURCES INVENTORY
37. PHOTO N. Anable 1/14/83

Roll No. AK
Pleture No. 32
Direction South, Lakescole View

STUDIO & HOUSE - LAKE SIDE

#### **CONTINUATION SHEET**

## 19. History

One of the first two summer cottages (both built in 1882) on the south side of Dublin Lake, on part of the old Phillips Farm, bought that year by Mary Appleton Greene, widow of J.S. Copley Greene of Boston. The cottage was built by Harvard chemistry professor Henry B. Hill (on a lifetime lease from Mrs. Greene) and his wife Ellen Shepard, whose sisters were Mrs. Raphael Pumpelly and Mrs. G.H. Putnam, wife of the publisher (G.P. Putnam & Son) and aunt of Mrs. Joseph Lindon Smith, later leader of the summer colony. Subsequently the summer home of the Hill's son, American composer Edward Burlingame Hill (1872-194?) chairman of the Harvard Music department. Most recent owner, Anthony Anable, Jr., was former harpsichord-maker (Monadnock Harpsichords).

House was "enlarged" May 1884; and kitchen addition put on in the 1920's or 30's, and torn down 1980.

## 21. Source of Information

History of Dublin, p. 637

Peterborough Transcript, 5/10/1883; 5/8/1884

Smith, Corinna Lindon, Interesting People, pp. 10, 183, 425.

Who's Who in America, 1932-33 (Hill)

Cabot, T.H., Jr., Interview, 5/1/80

Lease for life, M.A. Greene to Ellen G. Hill. Oct. 1, 1899, Vol. 321, p. 479.

Cheshire County

1. Historic Name (s)					22. Map & Lot No. 10 -19 (3.2 acres)
Original Owner				23. Original Range/Lot	
oresent Name	EEHOUSE"	_			
3. Owner's Name				24. U.S.G. S. Quadrant (15'/75')  Monadnock	
Peter and Luan Hewitt					25, UTM Reference
. Owner's Address	et, Providence, R	эт ∩	02906		1   8   7
. Location	et, Hovidence, K				Zone Easting Northing  26. Zoning: Rural   Village
Off Lake Road	South, (south si	de)			Lowny, Notal D. Village D.
Open to Public	7. Visible from road		8. Ownership		27. Prehistoric Site Object
Yes No X Local Contact/Organization	Yes No		Private	-X	Historic Site Structure Building X
-	vation Commiss	ion			28. Significance Evaluation
			Institutional		
Site Plan with North Arrow	,	11. 4	Architect		29. Theme
		12. E	Carl Koch		Secondary
					Other
		13. t			30. Endangered Yes
		14 5	1966 Style		No 31. Original Site XX Moved □
		1	ntemporary "Tech		
		ļ	Original Use		32. Major Alterations & Date
		<del></del>	Residence		
		1	Present Use Residence	i	
			Condition		
		Inter	rior		33. Owner Questionnaire Completed 2
3. Description		Exte	rior		
most prominent on open deck with rai wooden doorway.	the north and eatling, which exte	st c	overlooking Dubl along west side	in La	ng, with large glass windows, ke. On north facade is large the front entrance, a plain to modular design by architect months.
O. Significance					
Though modern in s			_		echbuilt" wooden house in
wooded location is	s compatible in s		e, materials and	1 SITI	over
vooded location is colony cottages.	s compatible in s Non-contributing		e, materials and	1 SICI	OVER  34. Prepared by:
vooded location is colony cottages.	s compatible in s Non-contributing		e, materials and	i siti	over
vooded location is colony cottages.	s compatible in s Non-contributing		e, materials and	i siti	Over
wooded location is colony cottages.  1. Source of Information Dublin Town Report	s compatible in s Non-contributing		e, materials and		34. Prepared by:  WLB/DR :

DUBLIN,	NEW HAMPSH	HIRE: HISTORIC RESOURCES INVENȚORY
37. PHOTO	P. Bauhan	1/12/83

Picture No. 8

Direction West Side riew

Cheshire County

, , , , , , , , , , , , , , , , , , ,		Chesine County
1. Historic Name (s)		22. Map & Lot No. 10 -20 (1.2 acres)
Original Owner Clifford Johnson  Oresent Name	23. Original Range/Lot	
BARKER HOUSE	24. U.S.G. S. Quadrant (15'/75')	
3. Owner's Name		Monadnock
William and Susan	K. Barker	25, UTM, Reference
1. Owner's Address		1 8 7 1 1 4 7 1 1 1
P. O. Box 101, Dub	lin, NH 03444	Zone Easting Northing
Lake Road South (south side)		26. Zoning: Rural 🗆 Village 🗆
. Open to Public 7. Visible from road	8. Ownership	27. Prehistoric Site Object
Yes No X Yes X No	Private	X Historic Site Structure
9. Local Contact/Organization	Local	Building X
Dublin Conservation Commiss	ion   State   Institutional	28. Significance Evaluation
N. C'ar Diagram A.	<del>~~~~\~~~~~~~~~~~~~~~~~~~~~~~~~~~~~~~~</del>	
). Site Plan with North Arrow	11. Architect Alexander R. James	29. Theme
	<u> </u>	Primary
	12. Builder	Secondary
		Other
	13. Date	30. Endangered Yes
	1953-54	No
	14. Style	31. Original SiteX□ Moved □
	Modernist	
	15. Original Use	32. Major Alterations & Date
	Residence	
	16. Present Use	
	Residence	
	17. Condition	
	Interior	33. Owner Questionnaire Completed 2
	Exterior Good	
as horizontal groupings of casemen porch, and on its north side an op	d-ro <b>s</b> fed south and ea t and fixed windows. en woooden deck which	odernist style emphasized by low- ast additions (on uphill side) as well Off east wing is a flat-roofed screen h overlooks Dublin Lake. Dark color are two single story boarded (see over
9. History Clffford Johnson, the original owne grandson of William James, to desi Dining room was added in 1976, and	gn the house, one of	Jame's earlier designs in Dublin.
D. Significance Early example of architect Alexand Style, but wooden materials harmon tecture in the district. Reflects quality. Non-contributing.	ize with natural sur	roundings and earlier archi-
1. Source of Information		34. Prepared by:
Architect's plans (dated Oct. 1953	)	WLB/DR
Oublin Town Reports (tax lists)		
· · · · · · · · · · · · · · · · · · ·		35. Organization
		36. Date 1/10/83

# DUBLIN, NEW HAMPSHIRE: HISTORIC RESOURCES INVENTORY 37. PHOTO P. Banhan //12/83

Pleture No. 7
Direction | East front view on Lake side

18. Description (cont'd.) outbuildings with low gable roofs: one a shed with small greenhouse addition, and the other a 2-car garage.

Cheshire County

		<del></del>			
1. Historic Name (s) LONE T	FEE HILL/TIADNOCK	22. Map & Lot No. 6 - 14			
Original Owner Mary A	ppleton Greene/Henr				
Present Name				23. Original Range/Lot  IV - 12 - 2	
HIGH W	INDS			24. U.S.G. S. Quadrant (15'/75')	
3. Owner's Name	······································	<del></del>		Monadnock	
F. Coi	t Johnson			25, UTM, Reference	
4. Owner's Address				1   1   8     7   3   8   5   5           4   7   5   3   5   2	
	i, N.H. 03444			Zone Easting Northing	
5. Location	dro Dood			26. Zoning: Rurak⊠ Village □	
6. Open to Public	ike Road  7. Visible from road	8. Ownership		27. Prehistoric Site Object	
Yes No X	Yes No X	Private	x		
9, Local Contact/Organization	100 110 12	Local		Historic Site Structure  Building X	
•	ration Commission			28. Significance Evaluation	
Dublin Conserv	ation commission	Institutional		20. Digitition Conduction	
•	11.	Architect		29. Theme	
_	,	مستوسف هد		Primary Historical-Literary	
_	12.	Builder	·	Secondary Summer Colony	
-				Other Architecture	
	13.	Date		30, Endangered Yes	
		1900		No X	
	14.	Style	_	31. Original Site CxxMoved 🗆	
		Queen Anne-Shing	1те		
	15.	Original Use		32. Major Alterations & Date	
	16	Summer cottage Present Use	<del></del>	1905 - Additions	
	10.	Residence		1930's - Updating glass porch	
	17.	Condition		1	
	<b>\</b>	l manulus.		33. Owner Questionnaire Completed ₪	
Exterior good		35. Owner adestromate Completed &			
18. Description	· · · · · · · · · · · · · · · · · · ·			<b>*</b>	
showing addition Lone Tree Hill. suggest Colonial (Queen Anne Styl also includes ca the terraced ros	ns over the years (in Although the current land in Although the current land appearance. Land arriage house and so	1905 and in the 19 ent white-on-white e shingles were or age glassed-in por mall studio-garder	930's e pain rigina rch an n hous	y prominent overhanging eaves, and ), and situated near the peak of nt scheme and some 6/6 windows ally stained giving a Victorian nd terrace at the rear. Property se, or "gazebo" which is part of The terraced slopes leading (See continuation sheet)	
19. History					
See continuation	n sheet				
				· <del></del>	
the summer colo cians, artists Shingle Style s	ny and associated a and writers. Altho	s part of the "La <sup>.</sup> ugh "Colonialized	tin Q "in	r in the development of uarter" with notable musi- the 1930's, the house is an Revival lines, plus	
aurce of Information				34. Prepared by:	
See continuatio	n sheet			WLB/WM/LS	
			35. Organization		

36. Date

8/14/79

DUBLIN, NEW HAMPSHI	E: HISTORIC	RESOURCES	INVENTORY
---------------------	-------------	-----------	-----------

37. PHOTO DPW 9/80

Roll No.

Picture No.

Direction

I verify that the appearance of this structure has not changed since the photo was taken.

Co-f-Backer 4/83

HOUSE-FRONT ELEVATION

AP-16 FACING WEST

#### **CONTINUATION SHEET**

## 19. History

Mark Twain's summer residence from May to Sept., 1905. This summer cottage on the south side of the Lake was built in 1900 on the large tract comprising the former Phillips Farm, later called "Latin Quarter", the writers and artists colony concentrated in this area.

The house was the last of several cottages built by summer pioneer Mrs. J.S. Copley Greene (who had acquired the tract in 1882), in this case for her son, noted author-play-wright Henry Copley Greene (1871-c.1941), recipient of the Croix de Guerre and Medaille de la Reconnaissance for World War I relief work in France. From them Mark Twain leased the house in 1905 for the first and happier of two summers he spent in Dublin. Afterwards the house was enlarged in the fall of 1905. Subsequent owners were William and Rebecca Taylor (artist daughter of Egyptologist Jos. Lindon Smith), 1929; and music patroness & professional pianist Mrs. Jane Thaw, after 1935, when many notable musicians stayed here, among them Serge Koussevitsky, conductor of Boston Symphony Orchestra & founder of Tanglewood.

## 21. Source of Information

History of Dublin, pp. 607-09, 629, 647, 684
Allison, Dublin Days Old and New, pp. 125-138.

Paine, A.B. Mark Twain, A Biography. N.Y., 1912, (Vol. III)

Peterborough Transcript, 9/27/1900, 3/6/05, 5/7/05

Cooke, G.W., "Old Times & New in Dublin, N.H.", New England Magazine, Aug., 1899
Who's Who in America, 1933-34, (H.C. Greene)

## 18. Description (continued)

up to the house are planted with rock plants, day lilies and broad leafed evergreens. The garden was designed by a former owner (late 1940's), Mrs. Chester B. Humphrey. Sited with views toward Monadnock, the house is reached by a long winding driveway, terminating in a large circle.

Carriage House, located on w. side of drive below house, is an unaltered 1-1/2 story rectangular gabled structure, with prominent overhanging eaves and cross-gable above 3 folding (old style) garage doors. Board siding, 6/6 windows and addition to rear. Built early 1900<sup>1</sup>s.

Cheshire	Counts
CHESITIE	Country

1. Historic Name (s)	BELLE GREENE HOUSE				22. Map & Lot No.
	Belle Greene		•	ļ	10 - 22
Original Owner				23. Original Range/Lot	
Present Name	LYNEHAM CROCKER HOUSE			<u>V = 12 (But missing from map)</u> 24. U.S.G. S. Quadrant (15'/75')	
3. Owner's Name	3. Owner's Name Lyneham Crocker Trustees				Monadnock
	Kendall F. Mills, Esq			1	25, UTM, Reference
4. Owner's Address	73 Tremont St., Rm. 1				1 8   7 3 8 4 3    4 7 5 3 6 9
	Boston, Mass. 02108	_			Zone Easting Northing
5. Location	Off Lake Road, South				26. Zoning: Rural⊠ Village □
6. Open to Public	7. Visible from road		8. Ownership	_	27. Prehistoric Site Object
Yes No	X Yes No X		Private	x	Historic Site Structure
9. Local Contact/Org	anization		Local		Building X
Dublin Co	nservation Commiss	ion	State	-	28. Significance Evaluation
		11. 6	Architect		29. Theme
_					Primary Architecture
-		12. B	Builder		Secondary Art Colony
					Other
		13. C			30. Endangered Yes
			c.1915		No X
		14. S	<del>ivle</del> hingle-Georgian R	ev.	31. Original Site ⊠ Moved □
		15. C	Original Use Summer cottage		32. Major Alterations & Date
		16. P	resent Use		Garage addition
			Summer cottage		
		1	Condition		
		Interi	Essa.		33. Owner Questionnaire Completed □
gable end later sing	pent. House has 6/6 w le story double garage of Dublin Lake. Lakes	indo in	ws, porches to from complimentary sty	ont le.	prominent bracketed eaves and and side to catch view, and Set in Monadnock foothills above porch, and on back is
Purchased tant cousi so-called the lake and anothe a "builder	in 1939 by Mr. and Mrs n of the Greenes.) Th "Latin Quarter"the s Mrs. Greene having bui r in 1890. Her daught	e horettle	neham Crocker. (Mrause was one of sevenent of artists among others the an eccentric and age Hill is dotted	s. C vera and firs arti wit	pioneer Mrs. J. S. C. Greene.  crocker, who d. 1980, was a dis- l built by the Greenes in the writers on the south side of st summer cottages there in 1882, stic Bostonian spinster, was also th little sheds and studios put artistic friends.
20. Significance					
probably d	t handsomeGeorgian Rev designed by its origina mer colonists and part	l ow	ner, whose family	was	s among the earliest over
21. Source of Informa	tion				34. Prepared by:
History of	Dublin, p. 330, 501,	600,	628.		WM/WLB/LS
Allison, <u>I</u>	Oublin Days, p. 111				
	or. Augustus, letter, 5	/15/	'80	,	35. Organization
Rathbun, L.W., letter, 9/14/56					

36. Date

9/10/80

DUBLIN, N	EW	HAMPSHIRE:	HISTORIC R	<b>ESOURCES</b>	INVENTORY
37. PHOTO	L	SHONK	SEPT	1980	
Roll No. Picture No.		TA Focine h	198		

EAST SIDE

I verify that the appearance of this structure has not changed since the photo was taken.

WHBauluux 4/83

# NON-CONTRIBUTING DLD 111-A DUBLIN, NEW HAMPSHIRE: HISTORIC RESOURCES INVENTORY

Cheshire County

			,
1. Historic Name (s)	LILAC COTTAGE		22. Map & Lot No. 10 - 23 (.75 acres)
Original Owner	(Mrs. J.S.C. Gre	ene - probably)	23. Original Range/Lot
Present Name		1 1 1 1 1 1 1 1 1 1 1 1 1 1 1 1 1 1 1 1	V - 12
	LILAC COTTAGE		24. U.S.G. S. Quadrant (15'/75')
3. Owner's Name		Monadnock	
	Eunice Crocker W	old	25, UTM, Reference
4. Owner's Address	P. O. Box E, Dub	lin, NH 03444	1   8   7           4   7
5. Location			26. Zoning: Rural □ Village □
<del></del>	Off Lake Road, S		
6. Open to Public Yes No Y	7. Visible from road	8. Ownership	27. Prehistoric Site Object
Yes No X  9. Local Contact/Organiza	Yes No	X Private	X Historic Site Structure Building Y
·	ervation Commiss	1	28. Significance Evaluation
Dublin Conse	ervation commiss	Institutional	25. Significance Evaluation
10. Site Plan with North Ar	row	11. Architect	29. Theme
		(James Hopkins-1958	<b>\</b>
		12. Builder	Secondary
			Other
		13. Date	30. Endangered Yes
		c. 1900 & 1958	No X
		14. Style Vernacular & Contem	31. Original Site  Moved D
		15. Original Use	32. Major Alterations & Date
		Summer Cottage	1949: cellar & plumbing install
		16. Present Use	c.1958: new addition
		Residence	1982: new garage-apartment
		17. Condition	1502: New garage-aparement
		interior	33. Owner Questionnaire Completed 🖳
		Exterior Good	45
same period (wi full-length pla cottage is a sm vertical boarde doors with open Dublin Lake.  19 History Lilac Co (Documentation built by Mrs. J Lyneham Crocker	th inset porch enc te glass windows. all shed-roofed production of the content d chalet-style 2-c wooden balconies ttage, in the hear is uncertain). It .S.C. Greene in th family since 1939 d new addition c.	losed by latticework) All now covered by a the character with plain posts.  ar garage-cottage with in each gable. Woode tof the "Latin Quart may be a part of the e years after she bout (distant cousins of	e with 6/6 windows, a 1-story wing of , and a modern 1-story extension with luminum siding. On north side of Near the house is a new 1½-story, has teep gable roof, and sliding glassed hillside location above west side of er", may date back to 1882 or earlier Old Phillips farmhouse, or if not, was ght the farm in 1882. Owned by the Greenes), and Boston architect Jame Crocker. Occupied by his sister,
20. Significance			
Boston architec	t James Hopkins an	d new compatible out 1	ent contemporary addition by building. Though identified over te, Non-Contributing
. Source of Information			34, Prepared by:
Dublin Town Rep	orts (tax lists)		WLB/DR
			, , , , , , , , , , , , , , , , , , ,
			35. Organization
		,	
			36. Date

1/10/83

# DUBLIN, NEW HAMPSHIRE: HISTORIC RESOURCES INVENTORY 37. PHOTO P. Bawhan 1/12/83 Roll No. AJ Picture No. 9

Direction Facing Northwest - Side View

CARAGE - COTTAGE AT LEFT - HOUSE ON KIGHT

Cheshire County

Historic Name (s)	22. Map & Lot No.	
Original Owner	10-30 (4.9 acres)  23. Original Range/Lot	
°resent Name "Crockern Tor"	23. Origina: Hange/Lot	
3. Owner's Name	24. U.S.G. S. Quadrent (15'/75')	
Dr. Augustus & Dr. Ju	lie Crocker	Monadnock 25, UTM, Reference
4. Owner's Address  Lake Road, Dublin, NH	03444	1   8   7     4   7
5. Location Off Lake Road, South	(Southside)	26. Zoning: Rural □ Village □
6. Open to Public 7. Visible from road	8. Ownership	27. Prehistoric Site Object
Yes No X Yes X No	Private	Historic Site Structure
9. Local Contact/Organization	Local	Building X
Dublin Conservation Commiss	ION Institutional	28. Significance Evaluation
10. Site Plan with North Arrow	i1. Architect	29. Theme
	Terry Halleck	Primary
	12. Builder (Hodgson)	Secondary Other
	13. Date	30. Endangered Yes
	1968	No
	14. Style	31. Original Site  Moved
	Modern	
	15. Original Use	32. Major Alterations & Date
	Residence 16. Present Use	1981 - additions & remodeling
	Residence	·
	17. Condition	
	Interior Good	33. Owner Questionnaire Completed □
main entrance with full skylights, doors leading onto a paved terrace. facing the lake, is an open wooden  19. History Built in 1968 by the present owners round use in 1981. One of three ho which came to Dublin in 1939.	and a glass walled and no on the west is attached deck with plain railing.  , both physicians, and e	roofed sunroom with sliding glass ed 2-car garage, and on the north,
Though contemporary in style, this Terry Halleck is compatible in scal Dark color scheme blends with woode  1. Source of Information Dublin Town Reports (tax lists)	e and materials to other	r summer colony buildings. PHOTO
Owners		35. Organization
		36. Date 1/10/83

37 PHOTO P.L. BAUHAN, 1-12-83

Roll No.

A.T. 10

Picture No. Direction

front facing front

Lis

FRONT ELEVATION - UPHILL SIDE

·		
1. Historic Name (s) LOON POINT & TEATRO BAMBINO		22. Map & Lot No. 10 - 13
Original Owner Joseph Lindon Smith  LOON POINT & TEATRO BAMBINO  3. Owner's Name  Samuel Whitney & Jessie Hale  4. Owner's Address  P.O. Box 509, Islamorada, FL 33036		23. Original Range/Lot V - 12 - 1
		25, UTM, Reference
		1 8 7 3 8 4 2  4 7 5 4 1 2
		5. Location
Lake Road		
6. Open to Public  Yes  No  X  7. Visible from road  Yes  X  No	8. Ownership Private X	27. Prehistoric Site Object Historic Site Structure X
9. Local Contact/Organization	Local	Building X
Dublin Conservation Commiss	State Institutional	28. Significance Evaluation National
	11. Architect	29. Theme
	Joseph Lindon Smith	Primary American Art Secondary Architecture
	12. Builder Smith family	Secondary Architecture Other Summer colony
	& Leon Patrick	30. Endangered Yes X
	1896/1903	No
	14. Style Georgian Revival/	/ 31. Original Site 哲 Moved □
	15. Original Use Residence	32. Major Alterations & Date
	& Childrens' Theatre	
•	16. Present Use same	
	17. Condition	
	Interior fair	33. Owner Questionnaire Completed ☑
18. Description	- LA LOTTO	
SEE CONTINUATION	I SHEETS FOR #18 - 21	
		<u>.</u>
19. History		
	•	
20 Clariffornia	:	T
20. Significance		
		РНОТО
		over
		>
21. Source of information		34. Prepared by: WLB/WM/LS/NP
		WIND WELL TROP INE
		35. Organization
		36. Date 12/22/78 & 11/22/80
		36. Date 12/22/78 & 11/22/80

# DUBLIN, NEW HAMPSHIRE: HISTORIC RESOURCES INVENTORY 37. PHOTO L.5hon & 8179

Roll No. 18-2 Picture No. Direction

FACADE LOON POINT - GARDEN

DPW 12/81 09046 18 FACING EAST

#### **CONTINUATION SHEET**

## 18. Description

"Loon Point" is the centerpiece of a complex of formal and natural landscaping, two outdoor theatres, small outbuildings and other structures (some no longer standing) on the point of land on the south side of Dublin Lake (known in the 19th century as Phillips Point--when it was used as a summer picnic ground).

The house consists of a frame, white-clapboard, 3-story central block with two nearly identical 2-story wings, forming a U-shaped plan. The low hipped roofs with overhanging eaves and 6/6 windows give it a Federal style flavor, along with expressions of Italian, Oriental, and even Frank Lloyd Wright influence.

On the east is a single-story Chinese-style enclosed porch (40' x 40') whose principal feature is a circular "Moon gate" facing south (and dedicated to Isabella Stewart Gardner). Among other decorative elements are a blue-painted 2nd-story balcony above the south doorway and painted ornamental panels and <u>bas reliefs</u> on exterior wall surfaces. Driveway entrance is flanked by 2 large urns mounted on stone posts.

The whole represents an eclectic expression, in relatively inexpensive materials, of the catholic taste of its world-travelled owner-architect-builder.

On the 5-acre grounds at Loon Point are a shingled barn-carriage shed, a new 1 1/2-story contemporary frame house designed 1975 by Willis Mills of New Canaan, Conn.; two open-air theatres and a Japanese garden. (See also 112-A, new house.)

The theatres are both built in amphitheatre form of natural materials, with raised earthen stages, stone retaining walls, and backdrops of trees and shrubs. The smaller of the two, known as <u>Teatro Bambino</u> (the children's theatre), built in 1896, is enclosed by a high semi-circular stucco-covered wall, defining the stage area, complimented by stone benches, and carved niches, bas reliefs and urns. The larger theatre, with an excavated semi-circular seating plan of grassed earth, uses clumps of birches and the lake as a backdrop behind the raised earthen stage, flanked by 2 groups of free-standing Corinthian pillars.

No longer standing on the property (demolished 1960's or before) were a tall barn-like frame studio; servants' boathouse; garage; and the original shingled Colonial Revival house, built in 1890 on the site of the present house, moved nearer the shore in 1903, and later torn down. The gardens, too, have been simplified for easier care, but the main garden south of house retains stone wall border and its focal point, a semi-circular domed "gazebo" with round arches supported by ceramic columns. The apse-like gazebo is built of stone.

# 19. History

Although the present house was built in 1903, Loon Point had its inception in 1889-90 when the painter and muralist Joseph Lindon Smith (1863-1950) bought the shore point property from Mrs. J.S. Copley Greene in the burgeoning artists' colony known as the "Latin Quarter" on the south side of Dublin Lake. That year, Smith, with the aid of his father, Henry, and his brother Albert Greenleaf Smith, designed and built the original house-studio. The Smiths formed a tightly-knit family "cooperative" centering around Joseph, the rising portraitist, with his brother as frame-maker, and his father, an ex-lumber merchant, as horticulturalist and man-of-all-works.

During the early 1890's they developed the main garden (south of the house), erected various small outbuildings, and built another studio (to the east--now demolished), which Smith often lent to other artist friends including the portraitist George deForest Brush and American Impressionist and bird painter Frank W. Benson.

W.L.BAUHAN 4/83 AP-12 FACING WEST

DETAIL TEATRO BAMBINO

"TEATRO BAMBINO" facing the "stage" Small pool in immediate foreground

over ha

W.L.BAUHAN 4/83 AP-13 FACING NORTH

Amphitheatre AT LOON PT, - flaubed by Corinthian columns. Lake was used as backdrop. (Semi-circular seating not visible in photo)

#### **CONTINUATION SHEET**

History (con't)

In 1896 Smith built <u>Teatro Bambino</u>, with the help of his family and two distinguished neighbors, explorer-geologist Raphael Pumpelly and author-editor Col. Thomas Wentworth Higginson. Modelled on a theatre in Siena, Italy, it was among the first outdoor theatres built in America, and became the scene of many of J.L. Smith's improvisational plays-using local talent as well as guests such as Ethel Barrymore and Amelia Earhart. It was the scene of a talk by Japanese statesman Baron Kaneko in 1905 (after he had signed the Russo-Japanese peace treaty at Portsmouth), and in 1924 the site of a "command performance" play for an audience of one: the painter, John Singer Sargent.

Within a few years of his marriage (1899) to Corinna Putnam, daughter of N.Y. publisher George Haven Putnam, Smith moved the older house nearer the lake shore to make way for the larger, more formal new dwelling, which he designed himself and built with the help of his father and local contractor Leon Patrick.

In it he installed such decorative elements as a complete Della Robbia fire-place and mantel (a gift of Orientalist Dr. Sturgis Bigelow), The following year (1904) he completed the 40-ft. square "Chinese porch" (actually a screen walled summer dining room) with its Moon Gate. Smith's mentor Isabella Stewart Gardner (1840-1924) was present in August for the room's dedication—at which she played the moon goddess—, and thereafter visited Loon Point nearly every summer. To augment the porch, Smith laid out the Japanese garden in 1905, with a pagoda, stone buddha and trees give by Baron Kaneko.

Loon Point quickly became the gathering place of artists, writers and their followers among the summer colony, and remained so for over 50 years—both for permanent "cottagers" and a wide circle of visitors such as Mark Twain (who gave readings there), John Singer Sargent and others.

The attraction lay in the characters of the Smiths themselves, "the king and queen of Dublin", as educator Claude M. Fuess called them. He describes the versatile Joseph Lindon Smith as "not only an archaeologist and artist, but also an actor and an incomparable raconteur...at heart a child, an adult Peter Pan." Smith's theatrical gifts and romantic temperament were complimented in his wife Corinna (1875-1965), a woman of forceful character, who combined high intelligence with beauty and hospitality. Author, lecturer, passionate advocate of the American Indian, she was also ruling spirit of the Dublin summer colony for the American Indian, she was also ruling spirit of the Dublin summer colony for the Dublin from its founding in 1901).

Smith, who gained his first success as a portrait and fresco painter (Horticultural Hall, Philadelphia), was later principally known for his renderings of ancient Egyptian carvings and re-creations of archaeological finds—as well as his acquisition of European art works for wealthy American collectors Charles Freer (Freer Gallery, Washington) and Mrs. Gardner (Gardner Museum, Boston), one of whose proteges he became.

After Mrs. Smith's death, Loon Point was inherited by her granddaughter, Jessie, and her husband the Rev. Samuel Whitney Hale (a descendant of Gov. Samuel W. Hale and of Joseph F. Hay, both of whom were leaders in early 19th-century, small-scale manufacturing activity in Dublin--see Joseph F. Hay house, #43).

## 20. Significance

As home of Joseph Lindon Smith and Corinna Putnam Smith, premier guiding spirits of the Dublin summer colony for over 50 years, Loon Point was the focal point for

#### **CONTINUATION SHEET**

Significance (con't)

both permanent summer residents and numerous notable figures in American and European arts and letters; among them, Isabella Stewart Gardner, Henry and Brooks Adams, Mark Twain, Ethel Barrymore, Augustus Saint-Gaudens, Gen. John J. Pershing, Frank W. Benson, Amelia Earhart, Countess Mountbatten, et. al.

In its mixture of styles and decorative elements, it also represents the artistic expression of its world travelled original owner-architect-builder.

#### Source of Information

History of Dublin, pp. 551, 612, 897 Allison, Dublin Days, pp. 101-02

Boston Herald, 2/18/31

Bowditch, Nancy D., George deforest Brush, A Joyous Painter, pp. 199-202, 1970. Cooke, G.W. "Old Times and New in Dublin, N.H." New England Magazine, Aug. 1899. Faulkner, Barry, Sketches from an Artist's Life, pp. 51, 185.

Faulkner, Barry, "Joseph Lindon Smith" (ms.)
Fuess, Claude M. Independent Schoolmaster, Boston, 1952, p. 239

James, Frederika, "A Tribute to Corinna Lindon Smith", Garden Club of Dublin, 1965 Peterborough Transcript: 9/10/1896, 11/24/03; 3/16/04; 4/5/04; 4/12/04; 5/17/04; 6/21/04.

Piper, H.H. "A Sketch of Dublin", Granite Monthly, Aug., 1896.

Pool, Elizabeth, "Talk on the 50th Anniversary of Garden Club of Dublin", 1979. Pool, Elizabeth, "Dublin Once Upon a Time", 1980.

Pumpelly, Raphael, Reminiscences

Smith, Corinna Lindon, Interesting People, 1962; pp. 81-91, 126-27, 136, 182-196.

Smith, C.L. and J.L., Tombs, Temples & Ancient Art, Oklahoma, 1956

Tharp, Louise Hall, Mrs. Jack, Boston, 1965 (numerous references)

White, Nelson C. Abbott H. Thayer Painter & Naturalist, p. 228.

### S. W. HALE HOUSE AT LOON POINT

New Contemporary Style house on the Loon Point Property, built by the present owners on the south side of the property just off Lake Road.

This 1975 house, built by Joseph Lindon Smith's granddaughter and designed by Connecticut architect Willis Mills (Sherwood, Mills & Smith), has no stylistic references to the artist's colony Italian Renaissance element, but its gable roofs, horizontal clapboards, and separate but attached sections (3 of them) suggest the New England vernacular farmhouse tradition -- in contemporary form. The one-story pavilions, in asymmetric U-plan, are connected by short glass-walled passageways, and there are glass-filled gables in n. and s. wings, large exterior fieldstone chimney (on north) and main entrance with shed-roofed porch. Off the north wing is a short shed-roofed addition, and off the south a shed-roofed porch facing the lake.

Though contrasting in style to earlier Loon Point buildings, the architectural quality, vernacular elements, color scheme and scale of this recent house do not detract from the overall feeling of the place--but rather, express Dublin's continuing architectural traditions.

WLB / WM / DR

1/13/83

PHOTO PLBAUHAN 1/83 AJ- 11 FACING NIE,

FRONT ELEVATION

DUBLIN, NEW	HAMPSHIRE: HISTORIC RESOL	JRCES INVENTORY Cheshire County
1. Historic Name (s)		22. Map & Lot No.
		10-1 - 10-12 (total acreage 1.52)
Original Owner		23. Original Range/Lot
12 small lakeside lots, with	7 bathhouses	24. U.S.G. S. Quadrant (15'/75')
3. Owner's Name		Monadnock
Multiple owners - See Contin	uation Sheet.	25, UTM Reference
4. Owner's Address		1   8   7       4   7
5. Location		26. Zoning: Rural ☑ Village □
Lake Road South (North side	······································	
6. Open to Public 7. Visible from ro	, TX	27. Prehistoric Site Object
Yes No X Yes X  9. Local Contact/Organization	No Private Local	Historic Site Structure
·		Building X  28. Significance Evaluation
Dublin Conservation Comm	Institutional	20. Significance Evaluation
10. Site Plan with North Arrow	11. Architect	29. Theme
		Primary Summer colony
	12. Builder	Secondary
		Other
	13. Date	30. Endangered Yes
	44 6-1	No
	14. Style	31. Original Site   Moved □
	15. Original Use	32. Major Alterations & Date
	16. Present Use	
	16. Fresent Ose	·
_	17. Condition	
	Interior	33. Owner Questionnaire Completed □
18. Description	Exterior	
(Eli Morse Farm #117) on wes	t. 5 have no buildings, a g the lake, and used for r a driveway. The small bu	-4.3 K
		ार्जनेहरू <u>ची</u>
The small bathhouses in this date back to the turn of the But very difficult to date, I small structures. The latest designed in the 1970's by Bos	pecause of lack of records t, but in compatible shing	and documentation for such le materials, is #112-D,
Wooded lakeshore setting with generally compatible with the part of the evolving summer secluded in the woods, and the which is relatively unchanged significance.	e district's overall archi- resort since the early 20- cheir surfaces blend with	the century. Most are over the natural background,
.21. Source of Information		34. Prepared by:
Dublin Town Reports (tax lis	sts)	WLB / NC
		35. Organization
		36. Date \$110 83

37. PHOTO W. BAUHAN 4/83

Roll No.

Picture No.

Direction Facing North

ROWE BATH HOUSES 112-C

W. BAUHAN 4/83 A0 -21 FACING Northwest

BROOKS & FOOTE BATHHOUSES 112 E 8 112 F

#### **CONTINUATION SHEET**

112-B Crocker Bathhouse and lakeshore lots (10-12, 10-11, 10-10, acreages; .02, .75, .05)
Lyneham Crocker Estate (See DLD #111)

Three small lakeshore lots, on the largest of which (10-11) is a secluded small gabled bathhouse, with dark weathered heavy clapboard siding and 6-pane windows. Just west of Loon Point.

112-C Rowe Bathhouses (Lot no. 10-9, Acreage: .02)

Mr. & Mrs. H. S. P. Rowe (see #DLD 113)

Three small gabled sheds with board siding, one small window, connected by a lattice fence with a small entrance gate.

112-D McGrath Bathhouse (Lot No. 10-B, acreage: .21)

C. R. McGrath (See DLD #115)

New (c. 1973) shingled rectangular bathhouse with unusual shed type hipped roof and pair of panelled doors on the front, designed by Boston architect James Hopkins.

112-E Brooks Bakespers lot (No. 10-7, acreage .04)

Peter G. Brooks, P.O. Box 99, Dublin, N.H. 03444

Small gabled, square, board and batten bathhouse with no windows and a small brick chimney. Dark stained surfaces.

Bathhouse 112-F Foote Lakeshore lot (No. 10-6, acreage: .02)

George Foote, P.O. Box 405, Contoocook, N.H. 03229

Tiny narrow gabled wooden shed, with dark stained boards and no windows.

- 112-G Glenn Lakeshore lot (No. 10-5, acreage: .05)
  - Dr. and Mrs. William Glenn, 685 Forest Road, New Haven, Connecticut 06515

A small vacant lakeshore lot in this row, between the road and the lake, partially wooded and with no buildings.

112-H Trowbridge Bathhouse (No. 10-4, acreage: .03)

C. R. Trowbridge, P.O. Box A, Dublin, N.H. 03444

Largest of this group of bathhouses. Small, gabled building with green painted board and batten siding, a small chimney and two very small windows. L-shaped plan.

112-I Yeomans lakeshore lot (No. 10-3, acreage: .02)

Clinton Yeomans, P.O. Box 314, Dublin, NH 03444

A small partially wooded lakeside lot with no buildings.

(over)

- M. B. Clark lakeshore lot (No. 10-2, acreage: .27)

  M. B. Clark Estate, 225 Franklin Street, Boston, Mass. 02110

  Another small open lot, partially wooded, in this row. No buildings.
- A. R. James bathhouse (No. 10-1, acreage .05)

  A. R. James, P.O. Box Dublin, N.H. 03444

  Small shingled, square gabled bathhouse with tiny wing. Dark surfaces with white trim. Hidden by woods.

W.BAUHAN 4/83 AO-20 FACING NORTHWEST

A.R. JAMES BATHHOUSE 112 K.

क्षा प्रवयः स

wiedth.

olimney. Li

T. A. Kase

											Citesi	ire County
1. Historic Name (s)	"GREEN	Œ COTT	AGE "		•			22. Map & L		<b>-</b> 25		
Original Owner	Mrc N	lara Δr	nleton Gr	eene	(J.S.C. G	reene)	- h	23. Original i		- 25		
Present Name	PILS. F.	iar y Ap	pre con dr	<u> </u>	(8.5.0. 0.	- Conc,		zo. Onginal i	_	12 -	#6	
	SKYWOO	DD					-	24 USG S	Quadrant		70	<del></del>
3. Owner's Name									dnock	(107707		
	H.S. I	ayson	Rowe & Fl	.oren	ice C. Rowe		<u> </u>	25, UTM, Re				<del></del>
4. Owner's Address		<del> </del>	<del> </del>		<del></del>			1 1	7   3 8	1, 5,	41715	51 31 71 31
	110 C	oolidae	uill Ca	mhri	dge, Mass.			18	بالسلسليا		سلنلب	<del></del>
5. Location	110 00	JULIUGE	: 11111 C	IMDLI	uge, mass.	·		Zone 26 Zoniani		asting	Nor	thing
	Off T	ako Bos	d South				- 1	zo. Zoning:	Rurab⊠x Vi	ilage 🗆		
6. Open to Public		7. Visible	d, South		8, Ownership			27. Prehistor	ic Site		oject	<del></del>
.,	x	Yes	No X		Private		X I	Historic			ructure	
9. Local Contact/Orga			X		Local		7	Building		31	ructure	
			a	•	State		7 h					
Dublin Co	nserva	ition	Commiss	lon	Institutional		7 1	zo. Significa	nce Evaluati	on		
				111 0	rchitect		<del>-</del> -   .	20 7				
				' ' ' '		•	- 1	29. Theme	7 wah	itectu		
				10.0		<del></del>		Primary				_
				12. B	uilder		- 1	Secondary	Art	Colony		-
				-		·		Other				=
				13. D		10201	1	30. Endange	red		es	
				-	1882,	1930 <b>'</b> s					XXX	
				14. S	•	7	- 1	31. Original	SiteXX Mov	ed 🗆		
					Stick, Que	en Anne						<del></del>
				15. 0	original Use			32. Major Alt	terations & D	ate		
						er cott	age	1020				
				16. P	resent Use	_	1	-	Additi			
					Residence	-Summer		1960,	Front	balcon	y adde	d by Rowes
				17. C	ondition		1					
				Interi	or		k	33. Owner Qı	uestionnaire	Completed	X <b>Z</b> X	
				Exter	ior good							
18. Description												_
Tall, rambling (c.1912 and 19 and clapboard hillside setti and short 2-st windows prevai	930's) for surface ing with the state of the	the who es, as h view	ole featu well as p of Mount	ring polyg Mona	a variety Jonal bays, adnock and	of shin shed d set at	gled orme end	d (fishsers, and of long	scale & l balcon g drivew n low st	plain ies & ay. T one wa	patter: porche: he hou	n) s. Wooded se /6
19. History												
			•									
See continuati	ion cho	o.+										
see continuat.	ton sne	et										
				-								•
20. Significance					<u> </u>			· · · · · · · · · · · · · · · · · · ·			1	
Picturesque an	nd comf	ortable	e Victori	an e	ra "summer	cottage	'' ar	nd verv	likelv	the fi	rst	
summer cottage						_		_	_			PHOTO
mont of the Da					-	_						

ment of the Dublin summer colony; house a part of the late 19th-century "Latin Quarter" community of artists and writers.

21. Source of Information

See continuation sheet

34. Prepared by:

WM/LS/WLB

35. Organization

36. Date 8/14/79 & 9/25/80

37. PHOTO L. SHONK OCT. 1979

Roll No. F

Picture No. 22;

Direction Facing northeast

I verify that the appearance of this structure has not changed since the photo was taken.

SiDE and BACK

# DUBLIN, NEW HAMPSHIRE: HISTORIC RESOURCES INVENTORY CONTINUATION SHEET

# (#113) 18. Description (continued)

To northeast of house, in woods along driveway, is a vernacular 1-story red clapboarded barn of the period, with attached woodshed. It has sliding wooden doors and 6/6 window.

## 19. History

Evidence available from town history, tax records and 1892 map of Dublin indicate that this house was built in 1882 and was the first of several cottages built on the south side of Dublin Lake by summer pioneer Mary Appleton Greene (Mrs. J.S. Copley Greene), in close proximity to her friends the Hamilton Osgoods (McGrath house, #115) and step-daughter Mary Amory Greene (#116), who built cottages later the same year. (Mrs. Greene had built the first Dublin summer cottage in 1872 on the north side of the lake, which was sold when she moved here. If the 1882 date is correct (and evidence is strong that it is), then this is the first summer cottage built on the south side of the lake, built the same year Mrs. Greene bought the large tract comprising the former Phillips Farm, which she parceled out to her family and close friends. Out of this settlement grew the so-called "Latin Quarter", the writers and artists colony that later came to include Abbott Thayer, Raphael Pumpelly, Joseph Lindon Smith, T.W. Higginson, Mark Twain, et al.

(Mrs. Greene built another house in 1890, but this was probably the "Stowell cottage" near Loon Point, now demolished.)

The house was acquired in 1900 (when Mrs. Greene built "Lone Tree Hill", #110) by Henry Pemberton of Philadelphia and subsequently 1911 by his daughter Sarah (Mrs. Quincy Shaw) who extended the main (west) section. Further renovations were made by Dr. J. Dellinger Barney and Margaret Higginson Barney (owners 1929-1941); Mrs. Barney was the daughter of Dublin's most notable 19th-century literary figure, Thomas Wentworth Higginson, whose house was nearby. Present owners have lived here since 1941, and added the front balcony in 1960.

### 2], Source of Information

History of Dublin, pp. 607-609, 637, 684

1892 Map of Dublin
Allison, <u>Dublin Days</u>, p. 100

Peterborough Transcript, 2/9/1882, 8/24/1882, 5/10/1883, 10/18/1900

РНОТО

over

	DUBLIN, NEW HAM	PSHIRE: HISTORIC RESOURC	ES INVENTORY Cheshire County
1. Historic Name (s)	SPRUCE HOUSE		22. Map & Lot No. 10 - 27
	Dr. Hamilton Osgood		
Original Owner Present Name	SPRUCE HOUSE		23. Original Range/Lot V - 12 - #5
	SIROCE ROOSE		24. U.S.G. S. Quadrant (15'/75')
3. Owner's Name	Mr. & Mrs. H.S. Pays	on Rowe	Monadnock
	in a institution	OII NOWC	25. UTM, Reference
4. Owner's Address	110 Coolidge Hill Rd	., Cambridge, Mass.0213	Zone Easting Northing
5. Location	Off Lake Road, South		26. Zoning: Rural ⊠ Village □
6. Open to Public	7. Visible from road	8. Ownership	27. Prehistoric Site Object
Yes No X	· · · · · · · · · · · · · · · · · · ·	Private	Historic Site Structure
9. Local Contact/Organia	<del> </del>	Local	Building X
_	•	1	
Dublin Cons	servation Commissi	on institutional	28. Significance Evaluation
•	<u> </u>	11. Architect	29. Theme
		Andrews & Jacques (?)	Primery Architecture
•		12. Builder	Secondary Summer & Art colony
•		A.L. Ball	Other
		13. Date	30. Endangered Yes
		1890	No X
		14. Style Shingle/	31. Original Site 및 Moved □
	-	Colonial Revival	
		15. Original Use	32. Major Alterations & Date
		Summer cottage	
		16. Present Use	
		Summer cottage	
		17. Condition	
		Interior	33. Owner Questionnaire Completed 🗵
		Exterior good	
variety of l predominantl layout and f Same floor p the previous	evels is suggested by y 6/6. Steep roofs s free plan are late Vic plan & almost identica s year (1889) by Rober	the many dormers and lauggest 17th-century New torian. Set on wooded el appearance as Emmanue	ard covered house, although a anding windows. Windows are England Colonial sources, while elevation on dirt lane, south of lake. I Church Rectory (#80), designed & Jacques, Boston, and also by in words.
19. History			
See continua	tion sheet		
<i>:</i>			
			<del></del>
20. Significance			[ <del>                                     </del>

21, Source of Information 34. Prepared by: History of Dublin, pp. 636, 637 WM/WLB/LS Welch, Margaret Pearmain, "One Girl's Boston", unpub. ms. Bowditch, N.D., George deForest Brush, p. 93 35. Organization 8/14/79 36. Date

Summer home of Dr. and Mrs. Hamilton Osgood, pioneers in the summer colony and leaders in its cultural & intellectual life. Excellent example of summer cottage

in Shingle Style with Colonial Revival details, evoking spirit of 17th-century

Massachusetts houses, probably by Boston architects Andrews & Jacques.

DUBLIN, NEW HAMPSHIRE: HISTORIC RESOURCES INVENTORY
37. PHOTO L. SHONK SEPT. 1979

37. PHOTO

L. SHONK

Roll No.

Picture No.

Direction

23-

facing north

I verify that the appearance of this structure has not changed since the photo was taken!

FRONT ELEVATION

#### **CONTINUATION SHEET**

### 19. History

Built in 1890 by Boston physician, Dr. Hamilton Osgood, pioneer Dublin summer colonist (he had built "Flint Cottage" on N. side of lake in 1878), this was the 2nd of three houses he built on the south side of Dublin Lake in the heart of the artists & writers settlement called the "Latin Quarter". (Others were present McGrath house, 1882, #115, & the Kinyon cottage, 1900.) Mrs. Osgood (Margaret Pearmain, 1843-193?) was the author of The City Without Walls, and an accomplished musician & pupil of Franz Liszt; their daughter Gretchen, became the celebrated beauty Mrs. Fiske Warren, subject of noted painting by John Singer Sargent. Their other daughter Molly, married Robert Erskine Childers (1870-1922), author of popular spy novel The Riddle of the Sands, and with her husband became an ardent Irish nationalist. Childers was executed by the deValera faction in 1922; their son Erskine Childers later became President of Eire.

Later, summer home of the Hon. Josiah Quincy, and Agnes Troup. Quincy was Mayor of Boston.

	D	OUBLIN, NEW HA	AMPSH	IRE: HISTORIC RE	SOUR	CES INVENTORY Cheshire Cou
1Historic Name (s)	Historic Name (s) OSGOOD-PEARMAIN COTTAGE				22. Map & Lot No. 6-13 ( 3 acres in district	
Original Owner	Dr. Hamilton Osgood				23. Original Range/Lot	
<sup>o</sup> resent Name						IV-12-1
<del></del>	Mayo.	-Kinyon House				24. U.S.G. S. Quadrant (15'/75')
3. Owner's Name						Monadnock
	Char	les W. & Doro	thy Ki	inyon		25, UTM Reference
4. Owner's Address	34 B:	rown's Grove,	Scott	sville, NY 145	516	1   8   7
5. Location	Off 1	Lake Road Sou	th (so	outh side)		26. Zoning: Rural □ Village □
6. Open to Public		7. Visible from road		8. Ownership		27. Prehistoric Site Object
Yes No X		Yes No	х	Private	х	Historic Site Structure
9. Local Contact/Organia	ation			Local		Building
Dublin Cons	serva	tion Commis	sion	State Institutional		28. Significance Evaluation
0. Site Plan with North	Arrow		11. A	11. Architect		29. Theme
						Primary
			12. B	uilder		Secondary
						Other
			13. 0			30. Endangered Yes
			<u> </u>	1960 /(c. 1900)	·	No X
			14. S	tyle 'ranchhouse"		31. Original Site  Moved
16.		)	15. Original Use  Summer cottage  16. Present Use  residence		32. Major Alterations & Date	
					Reconstruction c. 1960	
		17. C	ondition		-	
			interi	or		33. Owner Questionnaire Completed □
•			Exter	ior good		55. 5 Gadanolimane Completed []
18. Description				·		
		_		_	_	tched gable roof, overhanging eave
which on west e	xtend	over long ho	od. A	At this corner	are s	sliding glass doors. Variety of

mostly small paned windows. To south is 1-story gabled, garage-outbuilding with 2 stalls and dark stained board surfaces.

Set in a wooded glade, in a secluded location, surrounded by pines and hardwoods.

#### 19. History

A c. 1960 reconstruction of original vernacular Shingle Style cottage built c. 1900 by Dr. Hamilton Osgood, summer colony pioneer who previously built #138, 114, and 115. Later owned by Boston lawyer Sumner Bass Pearmain (Osgood's brother-in-law) and his daughter Margaret (Mrs. E. Sohier Welch). Occupied as summer residence by dramatist Percy MacKaye (b. 1875), and historian Hendrik Willem Van Loon,

20. Significance		
Although this house has strong historical association interior features, and blends with the forest surdoes not retain the style of the original. Non-contract the style of the original of th	roundings, the reconstruction	PHOTO OVER
i. Source of Information	34. Prepared by:	
History of Dublin, pp. 600, 609, 636	WM/LS/WLB	`,
Dublin Town Reports (tax lists)	25 Occasionales	

35. Organization

8/14/79 & 2/24/83

36. Date

37. PHOTO

DPW

10/81

Roll No.

39626

Picture No. Direction

FACING SOUTH EAST

I verify that the appearance of this structures

has not changed since the photos was taken.

WiBaulow 4/83

SIDE VIEW OF GARAGE-COTTAGE

DPW 10/81 39626 13 FACING NORTH

> HOUSE FRONT VIEW

		DUBLIN, NE			Cheshire Count
1. Historic Name (s) "HIGHFIELD"/CALDWELL-TROUP HOUSE					22. Map & Lot No. 10 - 26
Original Owner	Dr. Ha	amilton Osc	pood		23. Original Range/Lot
Present Name			<del> </del>		V - 12 - #4
	BEAGLE	SMERE			24. U.S.G. S. Quadrant (15'/75')
. Owner's Name					Monadnock
	C. Ric	chard MacGr	cath		25, UTM, Reference
4. Owner's Address	213 E.	62nd St.,	, N.Y., N.	Y., 10021	1 8 7 3 3 8 1 5 4 7 5 3 8 8 Northing
5. Location	Lake F	Road, South	<del></del>		26. Zoning: Rural Ø Village □
. Open to Public		7. Visible from		8. Ownership	27. Prehistoric Site Object
Yes No	x	Yes X	No	Private	Historic Site Structure
					i
	cnization			Local	Building X
		ation Com	nmission		Building X  28. Significance Evaluation
9. Local Contact/Org		ation Con	11.	State Institutional Architect	28. Significance Evaluation  29. Theme Architecture
9. Local Contact/Org		ation Com	11.	State Institutional	28. Significance Evaluation  29. Theme  Architecture
9. Local Contact/Org		ation Con	11.	State Institutional Architect Delano & Aldrich	28. Significance Evaluation  29. Theme Primary  Architecture  Summer colony
9. Local Contact/Org		ation Com	12.	State Institutional  Architect Delano & Aldrich Builder	28. Significance Evaluation  29. Theme Primary Secondary  Summer colony
9. Local Contact/Org		ation Con	12.	State Institutional  Architect Delano & Aldrich  Builder Thos. W. Sanders	28. Significance Evaluation  29. Theme Primary Architecture Secondary Summer colony Other
9. Local Contact/Org		ation Con	11 12.   13.	State Institutional  Architect Delano & Aldrich  Builder Thos. W. Sanders Date	28. Significance Evaluation  29. Theme Primary Architecture Secondary Summer colony Other  30. Endangered Yes
9. Local Contact/Org		ation Con	11	State Institutional  Architect Delano & Aldrich Builder Thos. W. Sanders Date 1882/1911	28. Significance Evaluation  29. Theme Primary Architecture Secondary Summer colony Other  30. Endangered Yes No X
9. Local Contact/Org		ation Com	11	State Institutional  Architect Delano & Aldrich Builder Thos. W. Sanders Date 1882/1911 Style	28. Significance Evaluation  29. Theme Primary Architecture Secondary Summer colony Other  30. Endangered Yes No X
9. Local Contact/Org		ation Con	11	State Institutional  Architect Delano & Aldrich Bullder Thos. W. Sanders Date 1882/1911 Style Georgian Revival	28. Significance Evaluation  29. Theme Primary Architecture Secondary Summer colony Other  30. Endangered Yes No X  31. Original Site & Moved D
9. Local Contact/Org		ation Con	11 12 13 14. :	State Institutional  Architect Delano & Aldrich Builder Thos. W. Sanders Date 1882/1911 Style Georgian Revival Original Use Summer cottage Present Use	28. Significance Evaluation  29. Theme Primary Secondary Other  30. Endangered No X  31. Original Site & Moved D  32. Major Alterations & Date
9. Local Contact/Org		ation Con	11 12 13 14 15	State Institutional  Architect Delano & Aldrich Builder Thos. W. Sanders Date 1882/1911 Style Georgian Revival Original Use Summer cottage Present Use Summer residence	28. Significance Evaluation  29. Theme Primary Architecture Secondary Summer colony Other  30. Endangered Yes No X  31. Original Site & Moved D  32. Major Alterations & Date 1911-Major addition by Delano &
9. Local Contact/Org		ation Con	11 12 13 14 15	State Institutional  Architect Delano & Aldrich Builder Thos. W. Sanders Date 1882/1911 Style Georgian Revival Original Use Summer cottage Present Use	28. Significance Evaluation  29. Theme Primary Architecture Summer colony Other  30. Endangered Yes No X  31. Original Site & Moved D  32. Major Alterations & Date 1911-Major addition by Delano & Aldrich, Archts.
9. Local Contact/Org		ation Con	11 12 13 14 15	State Institutional  Architect Delano & Aldrich Builder Thos. W. Sanders Date 1882/1911 Style Georgian Revival Original Use Summer cottage Present Use Summer residence Condition	28. Significance Evaluation  29. Theme Primary Architecture Secondary Summer colony Other  30. Endangered Yes No X  31. Original Site & Moved   32. Major Alterations & Date 1911-Major addition by Delano & Aldrich, Archts. 1964-Remodeling, James Hopkins,

A substantial 2 1/2-story, painted (dark-gray), shingle-covered "cottage" with Queen Anne massing but Colonial Revival details, built on an elongated rectangular plan. The variety of chimneys, gables and shed-dormers give the house a delightfully picturesque roofline. Groups of multi-part windows and a dining room bay on the north side give out onto a broad brick terrace (with stone parapets and a pergola on the west side) which overlooks a sweep of lawn leading to Dublin Lake. Wooded gentle slope behind house. South of house are two late Victorian 1-1/2-story gabled sheds with weathered gray clapboard siding.

19. History

See continuation sheet

#### 20. Significance

Excellent example of turn-of-the-century Georgian Revival "summer cottage" by the major firm of Delano & Aldrich, premier practitioners of the Georgian Revival style in the U.S., and identified with leading figures (e.g., Osgoods, et. al.) in New England cultural & artistic life of the period.

PHOTO over

	· ·
Source of Information	34. Prepared by:
See continuation sheet	WM/LS/WLB
	35. Organization
	36. Date 8/18/80

# DUBLIN, NEW HAMPSHIRE: HISTORIC RESOURCES INVENTORY 37. PHOTO L Show 9/79

Roll No.	F	
Picture No.	33	
Direction	FACING	South

I verify that the appearance of this structures gas not changed since the photos was taken.

W.L. Bauhau 4/83

NORTH ELEVATION FACING LAKE

D. P.W. 1/82
0 1046
20 facing
North east, front
Carriage house

#### **CONTINUATION SHEET**

### 19. History

Built in two stages, the older part in 1882 by Boston physician and pioneer summer colonist Dr. Hamilton Osgood (d. 1909), and after his death greatly enlarged in 1911 by New York architects Delano & Aldrich for Miss Rebecca Appleton Caldwell of N.Y. (extended to over 100 ft. long). This was one of the original cottages of the "Latin Quarter", the artists' and writers' settlement on the south side of the lake, and the first of three built here by Dr. Osgood (others were "Spruce House"[#113], 1890, and the present Kinyon house [Old range/lot #IV - 12 - 1], 1900.

The Osgoods were a notable family: Mrs. Osgood (Margaret Pearmain, 1843-193?) was the author of <u>The City Without Walls</u>, and an accomplished musician and pupil of Franz Lizst. Their daughter Molly married Robert Erskine Childers (1870-1922), author of <u>The Riddle of the Sands</u>, and with her husband became an ardent Irish nationalist. Childers was executed in 1922, but their son Erskine Childers became President of Eire in the early 1970's.

Their other daughter Gretchen (Mrs. Fiske Warren), subject of a celebrated portrait by John Singer Sargent, summered in this house in the 1890's and thereafter. Famous for her Boston "salons", it was—writes Helen Howe—"Mrs. Fiske Warren, whose porcelain beauty Sargent had immortalized and whose aesthetic yearnings had been put on a pin by T.S. Eliot in his "Portrait of a Lady." In 1891 she had married Fiske Warren, later pres. of the S.D. Warren Paper Co., ardent disciple of Henry George and founder of several single tax communities, and U.S. amateur tennis champion 1893.

(Dr. Osgood's two nieces--daughters of Prof. Lewis B. Monroe, another pioneer summer colonist who came to Dublin in 1868--married respectively the illustrious sculptor George Gray Barnard, and the artist Eric Pape.)

Before its purchase by Miss Caldwell, the house had been leased to the M.A. Buck family, and for several months in the fall of 1909 was occupied by Nancy Brush, authorartist daughter of portraitist George DeForest Brush, and her 1st husband the artist Robert Pearmain (a nephew of Mrs. Osgood's).

For some 50 years following its enlargement, the house was inhabited by the "Caldrich Troup": Miss Caldwell, "plump, bright-eyed and intelligent"; and her close friends Miss Aldrich, "brilliant and red-haired" (sister of the architect?); and the "quiet, ascetic" Miss Agnes Troup--after whose death in 1964 it was rought by the present owners, who commissioned architect James Hopkins of Boston to remodel the house and build a new boathouse. (Hopkins' father, a partner in Kilham & Hopkins, Boston architects, designed the Frederick Eaton house, #143, 1918.)

### 21. Source of Information

Dublin, Town of: Invoice & Taxes, 1882-1912

History of Dublin, pp. 330, 501, 600, 609, 628, 637

Allison, Dublin Days, p. 111

Bowditch, N., Geo. DeForest Brush, p. 123

Howe, Helen, The Gentle Americans, p. 111

Welch, Margaret Pearmain, "One Girl's Boston" (ms.)

Cooke, George W., "Old Times & New in Dublin, N.H.", New England Magazine, Aug., 1899

Pool, Elizabeth, "The Garden Club of Dublin", 50th Anniv. Talk (booklet), Aug., 1979

Peterborough Transcript, 8/24/1882; 5/10/1883; 9/7/1893; 1/26/1911

DUBLIN, NEW HAMPSHIRE: HISTORIC RESOURCES INVENTOR							
	RΥ	TTC	INIVEN	RESOURCES	HISTORIC	NEW HAMPSHIRE	DUBLIN

	•	JUDLIIA,	INDIV LIM	.VII JI I.	INE. THOTORIC REX	JUNC	LW IIA A LIAI C	/1(1	Cnesnire County
1. Historic Name (s)	MARY A	MORY GE	REENE HOU	SE			22. Map & Lot N	10 <b>–</b> 28	
Original Owner	Mary A	Amory G	reene		,		23. Original Ran	ge/Lot	<del></del>
Present Name								V - 13 -	- #3
							24. U.S.G. S. Q		
wner's Name							Monadr	10ck	
	Mr. &	Mrs. C	linton B.	Yeor	mans		25, UTM Refere	ince	1 1
4. Owner's Address	Lake F	Road, Di	ublin, N.	н. О	3444		18 7	3 8 0 2 Easting	4  7  5  3  9  0   Northing
5. Location							26. Zoning: Rus		
	Off La	ake Road	d, South						
6. Open to Public		7. Visible	from road		8. Ownership		27. Prehistoric S	ite	Object
Yes No 3		Yes X	No		Private	×	Historic Sit	ie .	Structure
9. Local Contact/Organ	nization				Local	H	Building	<u>x</u>	
Dublin Cor	nserva	ation	Commiss	sion	State Institutional	Н	28. Significance	Evaluation	
1					rchitect		29. Theme	_	
					Russell Sturgis,	759	Primary	Artists (	
				12. B		, ,	Secondary	Architect	ture
					Foster Brothers		Other		
				13. D			30. Endangered		Yes
					1882-83				No X
					tyle Victorian/ Stick/Chalet		31. Original Site	xx Moved □	
				15. 0	riginal Use Summer cottage		32. Major Altera	tions & Date Additions	
				16. P	resent Use Residence		}	Remodelin	
				17. C	ondition		1		
				Interi	or		33. Owner Quest	ionnaire Comple	eted $\square$
				Exter	ior good		2000	.s.mans comple	516G L

scription

A 2 1/2-story frame summer cottage, overlooking Dublin Lake, with a variety of bay windows, shingled surfaces, and picturesque multi-pitched roof almost suggesting Victorian-mode "Swiss chalet". The shingled surfaces are now painted gray. Despite some modern stock doors, etc., the house still retains much of its original architectural character. There is a full-length open balustraded porch-deck on north, and inset porch on west. Set on a wooded, secluded hillside overlooking the lake. To the south of the house is a new 2-car garage, and below house in woods to the west is a small 1-story shingled cottage-studio of same period as house.

19. History

See continuation sheet

20. Significance  Although updated and somewhat altered, this Shingle S was one of the original houses of the "Latin Quarter" and writers on the south side of the Lake) and is a k of the Dublin artists' colony. Notable for its ident Thayer (1849-1921), his patrons, students and fellow	(the settlement of artists ey house in the development ification with Abbott H.	PHOTO over
2 nurce of Information	34. Prepared by:	
See continuation sheet WM/LS/WLB		

WM/LS/WLB

35. Organization

36. Date 8/14/79

37. PHOTO

L. SHONK

JUNE 1981

Roll No.

38

Picture No. Direction 26

SOUTH FAST (facing)

I verify that the appearance of this structure has not changed since the photo was taken.

W.A., Baukou 4/83

FRONT PLEVATION OF HOUSE

W.L.BAUHAN 4/83 AP-11 FACING EAST

COTTAGE

#### **CONTINUATION SHEET**

## 19. History

One of the first summer cottages on the south side of the Lake, built in 1882-83 by Miss Mary Amory Greene of Boston, pupil, benefactress, and business manager of painter-naturalist Abbott H. Thayer, for whom she built a house and studio on her own property in 1888. (Present A.R. James house is on the site of Thayer place, behind this house.) Thayer's annual art classes began that year, from which may be dated the Dublin "art colony".

Miss Greene, a step-daughter of Mrs. Copley Greene and descendant of John Singleton Copley, shared ownership of the cottage with her sister, Margaret (who modeled for Thayer's paintings) for a few years after 1884.

Among summer tenants in this house were architect Russell Sturgis, Jr. of Boston in 1884 (who may have designed house); Victorian reformer and essayist John Jay Chapman (1862-1933), whose wife Minna was studying with Thayer in 1896; Art patron and museum founder John F. Albright (summer of 1902). And in 1899, during its occupation by the George de-Forest Brush family, the house was the site of the surprise welcome to Joseph Lindon Smith and his bride, Corinna Putnam, on return from their honeymoon.

House was enlarged in 1902, and remodeled in 1979.

### 21. Source of Information

History of Dublin, p. 637

William Henry Thayer Journal (pub. 1972), p. 88-9

White, Abbott H. Thayer, pp. 53-55

Peterborough Transcript, 8/24/82; 9/7/82; 5/10/83; 5/29/84; 4/12/88; 5/24/88

N.D. Bowditch, George deForest Brush, pp. 55, 63

Smith, Corinna Lindon, Interesting People, p. 90

1. Historic Name (s)  Original Owner  Present Name  ALEXANDER R. JAMES  3. Owner's Name  Alexander R. James  4. Owner's Address  Gladror, County, Cor  5. Location	HOUSE		22. Map & Lot No. 10 -27 / 23. Original Range/Lot
ALEXANDER R. JAMES  3. Owner's Name Alexander R. James  4. Owner's Address Gladror, County, Cor	HOUSE		23. Original Range/Lot
ALEXANDER R. JAMES  3. Owner's Name Alexander R. James  4. Owner's Address Gladzor, County, Cor	HOUSE		•
Alexander R. James 4. Owner's Address Gladror, County Cor			24. U.S.G. S. Quadrant (15'/75')
4. Owner's Address Gla <b>dz</b> or, County, Cor			Monadnock
Gladror, County, Cor			25, UTM Reference
5 Location	k,Ireland	E	1   8   7
	(couth (	sido)	26. Zoning: Rurak∰ Village □
Off Lake Road South  Open to Public 7. Visible from ro	<del></del>	8. Ownership	27. Prehistoric Site Object
••	No X	Private	Z7. Prehistoric Site Object  Historic Site Structure
9. Local Contact/Organization		Local	Building X
Dublin Conservation Com	mission	State Institutional	28. Significance Evaluation
D. Site Plan with North Arrow	11. A	rchitect	29. Theme
		A. R James	Primary
	12. B	uilder	Secondary
			Other
	13. 🗅	1956	30. Endangered Yes
	14. S		No X  31. Original SiteXX Moved □
	1	odernist	21. Oufling Sufer時7 World ロ
	<del> </del>	Original Use	32. Major Alterations & Date
	Re	esidence	major Anoralismo di Serie
	1	resent Use	
	<del></del>	esidence	
	17. C	Condition	
	Exter		33. Owner Questionnaire Completed 包
national State and local woode with 1-story west and east win "saltbox" roof. Walls of horiplain with small modern window elaborate, interrupted by rank 1-story, gabled 2-car garage was History Architect Alexander R. James's 1888 house and studio, which was Alexander James (#40 and 41),	n vernace gs, the zontal be s and pla s of lare ith horiz own house ere demon	ular traditions. latter connectin barding, and the ain transomed fr ge windows, doub zontal board sid se built in 1957 lished in the 19 dson of William	
O. Significence  Architect Alexander James's own  of Dublin's ongoing tradition  influences. Recent date makes	of archi	tectural quality	
1. Source of Information			34. Prepared by:
Dublin Town Reports (tax lists	:)		WLB/WM/DR
			35. Organization
			26 Date
			<sup>36. Date</sup> 1/10/83

DUBLIN, NEW HAMPSHIRE: HISTORIC RESOURCES INVENTORY 37. PHOTO P. L. BAUHAN, 1-12-83

Roll No.

A.T. 13

Picture No. 116 A Direction

Rear of house facing mountain (photographer facing north)

		DUBLIN,	NEW HA	MP5H	IRE: HISTORIC RE	SOURC	LES INVENTORY	Cheshire Coun	
1. Historic Name (s)	MORSE HOMESTEAD/OUTLET FARM			22. Map & Lot No. 6 -	12				
Original Owner	Eli Morse			23. Original Range/Lot	<del>~~~</del>				
Present Name				V -	13 - 2				
3. Owner's Name				<del></del>	· · · · · · · · · · · · · · · · · · ·			3,	
5. Owner's Name	Louis	a C. Spe	encer		_		Monadnock 25, UTM, Reference	1 1	
4. Owner's Address	133 E	. 64th 8	St., New	York	, N.Y. 10021		1 8 7 3 7 7 6 Easting	4   7   5   3   9   5	
5. Location	Lake	Road - V	West				26. Zoning: Rural 🕱 Village		
6. Open to Public		7. Visible	from road		8. Ownership		27. Prehistoric Site	Object	
Yes No	x	Yes X	No		Private	x	Historic Site	Structure	
9. Local Contact/Org		<u></u>			Local		Building X	011 001010	
Dublin Co		ation	Commiss	sion	State Institutional		28. Significance Evaluation		
_ 1				11. A	Architect		29. Thems		
•				~			Primary Town For	unding	
				42 0	nullaba		Archito		
				12. 5	Bullder Eli Morse		Tobaronal	cional Law	
				13. 0	West ell -	1760	30. Endangered	Yes	
					Main house	_ 1822		No X	
				14. S	federal		31. Original Site, ∰ Moved □		
				15. C	Original Use		32. Major Alterations & Date		
				R	esidence & Tave	rn	Additions early 20th C. Front porch		
				16. P	resent Use Residence				
				17. C	Condition		1	*	
=_				Inter	la-			<del></del>	
<b>(</b>				Exter	Excertent		33. Owner Questionnaire Comp	leted 🖫	
18. Description									
	al Regi	lster as	"The El	i Mor			se farm have been n ubmitted December 1		
19. History							<del></del>		
	Se	e conti	nuation	sheet	-				
20. Significance			······································					1	
•								рнот	

over ource of Information 34. Prepared by: ED/WM/WLB 35. Organization 36. Date 10/10/80

Picture No. 1 Direction SOUTH	- FRONT
FRONT	I verify that the appearance of this structure has not changed since the photo was taken.  W.L. Bauhau 4/83

37. PHOTO L, SHONK - 8/79 F

Roll No.

FRONT OF HOUSE FACING LAKE

#### CONTINUATION SHEET

#### 18. Description

The focal point of an extensive farm-estate complex of gardens, fields and outbuildings (3 of which are noted separately). The house is a handsome 2-story Federalstyle brick structure, 5-bay facade with 12/6 windows above and 12/12 below, and low hipped roof with corner chimneys. Extending from the 1822 rectangular block is the small 18th century 1-story frame west wing (the oldest part of the house) with 12/12 windows; and to the southlong frame gambrel-roofed ell additions, built in the early 20th century, enclosing a walled formal garden with pergolas on the west. House is situated with a view to Monadnock on the south and on the north it faces Dublin Lake near its outlet brook-whence the name "Outlet Farm."

### 19. History

The original ell extending from the west side of the house was more than likely built by Alexander Scott c. 1760 and was the first licensed tavern in Dublin, furnishing entertainment for those, especially soldiers passing from Peterborough to Keene or on route to join the British on the lakes during the French and Indian War. Scott himself served with Robert Roger's Rangers and was one of only four Peterborough men who survived the battle at Lake George in March of 1758. He was one of five men who had made the first settlement in Peterborough in 1739 where he established the first tavern there in 1751 before relocating in Dublin.

The next owner of the house was Eli Morse (1722-1814), a weaver by trade, from Sherborn, Mass., who settled on V - 13 with his family in 1765. Morse was of paramount importance to the stability of the town before its incorporation, serving as the town's first proprietor's clerk, tax collector, treasurer, and was one of seven officers of the first political organization in the township as ordered by the General Court in 1768. He built the first saw and grist mill and the first sermon preached in the township took place at the Morse home in 1767, delivered by Rev. Samuel Locke of Sherborn, Mass., later president of Harvard College.

Subsequent to Dublin's incorporation 1771, Eli Morse served as town clerk, moderator, selectman, commissioner of assessment, and was the first deacon of The First Congregational (Unitarian) Church, the first church in Dublin. The preserved accounts and records kept by Eli Morse from 1760 to 1773 have been invaluable in gaining knowledge of the customs, manners, and modes of life relating to the men and events in the early history of Dublin.

Thaddeus Morse, Sr. (1763-1841), farmer, son of Eli Morse, acquired the whole of V - 13 - 1 from his father in 1804 for \$1,500.00 and in 1822 built the most substantial portion of the house. He too was a valued member of the community, serving as selectman, treasurer, agent for school and ministerial funds (23 years), school inspector, and justice of the peace. His son Thaddeus Morse, Jr. (1800-1882) continued to live on the property after his father's death and carry on the family tradition, acting as selectman and state representative. In 1857, he and his wife, Serena Appleton Morse, began one of the first established summer boarding houses in Dublin (and the first near the Lake); and a number of their regular guests built their own cottages after the Civil War.

In 1885, Mrs. Sarah A. Peele of Boston bought the Morse homestead and it has passed down through four generations of her family. Soon after the turn of the century, her daughter, Mrs. Daniel A. Dwight, added the balustraded front porch and two gambrel-roof additions to the rear. In 1914 it was occupied by her daughter, Fannie D. Clark (d. 1964; she added walled garden & pool in the 1930's) and her husband Grenville Clark (1882-1967) international lawyer, a drafter of the U.N. charter, and author of A Plan for Peace and co-author (with Louis B. Sohn) of the acclaimed World Peace Through World Law. An advisor to four U.S. presidents, Clark was founder of the Military Training Camps Assn. (1917); author of the Selective Service Act of 1940; and organizer of the two Dublin Peace Conferences of 1945 and 1965 -- out of which grew the United World Federalists. Among the

#### **CONTINUATION SHEET**

many notables who stayed here for extended visits with the Clarks were poet Robert Frost, British Prime Minister Clement Attlee, Harvard president James Conant, Justice Felix Frankfurter, and Senator Alan Cranston.

The farm is now owned by their children, Grenville Clark III and Mrs. Louisa Clark Spencer.

## 20. Significance

One of Dublin's most important houses, historically and architecturally. Oldest standing structure in Dublin (and its earliest tavern) attached to one of rare 19th century brick houses in town (one of three to survive). Identified with the earliest settlement and home for three generations of premier family in founding of the town.

Later home of international lawyer Grenville Clark, legal architect of world organizations, including the United World Federalists.

#### 21. Source of Information

Leonard, <u>History of Dublin</u>, 1916, pp. 4-8, 11, 74, 142, 145, 147, 148, 150, 152, 158 223, 232, 271, 472, 474, 477-78, 484, 508, 518, 567, 579, 588, 606, 637, 840 Leonard, <u>Dublin History of 1852</u> (old edition), pp. 5, 8, 9, 131, 373, 374

Morison, <u>History of Peterborough</u>, 1954, pp. 44, 436, 467-68, 471, 478

Smith, History of Peterborough, 1876, p. 61

Allison, Dublin Days Old and New, pp. after 94, 100

Morse, Herbert N., of Boston. Letter to Mrs. Fannie D. Clark, Dec. 4, 1928

Spencer, Louisa C., interview Jan. 1980

Cheshire County Registry - Book 47, p. 1

Who's Who in America, 1945

Clark, Grenville, World Peace Through World Law. Harvard University Press, Cambridge, Mass., 1958.

Dimond, Mary Clark, Memoirs of a Man. W.W. Norton & Co., Inc., N.Y., 1975.

Stearns, Ezra S., Genealogical and Family History of the State of N.H. Lewis Publishing Co., N.Y. & Chicago, 1908.

N.H. Province Deeds in Archives, Concord, N.H. (State)

Book 81, p. 209

Book 90, p. 175

Book 98, p. 368

Book 99, p. 73

Cooke, G.W. "Old Times & New in Dublin, N.H.", New England Magazine, Aug., 1899

Time, Oct. 29, 1945

Saturday Review, Nov. 26, 1966

Peterborough Transcript, June 13, 1967

. Historic Name (s)		22. Map & Lot No.
Original Owner		9 - 3 (.78 acres)  23. Original Range/Lot
Tresent Name	- Original Hange/Lui	
Bathhouse lot adjoin:	24. U.S.G. S. Quadrant (15'/75')	
3. Owner's Name  Cropped 1 o. Clark Tro	Monadnock	
Grenville Clark, Jr.		25, UTM, Reference 1   8   7
Same address as Eli M	Morse Farm (117)	Zone Easting Northing
5. Location		26. Zoning: Rural 🗆 Village 🗆
Lake Road south  Open to Public 7. Visible from road	8. Ownership	27. Prehistoric Site Object
Yes No x Yes x No	,	X Historic Site Structure
D. Local Contact/Organization	Local	Building
Dublin Conservation Commi	ission State	28. Significance Evaluation
. Site Plan with North Arrow	11. Architect	29. Theme
		Primary
	12. Builder	Secondary
		Other
	13. Date	30. Endangered Yes
	14. Style	31. Original Site  Moved
	15. Original Use	32. Major Alterations & Date
	16. Present Use	
	17. Condition	
	Interior	23. Owner Questionnaire Completed II
Small plot of lakeside land be (117), but not included in the	Interior Exterior  etween Lake Road and that nomination as it is	as owner Questionnaire Completed   ne water, belonging to the Morse Farm separated by the road. On the lake,
Small plot of lakeside land be (117), but not included in the and secluded by trees, is a small plot of lakeside land be	Interior Exterior  etween Lake Road and that nomination as it is mall, narrow shed-roofe	ne water, belonging to the Morse Farm
(117), but not included in the and secluded by trees, is a substant, with no windows. Not wooded.	Interior Exterior  etween Lake Road and that nomination as it is mall, narrow shed-roofe	ne water, belonging to the Morse Farm separated by the road. On the lake, ed bathhouse of weathered board and
Small plot of lakeside land be (117), but not included in the and secluded by trees, is a subatten, with no windows. Not wooded.	Interior Exterior  etween Lake Road and that nomination as it is mall, narrow shed-roofe visible when trees are	ne water, belonging to the Morse Farm separated by the road. On the lake, ed bathhouse of weathered board and
Small plot of lakeside land be (117), but not included in the and secluded by trees, is a subatten, with no windows. Not wooded.  O. History  The land has been under continuous centuries.	etween Lake Road and that nomination as it is mall, narrow shed-roofe visible when trees are	ne water, belonging to the Morse Farm separated by the road. On the lake, ed bathhouse of weathered board and e in leaf. The location is partially  Morse and Clark families for over
Small plot of lakeside land be (117), but not included in the and secluded by trees, is a subatten, with no windows. Not wooded.  History  The land has been under continuous centuries.	Interior Exterior  etween Lake Road and the at nomination as it is mall, narrow shed-roofe visible when trees are nuous ownership of the scape, with hidden weat of the lake. Not signi	me water, belonging to the Morse Farm separated by the road. On the lake, ed bathhouse of weathered board and e in leaf. The location is partially  Morse and Clark families for over  thered bathhouse, contribut- ificantly altered since
Small plot of lakeside land be (117), but not included in the and secluded by trees, is a subatten, with no windows. Not wooded.  History  The land has been under contint two centuries.  D. Significance  Small parcel of lakeside land ing to the visual background	Interior Exterior  etween Lake Road and the at nomination as it is mall, narrow shed-roofe visible when trees are nuous ownership of the scape, with hidden weat of the lake. Not signi	me water, belonging to the Morse Farm separated by the road. On the lake, ed bathhouse of weathered board and e in leaf. The location is partially  Morse and Clark families for over  thered bathhouse, contribut- ificantly altered since
Small plot of lakeside land be (117), but not included in the and secluded by trees, is a subatten, with no windows. Not wooded.  O. History  The land has been under contint two centuries.  O. Significance  Small parcel of lakeside land ing to the visual background district's period of signific	etween Lake Road and that nomination as it is mall, narrow shed-roofe visible when trees are nuous ownership of the scape, with hidden weat of the lake. Not signiance.	me water, belonging to the Morse Farm separated by the road. On the lake, ed bathhouse of weathered board and e in leaf. The location is partially  Morse and Clark families for over  thered bathhouse, contributificantly altered since  Over  34. Prepared by: WLB / NC
Small plot of lakeside land be (117), but not included in the and secluded by trees, is a subatten, with no windows. Not wooded.  History  The land has been under contint two centuries.  Significance  Small parcel of lakeside land ing to the visual background district's period of significance.  Source of Information	etween Lake Road and that nomination as it is mall, narrow shed-roofe visible when trees are nuous ownership of the scape, with hidden weat of the lake. Not signiance.	me water, belonging to the Morse Farm separated by the road. On the lake, ed bathhouse of weathered board and in leaf. The location is partially  Morse and Clark families for over  thered bathhouse, contributificantly altered since  Over  34. Prepared by:

Roll No.	
Picture No.	
Direction	

Original Counse  Treason Name 2 Cots adjoining Eli Morse Farm (no buildings) 2 Cots adjoining Eli Morse Farm (no buildings) 2 Cots adjoining Eli Morse Farm (no buildings) 2 Counse Address  Louisa C. Spencer 2 Monadnock 25 Unit Megerner 26 Comers Address (Same address as #117-119, Eli Morse Farm) 27 Concert Farm  Lake Road West Comers Address  Louis Comers No X  Ves No X  Ves No X  Private  Dublin Conservation Commission  Dublin Conservation Commission  Dublin Conservation  Dublin Conservation  District Stre  13 Date  15 Considered  28 Significance Evaluation  Dublin Conservation  15 Original Use  16 Present Use  17 Condition  18 Original Use  19 Theme Primary Secondary Other  19 Other  10 Original Use  10 Original Use  11 Architect  12 Builder  13 Owner Guestionnaire Completed D  14 Style  15 Original Use  16 Present Use  17 Condition  18 Owner Outset Completed D  19 Original Use  19 Original Use  10 Original Use  10 Original Use  11 Original Use  12 Original Use  13 Owner Questionnaire Completed D  14 Style  15 Original Use  16 Original Use  17 Condition  18 Owner Outsetionnaire Completed D  19 Original Use  19 Original Use  10 Original Use  10 Original Use  11 Original Use  12 Original Use  13 Owner Questionnaire Completed D  14 Style  15 Original Use  16 Original Use  17 Condition  18 Owner Questionnaire Completed D  19 Original Use  19 Original Use  10 Original Use  10 Original Use  11 Original Use  12 Original Use  13 Owner Questionnaire Completed D  14 Original Use  15 Original Use  16 Original Use  17 Original Use  18 Significance Evaluation  19 Original Use  19 Original Use  10 Original Use  10 Original Use  10 Original Use  11 Original Use  12 Original Use  13 Owner Questionnaire Completed D  14 Original Use  15 Original Use  16 Original Use  17 Original Use  18 Original Use  19 Original Use  19 Original Use  19 Original Use  10 Original Use  10 Original Use  10 Original Use  11 Original Use  12 Original Use  13 Owner Questionnaire Completed D  14 Original Use  15 Original Use  16 Original Use  17 Orig							
Original Respect to	1. Historic Name (s)						
Present Numer   2   10 to adjoining Bil Morse Farm (no buildings)   22   0.56 & Somethin (15/75)   10 constructions   10 cons		9-2, 9-4 (39 acres)					
2 Ober Selection					23. Original Range/Lot		
According to the control of the Morse Farm   10   10   10   10   10   10   10   1							
Louisa C. Spencer   25, UTM, Represence   28, UTM, Represence   29, UTM, Represence		m (no	buildings)				
Comercia address as #117-119, Eli Morse Farm   2000   Estation							
(Same address as #117-119, Eli Morse Farm)  20. Local Community  21. Achie Road West  22. Community  23. Community  24. Visible from road  25. Community  26. Local Context/Organization  27. Printers Farm  28. Significance Evaluation  Dublin Conservation Commission  State  10. Date of Context/Organization  Dublin Conservation Commission  State  11. Architect  12. Builder  13. Date  13. Date  14. Style  15. Original Use  15. Original Use  16. Present Use  17. Concellion  Insurior  Exterior  29. Themse  Printers  State Other Context/Organization  Other  No.  29. Themse  Printers  State Other Evaluation  State Plan with North Arrow  11. Architect  13. Date  15. Original Use  15. Original Use  16. Present Use  17. Concellion  Insurior  Exterior  29. Themse  Printers  State Other Context Original State Office of Context Original State Original State Office of Context Original State Original							
Secretarion   Cable Road West   Company   Co					1   8   7             4   7	'	
Lake Road west  Open to Public.  Open to Public.  No X  Yes No X  Privete Local  Context/Organization  Dublin Conservation Commission  State  Institutional		Morse	Farm)			Northing	
Open to Public,   7. Visible from road   7. Ves.   No. X   No. X   Ves.   No. X   Ves.   No. X   No. X   Ves.   No. X   No. X   Ves.   No. X   No. X   Ves.   No. X	_				26. Zoning: Rural 🗆 Village 🗅		
Secret Context/Organization   Dublin Conservation Commission   Steep Plan with North Arrow     11. Architect     12. Builder     23. Interce Evaluation     28. Significance Evaluation       28. Significance Evaluation			Ta a		<del></del>		
Dublin Conservation Commission    Dublin Conservation Commission   Dublin Conservation Commission   Dublin Conservation Commission   Dublin Conservation Commission   Dublin Conservation Commission   Dublin Conservation Commission   Dublin Conservation Commission   Dublin Conservation Commission   Dublin Conservation   Dublin Con				X	_		
Dublin Conservation Commission    Site Plan with North Arrow	<del></del>		-	$\vdash$			
11. Architect   20. Theme   12. Sunder   13. Sunder   14. Architect   15. Sunder   15. Sunder   15. Original Site   16. Present Use   15. Original Site   16. Present Use   16. Present Use   17. Condition   16. Interior   16. Exterior   17. Condition   16. Interior   16. Exterior   17. Condition   16. Interior   16. Present Use   17. Condition   16. Interior   16. Interior   16. Present Use   17. Condition   16. Interior	_			H			
11. Architect 12. Builder 12. Builder 13. Date 14. Style 15. Original Use 16. Freeent Use 17. Condition 18. Owner Questionnaire Completed III 18. The Lake Road and Old Marlborough Road. Lot 9-2 (4.72 acres on the point between Lake Road west and the water) is mostly open field with white pine, hemlock and birch trees Lot 9-4 (34.4 acres, nearly rectangular, boardered by Lake Road, and the Old Marlborough Road. Lot 9-2 (4.72 acres on the point between Lake Road west and the water) is mostly open field with white pine, hemlock and birch trees Lot 9-4 (34.4 acres, nearly rectangular, boardered by Lake Road, and the Old Marlborough Road.) is open field near Lake Road, but includes "Sunset Hill," which is forested with hard woods and white pine. Both lots are set off from the road by old stone fences.  3. Mintory  3. Significence Pasture and wooded spaces, including part of the Morse point and Sunset Hill, together with early stone fences, contributing to the visual and scenic background of the district (now mostly under conservation easement).  4. Prepared by: WLE/NC	Dublin Conservation Commi	.ssion	}	H	28. Significance Evaluation		
12. Builder Secondary Other  13. Date 30. Endangered Yes No  14. Style 31. Original Sile 0 Moved 0  15. Original Use 32. Major Alterations 4 Date  16. Present Use 17. Condition Interior 33. Owner Questionnaire Completed 0 Exertior  Two parcels of land comprising about 39 acres all told (with no buildings), belonging to the Morse Farm (#117), but not included in that nomination as they are separated from the farm by the Lake Road and Old Marlborough Road. Lot 9-2 (4.72 acres on the point between Lake Road west and the water) is mostly open field with white pine, healock and birch trees Lot 9-4 (34.4 acres, nearly rectangular, boardered by Lake Road, and the Old Marlborough Road) is open field near Lake Road, but includes "Sunset Hill," which is forested with hard woods and white pine. Both lots are set off from the road by old stone fences.  See over)  15. Significance Pasture and wooded spaces, including part of the Morse point and Sunset Hill, together with early stone fences, contributing to the visual and scenic background of the district (now mostly under conservation easement).  16. Sures of Information  Dublin Town Reports (tax lists)  17. Original Site 0 Moved 0  32. Major Alterations 4 Date 0  33. Owner Questionnaire Completed 0  33. Owner Questionnaire Completed 0  34. Prepared by: WLB/NC	A Cita Blanco Manager		<del></del>				
12. Builder  13. Date  14. Style  14. Style  15. Original Use  16. Present Use  17. Condition Interior  Two parcels of land comprising about 39 acres all told (with no buildings), belonging to the Morse Farm (#117), but not included in that nomination as they are separated from the farm by the Lake Road and Old Marlborough Road. Lot 9-2 (4.72 acres on the point between Lake Road) is open field near Lake Road, but included "Sunset Hill," which is forested with hard woods and white pine. Both lots are set off from the road by old stone fences.  See over)  30. Endangered  Yes  No  31. Original Stell Moved II  32. Major Alterations & Date  33. Owner Questionnaire Completed II  4. Two parcels of land comprising about 39 acres all told (with no buildings), belonging to the Morse Farm (#117), but not included in that nomination as they are separated from the farm by the Lake Road and Old Marlborough Road. Lot 9-2 (4.72 acres on the point between Lot 9-4 (34.4 acres, nearly rectangular, boardered by Lake Road, and the Old Marlborough Road) is open field near Lake Road, but includes "Sunset Hill," which is forested with hard woods and white pine. Both lots are set off from the road by old stone fences.  See over)  A. History  34. Prepared by:  WLB/NC	). Site Plan with North Arrow	11. /	Architect			`	
13. Date   30. Endangered   Ves   No		10.					
13. Date  14. Style  14. Style  15. Original Use  15. Original Use  16. Present Use  17. Condition Interior Exterior  17. Description  Two parcels of land comprising about 39 acres all told (with no buildings), belonging to the Morse Farm (#117), but not included in that nomination as they are separated from the farm by the Lake Road and Old Marlborough Road . Lot 9-2 (4.72 acres on the point between Lake Road west and the water) is mostly open field with white pine, hemlock and birch trees Lot 9-4 (34.4 acres, nearly rectangular, hoardered by Lake Road, and the Old Marlborough Road) is open field near Lake Road, but includes "Sunset Hill," which is forested with hard woods and white pine. Both lots are set off from the road by old stone fences.  3. Significance  Pasture and wooded spaces, including part of the Morse point and Sunset Hill, together with early stone fences, contributing to the visual and scenic background of the district (now mostly under conservation easement).  4. Prepared by:  WLB/NC		12.	Builder			<del></del>	
14. Style  15. Original Use  16. Present Use  17. Condition Interior Exterior  Two parcels of land comprising about 39 acres all told (with no buildings), belonging to the Morse Farm (#117), but not included in that nomination as they are separated from the farm by the Lake Road and Old Marlborough Road. Lot 9-2 (4.72 acres on the point between Lake Road west and the water) is mostly open field with white pine, hemlock and birch trees Lot 9-4 (34.4 acres, nearly rectangular, boardered by Lake Road, and the Old Marlborough Road) is open field near Lake Road, but includes "Sunset Hill," which is forested with hard woods and white pine. Both lots are set off from the road by old stone fences.  2. Significance Pasture and wooded spaces, including part of the Morse point and Sunset Hill, together with early stone fences, contributing to the visual and scenic background of the district (now mostly under conservation easement).  34. Prepared by: WLB/NC WLB/NC		42.	D-44				
16. Style  15. Original Use  16. Present Use  17. Condition Interior Exterior  Two parcels of land comprising about 39 acres all told (with no buildings), belonging to the Morse Farm (#117), but not included in that nomination as they are separated from the farm by the Lake Road and Old Marlborough Road. Lot 9-2 (4.72 acres on the point between Lake Road west and the water) is mostly open field with white pine, hemlock and birch trees Lot 9-4 (34.4 acres, nearly rectangular, boardered by Lake Road, and the Old Marlborough Road) is open field near Lake Road, but includes "Sunset Hill," which is forested with hard woods and white pine. Both lots are set off from the road by old stone fences.  (See over)  D. Significance  Pasture and wooded spaces, including part of the Morse point and Sunset Hill, together with early stone fences, contributing to the visual and scenic background of the district (now mostly under conservation easement).  PMOTO  OVER  15. Source of Information  Dublin Town Reports (tax lists)  WLB/NC  WLB/NC		13. 1	Date		-		
15. Original Use  16. Present Use  17. Condition Interior Exterior  18. Description  Two parcels of land comprising about 39 acres all told (with no buildings), belonging to the Morse Farm (#117), but not included in that nomination as they are separated from the farm by the Lake Road and Old Marlborough Road. Lot 9-2 (4.72 acres on the point between Lake Road west and the water) is mostly open field with white pine, hemlock and birch trees Lot 9-4 (34.4 acres, nearly rectangular, boardered by Lake Road, and the Old Marlborough Road) is open field near Lake Road, but includes "Sunset Hill," which is forested with hard woods and white pine. Both lots are set off from the road by old stone fences.  (See over)  1. Significance  Pasture and wooded spaces, including part of the Morse point and Sunset Hill, together with early stone fences, contributing to the visual and scenic background of the district (now mostly under conservation easement).  PHOTO OVER  1. Source of Information  Dublin Town Reports (tax lists)  WLB/NC		144	Style	<del></del>			
16. Present Use  17. Condition Interior Exterior  Two parcels of land comprising about 39 acres all told (with no buildings), belonging to the Morse Farm (#117), but not included in that nomination as they are separated from the farm by the Lake Road and Old Marlborough Road. Lot 9-2 (4.72 acres on the point between Lake Road west and the water) is mostly open field with white pine, hemlock and birch trees Lot 9-4 (34.4 acres, nearly rectangular, boardered by Lake Road, and the Old Marlborough Road) is open field near Lake Road, but includes "Sunset Hill," which is forested with hard woods and white pine. Both lots are set off from the road by old stone fences.  (See over)  1. History  2. Significence Pasture and wooded spaces, including part of the Morse point and Sunset Hill, together with early stone fences, contributing to the visual and scenic background of the district (now mostly under conservation easement).  2. Significence Pasture of information Dublin Town Reports (tax lists)  34. Prepared by: WLB/NC		14. 3	at y i e		Original Site L. Moved L.		
16. Present Use  17. Condition Interior Exterior Two parcels of land comprising about 39 acres all told (with no buildings), belonging to the Morse Farm (#117), but not included in that nomination as they are separated from the farm by the Lake Road and Old Marlborough Road. Lot 9-2 (4.72 acres on the point between Lake Road west and the water) is mostly open field with white pine, hemlock and birch trees Lot 9-4 (34.4 acres, nearly rectangular, boardered by Lake Road, and the Old Marlborough Road) is open field near Lake Road, but includes "Sunset Hill," which is forested with hard woods and white pine. Both lots are set off from the road by old stone fences.  (See over)  3. History  Dublin Town Reports (tax lists)  34. Prepared by: WLB/NC		15 (	Original 1 Ico		32. Major Alterations & Date		
17. Condition Interior Exterior  3. Owner Questionnaire Completed D  3. Owner Questionnaire Completed D  3. Owner Questionnaire Completed D  Two parcels of land comprising about 39 acres all told (with no buildings), belonging to the Morse Farm (#117), but not included in that nomination as they are separated from the farm by the Lake Road and Old Marlborough Road. Lot 9-2 (4.72 acres on the point between Lake Road west and the water) is mostly open field with white pine, hemlock and birch trees Lot 9-4 (34.4 acres, nearly rectangular, boardered by Lake Road, and the Old Marlborough Road) is open field near Lake Road, but includes "Sunset Hill," which is forested with hard woods and white pine. Both lots are set off from the road by old stone fences.  (See over)  3. Description  Two parcels of land comprising about 39 acres all told (with no buildings), belonging to the point and stores of mostle point tendency in the point hem point hem point he point hem point and sunset Hill, together with early stone fences, contributing to the visual and scenic back-ground of the district (now mostly under conservation easement).  Photographicance  Pasture and wooded spaces, including part of the Morse point and Sunset Hill, together with early stone fences, contributing to the visual and scenic back-ground of the district (now mostly under conservation easement).  Photographicance  Pasture and wooded spaces, including part of the Morse point and Sunset Hill, together with early stone fences, contributing to the visual and scenic back-ground of the district (now mostly under conservation easement).  Photographicance  Pasture and wooded spaces, including part of the Morse point and Sunset Hill, together with early stone fences, contributing to the visual and scenic back-ground of the district (now mostly under conservation easement).		13. \	Original Ose		Major Alterations & Date		
17. Condition Interior Exterior  3. Owner Questionnaire Completed D  3. Owner Questionnaire Completed D  3. Owner Questionnaire Completed D  Two parcels of land comprising about 39 acres all told (with no buildings), belonging to the Morse Farm (#117), but not included in that nomination as they are separated from the farm by the Lake Road and Old Marlborough Road. Lot 9-2 (4.72 acres on the point between Lake Road west and the water) is mostly open field with white pine, hemlock and birch trees Lot 9-4 (34.4 acres, nearly rectangular, boardered by Lake Road, and the Old Marlborough Road) is open field near Lake Road, but includes "Sunset Hill," which is forested with hard woods and white pine. Both lots are set off from the road by old stone fences.  (See over)  3. Description  Two parcels of land comprising about 39 acres all told (with no buildings), belonging to the point and stores of mostle point tendency in the point hem point hem point he point hem point and sunset Hill, together with early stone fences, contributing to the visual and scenic back-ground of the district (now mostly under conservation easement).  Photographicance  Pasture and wooded spaces, including part of the Morse point and Sunset Hill, together with early stone fences, contributing to the visual and scenic back-ground of the district (now mostly under conservation easement).  Photographicance  Pasture and wooded spaces, including part of the Morse point and Sunset Hill, together with early stone fences, contributing to the visual and scenic back-ground of the district (now mostly under conservation easement).  Photographicance  Pasture and wooded spaces, including part of the Morse point and Sunset Hill, together with early stone fences, contributing to the visual and scenic back-ground of the district (now mostly under conservation easement).		16 6	Present Use		-		
Interior Exterior  33. Owner Questionnaire Completed D  35. Description  Two parcels of land comprising about 39 acres all told (with no buildings), belonging to the Morse Farm (#117), but not included in that nomination as they are separated from the farm by the Lake Road and Old Marlborough Road. Lot 9-2 (4.72 acres on the point between Lake Road west and the water) is mostly open field with white pine, hemlock and birch trees Lot 9-4 (34.4 acres, nearly rectangular, boardered by Lake Road, and the Old Marlborough Road) is open field near Lake Road, but includes "Sunset Hill," which is forested with hard woods and white pine. Both lots are set off from the road by old stone fences.  36. History  37. Significance  Pasture and wooded spaces, including part of the Morse point and Sunset Hill, together with early stone fences, contributing to the visual and scenic background of the district (now mostly under conservation easement).  38. History  39. Significance  Pasture and wooded spaces, including part of the Morse point and Sunset Hill, together with early stone fences, contributing to the visual and scenic background of the district (now mostly under conservation easement).  49. Prepared by:  WLB/NC		1011				•	
Interior Exterior  33. Owner Questionnaire Completed D  35. Description  Two parcels of land comprising about 39 acres all told (with no buildings), belonging to the Morse Farm (#117), but not included in that nomination as they are separated from the farm by the Lake Road and Old Marlborough Road. Lot 9-2 (4.72 acres on the point between Lake Road west and the water) is mostly open field with white pine, hemlock and birch trees Lot 9-4 (34.4 acres, nearly rectangular, boardered by Lake Road, and the Old Marlborough Road) is open field near Lake Road, but includes "Sunset Hill," which is forested with hard woods and white pine. Both lots are set off from the road by old stone fences.  36. History  37. Significance  Pasture and wooded spaces, including part of the Morse point and Sunset Hill, together with early stone fences, contributing to the visual and scenic background of the district (now mostly under conservation easement).  38. History  39. Significance  Pasture and wooded spaces, including part of the Morse point and Sunset Hill, together with early stone fences, contributing to the visual and scenic background of the district (now mostly under conservation easement).  49. Prepared by:  WLB/NC		17. (	Condition		-		
Description Two parcels of land comprising about 39 acres all told (with no buildings), belonging to the Morse Farm (#117), but not included in that nomination as they are separated from the farm by the Lake Road and Old Marlborough Road. Lot 9-2 (4.72 acres on the point between Lake Road west and the water) is mostly open field with white pine, hemlock and birch trees Lot 9-4 (34.4 acres, nearly rectangular, boardered by Lake Road, and the Old Marlborough Road) is open field near Lake Road, but includes "Sunset Hill," which is forested with hard woods and white pine. Both lots are set off from the road by old stone fences.  See over)  9. History  C. Significance  Pasture and wooded spaces, including part of the Morse point and Sunset Hill, together with early stone fences, contributing to the visual and scenic background of the district (now mostly under conservation easement).  PHOTO OVER  1. Source of Information  Dublin Town Reports (tax lists)  WLB/NC	<b>\</b>	}			22 Owner Overtiens in County to		
Two parcels of land comprising about 39 acres all told (with no buildings), belonging to the Morse Farm (#117), but not included in that nomination as they are separated from the farm by the Lake Road and Old Marlborough Road. Lot 9-2 (4.72 acres on the point between Lake Road west and the water) is mostly open field with white pine, hemlock and birch trees Lot 9-4 (34.4 acres, nearly rectangular, boardered by Lake Road, and the Old Marlborough Road) is open field near Lake Road, but includes "Sunset Hill," which is forested with hard woods and white pine. Both lots are set off from the road by old stone fences.  (See over)  9. History  Disputicance  Pasture and wooded spaces, including part of the Morse point and Sunset Hill, together with early stone fences, contributing to the visual and scenic background of the district (now mostly under conservation easement).  PHOTO OVER 15. Source of Information  Dublin Town Reports (tax lists)  34. Prepared by: WLB/NC		1			133. Owner Questionnaire Completed []		
Pasture and wooded spaces, including part of the Morse point and Sunset Hill, together with early stone fences, contributing to the visual and scenic background of the district (now mostly under conservation easement).  1. Source of Information  Dublin Town Reports (tax lists)  34. Prepared by:  WLB/NC	Lake Road west and the water)  Lot 9-4 (34.4 acres, nearly re Road) is open field near Lake	is mos ectangu Road,	tly open field v lar, boardered b but includes "So	with by La unse	white pine, hemlock and b ake Road, and the Old Marl t Hill," which is forested	irch trees borough	
Dublin Town Reports (tax lists) WLB/NC	Pasture and wooded spaces, income together with early stone fend	ces, co	ntributing to t	he v	isual and scenic back-	PHOTO over	
Dublin Town Reports (tax lists) WLB/NC	<b>\</b>						
Dublin Town Reports (tax lists) WLB/NC	I. Source of Information	<del></del>			34. Prepared by:		
Bubilii Town Reports (can III as)	D 111 m. D. D. L. /ton 11-to	~ \			WT.B /NC	,	
35. Organization	Dublin Town Reports (tax lists	<b>5</b> /			11111/110		
					35. Organization		

37. PHOTO WLBANHAN 4/83

Roll No.

AO

Picture No.

FACING SOUTHEAST

MORSE-SPENCER LAND ON BOTH SIDES OF LAKE ROAD

# 18. <u>Description</u> (continued)

Lot 9-3 (117-A) was set off from the "Five Maples" property (#120) in 1981 and placed under conservation easement.

$C_{\mathbf{L}}$	h	:	C~··	
CII	esn	He.	Cou	mrv

1. Historic Name (s)			22. Map & Lot No.	
Original Owner				23. Original Range/Lot
Present Name Dublin Toko Outlo	+ /c	nal Daidea		
Dublin Lake Outlet (Small Bridge)			24. U.S.G. S. Quadrant (15'/75')	
3. Owner's Name Town Of Dublin				Monadnock
4. Owner's Address	<del></del>			25, UTM, Reference     1   8   7
Dublin, N.H. 0344	.4			Zone Easting Northing
Lake Road South (near We	st La	ake Rd. corner	)	26. Zoning: Rural D Village D
6. Open to Public 7. Visible from road	<del></del>	8. Ownership		27. Prehistoric Site Object
Yes X No Yes No	x	Private	H	Historic Site Structure
9. Local Contact/Organization		Local	l A	Building
Dublin Conservation Commis	ssion	State Institutional		28. Significance Evaluation
10. Site Plan with North Arrow	11. /	Architect	==	29. Theme
				Primary
	12. E	Builder		Secondary
				Other
	13. [	1912		30. Endangered Yes
		<del></del>		No X
	14. 8	Style		31. Original Site  Moved
	15. 0	Original Use bridge		32. Major Alterations & Date
	16. F	Present Use bridge		
	17. 0	Condition		
	Inter			33. Owner Questionnaire Completed □
	Exte	rior Good		
retaining walls on each si structure, and it is virtu identically to the road. Well-constructed of stone rectangular openings.	ally Thus	level with the it is not vis	e ro ible	oad bed, and paved e to the car driver.
19. History		· · · · · · · · · · · · · · · · · · ·		
Built in 1912 by the town Farm (117) which is just t	of Du	ablin as cross:	ing	for road past the Morse
Small bronze plaque on bri at that time.	ldge v	wall, giving d	late	and names of Selectmen
	<del></del>			<del>-</del>
20. Significance				
Small stone bridge, well-b only from the Lake side (i the outlet to Dublin Lake, summer colony.	f you	look careful:	ly).	Crossing of
1. Source of Information				34. Prepared by:
Field inspection				WLB
Plaque on bridge				35. Organization
				25. D.
				<sup>36. Date</sup> 4/3/83

	•
Roll No.	
Picture No.	
Direction	

1. Historic Name (s) DEMED MODOR HOMECHER		22. Map & Lot No.
PETER MORSE HOMESTEAD	6 - 12	
Original Owner Peter Morse	23. Original Range/Lot IV - 13 - 2	
CLARK GUEST COTTAGE		24. U.S.G. S. Quadrant (15'/75')
3. Owner's Name	<del></del>	Monadnock
Grenville Clark, Jr.	& Louisa C. Spencer	25, UTM Reference
4. Owner's Address Dublin, N.H. 03444		1 8 7 3 7 7 7 4 7 5 3 9 3 Northing
5. Location  Lake Road		26. Zoning: Rural ⊠ Village □
6. Open to Public 7. Visible from road	8. Ownership	27. Prehistoric Site Object
Yes No X Yes No X	Private	12,000
9. Local Contact/Organization	Local	Building X
Dublin Conservation Commiss	ion State	28. Significance Evaluation
	11. Architect	29. Thems
	I Aleman	Primary Settlement
	12. Builder	Secondary Architecture
	Peter Morse	Other Summer Colony
	13. Date	30. Endangered Yes
	1793	No X
	14. Style Cape Cottage	31. Original Site Moved Ex 1928 From North side of Marlboro Road
	15. Original Use Farmhouse	32. Major Alterations & Date
	16. Present Use	Dormer Ell to north
	Guest Cottage	EII to north
17. Condition		
	Interior	33. Owner Questionnaire Completed ⊠
18. Description	Exterior good	
mer, sited directly behind and t	o the south of the mai	and later addition of large dor- n Eli Morse Homestead (Clark-Spen- brick in 1928 to match the main
19. History	······································	
	tht Clark (wife of Gren Old Marlborough Road ( er Morse (1761-1823), e in. The other part of	ville Clark) from its former 10- V - 14 - 7). It was built (1793) Eldest son of Deacon Eli Morse,
20. Significance		
Part of an 18th-century farmhous ment, and later associated with Grenville Clark (1882-1967). Sy 55 years ago, the Morse Guest Ho Farm and is thus a not unimportation.	of international lawyer ed in the 1920's. Re-located et of the 1793 Peter Morse ely settlement period. It is	
also an integral part of one of	Dublin's earliest farm	
21. Source of Information  History of Dublin, pp. 637, 638,  Foote, Edward, interview, 12/8/7	374, 562, 840ff.	34. Prepared by: WLB/WM/LS
roote, Edward, interview, 12/0/		

8/14/79

37. PHOTO L. SHONK 6 80

Roll No. G I verify the Picture No. 1 gas not character facing West

I verify that the appearance of this structure gas not changed since the photo was taken.

Wolf Baulau 4/83

FRONT FACING DRIVEWAY

### DITRI IN NEW HAMPSHIPE, HISTORIC DESCRIPCES INVENTORY

D GRIST MILL  i Morse  D GRIST MILL  uisa C. Spencer  ke Rd., Dublin,			Jr.	23. Original Range/L 24. U.S.G. S. Quad  Monadno 25, UTM, Reference	V - 13 - 1  rant (15'/75')  Ck
D GRIST MILL uisa C. Spencer ke Rd., Dublin,			Jr.	24. U.S.G. S. Quad Monadno	V - 13 - 1  rant (15'/75')  Ck
uisa C. Spencer ke Rd., Dublin,			Jr.	24. U.S.G. S. Quad Monadno	V - 13 - 1  rant (15'/75')  Ck
ke Rd., Dublin,			Jr.	<del></del>	
	N.H.	03444		3 1 1 1	
				1 8  7 3	7   6   8   4   7   5   3   9   6   Northing
ke and Old Marl	borou	gh Roads		26. Zoning: Rural K	
7. Visible from road		8. Ownership		27. Prehistoric Site	Object
Yes X No		Private	×	Historic Site	Structure
		Locai	-	Building	x
ation Commis	sion	State Institutional	Н	28. Significance Eva	luation
	11. A	rchitect		1	y industry/commerce
	12. B	ullder Eli Morse		Secondary AGL1 Other	Culture
	13. D	1766-67		30. Endangered	Yes X No
	14. S			31. Original Site ⊠	Moved □
	15. O	riginal Usa Grist Mill			
	16. P	resent Use		1	repaired 1931
	17. C	ondition		1 Floor rebu	ilt by R. Hazen, 1963
	1	rarr/poor		33. Owner Questionr	naire Completed 🛭
	Yes X No	Yes X No ation Commission  11. A  12. B  13. D  14. S  15. O  16. P	Yes X No Private Local State Institutional  11. Architect  12. Builder Eli Morse  13. Date  1766-67  14. Style 18th century  15. Original Use Grist Mill  16. Present Use  17. Condition	ration Commission  11. Architect  12. Builder Eli Morse  13. Date  1766-67  14. Style 18th century  15. Original Use Grist Mill  16. Present Use  17. Condition Interior fair/poor	This is a state at ion Commission  The state at ion Commission  The state and a state and a state at ion Commission  The state and a state and a state at ion Commission  The state and a state and a state at ion Commission  The state and a state and a state and a state at ion Commission  The state and a state and a state at ion Commission  The state and a state and a state at ion Commission  The state and a state and a state at ion Commission  The state and a state and a state and a state at ion Commission  The state and a sta

Small one-story barn-like rectangular building with vertical board siding and six-pane and 12/8 windows, situated at the lower end of a small pond fed by Dublin Lake. Stone wall dam attached to the building. Interior contains remains of the grist-mill works.

#### 19. History

Built by pioneer settler Eli Morse (1722-1814) to the west of his homestead at the end of Dublin Lake. In 1766 the Proprietors provided Morse with "encouragement money" to build and operate the mill, the first of its kind in Dublin. It was subsequently operated by his son Thaddeus Morse, Sr. (1763-1841), who worked the mill throughout his lifetime. Water rights are still owned by Mrs. Louisa C. Spencer and Grenville Clark, Jr., whose family have owned the mill and the Eli Morse homestead since 1885.

	e surviving example of early "industrial ctler and unaltered since its construction. over in Dublin.
21 Saures of Information	24 Proposed by:

History of Dublin, pp. 5-8, 562, 579, 637, 841	34. Prepared by: ED/LS/WLB
Knight, Robert, interview, 8/15/80	35. Organization
	36. Date 8/20/80

8/79 37. PHOTO LUCY SHONK

2-Picture No. FACING WEST Direction

I verify that the appearance of this structure gas not changed since the photo was taken.

W.L. Bauhan 4/83

MORSE MILL - SIDE TOWARD POND

Cheshire	County
Citestiffe	Country

Historic Name (s						
		RSE FARMHOUS	E/HIL	LSIDE COTTAGE		22. Map & Lot No. 9 - 1
Original Owner	Peter Mor	se				23. Original Range/Lot
Present Name	FIVE MAPLES			V = 14 - #7  24. U.S.G. S. Quadrant (15'/75')		
Owner's Name				Monadnock		
	Louisa Cl	ark Spencer	•			25, UTM, Reference
Owner's Address	<del></del>	<del></del>	<del></del>			➡ ! !! !.
	133 E.64t	ch St., New	York,	N.Y. 10021		1 8 7 3 7 4 3 4 7 5 3 9 5 2 3 1 4 7 5 3 9 5
Location	Old Marlb	orough Road	[			26. Zoning: Rural 20 Village □
Open to Public	7. VI	isible from road		8. Ownership		27. Prehistoric Site Object
Yes No	X Ye	s X No		Private	X	Historic Site Structure
Local Contact/Or	ganization			Locai		Building X
Dublin Co	onservati	on Commis	sion	State institutional	Н	28. Significance Evaluation
	<del></del>	······································	11. A	Architect		29. Theme
				<del></del>		Primary Settlement
			12. B	Builder		Secondary Architecture
				Peter Morse	3	Other Summer colony
			13.	1793		30. Endangered Yes X
			14. S	"Cape"		31. Original Site ☑ Moved □
_			15. C	Original Use Farmhouse		32. Major Alterations & Date
			16. P	Present Use Residence		1
				Residence		
<b>\</b>			17. C	Residence Condition		
Description		<u> </u>		Residence		33. Owner Questionnaire Completed □
A long, na early 1800 east. 9/0	0's central 6 and 6/6 w is set on	portion fl vindows prev an elevated	17. Content of the state of the	Residence Condition Flor good Cape Cod" frame by 1904 wing of Behind the hore	on the use is ad, tw	se built in three sections, the west and c.1930 section on the a new 1-story, 1-car garage.
A long, na early 1800 east. 9/0	0's central 6 and 6/6 w is set on	portion fl vindows prev an elevated	17. Content of the state of the	Residence Condition flor flor flor Cape Cod" fram by 1904 wing Behind the hore above the roce	on the use is ad, tw	se built in three sections, the west and c.1930 section on the a new 1-story, 1-car garage.
A long, na early 1800 east. 9/0 The house stand in the History	0's central 6 and 6/6 w is set on	portion flyindows prevan elevated The rest	17. Content of the state of the	Residence Condition flor flor flor Cape Cod" fram by 1904 wing Behind the hore above the roce	on the use is ad, tw	se built in three sections, the west and c.1930 section on the a new 1-story, 1-car garage.
A long, na early 1800 east. 9/0 The house stand in the History	O's central 6 and 6/6 w is set on front of it	portion flyindows prevan elevated. The rest	17. Content of the state of the	Residence Condition flor flor flor Cape Cod" fram by 1904 wing Behind the hore above the roce	on the use is ad, tw	se built in three sections, the west and c.1930 section on the a new 1-story, 1-car garage.
A long, na early 1800 east. 9/0 The house stand in the History	O's central 6 and 6/6 w is set on front of it	portion flyindows prevan elevated. The rest	17. Content of the state of the	Residence Condition flor flor flor Cape Cod" fram by 1904 wing Behind the hore above the roce	on the use is ad, tw	se built in three sections, the west and c.1930 section on the a new 1-story, 1-car garage.
A long, na early 1800 east. 9/0 The house stand in the History	O's central 6 and 6/6 w is set on front of it	portion flyindows prevan elevated. The rest	17. Content of the state of the	Residence Condition flor flor flor Cape Cod" fram by 1904 wing Behind the hore above the roce	on the use is ad, tw	se built in three sections, the west and c.1930 section on the a new 1-story, 1-car garage.
A long, na early 1800 east. 9/0 The house stand in	O's central 6 and 6/6 w is set on front of it	portion flyindows prevan elevated. The rest	17. Content of the state of the	Residence Condition flor flor flor Cape Cod" fram by 1904 wing Behind the hore above the roce	on the use is ad, tw	se built in three sections, the west and c.1930 section on the a new 1-story, 1-car garage.

34. Prepared by: WLB/LS/WM 21. Source of Information History of Dublin, pp. 374, 638, 840ff. Peterborough Transcript, 5/3/04 35. Organization 36. Date 2/11/79

town's first "gentleman farmer."

# DUBLIN, NEW HAMPSHIRE: HISTORIC RESOURCES INVENTORY 37. PHOTO B. HARRIS 4/83

37. PHOTO B. HARRIS

Roll No.

Picture No. Direction

FACING WEST

SIDE VIEW - DRIVEWAY ENTIRANCE (road is to left - out of pretuse)

#### **CONTINUATION SHEET**

## 19. History

Built in 1793 by Peter Morse (1761-1823) eldest son of Deacon Eli Morse, who lived across the road. (see Morse-Spencer homestead, #118). Peter himself had a large farm and worked the sawmill his father had built, and was killed there by a rolling log. The house passed to his son Peter, Jr. until 1868 when acquired by Livingston Stone of Pitts-burgh, Pa., who renamed it "Hillside Cottage" and used it variously as a farm manager's house and summer residence as part of his extensive gentleman's farm-estate along the Old Marlborough Rd. One of the earliest old houses converted to summer use by the first "gentleman farmer" in Dublin. (Stone also had a paddlewheel steamer on the Lake.) Purchased in 1885 along with the Eli Morse homestead by Mrs. Sarah Peele of Boston, whose family continues to own them.

In 1928 the center portion of the house was moved behind the main Morse homestead (V - 13 - 2) by Mrs. Fannie Clark, granddaughter of Mrs. Peele, to create more living space for her family. The remaining ends of the house, consisting of early 19th-century west wing and 1904 west ell (built by A.A. Baldwin & F.A. Pierce) were then joined together over the original foundation. Addition on the east made after 1928, and in 1980 the house renovated and screened porch added.

	•		
1. Historic Name (s)	HENDERSON COTTAGE Ernest F. Henderso	n	22. Map & Lot No. 6 - 4
Original Owner			23. Original Range/Lot V - 14 - 8
Present Name	HENDERSON COTTAGE		24. U.S.G. S. Quadrant (15'/75')
3. Owner's Name	Miss Frances Hende	Monadnock	
	riss riances hende	25, UTM, Reference	
4. Owner's Address	34 Bradbury St., C	1   8   7   3   7   4   9   4   7   5   3   9   4   1	
5. Location	Old Marlborough Road		26. Zoning: Rural ⊠ Village □
6. Open to Public	7. Visible from road	8. Ownership	27. Prehistoric Site Object
Yes No X	Yes X No	Private	X Historic Site Structure
9. Local Contact/Organiz		Local	Building X
Dublin Cons	ervation Commiss	ion   State   Institutional	28. Significance Evaluation
	<del>-</del>	11. Architect Ernest F. Hende:	rson Primary Summer & art colony
		12. Builder Fairbanks	Secondary Architecture Other
		13. Date	30. Endangered Yes
		1912-13	No X
		14. Style Georgian Reviva	31. Original Site ⊠ Moved □
		15. Original Use Residence	32. Major Alterations & Date
		16. Present Use Residence & Stud	dio
_		17. Condition	
		Interior	33. Owner Questionnaire Completed □
		Exterior good	
pergola-piaz dio, #41). pediments. the east is	za, reminiscent of to The cottage (living 6)6 windows throughous small l-story claps is new cottage own	he style of Eric G quarters) on the ea ut. Round arched boarded wing. ed by Edith Hender	y barn-studio connected by arcaded agler (architect of the James Stuast has shingled dormers and gable latticework over front door and on son, see 121-A.  t F. Henderson along the old Marlborough
Road includi: (Redwood Cot Henderson (1 Harvard, was tory (1900) remains of a	ng main house ("Owlw tage, #123), this ho 861-1931) who was pro the author of numer and A Short History n older barn that bu	ood", #122), his suse was built 1912- ofessor of history ous history texts of Germany (1902), rned in 1911, is the	tudio nearby (now gone) and guest house -13 as a caretaker's cottage and barn. at Wellsley College and lecturer at including: Side Lights on English His- The attached barn, incorporating what he studio of his younger daughter ho occupies the place as a summer residence
20. Significance			
historian Er Boston sculp	nest F. Henderson no	w the studio-summe: ival style with cla	signed) by teacher and European r dwelling of his daughter, a over over
21. Source of Information History of D	ublin, pp. 638, 793		34. Prepared by:

WM/WLB/McK/LS

36. Date 2/11/79 & 11/10/80

35. Organization

Sheraton

Peterborough Transcript, 12/28/11

Henderson, Frances, Interview, 9/1/79

Henderson, Ernest, Jr., Biography, The World of Mr.

37. PHOTO DPW 8/81

Roll No. 91660

Picture No. 16

Direction FACING Southwest

I verify that the appearance of this structure has not changed since the photo was taken.

W.A. Daulere 4/83

HOUSE AND BARN STUDIO (on right) From DRIVEWAY

Cheshire County

			22. Map & Lot No. 6-10 ( acres in di
Original Owner			23. Original Range/Lot
<sup>o</sup> resent Name	Edith Henderson Stu	dio	24. U.S.G. S. Quadrant (15'/75')
3. Owner's Name	Edith Henderson	<del></del>	Monadnock
. Owner's Address		mbridge, Mass. 02138	25 UTM Reference   1   8   7
. Location	Old Marlharough Poa	d (south side)	Zone Easting Northing  26. Zoning: Rural ☑ Village □
Open to Public	Old Marlborough Roa	8. Ownership	
Yes No	X Yes X No	Private	X   27. Prehistoric Site Object   Historic Site Structure
. Local Contact/Orga	enization	Local	Suilding X
Dublin Co	nservation Commis	SSION State	28. Significance Evaluation
Site Plan with Nort	th Arrow	11. Architect	29. Theme
			Primary
		12. Builder	Secondary
		42 Dam	Other  30. Endangered Yes X
		13. Date c. 1970	30. Endangered Yes X
		14. Style Contemporar	y 31. Original Site Ø Moved □
		15. Original Use Residence	32. Major Alterations & Date
		16. Present Use Residence	
		17. Condition	
		Interior Exterior good	33. Owner Questionnaire Completed 점
Just east of			
Just east of 1-1/2 stories south porch. shed-roofed the 2 houses	s on road side, but Gray vertical boar wing on S.W. corner.	2 stories on south ( d surfaces have refe Casement windows a	lower level). Gable roof extends over rence to vernacular traditions. l-story
Just east of 1-1/2 stories south porch. shed-roofed the 2 houses	s on road side, but Gray vertical boar wing on S.W. corner. is a 1-story, 2-car	2 stories on south ( d surfaces have refe Casement windows a	lower level). Gable roof extends over rence to vernacular traditions. 1-story nd shed hood above front door. Between
Just east of 1-1/2 stories south porch. shed-roofed the 2 houses sculptured relation. History Built c. 197	s on road side, but Gray vertical boar wing on S.W. corner. is a 1-story, 2-car coster weathervane.  O by Edith Henderson	2 stories on south (d surfaces have refe Casement windows a garage with vertica	lower level). Gable roof extends over rence to vernacular traditions. 1-story nd shed hood above front door. Between 1 siding, low gable and cupola with historian Prof. Ernest Henderson,
Just east of 1-1/2 stories south porch. shed-roofed the 2 houses sculptured remarks.  History Built c. 197	s on road side, but Gray vertical boar wing on S.W. corner. is a 1-story, 2-car coster weathervane.  O by Edith Henderson	2 stories on south ( d surfaces have refe Casement windows a garage with vertica	lower level). Gable roof extends over rence to vernacular traditions. 1-story nd shed hood above front door. Between 1 siding, low gable and cupola with historian Prof. Ernest Henderson,
1-1/2 stories south porch. shed-roofed the 2 houses sculptured roof. History	s on road side, but Gray vertical boar wing on S.W. corner. is a 1-story, 2-car coster weathervane.  O by Edith Henderson	2 stories on south ( d surfaces have refe Casement windows a garage with vertica	lower level). Gable roof extends over rence to vernacular traditions. 1-story nd shed hood above front door. Between 1 siding, low gable and cupola with historian Prof. Ernest Henderson,
Just east of 1-1/2 stories south porch. shed-roofed the 2 houses sculptured results. History Built c. 1976 builder of Or	s on road side, but Gray vertical boar wing on S.W. corner. is a 1-story, 2-car coster weathervane.  O by Edith Henderson	2 stories on south ( d surfaces have refe Casement windows a garage with vertica	lower level). Gable roof extends over rence to vernacular traditions. 1-story nd shed hood above front door. Between 1 siding, low gable and cupola with historian Prof. Ernest Henderson,
Just east of 1-1/2 stories south porch. shed-roofed the 2 houses sculptured resulptured resulptured resulptured of Organization of Organization Significance Attractive schouses built	s on road side, but Gray vertical boar wing on S.W. corner. is a 1-story, 2-car coster weathervane.  O by Edith Henderson wlwood (#122) and ot  mall contemporary ho by the Henderson fa	2 stories on south ( d surfaces have reference casement windows a garage with vertical case of the control of t	lower level). Gable roof extends over rence to vernacular traditions. 1-story nd shed hood above front door. Between 1 siding, low gable and cupola with historian Prof. Ernest Henderson, es.
Just east of 1-1/2 stories south porch. shed-roofed the 2 houses sculptured resulptured resulptured resulptured of Organization of Organization Significance Attractive schouses built	s on road side, but Gray vertical boar wing on S.W. corner. is a 1-story, 2-car coster weathervane.  O by Edith Henderson wlwood (#122) and ot  mall contemporary ho by the Henderson fa	2 stories on south ( d surfaces have reference casement windows a garage with vertical case of the control of t	lower level). Gable roof extends over rence to vernacular traditions. 1-story nd shed hood above front door. Between 1 siding, low gable and cupola with historian Prof. Ernest Henderson, es.  complex of nearby summer Compatible with district.
Just east of 1-1/2 stories outh porch. shed-roofed the 2 houses sculptured resulptured resulptured resulptured of Order	s on road side, but Gray vertical boar wing on S.W. corner. is a 1-story, 2-car coster weathervane.  O by Edith Henderson wlwood (#122) and ot  mall contemporary ho by the Henderson fa ting.	2 stories on south ( d surfaces have reference casement windows a garage with vertical case of the control of t	lower level). Gable roof extends over rence to vernacular traditions. 1-story nd shed hood above front door. Between 1 siding, low gable and cupola with  historian Prof. Ernest Henderson, es.  complex of nearby summer Compatible with district.
Just east of 1-1/2 stories south porch. shed-roofed the 2 houses sculptured resulptured re	s on road side, but Gray vertical boar wing on S.W. corner. is a 1-story, 2-car coster weathervane.  O by Edith Henderson wlwood (#122) and ot  mall contemporary ho by the Henderson fa ting.	2 stories on south ( d surfaces have reference casement windows a garage with vertical case of the control of t	lower level). Gable roof extends over rence to vernacular traditions. 1-story nd shed hood above front door. Between 1 siding, low gable and cupola with  historian Prof. Ernest Henderson, es.  complex of nearby summer Compatible with district.  PHOTO over
Just east of 1-1/2 stories outh porch. shed-roofed the 2 houses sculptured resulptured resulptured resulptured resulptured of Organization of Organization Significance Attractive schouses built Non-contribution.	s on road side, but Gray vertical boar wing on S.W. corner. is a 1-story, 2-car coster weathervane.  O by Edith Henderson wlwood (#122) and ot  mall contemporary ho by the Henderson fa	2 stories on south ( d surfaces have reference casement windows a garage with vertical case of the control of t	rence to vernacular traditions. 1-story nd shed hood above front door. Between 1 siding, low gable and cupola with  historian Prof. Ernest Henderson, es.  complex of nearby summer Compatible with district.  PHOTO over
Just east of 1-1/2 stories outh porch. shed-roofed the 2 houses sculptured resulptured resulptured resulptured resulptured of Organization of Organization Significance Attractive schouses built Non-contribution.	s on road side, but Gray vertical boar wing on S.W. corner. is a 1-story, 2-car coster weathervane.  O by Edith Henderson wlwood (#122) and ot  mall contemporary ho by the Henderson fa	2 stories on south ( d surfaces have reference casement windows a garage with vertical case of the control of t	lower level). Gable roof extends over rence to vernacular traditions. 1-story nd shed hood above front door. Between 1 siding, low gable and cupola with  historian Prof. Ernest Henderson, es.  complex of nearby summer Compatible with district.  PHOTO over  34. Prepared by: WLB/DR

37. PHOTO P. BAUMAN 1/83

Roll No. A.J.
Picture No. 14

Direction FACING NOTH

BACK ELEVATION - FACING MOUNTAIN

PHOTO B. HARRIS 4/83
AN-13
FACING SOUTH

olf olf

Cheshire County

. Historic Name (s)			
	OWLWOOD		22. Map & Lot No. 6 - 9
Original Owner	Ernest F. Henderso	n ·	23. Original Range/Lot V - 14 - 9
Present Name	OWLWOOD		
. Owner's Name	OWEWOOD		24. U.S.G. S. Quadrant (15'/75')  Monadnock
	Peter & Esther Bro	oks	25, UTM, Reference
. Owner's Address	Old Marlborough Rd	l., Dublin, N.H. 03444	1 8 7 3 7 1 2 4 7 5 3 8 0 Page 1 2 1 2 1 4 7 5 3 8 0
. Location	Old Marlborough Ro	pad	26. Zoning: Rural 친 Village 🗆
Open to Public	7. Visible from road	8. Ownership	27. Prehistoric Site Object
Yes No X	Yes X No	Private	Historic Site Structure
. Local Contact/Organizat		Local	Building X
Dublin Conse	ervation Commiss	ion State Institutional	28. Significance Evaluation
		11. Architect	29. Theme
		Ernest F. Henderso	Primary Architecture
		12. Builder	Secondary Summer colony
			OtherEducation
		13. Date 1902	30. Endangered Yes
		14. Style Shingle &	No X  31. Original Site ⊠ Moved □
		Georgian Revival	
		15. Original Use	32. Major Alterations & Date
		Summer  16. Present Use	
		Residence	<del>-</del>
		Interior	33. Owner Questionnaire Completed
' 		Exterior good	Solvential Completed L
Georgian Revi	val style with prom h on the west. 12/	ninent multiple dormers /12 windows prevail, plu	e" built on an "L" plan in the and 2-story verandah on south is groups of 8-pane vertical case-
(on north) bu riage house s boarded, the	t is open to meadow its near the road a former with 6/6 and	vs on south and view of	ouse has thickly wooded approaches Monadnock. A 2-story frame car- tool shed, both gabled, and clap-
(on north) bu riage house s boarded, the . History  See continuat  Significance Shingle summe more Victoria Meeting of Un	t is open to meadow its near the road a former with 6/6 and ion sheet  r "cottage" with Gent Style) designed 8	eorgian Revival plan and built by historian Errasts held here in large	Monadnock. A 2-story frame car- L tool shed, both gabled, and clap- Eding garage doors.  I details (as opposed to a mest F. Henderson. Founding
(on north) bu riage house s boarded, the boarded, the History  See continuat  Significance Shingle summe more Victoria Meeting of Un Dublin reside	t is open to meadow its near the road a former with 6/6 and ion sheet  r "cottage" with Gent Style) designed Style ited World Federali	eorgian Revival plan and built by historian Errasts held here in large	d details (as opposed to a nest F, Henderson, Founding hall 1945, convened by
(on north) bu riage house s boarded, the  . History  See continuat  . Significance Shingle summe more Victoria Meeting of Un	t is open to meadow its near the road a former with 6/6 and ion sheet  r "cottage" with Gen style) designed & ited World Federalint Grenville Clark.	eorgian Revival plan and built by historian Errasts held here in large	Monadnock. A 2-story frame car- L tool shed, both gabled, and clap- Eding garage doors.  I details (as opposed to a mest F. Henderson. Founding

35. Organization

36. Date 2/11/79 & 11/80

37. PHOTO L. Shonk 6 | 81

Picture No. 18
Direction FACING WEST

I verify that the appearance of this structure has not changed since the photos was taken.

W. Dunker 4/83

EAST ELEVATION

- FF 1245

in outr

LISHONK 7/79 A 24 FACING NOWTH

#### **CONTINUATION SHEET**

# **9**9.

#### History

Built in 1901-02 by educator and author Ernest Flagg Henderson, who probably designed the house in collaboration with a local contractor. Henderson (PhD., Berlin, 1899), whose wife was English-born daughter of a German baron, was Professor of History at Wellesley College, lecturer at Harvard and author of numerous texts, including <u>Sidelights on English History</u> (1900) and A Short History of Germany (1902).

Among the Henderson children were: Gerald (b. 1891) and George (b. 1894) who commenced publishing The Dublin News in 1908-09 (first publication G.H. Thayer's Monadnock bird list); and Ernest F. Henderson, Jr. (1897-1966) founder and president of the Sheraton Hotel Corp.

This house—the main house of a family complex that once included Redwood Cottage, studio, barn, and cottage—was rented after Prof. Henderson's death in the mid-1920's to various summer tenants, including Gorham Brooks, who acquired it in 1930, and whose son is the present owner.

The large hall in the east wing was used in October, 1945 for meetings of the First Dublin Conference, organized by international lawyer Grenville Clark to amend the U.N. charter (the main conference center was the Dublin Inn, #39).

#### 21. Source of Information

History of Dublin, pp. 638, 793
Peter Brooks, interview, 9/12/80
Peterborough Transcript, 1/16/02
Henderson, E.F. Jr., Mr. Sheraton
Time Magazine, Oct. 29, 1945

1. Matter Name   1.   "LAKENTEM"   "EDMOOD COTTACE"   22   Mag & Lot No   6 - 7		DUBLIN, NEW HAI	WIF 3F	IIRE: HISTORIC RESOURC	LES INVENTORY	Cheshire County
**Super Normal **Supe	1. Historic Name (s)	•	OD C	OTTAGE"	22. Map & Lot No. 6 - 7	
1. Commany Additions  1. Commany Additions  Old Marlborough Road, Dublin, NH 03444  5. Location  Off Old Marlborough Road, Dublin, NH 03444  6. Commany Additions  Off Old Marlborough Road, Dublin, NH 03444  6. Commany Additions  Off Old Marlborough Road  Commany Additions  Off Old Marlborough Road  Commany Additions  Off Old Marlborough Road  Old Marlborough		Oliginal Owner –			23. Original Range/Lot V - 14 -	- #10
Source's Name	resent Name					
### Actionary Actives  Old Marlborough Road, Dublin, NH 03444  5 Location  Off Old Marlborough Road  O Gen to Public  Ves No X  Institutional  Institut	3. Owner's Name				<del>-</del>	
Steamin Off Old Marlborough Road  6 Come to Public Yes No X Yes No Yes X Yes You Yes X Yes X Yes X Yes Y Yes						
Off Old Marlborough Road  6. Ones to Fuelic  Ves. No. X  Ves. No. X  Dublin Conservation Commission  1. Size Flan with North Arrow  1. Size Flan with Inca wi	4. Owner's Address	Old Marlborough R	oad,	Dublin, NH 03444	l Later Later Later L	
6. Cent to Fubility  7. Visible from read  7. Press to Support the financial state of the finan	5. Location	066 011 W11	1- D		26. Zoning: Rural □ Village □	
Ves. No. X  Provise  S. Local Comits Commission  Dublin Conservation Commission  Dublin Conservation Commission  10. Site Plan with North Alrow    11. Architect	<del></del>		gn R	<del></del>		
Stocal Connection properties on Dublin Conservation Commission   Stocal Stocal Connection properties   Stocal Stocal Stocal Connection properties   Stocal S				w X	1	
Dublin Conservation Commission    Stee Flan with North Arrow		<del></del>		- Invate	1	cture
16. Site Plan with North Airow    11. Architect   12. Builder   13. Date   1873-1874   16. Style   16.			i on			
12. Builder   13. Date   1873-1874   30. Ensembler   18. Strie   18. Strie   18. Strie   18. Strie   18. Strie   18. Strie   19. Original Use   18. Strie   19. Original Use   19. Ori	Dublii Coiis	er vactor commits:	1011	1		
13. Date 1873-1874  14. Style  Victorian-Colonial Rev.  15. Original Use Residence  16. Present Use Residence Remodeling 1967  17. Condition Interior Exterior Excellent  18. Journal Contage Residence Tower added c. 1900-10 Remodeling 1967  18. Date ripiden  19. Owner Questionnaire Completed to the house, built 1874, is in the vernacular farmhouse style characteristic of Dublin at this period (see "Filint Cottage" 1876, Dublin Women's Club, 1877, 147). Most notable feature is the 3-story octagonal turret on the south front, built early 20th century. Former verandah removed and small percyla added to east side. Northwest of the house is 2-car clapboard garage, and to North is a small gabled frame woodshed. There are woods between the road and the house, which is set on open land with a southern view of Whent Monadnock.  19. Hittery  See continuation sheet.  PHOTO Over  Source of Information Ristory of Dublin, pp. 638, 793 Dublin invoices and taxes, 1873-1902 Henderson, E. F., Jr., Mr. Sheraton Henderson, Frances DeB. letter, 11/17/79 Peterborough Transcript, 6/1/6, 9/30/80, 8/26/80, 9/25/84  36. Date 2/12/79 & 2/28/83	10. Site Plan with North A	rrow	11. 4	Architect		`
13. Date 1873-1874 30. Endangered Ves X No 14. Style 18. Style 19.				<del></del>	Primary Summer colony	
13. Date 1873-1874  14. Style Victorian-Colonial Rev. Victorian-Colonial Rev. 15. Original Use Residence Residence 17. Condition Residence 17. Condition Interior Exterior Ext			12. E	Builder	Secondary	
18.73-1874  14. Style Victorian-Colonial Rev.  15. Original Use Residence 16. Fresent Use Residence 17. Condition Interior Residence 18. Description Frame clapboarded house, now painted white, with 6/6 windows predominating, its varied roofilnes indicating additions over the years. The L-plan core of the house, built 1874, is in the vernacular farmhouse style characteristic of Dublin at this period (see "Flint Cottage" 1878, Dublin Women's Club, 1877, #47). Most notable feature is the 3-story octagonal turret on the south front, built early 20th century. Pormer verandah removed and small percala added to east side. Northwest of the house is a 2-car clapboard garage, and to North is a small gabled frame woodshed. There are woods between the road and the house, which is set on open land with a southern view of Month Monadnock.  19. History  See continuation sheet.  PHOTO over  Source of Information History of Dublin, pp. 638, 793 Dublin invoices and taxes, 1873-1902 Renderson, E. F., Jr., Mr. Sheraton Henderson, F. Frances DeB. Letter, 11/7/79 Peterborough Transcript, 6/17/6, 9/30/80, 8/26/20, 9/25/84  35. Desc 2/12/79 & 2/28/83			-		<del></del>	
Victorian-Colonial Rev.  15. Original Use Residence  16. Fresent Use Residence  17. Condition Interior Exterior			13. [	1873-1874		X
15. Original Use  16. Present Use Residence 17. Condition Interior Exterior Excellent 18. Description Prame clapboarded house, now painted white, with 6/6 windows predominating, its varied rooflines indicating additions over the years. The L-plan core of the house, built 1874, is in the vernacular farmhouse style characteristic of Dublin at this period (see "Flint Cottage" 1878, Dublin Women's Club, 1877, #47). Most notable feature is the 3-story octagonal turret on the south front, built early 20th century. Former verandah removed and small percala added to east side. Northwest of the house is a 2-car clapboard garage, and to North is a small gabled frame woodshed. There are woods between the road and the house, which is set on open land with a southern view of Whent Monadnock.  19. Mistory See continuation sheet.  20. Significance See continuation sheet.  20. Significance Frances Deb. 1etter, 11/17/79 Feterborough Transcript, 6/1/76, 9/30/80, 8/26/80, 9/25/84  36. Date 2/12/79 & 2/28/83		, .	1	•	31. Original Site □ Moved □	
Residence  16. Present Use Residence 17. Condition Interior Exterior Excellent  18. Description Prame clapboarded house, now painted white, with 6/6 windows predominating, its varied rooflines indicating additions over the years. The L-plan core of the house, built 1874, is in the vernacular farmhouse style characteristic of Dublin at this period (see "Flint Cottage" 1878, Dublin Women's Club, 1877, #47). Most notable feature is the 3-story octagonal turret on the south front, built early 20th century. Former verandah removed and small perçala added to east side. Northwest of the house is a 2-car clapboard garage, and to North is a small gabled frame woodshed. There are woods between the road and the house, which is set on open land with a southern view of Mhent Monadnock.  19. History  See continuation sheet.  PHOTO over  Source of information Ristory of Dublin, pp. 638, 793 Dublin invoices and taxes, 1873-1902 Henderson, F. F., Jr., Mr. Sheraton Ristory of Toublin and taxes, 1873-1902 Henderson, F. Fr., Jr., Mr. Sheraton Renderson, Frances DeB. Letter, 11/17/79 Peterborough Transcript, 6/176, 9/30/80, 8/26/80, 9/25/84  36. Date 2/12/79 & 2/28/83			<del></del>		<del> </del>	·
16. Description Frame clapboarded house, now painted white, with 6/6 windows predominating, its varied rooflines indicating additions over the years. The L-plan core of the house, built 1874, is in the vernacular farmhouse style characteristic of Dublin at this period (see "Flint Cottage" 1878, Dublin Women's Club, 1877, #47). Most notable feature is the 3-story octagonal turret on the south front, built early 20th century. Former verandah removed and small percala added to east side. Northwest of the house is a 2-car clapboard garage, and to North is a small gabled frame woodshed. There are woods between the road and the house, which is set on open land with a southern view of Whent Monadnock.  19. History  See continuation sheet.  20. Significance  See continuation sheet.  PHOTO over  Source of Information Photosis and taxes, 1873-1902 Henderson, E. F., Jr., Mr., Sheraton Henderson, Frances Deb. letter, 11/17/79 Peterborough Transcript, 6/1/76, 9/30/80, 8/26/80, 9/25/84  36. Date 2/12/79 & 2/28/83			15. 0	•	i ·	1002
Residence  17. Condition Interior Exterior Excellent  18. Description Frame clapboarded house, now painted white, with 6/6 windows predominating, its varied rooflines indicating additions over the years. The L-plan core of the house, built 1874, is in the vernacular farmhouse style characteristic of Dublin at this period (see "Flint Cottage" 1878, Dublin Women's Club, 1877, #47). Most notable feature is the 3-story octagonal turret on the south front, built early 20th century. Former verandah removed and small pergila added to east side. Northwest of the house is a 2-car clapboard garage, and to North is a small gabled frame woodshed. There are woods between the road and the house, which is set on open land with a southern view of Wount Monadnock.  19. History  See continuation sheet.  PHOTO Over  See continuation sheet.  20. Significance  See continuation sheet.  34. Prepared by: WM/WLE/MMCK  Dublin invoices and taxes, 1873-1902 Henderson, E. F., Jr., Mr. Sheraton Henderson, Frances DeB. letter, 11/17/79 Peterborough Transcript, 6/1/76, 9/30/80, 8/26/80, 9/25/84  36. Organization			16. F		7	
18. Description   Interior   Exterior   Exte					1	0 10 .
Exterior Excellent    Solution   Excellent   Solution   Excellent			17. (	<del></del>	1	
Excellent   Excellent			Inter	ior	33. Owner Questionnaire Completed	
varied rooflines indicating additions over the years. The L-plan core of the house, built 1874, is in the vernacular farmhouse style characteristic of Dublin at this period (see "Flint Cottage" 1878, Dublin Women's Club, 1877, #47). Most notable feature is the 3-story octagonal turret on the south front, built early 20th century. Former verandah removed and small percala added to east side. Northwest of the house is a 2-car clapboard garage, and to North is a small gabled frame woodshed. There are woods between the road and the house, which is set on open land with a southern view of Whent Monadnock.  19. History  See continuation sheet.  PHOTO over  See continuation sheet.  20. Significance  See continuation sheet.  PHOTO over  WM/WLB/MMCK  Source of Information Ristory of Dublin, pp. 638, 793  Dublin invoices and taxes, 1873-1902  Henderson, E. F., Jr., Mr. Sheraton Henderson, Frances DeB. letter, 11/17/79  Peterborough Transcript, 6/1/76, 9/30/80, 8/26/80, 9/25/84  36. Date 2/12/79 & 2/28/83		····	Exte	rior Excellent		
See continuation sheet.  20. Significance  See continuation sheet.  Source of Information History of Dublin, pp. 638, 793  Dublin invoices and taxes, 1873-1902 Henderson, E. F., Jr., Mr. Sheraton Henderson, Frances DeB. letter, 11/17/79 Peterborough Transcript, 6/1/76, 9/30/80, 8/26/80, 9/25/84, 36. Date 2/12/79 & 2/28/83	1874, is in the "Flint Cottage octagonal turn and small percand to North:	he vernacular farmhe" 1878, Dublin Womret on the south fracla added to east is a small gabled f	ouse en's ont, side rame	style characteristi Club, 1877, #47). built early 20th ce. Northwest of the woodshed. There ar	c of Dublin at this per Most notable feature is ntury. Former verandal house is a 2-car clapbo e woods between the ros	riod (see s the 3-story h removed pard garage,
20. Significance  See continuation sheet.  Source of Information History of Dublin, pp. 638, 793  Dublin invoices and taxes, 1873-1902  Henderson, E. F., Jr., Mr. Sheraton Henderson, Frances DeB. letter, 11/17/79  Peterborough Transcript, 6/1/76, 9/30/80, 8/26/80, 9/25/84 36. Date 2/12/79 & 2/28/83	19. History					
See continuation sheet.  Source of Information History of Dublin, pp. 638, 793 Dublin invoices and taxes, 1873-1902 Henderson, E. F., Jr., Mr. Sheraton Henderson, Frances DeB. letter, 11/17/79 Peterborough Transcript, 6/1/76, 9/30/80, 8/26/80, 9/25/84, 36. Date 2/12/79 & 2/28/83	See continuat	ion sheet.		,		
See continuation sheet.  Over  Source of Information  History of Dublin, pp. 638, 793  Dublin invoices and taxes, 1873-1902  Henderson, E. F., Jr., Mr. Sheraton  Henderson, Frances DeB. letter, 11/17/79  Peterborough Transcript, 6/1/76, 9/30/80, 8/26/80, 9/25/84, 36. Date 2/12/79 & 2/28/83	20. Significance					
See continuation sheet.  Over  Source of Information  History of Dublin, pp. 638, 793  Dublin invoices and taxes, 1873-1902  Henderson, E. F., Jr., Mr. Sheraton  Henderson, Frances DeB. letter, 11/17/79  Peterborough Transcript, 6/1/76, 9/30/80, 8/26/80, 9/25/84, 36. Date 2/12/79 & 2/28/83	_					РНОТО
Source of Information History of Dublin, pp. 638, 793  Dublin invoices and taxes, 1873-1902  Henderson, E. F., Jr., Mr. Sheraton  Henderson, Frances DeB. letter, 11/17/79  Peterborough Transcript, 6/1/76, 9/30/80, 8/26/80, 9/25/84, 36. Date 2/12/79 & 2/28/83	See continuat	ion sheet.				
History of Dublin, pp. 638, 793  Dublin invoices and taxes, 1873-1902  Henderson, E. F., Jr., Mr. Sheraton  Henderson, Frances DeB. letter, 11/17/79  Peterborough Transcript, 6/1/76, 9/30/80, 8/26/80, 9/25/84, 36. Date 2/12/79 & 2/28/83						0.0.
History of Dublin, pp. 638, 793  Dublin invoices and taxes, 1873-1902  Henderson, E. F., Jr., Mr. Sheraton  Henderson, Frances DeB. letter, 11/17/79  Peterborough Transcript, 6/1/76, 9/30/80, 8/26/80, 9/25/84, 36. Date 2/12/79 & 2/28/83						->
History of Dublin, pp. 638, 793  Dublin invoices and taxes, 1873-1902  Henderson, E. F., Jr., Mr. Sheraton  Henderson, Frances DeB. letter, 11/17/79  Peterborough Transcript, 6/1/76, 9/30/80, 8/26/80, 9/25/84, 36. Date 2/12/79 & 2/28/83						
Dublin invoices and taxes, 1873-1902  Henderson, E. F., Jr., Mr. Sheraton  Henderson, Frances DeB. letter, 11/17/79  Peterborough Transcript, 6/1/76, 9/30/80, 8/26/80, 9/25/84, 36. Date 2/12/79 & 2/28/83	<del></del>					•
Henderson, E. F., Jr., <u>Mr. Sheraton</u> Henderson, Frances DeB. letter, 11/17/79 Peterborough Transcript, 6/1/76, 9/30/80, 8/26/80, 9/25/84, 36. Date 2/12/79 & 2/28/83			02		WM/WIB/MMCK	•
Henderson, Frances DeB. letter, 11/17/79 Peterborough Transcript, 6/1/76, 9/30/80, 8/26/20, 9/25/84,36. Date 2/12/79 & 2/28/83					35. Organization	
Peterborough Transcript, 6/1/76, 9/30/80, 8/26/80, 9/25/84 36. Date 2/12/79 & 2/28/83				<b>7</b> 9		
				80, 8/26/20, 9/25/84	4,36. Date 2/12/79 & 2/28/83	

37 PHOTO L. ShONK 9/19

Roll No.

Picture No.

29

Direction FACING West

I verify that the appearance of this structure has not changed since the photo was taken.

Wassaulau 4183

REAR ELEVATION - FACING GARDEN

VIEW OF REDWOOD

COTTAGE C. 1905-10

COURTESY OF MISS FRANCES HENDERSON

COPY AT DUBLIN PUBLIC LIBRARY

FACING WEST

#### 19. History

"Redwood Cottage" is the oldest surviving house identified with the early development of the summer colony, built in 1873-74, a year later than Mrs. J. S. C. Greene's house (now gone) on the n. side of the lake, and it pre-dates "Flint Cottage" (#131-1878). However, unlike "Flint Cottage" it was not built as a vacation cottage, but for the use of summer excursionists and visitors. (Thus "Flint Cottage" is the oldest house built as a "summer cottage.")

Originally called "Lakeview", it was built by James Josselyn, onetime protege and young estate manager for Livingston Stone of Pittsburgh (one of the earliest pioneers of the summer colony), on the west shore of the lake (Range V, 14, No. 4). "Lakeview" is advertised in June 1876 in the Peterborough Transcript as "Summer Resort - Picnics & Camping." This house has been in no less than 4 locations and has been moved 3 times. In 1880 it was bought by B. W. Taggard of Boston and "moved 12 rods (about 200 ft.) to the south" to make place for his new summer cottage "Westmere" (which, in turn, was later moved and became the "Corner House" at Dublin School, #81).

In 1884 Livingston Stone bought "Lakeview" house and moved it again, this time to the south side of Old Marlborough Road (on present site of "Owlwood" (#122), where it was renamed "Redwood Cottage", and leased to summer tenants. Here it remained until after its purchase in 1896 by historian and Harvard Professor Ernest F. Henderson (1861-1928), who moved it once again in 1902 to make way for the building of "Owlwood".

Prof. Henderson, who used "Redwood Cottage" (named for its color) for his family and summer visitors, built the turnet and added a wing between 1902 and c. 1910. The present owners commissioned Dublin architect Alexander R. James to remodel and winterize it in 1967 as a year-round residence.

#### 20. Significance

In response to question of architectural integrity of this house (6/15/82), we are providing copy of old photo c. 1902-10. While there has been stylistic evolution (comfortable "Georgian" updating, minor modern adaptations), the house retains its basic configuration, roofline, fenestration, turret, et. al. and its basic Post-Civil War vernacular architecture. Recent alterations made by Harvard trained architect Alexander R. James, grandson of Philosopher William James.

"Redwood Cottage" also derives significance from historical associations:

- (1) Oldest surviving building in Dublin identified with the summer resort era, and one of only three houses that remain from the colony's first phase in the 1870's.
- (2) Part of the complex of summer homes owned or built by Professor Ernest F. Henderson, author of <u>A Short History of Germany</u>, <u>Sidelights on English History</u>, et. al., and leader in Dublin's academic community. Identified also with his son and namesake who founded the Sheraton Hotel Corp.
- (3) Having been moved 3 times, this house must hold a record, even in a town noted for preserving its buildings by moving and adaptive re-use. The house, however, has been in its present location for over 80 years.

Normally exempt. Though normally exempt, Redwood Cottage's strong historical associations, 1 sted above, and its retention of basic architectural integrity make it deserving of nomination as a contributing property. In fact, its unusual pattern of moving, if viewed in the context of Dublin's pervasive tradition of moving rather than destroying houses, may be viewed as a positive rather than a negative element in its overall significance.

Photo: DPW 5/82 84872 #7 FACING West

I verify that the appearance of this structure has not changed since the photo was taken.

White the structure of this structure has not changed since the photo was taken.

. . . on the liter "Fline liter

REAR ELEVATION

	·		
1. Historic Name (s) 11RO	AD'S END"		22. Map & Lot No.
26.0	G1		6 - 5
Original Owner Mar	y Shreve Hutchinso	n (Mrs. John Sumner)	23. Original Range/Lot
Present Name			V - 15 - #1
SUM	NER-CARLETON HOUSE	24. U.S.G. S. Quadrant (15'/75')	
Owner's Name			Monadnock
Pet	er Carleton		25, UTM Reference
4. Owner's Address	ion W. Calana T.		1   8   7   3   6   7   4   4   7   5   3   9   3
	ian Mt. School, La	Keville, Conn.	Zone Easting Northing
5. Location Old	Marlborough Road		26. Zoning: Rural Ø Village □
6. Open to Public	7. Visible from road	8. Ownership	27. Prehistoric Site Object
Yes No X	Yes No X	Private	Historic Site Structure
9. Local Contact/Organization	วท	Local	Building X
Dublin Conse	rvation Commiss		28. Significance Evaluation
-		Institutional	
1		11. Architect	29. Theme Architecture
			Silmor Colons
		12. Builder	Secondary Education
			Other
		13. Date	30. Endangered Yes X
		1900	No
		14. Style	31. Original Site ∰ Moved □
		Colonial-Revival	
		15. Original Use	32. Major Alterations & Date
		Summer dwelling	Danahar was a land
		16. Present Use	Porches removed and wing added.
		Summer residence	1
		17. Condition	
		Interior	33. Owner Questionnaire Completed □
		Exterior good	
18. Description			· · · · · · · · · · · · · · · · · · ·

Elongated 2 1/2-story white clapboard New England Colonial Revival house with single & triple 6/6 windows and a central full height bay on the **grain** facade. Roof has wide overhanging eaves and shingled dormers. Original wide porch on front & west sides removed and 1 1/2-story dormered wing added later. On south side are terrace, pool and on lower level an enclosed garden. (The original porch gave the house a classical or Italianate quality and suggests influence of a classical revival architect such as Charles A. Platt.) On the garden side are views to Monadnock. (See continuation sheet.)

#### 19. History

Built in 1900 by Mary Shreve Hutchinson (d. 1915) of Philadelphia who married that year John Osborne Sumner, (1863-c.1940) pioneer architectural historian and Professor of History at M.I.T. Present owner is headmaster of Indian Mountain School, Lakeville, Conn.

20. Significance	\r	
Good example of full-blown Colonial Revival style of summer residence of historian John Osborne Sumner, an houses identified with leading early 20th century fig	d one of a group of summer	PHOTO OVET
Dublin Days Old & New, Henry D. Allison, p. 22	34. Prepared by:  WM/WLB/MMcK/LS	
Who's Who in America, 1920-21 Peterborough Transcript, 5/22/07	35. Organization	
Mark Twain letters in Allison, Dublin Days, p. 128	36. Date 2/11/79	

37. PHOTO BHARRIS 4/83

Roll No. A

Picture No. 15

Direction FACING HORTHWEST

PEAR -GARDEN ELEVATION 30UTH

PHOTO: B. HARRIS 4 83 AN - 4 FACING NORTH

#### 18. Description (continued)

Outbuildings at "Roads End," all of them frame, include: (1) A \$\mathbb{t}-1/2\$ story cottage with a 2-car garage on the lower level, white clapboard walls and small porch on north. It is set on a slope northwest of the main house. Just to the east is a tiny frame pumphouse. (2) Across the driveway from house is a long, 1-story gabled woodshed with stained dark blue board siding; and near it is (3) a new 2-car shed-roof garage to west of house, with a small storage shed set at right angles to it.

The complex is set on wooded, sloping land, and is reached by a long, gently sloping driveway bordered by low articulated stone walls.

DUBLIN, NEW HAMPSHIRE:	HISTORIC RE	FSOURCES IN	JVFNTORY

	DUBLIN, NEW HAI	MPSH	HIRE: HISTORIC RES	OURC	
1. Historic Name (s)	"THE THISTLES"				22. Map & Lot No. 6 - 6
Original Owner	George Luther Foote				23. Original Range/Lot
ent Name	"THE THISTLES"				V - 14 - 6 24. U.S.G. S. Quadrant (15'/75')
3. Owner's Name	C. Robertson Trowbri	idge			Monadnock 25, UTM, Reference
4. Owner's Address	Old Marlborough Rd.,		olin. N.H. 03444		1   8   7   3   7   1   5     4   1   5     Zone Easting Northing
5. Location	Old Marlborough Road				26. Zoning: Rural ¾ Village □
6. Open to Public	7. Visible from road		8. Ownership		27. Prehistoric Site Object
Yes No X	X Yes No	х	Private	x	Historic Site Structure
9. Local Contact/Organ	nization		Local		Building X
Dublin Cor	nservation Commiss	i on	State	Ц	28. Significance Evaluation
			Institutional		Architecture
		11. /	Architect		29. Theme
			Henry Vaughan		Primary Architecture
		12. F	Builder		Secondary Arts-Literary
					Other Summer colony
		13. 0			30. Endangered Yes
			1888-89	_	No X
		14. S	Style Shingle		31. Original Site街 Moved口
		15. (	Original Usa Summer cottage		32. Major Alterations & Date
		1 '	Present Use Year round reside	ence	
_		17. (	Condition		†
		Inter	rior		33. Owner Questionnaire Completed 反
		Exte	3		33. Owner Questionnane Completed &
Description					-}
The main faca which are act roof. Behind unusual 3-sto	ade consists of a porc tually the roof; a 2-s I the house is a 2-sto	ch acrestory, ory, on con-	cross entire front gambrel-roofed g gambrel-roofed sh atributes an eccle	t cove gable hingle esias	riety of dormers and oriel windows. Wered by projecting upper stories e projects in the center of the main led carriage shed, notable for its stical feeling. Small-paned windows continuation sheet.)
19. History	**************************************				
,					
See continuat	ion sheet				
20. Significance					
Although the	house is an English a Style, it is the most	rchi impo	tect's somewhat a	ıwkwa ork c	ard attempt to design in of Henry Vaughan, a major

figure in the Gothic Revival, and known for the chapel and several buildings at St. over Paul's School, Groton School Chapel and first design for National Cathedral. Residence of American composer George L. Foote, and lately of the publisher of Yankee gazine and Old Farmers Almanac. 21. Source of Information 34. Prepared by: See continuation sheet WM/WLB 35. Organization 1/22/79 & 9/25/80 36. Date

DUBLIN, NI	EW HAMPSHI	RE: HISTORIC RESOURCES INVENTORY
37. РНОТО	L, SHONK	_ All 6, 1979
Roll No.	A	_ I verify that the appearance of this structure
Picture No.	34.	- has not changed since the photo was taken.
Direction FCC	IN NORTH	- 491 Revelou 4/83

FRONT VIEW OF HOUSE

PHOTU:

L. SHONK

8/79

ROLL A

# 34

FACING-NORTHEAST

COTTAGE (CARCIAGE SHED)

I verify that the appearance of this structure has not changed since the photo was taken. When the contract 4/83

#### **CONTINUATION SHEET**

126)18. Description (continued)

Across the field to the southeast is another barn-cottage in identical style, 1½ stories, shingled, grambrel-roofed, with 8/12 windows, plus 2-part-gabled dormer and cross-gable above garage door. Above is a cupola with copper top and weathervane.

To the west of the house is a frame 3-stall garage-shed. Closer to the house, next to the carriage shed is a new small 1-car gabled garage with board and batten siding, and behind it is an old woodshed.

Set on hill with a long open slope of lawn and fields facing Monadnock, reached by a long curving driveway. Woods surround the open area.

## 19. History

Built in 1888 by English-born Boston architect Henry Vaughan (1845-1917) as a summer residence for the infant George L. Foote, Jr. (1886-1956), whose guardians were his aunt, Mary Bradford Foote (headmistress of a Cambridge, Mass. girls' school and friend of the architect), and mother, the recently widowed Esther Manton Foote (later Mrs. Basil King). Foote, Harvard and Berlin-trained composer and musician who later studied with Nadia Boulanger in Paris, taught at Berkeley and Harvard and was composer of "In Praise of Winter" and other suites performed by major orchestras. The house was owned by Joseph Masquelier of Boston 1959-1967, and since then owned by former State Senator C. Robertson Trowbridge, publisher of Yankee magazine and the Old Farmer's Almanac, whose family occupies it as a year round residence.

#### 21. Source of Information

History of Dublin, p. 638

Morgan, William, Architecture of Henry Vaughan, MIT Press, 1983 (in prep.)

Morgan, William, "Henry Vaughan: An English Architect in New Hampshire," Historical

New Hampshire, Summer, 1973

Interview, E.R. Foote, 8/12/80

Keene Sentinel, 3/13/78

	DODLIN, NEW HAMIS		Cheshire County
1. Historic Name (s)	HURST''	,	22. Map & Lot No. 12 - 1
Original Owner Anita	Wheelwright		23. Original Range/Lot
rasent Name	HURST" (PRATT SUMME	ER COTTAGE)	V - 14 - 3  24. U.S.G. S. Quadrant (15'/75')
3. Owner's Name			Monadnock
Herbe	rt & Isabel Pratt		25, UTM, Reference
4. Owner's Address  Maura	n Rd., Dublin, N.H.	03444	18 787861 475427
5. Location Maura	n Road		26. Zoning: Rural 🖾 Village 🗁
6. Open to Public	7. Visible from road	8. Ownership	27. Prehistoric Sita Object
Yes No X	Yes X No	Private X	Historic Site Structure
9. Local Contact/Organization		Local	Building X
Dublin Conservation Commission		n State Institutional	28. Significance Evaluation
	11	. Architect	29. Theme
			Primary Architecture
	12	. Bullder	Secondary Summer Colony
			Other
	13	. Date	30. Endangered Yes
		1886	No X
	14	Shingle	31. Original Site □ Moved ⊠
	15	Summer cottage	32. Major Alterations & Date
	16	i. Present Use Summer cottage	
	17	. Condition	1
	1	terior sterior good	33. Owner Questionnaire Comp!cted ⊠
8. Description	1 1	9004	

A 3-story shingle-covered gambrel-roofed cottage with several verandahs, 2nd-floor sleeping porch, varied dormers, and mostly 6/6 windows, all contributing to free plan and picturesque informal quality. The house retains its original surfaces and color scheme. A small open wooden shed is set in the woods west of the house. The house is set on an open level clearing with circular driveway in front of it, and the area is surrounded by tall pines and hardwoods.

#### 19. History

Built in 1886 by Miss Anita Wheelwright of Boston (the first of her two cottages, see also "Weecote", #129). It was acquired in 1897 by Mrs. Emma B. Chapman of St. Louis, who moved the house here the same year to make place for her big house "Homewood," #130. Occupied since by her descendants, including Mr. & Mrs. John Lawrence Mauran (the noted St. Louis architect) who summered here 1898-1913, and owned presently by her great-granddaughter.

20. Significance			
Fine example of a "Shingle Style summer cottage" unusually well preserved and showing the free informal yet romantic quality achieved in such New England cottages of the period. Onetime residence of architect J.L. Mauran (1866-1933), president of American Institute of Architects. Although moved a short distance less than a dozen years after its construction, Pinehurst has occupied its present site for 86 years and is an exemplary Shingle Style summer cottage.			
	34. Prepared by:		
Allison, <u>Dublin Days</u> , pp. 116-17 History of Dublin, p. 638	WM/IP/WLB		
Warren, Mrs. Isabel Mauran, interview, 8/24/79 35. Organization			
	36. Date 2/10/79		

37. PHOTO LUCY SHONK - AUG, 1979

G
Roll No.

Picture No. 15, 15, 17
Direction Form NORTHWEST

I verify that the appearance of this structures has not changed since the photos was taken.

WeBaulian 4/83

FRONT ELEVATION

PHOTO DPW 12/80 09046-14A FACING SOUTH

2. Map A Lot No Original Connect Number 1  Original Connect Number 700M BOAT LANDING & CONSERVATION LAND  3. Connect Number 700M BOAT LANDING & CONSERVATION LAND  3. Connect Number 700M BOAT LANDING & CONSERVATION LAND  3. Connect Number 700M BOAT LANDING & CONSERVATION LAND  3. Connect Number 700M BOAT LANDING & CONSERVATION LAND  3. Connect Number 700M BOAT LANDING & CONSERVATION LAND  3. Connect Number 700M BOAT LANDING & CONSERVATION LAND  3. Connect Number 700M BOAT LANDING & CONSERVATION LAND  3. Connect Number 700M BOAT LANDING & CONSERVATION LAND  3. Connect Number 700M BOAT LANDING & CONSERVATION LAND  3. Connect Number 700M BOAT LANDING & CONSERVATION LANDING & CONSERVAT					Chestine County	
Original Conservation TOWN DOAT LANDING & CONSERVATION LAND  2. Owners Market TOWN of Dublin  2. Owners Market P. O. Rox 277, Dublin, NI 03444  2. Lossafon Lake Road West (east side) Conn to Public Ver X No Var X No Private Local West (east side) Dublin Conservation Commission Dublin Conservation Commission 10. Size Fam with North Arrow  11. Architect 12. Devices 13. Deta 14. Style 15. Freedom with North Arrow  16. Style 16. Freedom Use 17. Condenson Institute 18. Devertishing  19. Owner Opension 19. Size Fam with North Arrow  10. Size Fam with North Arrow  10. Size Fam with North Arrow  11. Architect 12. Devices 13. Deta 14. Style 15. Freedom Use 16. Freedom Use 17. Condenson Institute 18. Devertishin  Two parcols of land on the west side of the Lake, belonging to the Wown of Dublin, consisting of a fraction of 1 acre in all. They comprise the town boat landing, a sloped apphalt surface from the road into the lake, with trees on either side, and the Conservation Land, comprising part of the neck of land to its south. The latter is partially wooded and boarders the lake and the road.  19. History  The boat landing was given to the town by Grenville Clark (#117 et. al) and the Conservation commission, 1979.  20. Significance  Small wooded lakeshore Conservation area and town boat landing that are part of visual character of the district and except for small landing, its remains Over  10. Size Surface  11. Size Fam with North Arrow  12. Development of the Dublin Conservation consisting of a fraction of lace of the Conservation area and town boat landing that are part of Photo Visual character of the district and except for small landing, its remains Over  15. Source of Information  26. Deta  27. Proposed by:  28. Proposed by:  29. Detail Surface Visualization  29. Department of Surface Visualization  29. Department of Surface  29. Department of Surface  29. Department of Surface	1. Historic Name (s)				22. Map & Lot No. 12 - 9, 9A (.06 acres	
TOWN EDONT LANDING & CONSERVATION LAND    Converts bear   Compared Address   Conservation   Cons						
Consert News   Command Dublin   Consert Address   Consert						
Town of Dublin  2. Unrer's acree   P. O. Box 277, Dublin, NH 03444  2. Location  Lake Road West (east side)  Dublin Conservation Commission  Stee   Supering Fordin Velope   Protect   Pro	· <del></del>	CONSERVATION	LAND	<del></del>	<b>⊣</b>	
Source   Section   Secti	- · · · · · · - · · - · · · · · · · · ·					
E. Leasing  Lake Road West (east side)  Coen to Public 7. Visible from road  Ves X No 7	· · · · · · · · · · · · · · · · · · ·		<del></del>		-	
Lake Road West (cast side)    1 Vest Van	P. O. Box 277, Dublin	, NH 03444			\	
Commission   Town   Commission   Commissio	5. Location				26. Zoning: Rural □ Village □	
Vest   No						
Dublin Conservation Commission    Dublin Conservation Commission   Dublin Conservation Commission   Dublin Conservation Commission   Dublin Conservation Commission   Dublin Conservation Commission   Dublin Conservation		1	ership			
Dublin Conservation Commission    Stree				X		
It Architect   20. Therms   2	<del>-</del>	\				
12. Builder  12. Builder  13. Date  14. Style  15. Original Use  15. Original Use  16. Present Use  17. Condition Interior Exterior  18. Description  Two parcels of land on the west side of the Lake, belonging to the Town of Dublin, consisting of a fraction of 1 acre in all. They comprise the town boat landing, a sloped asphalt surfact from the road into the lake, with trees on either side, and the Conservation Land, comprising part of the neck of land to its south. The latter is partially wooded and boarders the lake and the road.  18. History  The boat Landing was given to the town by Grenville Clark (#117 et. al.) and the Conservation area by his daughter Mrs. Louisa Clark Spencer as a gift to the Dublin Conservation Commission, 1979.  20. Significance  Small wooded lakeshore Conservation area and town boat landing that are part of visual character of the district and except for small landing, its remains over unaltered since district's period of significance.  14. Prepared by:  WLB/NC  35. Organization  WLB/NC  36. Oute			onal			
12. Builder    13. Date   Secondary   Other     13. Date   30. Endangered   Yes   No     14. Style   31. Original Sile   Moved     15. Original Use   32. Major Attentions & Date     16. Present Use   17. Condition     Interior   23. Owner Questionnaire Completed     27. Major Attentions & Date     28. Description     Two parcels of land on the west side of the Lake, belonging to the Town of Dublin, consisting of a fraction of 1 acre in all. They comprise the town boat landing, a sloped asphalt surface from the road into the lake, with trees on either side, and the Conservation Land, comprising part of the neck of land to its south. The latter is partially wooded and boarders the lake and the road.    19. History     The boat landing was given to the town by Grenville Clark (#117 et. al) and the Conservation area by his daughter Mrs. Louisa Clark Spencer as a gift to the Dublin Conservation Commission, 1979.    20. Significance	10. Site Plan with North Arrow	11. Architect				
13. Date  14. Style  15. Original Use  15. Original Use  16. Present Use  17. Condition Interior Exterior  18. Description  Two parcels of land on the west side of the Lake, belonging to the Town of Dublin, consisting of a fraction of 1 acre in all. They comprise the town boat landing, a sloped asphalt surfact from the road into the lake, with trees on either side, and the Conservation Land, comprising part of the neck of land to its south. The latter is partially wooded and boarders the lake and the road.  19. History  The boat landing was given to the town by Grenville Clark (#117 et. al) and the Conservation commission, 1979.  20. Sugnificance  Small wooded lakeshore Conservation area and town boat landing that are part of visual character of the district and except for small landing, its remains over unaltered since district's period of significance.  34. Prepared by:  WIB/NC  35. Organization  36. Date		<u> </u>			<b>⊣</b>	
13. Date  14. Style  15. Original Use  16. Present Use  17. Condition Interior Exterior  18. Description  Two parcels of land on the west side of the Lake, belonging to the Town of Dublin, consisting of a fraction of 1 acre in all. They comprise the town boat landing, a sloped asphalt surface from the road into the lake, with trees on either side, and the Conservation Land, comprising part of the neck of land to its south. The latter is partially wooded and boarders the lake and the road.  19. History  The boat landing was given to the town by Grenville Clark (#117 et. al) and the Conservation area by his daughter Mrs. Louisa Clark Spencer as a gift to the Dublin Conservation Commission, 1979.  20. Significance  Small wooded lakeshore Conservation area and town boat landing that are part of visual character of the district and except for small landing, its remains over unaltered since district's period of significance.  PHOTO over unaltered by:    Source of Information   Sa. Prepared by:   WLB/NC   Sc. Organization   Sc. Date   Sc. Date   Sa. Date   S		12. Builder				
14. Style  15. Original Use  16. Description  Two parcels of land on the west side of the Lake, belonging to the Town of Dublin, consisting of a fraction of 1 acre in all. They comprise the town boat landing, a sloped asphalt surface from the road into the lake, with trees on either side, and the Conservation Land, comprising part of the neck of land to its south. The latter is partially wooded and bogrees the lake and the road.  19. History  The boat landing was given to the town by Grenville Clark (#117 et. al) and the Conservation area by his daughter Mrs. Louisa Clark Spencer as a gift to the Dublin Conservation Commission, 1979.  20. Significance  Small wooded lakeshore Conservation area and town boat landing that are part of visual character of the district and except for small landing, its remains over unaltered since district's period of significance.  PHOTO over  I. Source of Information  Dublin Town Reports (tax lists)  WIB/NC  36. Organization  36. Date		13 Date				
14. Style  15. Original Use  16. Present Use  16. Present Use  17. Condition Interior Exterior  18. Description  Two parcels of land on the west side of the Lake, belonging to the Town of Dublin, consisting of a fraction of 1 acre in all. They comprise the town boat landing, a sloped asphalt surface from the road into the lake, with trees on either side, and the Conservation Land, comprising part of the neck of land to its south. The latter is partially wooded and boarders the lake and the road.  18. History  The boat landing was given to the town by Grenville Clark (#117 et. al) and the Conservation area by his daughter Mrs. Louisa Clark Spencer as a gift to the Dublin Conservation Commission, 1979.  20. Significance  Small wooded lakeshore Conservation area and town boat landing that are part of visual character of the district and except for small landing, its remains over unaltered since district's period of significance.  14. Source of Information  Dublin Town Reports (tax lists)  34. Prepared by: WLB/NC 35. Organization 35. Date		is. Date			_	
16. Present Use  17. Condition Interior Extentor  18. Description  Two parcels of land on the west side of the Lake, belonging to the Town of Dublin, consisting of a fraction of 1 acre in all. They comprise the town boat landing, a sloped asphalt surface from the road into the lake, with trees on either side, and the Conservation Land, comprising part of the neck of land to its south. The latter is partially wooded and boarders the lake and the road.  19. History  The boat landing was given to the town by Grenville Clark (#117 et. al) and the Conservation area by his daughter Mrs. Louisa Clark Spencer as a gift to the Dublin Conservation Commission, 1979.  20. Significance  Small wooded lakeshore Conservation area and town boat landing that are part of visual character of the district and except for small landing, its remains unaltered since district's period of significance.  Dublin Town Reports (tax lists)  WLB/NC  35. Organization  36. Date		14. Style				
16. Present Use  17. Condition Interior Exterior  18. Description  Two parcels of land on the west side of the Lake, belonging to the Town of Dublin, consisting of a fraction of 1 acre in all. They comprise the town boat landing, a sloped asphalt surface from the road into the lake, with trees on either side, and the Conservation Land, comprising part of the neck of land to its south. The latter is partially wooded and boarders the lake and the road.  18. History  The boat landing was given to the town by Grenville Clark (#117 et. al) and the Conservation area by his daughter Mrs. Louisa Clark Spencer as a gift to the Dublin Conservation Commission, 1979.  20. Significance  Small wooded lakeshore Conservation area and town boat landing that are part of visual character of the district and except for small landing, its remains unaltered since district's period of significance.  1. Source of Information  Dublin Town Reports (tax lists)  WLB/NC  35. Organization  36. Date						
17. Condition Interior Exterior  18. Description  Two parcels of land on the west side of the Lake, belonging to the Town of Dublin, consisting of a fraction of 1 acre in all. They comprise the town boat landing, a sloped asphalt surface from the road into the lake, with trees on either side, and the Conservation Land, comprising part of the neck of land to its south. The latter is partially wooded and boarders the lake and the road.  19. History  The boat landing was given to the town by Grenville Clark (#117 et. al) and the Conservation area by his daughter Mrs. Louisa Clark Spencer as a gift to the Dublin Conservation Commission, 1979.  20. Significance  Small wooded lakeshore Conservation area and town boat landing that are part of visual character of the district and except for small landing, its remains unaltered since district's period of significance.  24. Prepared by:  WLB/NC  35. Organization  36. Date		15. Original U	se		32. Major Alterations & Date	
17. Condition Interior Exterior  18. Description  Two parcels of land on the west side of the Lake, belonging to the Town of Dublin, consisting of a fraction of 1 acre in all. They comprise the town boat landing, a sloped asphalt surface from the road into the lake, with trees on either side, and the Conservation Land, comprising part of the neck of land to its south. The latter is partially wooded and boarders the lake and the road.  19. History  The boat landing was given to the town by Grenville Clark (#117 et. al) and the Conservation area by his daughter Mrs. Louisa Clark Spencer as a gift to the Dublin Conservation Commission, 1979.  20. Significance  Small wooded lakeshore Conservation area and town boat landing that are part of visual character of the district and except for small landing, its remains unaltered since district's period of significance.  24. Prepared by:  WLB/NC  35. Organization  36. Date					4	
18. Description  Two parcels of land on the west side of the Lake, belonging to the Town of Dublin, consisting of a fraction of 1 acre in all. They comprise the town boat landing, a sloped asphalt surface from the road into the lake, with trees on either side, and the Conservation Land, comprising part of the neck of land to its south. The latter is partially wooded and boarders the lake and the road.  19. History  The boat landing was given to the town by Grenville Clark (#117 et. al) and the Conservation area by his daughter Mrs. Louisa Clark Spencer as a gift to the Dublin Conservation Commission, 1979.  20. Significance  Small wooded lakeshore Conservation area and town boat landing that are part of visual character of the district and except for small landing, its remains unaltered since district's period of significance.  34. Prepared by:  WLB/NC  35. Organization  36. Date		16. Present Us	ie			
18. Description  Two parcels of land on the west side of the Lake, belonging to the Town of Dublin, consisting of a fraction of 1 acre in all. They comprise the town boat landing, a sloped asphalt surface from the road into the lake, with trees on either side, and the Conservation Land, comprising part of the neck of land to its south. The latter is partially wooded and boarders the lake and the road.  19. History  The boat landing was given to the town by Grenville Clark (#117 et. al) and the Conservation area by his daughter Mrs. Louisa Clark Spencer as a gift to the Dublin Conservation Commission, 1979.  20. Significance  Small wooded lakeshore Conservation area and town boat landing that are part of visual character of the district and except for small landing, its remains unaltered since district's period of significance.  34. Prepared by:  WLB/NC  35. Organization  36. Date		17. Condition				
Two parcels of land on the west side of the Lake, belonging to the Town of Dublin, consisting of a fraction of 1 acre in all. They comprise the town boat landing, a sloped asphalt surface from the road into the lake, with trees on either side, and the Conservation Land, comprising part of the neck of land to its south. The latter is partially wooded and boarders the lake and the road.  19. History  The boat landing was given to the town by Grenville Clark (#117 et. al) and the Conservation area by his daughter Mrs. Louisa Clark Spencer as a gift to the Dublin Conservation Commission, 1979.  20. Significance  Small wooded lakeshore Conservation area and town boat landing that are part of visual character of the district and except for small landing, its remains unaltered since district's period of significance.  1. Source of Information  Dublin Town Reports (tax lists)  WLB/NC  35. Organization  36. Date		<b>\</b>			23. Owner Ouestiannaire Completed D	
Two parcels of land on the west side of the Lake, belonging to the Town of Dublin, consisting of a fraction of 1 acre in all. They comprise the town boat landing, a sloped asphalt surface from the road into the lake, with trees on either side, and the Conservation Land, comprising part of the neck of land to its south. The latter is partially wooded and boarders the lake and the road.  19. History  The boat landing was given to the town by Grenville Clark (#117 et. al) and the Conservation area by his daughter Mrs. Louisa Clark Spencer as a gift to the Dublin Conservation Commission, 1979.  20. Significance  Small wooded lakeshore Conservation area and town boat landing that are part of visual character of the district and except for small landing, its remains over unaltered since district's period of significance.  34. Prepared by:  WLB/NC  35. Organization  36. Date			33. Owner Questionnaire Completed []			
The boat landing was given to the town by Grenville Clark (#117 et. al) and the Conservation area by his daughter Mrs. Louisa Clark Spencer as a gift to the Dublin Conservation Commission, 1979.  20. Significance  Small wooded lakeshore Conservation area and town boat landing that are part of visual character of the district and except for small landing, its remains unaltered since district's period of significance.  1. Source of Information  Dublin Town Reports (tax lists)  WLB/NC  36. Organization  36. Date	from the road into the lake, with part of the neck of land to its	th trees on	either sid	.e, a:	nd the Conservation Land, comprising	
The boat landing was given to the town by Grenville Clark (#117 et. al) and the Conservation area by his daughter Mrs. Louisa Clark Spencer as a gift to the Dublin Conservation Commission, 1979.  20. Significance  Small wooded lakeshore Conservation area and town boat landing that are part of visual character of the district and except for small landing, its remains unaltered since district's period of significance.  1. Source of Information  Dublin Town Reports (tax lists)  WLB/NC  36. Organization  36. Date	-					
area by his daughter Mrs. Louisa Clark Spencer as a gift to the Dublin Conservation Commission, 1979.  20. Significance  Small wooded lakeshore Conservation area and town boat landing that are part of visual character of the district and except for small landing, its remains unaltered since district's period of significance.  1. Source of Information  Dublin Town Reports (tax lists)  34. Prepared by:  WLB/NC  35. Organization  36. Date	19. History					
Small wooded lakeshore Conservation area and town boat landing that are part of visual character of the district and except for small landing, its remains unaltered since district's period of significance.  1. Source of Information  Dublin Town Reports (tax lists)  WLB/NC  36. Date	area by his daughter Mrs. Louis					
Small wooded lakeshore Conservation area and town boat landing that are part of visual character of the district and except for small landing, its remains unaltered since district's period of significance.  1. Source of Information  Dublin Town Reports (tax lists)  WLB/NC  36. Date						
Small wooded lakeshore Conservation area and town boat landing that are part of visual character of the district and except for small landing, its remains unaltered since district's period of significance.  1. Source of Information  Dublin Town Reports (tax lists)  WLB/NC  36. Date						
Small wooded lakeshore Conservation area and town boat landing that are part of visual character of the district and except for small landing, its remains unaltered since district's period of significance.  1. Source of Information  Dublin Town Reports (tax lists)  WLB/NC  36. Date						
visual character of the district and except for small landing, its remains unaltered since district's period of significance.  1. Source of Information  Dublin Town Reports (tax lists)  WLB/NC  36. Date	20. Significance					
1. Source of Information  Dublin Town Reports (tax lists)  WLB/NC  36. Date	visual character of the district	and except	for small		ding, ita remains	
Dublin Town Reports (tax lists)  WLB/NC  35. Organization  36. Date	unaltered since district's peri	od of signif	icance.		>	
Dublin Town Reports (tax lists)  WLB/NC  35. Organization  36. Date	1. Source of Information				34. Prepared by:	
35. Organization  36. Date				:		
36. Date	Dublin Town Reports (tax lists)			WLB/NC		
			35. Organization			
					36. Date 2/23/83	

	•	
Roll No.		
Picture No.		_
Direction		

						Chesnire County
1. Historic Name (s)	HOMEWOOD FARMHOUSE & BARN			N	22. Map & Lo	ot No. 12 - 3A
Original Owner	Emma	B. Chapman			23. Original F	Range/Lot
Present Name	עט ע עער	Г FARMHOUSE			<u> </u>	V - 14 - 5
	PRAI	I FARMINOUSE			24. U.S.G. S	. Quadrant (15'/75')
3. Owner's Name	Horbo	ert & Isabel Pra	++			dnock
	HETDE	ert a rawer fra			25, UTM Re	ference
4. Owner's Address	Maura	an Rd., Dublin,	N.H.	03444	18 Zone	7   3   7   3   9   4   7   5   4   3   8
5. Location	Maura	an Road			26. Zoning:	Rural 💆 Village 🗆
6. Open to Public		7. Visible from road		8. Ownership	27. Prehistor	ic Site Object
Yes No X		Yes X No		Private	Historic	Site Structure
9. Local Contact/Organi	ization			Local	Building	х
Dublin Conservation Commission State		State	28. Significar	nce Evaluation		
		·	11. A	rchitect	29. Theme	
				John L. Mauran	Primary	Architecture
			12. B	uilder	Secondary	Agriculture
				Towne (?)	Other	Summer colony
			13. E	ate	30. Endange	red. Yes
				1899		No X
			14. S	tyle Vernacular	31. Original	Site ଔ Moved □
				<u>Georgian Revival)</u>	1	<u> </u>
	15. Original Use		32. Major Alt	erations & Date		
·		Farmhouse-Barn 16. Present Use				
				Residence		
			17. C	ondition		· · · · · · · · · · · · · · · · · · ·
	Interior		33. Owner Qu	uestionnaire Completed 전		
_		_	Exte	ior good		
IR Description		. ~				

Description

Square, hipped-roof, red painted clapboard house with multiple 6/6 windows and its roofline dominated by large hipped shed-type dormers. The adjoining barn-stable is in a complimentary style with cupola and hipped central hay door above main barn doors, although it has a plain gable roof. Both are 1-1/2 stories. Near the barn-stable is a low 1-story shed with rough board horizontal siding. The complex is set on open level grassed area with large vegetable gardens to the east.

#### 19. History

Built 1899 as farmhouse & stable for "Homewood", the Emma B. Chapman estate & designed by Mrs. Chapman's son-in-law St. Louis architect John Lawrence Mauran (later president of the American Institute of Architects.) House has remained in same family since it was built, and was occupied for many years by estate's farm manager. Interior renovated 1977 by present owners (granddaughter of J.L. Mauran).

A further example of the work of Architect J.L. Mauran (1866-1933) in Dublin, this late-Victorian period (but early Georgian Revival in style), farm cottage & barn is part of a larger estate both physically and architecturally and is associated with early 1900's "gentleman's farms" of Dublin summer colony.			
21. Source of Information  History of Dublin, 638  Old photographs (Isabel Pratt)	34. Prepared by:  WM/IP/WLB		

Interview, Mrs. Van V. Warren (J.L. Mauran's daughter) 35. Organization 8/24/79

2/10/79 36. Date

LUCY SHOWE - OCT 1979 Roll No. Picture No. nor D

Direction

I verify that the appearance of this structure has not changed since the photo was taken////

FRONT VIEW

Cheshire County

1. Historic Name (s) "WEECOTE"/BANGS COTTAG	22. Map & Lot No.		
Original Owner Anita Wheelwright	12 - 2  23. Original Range/Lot		
resent Name	V - 14 - 2		
		24. U.S.G. S. Quadrant (15'/75')	
S. Owner's Name		Monadnock N4245-W7200/15	
Herbert & Isabel Pratt  4. Owner's Address		25, UTM Reference	
Mauran Rd., Dublin, N.	н. 03444	1 8 7 3 7 2 6 4 7 5 4 3 5 Northing	
5. Location		26. Zoning: Rural ⊠ Village □	
Mauran Road			
6. Open to Public 7. Visible from road	8. Ownership	27. Prehistoric Site Object	
Yes No X Yes No X  9. Local Contact/Organization	Private	Historic Site Structure	
	Local State	Building X  28. Significance Evaluation	
Dublin Conservation Commissi	Institutional	26. Significance Evaluation	
	11. Architect	29. Theme	
		Primary Architecture	
	12. Builder	Secondary Summer colony	
		Other	
	.1887/c.1899	30. Endangered Yes  No X	
	14. Style	31. Original Site ⊠ Moved □	
	Colonial Revival Shing		
	15. Original Use	32. Major Alterations & Date	
	Summer cottage		
	16. Present Use  Residence		
	17. Condition	<del>- </del>	
	Interior	33. Owner Questlonnaire Completed-	
	out a second many completed XX		
Two-story house (with 2nd story plong, strung-out plan, plus the scentury New England houses, like and view of Monadnock to the sout (almost giving effect of large do enclosed. 6/6 windows and shallo 3-stall garage facing the house.  19. History The main part (west block) was but Miss Anita Wheelwright of Boston	t floor projects former porch, now th side of driveway is a low frame  of two summer cottages erected by end Miss Lucy Bangs. (see also n of St. Louis Who added the long windows)-these 1899 renovations then a member of the Boston firm s Mary Lionberger of St. Louis, rs. J.L. Mauran c.1933 following		
20. Significance grand-daughter.			
Shingle Style "summer cottage", g detailing and massing. Updated d profession in U.S.			
Source of Information		34. Prepared by:	
History of Dublin, p. 638			
Peterborough Transcript, 4/12/04,	WM/IP/WLB 35. Organization		
	Old photographs (Isabel Pratt)		
Warren, Mrs. Isabel Mauran, inter	36. Date 2/10/79		

37. PHOTO L. SHONK 8/79

ROIL NO. \_\_\_\_\_G

Picture No. 12.

Direction Picture SOUTHEAST - FRONT

I verify that the appearance of this structure has not changed since the photoswas taken.

W.L., Bankau 4/83

FRONT FROM DRIVEWBY CIRCLE

FROMT FROM DIZIVEWAY APPROACH

PHOTO:
L. SHONK
8/79
ROLL G
# 13
FACING SOUTHWEST

	DOBEIN, NEW TIAL	MI STIME. THIS TORIC RESC	Cheshire County
1. Historic Name (s)	HOMEWOOD		22. Map & Lot No. 6 - 11
Original Owner Mrs. J. G. Chapman			23. Original Range/Lot
Present Name			V - 14 - 1
3. Owner's Name	MOUNTAINVIEW	24. U.S.G. S. Quadrant (15'/75')  Monadnock	
	Mr. and Mrs. John	Reiss	25, UTM, Reference
4. Owner's Address	Lake Road, Dublin		1   8   7   3   7   2   5   4   7   5   4   5   2
5. Location			26. Zoning: Rural 1 Village □
6. Open to Public	Lake Road, west 7. Visible from road	In a section	
Yes No Z	Yes X No	8. Ownership	Z7. Prehistoric Site Object  Historic Site Structure
9. Local Contact/Organiz		Local	Building X
Dublin Cons	servation Commiss	ion State Institutional	28. Significance Evaluation
10. Site Plan with North A	Arraw	11. Architect	29. Theme
		John Lawrence Maur	Cultural
		H. A. Patterson	Other Summer Colony
		13. Date	30. Endangered Yes
		1900-01	, No X
		14. Style Shingle/Tudor	31. Original Site ₹ Moved □
		15. Original Use	32. Major Alterations & Date
		Summer cottage	c. 1936 - 2nd floor added to kitche
		Year round resider	wing nce   1975 - Dormers removed, skylight
		17. Condition	added; winterized; new
		interior	33. Owner Questionnaire Completed Window
		Exterior fair	os. osmos documento completed p
with Tudor mot octagonal turn replaced by as	eifs (porch, porte c et staircase). Dor sphalt shingles amon	ochere, Gothic barge mers replaced by sky: g recent (1975) modi: hingles) and replaced	ck house that combines Shingle Style boards, half-timbered brick wing and lights and wood-shingle roofing fications, and in 1979 present owners d servants' wing at back with shingled see continuation sheet.)
		(FOI TOTMAT GATGEM,	see Continuation Sheet./
19. History			
See continuati	on sheet.		
20. Significance			
See continuati	on shoot		
see continuati	.on sheet.		РНОТО
			over
			->
	<del></del>		
21. Source of Information			34. Prepared by:
See continuation sheet.			WLB/WM/IP/LS/MM
			35. Organization
			36. Date 2/10/79 & 2/5/83

37. PHOTO B. HARRIS

Roll No.

Picture No. 16 Direction FACING Northwest

GARDEN FACADE - FACING LAKE

#### **CONTINUATION SHEET**

#### 19. History

The summer dwelling of architect John Lawrence Mauran (1866-1933) built originally (1901) for his mother-in-law, Mrs. J.G. Chapman of St. Louis, with whom Maurans lived several summers until her death in 1915. "Homewood", one of several Dublin buildings designed by Mauran, was erected the year after he left the firm of Shepley, Rutan & Coolidge (for whom he worked 1890-1900) and established his own practise in St. Louis. Over the years the house & gardens have been the locale of historical pageants, and other meetings and events of the summer colony. House has had major interior alterations since 1975, mostly by former owners Prof. and Mrs. Ross MacFarland. This house was constructed on the site of the earlier (1885) Anita Wheelwright summer cottage, which was moved to make place for it (see "Pinehurst," #127).

#### 20. Significance

Large, handsome "summer cottage", almost of Newport proportions, and a major work of J.L. Mauran, prominent St. Louis architect & president of the American Institute of Architects. Unusual combination of Tudor and Shingle Style, and interesting as it illustrates Mauran's early work, for his later Dublin works are more restrained, even a bit academic. An important focal point of the summer colony and associated with its cultural life and many of its prominent figures for over three-quarters of a century. Notable also for its well-preserved formal gardens and landscaping.

## 21. Source of Information

History of Dublin, p. 638
Allison, Dublin Days, pp. 95-7, 150
Architects Plans (owner)
Withy, Biog. Dict. of Am Arch. p. 325
Peterborough Transcript, 11/1/01, 3/12/58
Boston Herald, 9/23/33

#### 18. Description (landscaping)

Homewood's open setting with sweeping lawns and views to the lake and mountain, are heightened by terrace on the south side and the intimacy of small gardens to the west. The garden was probably designed by J. L. Mauran, and its architectural features have been scrupulously maintained and dominate the gardens. The rectangular perennial garden, on the west side of the house, is brick walled on three sides, with a central grass oval accented by a sundial and gravel paths, and formal Barberry hedged beds in the four corners. A summer house is in the center of the west wall, and on the curved north wall is a Lion's Head fountain with a basin. An opening on the south leads to a secret green garden room, brick paved, enclosed by Euonymus, Yew and Hemlock, with southwestern viewenhanced by specimen trees—out to distant mountains, while Monadnock looms closer.

Cheshire County

, , , , , , , , , , , , , , , , , , ,		Chestine County
1. Historic Name (s) "HOMEWOOD" BOATHO	JSE	22. Map & Lot No. 12-8 (.1 acre)
Original Owner		23. Original Range/Lot
Present Name		
REISS BOATHOUSE		24. U.S.G. S. Quadrant (15'/75')
3. Owner's Name		Monadnock
Same as #130		25, UTM, Reference
4. Owner's Address Same as #130		1 8 7 4 7 4 7 Northing
5. Location		26. Zoning: Rural 🗆 Village 🗆
Across Lake Rd. from main prope	erty.	Johnny, Hold D. Village D.
6. Open to Public 7. Visible from road	8. Ownership	27. Prehistoric Site Object
Yes No Yes No	Private	Historic Site Structure
9. Local Contact/Organization	Local	Building
Dublin Conservation Commis	sion State	28. Significance Evaluation
10. Site Plan with North Arrow	11. Architect	29. Theme
To Site Hair With Horal Allow	J. L. Mauran	Primary
	12. Builder	Secondary
	(z. bunger	Other
	13. Date	30. Endangered Yes
	13. Date	
		No
	14. Style	31. Original Site  Moved
	15. Original Use	32. Major Alterations & Date
·	16. Present Use	
	17. Condition	
	Interior	00 00000
	. 33. Owner Questionnaire Completed □	
round arched opening in gable end shaped louvre in gable.	d, and on opposite en	over porch on lake side with high d round arched door with diamond narrow strip of partially wooded land,
19. History		
,	pably built contempor	aneous with main house (c. 1900) or
20 Significance		
One of the larger and more artic	culated boathouses on	the lake shore with stylistic
references to Tudor and Romanesqu		
estate.		over
1. Source of Information		34. Prepared by:
Same as #130.	WLB .	
		35. Organization
		36. Date
		3/12/83

DUBLIN, NEW HAMPSHIRE: HISTORIC RESOURCES INVENTORY
37. PHOTO W. BAUHAN 4/83

Roll No.

Picture No. 17

Direction

FACING NORTH

HOMEWOOD BOATHOUSE

Cheshire	
Cheshire	2 County

Historic Name (s)		22. Map & Lot No.	
Original Owner		12-4, 5, 6, 7 (.1 to .11 acres)	
Original Owner Present Name		23. Original Range/Lot	
"Crow Hill" (and be	"Crow Hill" (and bathhouse)		
Owner's Name	on Chada Tr	Monadnock	
Mr. & Mrs. F. S. V	on Stade, Jr.	25, UTM Reference	
4. Owner's Address P.O. Box 268		1 8 7   4 7   4 7   1   1   2   2   2   2   2   2   2   2	
5. Location Lake Road, West (:	East & West side)	26. Zoning: Rural	
6. Open to Public 7. Visible from road	8. Ownership	27. Prehistoric Site Object	
Yes No X Yes X No	Private	Historic Site Structure	
9. Local Contact/Organization	Local	Building X	
Dublin Conservation Commis	sion State Institutional	28. Significance Evaluation	
10. Site Plan with North Arrow	11. Architect	29. Theme	
	A. R. James	Primary	
	12. Builder	Secondary	
	13. Date	30. Endangered Yes	
	1966	No X	
	14. Style	31. Original SiteX□ Moved □	
	Contemporary		
	15. Original Use Residence	32. Major Alterations & Date	
	16. Present Use	+	
	Residence	·	
_	17. Condition		
	Interior	33. Owner Questionnaire Completed	
18. Description Substantial modern hous	Exterior Good	Alexander R. James in 1966, and an	
(as compared to such earlier exam figuration with pitched gabled romaterial suggest a contemporary e inforced by two large exterior br story east wing. Windows are sin sliding glass doors leading onto West of the house are a gable-roof 19 History Dublin architect A. R. James desi of Harvard College, and his wife	ples as #116-A and 109-B) ofs and use of redwood so vocation of an English color ick chimneys and the gable-pane casement and fix an open balcony above a vertex of the fed 2-car garage & a woods (1) gned the house in 1966 for Susan Russell Pell, grand #107-D). Property was in the fed 2-car garage & a woods (1) gned the house in 1966 for Susan Russell Pell, grand #107-D). Property was in the fed 2-car garage & a woods (1) gned the house in 1966 for Susan Russell Pell, grand #107-D).	urfaces and cedar shake roofing country house. The feeling is rele-on-hip roof treatment of the 1-1/2 ked, and in the southeast corner are wooden deck.  Shed, both single story & board sided.  See 1306C over)  or F. Skiddy von Stade, retired Dean daughter of Dr. Burton Russell, an formerly part of Leighton-Brewster	
A Sauma of Information			
Dublin Town Reports (tax lists)		WLB/DR/WM .	
		35. Organization	

36. Date

1/10/83

37. PHOTO P.L BAUHAN 1-12-83

Roll No. AJ 15

Direction Back of house over looking lake & facing northwest

"CROW HILL"

DLD 130-C (.10 acres)

### Von Stade Bathhouse

On opposite side of road, on partially wooded lakeshore, is small narrow gabled bathhouse-shed with weathered green board and batten siding.

1/10/83

#### DUBLIN, NEW HAMPSHIRE: HISTORIC RESOURCES INVENTORY

100	D - 15	

DUBLIN, NEW HAN	MPSH	iire: Historic Resoui	RCI	ES INVENTORY Ch	eshire County
1. Historic Name (s)			:	22. Map & Lot No. 13-5, 6 ( ac	cres)
Original Owner			_[:	23. Original Range/Lot	
Present Name Wright House (and 1)	akes	hore lot)	-		· · · · · · · · · · · · · · · · · · ·
3. Owner's Name				24. U.S.G. S. Quadrant (15'/75')  Monadnock	
Mr. and Mrs. Thomas	Wri	ght	:	25, UTM, Reference	
4. Owner's Address P.O. Box 100				1   8   7       4   7	Northing
5. Location  Lake Road, West (Eas	t &	West side)		26. Zoning: Rural 啓 Village 🗆	
6. Open to Public 7. Visible from road		8. Ownership	1 1	27. Prehistoric Site Object	
Yes No X Yes X No		Private	$\{ \   \ $	Historic Site Structur	e
9. Local Contact/Organization		Local	1  -	Building X	
Dublin Conservation Commiss	ion	State	:	28. Significance Evaluation	
10. Site Plan with North Arrow	11 4	Architect	<del>'</del> -	29. Theme	
TO ONE THE WITH HOLD ANDW	/".	Allen More	1	Primary	
	12. E	Builder		Secondary	
			- 1.	Other	
	13. E		7	30. Endangered Yes	
		1967	_	No X	
	14. S		١.	31. Original Site   Moved	
	<b></b>	Shed Roof Vernacula		<del></del>	· · · · · · · · · · · · · · · · · · ·
	1	Original Use .esidence		Major Alterations & Date Addition 1974	
		resent Use		Garage 1973	
		esidence		Barn 1975	•
_	-	Condition	$\neg$		
	Inter	ior		33. Owner Questionnaire Completed 省	
	Exte	rior good			
of the most avant-garde designs in variety of mostly vertical shapes tower, children's bedrooms, et. al light gray-stained vertical boardidows, and is flanked by south wing window above a projecting wooden dof vertical windows and 2 short caroofed vestibule. Also on the wes  19. History  Designed in 1967 by Cambridge arch	and . th ng. wit eck ntil t ar	a picturesque 2-and at are frankly exponent of the contral stairtower the cantilevered 2nd (with its own outsing evered projections as a single-story of the Allen More (who as	d-3 res r h st ide uth	s-story outline composed sed on the exterior, who has block of recessed to cory with horizontal clear stairway). North section Entrance on west under couldings of complimental (see over)	of stair- ich is of p-story win- restory on has group l-story shed ry style st Indies)
for the present owners. The land	was	TOTALLY PAIC OF C		Letynoon browseer estate	
One of Dublin's most avant-garde b Modre, with strong references to f Dublin's ongoing tradition of arch contributing.	rame	vernacular tradit:	ior	ns. Modern example of	PHOTO OVER
21. Source of Information			- ;	34. Prepared by:	
Dublin Town Reports (tax lists)			1	WLB/DR	:
			- 1		
			1	35. Organization	
			1	36, Date	
			- 1	1 /1 n /83	

DUBLIN, N	EW HAMPSHIRE: HISTORIC RESOURCES INVENTORY P. Bawhan 1/12/83	Y
Roll No. Picture No.	<u>AJ</u> 16	
Direction Factor	Northwest back view overlooking Lake.	

and materials; a garage and garden shed, both shed-roofed, and gable-roofed horseshed with a leanto.

<u>DLD 130-E</u> (.01 acres)

Small narrow lakeshore lot on opposite side of Lake Road West. Partially wooded.

Cheshire	County
CHESHITE	County

1. Historic Name (s)	MONADNOCK FARMS/M	ORELANDS	22. Map & Lot No.
Original Owner	Col. George E. Le	ighton	13 - 7  23. Original Range/Lot
Present Name	DEDECE		VI - 13 - 4
	REDTOP		24. U.S.G. S. Quadrant (15'/75')
3. Owner's Name	Loring Catlin		Monadnock
4 Owner's Address	-		25. UTM Reference
51 C	Clapboard Ridge Rd.	, Greenwich, Conn.	06830 18 73765 475495 Zone Easting Northing
5. Location	Lake Road, west	<del></del>	26. Zoning: Rural 참 Village □
i. Open to Public	7. Visible from road	8. Ownership	27. Prehistoric Site Object
Yes No X  9. Local Contact/Organiza		X Private Local	X Historic Site Structure Building X
	ervation Commis	<b>!</b>	28. Significance Evaluation
Dubilii Conse	er va oron oommis.	Institutional	
		11. Architect Peabody	
		Stearns (see be	
		12. Builder	Secondary Summer colony Other Horticulture
		13. Date 3	30. Endangered Yes
		1888	No X
		14. Style Shingle	31. Original Site ⊠ Moved □
		-	
		15. Original Use Summer Residence	32. Major Alterations & Date 1903-Library, porte cochere, etc.
		16. Present Use	1916-Georgian Revival renovations
		Summer Residence	
		17. Condition	1979-Svts wing removed, remodeled
		Interior GOOd	33. Owner Questionnaire Completed
	CONTINUATION SHEE	·	
9. History			
			•
3. Significance	<del></del>		
			РНОТС
			over
			<b> </b>
1. Source of Information			34. Prepared by:
			WM/WLB
	•		35. Organization
			(55. Ordanization
			55. Organization

37. PHOTO

L. SHONK

JUNE 1981

Roll No.

Picture No.

21

I verify that the appearance of this structure has not changed since thr photo was taken.

W. Bauhau U/83

FRONT ELEVATION

540WING CARRIAGE HOUSE ON LEFT

W.L. BAUHAN 4/83

AO 15

FACING S.W.

MOL 1

F N į

#### **CONTINUATION SHEET**

.l. Architects for various phases, as follows:

1888. Peabody and Stearns, Boston

1903. Peabody and Stearns, Boston

1916. John Lawrence Mauran (circumstantial evidence, though plans not located)

1926. Norton & Townsend, New Haven

1926-30. Arthur Shurcliff, Boston (Gardens)

1979. Robert A.M. Stern, New York

#### 18. Description

Very large, rambling, shingle-covered house with picturesque red shingle roofline of dormers, chimneys and turrets. Basically Shingle Style but with such Georgian Revival elements as porte cochere and doorway with fanlight. Servants wing torn down 1979, but south end of house finished in a sympathetic manner by New York architect Robert A.M. Stern. The house is set on a hillock with vista of Mr. Monadnock across wide sloping field and the Lake; on the north side are the once-famous "Brewster gardens", now largely overgrown. Architectural historian Wheaton Holden describes original lass house as "a fully developed American Shingle Style house of the late 1880's. Its basic rectilinearity and slender proportions in terms of width and length are unusual for Peabody & Stearns at this time but combine with wrap-around porches, wall turrets, gabled dormers and staggered steep-pitched roofs to give the building a monumentality of scale it might not otherwise possess. Asymmetrical elevations and rambling horizontality catch the architects at their imaginative and unpredictable best."

Southwest of house is a shingled 2-1/2-story gambrel-roofed carriage house in style similar to the house with long shed dormer, 6/6 windows, and color scheme of red upper surfaces and dark green below.

#### 19. History

Designed in 1888 by Peabody and Stearns of Boston for Col. George E. Leighton of St. Louis (d. 1901) and later center of "Monadnock Farms" (850 acres) owned by his son George B. Leighton, who in 1903 made minor additions and in 1916 extensively remodeled house, substituting Georgian Revival elements (doorway with fanlight, parapet roof, removing verandahs, etc.) for Victorian ones. (architect for 1916 remodeling probably J.L. Mauran). G.E. Leighton was the model for the protagonist in Mr. Crewe's Career (1908) by Winston Churchill, U.S. novelist and political reformer.

The Frederic. Brewsters of New Haven, Conn. (owners 1924-63) had architects Norton & Townsend of ew Haven make some interior alterations and large servants' wing addition, and commissioned nationally-known landscape architect Arthur Shurcliff to lay out extensive complex of formal gardens (1926-30), which became famous New England horticultural landmark. Garden fixtures auctioned in 1963 and thereafter gardens allowed to become overgrown. New owner (1979) is a great-great nephew of Mrs. G.B. Leighton. (House stands on site of a late-18th-century farmhouse built by Lt. Robert Muzzey, but removed before 1837 by Samuel Adams.)

#### 20. Significance

Unusual Tudor and Shingle Style house with Georgian details of Newport-Bar Harbor proportions and quality, and one of two in Dublin designed by major Boston architectural firm of Peabody & Stearns (for other, see Catlin-Blagden house 1890, #133, whose original joint owner was sister of Mrs. G.B. Leighton). Although later enlarged and altered, house has just undergone major sympathetic remodeling by Robert A.M. Stern, architect, teacher,

#### **CONTINUATION SHEET**

Significance (con't)

and leader of "Inclusivist" school of late-Modern architecture. Pivotal house in Dublin summer colony and site of notable gardens by landscape designer of Colonial Williams-burg, et. al.

### 21. Source of Information

History of Dublin, pp. 610, 648-49, 811-14

Allison, Dublin Days, pp. 13, 94

Piper, H.H., "Sketch of Dublin", Granite Monthly, Aug. 1896

Cooke, G.W., "Old Times & New in Dublin, N.H.", New England Magazine, Aug. 1899.

Farrington, E.I., The Garden Omnibus, 1938

Fitch & Rockwell, Treasury of American Gardens, 1956

Brewster, M.F., "Factual History of Morelands", ms. 1953

Peabody & Stearns, Plans, 1888, 1903 (Boston Public Library)

Holden, Wheaton. "Robert S. Peabody of Peabody & Stearns: The Early Years, 1870-1886" Thesis, Boston Univ. 1969.

		Cheshire County	
1. Historic Name (s) LEIGHTON-BREWSTER STA	BLE-COTTAGE	22. Map & Lot No.	
		23. Original Range/Lot	
Present Name Richard Mika House		24. U.S.G. S. Quadrant (15'/75')	
3. Owner's Name		Monadnock	
Richard Mika		25, UTM, Reference	
4. Owner's Address 170 Main Street, Sale	em, N.H. 03077	1 8 7   4 7   4 7   1   2   2   2   2   2   2   2   2   2	
5. Location		26. Zoning: Rural □ Village □	
Off Lake Road West			
6. Open to Public 7. Visible from road	8. Ownership	27. Prehistoric Site Object	
Yes No X Yes X No	Private	Historic Site Structure	
9. Local Contact/Organization	Local	Building X	
Dublin Conservation Commissi		28. Significance Evaluation	
	institutional		
10. Site Plan with North Arrow	11. Architect	29. Theme	
	Peabody & Stearns (?)	Primary Summer colony	
	12. Builder	Secondary	
		Other	
•	13. Date	30, Endangered Yes	
	c. 1890	. No	
	14. Style	31. Original Site □ Moved □	
	Victorian (modified)		
•	15. Original Use	32. Major Alterations & Date	
	Stable-carriage house	1	
	16. Present Use	Converted to residence, 1966	
	Residence		
	17. Condition		
	Interior	33. Owner Questionnaire Completed □	
18. Description	Exterior Excellent		
cupola with window. Roof extends bination of very small-paned window bay window below), plus modern vowith large multi-pane sidelight the old stable door). Screen postable behind house. (See over.)  19. History	lar plan with two wide of down to cover sunroom dows (24 panes in dormer ertical small casements (on left) and Victorian sch on north, and low gate.  George E. Leighton as ets Peabody & Stearns.	gabled dormers on front and square addition on part of front. Com- c casements) and similar in 4-part and 4 skylights. Paneled doorway transom above (filling the space of abled six-stall shingled garage  a stable on his estate, and probably After the estate was broken up	
20. Significance Substantial Shingle Style estate figuration (shingles, dormers, ro modern elements in the conversion sympathetic. Associated with the estates.	pofline, some small pane n to residential use are	ed fenestration). The PHOTO erestrained and generally over	
21. Source of Information		34. Prepared by:	
See #131		WLB	
Also Dublin Town Reports (tax lis	sts)		
<u></u>	,	35. Organization	

36. Date

2/5/83

37. PHOTO W.L. BAUHAN 4/83

Roll No.

AO

Picture No.

No. 32

Direction

FACING WEST

FRO NT ELEVATION

#### 18. Description (continued)

House sits in a secluded location on west slope below former main house (#131), and is reached by a long beautifully landscaped driveway (specimen trees, rhododendrons, rows of maples), the former main estate driveway, which commences with stone entrance gateposts at Lake Road. (Opposite is the boathouse, see 131B.)

#### **CONTINUATION SHEET**

LEIGHTON-BREWSTER BOATHOUSE (13-7, .44 acres)

Owner: Same as 131-A.

Originally part of the Brewster estate complex which was divided c. 1966. Built c. 1903.

#### Description:

Small gray shingled rectangular lakeside boathouse with low cornice line, steep gambrel roof, articulated moldings, and 3 low gabled dormers (on each side), 2 with diamond panes and the 3rd with an open round arch to the porch on the east end. This porch, facing—and over—the lake, is enclosed by the gambrel roof. At opposite end is simple doorway with hipped hood, facing the road. Set on landscaped lawns beneath tall pines, just opposite original stone gateway to the estate drive (now the Richard Mika drive—way).

#### History:

Formerly part of the Leighton-Brewster estate complex (131, etc.) and almost certainly designed by Peabody and Stearns for G. B. Leighton, probably about 1903. (Style seems too early for J. L. Mauran's 1916 work on main house.)

#### Significance:

Picturesque, unusually well-preserved and handsomely integrated cottage-in-miniature of late Shingle Style but with Georgian and Tudor references, set in an appropriately romantic lakeside setting with prospect of Monadnock in the distance.

#### Sources:

Same as #131.

Paoto: B. Harris 4/83
AN
18
Facing south

WLB 2/5/83

	DUBLIN, NEW HAN	MPSHIRE: HISTORIC RESOUR	CES INVENTORY DLD 132 Cheshire County
1. Historic Name (s)	c Name (s) GLEASON FARMHOUSE/MONADNOCK POST OFFICE		22. Map & Lot No. 13 - 8
Original Owner	Samuel Adams		<u> </u>
Present Name			23. Original Range/Lot V - 13 - 3
· result ivaling	1831 BRICK HOUSE		24. U.S.G. S. Quadrant (15'/75')
3 ver's Name			Monadnock
	Isaac D. and Julia	White	25, UTM, Reference
4. Owner's Address	Dublin, N.H. 03444		1   8   7   3   7   8   2     4   7   5   5   0   3
5. Location	Corner 101 west/Wes	t Lake Road	26. Zoning: Rural □ VillageXX
6. Open to Public	7. Visible from road	8. Ownership	27. Prehistoric Site Object
Yes No X	Yes X No	Private	Historic Site Structure
9. Local Contact/Organi	zation	Local	Building X
Dublin Con	servation Commiss	ion State Institutional	28. Significance Evaluation
		11. Architect	29. Theme Primary Architecture
	•	12. Builder Samuel Adams	Secondary Military history Other Summer colony
		13. Date	30, Endangered Yes X
• •		1831	. No
•		14. Style	31. Original Sitex⊈x Moved □
		Federal/Greek Revival	
		15. Original Use	32. Major Alterations & Date
		Residence/post office	Frame addition
		16. Present Use	Traine dadreton
		Residence	
		17. Condition	
		Interior	33. Owner Questionnaire Completed ⊠
		Exterior very good	
18. ription		Exterior very good	

Tall 2 1/2-story brick house with 2-story frame addition on the west. The front facade is temple form with a frame gable pediment and an unusual 4-bay configuration with porched doorway offset to one side. The doorway has elliptical fan above, a treatment repeated in the ellipse above the porch's double columns. There are 2 side chimneys and 6/6 windows with granite lintels. The house faces Dublin Lake at the corner of Route 101 and Lake Road. (Side entry porch almost identical to front.) Large well kept lawns surround the house. At the rear are two small garden outbuildings, one gray-painted brick and the other shingled.

19. History

See continuation sheet

20. Significance		_
Interesting example of Federal-Greek Revival transition wit Federal detailing. One of Dublin's three surviving early-I full brick construction. Former "Monadnock" post office at and art colonies c.1900-1910. Residence of noted World Warmander.	19th-century buildings of the height of the summer over	
21 rce of Information	34. Prepared by:	-
Granite Monthly, Aug., 1896 (photo)	WLB/WM	
History of Dublin, pp. 649, 690		
White, Isaac D., letter, 8/19/80	35. Organization	
Allison, H.D. <u>Dublin Days</u> , pp. 58, 74, 94		

12/22/78 & 9/25/80

DUBLIN, NEW HAMPSHIRE: HISTORIC RESOURCES INVENTORY

37. PHOTO L SHONK 12-79

K Roll No. Pictura No. facing west Direction

I verify that the appearance of this structure has not changed since the photo was taken.

W. L. Bushan 4/83

FRONT ELEVATION

#### **CONTINUATION SHEET**



#### 19. History

Built in 1831 by Samuel Adams (1794-1887) of bricks made in the former brickyard near the present Grant-Catlin place (#135). Adams himself was probably the brickmason, as he was "skilled in nearly all handicrafts." When he moved to Peterborough in 1837 (where he was captain of the militia and elected to the state legislature), he sold the place to John Gleason (1807-1879), who became a successful farmer and was prominent in town affairs. It remained in his family until Mrs. Gleason's death in 1886, when it became part of George B. Leighton's "Monadnock Farms" estate complex, serving as "Monadnock No. 1" farmhouse, as the Monadnock Post Office in the early 1900's, and later as a tenant house on the Leighton-Brewster estate. It was acquired in 1965 by General Isaac Davis White, the only New Hampshire native to become a 4-star general, who commanded the 2nd Armored ("Hell on Wheels") Division and served under Gen. Patton in World War II. He was commander of the X Corps in the Korean War and later Commander in Chief of all U.S. Army forces in the Pacific.

The two small garden outbuildings to west are all that remain of an extensive complex of greenhouses and utility buildings that serviced the large gardens of the Brewster estate (1925-1963), that at one time employed 18 gardeners.

#### **CONTINUATION SHEET**

I. D. WHITE BATHHOUSE

13-3 (.24 acres)

Owner: Same as 132

Set at corner of lake, across road from 1831 Brick House, a tiny frame, 2-stall changing house with almost flat roof covering a wooden porch and dark painted board surfaces, with dark asbestos shingles on west side. Set beneath tall pine trees.

Though unobtrusive, the lack of any defined architectural style makes this noncontributing.

Cheshire County

1. Historic Name (s)				22. Map & Lot No.	snire County
Original Owner				6 - 61 (10.5 acres in c	listrict)
<sup>o</sup> resent Name				23. Original Range/Lot	
DARK POND LAND (no l	buildi	ings)		24. U.S.G. S. Quadrant (15'/75')	
3. Owner's Name Dark Pond, Inc.				Monadnock	
4. Owner's Address P.O. Box 100				25 UTM Reference 7   4   7	
5. Location				Zone Easting N  26. Zoning: Rural  Village	orthing
Off Lake Road West	(west	<del></del>			
5. Open to Public 7. Visible from road  Yes No X Yes No	x	8. Ownership Private	x	27. Prehistoric Site Object Historic Site Structure	
9. Local Contact/Organization		Local		Building	
Dublin Conservation Commis	ssion	State Institutional		28. Significance Evaluation	
0. Site Plan with North Arrow	11.	Architect		29. Theme	•
				Primary Scenie background	
	12. 1	Builder		Secondary	
	13. 1	Date		30. Endangered Yes	
				No	
	14. 5	Style		31. Original Site □ Moved □	
	15. (	Original Use		32. Major Alterations & Date	
	16. F	Present Use			
	17. (	Condition		1	
	inte	rior		33. Owner Questionnaire Completed □	
This parcel, lying within the distract (139 acres altogether). In Triangular in shape. Does not in	t is v	wooded, consisti	ng mo	ostly of pine and other ev	
9. History			·	•	
Now owned by a conservation asso	ciatio	on, Dark Pond, I	inc.		
		·			
0. Significance					
Wooded tract of back land, part background of the district, and Unaltered since period of signif	withi	n 1000 ft. Conse			рното over
					>
1. Source of Information				34. Prepared by:	<u>'</u>
Dublin Town Reports (tax lists)				WLB/NC/DW	•
(See #131)				35. Organization	

Roll No.	
Picture No.	 
Direction	

CI	1_		C-	
	esn	116	CO	untv

L	JUBLIN, NEW HAMPSH	IRE: HISTORIC RESOURC	LES INVENTORY	Cheshire County
Historic Name (s) CATLIN	N HOUSE		22. Map & Lot No.	
Original Owner Daniel	l Catlin		6 - 59A	
Present Name			23. Original Range/Lot VI - 12 - 1	
CATLIN	N-ALLEN-BLAGDEN HOUS	SE 	24. U.S.G. S. Quadrant (15'/75')	
3. Owner's Name	Thomas P. Blagden		Monadnock	······································
4. Owner's Address	monas 1. Dragacii		25. UTM Reference	18 1 Et Et 20 1
	ille, Conn. 06039		1   8   7   3   7   9   2   4   4   4   4	<b>7</b>   5  5  2  1
5. Location	Lake Rd. Nort	th	26. Zoning: Rural ☼ Village □	
6. Open to Public	7. Visible from road	8. Ownership	27. Prehistoric Site Object	
Yes No <sub>X</sub>	Yes X No	Private	Historic Site Structs	ure
9. Local Contact/Organization		Local	Building X	
Dublin Conserva	ation Commission	State Institutional	28. Significance Evaluation	
10 Clea Blan with No. 15 - 15	11. A	Architect Tookody C Stookne	29. Theme Architecture	
		Peabody & Stearns	Primary Arts	
		Wilder W. Stevens (Boston)	Summer colons	7
	13. 5		Other	
	13. L	1889-90	30. Endangered Yes	х
	14. S Ge	eo. Revival/Shingle	31. Original Site⊈k Moved □	
	15. C	Original Use Summer dwelling	32. Major Alterations & Date	
	16. P	resent Use Summer dwelling		
_	17. C	Condition	1	•
	Inter	lor	33. Owner Questionnaire Completed 2	
	Exter	rior good		
18. Description				
17 gables and proceed to a respect this house and period, as we	fusion of chimneys, ich and picturesque impression of monumednock. Northeast of ll as studio and st	as well as contrast composition, while tentality and elegance f house is small care able (see continuation)	former Daniel Catlin est of shingle and clapboard the almost elliptical-sha e. Lakeside setting with etaker's cottage of same on sheet). A distinctive e-ends and white painted	d surfaces  aped plan  n view  style  e feature
19. History				
by Boston archite Catlin's sister, death in 1916 whe	cts Peabody & Stear Mrs. Geo. E. Leight n front porches (on	ns (also designers of on). Substantially : lake side) removed.	-90 for Daniel Catlin of f nearby house (1888) for remodeled after Daniel Ca Present owner is grando painter, Thomas P. Blago	r Mrs. atlin's daughter
20. Significance  Monumental landma	rk Dublin summer "c	ottage" designed in (	Georgian Revival and Shin	2-
gle Style (with g	reater emphasis on ers of major buildi	former) by nationally ngs for Harvard Unive	y-known architects Peabodersity, Groton School, ing & studio of Thomas	

Blagden, noted contemporary artist. 21. Source of Information blin, p. 648 34. Prepared by: New England Magazine, Aug. 1899 WM/IP Granite Monthly, Aug. 1896 35. Organization Withey, American Architects, pp. 462, 568 Loring Catlin letter, 5/15/79 2/10/79 36. Date

11-79 L SHONK 37. PHOTO

Roll No. Picture No. front facing south - Lake side facade (photographer facing north) Direction

> I verify that the appearance of this structure has not changed since the photo was taken,
>
> W. Bauleu 4/83

PHOTO P.L. BAUHAN AJ 19 133 A facing northeast BARN STUDIO

#### **CONTINUATION SHEET**

#### DANIEL CATLIN ESTATE BUILDINGS

6 - 59

Part of the Catlin estate family complex, three buildings east of the main house.

Owners: Martha Blagden and Anne Blagden Blodgett

#### Barn-Studio

Basically a Georgian Revival building with Shingle Style antecedents. But in its configuration—though not in its frame construction—this 1—1/2 story clapboarded barn—studio, with a high pyramidal roof, low—walled square outline, and wide flaring eaves (with exposed rafters), is reminiscent of a thatched English west country barn. Above is a shingled cupola, and on north and south are two raised hip—roofed projections, the latter above a pair of tall barn doors and the former containing a pair of 9/9 studio windows. Next to them is a new large plate—glass window. On the west is a small hipped dormer (3/3), but other windows are 6/6 symmetrically arranged. Like the nearby cottage, the walls have slightly flared bases. Beneath them on the downhill side (east), is a triple bay of segmental arched doors separated by brick piers.

#### Cottage:

Adjacent is a 1-1/2-story gambrel-roof cottage with 3-bay facade, combining Georgian Revival and Shingle Style elements. Two single-story north and south wings, the latter hip-roofed with an oriel window facing the lake, and the former gabled with an enclosed inset porch. Surface treatment is similar to Main House with white-painted clapboards but unpainted shingled gable-ends and dormers (3 hipped dormers across both east and west). 6/6 windows overall, and front door which leads onto new open wooden deck with railing.

#### Stable-cottage

To north of other two buildings is a low, rambling, 1-story hipped-roof building (giving a bungalow feeling) in a T-plan with two slightly projecting pavilions with shingle gable ends on each side of the main front. In its center are sliding barn doors beneath a bracketed hood. Painted clapboard walls and symmetrically arranged 6/6 windows indicate its Georgian Revival style.

#### Significance:

11 probably designed by Peabody & Stearns and built as part of the turn-of-the-century Catlin estate complex in a complimentary style to the main house with predominently Georgian Revival features. Identified with continuing Dublin artists colony (Thomas Bladgen and Anne Blodgett).

WLB/DR 1/3/83

P. Bauhan 1/12/83
AJ
18
Focing Northwest, back-overlooking
(ake
(Cottage)

P. Bauhan 1/12/83 AJ 17. Facing East, front of Stable

#### **CONTINUATION SHEET**

TWO CATLIN BOATHOUSES

13 - 1, 13 - 2

Two adjacent lakeside bath-boathouses, both formerly on Catlin estate, and both presently owned by descendents of Daniel Catlin.

Catlin-Blagden Boathouse (No. 13 - 2, Acreage .40)

Owner: Mrs. Martha Blagden (owner of #133).

Similar in style and detail to the main Catlin house, and designed by Peabody & Stearns, with white clapboard walls and dark shingled gable ends, which on the lake side cover a porch supported by 2 heavy chamferred posts. The roof, including gable ends, forms projection above wall surfaces and on each side are 3 diamond over 2-pane windows.

Set between Route 101 and the lake on narrow strip of partially wooded land, with a high board fence extending west to the next bathhouse.

Auchincloss Bathhouse.

(No. 13-1, acreage .13)

Owner: Stoneleigh Trust (Auchincloss)

Tiny 2-stall changing house (almost identical to \$132-A which is adjacent on the west) with gabled roof covering wooden porch. Painted green.

Set beneath tall pines between Route 101 and lake.

PHOTO BIHARRIS 4/83 AP-17 FACING NORTHEAST

CATLIN-BLAGDEN BUTHOUSE
(The smeller bathhouse is hidden by thees to left)

Che	shire	Cour	nt
~110	SILLE	Cou	T S F A

			Cheshire Count
1. Historic Name (s)	WILLARD FARMHOUSE	& PARKER BARN	22. Map & Lot No.
Original Owner	Richard T. Parker	-	6 - 59D 23. Original Range/Lot
Present Name	<del></del>		6 - 13 - 2
			24. U.S.G. S. Quadrant (15'/75')
3. Owner's Name	Benton Grant, Jr.		Monadnock
	belicon Granc, or.	·	25, UTM Reference
4. Owner's Address	25 Orchard Dr., S	Saddle River, N.J. 07458	Zone Easting Northing
5. Location	Route 101 West		26. Zoning: Rural ট <sup>X</sup> Village □
. Open to Public	7. Visible from road	8. Ownership	27. Prehistoric Site Object
Yes No X	Yes X No	Private	Historic Site Structure
9. Local Contact/Organiz		Local	Building X
Dublin Cons	servation Commiss	Sion State Institutional	28. Significance Evaluation
). Site Plan with North A		11. Architect 1930's	29. Thems
	<u> </u>	Richard Wiggleswo	rth Primary Architecture
		12. Builder	Secondary Summer Colony
			Other
		13. Date 1880-1883	30. Endangered Yes X
			No
		14. Style  Colonial Revival	31. Original Sitexx Moved □
		15. Original Use	32- Major Alterations & Date
<del></del>		Farmhouse / Barn	
		16. Present Use	1930's-Neo-classical alterations
		Unoccupied	
10	)	17. Condition	
	,	Interior Exterior fair	33. Owner Questionnaire Completed □
See continuat	:ion sheet		
9. History			
		,	
See continuat	ion sheet		
	· · · · · · · · · · · · · · · · · · ·		
0. Significance	cly Coordian Barriera	I features applied to 1	880's farmhouse of Gothic
Revival confi barn by Bosto earliest and	iguration, with elect on architect Richard most ambitious gent	gantly proportioned neo- d Wigglesworth, Surviv cleman's farm-estates o	-classical features added to photo ing buildings of one of the f the Dublin summer resort over
era. Later,	part of Catlin est	tate complex (#132, 135	, et.al.)
1. Source of Information	<del></del>		34. Prepared by:
See continuat	ion sheet		WLB/WM
			35. Organization
		•	36. Date 9/80 & 11/20/80

37. PHOTO L. SHONK

12/80

Roll No.

18

Picture No. Direction

FACING SOUTH

I verify that the appearance of this structure has not changed since the photoswas taken.

W. Baulau 4/83

BARN NORTH SIDE

· LISHONK 12/80 2-27 FACING S.E.

SIDE OF HOUSE FACING BARN

FRONT FACADE DIFFICULT TO PHOTOGRIAPH
BECAUSE OF TALL EUGRGIZEENS)

#### **CONTINUATION SHEET**

#### 18. Description

Two roadside buildings; early 1880's farmhouse and barn, once part of a large estate. The farmhouse is a 2-story, clapboard house, with a 3-bay facade and a shed-type wing to the rear. It is characterized by heavy cornice moldings, elongated 2/2 windows, 2 neo-Palladian windows on each side of the front doorway, and above on the front, 2 double shed-type dormers.

Just to the west is a massive barn, constructed about the same time; facing the road on its gable end wall is a large handmade, cross-paneled double door with overhead lights. Neo-classical features added in the 1930's by Boston architect Richard Wigglesworth include a round-topped octagonal cupola with classical columns, and a full-height, round-arched Palladian studio window in the north gable end (enhancing the cathedral-like proportions of the interior).

Connecting the north ends of the house and barn (and thus forming a courtyard) is a 2-story high wooden wall and full-height round arched open entranceway of latticework and pergolas with classical columns, pilasters and cornice.

#### 19. History

Constructed in 1883 as farm buildings for the estate of Bostonian Richard T. Parker (d. 1904) owner of the Parker House hotel, who came to Dublin as friend of summer pioneer Gen. Caspar Crowninshield. The barn burned the year it was built, but was immediately reconstructed.

In the farmhouse a carved marking on cellar floor joist - "A.C. Dec. 22, 1880" is misleading as building did not commence until after Parker bought the property in 1882. The house was occupied from 1880's until c.1910 by Benjamin Willard (1844-1917) farmer on the Parker estate, who was also contractor for roads and foundations for summer cottages, town road agent 1903-11, and Rep. to the General Court 1910.

Parker's large summer house (also built 1883) on the Knoll to the north was torn down in 1907-08 by Daniel Catlin who commissioned N.Y. architect Charles A. Platt to design a new one on the site (see D.K. Catlin-Grant house, #135).

In the mid-1930's D.K. Catlin commissioned Boston architect Richard Wigglesworth (cousin of artist Richard Meryman) to make the neo-classical alterations to the barn, add the cupola and build the arched entranceway. He intended the barn as a summer studio for his new nephew-in-law, artist Thomas Blagden, but Blagden seldom used it.

The property has been largely unused and neglected until current restoration work was begun 1979 by new owner Benton Grant, Jr., great-grandson of Daniel Catlin.

#### 21. Source of Information

History of Dublin, pp. 483-84, 566, 648, 945

Grant, Benton, interview, 9/14/80

Eaton, Justine, interview, 11/16/80

Peterborough Transcript, 2/2/82, 5/10/83, 6/21/83, 7/20/83, 8/25/98, 10/24/01, 11/14/01, 2/25/01, 10/10/04, 8/16/05, 10/19/05

PHOTO: W. MORGAN 2/81 Z-35

FACING NORTH

I verify that the appearance of this structure has not changed since the photo was taken.

William 4/83

ENTRANCE GATEWAY BETWEEN BARY (left) and House (right)

						DLD 135
	DUBLIN, NEW HAN	<b>NPSH</b>	IRE: HISTORIC RESOUR			Cheshire County
1. Historic Name (s) DAN	IIEL K. CATLIN HOUS	E		22. Map & L	ot No. 6 - 59E	3
	iel K. Catlin			23. Original	Range/Lot - 13	. 1
Present Name	LIN-GRANT HOUSE			<del></del>	VI - IS S. Quedrant (15'/	
3. Owner's Name	LIN-GRANI HOUSE		<del></del>		adnock	75
Mrs	Benton H. Grant			25, UTM, Re		1 1
4. Owner's Address		, St	amford, Conn. 06903	1 8 Zone	7   3   7   7   7	4  7  5  5  3  7   Northing
5. Location	ene Rd./Rte. 101 we				: Rural ∰X Village	
6. Open to Public	7. Visible from road	36	8. Ownership	27. Prehisto	ric Site	Object
Yes No X	Yes No X		Private	Historic		Structure
9. Local Contact/Organizati	<del></del>		Local	Building		
Dublin Conse	rvation Commiss	ion	State		ance Evaluation	
		11. A	Architect	29. Theme		
		ł	Charles A. Platt	Primary	Archite	
		12. B	uilder	Secondary	Landsca	<del></del>
		L		Other	Educati	.on 
		13. E	1908	30. Endange	ered	Yes X
		14. S	Georgian Revival	31. Original	Site ☑ Moved □	
		15. C	Original Usa Residence/summer	32. Major Al	terations & Date	
		16. P	resent Use Summer residence	-		
		17. C	Gondition	┪		•
		inter	lor	33, Owner O	uestionnaire Comp	oleted.₩
•		Exter	or poor			
handsome hipped windows. Perguing a small ing open field porch. To nor 6/6 windows the	d-roof, Neo-Georgia ola with Doric columns of semi-circular gards. Date "1908" in the is a slightly laroughout. The drawn of the drawn	an, iumns den v scril ower mati	reens leads to an op 2-story stucco house runs along west frow with rectangular poor bed over front doors 2-story wing identic c setting is heighter f distant Vermont has	e with over ont, conne ol and, be vay, that ical in s ened by v	erhanging recting end eyond it, a is set beltyle to the	coof and 6/6 porches and view of roll-low small pergolate main block.

#### 19. History

Built for Daniel K. Catlin by his father 1908, the house was designed by the distinguished American architect, Charles A. Platt (1861-1933), designer of the Freer Art Gallery, Connecticut College, etc. Daniel K. Catlin (d. 1966) was President of Washington University, St. Louis and President of the St. Louis Art Museum, and member of Carnegie Peace Foundation. Present owner, Irene A. Grant, is niece of Daniel K. Catlin. (This house stands on site of the large Richard Parker summer "cottage" built in 1883, torn down 1907).

20	CIA	-141		
<b>2U</b> .	Sig	niti	Сап	CB

Designed by Charles A. Platt, this is an outstanding example of his union of Georgian and Italian Renaissance styles, complete with integrated, terraced landscaping around the house. House of leading educator and president of Washington University.

PHOTO
over
<del>&gt;</del>

1. Source of Information	34. Prepared by:
Avery Architectural Index, p. 475-6	WLB/WM
Peterborough Transcript - 9/25/05	
History of Dublin, pp. 613, 631	35. Organization
Withy Biog. Dict. of Am. Archt., p. 475	
	36. Date 3/79

# DUBLIN, NEW HAMPSHIRE: HISTORIC RESOURCES INVENTORY 37. PHOTO D. P.W 6 - 81 Roll No. CHE Picture No. IA FRONT of House facing normwest

I verify that the appearance of this structure gas not changed since the photo was taken.

W.L. Bauchem 4/83

#### **CONTINUATION SHEET**

IRENE GRANT LAND on Meryman Road

(No. 6-59F, 3.5 acres)

Owner: Same as #135

A separate small square parcel of wooded land, mostly pine, fronting on Meryman Road and berdered by the "Owl's Nest" property (#136) and the Catlin-Blagden property (#133) owned by Mrs. Grant's sister. This parcel was recently divided from the Blagden property.

Identified with the former Catlin family estate lands, and an unchanged part of the scenic background of the district.

Cheshire County

·	•	
1. Historic Name (s) OWL S NEST		<sup>22.</sup> Map & Lot No. 14 - 13
Original Owner Dr. William	n K. Browne	23. Original Range/Lot VI - 12 - #4
ent Name		
OWL'S NEST		24. U.S.G. S. Quadrant (15'/75')
wner's Name		Monadnock
Eugenia K.	Latchis	25, UTM Reference
4. Owner's Address		18 73317 475502
	., Dublin, N.H. 03444	Zone Easting Northing
5. Location	1	26. Zoning: Rural XIX Village □
	ad & Lake Road, north	
	from road 8. Ownership	Z7. Prehistoric Site Object
Yes No X Yes X	No Private	Historic Site Structure
9. Local Contact/Organization	Local	Building X.
Dublin Conservation	Commission State Institutional	28. Significance Evaluation
1(	11. Architect	29. Theme
		Primary Architecture
	12. Builder	Secondary Summer colony
		Other
	13. Date	30. Endangered Yes
	1884-1886	No X
	14. Style Queen Anne/	31. Original Site 전 Moved □
	Shingle Style	
	15. Original Use	32. Major Alterations & Date
	Summer cottage	Major Alterations & Salo
	16. Present Use Summer cottage	
	17. Condition	
	Interior	33. Owner Questionnaire Completed, €
	Exterior fair	***
18. Description		
closed front porch, fl varied textural elemen same style at angles t over 1/1 windows, the	lared 2nd story, dormers, project nts, including large corbeled bri to house. Only modern element th upper sash bordered by small pan is situated on level wooded grow	brown-stained shingle siding, with enting bays, and other picturesque and ick chimney. A 1-1/2-story wing of the aluminum combination windows, set anes. In gables are triangular double bund below hillside, directly across
19. History	2.0	
One of three houses in 1884 by Boston physici	ian, Dr. W.K. Browne (d. 1913), t , and "Lochstead" across the road	the north side of the Lake built about the others being "Fairview", #137, the iddemolished & rebuilt 1969. All
20. Significance		
Well-preserved Shingle	e Style house and unusual as it m	- II
19th-century texture &	& color scheme (many other houses	s of the period having been     ''''

19th-century texture & color scheme (many other houses painted or modernized). Proto-Georgian Revival detail cottage provide a Queen Anne feeling.	- 11
21. Source of Information	34. Prepared by:
History of Dublin, p. 648	WM/WLB
Dublin Invoice & Taxes, 1883-1887	35. Organization
	36. Date 3/30/79

37. PHOTO

Roll No. G

Pleture No. 23-27

Direction | East , Side View | I verify that the appearance of this structure has not changed since the photo was taken.

Wy Sau Cau 4/82

DUBLIN, NEW HAMPSHIRE: HISTORIC RESOURCES INVENTORY

SIDE VIEW OF HOUSE

1/10/83

#### DUBLIN, NEW HAMPSHIRE: HISTORIC RESOURCES INVENTORY

Ch	eshire	C	
$\sim$ 11	esime	Coun	IV

		<del></del>		<del></del>	
Historic Name (s)	LOCHSTEAD (and Barr	n)	1	22. Map & Lot No. 14-14 (1.3 ac	cres)
Original Owner	Dr. William K. Brov	wne	1:	23. Original Range/Lot	
<sup>D</sup> resent Name		•		VI-12-6	
·	Lochstead	· · · · · · · · · · · · · · · · · · ·		24. U.S.G. S. Quadrant (151/751)	
3. Owner's Name			1	Monadnock	
~~~~~~	Mrs. Eugenia K. Lat	tchis		25. UTM Reference	
4. Owner's Address	Massaman Dan 3			1 8 7   4 7	
5. Location	Meryman Road		<del></del>		rthing
	Meryman Road (East	side)	1.	26. Zoning: Rural衽 Village 🗆	
6. Open to Public	7. Visible from road	8. Ownership		27. Prehistoric Site Object	
Yes No X	Yes X No	Private	x	Historic Site Structure	
9. Local Contact/Organiza	ition	Local	H	Building X	
Dublin Cons	ervation Commiss	sion State	H [:	28. Significance Evaluation	
		Institutional	ᆜᆛ		<del> </del>
O. Site Plan with North A	rrow	11. Architect	1	29. Theme	•
				Primary	
		12. Builder	)	Secondary	_
		12 Par		Other	
		13. Date 1884/1969	]:	30. Endangered Yes	
		14. Style		31. Original Site 20 Moved □	<del> </del>
		Shingle plus "Colo			
		15. Original Use		32. Major Alterations & Date	<del></del>
		Summer cottage		• .	
		16. Present Use			
		i i			
		Residence			
		17. Condition			
"Colonaal" adap		17. Condition Interior Exterior Good extangular plan, facin	ng Duk	olin Lake, with brick on 1	
"Colonial" adap and clapboards (entrance side) 1-story project	above, and a 1-stor but raised to 2 for ion and a bow windon	17 Condition Interior Exterior Good  ctangular plan, facing brick garage wing. ull stories on south ow. Windows are 6/6	ng Duk Hou side, (douk		rth shallow ond-
"Colonial" adap and clapboards (entrance side) 1-story project paned casements east of house.  19. History Lochstead is a by Dr. W. W. Br corporates inte	above, and a 1-store but raised to 2 for ion and a bow window. Front wooden door 1969 reconstruction owne who also buil	17 Condition Interior Exterior Good  ctangular plan, facing brick garage wing will stories on south low. Windows are 6/6 or with large hinges with large hinges to "Owl's Nest" and "Foriginal house. Duri	ng Duk Hou side, (douk on no	blin Lake, with brick on 1 use is 1-1/2 stories on no , which has a pent-roofed ble and single) = and diam	rth shallow ond- and to  nally in-
and clapboards (entrance side) 1-story project paned casements east of house.  19. History Lochstead is a by Dr. W. W. Br corporates inte of popular best  20. Significance Recent reconstr	above, and a 1-store but raised to 2 for ion and a bow winds. Front wooden does not reing and materials	17. Condition Interior Exterior Good  ctangular plan, facing the prick garage wing and stories on south low. Windows are 6/6 for with large hinges to "Owl's Nest" and "Foriginal house. During Dr. Basil King.	ng Duk Hou side, (douk on no yle su Fairvi ing the	blin Lake, with brick on luse is 1-1/2 stories on not, which has a pent-roofed ble and single) and diamorth. Wooded area behind summer cottage, built original iew" (#136 & 137), and it he 1920's it was the summer labeled by the summer cottage, buildings in the	rth shallow ond- and to  nally in-
"Colonial" adap and clapboards (entrance side) 1-story project paned casements east of house.  9. History Lochstead is a by Dr. W. W. Br corporates inte of popular best  20. Significance Recent reconstr but scale, sett district. Non-	above, and a 1-store but raised to 2 for ion and a bow winds. Front wooden does not reing and materials	17. Condition Interior Exterior Good  ctangular plan, facing the prick garage wing and stories on south low. Windows are 6/6 for with large hinges to the price of 1884 Shingle Style to "Owl's Nest" and "Foriginal house. During Dr. Basil King.  tain integrity of or are compatible with or street the price of the price	ng Duk Hou side, (douk on no yle su Fairvi ing the iginal	blin Lake, with brick on 1 use is 1-1/2 stories on now, which has a pent-roofed ble and single) and diamorth. Wooded area behind summer cottage, built original iew" (#136 & 137), and it he 1920's it was the summer labeled by the summer cottage, buildings in the page)	rth shallow ond- and to  mally in- r home
"Colonial" adap and clapboards (entrance side) 1-story project paned casements east of house.  9. History Lochstead is a by Dr. W. W. Br corporates inte of popular best  20. Significance Recent reconstr but scale, sett district. Non-	above, and a 1-store but raised to 2 for ion and a bow windown. Front wooden door 1969 reconstruction owne who also built rior rooms of the conselling novelist, which were ing and materials contributing.	17. Condition Interior Exterior Good  ctangular plan, facing the prick garage wing and stories on south low. Windows are 6/6 for with large hinges to the price of 1884 Shingle Style to "Owl's Nest" and "Foriginal house. During Dr. Basil King.  tain integrity of or are compatible with or street the price of the price	ng Duk Hou side, (douk on no yle su Fairvi ing the iginal	blin Lake, with brick on 1 use is 1-1/2 stories on now, which has a pent-roofed ble and single) and diamorth. Wooded area behind with the 1920's it was the summer that the 1920's it was the summer buildings in the page)	rth shallow ond- and to  mally in- r home
"Colonial" adap and clapboards (entrance side) 1-story project paned casements east of house.  9. History Lochstead is a by Dr. W. W. Br corporates inte of popular best  20. Significance Recent reconstruct but scale, sett district. Non-	above, and a 1-store but raised to 2 for ion and a bow windown. Front wooden door 1969 reconstruction owne who also built rior rooms of the conselling novelist, which were ing and materials a contributing.	17. Condition Interior Exterior Good  ctangular plan, facing the prick garage wing and stories on south low. Windows are 6/6 for with large hinges to the price of 1884 Shingle Style to "Owl's Nest" and "Foriginal house. During Dr. Basil King.  tain integrity of or are compatible with or street the price of the price	ng Duk Hou side, (douk on no yle su Fairvi ing the iginal	blin Lake, with brick on 1 use is 1-1/2 stories on now, which has a pent-roofed ble and single) and diamorth. Wooded area behind summer cottage, built original iew" (#136 & 137), and it he 1920's it was the summer labeled by the summer cottage, buildings in the page)	rth shallow ond- and to  mally in- r home
"Colonial" adap and clapboards (entrance side) 1-story project paned casements east of house.  9. History Lochstead is a by Dr. W. W. Br corporates inte of popular best  10. Significance Recent reconstrate but scale, sett district. Non-	above, and a 1-store but raised to 2 for ion and a bow windown. Front wooden door 1969 reconstruction owne who also built rior rooms of the conselling novelist, which were ing and materials contributing.	17. Condition Interior Exterior Good  ctangular plan, facing the prick garage wing and stories on south low. Windows are 6/6 for with large hinges to the price of 1884 Shingle Style to "Owl's Nest" and "Foriginal house. During Dr. Basil King.  tain integrity of or are compatible with or street the price of the price	ng Duk Hou side, (douk on no yle su Fairvi ing the iginal	blin Lake, with brick on 1 use is 1-1/2 stories on now, which has a pent-roofed ble and single) and diamorth. Wooded area behind with the 1920's it was the summer that the 1920's it was the summer buildings in the page)	rth shallow ond- and to  nally in- r home

37. PHOTO PL BAUHAN 1-12-83

Roll No. A- 3 21 ...
Picture No. 136

Direction

Front of house facing sourm, photographer facing norm

PHOTO: PL BAUHAN, 1-12 83 A J 22 136 A FACING EAST, FRONT + SIDE OF BARN

#### **CONTINUATION SHEET**

# BARN AT LOCHSTEAD

The Barn at Lochstead is addressed separately because it is a contributing building.

#### 18. Description

Small, 1-1/2 and 2-story Shingle Style barn-cottage with a variety of picturesque rooflines and overhanging eaves. The basic structure is hip-roofed (almost pyramidal in form), from which project a 2-story pyramid roof "tower" (on west), a hipped-roof dormer on the south, and a cross gable on the north above the main barn door. The effect is reinforced by varied wall surfaces of vertical boarding on the lower level and shingles above, and varied 8/1 windows and small-paned sash (on the upper level). Its wooded location near the lake adds to this small building's "storybook" quality.

#### 19. History

Build in 1884 by Dr. William K. Browne, a Boston physician and friend of Gen. Caspar Crowninshield.

#### 20. Significance

Small, well-preserved Shingle Style building identified with the early period of the Dublin summer colony and contributing to the architectural feeling of the district.

WLB/DR 1/10/83

Charle:		
Cheshi	re C	nuntv

1. Historic Name (s)	FAIRVIEW		22. Map & Lot No. 6 - 58
Original Owner	Dr. William K. Bro	wne	23. Original Range/Lot
Present Name	FAIRVIEW (Meryman	House)	VI - 12 - #5  24. U.S.G. S. Quadrant (15'/75')
3. Owner's Name	Mrs. Richard Merym	an	Monadnock 25, UTM, Reference
4. Owner's Address	Meryman Rd., Dubli		1 8 7 3 8 3 3 4 7 5 5 1 5 1 5 2 7 3 8 5 1 7 5 1 5 1 5 1 5 1 5 1 5 1 5 1 5 1 5
5. Location	Meryman Road (no:	rth side)	26. Zoning: Rural XIX Village □
6. Open to Public	7. Visible from road	8. Ownership	27. Prehistoric Site Object
Yes No X	Yes X No	Private	Historic Site Structure
9. Local Contact/Organizat	tion	Local	Building X
Dublin Conse	ervation Commiss	ion State Institutional	28. Significance Evaluation
		11. Architect	Primary Artist's Colony Secondary Architecture Other
		13. Date 1885	30. Endangered Yes X
		14. Style Victorian/Shingle	31. Original Site ⊠ Moved □
		15. Original Use Summer Residence	32. Major Alterations & Date
		16. Present Use Summer Residence	1
_		17. Condition	<b>1</b>
		Interior good	33. Owner Questionnaire Completed □

Large and rambling 3-story frame house with a rich variety of decorative elements; scalloped shingles and clapboarded wall surfaces, dormers, oriels, verandah on two sides, and prominent octagonal turret with conical roof on the southwest corner. 2/2 windows predominate. Shingled studio building attached at the rear, by means of pergola at right angles to house, is 2 stories with similar decorative elements (scalloped shingles & clapboards, flared 2nd story), mostly small-paned windows, 2nd-floor French doors behind small balcony on south gable end, stone chimney on north, and garage door on east. (See continuation sheet.)

19. History

See continuation sheet

Peterborough Transcript, 4/20/16, 3/30/16

20. Significance		
House and studio for over 40 years of New England portra Richard S. Meryman, and long identified with the Dublin incorporates late-19th-century Queen Anne-Shingle Style characteristic of New England watering place architectur Onetime summer home of Mariana Griswold Van Renssela	artists colony. The house massing and motifs so	PHOTO OVER
H. H. Richardson  21. Source of Information  History of Dublin, p. 648  Who's Who in America, 1934-35	34. Prepared by: WM/WLB/LS	

35. Organization

36. Date12/20/78

37. PHOTO L. Shonk, 11/79

Roll No. G

Picture No. 28-32

HOUSE, FRONT ELEVATION

D. P.W. 8/81 91660 Facing North, front

STUDIO-GARAGE

#### **CONTINUATION SHEET**

#### 19. History

Probably the first of the three summer cottages built by Dr. William K. Browne of Boston on the north side of Dublin Lake between 1885 and 1887. (see also "Owl's Nest") Later, the house was rented to various summer tenants, among them (in 1916) Mariana Griswold Van Rensselaer, biographer of Romanesque Revival architect H.H. Richardson. After Dr. Browne's death (1917) it was acquired (1923) by artist Richard S. Meryman (1882-196\_), student of Abbott Thayer, Frank Benson and Edmund C. Tarbell in Dublin in the late nineties, and later director of the Corcoran School of Art in Washington. Presently owned by his widow and son, Richard Meryman, former Life correspondent and author of book on Andrew Wyeth.

#### 18. Description (continued)

Near northwest corner of house is small 1-story clapboarded storage shed with small pane windows.

The complex is set on an open hill overlooking Dublin Lake and Monadnock, with wide sloping front lawns and fields behind.

Cheshire County

				- 	Chesime	County									
Original Owner  Oresent Name  Buck House					22. Map & Lot No.  14-15 (Fo. 3 Cores)  23. Original Range/Lot										
								,					24. U.S.G. S. Quadrant (15'/75')		
								3. Owner's Name				Monadnock 25, UTM, Reference			
4. Owner's Address P.O. Box 311  5. Location Meryman Road (East side)					25 0 1 M Reference    1   8   7         4   7           Zone										
								6. Open to Public	8. Ownership			27. Prehistoric Site Object			
Yes No X	7. Visible from road Yes X No		Private	X	Historic Site Structure										
9. Local Contact/Organizat	<del></del>		Local		Building X										
Dublin Conservation Commiss			State Institutional	Н	28. Significance Evaluation										
0. Site Plan with North Arr	ow	11. A	Architect		29. Theme										
		12. Builder			PrimarySecondary										
					Other										
		13. E			30. Endangered Yes										
		-	1979		No										
		14. S	tyle Contemporary		31. Original Site 25 Moved □										
			<del></del>		32										
		15. Original Use Residence			32. Major Alterations & Date										
			resent Use		1										
			Residence			•									
			Condition												
		Interior			33. Owner Questionnaire Completed □										
18. Description		Exte	rior good												
the south is a ga The house has low modern fixed and	abled and glassed w-pitched gabled r casement windows story wing incorpo	2nd oofs (lar	story projectio with overhangi ger along the s	n lea ng ea outhe	cts slightly over the 1st, and ding onto an open wooden deck. ves, vertical board siding, and rn elevation). On the east is t in open clearing bordered by	nd s an									
One of Dublin's r present owners.	most recent substa	ntia	l contemporary	style	houses, built in 1979 by the										
	rn house compatibl Non-contributin		its scale and	setti	ng to earlier summer	over									
1. Source of Information					34. Prepared by:										
	rta (tav liata)														
Dublin Town Reports (tax lists)					WLB/DR 35. Organization										
					36. Date 1/10/83										

DUBLIN,	NEW	HAMPSHIRE:	HISTORIC	<b>RESOURCES</b>	<b>INVENTORY</b>
		_			•

P.L. BAUHAN 1-12-'83

Roll No.

Direction facing north, back of house overlooking LAKE + MONITAIN

<u>'</u> .				Cheshire County		
1. Historic Name (s) "FLINT COTTAGE"				22. Map & Lot No. 6 - 48		
Original Owner Dr. Hamilton Osgood				23. Original Range/Lot		
Present Name				VI - 11 - 2		
Flint Cottage				24. U.S.G. S. Quadrant (15'/75')		
3. Owner's Name		·····		Monadnock		
Charles and Aline Coo	ok			25, UTM, Reference		
4. Owner's Address				1   1   8   7   3   8   7   2   4   7   5   5   1   6		
55 East End Ave., New	v Vo	rk NV 10028		Zone Easting Northing		
5. Location	<u> </u>	IN NI 10020		26. Zoning: Rural ⊠ Village □		
Old Harrisville Road	. Dui	hlin (east side)		Zoning, Adiar & Village D		
6. Open to Public 7. Visible from road		8. Ownership		27. Prehistoric Site Object		
Yes No X Yes X No		Private		Historic Site Structure		
9. Local Contact/Organization		Local		Building X		
Dublin Conservation Commiss:	ion	State		28. Significance Evaluation		
Dubilin Conservation Commiss.	TOIL	Institutional				
10. Site Plan with North Arrow	11. A	rchitect		29. Theme C		
				Primary Secondary American Art		
	12 B	uilder a n T				
		C. E. Jaqu	ıth	Other		
	13. 0	)ate		30. Endangered Yes		
		1878		. No X		
	14. S	tvla		31. Original Site ☐ Moved ☐		
	0	Greek Reviv	al	On Chighian Cite II Moved II		
	15. 0	Priginal Use	<del></del>	32. Major Alterations & Date		
	1	Summer cottage		Major Alterations & Date		
	16. P	resent Use				
		Summer cottage				
	17. C	ondition				
	Interi	or		33. Owner Questionnaire Completed □		
	Exter	ior good		33. Owner destromate completed		
18. Description						
2-1/2-story, frame, white clapboarded house with front porch, 6/6 windows and "temple form" facade with projecting cornice and cornerboards, set on the western slope of Beech Hill, facing Old Harrisville Road and Dublin Lake. 5-bay facade across front with pair of windows in gable; the porch is full-length, hipped-roofed, with 4 square columns and railing. The house is set back from the road, and is hidden by trees on the front, and there is a wooded hillside behind it (part of #139 property).						
19. History Built in 1878 by Dr. Hamilton Osgood, a Boston physician, and the second "summer cottage" to be built in Dublin, the earliest (1872) having been torn down. When Dr. Osgood moved to the south side of the lake in 1882, he sold this house to Mr. & Mrs. Pierpont Flint who occupied it for many years, whence the name. Summer tenants have included Prof. Irving Babbitt of Harvard (1865-1933), humanist philosopher and French scholar, and George Gray Barnard (1863- 1938), American sculptor who married daughter of Lewis B. Monroe, owner of neighboring house. (Although "Redwood Cottage" (#123-1873) is older and is identified with earliest resort development, it was not originally built as a vacation cottage.)						
Oldest surviving and 2nd oldest "summer cottage" in Dublin, and one of last to show conservative building style (not dissimilar to Women's Club building, 1877, #47) still influenced by local Greek Revival vernacular. Relationship to key pioneers of summer colonization, and onetime studio of George Gray Barnard, one of foremost erican sculptors, and creator of the museum known as The Cloisters in New York ty. Forms part of original nucleus of Dublin summer colony:						
21. Source of Information				34. Prepared by:		
History of Dublin, p. 647				WLB/WM		
New England Magazine, Aug. 1899						
Granite Monthly, Aug. 1896				35. Organization		
Allison, Dublin Days, 100, 110, 122		701				
Daniel Catlin interview, 1979 (Aug. Peterborough Transcript, 11/7/1878	36. Date 3/30/79					

37. PHOTO DPW 8/81

91660 Roll No.

[ verify that the appearance of this structure

Picture No. FACING SOUTH EAST 1 as not changed since the photo was taken.

WASaulau 4/83 Direction

HOUSE - FRONT KIEW

Cheshire County

1. Historic Name (s)		MRE. THEFORIC RESCUI	22. Map & Lot No.	
	14-1 thorugh 14-12,	plus 14-17		
Original Owner  Present Name	23. Original Range/Lot			
12 small lakeshore lots with	24. U.S.G. S. Quadrant (15'/75')			
3. Owner's Name	Monadnock			
Multiple - See continuation sh	25, UTM Reference			
sit	1 8 7   4   4   4   1   2   4   1   4   1   4   1   1   1   1   1	Northing Northing		
5. Location	26. Zoning: Rural ⊠ Village □			
Lake Road North (Rte. 101)  6. Open to Public 7. Visible from road	(south	8. Ownership	On Bushington Single	
Yes No X Yes X No		Private X	27. Prehistoric Site Object Historic Site Structur	•
9. Local Contact/Organization	<del></del>	Local	Building ×	
Dublin Conservation Commission			28. Significance Evaluation	<del></del>
10. Site Plan with North Arrow	111 /	Institutional	29. Theme	
To the Tall Will Note: All of		Nontect	Primary	
	12. E	Builder	Secondary	
			Other	
	13. [	Date	30. Endangered Yes	
	-		No No	
grand and the state of the stat	14. 9	Style	31. Original Site  Moved	
	15. 0	Original Use	32. Major Alterations & Date	<u></u>
		•	Wajor Microsione & Baro	
•	16. F	Present Use .		•
			-	
	17. C	Condition		
	Exte		33. Owner Questionnaire Completed	
Route 101) and the water's edge, and extend from the Blagden-Catl to the junction of Old Harrisvil the largest 1/2 acre.  19 History Like those on the south shore (built from the turn of the centrare difficult to date, however,	lin pro lle Roa 112-B, ury on	operty (#134) along and and Cemetery Cover (See continuation) etc.) these vernactions and be	the north side of the lake. All are factions of an ion sheet.)  ular wooden bathhouses were pating on the lake. They	e nearly acre,
structures. The most recent (1) wooden traditions.	38-J-c.	. 1965) is in compa	tible vernacular	
20. Significance				1
The dark stained wooden bathhou wooded background, represent con The lakshore landscape has not building of the highway 1914-18 significance.	mpatibl signifi	e evolutionary aspe icantly changed (ex	ect of summer colony. cept for the	рното over
				<u> </u>
1. Source of Information			34. Prepared by:	
Dublin Town Reports (tax lists)			WLB	· · · · · · · · · · · · · · · · · · ·
Publin town vehotes (ray fiscs)			35. Organization	go attiger
			36. Date 3/10/83	

37.	PHOTO	

Roll No.	 ÷
Picture No.	 _
Direction	

PHOTO WLBAUHAN 4/83 AP-4 FACING S.E.

EATON BATHHOUSE #138-A

11w 1/2

PHOTO W.L.BANHAN 4/83 AP-2 FACING W.

BATHHOUSE GROUP
MACUEAGH, UTLEY 2
STEINERT
# 138-B/C & D

м) <u>г</u>д.

PHOTO W.L.BAUHAN 4/83 AP-3 FACING SOUTH

STEINGRT BATHHOUSE 138-D

# DUBLIN, NEW HAMPSHIRE: HISTORIC RESOURCES INVENTORY CONTINUATION SHEET

- 138-A. <u>Eaton Bathhouse</u> (Lot No. 14-17, acreage: .18)

  Justine Eaton, Old Harrisville Road, Dublin
  - Small, narrow board and batten bathhouse, with weathered surfaces. No windows.
- 138-B. MacVeagh Bathhouse (No. 14-12, acreage: .03)

Mrs. Louise MacVeagh, c/o Mrs. V. I. Toumanoff, 3313 "O" St. NW, Washington, D.C. 20007

Small square gabled bathhouse with green painted vertical board siding. Only a few feet from 138-C. No windows.

- 138-C. Norstad-Utley Bathhouse (No. 14-11, acreage: .04)

  Frederick Utley, PO Box 386, Dublin 03444

  Small square, gabled bathhouse with vertical board siding, just east of 138-B. No windows.
- 138-D. Steinert Bathhouse (No. 14-10, acreage: .10)

  Mrs. Lucy C. Steiner, PO Box 164, Dublin, 03444

  Very small, narrow, green bathhouse with board & batten siding and "saltbox" roof. No windows.
- 138-E. Two Latchis Lakeshore lots (No. 14-9, 14-8, acreages: .11 for both)

  Mrs. Eugenia Latchis, Meryman Road, Dublin, 03444

  Two small adjoining narrow, partially wooded lakeside lots.
- 138-F. Meryman Lakeshore lot (No. 14-7, acreage .20)

  Mrs. Richard Meryman, PO Box 236, Dublin, N.H. 03444

  Small narrow lakeshore lot, partially wooded.
- 138-G. Buck Lakeshore lot (No. 14-6. acreage: .10)
  Richard Buck, PO Box 311, Dublin 03444
  Small narrow lakeside lot, partly wooded; no buildings.

(See over.)

138-H. Thayer Bathhouse (No. 14-5, acreage .05)

Mrs. Lucius Thayer, 27 Estabrook Rd., W. Newton, Mass. 02165

Small square, log-sided bath cabin, with gable end over lakeside porch. Surrounded by high picket fence.

138-I. Three Lake Club lots (No's: 14-1 [.6 acre]; 14-3 [.25 acre]; 14-4 [.5 acre])

Dublin Lake Club (see #106)

Two small adjoining parcels, and one separate small parcel (east of the Meath Bathhouse), of partially wooded lakeshore land.

138-J. Meath Bathhouse (No. 14-2, acreage: .06)

Dr. & Mrs. James Meath, PO Box 257, Dublin, N.H. 03444

Small narrow shed-roofed bathhouse with gray stained vertical board siding,

no windows, and small deck on lake side. 6, 1960a.

PHOTO W.L.Bauhan 4/63 AP-1 Facing West

THAYEIR
BATHHOUSE
#138-14

		HOUSE/"BEECH HILL FARM"	22. Map & Lot No. 6 - 50
Original Owner Gen. C	aspar Crowninshiel	23. Original Range/Lot	
Present Name		VI - 11 - #1	
	· · · · · · · · · · · · · · · · · · ·	24. U.S.G. S. Quadrant (15'/75')	
3. Owner's Name Freder.	ick B. and Barbara	Monadnock	
4. Owner's Address	ox, Dublin, N.H. C	25, UTM, Reference 1 1 8 7 3 8 9 4 1 4 7 5 5 1 6	
			Zone Easting Northing
5. Location Old Ha	rrisville Road (	easteside)	26. Zoning: Rural ⊠ Village □
6. Open to Public	7. Visible from road	8. Ownership	27. Prehistoric Site Object
Yes No X	Yes No X	Private	Historic Site Structure
9. Local Contact/Organization		Local	Building X
Dublin Conserv	ration Commissi	On State Institutional	28. Significance Evaluation
1		11. Architect	29. Theme
			Primary American Literature
		12. Builder A.L. Ball of	Secondary Summer Colony
		Foster Bros. (1882)	Other Architecture
· · · · · · · · · · · · · · · · · · ·		13. Date 1878	30. Endangered Yes
		14. Style Mid-Victorian	31. Original SiteX□X Moved □
	•	15. Original Use	32. Major Alterations & Date
		Summer cottage	Updated 1973
		16. Present Use Residence	opuaced 1973
4		17. Condition	
~		Interior Excellent	33. Owner Questionnaire Completed 점
8. Description Estangina			driveway, is setting for
Substantial 2 1/2 recently "colonia portions, as well on the side of Be (built 1883-84) we lts surfaces are gabled (sind	2-story clapboarded lized" (1973) and as porches, rail eech Hill with viewith overhanging e	d house, built in simple porches removed on nort ings & octagonal 2-story w to the west. Nearby i aves, dormers & shingled r level) and board & bat mall 1-story clapboarded	version of the Shingle Style, but h & east sides. Retains tall pro- bay on southwest. House is built is a late-19th-century large barn victorian cupola with weathervane. Item above, 6/6 windows, and dormers it cottage to south has a small porch
See continuation	sheet		
00 0:			
One of Dublin's	original summer "c	ottages", identified wit	th the founding development
of the summer co	lony and home of c	one of its ploneers. Sum	mmer residence for 25 years гното for 25 years очет
of Amy Lowell, c	elebrated figure 1	n American poetry, and	over
Lauris Norstad,	reading U.S. millt New additions (19	ary commander. Second c 83). in vernacular tradi	oldest surviving summer tion and of good quality
cottage.			the integrity of the property.

craftsmanship, do not significantly alter the integrity of the property.

21. Source of Information

See continuation sheet

34. Prepared by:

WLB/WM

35. Organization

36. Date 8/25/81

37. PHOTO B. HAFFIS 4183

Roll No. AN

Picture No. 24

Direction facing northeast

HOUSE, REAR & SIDE

BARN

PHOTO LISHONN 8/79 H-14 FACING SOUTH

#### **CONTINUATION SHEET**

#### . History

The third (and 2nd surviving) of Dublin's summer cottages, built by Gen. Caspar Crowninshield in 1878, almost contemporaneous with "Flint Cottage" nearby. (The first summer house was that of Crowninshield's sister-in-law Mrs. J.S. Copley Greene, built 1872 in the same area, later torn down). Gen. Crowninshield (1837-1898), a Union officer in the Civil War, was a leader in the founding of the summer colony, actively persuading his Boston friends;; mostly literary & professional people--to come to Dublin, and was energetic supporter of local endeavors & improvements. Crowninshield, who called the place "Beech Hill Farm," added to and altered house in 1882-1883; the contractor was A.L. Ball of Dublin. Owner from 1901 until her death was Amy Lowell (1874-1925), sister of A. Lawrence Lowell, pres. of Harvard, who became celebrated as leader of the "Imagist" school of American poetry. She was awarded the Pulitzer Prize in 1925. House was purchased in 1972 by Gen. Lauris Norstad, former military commander and head of NATO in the 1950's, who occupied it for almost a decade.

#### 21. Source of Information

History of Dublin, pp. 607, 752

Allison, Dublin Days, p. 100

Piper, H.H. Granite Monthly, Aug., 1896

Cooke, G.W., New England Magazine, Aug., 1899

Peterborough Transcript, 1/7/1886, 5/30/01

Ferguson, David L., letter, 10/24/76

Encyclopedia Brittanica (Amy Lowell)

Heymann, C.D. American Aristocracy: The Lives & Times of James Russell, Amy and Robert Lowell, N.Y., 1980.

#### 18. Description (continued)

New Alterations, November '82-February '83. The present owners removed a modern garage, built by the Norstads, and have added on the south side a 1-1/2 story clapboarded barn-garage (3 stalls) with steep pitched gable and 6/6 windows, connected by means of a 1-story enclosed breezeway. The tall cupola was built as a replica of the old one on the 1884 barn. The corner porch on the southwest has been glassed in. The workmanship is of high quality, and natural materials (wood clapboards, etc.) have been used. Designed by Sunapee, N.H. architect William Mead and built by Bruce Kiersted of Harrisville, N.H.

2/23/83

Original Owner:    "Teamin Name   22. Original Range/Lot   22. Original Range/Lot   23. Original Range/Lot   24. U.S.G., S. Quedram (15'75')     Monadnock   24. U.S.G., S. Quedram (15'75')     Monadnock   25. UTTM, Reference   26. Stating				
Tream Name   N	1. Historic Name (s)			22. Map & Lot No.
NANCY BURRACE LAND  3. Owners Name  Ms. Nancy Burrage  4. Owners Name  Ms. Nancy Burrage  3. United Name of States  10 Sibbley Court, Cambridge, Ma 02138  2. Lesting Old Harrisville Rd., & Route 101 (corner)  Cleen to Fubic  Vet. No. X  No. Scondary  Vet. No. X  No. Scondary  Vet. No. X  No. Scondary  N	Original Owner			
A Concer's Name  Ms. Nancy Burrage  4. Concer's Address 10 Sibley Court, Cambridge, MA 02138  5. Location Old Harrisville Rd., S Route 101 (corner)  Come to Fublic Research No. X	<sup>o</sup> resent Name			
A Owner's Address 10 Sibley Court, Cambridge, NA 02138  5. Location Old Harrisville Rd., & Route 101 (corner)  1. Open Poble Yes No X Yes X No X Yes Y Yes X Yes				
4. Observe Address 10 Sibley Court, Cambridge, MA 02138 5. Location Old Harrisville Rd., & Route 101 (corner) 1. Coan to Public Ves No X 1 Ves No X 1. Architect 12. Buildow 13. Dates 14. Style 15. Original Use 15. Original Use 16. Original Use 16. Original Use 17. There are a secondary 18. Owner Old Harrisville Rd., & Route 101 (corner) 27. Trabitoric Sits 28. Spinitizance Evaluation 28. Spinitizance Evaluation 29. There 29. Major Aberations & Date 29. Major Aberation & Date 20.				
5. Cestion Old Harrisville Rd., & Route 101 (corner)  Coest of Public Vest No. X  7. Visible from road Vest No. X  9. Loss Context Organization  Dublin Conservation Commission  The Plan with North Arrow  11. Architect  12. Stile Plan with North Arrow  12. Stile Plan with North Arrow  13. Date Secondary  14. Style  15. Original Use  16. Present Use  17. Concision Institute  18. Orearision Institute  19. There  19. Date Secondary  19. Date Secondary  19. There  19. Date Secondary  19. There  19. Date Secondary  19. Date Secondary  19. There  19. Date Secondary  19. Date Secondary  19. Date Secondary  19. There  19. Date Secondary  19. Date Seconda		1   8   7		
Come to Public view No X very No X v				
So Local Content/Organization Dublin Conservation Commission State Dublin Conservation Commission  1. Architect  1. Sing Pian with North Arraw  1. Solidar  1. Architect  1. Solidar  1. Architect  1. Solidar  1. Architect  1. Solidar  1. Architect  1. Solidar  1. Solidar  1. Architect  1. Solidar  1. Architect  1. Solidar  1. Sol	<del></del>	<del></del>	<u> </u>	
Dublin Conservation Commission    State   Stat		1	sh ip	37
1. Architect   29. Theme   2				
12. Builder   Secondary Other   Secondary Other   13. Date   14. Style   31. Chignal Site   Moved   14. Style   31. Original Site   Moved   15. Original Use   32. Major Alterations & Date   15. Original Use   17. Condition   18. Fresent Use   17. Condition   18. Interior   18. Description   18. To acce., long extended, nearly triangular lot between Old Harrisville Road and Route 101 sloping very steeply as it approaches 101. It is semi-forested, mostly hardwoods with some nemlocks. Part of the largely wooded hillside north of Dublin Lake.    Name	Dublin Conservation Commi	PPION	al	28. Significance Evaluation
12. Builder    13. Dete   30. Endangered   Yes X   No     14. Style   31. Original Site   Moved     15. Original Use   32. Major Alterations & Date     16. Present Use   17. Condition     Interior   33. Owner Questionnaire Completed     17. Candition     Interior   33. Owner Questionnaire Completed     18. Part of the largely wooded hillside north of Dublin Lake.    19. History   33. Owner Questionnaire Completed     19. Owner Questionnaire Compl	). Site Plan with North Arrow	11. Architect		
Other  13. Date  13. Date  14. Style  15. Original Use  15. Original Use  16. Present Use  17. Condition Interior Exterior  18. Description  11. 7 acre., long extended, nearly triangular lot between Old Harrisville Road and Route 101 sloping very steeply as it approaches 101. It is semi-forested, mostly hardwoods with some hemlocks. Part of the largely wooded hillside north of Dublin Lake.  2. History  Comprises the V junction of Old Harrisville Road and Lake Road North (now Rt. 101) known around the turn of the century as "The Parting of the Ways". In the late 19th century it was part of the land comprising Dublin's earliest summer complex (the Munroes, Mrs. J.S.C. Greene, Gen Crowninshield, et. al). Later acquired by Dr. George Stewart, and the Van Campens (#139-B) from whom the present owner recently purchased it.  2. Significance  Wooded hillside area on north side of Dublin Lake, identified with Parting of the Ways". A component of the visual character of the district and unchanged part of the Says". A component of the visual character of the district and unchanged part of the Says". A component of the visual character of the district and unchanged part of the Says". A component of the visual character of the district and unchanged part of the Says". A component of the visual character of the district and unchanged part of the Says". A component of the visual character of the district and unchanged part of the Says". A component of the visual character of the district and unchanged part of the Says". A component of the visual character of the district and unchanged part of the Says". A component of the visual character of the district and unchanged part of the Says". A component of the visual character of the district and unchanged part of the Says". A component of the visual character of the district and unchanged part of the Says". A component of the visual character of the district and unchanged part of the Says of the S				Primary Scenie background
13. Dete 30. Endangered 7.8 X No 14. Style 31. Original Site Moved 15. Original Use 15. Original Use 32. Major Alterations & Date 16. Present Use 17. Condition Interior 33. Owner Questionnaire Completed 18. Description 33. Owner Questionnaire Completed 19. Service 34. Description 35. Description 36. Description 37. Owner Questionnaire Completed 19. Service 37. Service 38. Description 37. Owner Questionnaire Completed 19. Service 38. Description 39. Owner Questionnaire Completed 19. Service 39. Owner Questionnaire Completed 19. Nown around the turn of the largely wooded hillside north of Dublin Lake Road North (now Rt. 101) known around the turn of the century as "The Parting of the Ways". In the late 19th century it was part of the land comprising Dublin's earliest summer complex (the Munroes, Mrs. J.S.C. Greene, Gen Crowminshield, et. al). Later acquired by Dr. George Stewart, and the Van Campens (#139-B) from whom the present owner recently purchased it.  10. Significance Wooded hillside area on north side of Dublin Lake, identified with "Parting of the Ways". A component of the visual character of the district and unchanged part of Ovel Ways". A component of the visual character of the district and unchanged part of Ovel Ovel 19. O		12. Builder		
14. Style  15. Original Use  16. Present Use  17. Condition Interior Exterior  32. Owner Questionnaire Completed   32. Major Alterations & Date  18. Description  19. Original Stell Moved   32. Major Alterations & Date  19. Owner Questionnaire Completed   33. Owner Questionnaire Completed   33. Owner Questionnaire Completed   34. Owner Questionnaire Completed   35. Owner Questionnaire Completed   35. Owner Questionnaire Completed   36. Owner Questionnaire Completed   36. Owner Questionnaire Completed   37. Owner Questionnaire Com		13. Date	·····	
15. Original Use  16. Present Use  17. Condition Interior Exerior  18. Description  19. Des				
16. Present Use  17. Condition Interior Exterior  18. Jacobi Loss of the largely triangular lot between Old Harrisville Road and Route 101 sloping very steeply as it approaches 101. It is semi-forested, mostly hardwoods with some nemlocks. Part of the largely wooded hillside north of Dublin Lake.  2. History  Comprises the V junction of Old Harrisville Road and Lake Road North (now Rt. 101) known around the turn of the century as "The Parting of the Ways". In the late 19th century it was part of the land comprising Dublin's earliest summer complex (the Munroes, Mrs. J.S.C. Greene, Gen Crowninshield, et. al). Later acquired by Dr. George Stewart, and the Jan Campens (#139-B) from whom the present owner recently purchased it.  2. Significance  Nooded hillside area on north side of Dublin Lake, identified with Parting of the Ways". A component of the visual character of the district and unchanged part of over the scenic background facing the lake.  34. Prepared by:  WLB/NC  WLB/NC		14. Style		31. Original Site □ Moved □
16. Present Use  17. Condition Interior Exterior  18. Description  18. 1. Condition Interior Exterior  19. Description  18. 7 acre., long extended, nearly triangular lot between Old Harrisville Road and Route 101 sloping very steeply as it approaches 101. It is semi-forested, mostly hardwoods with some nemlocks. Part of the largely wooded hillside north of Dublin Lake.  19. History  Comprises the V junction of Old Harrisville Road and Lake Road North (now Rt. 101) known around the turn of the century as "The Parting of the Ways". In the late 19th century it was part of the land comprising Dublin's earliest summer complex (the Munroes, Mrs. J.S.C. Greene, Gen Crowninshield, et. al). Later acquired by Dr. George Stewart, and the Van Campens (#139-B) from whom the present owner recently purchased it.  19. Significance  Nooded hillside area on north side of Dublin Lake, identified with"Parting of the Ways". A component of the visual character of the district and unchanged part of over the scenic background facing the lake.  19. Source of Information  19. Description  19. Description  20. Description  21. Description  22. Description  23. Owner Questionnaire Completed D  23. Owner Questionnaire Completed D  24. Description  25. Description  26. Description  27. Description  28. Description  28. Description  28. Description  29. Description  29. Description  29. Description  29. Description  29. Description  20. Description  21. Description  22. Description  23. Description  23. Description  24. Description  25. Description  26. Description  27. Description  28. Description  28. Description  29. Desc		15 Original Use		32
17. Condition Interior Exterior  18. Description  18. Description  19. Consistence  19. Description  19. Description  19. Description  19. Description  19. Description  19. Description  19. One extended, nearly triangular lot between Old Harrisville Road and Route 101 sloping very steeply as it approaches 101. It is semi-forested, mostly hardwoods with some nemlocks. Part of the largely wooded hillside north of Dublin Lake.  19. History  19. Description  19. Description  19. Description  19. Description  19. Description  29. De		is. Original ose		Major Alterations & Date
Interior Exterior  Description  1.7 acre., long extended, nearly triangular lot between Old Harrisville Road and Route 101 sloping very steeply as it approaches 101. It is semi-forested, mostly hardwoods with some nemlocks. Part of the largely wooded hillside north of Dublin Lake.  History  Comprises the V junction of Old Harrisville Road and Lake Road North (now Rt. 101) known around the turn of the century as "The Parting of the Ways". In the late 19th century it was part of the land comprising Dublin's earliest summer complex (the Munroes, Mrs. J.S.C. breene, Gen Crowminshield, et. al). Later acquired by Dr. George Stewart, and the Van Campens (#139-B) from whom the present owner recently purchased it.  D. Significance  Wooded hillside area on north side of Dublin Lake, identified with Parting of the Ways". A component of the visual character of the district and unchanged part of the Says". A component of the visual character of the district and unchanged part of Over the Scenic background facing the lake.  WLB/NC  WLB/NC		16. Present Use	<del></del>	
Interior Exterior  Description  1.7 acre., long extended, nearly triangular lot between Old Harrisville Road and Route 101 sloping very steeply as it approaches 101. It is semi-forested, mostly hardwoods with some nemlocks. Part of the largely wooded hillside north of Dublin Lake.  History  Comprises the V junction of Old Harrisville Road and Lake Road North (now Rt. 101) known around the turn of the century as "The Parting of the Ways". In the late 19th century it was part of the land comprising Dublin's earliest summer complex (the Munroes, Mrs. J.S.C. breene, Gen Crowninshield, et. al). Later acquired by Dr. George Stewart, and the Van Campens (#139-B) from whom the present owner recently purchased it.  Description  33. Owner Questionnaire Completed III and Road and Route 101 hardwoods with some interior in the semi-forested, mostly hardwoods with some interior interior in the semi-forested, mostly hardwoods with some interior interior in the late 101 hardwoods with some interior interior in the late 101 hardwoods with some interior interior in the late 101 hardwoods with some interior inte				
Exterior  1.1.7 acre., long extended, nearly triangular lot between Old Harrisville Road and Route 101 sloping very steeply as it approaches 101. It is semi-forested, mostly hardwoods with some nemlocks. Part of the largely wooded hillside north of Dublin Lake.  2. History  Comprises the V junction of Old Harrisville Road and Lake Road North (now Rt. 101) known around the turn of the century as "The Parting of the Ways". In the late 19th century it was part of the land comprising Dublin's earliest summer complex (the Munroes, Mrs. J.S.C. Greene, Gen Crowninshield, et. al). Later acquired by Dr. George Stewart, and the Ways Campens (#139-B) from whom the present owner recently purchased it.  2. Significance  Nooded hillside area on north side of Dublin Lake, identified with Parting of the Ways". A component of the visual character of the district and unchanged part of the scenic background facing the lake.  2. Source of Information  Dublin Town Reports (tax lists)  Allison photographic collection (Dublin Town Library)  WLB/NC				
11.7 acre., long extended, nearly triangular lot between Old Harrisville Road and Route 101 sloping very steeply as it approaches 101. It is semi-forested, mostly hardwoods with some hemlocks. Part of the largely wooded hillside north of Dublin Lake.  2. History  Comprises the V junction of Old Harrisville Road and Lake Road North (now Rt. 101) known around the turn of the century as "The Parting of the Ways". In the late 19th century it was part of the land comprising Dublin's earliest summer complex (the Munroes, Mrs. J.S.C. Greene, Gen Crowninshield, et. al). Later acquired by Dr. George Stewart, and the Van Campens (#139-B) from whom the present owner recently purchased it.  1. Significance  Wooded hillside area on north side of Dublin Lake, identified with"Parting of the Ways". A component of the visual character of the district and unchanged part of the Scenic background facing the lake.  1. Source of Information  Dublin Town Reports (tax lists)  Allison photographic collection (Dublin Town Library)	}			33. Owner Questionnaire Completed
O Significance Wooded hillside area on north side of Dublin Lake, identified with Parting of the Ways". A component of the visual character of the district and unchanged part of the scenic background facing the lake.  1. Source of Information Dublin Town Reports (tax lists) Allison photographic collection (Dublin Town Library)	Comprises the V junction of Old around the turn of the century awas part of the land comprising Greene, Gen Crowninshield, et. a	Harrisville R s "The Partin Dublin's earl l). Later ac	Road and L ng of the liest summ cquired by	ake Road North (now Rt. 101) known Ways". In the late 19th century it er complex (the Munroes, Mrs. J.S.C. Dr. George Stewart, and the
Dublin Town Reports (tax lists)  Allison photographic collection (Dublin Town Library)	O Significance Wooded hillside area on north si Ways". A component of the visua	de of Dublin l character o	Lake, ide	ntified with"Parting of the
Oublin Town Reports (tax lists)  Allison photographic collection (Dublin Town Library)	1. Source of Information			34. Prepared by:
Allison photographic collection (Dublin Town Library)				
		(Dublin Town	Library)	

Roll No.	
Picture No.	
Direction	

1. Historic Name (s)	GEORGE STEWART HOUSE (and land)				22 Map & Lot No. 6-47, 47B (34.5 acres)
Original Owner	Rev. George Stewart			23. Original Range/Lot	
oresent Name					
Stewart-Van Campen house					24. U.S.G. S. Quadrant (15'/75')
3. Owner's Name			Monadnock		
	Mr. & Mrs. Gordon Van Campen			25, UTM Reference	
4. Owner's Address	P.O. Box 242, Dublin, NH 03444			1 8 7   4 7   4 7   1   2   2   4   7   1   1   2   4   7   1   1   2   4   7   1   1   1   1   1   1   1   1   1	
5. Location	Old Harrisville Ro	oad			26. Zoning: Rural 哲 Village □
6. Open to Public	7. Visible from road		8. Ownership		27. Prehistoric Site Object
Yes No X	Yes X No		Private		Historic Site Structure
9. Local Contact/Organiza	Btion	****	Local	$\vdash$	Building X
Dublin Cons	ervation Commiss	sion	State Institutional		28. Significance Evaluation
0. Site Plan with North A	rrow	11. A	rchitect.		29. Theme
					Primary
		12. B	luilder		Secondary
					Other
		13. E			30. Endangered Yes
			1960  14. Style  Neo-Colonial  15. Original Use  Residence		No
		14. S			31. Original Site ☑ Moved □
		15. C			32. Major Alterations & Date
		16. P	resent Use	······································	
			Residence		
		17. C	Condition		7.
<b>)</b>		Interi	ior		33. Owner Questionnaire Completed ∰
,		Evto	ior Good		

surfaces, 6/6 windows, and a wide multi-paned bow window on the shingled south gable end facing the road and Dublin Lake. Along east (away from the road) is an open wooden deck, plus the main doorway (with multipaned window) enclosed in a small gabled vestibule. Across the driveway is a gabled single-story, frame 2-car garage. Set on level open area of wooded hillside. Small gabled, board-sided shed in woods to south.

The Van Campen property consists of two lots (all told 34.5 acres) of wooded hillside north of Route 101 and east of the old Harrisville Road.

#### 19. History

Built in 1960 by the late Rev. George Stewart, author and minister, who was long prominent in the Dublin summer colony, and later occupied by his widow.

(Located on site of substantial Federal Style house (demolished 1930's) owned by Harvard Professor L. B. Monroe (d. 1879), pioneer of early summer colony in early 1870's, and father-in-law of noted sculptor George Gray Barnard.)

. Significance		
Substantial "Colonial" style house of recent lake district dwellings. Recent date makes i		PHOTO over
. Source of Information	34. Prepared by:	
History of Dublin, p.	WLB/DR	`,
History of Dublin, p. Dublin Town Reports (tax lists)	WLB/DR 35. Organization	`. 

DUBLIN, NEW HAMPSHIRE: HISTORIC RESOURCES INVENTORY

37. PHOTO P. Bauhan 1/12/83

Roll No. AJ

Picture No. 28

Directiofracing Northeast, back view overlooking Lake.

(14.

VIEW FROM ROAD

a Missasia Nama (c)				Chesime Cot	
1. Historic Name (s)				22. Map & Lot No. 6 - 47A (12.2 acres)	
				23. Original Range/Lot	
°resent Name MARIETTA DEWEY LAND	(no b	uildinas)		24. U.S.G. S. Quadrant (15'/75')	
3. Owner's Name	Monadnock				
Mrs. Marietta Dewey	25, UTM, Reference				
4. Owner's Address	1 1 8 7 1 1 1 1 4 7 1 1 1				
23 Chemin des Etraubl, 1213 Onex	, Gene	va, Switzerland		Zone Easting Northing	
5. Location				26. Zoning: Rural	
Old Common Road (nor	th sid	<del></del>			
5. Open to Public 7. Visible from road 7. Visible from Yes X No.		8. Ownership Private	$\begin{bmatrix} x \end{bmatrix}$	27. Prehistoric Site Object Historic Site Structure	
Yes No X Yes X No 9. Local Contact/Organization		Local		Historic Site Structure  Building	
Dublin Conservation Commis	eeion	State		28. Significance Evaluation	
Dublin Conservation Commit	221011	Institutional			
0. Site Plan with North Arrow	11. A	Architect		29. Theme	
	<u> </u>			Primary Seenie background	
	12. E	Builder		Secondary	
				Other	
	13. 0	Date		30. Endangered Yes X	
	14. 5	ityle		No 31. Original Site  Moved	
	14.5	,,,,,,,,,,,,,,,,,,,,,,,,,,,,,,,,,,,,,,,		31. Original Site D. Moved D.	
	15. C	Original Use		32. Major Alterations & Date	
	16. P	resent Use		1	
				4	
	1	Condition			
		Interior Exterior		33. Owner Questionnaire Completed □	
Common Road and Rte. 101. The 1 hilside north of Dublin Lake and			cky a	and ledge. Part of the wooded	
<u>-</u>					
9. History					
20 Significance					
Steep rocky hillside tract, part part of the visual quality of th cance.					
Source of Information	<del> </del>			34. Prepared by:	
A. Source of Information				1.	
Dublin Town Reports (tax lists)				WLB/NC	
				35. Organization	
•					
				36. Date	
				2/23/83	

Roll No.	· · · · · · · · · · · · · · · · · · ·
Picture No.	
Direction	

		22. Map & Lot No. 15 - 14 (.63 acres)	
		23. Original Range/Lot	
oresent Name  MADY VOING TAND	24. U.S.G, S. Quadrent (15'/75')		
MARK YOUNG LAND 3. Owner's Name	Monadnock		
Mark & Rebecca Y	oung	25, UTM, Reference	
4. Owner's Address	1   8   7		
1694 Beacon Street, Brookline	, MA 02146	Zone Easting Northing	
5. Location		26. Zoning: Rural □ Village □	
Old Common Road, (Nor			
i. Open to Public 7. Visible from road  Yes No X Yes X No		Z7. Prehistoric Site Object  Historic Site Structure	
9. Local Contact/Organization	Local	Building	
Dublin Conservation Comm	ļ	28. Significance Evaluation	
Busin donser va dron donni.	Institutional		
). Site Plan with North Arrow	11. Architect	29. Theme	
		Primary Scenic background	
	12. Builder	Secondary	
	13. Date	Other  30. Endangered Yes	
	13. Date	30. Endangered Yes	
	14. Style	31. Original Site  Moved	
	15. Original Use	32. Major Alterations & Date	
•			
	16. Present Use		
	17. Condition		
	Interior	22 Ourse Oursell	
Small (.06 acres) steep, rectan		hard woods with no buildings. It Town Cemetery.	
Small (.06 acres) steep, rectan	gular parcel, mostly of	hard woods with no buildings. It	
8. Description Small (.06 acres) steep, rectan fronts on the Old Common Road a	gular parcel, mostly of	hard woods with no buildings. It	
Small (.06 acres) steep, rectan fronts on the Old Common Road a	gular parcel, mostly of	hard woods with no buildings. It	
Small (.06 acres) steep, rectan fronts on the Old Common Road a	gular parcel, mostly of	hard woods with no buildings. It	
Small (.06 acres) steep, rectan fronts on the Old Common Road a	gular parcel, mostly of	hard woods with no buildings. It	
Small (.06 acres) steep, rectan fronts on the Old Common Road a	gular parcel, mostly of	hard woods with no buildings. It	
Small (.06 acres) steep, rectan fronts on the Old Common Road a	gular parcel, mostly of	hard woods with no buildings. It	
Small (.06 acres) steep, rectan fronts on the Old Common Road a	gular parcel, mostly of	hard woods with no buildings. It	
Small (.06 acres) steep, rectan fronts on the Old Common Road a	igular parcel, mostly of cross (north) from the	hard woods with no buildings. It Town Cemetery.	
Small (.06 acres) steep, rectan fronts on the Old Common Road a  9. History  0. Significance  Small steep wooded lot, north o	gular parcel, mostly of cross (north) from the	hard woods with no buildings. It Town Cemetery.  rt of the visual character	
Small (.06 acres) steep, rectan fronts on the Old Common Road a  9. History  0. Significance  Small steep wooded lot, north o	gular parcel, mostly of cross (north) from the	hard woods with no buildings. It Town Cemetery.  rt of the visual character nificance.	
Small (.06 acres) steep, rectan fronts on the Old Common Road a  9. History  0. Significance  Small steep wooded lot, north o	gular parcel, mostly of cross (north) from the	hard woods with no buildings. It Town Cemetery.  rt of the visual character nificance.	
Small (.06 acres) steep, rectanger fronts on the Old Common Road and acres of the Old Common Road and acres of the district, and unaltered Source of Information	gular parcel, mostly of cross (north) from the	hard woods with no buildings. It Town Cemetery.  rt of the visual character nificance.  photo over  34. Prepared by:	
Small (.06 acres) steep, rectanger fronts on the Old Common Road and acres of the Old Common Road and acres of Information steep, rectanger and acres of Information steep.	gular parcel, mostly of cross (north) from the	hard woods with no buildings. It  Town Cemetery.  rt of the visual character nificance.  34. Prepared by: WLB/NC	
Small (.06 acres) steep, rectanger fronts on the Old Common Road and acres of the Old Common Road and acres of the district, and unaltered Source of Information	gular parcel, mostly of cross (north) from the	hard woods with no buildings. It Town Cemetery.  rt of the visual character nificance.  photo over	
Small (.06 acres) steep, rectanger fronts on the Old Common Road and a steep.  9. History  C. Significance  Small steep wooded lot, north of the district, and unaltered	gular parcel, mostly of cross (north) from the	hard woods with no buildings. It  Town Cemetery.  rt of the visual character nificance.  34. Prepared by: WLB/NC	

37. PHOTO	
Roll No.	
Picture No.	
Direction	·

Cheshire County

1. Historic Name (s)		22. Map & Lot No. 6 - 46, 46A (6.3 acres in dist.
Original Owner	23. Original Range/Lot	
Oresent Name	( 1 1111 )	25. Oliginal Halige/Lot
"SPUR HOUSE" land	24. U.S.G. S. Quadrant (15'/75')	
3. Owner's Name  John Sewall/Patricia Sewall Mann		Monadnock
4. Owner's Address		25. UTM Reference
	, McLean, VA 22101	1   8   7       4   7       1     2   1   1     1     1     1     1     1     1     1     1     1     1     1     1     1     1     1     1     1     1     1     1     1     1     1     1     1     1     1     1     1     1     1     1     1     1     1     1     1     1     1     1     1     1     1     1     1     1     1     1     1     1     1     1     1     1     1     1     1     1     1     1     1     1     1     1     1     1     1     1     1     1     1     1     1     1     1     1     1     1     1     1     1     1     1     1     1     1     1     1     1     1     1     1     1     1     1     1     1     1     1     1     1     1     1     1     1     1     1     1     1     1     1     1     1     1     1     1     1     1     1     1     1     1     1     1     1     1     1     1     1     1     1     1     1     1     1     1     1     1     1     1     1     1     1     1     1     1     1     1     1     1     1     1     1     1     1     1     1     1     1     1     1     1     1     1     1     1     1     1     1     1     1     1     1     1     1     1     1     1     1     1     1     1     1     1     1     1     1     1     1     1     1     1     1     1     1     1     1     1     1     1     1     1     1     1     1     1     1     1     1     1     1     1     1     1     1     1     1     1     1     1     1     1     1     1     1     1     1     1     1     1     1     1     1     1     1     1     1     1     1     1     1     1     1     1     1     1     1     1     1     1     1     1     1     1     1     1     1     1     1     1     1     1     1     1     1     1     1     1     1     1     1     1     1     1     1     1     1     1     1     1     1     1     1     1     1     1     1     1     1     1     1     1     1     1     1     1     1     1     1     1     1     1     1     1     1     1     1     1     1     1     1     1     1     1     1     1     1     1     1     1     1     1     1     1     1     1     1     1     1     1     1     1     1
5. Location	.1 .1 \	26. Zoning: Rural ☑ Village □
Old Common Road (	<del></del>	· ·
6. Open to Public 7. Visible from roa  Yes No X Yes X N		27. Prehistoric Site Object  Historic Site Structure
9. Local Contact/Organization	Local	Historic Site Structure Building
Dublin Conservation Comm		28. Significance Evaluation
	Institutional	
10. Site Plan with North Arrow	11. Architect	29. Theme
	12. Builder	Primary Natural buckground Secondary
	12. Builder	Other
	13. Date	30. Endangered Yes
		No
	14. Style	31. Original Site D Moved D
	15. Original Use	32. Major Alterations & Date
		Wajor Arterations & Buto
	16. Present Use	
	17. Condition	· · · · · · · · · · · · · · · · · · ·
	Interior	and Owner Owner to
	Exterior	33. Owner Questionnaire Completed
Common Road. A Gateposts on each on either side of driveway, bu	h side of driveway	the Old Town Pound and it borders the Old y. Triangular in shape. (Comprises 2 lots amily.)
19. History		
20 Ci-lii-		
character, and within 1000 ft.	easement perimet	strict compatible with its visual er. The land remains unaltered, over
. Source of Information		34. Prepared by:
Dublin Town Reports (tax lists	3)	WLB/NC/DW .
		35. Organization
		36. Date 2/23/83

Roll No.	
Picture No.	
Direction	

Cheshire	Counts
Chesune	Count

1. Historic Name (s)	COOLIDGE HOUSE		22. Map & Lot No. 6 - 49	
Original Owner	Harriet Crowninshield	23. Original Range/Lot		
ent Name	MOSTLY HALL	V - 12 - 7		
3. Owner's Name		24. U.S.G. S. Quadrant (15'/75')  Monadnock		
o. owner s realis	Franklin & Mary Ellen Moore		25, UTM, Reference	
.4. Owner's Address			1   8   7   3   8   5   7     4   7   5   5   0	7
5. Location	Old Harrisville Road	(east side)	26. Zoning: Rural ⊠ Village □	
6. Open to Public	7. Visible from road	8. Ownership	27. Prehistoric Site Object	
Yes No X	Yes X No	Private	Historic Site Structure	
9. Local Contact/Organiz		Local	Building X	
Dublin Cons	servation Commiss	ion State	28. Significance Evaluation	
		11. Architect	29. Theme	
		Charles A, Platt	Primary Architecture	
		12. Builder	Secondary Summer colony	
			Other	
		13. Date	30. Endangered Yes	
		1900	No X	
	1	14. Style	31. Original Site ⊠ Moved □	
		Georgian Revival		
•		15. Original Use	32. Major Alterations & Date	
		Summer cottage		
•		16. Present Use		
•		Residence	4	
		17. Condition		
		Interior good	33. Owner Questionnaire Completed 🙊	
large sca 6/6 windows pergolas at Across the stable" (bu gable roof. I	ale, 2 1/2-story, hips. A recessed column teach end and forms driveway on the nort at on separate lot, s	ed arcade across the west a long verandah. Pergola h is a long 1 1/2-story i see 140-A). At rear of ho	house with overhanging cornice at facade culminates in projecting a extends around south side frame studio-dottage called "Barnbuse is 2-car clapboard garage with gardens on south and east, and	_
19. History				
See contin	uation sheet			
20. Significance				
		e probably designed by Charles as the Westwerth Card		ното
			ner House (1/64) in Ports-	over
		y, Gen. Caspar Crowninshi		>
21. Source of Information	ı		34. Prepared by:	
See contin	uation sheet		WM/WLB	

35. Organization

12/78 & 9/26/80

36. Date

DUBLIN, NEW HAMPSHIRE: HISTORIC RESOURCES INVENTORY

37. PHOTO LUCY 8HONY. AUG., 1980

Roll No. H

Picture No. 5

Direction FACING NORTH - BARBEN SIPE

I verify that the appearance of this structure has not changed since the photo was taken.

Ulf Baulou 4/83

SOUTH ELEVATION

PHOTO 1. SHOWK 8/80 H-7 FACING EAST

1.0

#### **CONTINUATION SHEET**

#### 19. History

Harriet Crowninshield (Mrs. David H. Coolidge and later - after 1900 - Mrs. Isaac Norris) built the present house in 1900 to replace the remodeled farmhouse on this site, which had burned in 1898. In that year Mrs. Norris (1871-1905) inherited the property which had been part of the extensive farm-estate of her father, summer colony pioneer Gen. Caspar Crowninshield (d. 1896).

Although plans have not been located, it is a firm tradition of the owners, past and present, that the designer was Charles A. Platt (1861-1933) architect of 3 or 4 other Dublin houses and leading American exponent of the Georgian Revival. House certainly bears characteristics of Platt's work.

Among subsequent owners were Gen. Crowninshield's granddaughter Constance Coolidge Atherton until 1927, war correspondent and inventor Jasper Whiting (1868-1941), W.P. Brown, and Mr. & Mrs. Robert Steinert of Boston.

Before the Crowninshields purchase of the old farmhouse in 1878, it was known as the Hayward place, occupied for nearly a century by the family of Joseph Hayward who settled here in 1781.

#### 21. Source of Information

History of Dublin, pp. 647, 648

<u>Peterborough Transcript</u>, 11/3/1898, 6/7/1900, 11/3/03, 8/14/1941

<u>Dublin Garden Club</u>, pamphlet, 7/30/63

#### **CONTINUATION SHEET**

"BARNSTABLE (6 - 49 - A, 3 acres)

Owners: Same as #140, but on separate lot.

Georgian Revival Barn, in good condition, now Guesthouse, built c. 1900 by Mrs. Harriet Crowninshield Cooledge Norris.

#### 18. Description

Set just north of #140 close to road. 1-1/2-story frame Georgian Revival studio-cottage, once a farm building and converted to residential use in early 1900's. "Novelty" siding, 6/6 windows, and a wide-eaved hipped roof (exposed rafters), with hipped roof dormers on all sides except the south, where there is a wall dormer with paned glass doors opening onto a small metal balcony above a wide barn door. The front doorway (facing road on west) is glazed and surrounded by large top and sidelights, framed by paneled pilasters and a triangular shaped lintel.

#### 20. Significance

Attractive, modest Georgian Revival building converted to residential use, and associated with Crowninshield family, pioneers in the Dublin summer colony.

#### 21. Source of information

34. Prepared by:

Same as #140

DR/WLB

1/3/83

PHOTO
DPW 9/81
91653
#2
FACING NORTHEAST

FRONT

# NON-CONTRIBUTING DUBLIN, NEW HAMPSHIRE: HISTORIC RESOURCES INVENTORY

DLD 140-B

Cheshire County

1. Historic Name (s)		22. Map & Lot No.		
Original Owner	6-51 (18 acres)  23. Original Range/Lot			
Present Name Steinert House				
3. Owner's Name		24. U.S.G. S. Quadrant (15'/75')  Monadnock		
Mrs. Lucy P. C. Steinert		25, UTM Reference		
4. Owner's Address PO Box 164, Dublin, NH 03444  5. Location Old Harrisville Road		1   8   7       4   7		
		26. Zoning: Rural ⊠ Village □		
6. Open to Public 7. Visible from road	[	27. Prehistoric Site Object		
Yes No X Yes X No	Private X	Historic Site Structure		
9. Local Contact/Organization	Local	Building X		
Dublin Conservation Commi	Ission State Institutional	28. Significance Evaluation		
10. Site Plan with North Arrow	11. Architect	29. Theme		
		Primary		
	12. Builder	Secondary		
	13. Date 1.074	30. Endangered Yes		
	1974	No X		
	14. Style	31. Original Site  Moved		
	Modern "Techbuilt			
	Residence	32. Major Alterations & Date		
	16. Present Use	-		
	Residence			
	17. Condition			
	Interior Good	33. Owner Questionnaire Completed 🛭		
<del></del>	e north wing. Vertical woo	cony extends along the north side oden siding, modern windows and		
	d. (Mrs. Steinert's mother	(140) d sold her former residence, The r, Mrs. Guy Currier, was a founder rly 1920's.)		
20. Significance				
Well-kept, substantial contempo earlier lake district architect		scale and setting to  PHOTO  OVER		
21. Source of Information		34. Prepared by:		
Dublin Town Reports (tax lists	)	WLB/DR		
Dantin Town Noborgo (our Tropo	•	35. Organization		
		26 Date		
		36. Date 1/10/83		

37. PHOTO B. HARRIS 4/83

Roll No.

AN

Picture No 20

Direction

FACING NORTH

SIDE VIEW
(Road is on right - out of proture)

	DUBLIN, NEW HAI	MPSF	HIRE: HISTORIC RESC	OURC	ES INVENTORY Cheshire County
1. Historic Name (s)	SILSBEE HOUSE/THORNEHILL				22. Map & Lot No. 6 - 53
Original Owner	Prof. Henry Rolfe			23. Original Range/Lot VII - 12 - 3	
Present Name	"THORNEHILL"			24. U.S.G. S. Quadrant (15'/75')	
3. Owner's Name				Monadnock 25, UTM, Reference	
4. Owner's Address		1 8 7 3 8 2 5 4 7 5 5 8 4			
5. Location	Dublin, N.H. 03444	<del></del>			Zone Easting Northing  26. Zoning: Rural ⊠ Village □
6. Open to Public	Old Harrisville Roa 7. Visible from road	ıd	8. Ownership		27. Prehistoric Site Object
Yes No X	X Yes X No Private X		Historic Site Structure		
9. Local Contact/Organi Dublin Con	<sub>Ization</sub> servation Commiss	ion	Local State		Building X  28. Significance Evaluation
10. Site Plan with North			Institutional	니	29. Thems
To. Site Flan With Hore	Arrow				Primary Arts & Publishing
		12. [	Builder 		Secondary Architecture Other Summer colony
		13. [	1887, 1913		30. Endangered Yes
		14. S	Style Renaissance Reviv	al	31. Original Site ∰ Moved □
		15. (	Original Use Residence		32. Major Alterations & Date
			resent Use		1981 - Remodeling by Architect Richard Monahon
<b>A</b>			Residence/Studio		
		Inter	-		33. Owner Questionnaire Completed &
18. Description		Exte	nor good		
See continua	tion sheet.				
19. History			.,, <u>,,,,,,,,,,,,,,,,,,,,,,,,,,,,,,,,,,</u>		
See continua	tion sheet.				
seen also at academic, ar educators He and publishe Remodelin	Loon Point (112), Fitistic and literary enry and Alfred Rolfe er Robb Sagendorph, v	umpe trace, are	elly Studio (104) ditions of Dublin stists Martha Sil founded Yankee ma	, et in sbee gazi	Dublin architecture as . al. Identified with its association with and Beatrix Sagendorph, ne here. hard Monahon, done in
21. Source of Information History of D Peterborough	n Oublin, pp. 651-2, 89 Transcript, 9/15/18	887,			34. Prepared by: WI.B/WM
	America, 1916-17 (F Allison, p. 88.	Rolfe	e).		35. Organization
American Art	Annual, Vol. XXVI. R. Sagendorph), 7/4/	70		}	36. Date 12/20/78

37. PHOTO DPW 5/81

Roll No.

63570

Picture No. Direction

世 10 Facing Northwest

I verify that the appearance of this structure has not changed since the photo was taken.

What Bace Care 4/83

FRONT ELEVATION - FACING ROAD

W.L. BAUHAN 4/83 AP-6 FACING SCUTH

"OLD HOUSE" NOW WING

#### 18. Description

Actually two connected gabled houses, consisting of large 3-story front section and small 1-1/2-story wing, set on wooded hillside near the road, with open view at the back toward Monadnock and the lake. The front block (c. 1913) is a square, stucco-covered house with a neo-classical Italianate flavor. It has pairs of 6/6 windows, over-hanging eaves front and rear, columned porch along south side and a studio on the 3rd floor. Set back from it on the north is the original narrow clapboarded 1887 house, with double gabled dormer, and 2/2 windows, 3 of them set into the main gable. The wing was recently remodeled (1981). To the north, across the driveway, is a recent 1-story clapboarded 2-car garage, and nearby is a small unpainted wooden gazebo with 1/1 windows.

Except around the house, the property is heavily wooded and extends south along the west side of the Old Harrisville Road, where there stands near the road a small shingled rectangular stable with a small shingled cupola -- in very poor condition.

#### 19. History

The older frame section was built (or rebuilt) in 1887 by classical scholar and author Henry W. Rolfe (b. 1858), professor of Greek at Stamford and lecturer at Oxford University (England), and after 1903 owned by his brother Alfred G. Rolfe, headmaster of the Hill School.

The house is on the site of the early 19th century Henry Kendall farmhouse, some of which may have been incorporated in the 1887 building.

The main block was built c. 1913 as a studio-summer residence by Boston artist Martha Silsbee (1859-1928), cousin of Corinna Lindon Smith's (see #112), whose Italianate styles at Loon Point may have influenced the style of this house.

Purchased in 1931 by Robb Sagendorph, founder of Yankee magazine and publisher of the Old Farmer's Almanac, who with his wife, painter and illustrator Beatrix Sagendorph (b. 1900), converted it to a year-round residence. They used the house as the business location of Yankee when it was started in 1935.

Smaller frame additions and sheds were torn down 1981 when the frame section was remodeled by architect Richard Monahon (see #82, 99, et.al.).

1. Historic Name (s)			
The state of the s			22. Map & Lot No. 6 - 52 (15 Acres in district)
Original Owner			23. Original Range/Lot
Present Name SAGENDORPH LAND (no buildings)			
3. Owner's Name			24. U.S.G. S. Quedrent (15'/75')  Monadnock
BTS Trust, c/o Lorna Trowbridge		25, UTM,Reference	
4. Owner's Address PO Box A, Dublin, NH 03444		1 8 7     4 7	
5. Location	willo Dood (occ		26. Zoning: Rural D Village D
<del></del>	ville Road (eas	8. Ownership	27. Prehistoric Site Object
Yes No X Yes		Private	X Historic Site Structure
9. Local Contect/Organization		Local	Building
Dublin Conservatio	n Commission	State Institutional	28. Significance Evaluation
. Site Plan with North Arrow	11. /	Architect	29. Theme
	12.1	Builder	Primary Scenic - VISUA
	12. 6	bullder	Secondary
	13. 0	Date	30. Endangered Yes
			No
	14. 5	Style	31. Original Site □ Moved □
	15. (	Original Use	32. Major Alterations & Date
	16. F	Present Use	
	17. (	Condition	
	Inter	rior	33. Owner Questionnaire Completed □
·	Exte	rior	
rectangular.	Ociay (#133) a	ind A. B. Wolle	(#142) properties. It is approximately
3 History			
9. History Part of the large Crown by Robb Sagendorph, fou			late 19th century. Later acquired
Part of the large Crown by Robb Sagendorph, four This property is addres	nder of Yankee sed separately	magazine. from Thornehill	(#141) because it is separated by
Part of the large Crown by Robb Sagendorph, fou This property is addres the Old Harrisville Roa	nder of Yankee sed separately	magazine. from Thornehill	(#141) because it is separated by
Part of the large Crown by Robb Sagendorph, four This property is address the Old Harrisville Road O. Significance	nder of Yankee sed separately d, and listed b	magazine.  from Thornehill by the town as a	(#141) because it is separated by
Part of the large Crown by Robb Sagendorph, four This property is address the Old Harrisville Road D. Significance	nder of Yankee sed separately d, and listed b	magazine.  from Thornehill by the town as a	(#141) because it is separated by separate lot.  e Crowninshield estate) that
Part of the large Crown by Robb Sagendorph, four Phis property is address the Old Harrisville Road Co. Significance  A large tract of woods contributes to the distributes to the distributes.	nder of Yankee sed separately d, and listed b and swampland (rict's visual a	magazine.  from Thornehill by the town as a	(#141) because it is separated by separate lot.  e Crowninshield estate) that acter, and has remained unaltered. over
Part of the large Crown by Robb Sagendorph, four Phis property is address the Old Harrisville Road O. Significance A large tract of woods contributes to the distance	nder of Yankee sed separately d, and listed b and swampland (rict's visual a	magazine.  from Thornehill by the town as a	(#141) because it is separated by separate lot.  e Crowninshield estate) that acter, and has remained unaltered over over with the walkers over the walkers over with the walkers over th
Part of the large Crown by Robb Sagendorph, four This property is address the Old Harrisville Road O. Significance  A large tract of woods contributes to the dist	nder of Yankee sed separately d, and listed b and swampland (rict's visual a	magazine.  from Thornehill by the town as a	(#141) because it is separated by separate lot.  e Crowninshield estate) that acter, and has remained unaltered. over

36. Date

2/23/83

# DUBLIN, NEW HAMPSHIRE: HISTORIC RESOURCES INVENTORY 37. PHOTO Roll No. Picture No.

Direction


DUBLIN, NEW HAI	MPSHIKE: HISTORIC RESOUR	CLES INVENTORY Cheshire Coun
1. Historic Name (s) HOLY WELLS/MONADNOCK		22. Map & Lot No. 6 - 54
iginal Owner Mrs. Edward Frothing	nam	23. Original Range/Lot
resent Name HIGH WELLS		VII = 12 = 1  24. U.S.G. S. Quadrant (15'/75')
3. Owner's Name		Monadnock
Albert B. & Beatrice 4. Owner's Address		25. UTM Reference 1   8   7   3   8   3   2   4   7   5   5   9   8
28 Bradbury St., Caml	bridge, Mass. U2138	Zone Easting Northing
5. Location Old Harrisville Road		26. Zoning: Rural ∰ Village □
Open to Public 7. Visible from road	8. Ownership	27. Prehistoric Site Object
Yes No X Yes No X	X	Historic Site Structure
9. Local Contact/Organization	Local	Building X
Dublin Conservation Commiss	sion State Institutional	28. Significance Evaluation
). Site Plan with North Arrow	11. Architect	29. Theme
		Primary Architecture
	12. Builder	Secondary Summer colony Other
	13. Date 1899	30. Endangered Yes
		No X
	14. Style Shingle	31. Original Site ⊠ Moved □
	15. Original Use Summer dwelling	32. Major Alterations & Date
	16. Present Use Summer & pa	· · ·
	tial year-round dwelli	
	Interior	22. Owner Questionneits Constitut 19
	Exterior Excellent	33. Owner Questionnaire Completed 3
Gothic arch interior doors. Forma riage house features cupola. Loca Mt. Monadnock to south.	tures 1 1/2 story oval 1 1 terrace and gardens o	n south side. Complimentary car- noramic view of Dublin Lake and
9. History		· *
See continuation sheet		
•		
20. Significance Notable example of Shingle style "	'summer cottage" in mann	ner of great New England
watering places, complete with pic		
materials. Used as German Embassy		
van Renssalaer, author, critic and		1 0.0
<b>A</b>		-
arce of Information		34. Prepared by: WM/WLB
History of Dublin, p. 652	7 1000	
G. W. Cooke, New England Magazine,		TF. Oversleeden
Dublin Garden Club, "Open house" p Peterborough Transcript, 4/24/07,	<del>-</del>	35. Organization
Carpenter's slip dated 1899.	3, 30, 31	36. Date
		12/20/70 c 0/25/00

37. PHOTO L. ShowK 8/79

Picture No. 20,
Direction FACING NOTH

I verify that the appearance of this structure has not changed since the photo was taken.

What saukau 4/83



BACK SIDE - FACING LAKE 2 MT.

Photo: DPW 10/81 63570 # 6 FACING EAST

FRONT, FROM DRIVEWAY

#### 19. History

The house was built in 1899 by Eugenia (Mrs. Edward) Frothingham of Boston, who called it "Monadnock Hall," and designed by an architect as yet unidentified. (On a slip found under a corner shingle is inscribed "August 29, 1899, John E. Rickham, 19 Kendal St., Brookline, Mass."--possibly the builder.) Mrs. Frothingham (d. 1925) leased it to summer tenants including Count Speck von Sternberg, German ambassador to the U.S., (1907 and possibly other seasons), and Mrs. Schuyler van Renssalaer (1851-1934), noted author, a biographer of H. H. Richardson, an occupant for several summers after 1900. Caroline E. G. (Mrs. Theodore) Schurmeier of St. Paul, Minn., (owner 1925-52), who was a former summer tenant and called the house "Holy Wells," did extensive road, terrace and garden renovations. The present owners remodeled the kitchen, servants' wing (1956) and carriage shed (1973) in a sympathetic manner. Present owner, since 1952, is prominent Boston attorney and a trustee emeritus of National Trust for Historic Preservation. The house derives its name in part from the many dug wells on the ridge.

#### 18. Description (continued)

The 1-1/2 story carriage house (now garage with apartment above) is in same style and materials as house with overhanging gable and roof, 2 sliding garage doors, large balconies, "palladian" type window in gable, and long low shed dormer with gabled ends. The splayed cupola is surmounted by flared round cap and weathervane.

Gardens, on the south, were originally installed in 1899, and later (1920's) terraces and walls were built on different levels. The upper level consists of a formal rose garden with statuary, from which steps lead down through an allée to a gazebo, now covered with vines. The walled gardens are primarily herbaceous, but also contain some unusual tall and exotic grasses.

The surrounding land is sloping hillside, heavily wooded with hardwoods and pines, and the long winding driveway is bordered by old stone walls and evergreens.

Photo: DPW 9/81 63570 # 8 FACING Northeast

TO F 1707 TO 1 A 1707 L 1		* * * * * * * * * * * * * * * * * * *	DECOID OF	* ** ** *** ****
DUBLIN, NEW	HAMPSHIKE	· HISTORIC		CINIMEDITING
DODLIN, INLIN	T 1 L 7 1 A 1 T 1 T 1 T 1 T 1 T 1 T 1 T 1 T 1 T			, ,, , , , , , , , , , , , , , ,

	DOBLIN, NEW HAMI SI	IIRE. HISTORIC RESOURCE	LES HAVERATORT Che	eshire County
1. Historic Name (s) RANI	D PLACE		22. Map & Lot No.	
Hari	ry Seaton Rand		6 - 55 & 6 -	56
Original Owner DOLL		· · · · · · · · · · · · · · · · · · ·	23. Original Range/Lot	•
Sent Manie			VII - 12 - 2  24. U.S.G. S. Quadrant (15'/75')	
Jwner's Name	·		Monadnock	
Fred	drick M. & Justine A.	Eaton	25, UTM, Reference	
A. Owner's Address Old	Harrisville Rd., Dub	olin, N.H. 03444	1   8   7   3   8   0   7   4   7	1   5   5   9   7
5. Location Old	Harrisville Road		26. Zoning: Rurah∑k Village □	
6. Open to Public	7. Visible from road	8. Ownership	27. Prehistoric Site Object	
Yes No X	Yes X No	Private	Historic Site Structure	1
9. Local Contact/Organization		Local	Building X	
Dublin Conserv	vation Commission	State Institutional	28. Significance Evaluation	
1	11.	Architect	29. Theme	
		Kilham & Hopkins	Primary Architecture	<del></del>
	12.	Builder	Secondary	
	<u></u>	Harry Mason	Other	
	13.	Date	30. Endangered Yes	
	14	1917-18 Style	31. Original Site □ Moved □	<del></del>
		Georgian Revival	on original one of moved in	
	15.	Original Use	32. Major Alterations & Date	
•		Summer Residence		
	16.	Present Use		
		Residence		
		Condition		
	Inter		33. Owner Questionnaire Completed 図	
18. Description		rior Excellent		<del></del>
large, brick Ge alternate betwe dominating, and dormers of the and west. Sout	eorgian Revival house en 1 1/2 and 2 storied the 2-story section. lower roofline. The cheast of the house is close to the road.	es. The whole is slat s are hipped-roofed, a house is set on a hil s a l 1/2-story brick	grlier period barn.  g plan, the five parts of water-roofed with 6/6 windows a treatment echoed in the hallside with views to the sorgate house built in identification (flemish bond), slate (See continuation sheet.	pre- ipped uth cal -roofed
19. History				
		•		
See continuatio	n sheet			
			,	
		· ••		
20. Significance				
portioned, by n inspiration that last substantia Small, well-pre	oted Boston architect In American "Colonial I houses built in the	tural firm of Kilham & ," but clearly early 2 e heyday of the Dublin iod barn, in vernacula	er style, contributing to	PHOTO Over
21. Source of information		•	34. Prepared by:	

See continuation sheet

34. Prepared by:

WM/WLB

35. Organization

36. Date 12/24/78 & 11/22/80

37, PHOTO, L. SHONK 8/79

H
15
FACING SOUTHWEST

I verify that the appearance of this structure has not changed since the photo was taken.

WARRANCE 4/63

MAIN HOUSE - FRONT

I verify that the appearance of this structur
has not changed since the photo was taken,

Whishulau 4/85

PHOTO
P.BAUHAN 1/12/83
AJ
27
FACING NORTHWEST

GATEHOUSE - FRONT

## DUBLIN, NEW HAMPSHIRE: HISTORIC RESOURCES INVENTORY **CONTINUATION SHEET**

#### 19. History

Designed in 1917 by Boston architects Kilham & Hopkins and built by local contractor Harry F. Mason as a summer residence for Harry Seaton Rand of Boston. Walter H. Kilham (1868-1948) and his partner James Hopkins were the designers of Radcliffe College buildings (1910), Waltham City Hall (1915), and the Atlantic Monthly building (1919). Formerly on this site was an early farmhouse remodeled in 1889 as a summer cottage by Keene, N.H. physician Dr. H.K. Faulkner, father of Ellen Faulkner, head of Milton Academy, and uncle of muralist Barry Faulkner.

Acquired in 1951 by the present owners, New York attorney Fredrick M. Eaton, former counsel to the War Production Board and chairman of the U.S. delegation to the 1960 Disarmament Commission, and his wife, granddaughter of Daniel Catlin (builder of the present Blagden house, #133, 1890).

#### 21. Source of Information

History of Dublin, p. 652 Peterborough Transcript, 1/4/1917 Withy, Biog. Dict. of Am. Architects, pp. 342-3. Faulkner, Barry, Sketches from an Artist's Life Who's Who in America, 1968-69 (F.M. Eaton)

#### Description (continued) 18.

Extending south from the symmetrical 3-bay facade, is a slightly lower wing with alow shed-type projection on front, 2-car garage at the back and wooden balcony on the south gable. Front paneled door with full sidelights beneath gabled porch with arched opening. Above are long shed dormers (on both east and west).

FAULKNER-EATON BARN (Part of Rand-Eaton property #143)

Vernacular Victorian period extended-plan farm building consisting of a 1-1/2 story main barn, clapboarded with shingling in the gables and a small cross gable (with loft doors) above the main barn door, connected by a 1-story boarded woodshed (with 3 open bays) to a smaller 1-1/2 story clapboarded barn. 6/6 windows in main barn. Nearby is a small single-story stone wellhouse with a gable roof. Barn-carriage house, built c. 1889 by Dr. H. K. Faulkner, Keene, N.H. physician,

who owned the summer cottage that previously stood on the site of the present Silsbee house (#141).

PHOTO OVER ->

PHOTO: P. BAUHAN 1/12/83

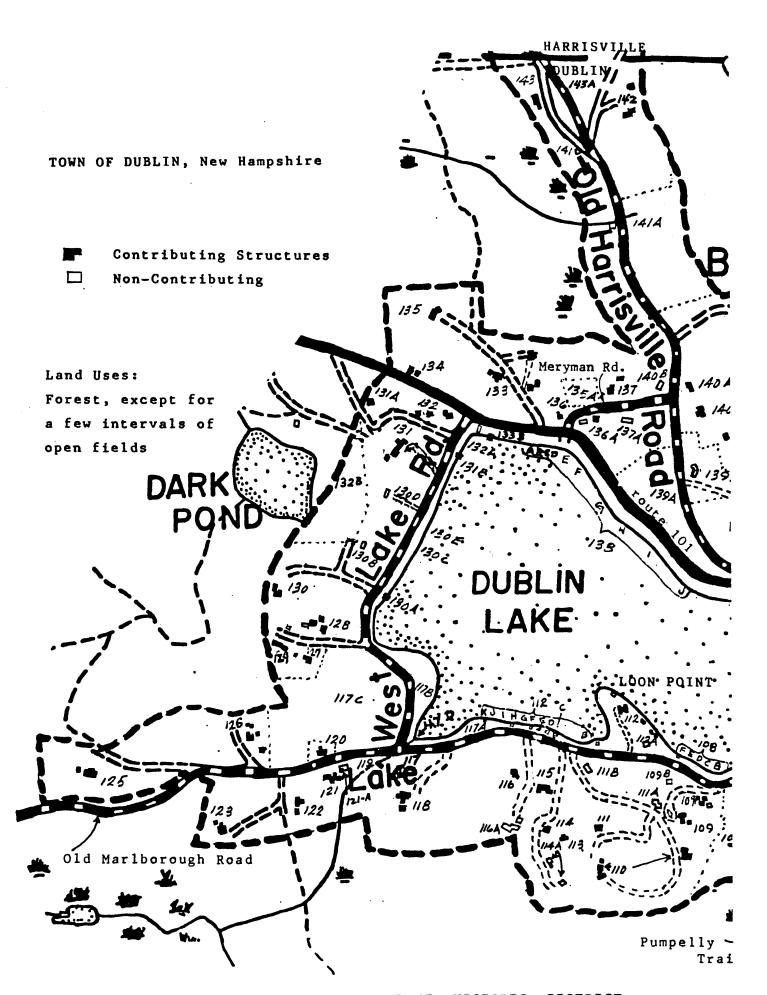
AJ 26

FACING SOUTHWEST

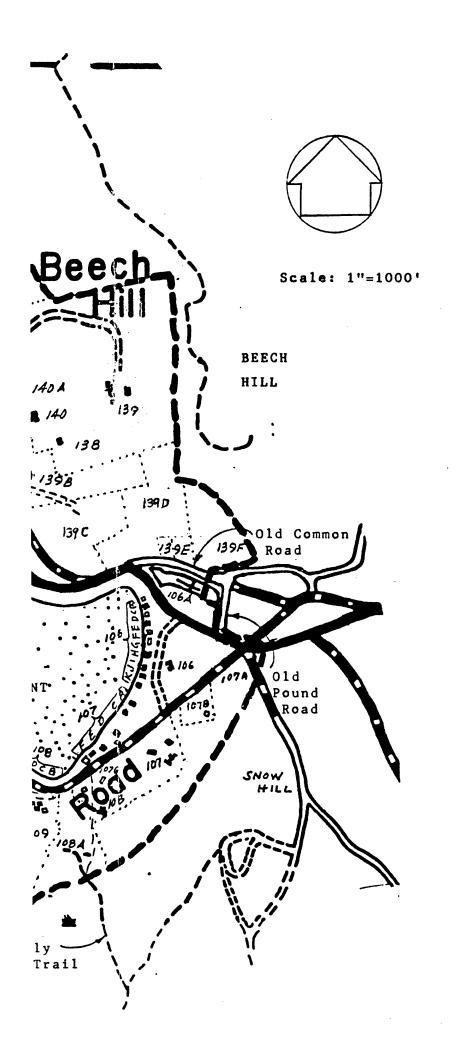
FRONT OF BARN

d Heavis Name (2)				<del></del>		
1. Historic Name (s)	22. Map & Lot No.					
Original Owner				6-56 (3.7 acres) 23. Original Range/Lot		
Present Name				Silginal Hallgo/25(		
EATON LOT (no building	24. U.S.G. S. Quadrant (15'/75')					
3. Owner's Name	Monadnock					
Fredrick and Justine I	25, UTM Reference					
4. Owner's Address  Same as #143	1   8   7       4   7					
5. Location					orthing	
Old Harrisville Road	(east	side)		26. Zoning: Rural D Village D		
6. Open to Public 7. Visible from road		8. Ownership		27. Prehistoric Site Object		
Yes No X Yes X No		Private	X	Historic Site Structure		
9. Local Contact/Organization		Local	-	Building		
Dublin Conservation Commis	ssion	State Institutional	H	28. Significance Evaluation		
10. Site Plan with North Arrow	11. 4	Architect		29. Theme	`	
				Primary		
	12. E	12. Builder		Secondary		
	12.5			Other		
	13. [	Jate		30. Endangered Yes		
	14. 5	Style		31. Original Site  Moved		
	15. C	Original Use		32. Major Alterations & Date		
		Present Use				
		Condition		1		
	Inter	ior		33. Owner Questionnaire Completed □		
	Exte	rior				
bounded on the north by the Ha #142, which was formerly an olthe Wolfe driveway to the town	d town	road, and cont	inues	s as an abandoned wood road		
-						
19. History						
Part of the Dr. H. K. Faulkner who were previous owners of th		_			ands,	
20. Significance			<del></del>			
Small wooded parcel with no bu and natural landscape, which h century.					PHOTO Over	
Source of Information		<del></del>		24 Prepared by:	1	
21. Source of Information			34. Prepared by:			
Dublin Town Reports (tax records)				WLB		
				35. Organization		
				36. Date		
				3/18/83		

37. PHOTO	
Roll No.	,
Picture No.	
Direction	



LAKE HISTORIC DISTRICT



# **United States Department of the Interior**National Park Service

# National Register of Historic Places Inventory—Nomination Form

For NPS tree cally received: // 7/2 S date entered

Continuation sheet

Item number

Page 247

### Multiple Resource Area Thematic Group

Nam Stat		e Resource Area inty, NEW HAMPSHIRE		
Nom	nination/Type of Revie	ew		Date/Signature
11.	Burpee Farm	Substantive Review	Keeper	accept Patrick Andres 12/18/83
			Attest	
.2.	Cabot, T. H., Cotta	i <b>ge</b> ±5√6±5 on 13.	<b>Keeper</b>	Helous Byers 12/15/
		•	Attest	
13.	Cabot, Louis, House	Substantive Moview	Keeper	accept Intuch Andres 12/18/193
			Attest	
L <b>4.</b>	Corey Farm	Entered in the National factors	Keeper	Delous Byer 12/107
			Attest	
L5 <b>.</b>	Dublin Lake Histori	c District	Keeper	accept Patick Andews 12/18/3
	•		Attest	
l <b>6.</b>	Dublin Village Hist	Section 1	Keeper	Selver Byen 12/157
		Newtonial day kovet	Attest	<u> </u>
17.	Eveleth Farm	Substantive Review	Keeper	accept Patrick Andres 12/10/8
			Attest	
18.	Far Horizones	Entered in the National Regist <b>ér</b>	Keeper	Allons Byen 12/157
	•	A Section of the Sect	Attest	
19.	Fisk Barn	To had a table and the	Keeper	sucept Patrick Andus 12/18/83
		•	Attest	
20.	Foothill Farm	Endered in <b>the</b> National D <b>epigter</b>	√ Keeper	Hilous Byen 12/15
			Attest	