Deep Bottom II (VA071)

Location **Henrico County**

Campaign Richmond-Petersburg Campaign (June 1864-April 1865)

Battle Date(s) August 13-20, 1864

Principal Commanders Maj. Gen. Winfield Scott Hancock [US]; Gen. Robert E. Lee and

Maj. Gen. Charles Field [CS]

Corps (approximately 30,000 US; approximately 20,000 CS) **Forces Engaged**

Results Confederate victory

Study Area 16,171.88 acres

> The Study Area was revised in consultation with the National Park Service historians at Richmond National Battlefield Park and was

based upon research and survey findings since 1993.

Potential National Register Lands

16,171.88 acres

Protected Lands 1,046.41 acres

National Park Service, 702.41 acres, fee simple Henrico County, 219.00 acres, fee simple

Civil War Preservation Trust, 125.00 acres, fee simple

Publicly Accessible Lands 921.41 acres

> Richmond National Battlefield Park, National Park Service, 702.41 acres Deep Bottom Park, Henrico County, 219.00 acres

Management Area Richmond National Battlefield Park

Deep Bottom Park

Friends Group(s) None

Preservation Activities Since 1993

Advocacy

Cultural Resource Surveys and Inventories

Fundraising

Interpretation Projects

Land or Development Rights Purchased

Legislation

Planning Projects

Research and Documentation

Public Interpretation

Since 1993

Brochure(s) **Driving Tour** Livina History

Maintained Historic Features/Areas

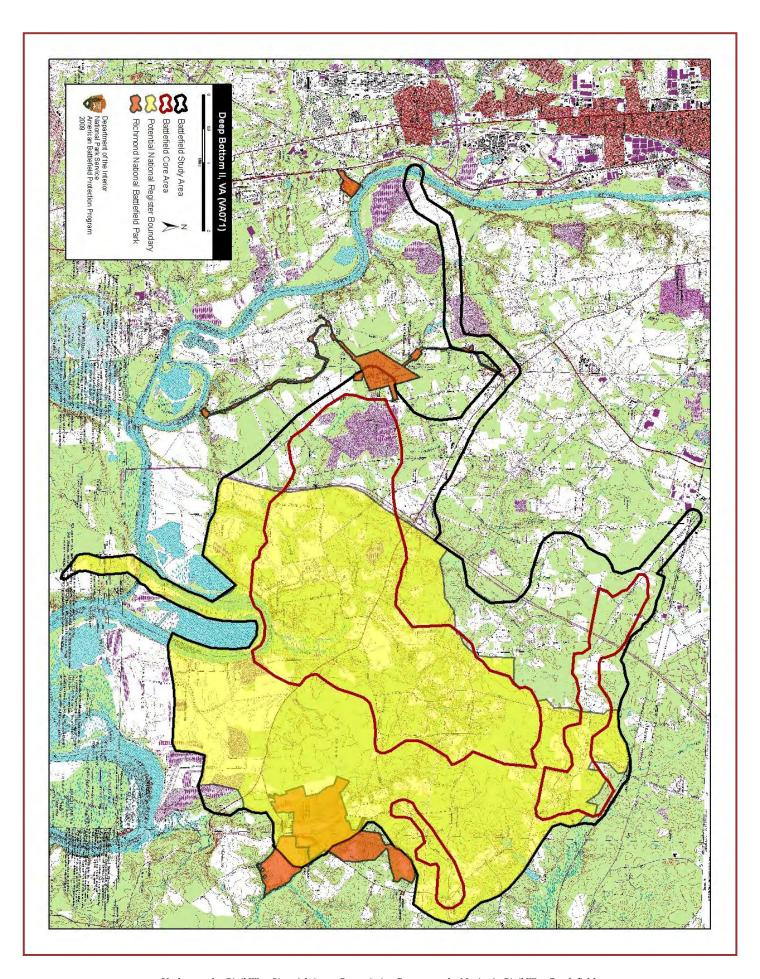
Visitor Center Walking Tour/Trails

Wayside Exhibits/Signs

Website(s) Other

Condition Statement Land use is little changed since the period of significance.

Historical Designation None



Dinwiddie Court House (VA086)

Location **Dinwiddie County**

Appomattox Campaign (March-April 1865) Campaign

Battle Date(s) March 31, 1865

Principal Commanders Maj. Gen. Philip Sheridan [US]; Maj. Gen. George Pickett and

Maj. Gen. Fitzhugh Lee [CS]

Forces Engaged Corps (45,247 US; 20,030 CS)

Results Confederate victory

Study Area 6,359.75 acres

The revised Study Area includes the Federal retreat.

Potential National Register Lands

4.636.78 acres

Protected Lands 95.28 acres

National Park Service, 94.28 acres, fee simple

Dinwiddie County, 1.00 acre, fee simple (with easement held by

Virginia Department of Historic Resources)

Publicly Accessible Lands 95.28 acres

Petersburg National Battlefield, National Park Service, 94.28 acres

Dinwiddie County, 1.00 acre

Management Area Petersburg National Battlefield

Friends Group(s) None

Preservation Activities

Since 1993

Advocacy

Cultural Resource Surveys and Inventories

Fundraising

Interpretation Projects

Land or Development Rights Purchased

Legislation

Planning Projects

Research and Documentation

Public Interpretation

Since 1993

Brochure(s) **Driving Tour** Living History

Maintained Historic Features/Areas

Visitor Center Walking Tour/Trails Wayside Exhibits/Signs

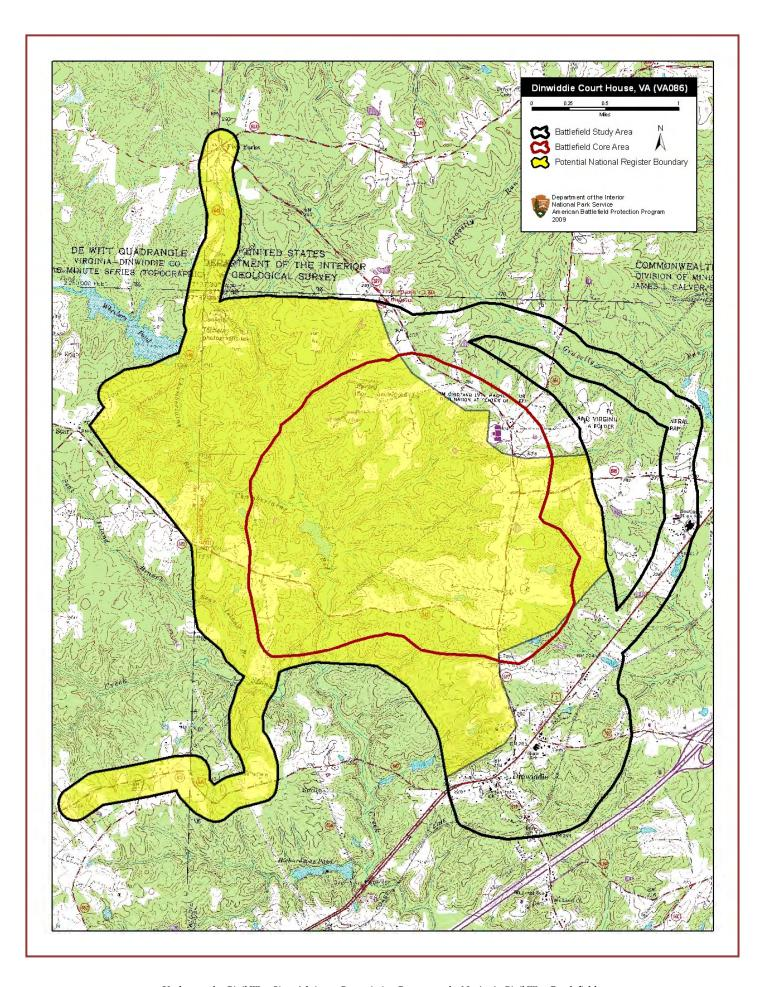
Website(s)

Other

Condition Statement Portions of landscape have been altered, but most essential

features remain.

Historical Designation None



Dranesville (VA007)

Location Fairfax County

Campaign McClellan's Operations in Northern Virginia (October-December

1861)

Battle Date(s) December 20, 1861

Principal Commanders Brig. Gen. E.O.C. Ord [US]; Brig. Gen. J.E.B. Stuart [CS]

Forces Engaged Brigades (approximately 5,000 US; approximately 4,000 CS)

Results Union victory

Study Area 1,272.24 acres

The current Study Area is the same as that established by the CWSAC.

Potential National Register Lands 0.00 acres

Protected Lands 5.00 acres

Fairfax County Parks Authority, fee simple

Publicly Accessible Lands 5.00 acres

Dranesville Tavern, Fairfax County Parks Authority

Management Area Dranesville Tavern

Friends Group(s) None

Preservation Activities
Since 1993

Advocacy

✓ Cultural Resource Surveys and Inventories

Fundraising

✓ Interpretation Projects

Land or Development Rights Purchased

Legislation

Planning Projects

Research and Documentation

Public Interpretation

Since 1993

Brochure(s)
Driving Tour
Living History

Maintained Historic Features/Areas

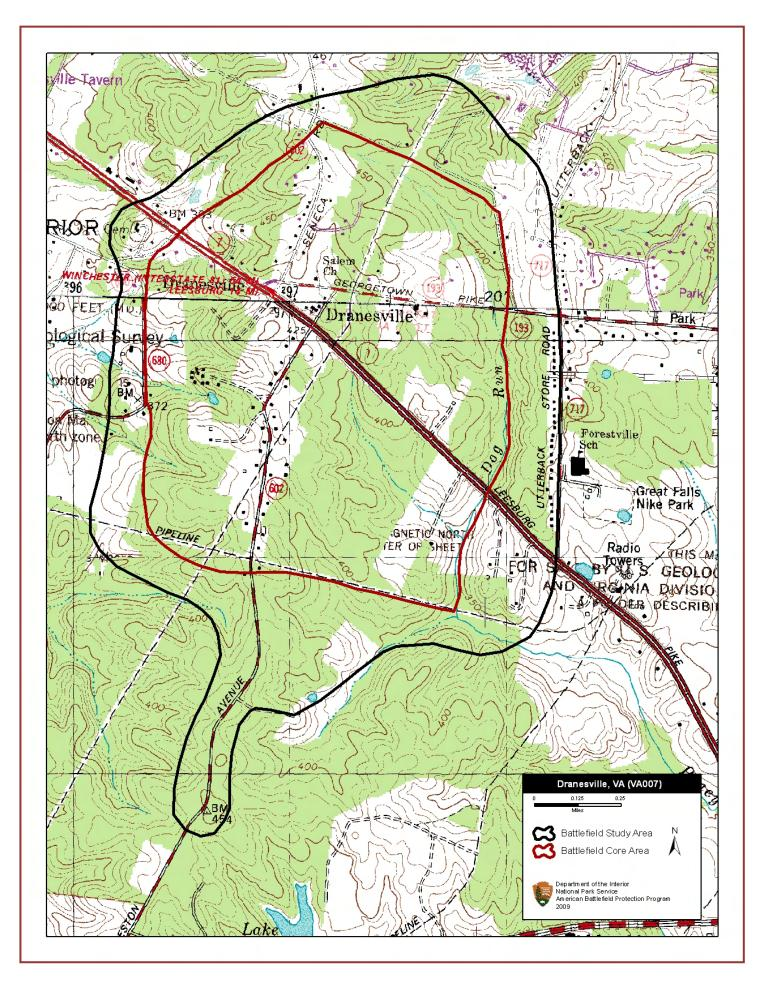
Visitor Center Walking Tour/Trails Wayside Exhibits/Signs

Website(s)
Other

Condition Statement The landscape and terrain have been altered beyond recognition

since the period of significance.

Historical Designation None



Drewry's Bluff (VA012)

Location Chesterfield County

Campaign Peninsula Campaign (March-September 1862)

Battle Date(s) May 15, 1862

Principal Commanders Cdr. John Rodgers [US]; Cdr. E. Farrand, Brig. Gen. William

Mahone, Capt. S. S. Lee, and Lt. John Taylor Wood [CS]

Forces Engaged Gunboats, 5 US; Battery Garrison, unknown CS

Results Confederate victory

Study Area 564.83 acres

The CWSAC boundary incorrectly identified actions and lands on the south side of the James River as associated with the May 15, 1862, US naval attack on the CSA fortifications at Drewry's Bluff. The revised Study Area is limited to the portion of the works and troop positions on the bluffs, and the stretch of river within accurate range of the Confederate guns where the Federal flotilla maneuvered and anchored during the engagement.

Potential National Register Lands 550.95 acres

Protected Lands 42.00 acres

National Park Service, fee simple

Publicly Accessible Lands 42.00 acres

Richmond National Battlefield Park, National Park Service

Management Area Richmond National Battlefield Park

Friends Group(s) None

Preservation Activities Since 1993

Advocacy

Cultural Resource Surveys and Inventories

Fundraising

✓ Interpretation Projects

Land or Development Rights Purchased

Legislation

✓ Planning Projects

✓ Research and Documentation

Public Interpretation Since 1993 Brochure(s) Driving Tour

✓ Living History

✓ Maintained Historic Features/Areas

Visitor Center

✓ Walking Tour/Trails

✓ Wayside Exhibits/Signs

✓ Website(s)
Other

Condition Statement Drewry's Bluff offers opportunities for additional land

preservation beyond the National Park Service lands.

Historical Designation Richmond National Battlefield Park (1936)

