

Admaston Twp.(M.40)

THE TOWNSHIP A  
OF M-47

# BAGOT

COUNTY OF  
RENFREW

EASTERN ONTARIO  
MINING DIVISION

SCALE: 1-INCH=40 CHAINS

### LEGEND

- PATENTED LAND ⊙
- CROWN LAND SALE ⊙
- LEASES ⊙
- LOCATED LAND ⊙
- LICENSE OF OCCUPATION ⊙
- MINING RIGHTS ONLY ⊙
- SURFACE RIGHTS ONLY ⊙
- ROADS —
- IMPROVED ROADS —
- KING'S HIGHWAYS —
- RAILWAYS —
- POWER LINES —
- MARSH OR MUSKEG —
- MINES —
- CANCELLED —
- TRAILS —

### NOTES

This Map is Not To Be Used  
FOR SURVEY PURPOSES.

Lot And Concession Lines Shown Herein Are  
Projected From The Best Information Available.  
But Their True Position Is Not Guaranteed.  
For Official Survey Purposes Consult The  
Original Survey Plans And Field Notes Of  
Records In The Dept. Of Lands & Forests.

400' Surface rights reservations around all  
Lakes and Rivers

Flooded Lands Shown Thus:

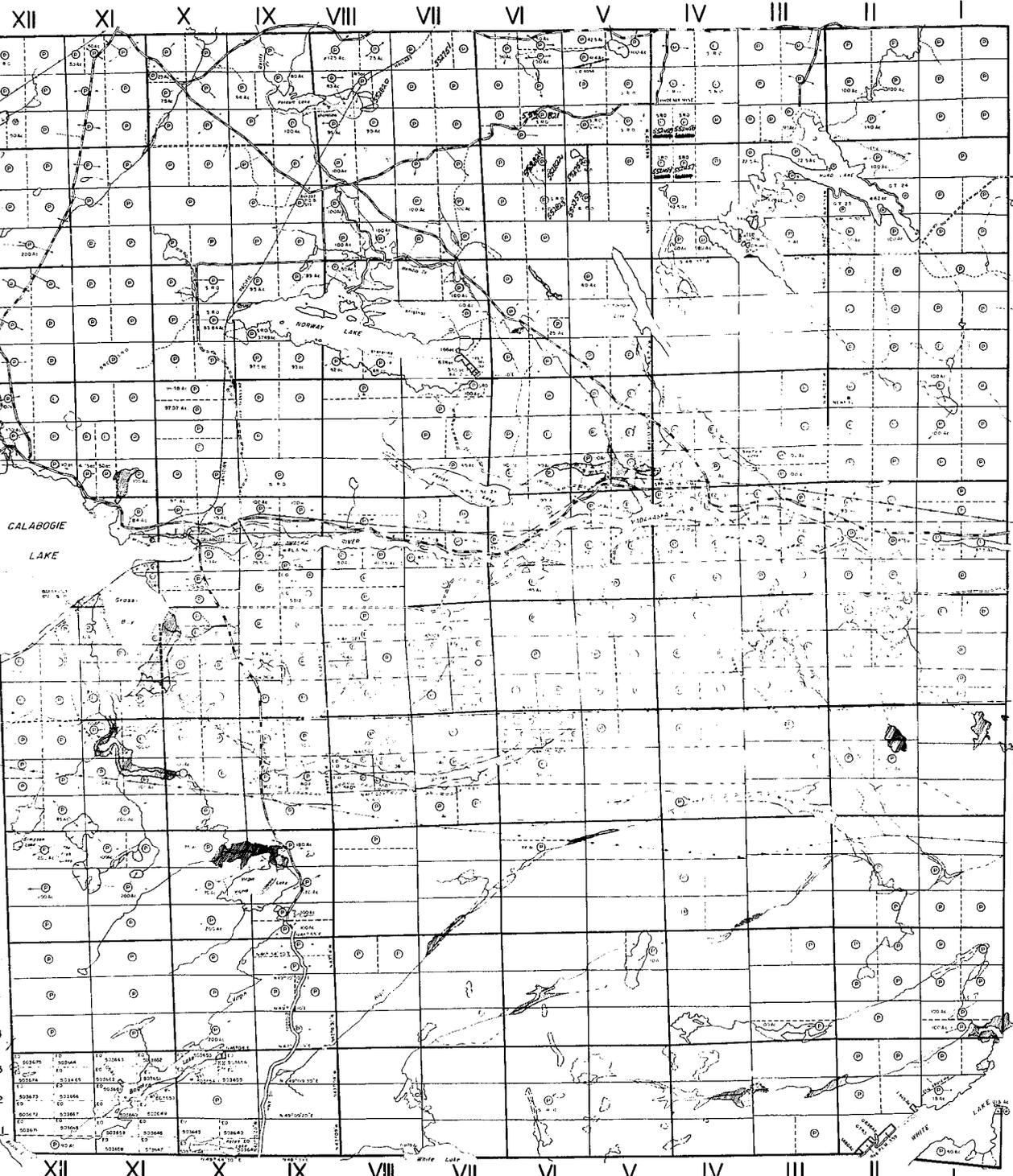
For Status of Summer Resort Locations  
shown thus:

Please Contact Dept. Of Lands & Forests

W.P.L.A. No. 24 "Stewartville Development" On  
Woodstock River To N.E. P.C. File 83050 Vol. 2

Horton Twp.

McNab Twp.



Blithfield Twp.(M.55)

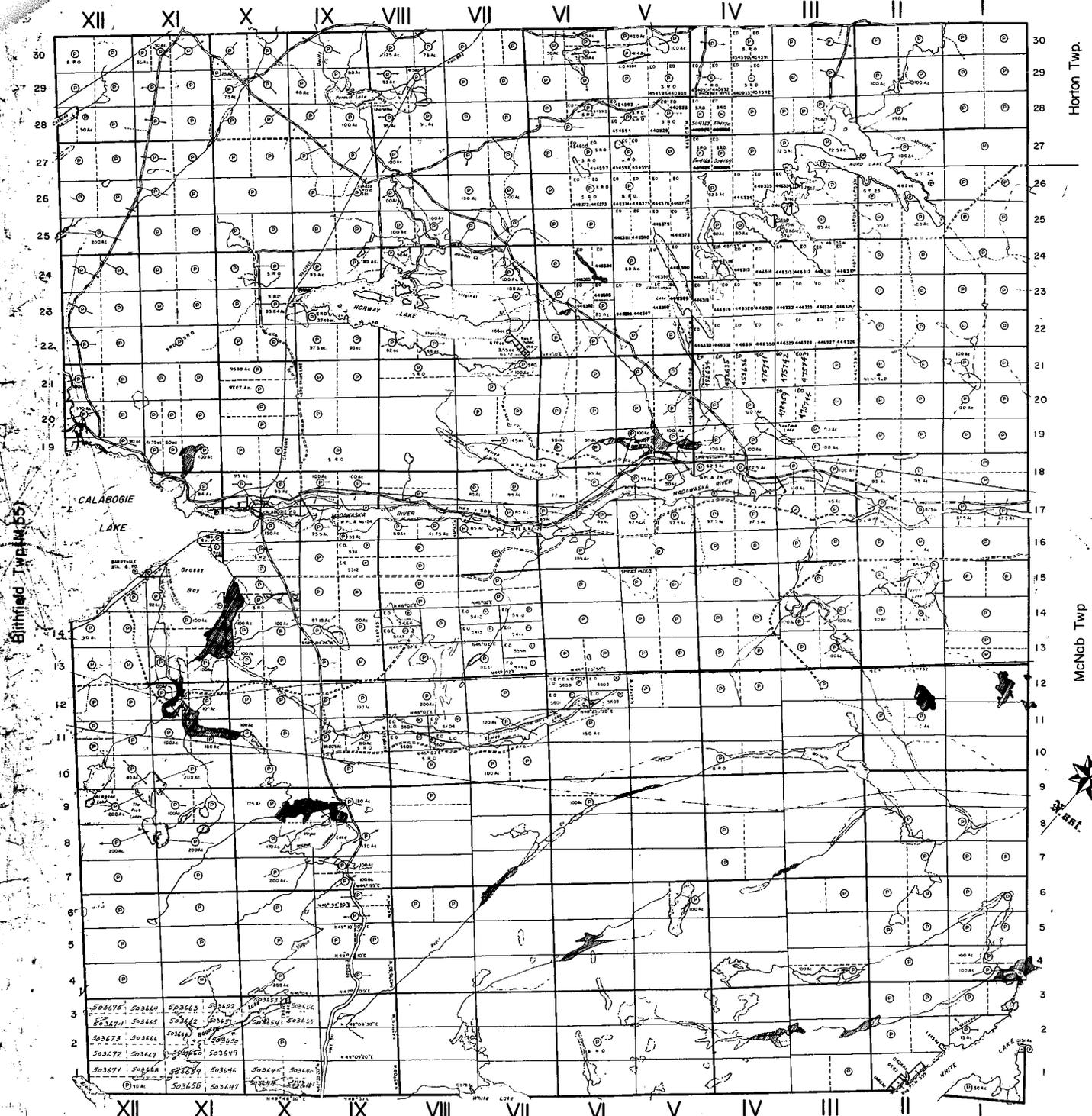
Darling Twp.(M.80)

DATE OF ISSUE  
OCT 31 1977  
SURVEYS AND MAPPING  
BRANCH

PLAN NO.-M.47

MINISTRY OF NATURAL RESOURCES  
SURVEYS AND MAPPING BRANCH

Admaston Twp.(M.40)



THE TOWNSHIP OF

**BAGOT**

COUNTY OF RENFREW

EASTERN ONTARIO MINING DIVISION

SCALE: 1-INCH=40 CHAINS

**LEGEND**

- PATENTED LAND
- CROWN LAND SALE
- LEASES
- LOCATED LAND
- LICENSE OF OCCUPATION
- MINING RIGHTS ONLY
- SURFACE RIGHTS ONLY
- ROADS
- IMPROVED ROADS
- KING'S HIGHWAYS
- RAILWAYS
- POWER LINES
- MARSH OR MUSKEG
- MINES
- CANCELLED
- TRAILS

**NOTES**

**This Map Is Not To Be Used FOR SURVEY PURPOSES**

Lot and Concession Lines Shown Herein Are Projected From The Best Information Available, But Their True Position Is Not Guaranteed. For Official Survey Purposes Consult The Original Survey Plans And Field Notes or Records in The Dept. Of Lands & Forests.

400' Surface rights reservations around all Lakes and Rivers

Flooded Lands Shown Thus:

For Status of Summer Resort Locations Shown Thus:

Please Contact Dept. Of Lands & Forests.

W.P.L. No.-24 "Stealthlike Development" On Madawaska River To H.E.P.C. File 05050 Vol. 2, Part 2 of Plan 1 to East Part 2.



DATE OF ISSUE  
JAN 26 1976  
SURVEYS AND MAPPING  
BRANCH

PLAN NO.-M.47

MINISTRY OF NATURAL RESOURCES  
SURVEY BRANCH

Admaston Twp.(M.40)

THE TOWNSHIP OF

**BAGOT**

COUNTY OF  
RENFREW

EASTERN ONTARIO  
MINING DIVISION

SCALE: 1-INCH=40 CHAINS

**LEGEND**

- PATENTED LAND 
- CROWN LAND SALE 
- LEASES 
- LOCATED LAND 
- LICENSE OF OCCUPATION 
- MINING RIGHTS ONLY 
- SURFACE RIGHTS ONLY 
- ROADS 
- IMPROVED ROADS 
- KING'S HIGHWAYS 
- RAILWAYS 
- POWER LINES 
- MARSH OR MUSKEG 
- MINES 
- CANCELLED TRAILS 

**NOTES**

**This Map is Not To Be Used  
FOR SURVEY PURPOSES.**

Lot And Concession Lines Shown Hereon Are  
Projected From The Best Information Available.  
But Their True Position Is Not Guaranteed.  
For Original Survey Purposes Consult The  
Original Survey Plans And Field Notes Of  
Records In The Dept. Of Lands & Forests.

400 Surface rights reservations around all  
Lanes and Rivers

Flooded Lands Shown Thus 

For Status Of Summer Resort Locations  
Shown Thus: 

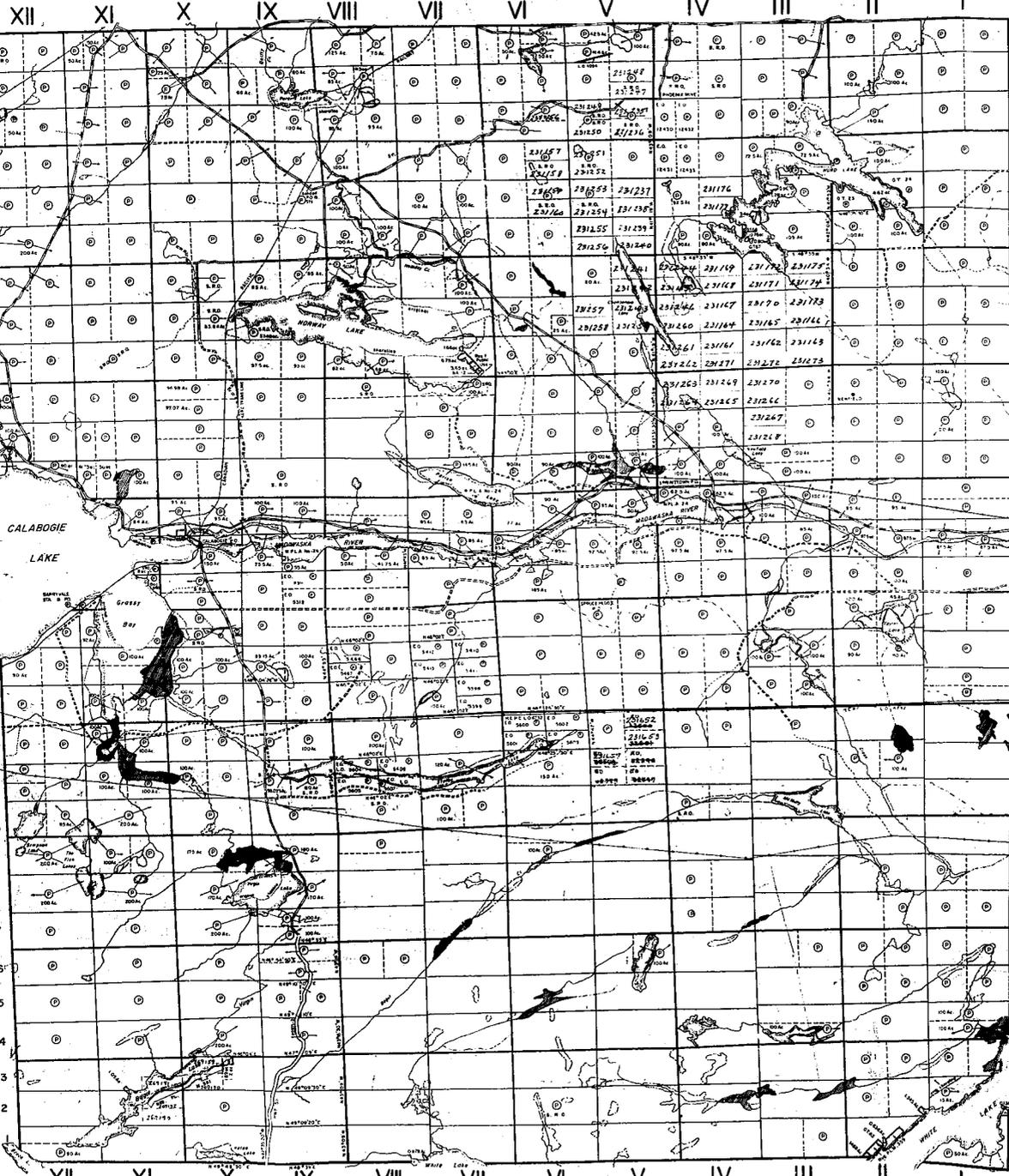
Please Contact Dept Of Lands & Forests.

WFLA No. 24 "Stevedore's Development" On  
Madawaska River To H.E.P.C. File 83050 Vol.2.  
Extending 1/2 Mile East From Point.

**DATE OF ISSUE**

SEP 23 1939

ONTARIO DEPT. OF MINES



Horton Twp.

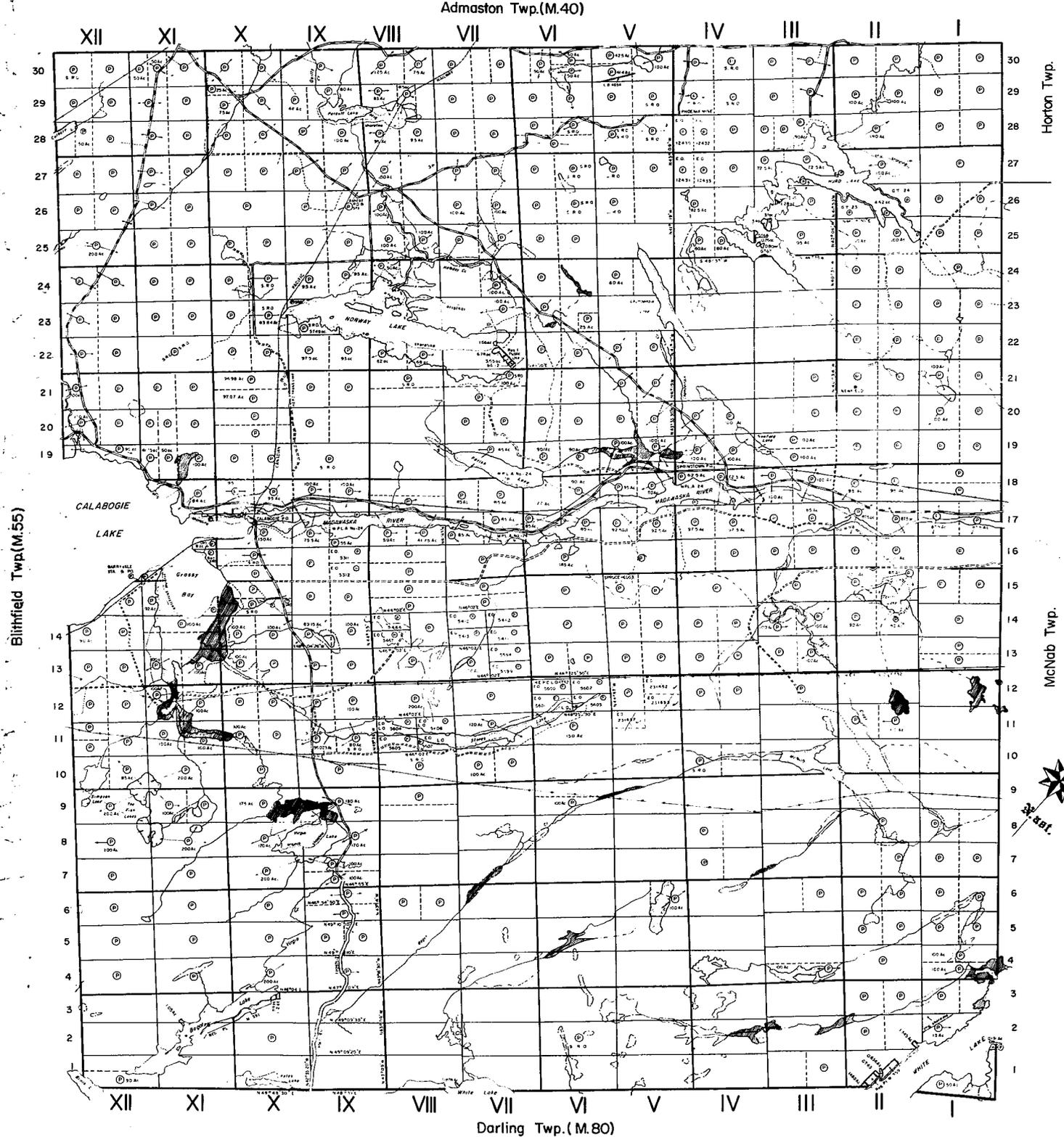
McNab Twp.

Blinfield Twp.(M.55)

Darling Twp.( M.80)

PLAN NO.-M.47

DEPARTMENT OF MINES  
—ONTARIO—



Blitfield Twp.(M.55)

Admaston Twp.(M.40)

Horton Twp.

McNab Twp.

Darling Twp.(M.80)

THE TOWNSHIP  
OF  
**BAGOT**  
COUNTY OF  
RENFREW  
EASTERN ONTARIO  
MINING DIVISION

SCALE: 1-INCH=40 CHAINS

**LEGEND**

- |                       |   |     |
|-----------------------|---|-----|
| PATENTED LAND         | ⊙ | CS  |
| CROWN LAND SALE       | ⊙ | CS  |
| LEASES                | ⊙ | CS  |
| LOCATED LAND          | ⊙ | LO  |
| LICENSE OF OCCUPATION | ⊙ | LO  |
| MINING RIGHTS ONLY    | ⊙ | MRO |
| SURFACE RIGHTS ONLY   | ⊙ | SRG |
| ROADS                 | — |     |
| IMPROVED ROADS        | — |     |
| KING'S HIGHWAYS       | — |     |
| RAILWAYS              | — |     |
| POWER LINES           | — |     |
| MARSH OR MUSKEG       | — |     |
| MINES                 | — |     |
| CANCELLED             | — |     |
| TRAILS                | — |     |

**NOTES**

**This Map Is Not To Be Used FOR SURVEY PURPOSES.**

Lot And Concession Lines Shown Herein Are Projected From The Best Information Available, But Their True Position Is Not Guaranteed For Official Survey Purposes. Consult The Original Survey Plans And Field Notes Or Records In The Dept Of Lands & Forests

400' Surface rights reservations around all Lakes and Rivers

Flooded Lands Shown Thus:

For Status Of Summer Resort Locations Shown Thus:

W.P.L. No. 24 "Stewarville Development" On Magalloway River To W.E.C. File #5050 Vol. 2, Extending from Long Point East Cor. 10'

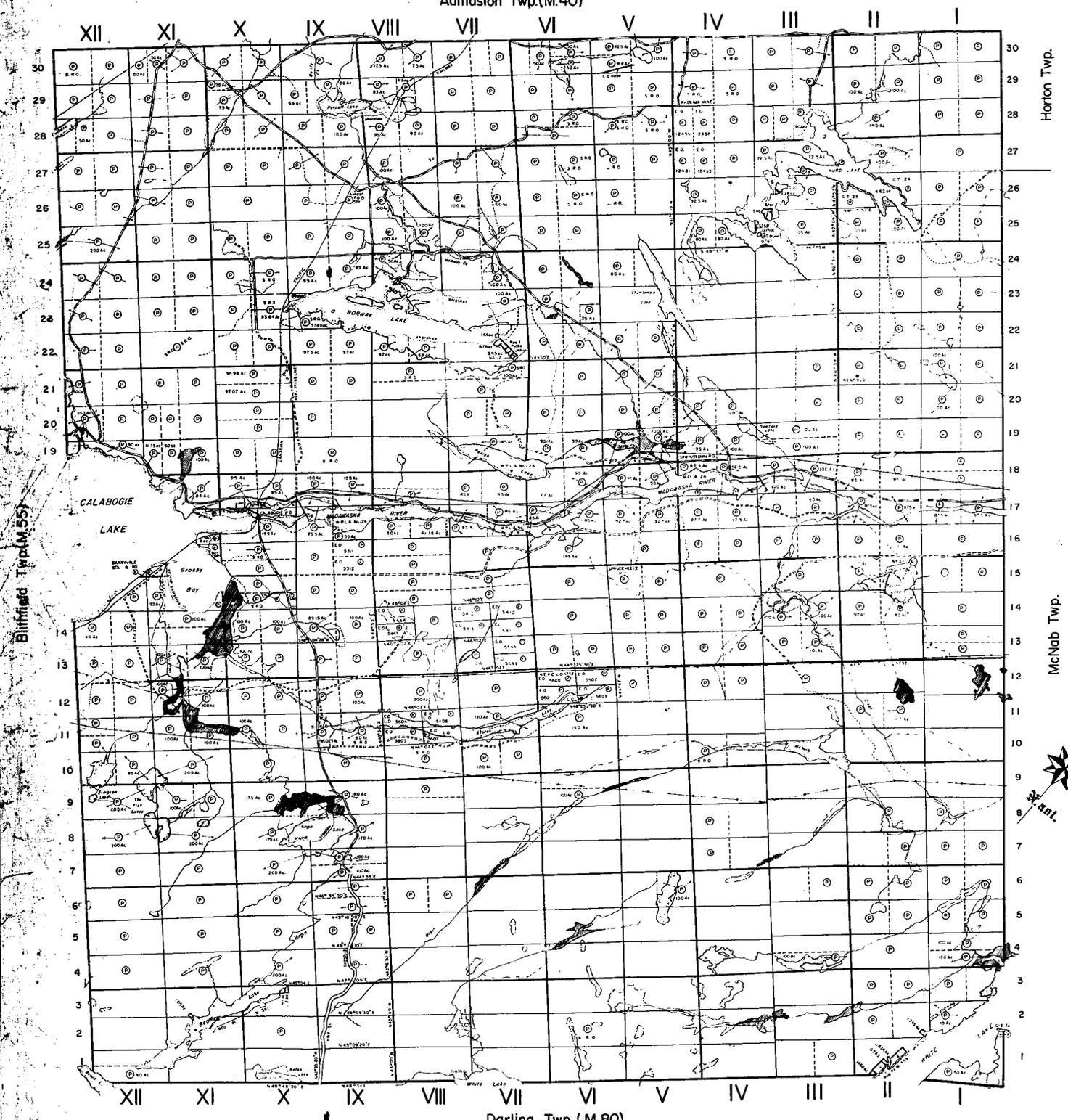


DATE OF ISSUE  
DEC 8 1971  
ONT. DEPT. OF MINES  
AND NORTHERN AFFAIRS

PLAN NO.-M.47

ONTARIO  
DEPARTMENT OF MINES  
AND NORTHERN AFFAIRS

Admaston Twp.(M.40)



THE TOWNSHIP OF  
**BAGOT**  
COUNTY OF  
RENFREW  
EASTERN ONTARIO  
MINING DIVISION  
SCALE: 1-INCH=40 CHAINS

**LEGEND**

PATENTED LAND	⊙
CROWN LAND SALE	⊙
LEASES	⊙
LOCATED LAND	⊙
LICENSE OF OCCUPATION	⊙
MINING RIGHTS ONLY	⊙
SURFACE RIGHTS ONLY	⊙
ROADS	—
IMPROVED ROADS	—
KING'S HIGHWAYS	—
RAILWAYS	—
POWER LINES	—
MARSH OR MUSKOG	—
MINES	—
CANCELLED	—
TRAILS	—

**NOTES**  
This Map Is Not To Be Used  
FOR SURVEY PURPOSES.

Lot And Concession Lines Shown Herein Are Projected From The Best Information Available. But Their True Position Is Not Guaranteed For Official Survey Purposes Consult The Original Survey Plans And Field Notes Of Records In The Dept Of Lands & Forests

400' Surface rights reservations around all Lakes and Rivers

Flooded Lands Shown Thus

For Status Of Summer Resort Locations shown Thus

Please Contact Dept Of Lands & Forests WFLA No-24 "Stewardship Development" On Madawaska River To M.E.P.C. File 63450 Vol.2, Starting from East Port For It.

**DATE OF ISSUE**  
DEC 1 3 1972  
ONT DEPT OF MINES  
AND NORTHERN AFFAIRS

**PLAN NO.-M.47**  
ONTARIO  
DEPARTMENT OF MINES  
AND NORTHERN AFFAIRS

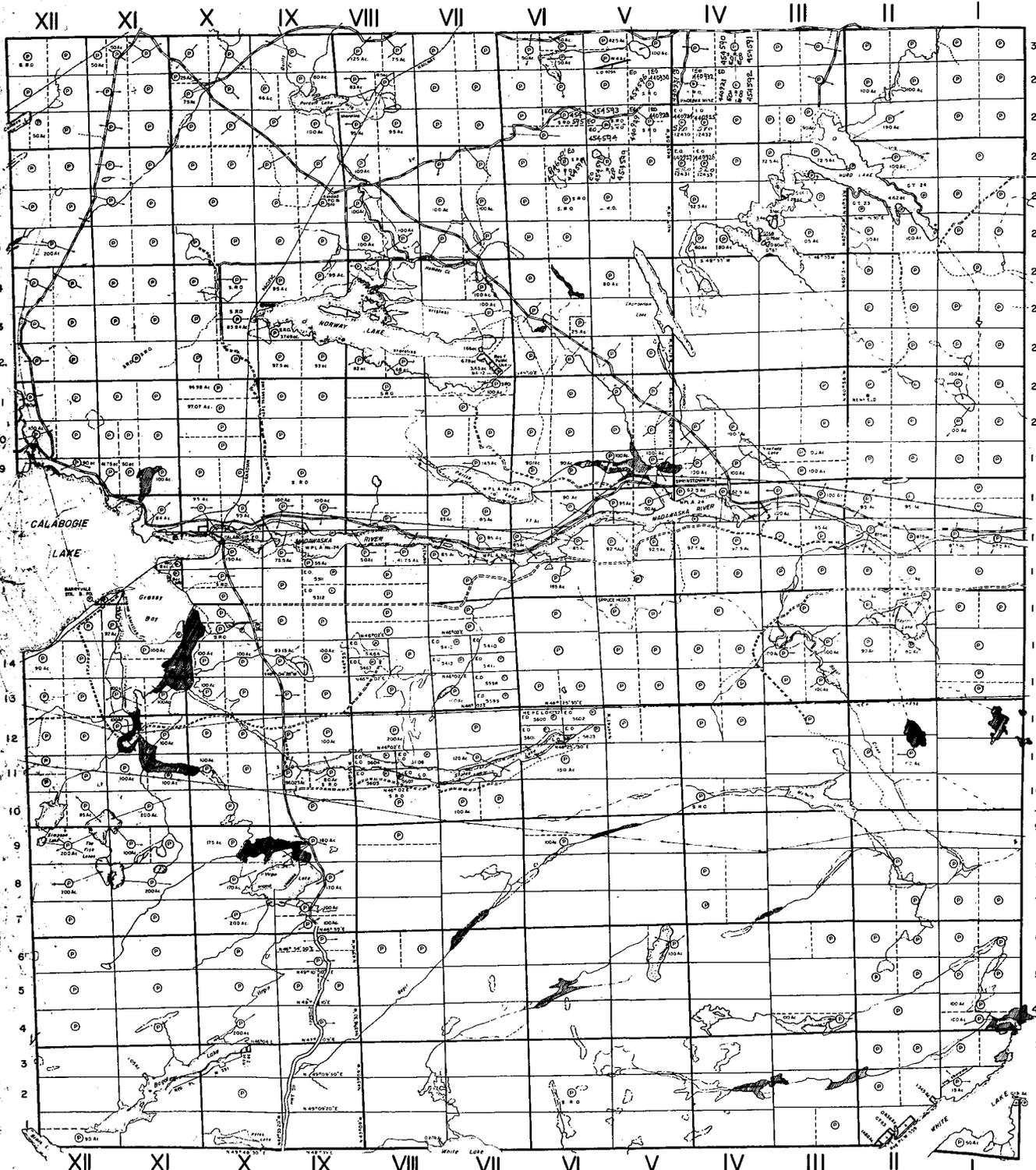
Blirfiac Twp.(M.55)

Horton Twp.

McNab Twp.

Darling Twp.(M.80)

Admaston Twp.(M.40)



Horton Twp.

McNab Twp.

THE TOWNSHIP  
OF  
**BAGOT**  
COUNTY OF  
RENFREW  
EASTERN ONTARIO  
MINING DIVISION

SCALE: 1-INCH=40 CHAINS

**LEGEND**

- PATENTED LAND
- CROWN LAND SALE
- LEASES
- LOCATED LAND
- LICENSE OF OCCUPATION
- MINING RIGHTS ONLY
- SURFACE RIGHTS ONLY
- ROADS
- IMPROVED ROADS
- KIND'S HIGHWAYS
- RAILWAYS
- POWER LINES
- WASH OR MUSKOG
- MINES
- CANCELLED
- TRAILS

**NOTES**

**This Map Is Not To Be Used FOR SURVEY PURPOSES.**

Lot and Concession Lines Shown Herein Are Projected From The Best Informations Available, But Their True Position Is Not Guaranteed For Official Survey Purposes. Consult The Original Survey Plans And Field Notes Of Records In The Dept Of Lands & Forests.

400' Surface rights reservations around Lakes and Rivers  
Flooded Lands Shown Thus

For Status Of Summer Resort Locations, Show Thus  
Please Contact Dept Of Lands & Forests

W.P.L.A. No. 24 "Stewartville Development" On Madawaska River To H.E.P.E. File 89050 Vol. 2, Existing from 1914 to 1915

MINING LANDS  
DATE OF ISSUE  
MAY - 7 1975  
MINISTRY OF NATURAL RESOURCES

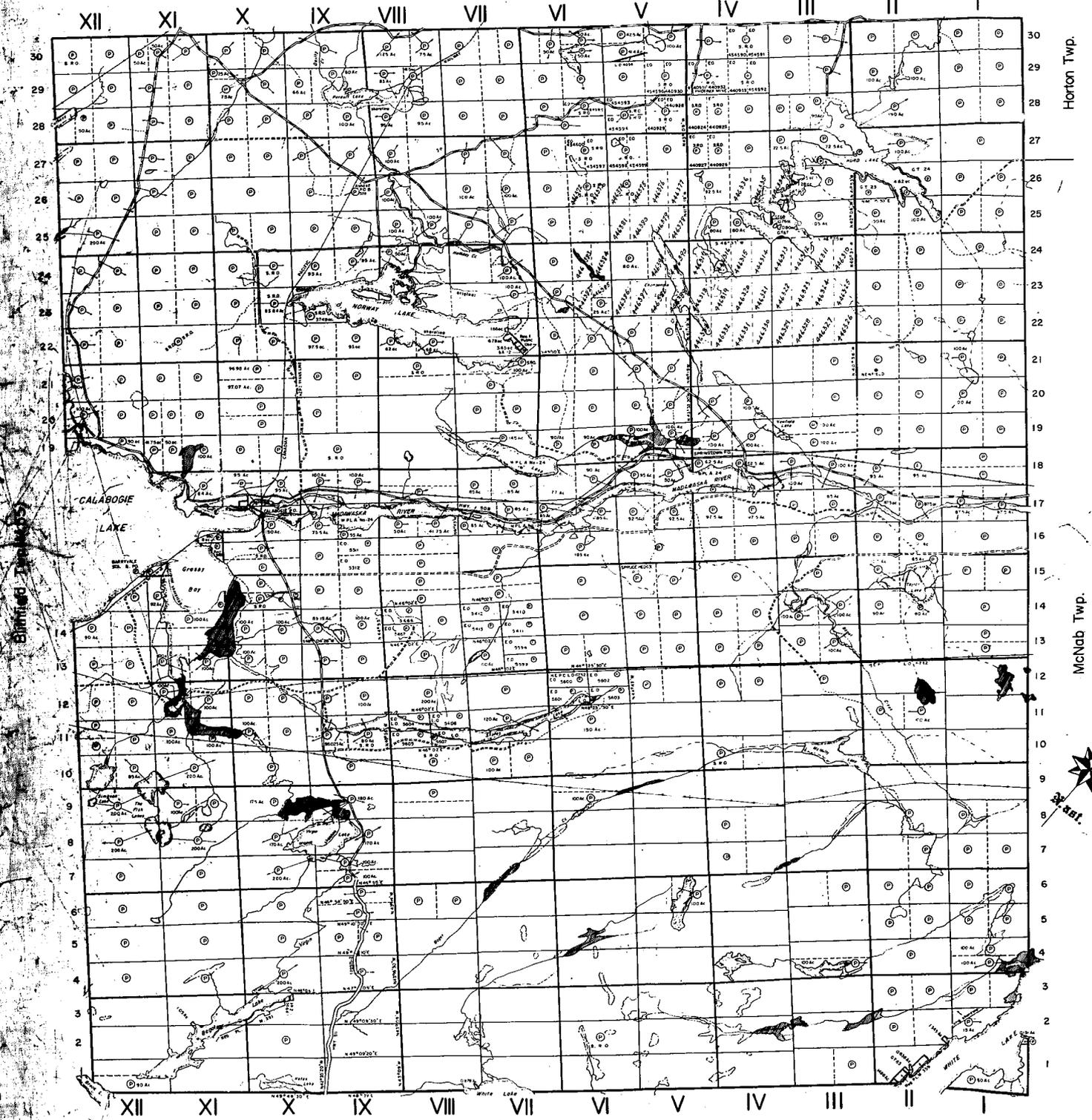


PLAN NO.-M.47

MINISTRY OF NATURAL RESOURCES

Darling Twp.( M.80)

Admaston Twp.(M.40)



THE TOWNSHIP  
OF  
**BAGOT**  
COUNTY OF  
RENFREW  
EASTERN ONTARIO  
MINING DIVISION

SCALE:1-INCH=40CHAINS

**LEGEND**

- PATENTED LAND
- CROWN LAND SALE
- LEASES
- LOCATED LAND
- LICENSE OF OCCUPATION
- MINING RIGHTS ONLY
- SURFACE RIGHTS ONLY
- ROADS
- IMPROVED ROADS
- KING'S HIGHWAYS
- RAILWAYS
- POWER LINES
- MARSH OR MUSKEG
- MINES
- CANCELLED
- TRAILS

**NOTES**

This Map is Not To Be Used  
FOR SURVEY PURPOSES.

Lot And Concession Lines Shown Herein Are Projected From The Best Information Available, But Their True Position Is Not Guaranteed For Official Survey Purposes Consult The Original Survey Plans And Field Notes Or Records In The Dept Of Lands & Forests.

400' Surface rights reservations around all Lakes and Rivers

Flooded Lands Shown Thus

For Status Of Summer Resort Locations Shown Thus

Please Contact Dept Of Lands & Forests

W.P.L.A. No. 24 "Stewartville Development" On Madawaska River To H.E.P.C. File 8565 Vol. 2 Extending From Cont. to East Part Sec. 12

MINING LANDS  
DATE OF ISSUE  
SEP - 8 1975  
MINISTRY  
OF NATURAL RESOURCES

PLAN NO.-M.47

MINISTRY OF NATURAL RESOURCES  
SURV. ANCH

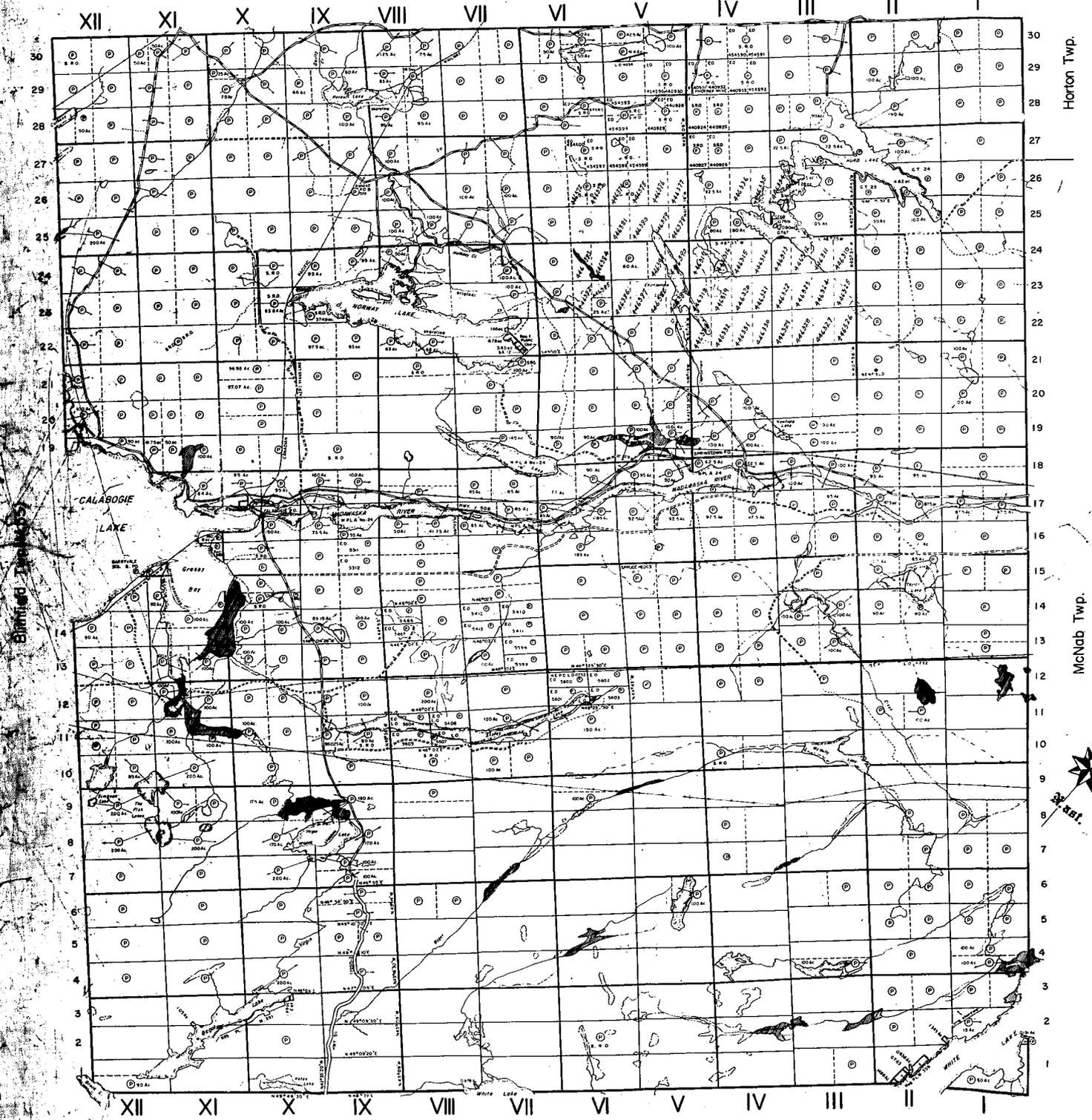
Horton Twp.

McNab Twp.



Darling Twp.(M.80)

Admaston Twp.(M.40)



THE TOWNSHIP  
OF  
**BAGOT**  
COUNTY OF  
RENFREW  
EASTERN ONTARIO  
MINING DIVISION

SCALE:1-INCH=40CHAINS

**LEGEND**

- PATENTED LAND
- CROWN LAND SALE
- LEASES
- LOCATED LAND
- LICENSE OF OCCUPATION
- MINING RIGHTS ONLY
- SURFACE RIGHTS ONLY
- ROADS
- IMPROVED ROADS
- KING'S HIGHWAYS
- RAILWAYS
- POWER LINES
- MARSH OR MUSKEG
- MINES
- CANCELLED
- TRAILS

**NOTES**

This Map is Not To Be Used FOR SURVEY PURPOSES.

Lot And Concession Lines Shown Herein Are Projected From The Best Information Available, But Their True Position Is Not Guaranteed. For Official Survey Purposes Consult The Original Survey Plans And Field Notes Or Records In The Dept Of Lands & Forests.

400' Surface rights reservations around all Lakes and Rivers

Flooded Lands Shown Thus

For Status Of Summer Resort Locations Shown Thus

Please Contact Dept Of Lands & Forests

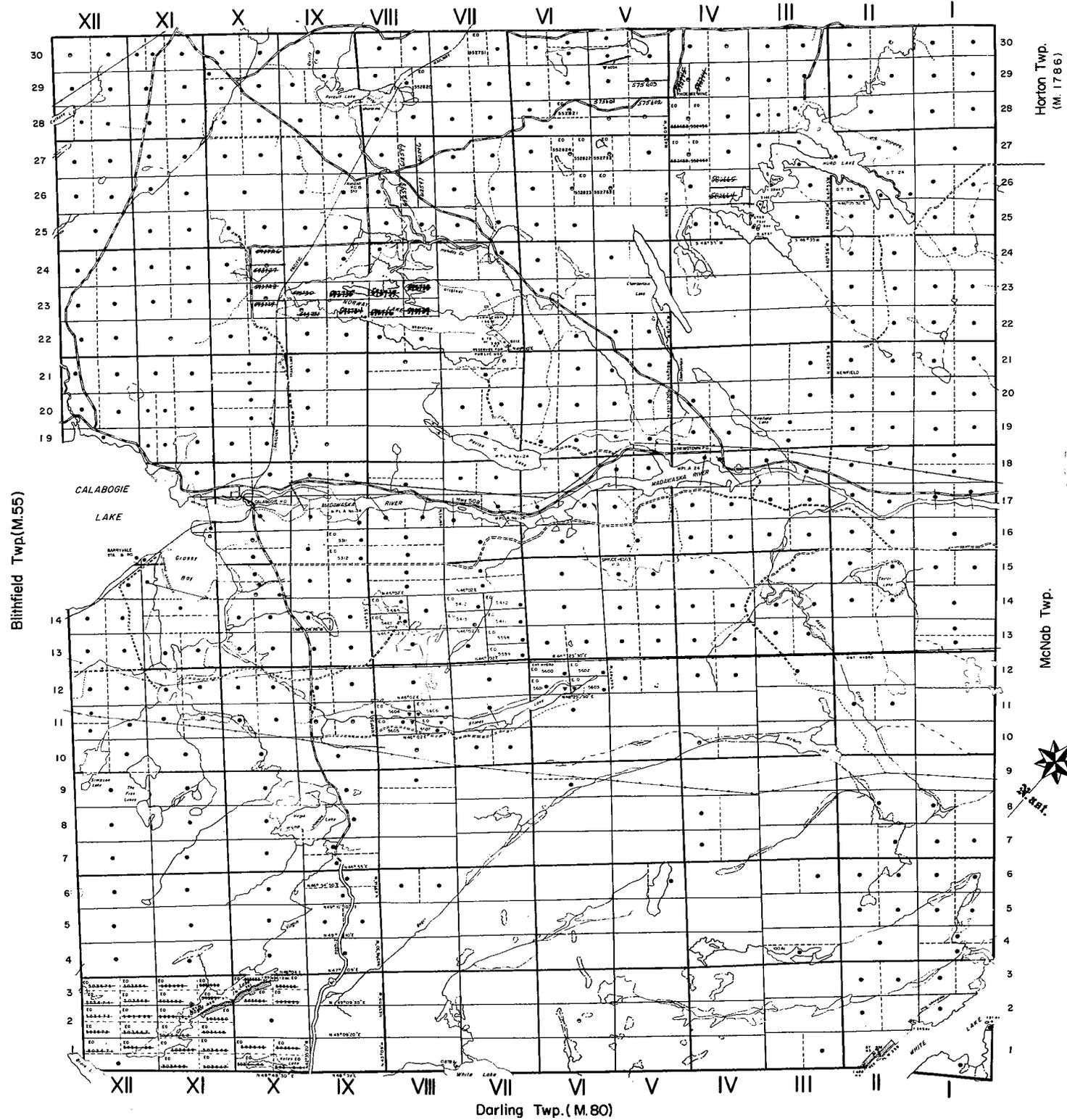
W.P.L.A. No. 24 "Stewartville Development" On Madawaska River To H.E.P.C. File 8565 Vol. 2, Extending From Cont. to East Part Sec. 12

MINING LANDS  
DATE OF ISSUE  
SEP - 8 1975  
MINISTRY  
OF NATURAL RESOURCES

PLAN NO.-M.47

MINISTRY OF NATURAL RESOURCES SURV. ANCH

Admaston Twp.(M.40)



THE TOWNSHIP  
OF  
D.M. Boucher  
17-47  
**BAGOT**  
COUNTY OF  
RENFREW  
EASTERN/ONTARIO  
MINING / DIVISION  
SCALE: 1-INCH=40 CHAINS

**DISPOSITION OF CROWN LANDS**

PATENT, SURFACE AND MINING RIGHTS ———●●●●●●●●●●  
 " SURFACE RIGHTS ONLY ———●●●●●●●●●●  
 " MINING RIGHTS ONLY ———●●●●●●●●●●  
 LEASE, SURFACE AND MINING RIGHTS ———●●●●●●●●●●  
 " SURFACE RIGHTS ONLY ———●●●●●●●●●●  
 " MINING RIGHTS ONLY ———●●●●●●●●●●

LICENCE OF OCCUPATION ———●●●●●●●●●●

ROADS  
 IMPROVED ROADS ———●●●●●●●●●●  
 KING'S HIGHWAYS ———●●●●●●●●●●  
 RAILWAYS ———●●●●●●●●●●  
 POWER LINES ———●●●●●●●●●●  
 MARSH OR MUSKEG ———●●●●●●●●●●  
 MINES ———●●●●●●●●●●  
 CANCELLED ———●●●●●●●●●●  
 TRAILS ———●●●●●●●●●●

**NOTES**  
 This Map Is Not To Be Used  
 FOR SURVEY PURPOSES.

Lot And Concession Lines Shown Hereon Are Projected From The Best Information Available. But Their True Position Is Not Guaranteed For Official Survey Purposes Consult The Original Survey Plans And Field Notes Or Records In The Ministry of Natural Resources

400' surface rights reservation along the shores of all lakes & rivers

W.P.L.A. No.24 for Stewartville Development on Madocville River extending from Con 1 to east part of Con IX to Ontario Hydro FILE. 83050 v.2.

McNab Twp.



Blithfield Twp.(M.55)

XII XI X IX VIII VII VI V IV III II I

Darling Twp. (M.80)

DATE OF ISSUE  
 JUN 17 1991  
 SURVEYS AND MAPPING  
 BRANCH

PLAN NO.-M.47

Ministry of Natural Resources  
 Ontario  
 Surveys and Mapping Branch

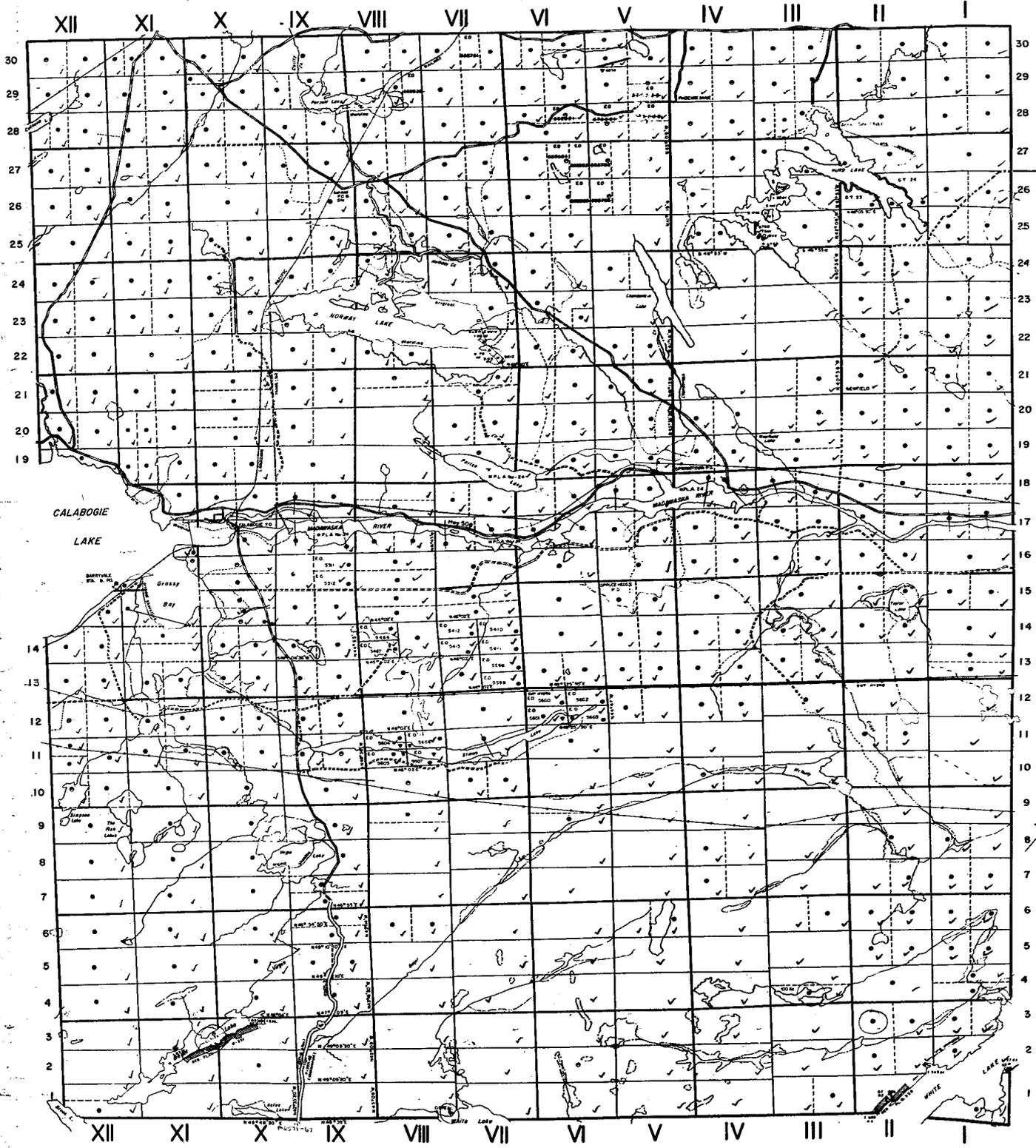
Admaston Twp.(M.40)

THE TOWNSHIP  
A OF M47  
**BAGOT**  
COUNTY OF  
RENFREW  
PENGAPPE DISTRICT  
SOUTHERN ONTARIO  
MINING DIVISION  
RESIDENT GEOLOGIST-TUESDAY  
SCALE-1-INCH=40 CHAINS

Horton Twp.  
(M.1786)

Blithfield Twp.(M.55)

McNab Twp.



**DISPOSITION OF CROWN LANDS**

PATENT, SURFACE AND MINING RIGHTS	●
SURFACE RIGHTS ONLY	○
MINING RIGHTS ONLY	◐
LEASE, SURFACE AND MINING RIGHTS	◑
SURFACE RIGHTS ONLY	◒
MINING RIGHTS ONLY	◓
LICENCE OF OCCUPATION	◔
ROADS	—
IMPROVED ROADS	—
KING'S HIGHWAYS	—
RAILWAYS	—
POWER LINES	—
MARSH OR MUSKEG	—
MINES	—
CANCELLED	—
TRAILS	—

**NOTES**  
This Map is Not To Be Used  
FOR SURVEY PURPOSES.

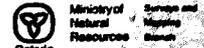
Lot And Concession Lines Shown Hereon Are Projected From The Best Information Available, But Their True Position Is Not Guaranteed. For Official Survey Purposes Consult The Original Survey Plans And Field Notes Of Records In The Ministry of Natural Resources.

400' surface rights reservation along the shores of all lakes & rivers.

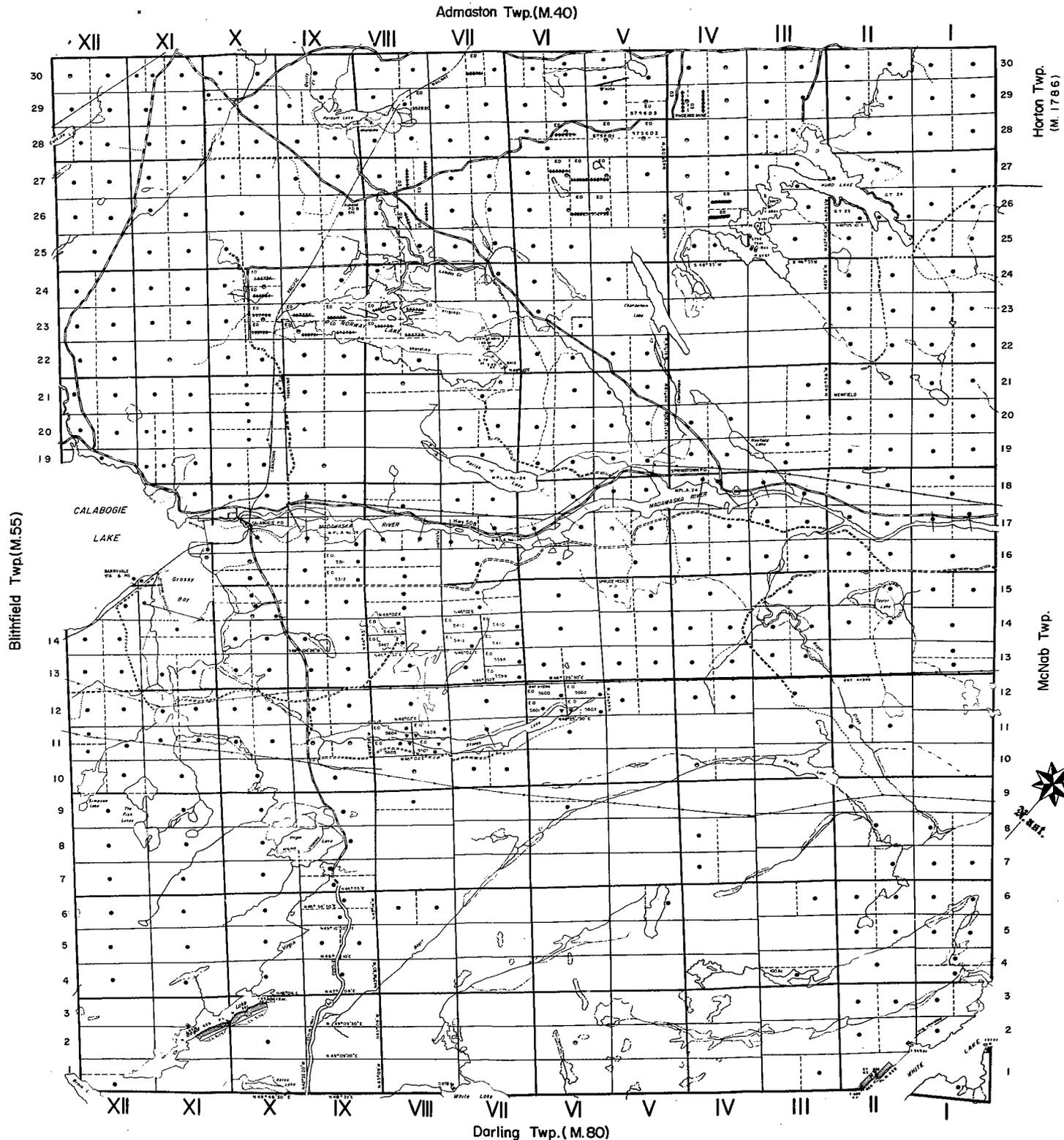
W.P.L. No.24 for Stewardship Development on Madawaska River extending from Cps 1 to end part of Cps IX to Ontario Hydro. FILE. B3050 v.2.



PLAN NO.-M.47



Darling Twp.(M.80)



THE TOWNSHIP OF  
 D.R. PEMBERTON  
 m-47  
**BAGOT**  
 COUNTY OF  
 RENFREW  
 EASTERN ONTARIO  
 MINING DIVISION  
 SCALE: 1 INCH = 40 CHAINS

- DISPOSITION OF CROWN LANDS**
- PATENT, SURFACE AND MINING RIGHTS
  - SURFACE RIGHTS ONLY
  - MINING RIGHTS ONLY
  - LEASE, SURFACE AND MINING RIGHTS
  - SURFACE RIGHTS ONLY
  - MINING RIGHTS ONLY
  - LICENCE OF OCCUPATION
  - ROADS
  - IMPROVED ROADS
  - KING'S HIGHWAYS
  - RAILWAYS
  - POWER LINES
  - MARSH OR MUSKEG
  - MINES
  - CANCELLED
  - TRAILS

**NOTES**  
 This Map is Not To Be Used  
 FOR SURVEY PURPOSES.

Let and Concession Lines Shown hereon Are Projected From The Best Information Available. But Their True Position Is Not Guaranteed For Official Survey Purposes Consult The Original Survey Plans And Field Notes Of Records In The Ministry of Natural Resources

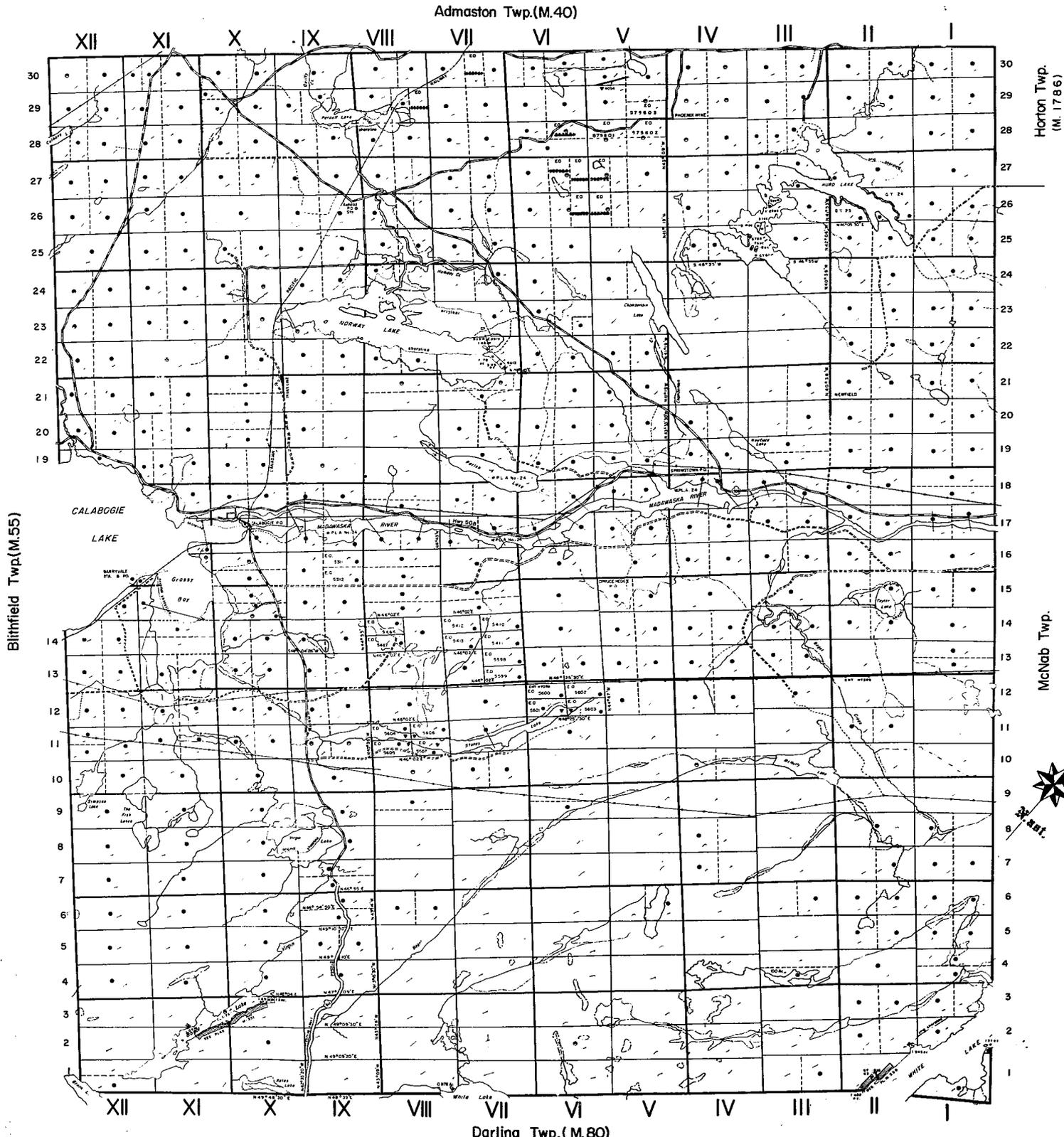
400' surface rights reservation along the shores of all lakes & rivers.

W.P.L.A. No.24 for Stearnville Development on Madawaska River extending from Con 1 to east part of Con IX to Ontario Hydro FILE: 83050 v.2.

DATE OF ISSUE  
 JUL - 6 1982  
 Ministry of Natural Resources  
 Ontario

PLAN NO.-M.47





THE TOWNSHIP  
OF *Admaston*  
47  
**BAGOT**  
COUNTY OF  
RENFREW  
EASTERN ONTARIO  
MINING DIVISION  
D.M. PEMBRIDGE  
SCALE: 1-INCH=40 CHAINS

**DISPOSITION OF CROWN LANDS**

- PATENT, SURFACE AND MINING RIGHTS
- SURFACE RIGHTS ONLY
- MINING RIGHTS ONLY
- LEASE, SURFACE AND MINING RIGHTS
- SURFACE RIGHTS ONLY
- MINING RIGHTS ONLY
- LICENSE OF OCCUPATION
- ROADS
- IMPROVED ROADS
- KNO'S HIGHWAYS
- RAILWAYS
- POWER LINES
- MARSH OR MUSKOG
- MINES
- CANCELLED
- TRAILS

**NOTES**  
This Map Is Not To Be Used  
FOR SURVEY PURPOSES.

Lot And Concession Lines Shown Hereon Are Projected From The Best Information Available, But Their True Position Is Not Guaranteed. For Official Survey Purposes Consult The Original Survey Plans And Field Notes Or Records In The Ministry of Natural Resources.

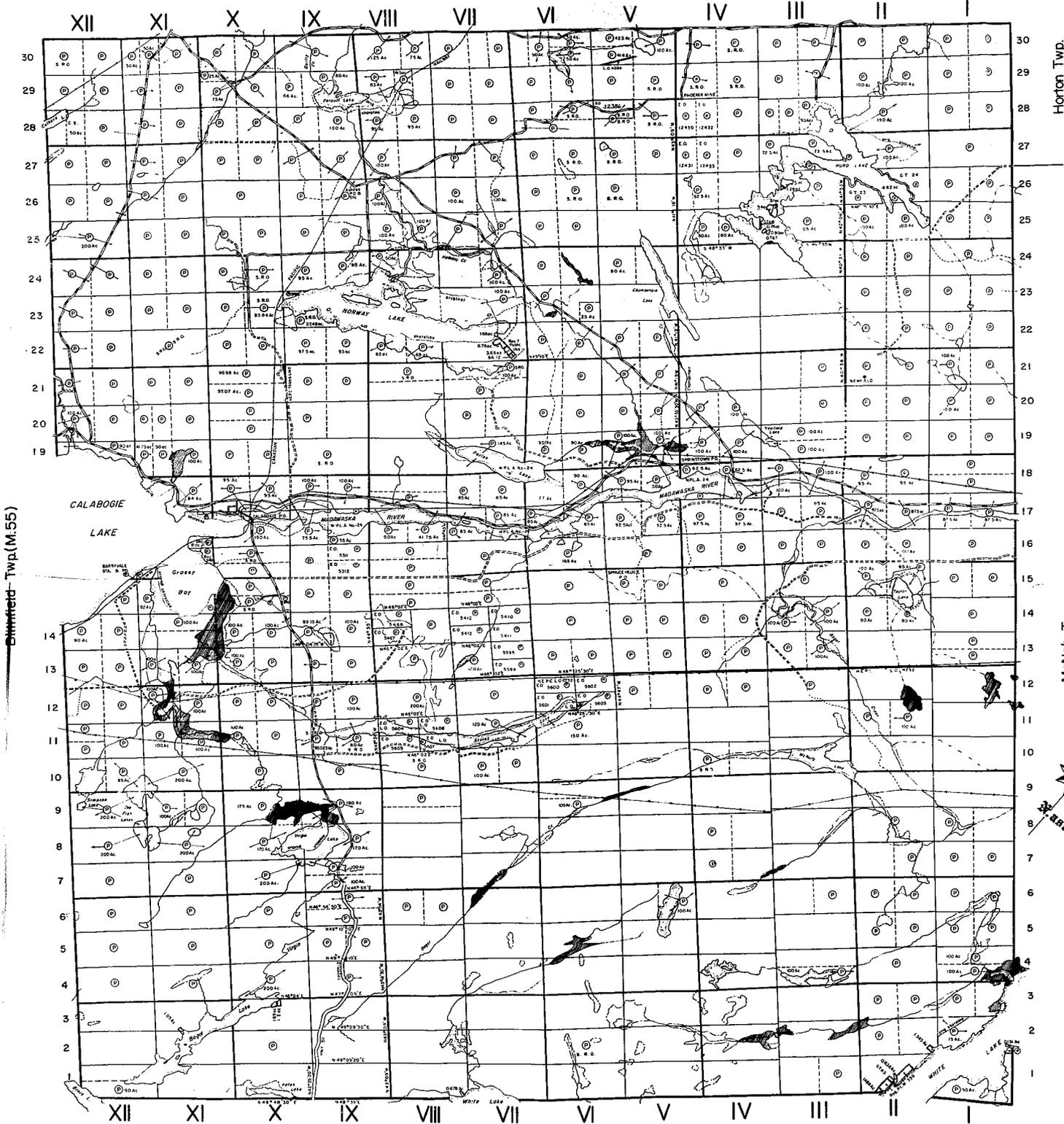
400' surface rights reservation along the shores of all lakes & rivers.

W.P.L.A. No.24 for Stewartville Development on Madawaska River extending from Con 1 to east part of Con IX to Ontario Hydro FILE: 83050 v.2.

DATE OF ISSUE  
JUN 24 1988  
Ministry of Natural Resources  
TORONTO

PLAN NO.-M.47

Admaston Twp.(M.40)



Blinfield Twp.(M.55)

Horton Twp.

McNab Twp.

Darling Twp.(M.80)

THE TOWNSHIP  
OF  
**BAGOT**  
COUNTY OF  
RENFREW  
EASTERN ONTARIO  
MINING DIVISION  
SCALE:1-INCH=40CHAINS

**LEGEND**

- PATENTED LAND
- CROWN LAND SALE
- LEASES
- LOCATED LAND
- LICENSE OF OCCUPATION
- MINING RIGHTS ONLY
- SURFACE RIGHTS ONLY
- ROADS
- IMPROVED ROADS
- KING'S HIGHWAYS
- RAILWAYS
- POWER LINES
- MARSH OR MUSKEG
- MINES
- CANCELLED
- TRAILS

**NOTES**

**This Map Is Not To Be Used FOR SURVEY PURPOSES.**

Lot And Concession Lines Shown Hereon Are Projected From The Best Informations Available, But Their True Position Is Not Guaranteed For Official Survey Purposes. Consult The Original Survey Plans And Field Notes Of Records In The Dept. Of Lands & Forests.

400' Surface rights reservations around all Lakes and Rivers

Flooded Lands Shown Thus:

For Status Of Summer Resort Locations Shown Thus:

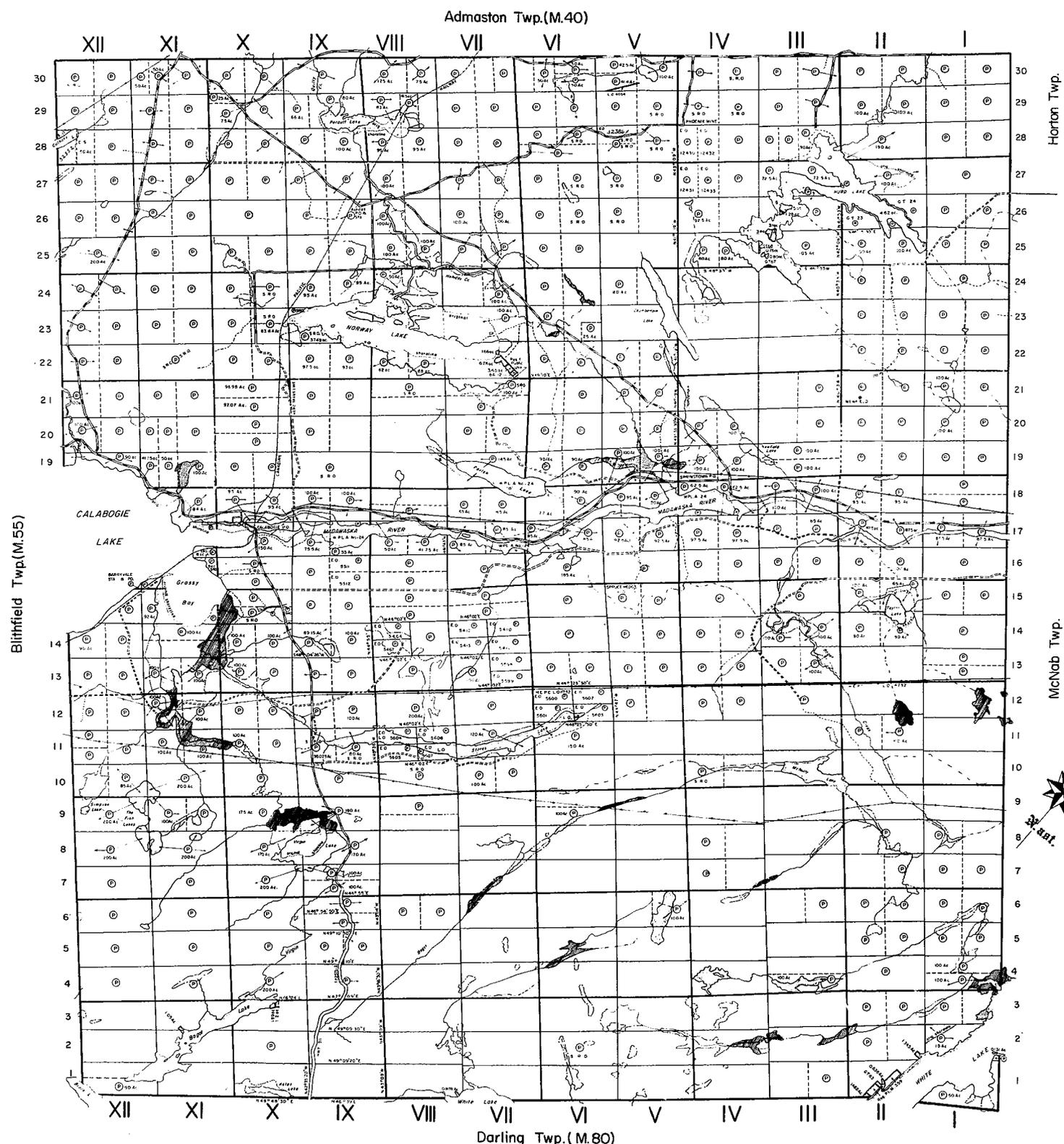
Please Contact Dept. Of Lands & Forests.

W.P.L.A. No.-24 "Stewartville Development" On Madawaska River To H.E.P.C. File: 83500 Vol.2. Callaghan Sp. Cons. & Estab. Proj. Loc. 11.



PLAN NO.-M.47

DEPARTMENT OF MINES  
—ONTARIO—



THE TOWNSHIP  
OF  
**BAGOT**  
COUNTY OF  
RENFREW  
EASTERN ONTARIO  
MINING DIVISION

SCALE: 1-INCH=40 CHAINS

**LEGEND**

PATENTED LAND	⊙
CROWN LAND SALE	⊙
LEASES	⊙
LOCATED LAND	⊙
LICENSE OF OCCUPATION	⊙
MINING RIGHTS ONLY	⊙
SURFACE RIGHTS ONLY	⊙
ROADS	—
IMPROVED ROADS	—
KING'S HIGHWAYS	—
RAILWAYS	—
POWER LINES	—
MARSH OR MUSKEG	—
MINES	—
CANCELLED	—
TRAILS	—

**NOTES**  
This Map is Not To Be Used  
FOR SURVEY PURPOSES.

Lot and Concession Lines Shown Hereon Are Projected from the Best Information Available, But Their True Position is Not Guaranteed. For Official Survey Purposes Consult the Original Survey Plans and Field Notes of Records in the Dept. of Lands & Forests.

400' Surface Rights Reservations around all Lakes and Rivers.

Flooded Lands Shown Thus:

For Status of Summer Resort Locations Shown Thus:

Please Contact Dept. of Lands & Forests.

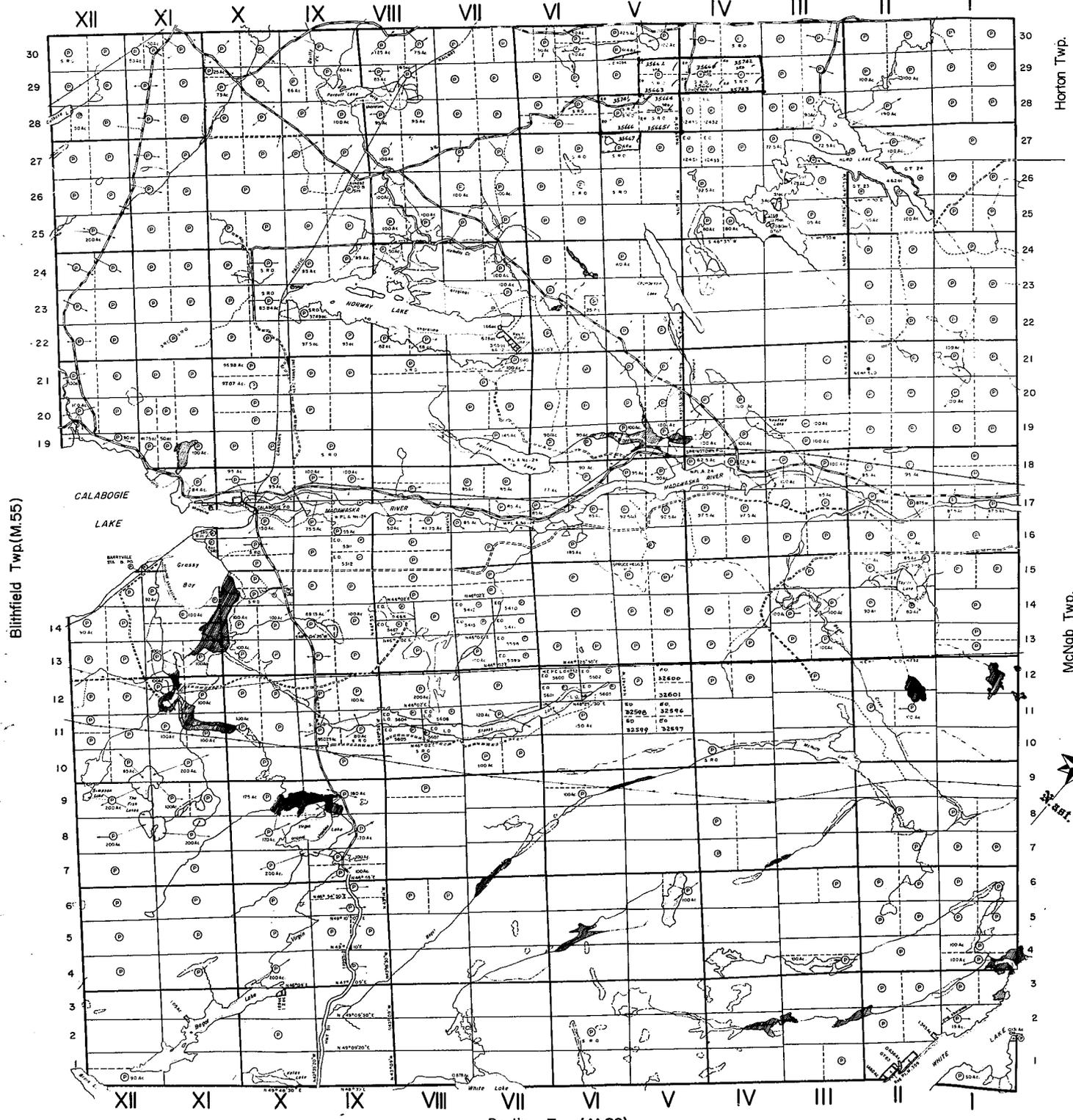
W.P.L. No. 24 "Steelside Development" On Madawaska River To H.E.P.C. File: 83050 Vol 2. Extending from Cont. to East Part, Exp. 12.

DATE OF ISSUE  
5th 3 1965  
ONTARIO DEPT. OF MINES

ONT. DEPT. OF MINES  
MINING LANDS BR.  
THIS MAP FOR CHECKING  
PURPOSES ONLY - MUST  
NOT BE SOLD.

PLAN NO.-M.47  
DEPARTMENT OF MINES  
—ONTARIO—

Admaston Twp.(M.40)



THE TOWNSHIP OF  
**BAGOT**  
COUNTY OF RENFREW  
EASTERN ONTARIO MINING DIVISION

SCALE 1-INCH=40 CHAINS

**LEGEND**

- PATENTED LAND
- CROWN LAND SALE
- LEASES
- LOCATED LAND
- LICENSE OF OCCUPATION
- MINING RIGHTS ONLY
- SURFACE RIGHTS ONLY
- ROADS
- IMPROVED ROADS
- KNO'S HIGHWAYS
- RAILWAYS
- POWER LINES
- MARSH OR MUSKEG
- MINES
- CANCELLED
- TRAILS

**NOTES**

This Map Is Not To Be Used FOR SURVEY PURPOSES.

Lot And Concession Lines Shown Hereon Are Projected From The Best Information Available, But Their True Position Is Not Guaranteed. For Official Survey Purposes Consult The Original Survey Plans And Field Notes Of Records In The Dept Of Lands & Forests.

400' Surface rights reservations around all Lakes and Rivers

Flooded Lands Shown Thus:

For Status Of Summer Resort Locations Shown Thus:

Please Contact Dept. Of Lands & Forests.

W.P.L. No.-24 "Stewartville Development" On Madawaska River To H.E.P.C. File: B3050 Vol.2. Excluding from 1961-1962 Part 10.

DATE OF ISSUE  
AUG 31 1967  
GEOLOGICAL DEPT. OF MINES



ONT. DEPT. OF MINES  
MINING LANDS BR.  
THIS MAP FOR CHECKING  
PURPOSES ONLY - MUST  
NOT BE SOLD.

PLAN NO.-M.47

DEPARTMENT OF MINES  
-ONTARIO-

Admaston Twp. (M.40)

THE TOWNSHIP  
A OF M47  
**BAGOT**  
COUNTY OF  
RENFREW  
EMBROKE DISTRICT  
SOUTHERN ONTARIO  
MINING DIVISION  
RESIDENT GEOLOGIST-TWEED  
SCALE: 1-INCH=40 CHAINS

**DISPOSITION OF CROWN LANDS**

PATENT, SURFACE AND MINING RIGHTS  
 . . . SURFACE RIGHTS ONLY  
 . . . MINING RIGHTS ONLY

LEASE, SURFACE AND MINING RIGHTS  
 . . . SURFACE RIGHTS ONLY  
 . . . MINING RIGHTS ONLY

**LICENCE OF OCCUPATION**

ROADS  
 IMPROVED ROADS  
 KING'S HIGHWAYS  
 RAILWAYS  
 POWER LINES  
 MARSH OR MUSKEG  
 MINES  
 CANCELLED  
 TRAILS

**NOTES**  
This Map Is Not To Be Used  
FOR SURVEY PURPOSES.

Lot And Concession Lines Shown Hereon Are Projected From The Best Information Available, But Their True Position Is Not Guaranteed For Official Survey Purposes. Consult The Original Survey Plans And Field Notes of Records In The Ministry of Natural Resources.

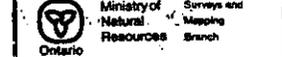
400' surface rights reservation along the shores of all lakes & rivers.

W.P.L.A. No.24 for Stewartville Development on Madawaska River extending from Con I to east part of Con IX in Ontario Hydro. FILE. 83050 v.2.

THE INFORMATION THAT APPEARS ON THIS MAP HAS BEEN COMPILED FROM VARIOUS SOURCES AND ACCURACY IS NOT GUARANTEED. THOSE WISHING TO STAKE MINING CLAIMS SHOULD CONSULT WITH THE MINING RECORDER, MINISTRY OF NORTHERN DEVELOPMENT AND MINES, FOR ADDITIONAL INFORMATION ON THE STATUS OF THE LANDS SHOWN HEREON.



PLAN NO.-M.47



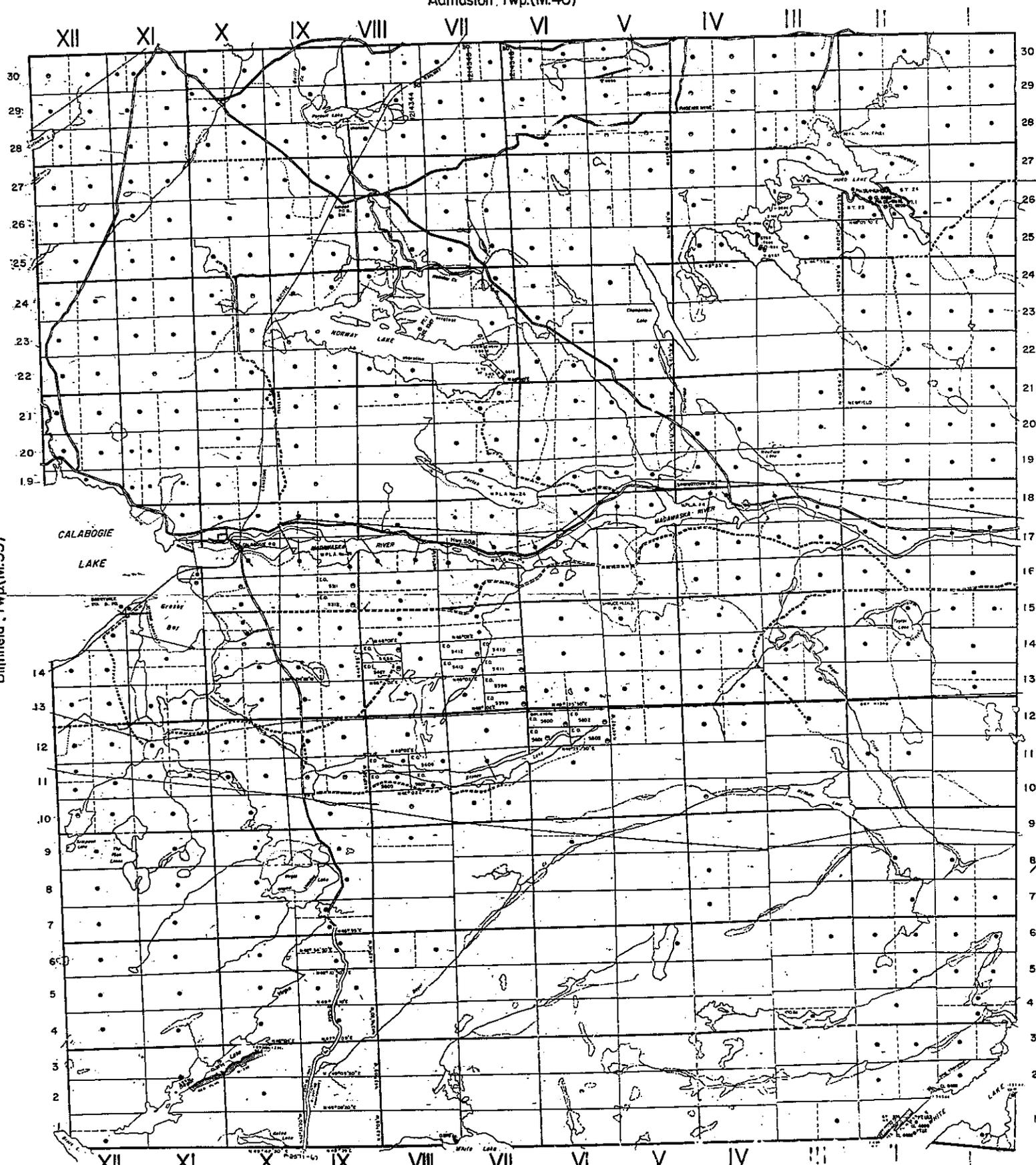
Horton Twp.  
(M. 1786)

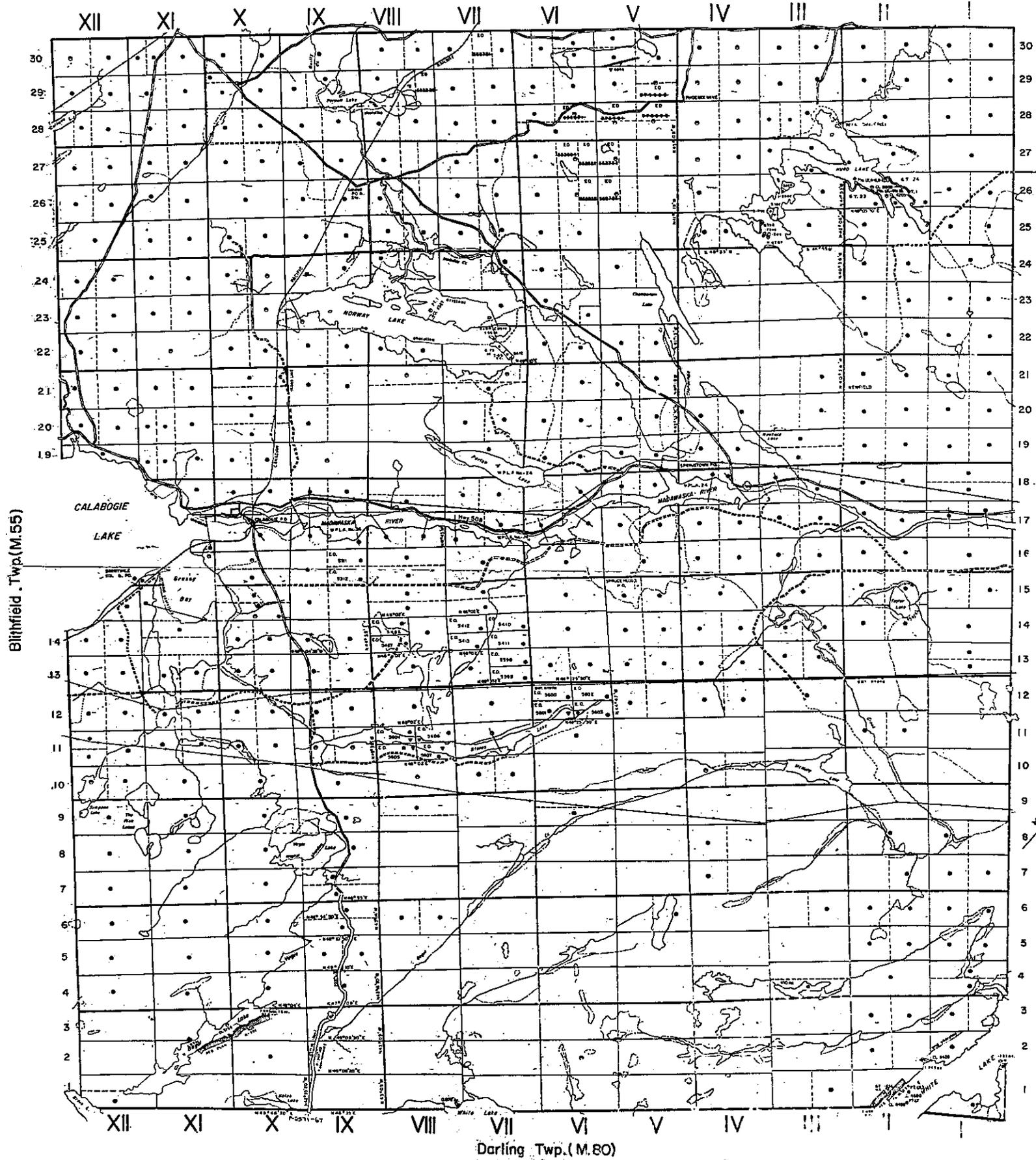
McNab Twp.



Darling Twp. (M.80)

Blithfield Twp. (M.55)





A OF M47  
**BAGOT**  
 COUNTY OF  
 RENFREW,  
 KEMBRIDGE DISTRICT  
 SOUTHERN ONTARIO  
 MINING DIVISION  
 RESIDENT GEOLOGIST-TWEED  
 SCALE: 1-INCH=40 CHAINS

**DISPOSITION OF CROWN LANDS**

- PATENT, SURFACE AND MINING RIGHTS
- SURFACE RIGHTS ONLY
- MINING RIGHTS ONLY
- LEASE, SURFACE AND MINING RIGHTS
- SURFACE RIGHTS ONLY
- MINING RIGHTS ONLY
- LICENCE OF OCCUPATION
- ROADS
- IMPROVED ROADS
- KING'S HIGHWAYS
- RAILWAYS
- POWER LINES
- MARSH OR MUSKEG
- MINES
- CANCELLED
- TRAILS

**NOTES**  
 This Map Is Not To Be Used  
 FOR SURVEY PURPOSES

Lot And Concession Lines Shown Hereon Are Projected From The Best Information Available, But Their True Position Is Not Guaranteed. For Official Survey Purposes Consult The Original Survey Plans And Field Notes Of Records In The Ministry Of Natural Resources.

400' surface rights reservation along the shores of all lakes & rivers.

W.P.L.A. No.24 for Stewartville Development on Madawaska River extending from Con 1 to east part of Con IX to Ontario Hydro. FILE. 83050-v.2



DATE OF ISSUE  
 1994  
 SOUTHERN ONTARIO  
 MINING DIVISION

THE INFORMATION THAT APPEARS ON THIS MAP HAS BEEN COMPILED FROM VARIOUS SOURCES AND ACCURACY IS NOT GUARANTEED. THOSE WISHING TO STAKE MINING CLAIMS SHOULD CONSULT WITH THE MINING RECORDER, MINISTRY OF NORTHERN DEVELOPMENT AND MINES, FOR ADDITIONAL INFORMATION ON THE STATUS OF THE LANDS SHOWN HEREON.




PLAN NO.-M.47

Ministry of Natural Resources  
 Ontario  
 Surveys and Mapping Branch



Admaston Twp.(M.40)



THE TOWNSHIP  
A OF M47  
**BAGOT**  
COUNTY OF  
RENFREW  
CAMBROKE DISTRICT  
SOUTHERN ONTARIO  
MINING DIVISION  
RESIDENT GEOLOGIST-TWEED  
SCALE:1-INCH=40 CHAINS

- DISPOSITION OF CROWN LANDS**
- PATENT, SURFACE AND MINING RIGHTS
  - SURFACE RIGHTS ONLY
  - MINING RIGHTS ONLY
  - LEASE, SURFACE AND MINING RIGHTS
  - SURFACE RIGHTS ONLY
  - MINING RIGHTS ONLY
- LICENCE OF OCCUPATION**
- ROADS
  - IMPROVED ROADS
  - KING'S HIGHWAYS
  - RAILWAYS
  - POWER LINES
  - MARSH OR MUSKOG
  - MINES
  - CANCELLED
  - TRAILS

**NOTES**  
This Map Is Not To Be Used  
FOR SURVEY PURPOSES.

Lot And Concession Lines Shown Hereon Are Projected From The Best Information Available, But Their True Position Is Not Guaranteed For Official Survey Purposes Consult The Original Survey Plans And Field Notes Of Records In The Ministry Of Natural Resources.

400' surface rights reservation along the shores of all lakes & rivers.

W.P.L.A. No.24 for Stewartville Development on Madawaska River extending from Con 1 to east part of Con IX to Ontario Hydro. FILE. 83050 v.2.

DATE OF ISSUE  
AUG 01 1995  
SOUTHERN ONTARIO  
MINING DIVISION

THE INFORMATION THAT APPEARS ON THIS MAP HAS BEEN COMPILED FROM VARIOUS SOURCES AND ACCURACY IS NOT GUARANTEED. THOSE WISHING TO MAKE MINING CLAIMS SHOULD CONSULT WITH THE MINING RECORDS, MINISTRY OF NORTHERN DEVELOPMENT AND MINES, FOR ADDITIONAL INFORMATION ON THE STATUS OF THE LANDS SHOWN HEREON.

RECEIVED  
JUL 11 1995

PLAN NO.-M.47

Ministry of Natural Resources  
Ontario  
Surveys and Mapping Branch