Heritage at Risk



Contents

Heritage at Risk	III	North East Lincolnshire (UA)	57
		North Lincolnshire (UA)	59
The Register	VII	Nottingham, City of (UA)	63
Content and criteria	VII	Nottinghamshire	65
Criteria for inclusion on the Register	IX	Ashfield	65
Reducing the risks	XI	Bassetlaw	65
Key statistics	XIV	Broxtowe Gedling	69 70
Publications and guidance	XV	Mansfield	70 71
Key to the entries	XVII	Newark and Sherwood	72
Entries on the Register by local planning authority	XIX	Rushcliffe Rutland (UA)	75 76
Derby, City of (UA)	I		
Derbyshire	2		
Amber Valley	2		
Bolsover	4		
Chesterfield	5		
Derbyshire Dales	6		
Erewash	7		
High Peak	8		
North East Derbyshire	9		
Peak District (NP)	10		
South Derbyshire	10 13		
Leicester, City of (UA)			
Leicestershire	16		
Charnwood	16 18		
Harborough	19		
Hinckley and Bosworth Melton	20		
North West Leicestershire	21		
Lincolnshire	22		
Boston	22		
East Lindsey	23		
Lincoln	31		
North Kesteven	33		
South Holland	35		
South Kesteven	37		
West Lindsey	42		
Northamptonshire	48		
Corby	48		
, Daventry	48		
East Northamptonshire	51		
Kettering	53		
Northampton	54		
South Northamptonshire	54		
Wellingborough	57		

II







he East Midlands Heritage at Risk Register now incorporates entries in the North Lincolnshire and North East Lincolnshire local authority areas, which were formerly included in the Yorkshire Heritage at Risk Register. This move reflects the responsibilities for planning advisory and statutory functions in these areas that are now vested in Historic England's East Midlands team. We welcome the restoration of historic Lincolnshire – at least for Historic England's purposes! This administrative realignment largely accounts for the increase in East Midlands Register entries in 2016. The bald statistics mask continued success in removing sites from the Register.

Anthony Streeten, East Midlands Planning Director, who passed away this year, was a tireless champion of solutions to heritage at risk problems. Many fine places owe their new lease of life to him and the region will benefit from his foresight and work for years to come.

Louise Brennan Acting Planning Director, East Midlands



Anthony had key roles in securing the futures of The Crescent (see cover) and St Mary's Freeby (following), both of which have been very complex cases. These buildings are simply too valuable for the nation to lose, but we could have lost them

nevertheless. Now they look forward to playing important, productive roles within their respective communities. At a host of other places now off the Register, or making good progress towards it, Anthony's decisive interventions and guidance have proved invaluable.

Persistence and the ability to foresee, prompt and seize opportunities when they arise are vital skills for tackling heritage at risk. Instant success is rare and it is particularly encouraging when long-term projects finally bear fruit. You won't find **Stydd Hall** in the 2016 Register, nor **Crowland Abbey**, following Historic England grantaided repairs. **Building 17, Cromford Mill** was opened as a visitor gateway for the **Derwent Valley Mills World Heritage Site** to great acclaim in 2016; another landmark in the rescue of Arkwright's internationally renowned factory complex. The Heritage Lottery Fund has made a crucial contribution here and at many other places across the region.

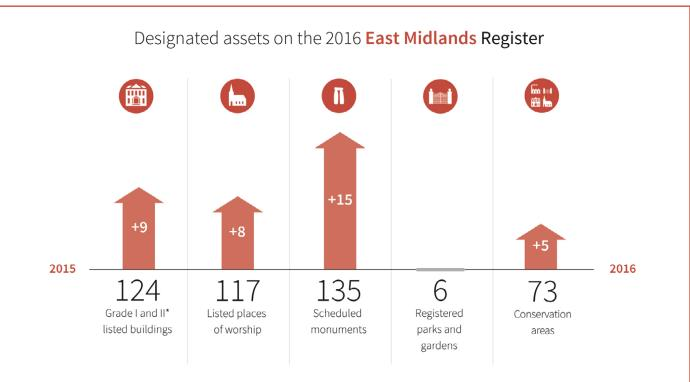
Each year brings new information about important heritage that may be eligible for inclusion on the Register. We aim to follow up each referral not only with an assessment, but also advice and in some cases, repair grants. We rely on our partners in local authorities, church authorities and trusts to bring heritage at risk to our attention, and to help find solutions.

This year **Bromley House** in Nottingham (a historic subscription library) has entered the Register, along with **Moulton Mill** near Spalding (the tallest windmill in the country). So too has **Lumsdale Mills** (an early water-powered industrial complex) and **Barlborough Hall** (a fine country house which has hosted a school since 1939), both in Derbyshire. In all these cases we are already giving advice and discussing grants.

The appearance on the Register of two more key conservation areas in **Nottingham** may come as a surprise. **The Lace Market** was a much celebrated conservation success, having been rescued from the wrecker's ball to become a highly distinctive academic, business and leisure quarter. **Old Market Square**, the heart of Nottingham, also faces new challenges. Both demonstrate that continuing vigilance is required to keep conservation areas in good health, delivering vibrancy and growth. Again, we are already working closely with Nottingham City Council and look forward to significant progress in the near future.

Ben Robinson Principal Adviser, Heritage at Risk

Cover image: Conservation work at **The Pump Room, Buxton, Derbyshire**, is a significant landmark in the long-awaited project to return the entire Crescent spa complex to its former splendour. The Pump Room catered to discerning Victorian visitors who wished to sample the famous mineral water within suitably genteel surroundings, rather than from street fountains. Substantial grant aid from the Heritage Lottery Fund, local authorities, the Local Enterprise Partnership and Historic England has facilitated this major regeneration project.



There are 455 assets on the East Midlands Register, 37 more than in 2015

Church of St Mary Freeby, Leicestershire



It is an extraordinary fact that ecclesiastical law requires the demolition of churches that have been closed for worship, for which no alternative use and owner can be found.

This ignominious end was faced by the beautiful medieval church of St Mary, a grade I listed building, which had been

at the heart of the small community of Freeby for seven hundred years.

Medieval church builders were equipped with incredible skill and great feel for architectural quality, ensuring that their creations were both pleasing close up and prominent in the landscape. Unfortunately they could not analyse the load-bearing qualities of their building sites scientifically, nor could they foresee how these might change in the future.

The ground on which St Mary's sits, to good dramatic effect, has been vulnerable to cycles of deluge and drought, causing the church's foundations to shift and consequently extensive movement and fracture of masonry at a higher level.

At the beginning of the new millennium the condition of St Mary's had become so bad that it was no longer used for services. The tiny parish could not manage the severity of the problems alone, so reluctantly the church was set on a path towards closure.

Following several years of dialogue between the parishioners, the church authorities and Historic England, funding and technical advice was ultimately provided by Historic England, the Heritage Lottery Fund and the Churches Conservation Trust.

Comprehensive repairs that addressed structural weakness, roof and masonry defects and drainage problems were finally completed early in 2016. Though no longer used for regular worship, St Mary's is now in the care of the Churches Conservation Trust. Its place in the community and region has been safeguarded for generations to come.

Beauvale Priory Greasley, Nottinghamshire

Beauvale Priory occupies the quintessential, picturesque location particularly associated with the Carthusian Order of monks. However, the quiet contemplative life that they tried to sustain here was shattered by the Reformation. Two Beauvale priors were martyred for refusing to accept Henry VIII as the head of the church in England. Both were eventually recognised as saints by the Catholic Church.

Founded in 1343, Beauvale Priory was one of only nine charterhouses of the Carthusian Order in medieval England, and is now one of the most complete surviving sites.

After many years as part of a tenanted farm the priory remains had declined to a very poor condition. Masonry was loose, open-jointed and damaged by plant growth; walls were propped to prevent collapse, and there was no effective guttering for the roofed buildings.

The first phase of Historic England grant-aided repairs focused on the grade II* listed remains of the priory church and prior's lodgings.



The current owners have diversified their farming business, running a characterful tea room and encouraging educational visits and functions. The priory remains take centre stage.

The completion of a second phase of grant-aided repairs at the former gatehouse and precinct walls will see Beauvale Priory removed from the Heritage at Risk Register.

50th Anniversary of Conservation Areas

In 2017, Historic England will celebrate the 50th anniversary of conservation areas. These precious historic areas, from urban and industrial to rural and remote, create a strong sense of place and are likely to be what you think of when you think of special local character.

We'll carry out research into people's attitudes towards conservation areas and the challenges they

face in protecting them. We also plan to analyse local authorities' conservation area survey data to better understand what puts conservation areas up and down the country at risk. Finally, at a time when local authority resources are under pressure, we'll ask how local civic groups and organisations can become more involved to help safeguard conservation areas.

For more information contact:

Ben Robinson, Historic England East Midlands 2nd floor, Windsor House, Cliftonville, Northampton, NN1 5BE

Telephone: 01604 735 460

Email: eastmidlands@HistoricEngland.org.uk

Twitter: @HE_EastMids

For a different format of this document contact our customer services department on:

Telephone: 0370 333 0608 Textphone: 0800 015 0516 Email: customers@HistoricEngland.org.uk

Product code: 52033

Find out what's at risk by searching or downloading the online Heritage at Risk Register at:

HistoricEngland.org.uk/har

THE REGISTER

Content and criteria

DESIGNATION

Definition

All the historic environment matters but there are some elements which warrant extra protection through the planning system. These are included in the National Heritage List for England (NHLE), an online searchable database of designated assets. Since 1882, when the first Act protecting ancient monuments and archaeological remains was passed, government has been developing the designation system. Listing, which is applied to buildings, emerged from the post-Blitz 1940s Planning Acts. There are now nearly 400,000 designated assets on the NHLE including listed buildings, scheduled monuments, registered parks and gardens, registered battlefields and protected wreck sites.

Historic England, as the government's expert adviser, is responsible for making recommendations – but it is still the Secretary of State at the Department for Culture, Media and Sport who makes the decisions on whether an asset is designated. Understanding and appreciation develop constantly, which makes keeping the designation base up-to-date a never-ending challenge.

While still responding to threat-driven cases, our approach is now more strategic, based around thematic and area-based projects. Recent developments have seen a greater striving for openness and transparency in the process of designating a site, and better communication of what makes something special.

In June 2016 Historic England launched Enriching the List, a crowdsourcing initiative opening up the entries on the National Heritage List to contributions by users. Anyone can register as a volunteer and submit extra information about one of the assets on the List or submit photographs to illustrate it. This additional content will then be available for anyone to view with but separate from the official List Entry.

Alongside the nationally designated assets found on the National Heritage List for England are locally designated assets. Best known are conservation areas, but local authorities can also create lists of locally valued assets. Most archaeological sites of significance are not scheduled, but rely on local identification and management for their protection.

LISTED BUILDINGS

Listing is by far the most commonly encountered type of designation. A listed building (or structure) is one that has been designated as being of special architectural or historic interest. The older and rarer a building is, the more likely it is to be listed. Buildings less than 30 years old are listed only if they are of very high quality and under threat. Listing is mandatory: if special interest is believed to be present, then the Department for Culture Media and Sport has a duty to add the building to the List.

Listed buildings are graded I, II* and II. Grade I buildings are of outstanding interest, and II* are particularly important buildings of more than special interest; together they amount to 8% of all listed buildings. The remaining 92% are of special interest and are listed grade II.

There are over 376,000 listed entries on the NHLE of buildings of special architectural or historic interest. Entries on the statutory list sometimes group together a number of separate buildings: a terrace will be counted as one entry, rather than as separate units. Entries on this Register reflect how buildings are grouped and recorded on the statutory list.

Structures can occasionally be dual designated (both listed as buildings and scheduled as monuments). In such cases, scheduling controls take precedence.

SCHEDULED MONUMENTS

Scheduled monuments include single archaeological sites and complex archaeological landscapes. Nearly 20,000 examples have been designated because of their national importance. Scheduled monuments are not graded. They cover human activity from the prehistoric era, such as burial mounds, to 20th century military and industrial remains. For the millennia before written history, archaeology is the only testament to innumerable generations of people of whom there is no other record.

The later 20th century saw unprecedented changes to the landscape. As a result, some types of historic site that once were commonplace began to become rare. Those that survive often represent just small islands of what once characterised broad sweeps of our towns and countryside. Although protected by law, scheduled monuments are still at risk from a wide range of processes and intense pressures outside of the planning system. These include damage from cultivation, forestry and, often most seriously of all, wholly natural processes such as scrub growth, animal burrowing and coastal erosion. Scheduling is discretionary, and many archaeological sites of potential importance are not designated. Instead, they are managed through the planning system and other regimes.

VII

REGISTERED PARKS AND GARDENS

There are over 1,600 designed landscapes on the current Historic England Register of Historic Parks and Gardens of Special Historic Interest. These registered landscapes are graded I, II* or II, and include private gardens, public parks and cemeteries, rural parkland and other green spaces. They are valued for their design and cultural importance, and are distinct from natural heritage designations.

Inclusion on the Historic England Register of Historic Parks and Gardens brings no statutory controls, but there is a clear presumption in favour of upholding their significance in government planning guidance, so they do gain protection. Local authorities are required to consult Historic England on applications affecting sites registered as grade I or II*, and the Gardens Trust on sites of all grades. The setting of other designated heritage assets can also protect registered landscapes.

REGISTERED BATTLEFIELDS

Historic England's Register of Historic Battlefields was set up in 1995, and is our youngest category of designation. Its aim is to protect and promote those sites where history was made through military engagement which can be securely identified on the ground. They range from the Battle of Maldon (991) to Sedgemoor (1685): almost half date from the period of the civil wars in the mid-17th century. These special places, where often thousands were killed, deserve our recognition and respect. Recently, additions have been made to the Register of Historic Battlefields for the first time since its creation. There are now 46 registered battlefields.

Protection is needed to prevent encroachment through inappropriate development, or insensitive (and damaging) metal detecting, which can permanently alter the archaeological record. As with registered parks and gardens, there is a clear presumption in favour of protecting registered battlefields in government planning policy.

PROTECTED WRECK SITES

England's 49 protected wreck sites represent a tiny proportion of the 33,000 or so pre-1945 wrecks and recorded casualties that are known to lie in the territorial waters. Wreck sites can be of importance for different reasons: the distinctive design or construction of a ship, the story it can tell about its past, its association with notable people or events and its cargo. The Protection of Wrecks Act 1973 empowers the appropriate Secretary of State to designate a restricted area around a vessel to protect it or its contents from unauthorised interference, and Historic England administers the attendant licensing scheme for divers seeking access.

CONSERVATION AREAS

Conservation areas are designated by local authorities and are areas of particular architectural or historic interest, the character or appearance of which it is desirable to preserve or enhance. For almost 50 years, ever since the 1967 Civic Amenities Act, conservation areas have proved a highly effective mechanism for managing change on an area-wide basis. There are currently nearly 10,000 conservation areas in England including town and city centres, suburbs, industrial areas, rural landscapes, cemeteries and residential areas. They form the historic backcloth to national and local life and are a crucial component of local identity.

Criteria for inclusion on the Register

RISK ASSESSMENTS

Heritage assets included on the Register are risk assessed according to the nature of the site rather than the type of designation. Building or structure assessments are used for secular listed buildings and structural scheduled monuments, typically masonry remains. Archaeology assessments are used for scheduled earthworks and below-ground remains. Thus a scheduled monument may appear on the Register in either or both the building and structure and the archaeology sections depending upon what puts it at risk. Listed buildings that are in use as places of worship are assessed using the places of worship assessment. Registered parks and gardens, conservation areas, battlefields and protected wreck sites have their own assessments because they each have their own particular characteristics and factors that may put them at risk.

BUILDINGS AND STRUCTURES

To be considered for inclusion on the Register, buildings or structures must be:

- designated and included on the National Heritage List for England
- a grade I or II* listed building
- a grade II listed building in London
- a structural scheduled monument with upstanding remains
- in secular (non-worship) use

Buildings or structures are assessed on the basis of condition and, where applicable, occupancy (or use) reflecting the fact that a building which is occupied is generally less vulnerable than one that is not.

Occupancy (or use) is assessed as 'vacant', 'part occupied', 'occupied', 'not applicable', or occasionally, 'unknown'. Many structures fall into the 'not applicable' category for example: ruins, walls, gates, headstones or boundary stones.

Condition is assessed as 'very bad', 'poor', 'fair' or 'good'. The condition of buildings or structures on the Register is typically very bad or poor, but can be fair or, very occasionally, good. This reflects the fact that some buildings or structures are vulnerable because they are empty, underused or face redundancy without a new use to secure their future. Assessing vulnerability in the case of buildings in fair condition necessarily involves judgement and discretion. A few buildings remain on the Register in good condition, having been

repaired or mothballed, but still awaiting a new use or occupancy.

Buildings or structures are removed from the Register when they are fully repaired/consolidated, and their future secured either through occupation and use, or through the adoption of appropriate management.

PLACES OF WORSHIP

To be considered for inclusion on the Register places of worship must be designated and listed grade I, II* or II on the National Heritage List for England, and be used as a public place of worship at least six times a year.

Places of worship are assessed on the basis of condition only. If a place of worship is in very bad or poor condition it is added to the Register. This includes places of worship which are generally in fair or good condition but have major problems with one key element, like the tower.

Historic England has visited and assessed listed places of worship considered to be in poor or very bad condition according to local assessments. Those that are identified as at risk are included on the Register.

Once on the Register, places of worship can move through the condition categories (e.g. from very bad to poor, to fair, even good) as repairs are implemented and the condition improves, until they are fully repaired and can be removed from the Register. This means that there are some places of worship in good condition on the Register but with outstanding issues still to be resolved at the time when they were assessed.

ARCHAEOLOGY

To be considered for inclusion on the Register archaeological sites must be designated as scheduled monuments and included on the National Heritage List for England. Archaeology assessments cover scheduled earthworks and buried archaeology. The risk assessment is based on their condition and vulnerability, the trend in their condition, and their likely future vulnerability. A site's condition is expressed in terms of the scale and severity of adverse effects on it ranging from 'extensive significant problems', to 'minor localised problems'.

Archaeological entries are removed from the Register once sufficient progress has been made to address the identified issues, and a significant reduction in the level of risk has been demonstrated.

PARKS AND GARDENS

To be considered for inclusion on the Register parks and gardens must be designated as grade I, II* or grade II and included on the National Heritage List for England. Parks and gardens are assessed in terms of condition and vulnerability. Steps being taken by owners to address problems are also taken into consideration.

Parks and gardens assessed as being at risk are typically affected by development and neglect. They have frequently been altered by development or are faced with major change. The original function of these landscapes has often changed and divided ownership leads to the loss of their cohesive historic design.

Park and garden entries are removed from the Register once steps have been taken to address issues and positive progress is being made.

BATTLEFIELDS

To be considered for inclusion on the Register battlefields must be designated and included on the National Heritage List for England. Battlefields deemed to be at risk of loss of cultural significance are included on the Register.

The principal risks and threats are:

- development pressure e.g. encroachment of buildings
- pressures of particular use within the site e.g. arable cultivation
- · damage e.g. unregulated metal detecting

Battlefields are removed from the Register either when damaging activities cease, are managed, or when threats recede due to effective planning.

WRECK SITES

To be considered for inclusion on the Register wrecks must be designated and included on the National Heritage List for England. Wreck sites are assessed based on their current condition, vulnerability and the way they are being managed.

Wrecks are vulnerable to both environmental and human impacts. Risks that contribute to inclusion on the Register range from unauthorised access to erosion and fishing damage.

The monitoring process ensures that the significance of the site is identified and maintained. In spite of the inherent difficulties in caring for this type of site, careful management must be maintained.

Wrecks are removed from the Register once an appropriate management and monitoring regime is operational.

CONSERVATION AREAS

Historic England has asked every local authority in England to complete (and update as appropriate) a survey of its conservation areas, highlighting current condition, threats and trends. Conservation areas that are deteriorating, or are in very bad or poor condition and not expected to change significantly in the next three years, are defined as being at risk.

The approach taken to assess conservation areas at risk has been refined since the first survey in 2008/2009. The information provides a detailed assessment of each conservation area. An overall category for condition, vulnerability and trend is included for each conservation area on this Register. Conservation areas identified as at risk in 2009, but not reassessed since using the revised methodology, are included on the Register but with limited information.

Conservation areas are removed from the Register once plans have been put in place to address the issues that led to the conservation area being at risk, and once positive progress is being made.

Reducing the risks

One of the primary aims of the Historic England Corporate Plan 2015-2018 is reducing the risk to heritage assets. In order to achieve this aim we are working to:

- better understand the nature and extent of risk
- encourage others to save and re-use heritage at risk
- build the capacity of the sector to deliver solutions for heritage at risk
- provide advice and grants to help remove heritage from the Register

Dedicated Heritage at Risk teams in our nine regional offices are tasked with achieving this aim.

Whilst each type of heritage asset and individual site will require its own approach and solution, there are some general approaches that are relevant to all 'at risk' assets. Finding solutions for heritage at risk requires working in close partnership with owners, local planning authorities and a wide variety of other organisations. The provision of clear advice is essential to further understanding of heritage at risk.

Maintenance and occupation or use (where appropriate) are essential in preventing heritage from becoming at risk. Maintenance of assets already at risk can prevent them from decaying further. Without maintenance, the cost of repair and consolidation escalates the challenge for owners and occupiers increases, and the scope for affordable solutions declines.

The Heritage at Risk Register helps us understand what factors lead to heritage assets becoming at risk, what action is most likely to influence their condition and where resources can be focused to best effect. Historic Environment Records and local heritage at risk registers, maintained by local authorities, are additional repositories of information on local historic assets. They underpin the work of local authority historic environment services and can help improve the protection, conservation and management of heritage assets.

Historic England provides a wide range of published guidance on reducing the risks, including: finding partners, funding, new uses for heritage assets, and enforcing urgent works and repairs. These are available to download from our website, www.historicengland.org.uk. Key publications and guidance are listed on pages XV-XVI.

BUILDINGS AND STRUCTURES

Our nine regional teams can help existing and potential owners, developers and local authorities with the assessment of risk and the identification of appropriate programmes of repair. They can advise on the benefits of additional survey and assessment, help with feasibility studies and with brokering solutions. In particularly difficult cases, they can draw on the additional expertise of our national advisers specialising in structural engineering, quantity surveying, development economics, enforcement and planning law.

Historic England can help with access to funding. We have two principal grant streams ourselves: Repair Grants for Heritage at Risk for all asset types and Section 17 Management Agreements which are smaller grants for scheduled monuments. More information on funding can be found on the Historic England website. The support of other grant providers, including the Heritage Lottery Fund and Natural England, is also critical.

We know how useful our own Register is in managing risk, prioritising action and engaging partners. We are therefore working with local authorities to encourage them to develop strategies for tackling buildings in poor condition. These strategies should include the use of enforcement powers; 'Stopping the Rot' is our published guidance on this. Our Heritage at Risk Solicitor can provide training and support for local authorities considering enforcement action. In certain circumstances we can also provide grant aid to underwrite the cost of serving Urgent Works and Repairs Notices.

Building preservation trusts (BPTs) offer a tried and tested way of saving buildings at risk. We have close links with the <u>Architectural Heritage Fund</u> and fund their regional support officers to work across the country. They help BPTs and other notfor-profit organisations to access funding, carry out feasibility studies and develop solutions for buildings at risk. The <u>Heritage Network Trust</u> also provides information about support officers and BPTs. Guidance and case studies are available on the <u>Historic England</u> website.

PLACES OF WORSHIP

Regular maintenance helps to keep all buildings in good condition but those suffering major problems need repairs to minimise the risks to both the structure and the contents. Keeping drains and gutters clear so that water is taken away from the building efficiently is the most important thing congregations can do as this stops small problems developing into unnecessary crises. The overflowing gutter soon soaks the wall beneath, rots the roof timbers behind it and makes the whole building vulnerable.

In some areas congregations group together to engage reputable contractors at competitive rates to clear gutters and rainwater goods. Such cooperation enables them to get good quality work carried out at reasonable prices by firms that understand historic buildings. The <u>Maintenance</u> <u>Cooperatives Project</u> run by the Society for the Protection of Ancient Buildings helps to connect, inform and empower those people who look after places of worship. Other successful initiatives include the Yorkshire Maintenance Project run by the National Churches Trust.

The Heritage Lottery Fund runs the <u>Grants for Places</u> of <u>Worship</u> scheme. The main focus of the scheme is fabric repairs but it also provides funds for modest changes to enhance community use of the building. Historic England's architects and surveyors, based in our regional Heritage at Risk teams, provide technical advice to the Heritage Lottery Fund on fabric repairs to ensure appropriate conservation standards are met.

The Government's <u>Listed Places of Worship scheme</u>, enabling the reclaiming of VAT on eligible repairs, maintenance and authorised alterations, is available to all listed places of worship, whether they have obtained grants or are funding work themselves. Local and national charities also offer grants.

Historic England supports congregations wanting to keep their places of worship in use and recognises the need for appropriate new facilities such as kitchens and toilets that are sensitive to the building's special character. New Work in Historic Places of Worship helps congregations understand how changes can be achieved.

A network of support officers, employed locally but part funded by Historic England, offers direct advice and encouragement to congregations. Projects to effect repairs and develop necessary new facilities for both the community and visitors are breathing a new lease of life into these treasured parts of our heritage.

ARCHAEOLOGY

The excellent progress which is being made with reducing the number of scheduled monuments on the Register continues to demonstrate the value which owners and land managers are placing upon the positive management of archaeological sites.

The large majority of the 19,850 scheduled monuments in England are on land classified as agricultural. Effective information sharing with Natural England and Defra is therefore of great importance for prioritising management action and for targeting agrienvironment grant schemes to best effect. This has been especially important under the new Countryside Stewardship Scheme, under which the first agreements commenced in January 2016. Historic England, Natural England and local authority curators have collaborated on developing a new web portal for the scheme which provides local advice to support landowner applications. Our work in partnership with

Natural England on agri-environment schemes has removed 778 scheduled monuments from the Register since 2009. We also continue to work closely with the Heritage Lottery Fund to identify the nationally important monuments deserving of grant-aid for enhanced conservation, presentation and access projects.

Loss and damage as a consequence of arable cultivation remains the greatest source of risk to scheduled monuments on the Register. The Conservation of Scheduled Monuments in Cultivation (COSMIC) project has provided updated risk assessments for all sites affected by arable cultivation on the Register. It provides bespoke recommendations for each monument, enabling cultivation to continue where it does not present a risk. It will also be an important tool for advising owners on the longer term management of their monuments as the existing ten year Environmental Stewardship agreements gradually expire.

Although great progress has been made, analysis of entries on the Register shows that prehistoric barrows continue to be one of the most 'at risk' types of archaeological site on the Register. Unmanaged woodland, tree, scrub and bracken growth remains one of the most widespread causes of long-term damage to both urban and rural archaeological sites - even if the effects are not as visible or as immediately destructive as other processes. In most cases simple, low cost but regular maintenance is the key. The delivery of this will always be reliant upon the help and goodwill of landowners.

PARKS AND GARDENS

Although a statutory list, the Register of Historic Parks and Gardens of Special Historic Interest in England in itself brings no additional statutory powers, instead it is used in the development control process to provide a valuable tool for the protection of the sites it includes. The Government's National Planning Policy Framework (NPPF) stresses the desirability of sustaining and enhancing the significance of all heritage assets and finding viable uses consistent with their conservation.

The NPPF states that great weight must be given to the conservation of sites included on the Register of Historic Parks and Gardens of Special Historic Interest and that substantial harm or loss of such features can only be justified in exceptional cases.

A great many historic parks and gardens are either privately owned or held in trust. In addition, local authorities are responsible for nearly all the public parks and cemeteries in our towns and cities. Registered parks and gardens are typically large, complex heritage assets, many of them in multiple ownership. It can take years to identify and implement proposals to improve their condition and trajectory. To help reduce the risks, Historic England encourages and works with owners to develop conservation management strategies. Landscape architects working in our Heritage at Risk teams can help tailor conservation management plans and funding packages for individual landscape features or whole sites. We work with partners, such as Natural England and the Heritage Lottery Fund, to help source funding to secure sustainable futures for parks and gardens at risk.

BATTLEFIELDS

As with registered parks and gardens, the Register of Historic Battlefields brings no additional statutory controls to registered battlefields, but the National Planning Policy Framework makes it clear that registered battlefields are of equal significance to scheduled monuments, buildings listed grade I and II*, registered parks and gardens and protected wreck sites. Therefore, the positive conservation and management of registered battlefields is a core element of current heritage legislation.

Historic England continues to work with owners to develop management plans for registered battlefields and, in appropriate cases, contribute towards the cost of management plans. We work to develop positive landscape strategies with owners and partners such as Defra through Environmental Stewardship schemes. In some circumstances, we may encourage the conversion from arable to pasture of especially sensitive locations to protect battlefield archaeology from the effects of ploughing and as part of a wider drive to prevent unauthorised or damaging metal detecting.

Historic England also continues to encourage greater access to battlefields and the improvement of their amenity value and visitors' understanding of the impact these dramatic historic events had on our development as a nation.

Local authorities can also invite comments from the Battlefields Trust on planning applications affecting the setting of registered battlefield sites.

WRECK SITES

At the strategic level, the major sources of risk to protected wreck sites have been identified. In terms of high priority sites, practical requirements have also been implemented through conservation management plans and appropriate intervention.

Risks to protected historic wreck sites can often be reduced through education, provision of marker buoys, or planning policies that take full account of their

national importance. However, some sites require significant resources to stabilise their condition or to carry out detailed archaeological assessments of their conservation requirements. Although Historic England has statutory power to allocate funds to promote the preservation and maintenance of protected wreck sites, its financial resources can solve only a small proportion of the problems.

In spite of the inherent difficulties with caring for this type of site, careful management must be maintained if we are to avoid the loss of wreck sites. It is therefore close cooperation between the owners of protected wreck sites (where known), authorised divers and all organisations charged with care for the marine and coastal environment, that will make the real difference to their long term survival.

Practical advice on the management of historic wreck sites, whether at the coast edge or under water, is available from <u>Historic England</u>.

CONSERVATION AREAS

Looking after conservation areas is a responsibility shared by those of us who live, work or do business in them as well as those of us whose job it is to manage them or make decisions about their future.

The reasons conservation areas become at risk are difficult to address as they can cover large areas of land; they include streets, spaces, archaeology and trees as well as buildings and structures and therefore involve many different owners and approaches to management.

Local authorities complete the Conservation Areas Survey, providing us with an understanding of what is particularly affecting the character and appearance of conservation areas, what is working well or what is putting them at risk. Strong planning policies, guidance and a clear management strategy for individual conservation areas, backed up by effective enforcement, are all critical in managing change in these areas. Local authorities across the country continue to see their resources reduced, and this is making their task more difficult to deliver. Armed with the information provided by conservation area surveys, we, local authorities and other partners will have the evidence to direct resources much more accurately towards those conservation areas at greatest risk.

There are opportunities for members of the local community to get involved with protecting and enhancing their conservation area, either individually or through groups. Some local groups have helped to prepare character appraisals and management plans for conservation areas whilst others have carried out their own assessments to identify management issues.

Key statistics

BUILDINGS AND STRUCTURES

- Nationally, 3.8% of grade I and II* listed buildings (excluding places of worship) are on the Register. In the East Midlands the percentage is 7.7% (124 listed secular buildings).
- 2 building or structure entries have been removed from the 2015 East Midlands Register because their futures have been secured, and 8 have been added.
- 53.4% of buildings or structures (86) on the East Midlands baseline 1999 Register have been removed because their futures have been secured, compared with the national figure of 61.2%.

PLACES OF WORSHIP

- Nationally, 6.3% of listed places of worship are on the Register. In the East Midlands, 6.2% (117) are on the Register.
- 15 places of worship have been removed from the East Midlands Register following repair work, and 23 have been added.

ARCHAEOLOGY

- 2,582 (13.9%) of England's 19,848 scheduled monuments are on the Register. 135 (8.8%) of the 1,539 scheduled monuments in the East Midlands are on the Register.
- 3 archaeology entries have been removed from the 2015 East Midlands Register for positive reasons, and I has been added.
- 30.4% of archaeology entries (38) on the East Midlands baseline 2009 Register have been

- removed for positive reasons, compared with the national figure of 42.2%.
- Nationally, damage from arable cultivation is the greatest cause of risk affecting 39% of archaeological entries on the Register. In the East Midlands the proportion is 74.3%.

PARKS AND GARDENS

• 95 (5.8%) of England's 1,639 registered parks and gardens are on the Register. Of the 139 registered parks and gardens in the East Midlands, 6 (4.3%) are on the Register, the same as last year.

BATTLEFIELDS

Of the 46 registered battlefields in England, 6
(13.0%) are on the Register. None of the 6
registered battlefields in the East Midlands are on
the Register.

WRECK SITES

• Of the 49 protected wreck sites around England's coast, 6 (12.2%) are on the Register. There are no protected wreck sites in the East Midlands.

CONSERVATION AREAS

- 8,286 of England's 9,848 conservation areas have been surveyed by local authorities and 496 (6.0%) are on the Register. Of the 1,123 conservation areas in the East Midlands, 973 have been surveyed and 73 (7.5%) are on the Register.
- 5 conservation areas have been removed from the 2015 East Midlands Register for positive reasons and 5 have been added.

HISTORIC ENGLAND FUNDING

 £1.3 million in grant was spent on 21 entries on the East Midlands Register during 2015/16.

Risk assessments of heritage assets are based on the nature of the site. Buildings and structures include listed buildings (excluding listed places of worship) and structural scheduled monuments; archaeology assessments cover earthworks and buried archaeology.

Publications and guidance

Historic England has produced the following publications relating to heritage at risk, including:

<u>Assessment of Heritage at Risk from Environmental</u> <u>Threat: Key Message</u> (2013)

<u>Caring for Places of Worship 2010</u> (2010) – a report on the condition of England's listed places of worship and the needs of the congregations

COSMIC 3 — Grappling with a 140-Year-Old Conservation Problem (2014) — <u>Historic England</u> Research News 21, available online

<u>Counting our Heritage: a Heritage at Risk Survey for High Peak Staffordshire Moorlands by Community Volunteers</u> (2013)

Heritage at Risk 2010 - Report (2010)

Heritage at Risk: Conservation Areas (2009)

Heritage at Risk 2016 – national summary leaflet and regional summary leaflets for: East Midlands, East of England, London, North East, North West, South East, South West, West Midlands, and Yorkshire

Heritage at Risk Online Register – detailed listings for: East Midlands, East of England, London, North East, North West, South East, South West, West Midlands, and Yorkshire can be downloaded from our website or viewed on an interactive database.

<u>How to Assess the Condition of Historic Buildings</u> – an on-line introduction to assessing condition.

<u>Monuments at Risk (2008)</u> – summary of scheduled monuments at risk for: East Midlands, East of England, London, North East, North West, South East, South West, West Midlands, and Yorkshire

<u>Protected Wreck Sites at Risk: A Risk Management</u> <u>Handbook</u> (2008)

Saving London: 20 Years of Heritage at Risk in the Capital (2010)

<u>Stopping the Rot: A Guide to Enforcement Action</u> <u>to Save Historic Buildings</u> (2016)

<u>Vacant Historic Buildings: An Owner's Guide to</u> <u>Temporary Uses, Maintenance and Mothballing</u> (2011)

HERITAGE AT RISK ON THE WEB

To find out more about the Heritage at Risk programme visit <u>Heritage at Risk</u> where you will find an interactive database providing detailed information on all heritage sites at risk nationally.

Details of all nationally designated historic places in England are available in one place on the <u>National Heritage List for England</u> online database. Further information about the different classes of designated heritage assets, including listed buildings, scheduled monuments, registered parks and gardens, registered battlefields and protected wreck sites can be viewed at the same address.

CONSERVATION POLICIES AND GUIDANCE

The following publications are among the numerous guidance documents available on our website – <u>Historic England Publications</u>.

<u>Caring for Historic Graveyard and Cemetery</u> <u>Monuments</u> (2011)

Caring for Our Shipwreck Heritage: Guidelines on the First Aid Treatment and Conservation

Management of Finds Recovered from Designated Wreck Sites Resulting from Licensed Investigations (2012)

<u>Caring for Places of Worship</u> (2010) – a practical booklet for everyone involved in caring for England's listed places of worship

Conservation Area Designation, Appraisal and Management (2016)

Conservation Principles, Policies and Guidance for the Sustainable Management of the Historic Environment (2008)

Conservation and Management of War Memorial Landscapes (2016)

The Conservation, Repair and Management of War Memorials (2015)

Constructive Conservation in Practice (2008)

<u>Constructive Conservation: Sustainable</u> <u>Growth for Historic Places</u> (2013)

<u>Creativity and Care: New Works in English Cathedrals</u> (2009)

The Disposal of Heritage Assets: Guidance Note for Government Departments and Non Departmental Public Bodies (2010)

Enabling Development and the Conservation of Significant Places (2008)

Farming the Historic Landscape: Caring for Archaeological Sites on Arable Land (2004)

Farming the Historic Landscape: Caring for Archaeological Sites in Grassland (2004)

Farming the Historic Landscape: Caring for Historic Parkland (2005)

Guidance notes and application forms for grants:

- <u>Historic England Grant Schemes</u> overview of all our current grant schemes
- Grants to Local Authorities to Underwrite Urgent Works Notices (1998)
- Acquisition Grants to Local Authorities to Underwrite Repairs Notices (1998)
- Repair Grants for Heritage at Risk (2015)

Guidance on Looking after Historic Buildings

Guidance on Improving Streets and Public Spaces

Heritage Crime Prevention: A Guide for Owners, Tenants and Managers of Heritage Assets (2013)

Heritage Crime Risk: Quick Assessment Tool (2013)

<u>Heritage Works: the Use of Historic Buildings in Regeneration</u> (2013)

<u>Landscape Advice Note: Trees and the Law</u> (2014)

Managing Local Authority Heritage Assets: Some Guiding Principles for Decision Makers (2003)

Management and Maintenance of Historic Parks and Gardens. The English Heritage Handbook (2007)

New Uses for Former Places of Worship (2010)

New Work in Historic Places of Worship (2012)

Options for the Disposal of Redundant Churches and Other Places of Worship (2010)

Paradise Preserved: An Introduction to the Assessment, Evaluation, Conservation and Management of Historic Cemeteries (2007)

<u>Pillars of the Community: the Transfer of Local</u> <u>Authority Heritage Assets</u> (2015)

<u>Post-War Public Art: Protection, Care and Conservation</u> (2016)

<u>Practical Building Conservation</u> — revised ten-part series: Glass & Glazing; Metals, Mortars, Renders & Plasters; Stone; Timber; Building Environment; Concrete; Conservation Basics; Earth, Brick & Terracotta; Roofing (2012–2015)

<u>Scheduled Monument Consent: A Guide for Owners</u> <u>and Occupiers</u> (2014)

<u>Shared Interest: Celebrating Investment in the Historic Environment</u> (2006)

Theft of Metal from Church Buildings (2011)

<u>Valuing Places: Good Practice in Conservation Areas</u> (2011)

Key to the entries

The Register includes the following risk assessment types:

• Building or structure

(grade I and II* listed buildings, grade II listed buildings in London and structural scheduled monuments)

Place of worship

(grade I, II* and II listed buildings)

Archaeology

(scheduled monuments – earthworks and buried archaeology)

• Park and garden

(Registered parks and gardens)

Battlefield

(Registered battlefields)

Wreck site

(Protected wreck sites)

Conservation area

(Conservation areas)

Details are given here for all risk assessment types even if entries are not present in the Regional Register.

ORDER

Entries are grouped and ordered alphabetically, first by County (dark grey bands) or Unitary Authority (light grey bands), and then by Local Planning Authority (National Park/Unitary Authority/District or Borough).

A blank band denotes the end of a county and the beginning of a unitary authority.

Sites that straddle more than one local planning authority are included under the lead authority.

Within each planning authority, entries are grouped by risk assessment type in the following order:

- Buildings or structures
- Places of worship
- Archaeology
- Parks and gardens
- Battlefields
- Wreck sites
- Conservation areas

Within each risk assessment type, entries are ordered alphabetically by parish, locality and street/site name (except for conservation areas and protected wreck sites which are ordered by site name only).

DESIGNATION

The principal designation is noted for each entry and includes:

- Listed Building (LB) grade I or II*
- Listed Place of Worship grade I, II* or II
- Scheduled Monument (SM)
- Registered Park and Garden (RPG) grade I, II* or II
- Registered Battlefield (RB)
- Protected Wreck Site (PWS)
- Conservation Area (CA)

Other designations that apply to the designated site, including location within a World Heritage Site (WHS), are also noted.

If an entry is dual designated (both listed and scheduled), 'and' rather than a comma is used (eg 'Scheduled Monument and Listed Building grade I'). If a scheduled monument entry is dual designated with a number of listed buildings, each is separated by a semicolon.

The National Heritage List Entry Number is included for all entries (except conservation areas). If a site is dual designated, all relevant List Entry Numbers are noted.

CONDITION

For buildings (including places of worship), condition is graded as: 'very bad', 'poor', 'fair' and 'good'.

For sites that cover areas (scheduled monuments (archaeology assessments), parks and gardens, battlefields and wreck sites) one overall condition category is recorded. The category may relate only to the part of the site or monument that is at risk and not the whole site:

- extensive significant problems
- generally unsatisfactory with major localised problems
- generally satisfactory but with significant localised problems
- generally satisfactory but with minor localised problems
- optimal
- unknown (noted for a number of scheduled monuments that are below-ground and where their condition cannot be established).

For conservation areas, condition is categorised as: 'very bad', 'poor', 'fair' and 'optimal'.

If a site has suffered from heritage crime it is noted in the summary. Heritage crime is defined as any offence which harms the heritage asset or its setting and includes arson, graffiti, lead theft and vandalism.

OCCUPANCY/USE

For buildings (excluding places of worship) that can be occupied or have a use, the main vulnerability is vacancy or under-use. Occupancy (or use) is noted as follows:

- vacant
- part occupied
- occupied
- unknown
- not applicable

VULNERABILITY

Principal vulnerability is noted for archaeology assessments and may relate only to the part of the site that is at risk, and include:

- animal burrowing
- arable ploughing
- coastal erosion
- collapse
- deterioration in need of management
- scrub/tree growth
- visitor erosion

For parks and gardens, battlefields, wreck sites and conservation areas, vulnerability is noted as high, medium or low.

PRIORITY CATEGORY

Priority for action is assessed on a scale of A to F, where 'A' is the highest priority for a site which is deteriorating rapidly with no solution to secure its future, and 'F' is the lowest priority.

For buildings and structures and places of worship the following priority categories are used as an indication of trend and as a means of prioritising action:

- A Immediate risk of further rapid deterioration or loss of fabric; no solution agreed
- B Immediate risk of further rapid deterioration or loss of fabric; solution agreed but not yet implemented
- C Slow decay; no solution agreed
- D Slow decay; solution agreed but not yet implemented
- E Under repair or in fair to good repair, but no user identified; or under threat of vacancy with no obvious new user (applicable only to buildings capable of beneficial use)
- F Repair scheme in progress and (where applicable) end use or user identified; or functionally redundant buildings with new use agreed but not yet implemented.

For battlefields and wreck sites the following priority categories are used as a means of prioritising action:

- A No action/strategy identified or agreed (where trend is declining or unknown)
- B Action/strategy agreed but not yet implemented (where trend is declining or unknown)
- C No action/strategy identified or agreed (where trend is stable or improving)
- D Action/strategy agreed but not yet implemented (where trend is stable or improving)
- E Monitoring as appropriate (any trend)
- F Action implemented/strategy underway/scheme in progress (any trend)

Previous year priority categories are given in brackets, otherwise 'New entry' is noted.

'New entry – re-assessed' indicates an existing site on the Register that has been re-assessed using a different risk assessment methodology and is included on this year's Register under the new assessment type.

TREND

Trend for archaeology entries, parks and gardens, battlefields and wreck sites may relate only to the part of the site that is at risk and is categorised as:

- declining
- stable
- improving
- unknown

For conservation areas trend is categorised as:

- deteriorating
- deteriorating significantly
- no significant change
- improving
- improving significantly
- unknown

OWNERSHIP

A principal ownership category is given for each entry, and if sites are in divided ownership, a 'multiple' ownership category is noted.

CONTACT

This is the member of the Historic England local team who acts as a first point of contact for the case, and to whom enquiries should be addressed.

For conservation areas, the contact is the conservation/planning officer at the relevant local planning authority (indicated by 'LPA').

We are not in any sense agents for the owners of the sites included, but we will endeavour to put people in touch with them where appropriate.

ABBREVIATIONS

CA Conservation Area
HE Historic England
HLF Heritage Lottery Fund
LB Listed Building

LPA Local Planning Authority

NP National Park

PWS Protected Wreck Site
RB Registered Battlefield
RPG Registered Park and Garden

SM Scheduled Monument

UA Unitary Authority
WHS World Heritage Site

Entries on the Register by local planning authority

Local planning authority	Building and structure entries	Place of worship entries	Archaeology entries	Park and garden entries	Battlefield entries	Wreck site entries	Conservation area entries
DERBY, CITY OF (UA)							
Derby, City of (UA)	4	2	0	0	0	0	2
DERBYSHIRE							
Amber Valley	7	2	0	0	0	0	0
Bolsover	3	I	0	0	0	0	2
Chesterfield	3	I	0	0	0	0	0
Derbyshire Dales	3	3	2	0	0	0	0
Erewash	0	0	0	0	0	0	3
High Peak	5	3	0	0	0	0	0
North East Derbyshire	1	I	I	0	0	0	3
Peak District (NP)	0	0	I	0	0	0	0
South Derbyshire	8	5	2	I	0	0	0
LEICESTER, CITY OF (UA)							
Leicester, City of (UA)	6	4	0	0	0	0	4
LEICESTERSHIRE							
Blaby	0	0	0	0	0	0	0
Charnwood	5	2	I	I	0	0	2
Harborough	1	4		0	0	0	0
Hinckley and Bosworth	I	I	0	0	0	0	3
Melton	0	4	0	0	0	0	0
North West Leicestershire	2	3	0	0	0	0	0
Oadby and Wigston	0	0	0	0	0	0	0
LINCOLNSHIRE							
Boston	2	5	ı	0	0	0	2
East Lindsey	9	10	23	0	0	0	7
Lincoln	2	3	I	0	0	0	6
North Kesteven	3	3	6	0	0	0	2
South Holland	4	4	4	0	0	0	2
South Kesteven	7	6	11	I	0	0	I
West Lindsey	11	7	11	I	0	0	2
NORTHAMPTONSHIRE							
Corby	0	ı	0	0	0	0	0
Daventry	9	5	3	0	0	0	0
East Northamptonshire	5	4	2	0	0	0	0
Kettering	I	0	0		0	0	0
Northampton	2			0	0	0	I
South Northamptonshire	4		6		0	0	0
Wellingborough	I	0	2		0	0	I
NORTH EAST LINCOLNSHIP	RE (UA)						
North East Lincolnshire (UA)	4	0	2	0	0	0	5
NORTH LINCOLNSHIRE (UA	4)						
North Lincolnshire (UA)	2	5	12	0	0	0	2
NOTTINGHAM, CITY OF (U	A)						
Nottingham, City of (UA)	1	3	0	0	0	0	13
NOTTINGHAMSHIRE							
Ashfield	0	0	ı	I	0	0	ı
Bassetlaw	10		I	I	0	0	2
Broxtowe	3			0	0	0	3
Gedling	2			0	0	0	0
Mansfield	0		ı	0	0	0	I
Newark and Sherwood	3		5		0	0	3
Rushcliffe	ı	3	2		0	0	0
RUTLAND (UA)			Z				U
RUTLAND (UA)							

Local planning authority	Building and structure entries	Place of worship entries	Archaeology entries	Park and garden entries	Battlefield entries	Wreck site entries	Conservation area entries
TOTAL	137	117	105	6	0	0	73

DERBY, CITY OF (UA)



© Historic England Archive

SITE NAME Allestree Hall, Allestree Park, Derby DESIGNATION: Listed Building grade II*

CONDITION: Fair

OCCUPANCY: Part occupied/part in use

PRIORITY CATEGORY: C(C)

OWNER TYPE: Local authority

LIST ENTRY NUMBER: 1215234 House, 1802. Landscaped park now a golf course. The internal condition is poor, but the building is in fair condition overall. The building is largely vacant and its future use uncertain. The City Council is looking for an holistic approach to the redevelopment of the site and remains committed to finding a solution. Improvements to the parking around the building in association with the golf course were made in early 2014. A feasibility study was commissioned but remains to be delivered.

Contact: Louise Brennan 01604 735460



© Derby City Council

SITE NAME: Darley Abbey Mills (North Complex) North Mill, engine house, boiler house, Old Lane, Darley Abbey, Derby Listed Building grade II*, CA, DESIGNATION: **WHS** CONDITION: Fair OCCUPANCY: Occupied/in use PRIORITY CATEGORY: C(C)

OWNER TYPE: Commercial company

LIST ENTRY NUMBER: 1067808

SITE NAME:

Former manufacturing cotton textile factory built by the Evans family of Darley Abbey. North Mill, thought to date from the mid-1820s, is a three-storey brick building with attic. Temporary high level repairs funded via a Historic England grant in 2012, but the roof needs wholesale renewal. There is extensive decay of parapets indicating leaking gutters. Spalling to brickwork at high level. We understand most of the building is now occupied with a mix of small office accommodation. The Council are still working with the owners to encourage comprehensive repair.

Contact: Eilis Scott 01629 653848



© Derby City Council

Darley Abbey Mills (North Complex) preparation building, cottage, workshop and cart sheds, Old Lane, Darley Abbey, Derby Listed Building grade II*, CA, DESIGNATION: WHS CONDITION: OCCUPANCY: Occupied/in use PRIORITY CATEGORY: C (C) OWNER TYPE: Commercial company

northernmost part of the former manufacturing cotton textile factory built by the Evans family of Darley Abbey. Dating from c1790, the L shaped brick range is in poor condition with water ingress through roof, poor guttering, eroded brickwork and bowed east gable. Our understanding is that the building is continuing to deteriorate.

Known as the proto-fireproof building, this range forms the

LIST ENTRY NUMBER: 1067809

Contact: Eilis Scott 01629 653848



© Historic England

	Complex) Long Mill, East Mill and West Mill, Old Lane, Darley Abbey, Derby
DESIGNATION:	Listed Building grade I, CA, WHS
CONDITION:	Poor
OCCUPANCY:	Vacant/not in use
PRIORITY CATEGORY:	D (D)
OWNER TYPE:	Commercial company
LIST ENTRY NUMBER:	1279399

Darley Abbey Mills (South

Former manufacturing cotton textiles factory built by the Evans family of Darley Abbey. Long Mill was rebuilt and enlarged following fire damage in 1788. West Mill was added c1819-21. The exteriors of both buildings are steadily decaying with significant loss of render to upper storeys (Long Mill), cavernous stone decay and localised evidence of faulty rainwater goods leading to water ingress. Significant roof repairs required to all three mill buildings. Conversion works of West Mill into a wedding venue completed, and Long Mill for office accommodation is near completed with some occupancy.

Contact: Eilis Scott 01629 653848

PRIORITY CATEGORIES

- Immediate risk of further rapid deterioration or loss of fabric; no
- solution agreed. Immediate risk of further rapid deterioration or loss of fabric: solution agreed but not yet implemented.
- Slow decay; no solution agreed.
- Slow decay; solution agreed but F not yet implemented.
- Under repair or in fair to good repair, but no user identified; or under threat of vacancy with no obvious new user (applicable only to buildings capable of beneficial
- Repair scheme in progress and (where applicable) end use or user identified; or functionally redundant buildings with new use agreed but not yet implemented.

Last year's priority category is shown in brackets (otherwise, New Entry is noted).

ABBREVIATIONS

Conservation Area Listed Building Local Planning Authority National Park I PA ΝP Registered Park and Garden Scheduled Monument RPG Unitary Authority World Heritage Site



SITE NAME:	Church of St Mary, Church Lane, Chaddesden
DESIGNATION:	Listed Place of Worship grade I
CONDITION:	Poor
PRIORITY CATEGORY:	C (C)
OWNER TYPE:	Religious organisation
LIST ENTRY NUMBER:	1215913

Church, rebuilt in 1357 by Henry Chaddesden, Archdeacon of Leicester. There are C15 alterations and a C19 restoration. The south facing slated roofs of the nave, south aisle and chancel are in poor condition and there are numerous slipped and displaced slates. Coverings appear to have reached the end of their lives. The tower roof covering also has defects and there are some signs of water ingress internally. The church is considering how to raise funds.

Contact: Jon Breckon 01604 735449

© Historic England



SITE NAME:	Church of St Thomas the Apostle, Pear Tree Road, Derby
DESIGNATION:	Listed Place of Worship grade II
CONDITION:	Very bad
PRIORITY CATEGORY:	D (C)
OWNER TYPE:	Religious organisation
LIST ENTRY NUMBER:	1230642

Large urban parish church of rock faced masonry of c.1881 by Peacock. By 2013 tiled roofs, weatherings and flashings were defective and there was considerable water ingress and woody rooted vegetation at high level. An initial phase of roof and high level masonry and internal plaster repairs were completed in early 2016 with grant aid from the Heritage Lottery Fund. A second grant has been awarded to develop a second phase of work. This will comprise the repair of the badly deformed Rose Window. It is hoped that repairs will commence in late 2016 or early 2017.

Contact: Amanda White 01572 737021

© Historic I	England
--------------	---------

SITE NAME:	City Centre, Derby		
DESIGNATION:	Conservation Area, 83 LBs, WHS	NEW ENTRY?:	No
CONDITION:	Very bad	TREND:	Improving
VULNERABILITY:	Low	CONTACT:	Chloe Oswald (LPA) 01332 640809
0.75 \ 14 \ 45			
SITE NAME:	Green Lane and St Peter's, Arboretum Wa	rd	
DESIGNATION:	Green Lane and St Peter's, Arboretum Wa Conservation Area	new entry?:	No
	,		No Deteriorating significantly
DESIGNATION:	Conservation Area	NEW ENTRY?:	

DERBYSHIRE

AMBER VALLEY



© Historic	England

SITE NAME:	Codnor Castle remains, Castle Lane, Aldercar and Langley Mill
DESIGNATION:	Scheduled Monument and Listed Building grade II, CA
CONDITION:	Fair
OCCUPANCY:	N/A
PRIORITY CATEGORY:	E (E)
OWNER TYPE:	Commercial company

1007047 and 1109025

Castle ruins and earthworks dating to the early C13 and later. Formerly affected by open-cast coal mining operations nearby. A major repair works programme was completed in 2008. The Codnor Castle Heritage Trust is carrying out maintenance works and running public events with the landowner's permission. The Lower Court east wall is in danger of collapse and has been temporarily supported. The long term management of the site has yet to be fully resolved, but proposals are being discussed.

Contact: Ben Robinson 01604 735460



© Historic England

SITE NAME:	Horseshoe Weir, Bridge Foot, Belper
DESIGNATION:	Listed Building grade II*, CA, WHS
CONDITION:	Fair
OCCUPANCY:	N/A
PRIORITY CATEGORY:	C (C)
OWNER TYPE:	Commercial company
LIST ENTRY NUMBER:	1335702

Massive gritstone weir and sluices, associated with adjacent Mill complex (North Mill listed grade I) 1796-7. Weir to west side of bridge has suffered partial collapse. There is some self-seeded woody growth within the bank walls to the north and also to south banks to the section of the river to the east of the road bridge. Growth to the north is displacing masonry.

Contact: Amanda White 01572 737021

PRIORITY CATEGORIES

- Immediate risk of further rapid deterioration or loss of fabric; no
- solution agreed. Immediate risk of further rapid deterioration or loss of fabric; solution agreed but not yet implemented.
- Slow decay; no solution agreed.
- Slow decay; solution agreed but F not yet implemented.

LIST ENTRY NUMBER

- Under repair or in fair to good repair, but no user identified; or under threat of vacancy with no obvious new user (applicable only to buildings capable of beneficial
- Repair scheme in progress and (where applicable) end use or user identified; or functionally redundant buildings with new use agreed but not yet implemented.

Last year's priority category is shown in brackets (otherwise. New Entry is noted).

ABBREVIATIONS

Conservation Area Listed Building Local Planning Authority National Park I PA ΝP Registered Park and Garden Scheduled Monument RPG Unitary Authority World Heritage Site

LIST ENTRY NUMBER:

LIST ENTRY NUMBER:

LIST ENTRY NUMBER:

LIST ENTRY NUMBER:



© Historic England

SITE NAME:	North Mill, Bridge Foot, Belper
DESIGNATION:	Listed Building grade I, CA, WHS
CONDITION:	Poor
OCCUPANCY:	Part occupied/part in use
PRIORITY CATEGORY:	C (C)
OWNER TYPE:	Commercial company

1186846

Mill, 1803-4. Important example of early 'fireproof' construction. Used for offices and part leased for museum use. Amber Valley Borough Council and Historic England are deeply concerned about the condition of the roof and occasional flooding in the basement. Discussions with the owner secured some temporary repairs and the introduction of mechanical ventilation. Temporary repairs are failing. Wholesale re-roofing is required. Regular monitoring by Amber Valley Borough Council and Historic England is ongoing.

Contact: Amanda White 01572 737021



© Historic England

SITE NAME:	Road archway and footbridge (including offices), Bridge Foot, Belper
DESIGNATION:	Listed Building grade II*, CA, WHS
CONDITION:	Fair
OCCUPANCY:	N/A
PRIORITY CATEGORY:	C (E)
OWNER TYPE:	Commercial company

Footbridge linking former mills. Late C18-early C19. The archway served a defensive role, with gun embrasures protecting the former Counting House in West Mill. Past incidents of road traffic collisions appear to have been resolved by the installation of signage by Derbyshire County Council. However, roof coverings remain in a poor condition (turnerised and patched) and renewal is required. The building remains unoccupied.

Contact: Amanda White 01572 737021



© Historic England

SITE NAME:	Remains of Horsley Castle, Horsley
DESIGNATION:	Scheduled Monument, CA
CONDITION:	Poor
OCCUPANCY:	N/A
PRIORITY CATEGORY:	C (C)
OWNER TYPE:	Private

1009293

1087395

A military royal castle from C12-C14, which overlooks the strategically important Derwent valley. The base of the small Norman keep partially survives. The area was quarried extensively in C19. Substantial masonry still remains, and walls are up to five metres high in places. The remains are in woodland under heavy scrub/ivy cover. There is some loss of stonework to base of keep and vegetation is extensive and intrusive.

Contact: Jon Breckon 01604 735449



© Historic England

SITE NAME:	South Wingfield Station Building, Holm Lane, South Wingfield
DESIGNATION:	Listed Building grade II*, CA
CONDITION:	Very bad
OCCUPANCY:	Part occupied/part in use
PRIORITY CATEGORY:	A (A)
OWNER TYPE:	Private

1045917

Built in 1839-40 to the designs of Francis Thompson, a pioneering engineer of the railway era, for the North Midland Railway. The line is considered to be one of the best preserved examples of the early phase of railway development in England. The station is one of the earliest railway stations in England, and therefore the world. It is the sole survivor of Thompson's stations between Derby and Leeds. The building is in very poor condition generally. Historic England is supporting the Local Authority in seeking a positive solution for this very important building.

Contact: Amanda White 01572 737021



© Historic England

SITE NAME:	South Wingfield Manor Farmhouse, South Wingfield
DESIGNATION:	Listed Building grade I and Scheduled Monument, CA
CONDITION:	Poor
OCCUPANCY:	Unknown
PRIORITY CATEGORY:	C (C)
OWNER TYPE:	Private
LIST ENTRY NUMBER:	1109156 and 1014829

Farmhouse east of the inner gateway of South Wingfield Manor, mid-C18, with stone slate and pantile roofs. Some slipped stone slates leaving holes in the roof and the possibility of water ingress. There is also vegetation growth on parts of the property.

Contact: Ben Robinson 01604 735460

PRIORITY CATEGORIES

- A Immediate risk of further rapid deterioration or loss of fabric; no solution agreed.
- solution agreed.

 B Immediate risk of further rapid deterioration or loss of fabric; solution agreed but not yet implemented.
- C Slow decay; no solution agreed.
- D Slow decay; solution agreed but F not yet implemented.
- E Under repair or in fair to good repair, but no user identified; or under threat of vacancy with no obvious new user (applicable only to buildings capable of beneficial use).
- Repair scheme in progress and (where applicable) end use or user identified; or functionally redundant buildings with new use agreed but not yet implemented.

NOTE Last year's priority category is shown in brackets (otherwise.

New Entry is noted).

egory is LE nerwise, LF NI RF

ABBREVIATIONS

CA Conservation Area
LB Listed Building
LPA Local Planning Authority
NP National Park
RPG Registered Park and Garden
SM Scheduled Monument
UA Unitary Authority
WHS World Heritage Site

OWNER TYPE

LIST ENTRY NUMBER:

LIST ENTRY NUMBER:

LIST ENTRY NUMBER:



© Historic England

SITE NAME:	Church of the Holy Trinity, Derby Road, Belper
DESIGNATION:	Listed Place of Worship grade II CA, WHS
CONDITION:	Poor
PRIORITY CATEGORY:	C (C)

1087346

Religious organisation

Church, dating from 1848 by architect H Moffatt. Church room and vestry added in 1910. Rainwater goods have localised defects and require repair. There are a number of isolated defects at joints of downpipes. The disposal of water at ground level is currently inadequate. Water discharge via a downpipe to a drain on the later extension is ineffective. The church has been the victim of heritage crime

Contact: Jon Breckon 01604 735449


	SITE NAME:	Church of St Michael, Church Street, Holbrook
	DESIGNATION:	Listed Place of Worship grade II, CA
	CONDITION:	Poor
	PRIORITY CATEGORY:	C (New entry)
	OWNER TYPE:	Religious organisation
	LIST ENTRY NUMBER:	1109134

Church, dating to 1761 but mostly rebuilt in 1841 in the Italianate style by William Evans. The church suffers from water ingress through defects, such as the valley gutter between the nave and south aisle and the flat-roofed south west extension. There are a number of defects to the rainwater goods and the bell tower roof requires repair. Internally, loose fill material above the nave ceiling presents a hazard. Grant funds are being sought to address fabric issues.

Contact: Jon Breckon 01604 735449

BOLSOVER

© Historic England



© Historic England Archive

SITE NAME:	Barlborough Hall, Ward Lane, Barlborough
DESIGNATION:	Listed Building grade I, RPG grade II, CA
CONDITION:	Poor
OCCUPANCY:	Occupied/in use
PRIORITY CATEGORY:	C (New entry)
OWNER TYPE:	Religious organisation

1108972

Part rendered hall with impressive stone porch of c 1583-4 attributed to Robert Smythson and built for Sir Francis Rodes. A second porch was added in 1825 after the hall was sold and converted for use as a school. The exterior was re-rendered with a cement gauged mix in mid C20. Hall thought unlikely to have been rendered originally. The render is cracked; the later porch suffers cramp damage and the original porch has suffered significant erosion. Historic England is discussing grant opportunities for investigative work with the school and a grant application is anticipated in 2016.

Contact: Amanda White 01572 737021



© Historic England


SITE NAME:	houses), Old Bolsover
DESIGNATION:	Scheduled Monument and Listed Buildings - 4 grade II*, CA
CONDITION:	Fair
OCCUPANCY:	N/A
PRIORITY CATEGORY:	C (A)
OWNER TYPE:	Local authority

1007045 and 1054750;

1108981; 1108954; 1372046

Four C17 conduit houses in separate ownerships situated off Castle Lane, High Street and New Station Road. Historic England grant aided the reconstruction of one conduit house and the consolidation of others during 2015/16. Japanese Knotweed treatment continues by the Local Authority at Castle Lane. Historic England has encouraged a second grant application for to improve security and interpretation at the conduit house on New Station Road.

Contact: Amanda White 01572 737021



© Historic England

SITE NAME:	Engine house, chimney and headstocks to the former Pleasley Colliery, Chesterfield Road, Pleasley
DESIGNATION:	Scheduled Monument and Listed Building grade II
CONDITION:	Fair
OCCUPANCY:	N/A
PRIORITY CATEGORY:	F (C)
OWNER TYPE:	Government or agency
LIST ENTRY NUMBER:	1015641 and 1045855

Disused colliery buildings, late C19 with headstocks and winding engines. A major programme of repairs funded by the East Midlands Development Agency commenced in November 2009 and was completed in 2011, Winner of a Historic England Heritage Angels Award in 2011. Further repairs are required. Restoration and improvements to visitor facilities are on-going.

LIST ENTRY NUMBER: 1015641 and 1045855 Contact: Ben Robinson 01604 735460

PRIORITY CATEGORIES

- A Immediate risk of further rapid deterioration or loss of fabric; no solution agreed.
- solution agreed.

 B Immediate risk of further rapid deterioration or loss of fabric; solution agreed but not yet implemented.
- C Slow decay; no solution agreed.
- Slow decay; solution agreed but F not yet implemented.
- Under repair or in fair to good repair, but no user identified; or under threat of vacancy with no obvious new user (applicable only to buildings capable of beneficial use).
- Repair scheme in progress and (where applicable) end use or user identified; or functionally redundant buildings with new use agreed but not yet implemented.

Last year's priority category is shown in brackets (otherwise, New Entry is noted).

ABBREVIATIONS CA Conservation Area LB Listed Building LPA Local Planning Authority NP National Park RPG Registered Park and Garden SM Scheduled Monument UA Unitary Authority WHS World Heritage Site



© Historic England

SITE NAME:	Church of St Mary, High Street, Old Bolsover
DESIGNATION:	Listed Place of Worship grade

II*, CA CONDITION:

Very bad PRIORITY CATEGORY: F(D)

OWNER TYPE: Religious organisation

LIST ENTRY NUMBER: 1054045

A large church of late C13 with C14, C17 and C20 contributions. This church was devastated by fires in the 1890s and the 1960s and has more recently suffered significant subsidence as a result of past mining activity. Tower underpinning of c1990 has deteriorated, the underpinning chamber is damp and tower and spire masonry requires significant re-pointing and localised repair. Heritage Lottery Fund grant aided repairs commenced in spring 2016. Work includes concrete and drainage repairs, localised masonry stitching and repointing. Completion is anticipated late autumn 2016.

Contact: Amanda White 01572 737021

SITE NAME:	Bolsover, Old Bolsover		
DESIGNATION:	Conservation Area, 50 LBs, RPG grade I, 3 SMs	NEW ENTRY?:	No
CONDITION:	Very bad	TREND:	Deteriorating
VULNERABILITY:	Medium	CONTACT:	Kim Wyatt (LPA) 01246 242288
SITE NAME:	Clowne, Clowne / Whitwell		
SITE NAME: DESIGNATION:	Clowne, Clowne / Whitwell Conservation Area, 5 LBs, SM	NEW ENTRY?:	No
		NEW ENTRY?: TREND:	No Deteriorating
DESIGNATION:	Conservation Area, 5 LBs, SM		

CHESTERFIELD



© Historic England

SITE NAME:	Brampton Manor Barn, Old Hall Road
DESIGNATION:	Scheduled Monument and Listed Building grade II
CONDITION:	Poor
OCCUPANCY:	Part occupied/part in use
PRIORITY CATEGORY	C(C)

C(C)OWNER TYPE: Private LIST ENTRY NUMBER: 1004600 and 1031926

Medieval barn. Massive cruck trusses under stone / slate roof. Multiple slate failures allowing water to penetrate and significant cracking (historic) to gable elevation. Lower section of rear wall damp no doubt due to adjacent land at a higher level and C20 render / pebbledash application. Historic England has awarded a development grant to inform repair needs and possible future uses. Development activities are underway and should complete in 2016.

Contact: Amanda White 01572 737021




© Historic England

SITE NAME:	Gazebo at Brampton Manor, Old Hall Road, Brampton
DESIGNATION:	Listed Building grade II*
CONDITION:	Poor
OCCUPANCY:	Part occupied/part in use
PRIORITY CATEGORY:	C (C)
OWNER TYPE:	Commercial company

LIST ENTRY NUMBER: 1088267

Gazebo. Early C18 with stone slated 'fish scale' roof. The ground floor is used for storage. The upper floor has suffered significant graffiti and some of the ceiling boarding is missing or otherwise defective. Slating appears to be in fair order but the building is infested with ivy. There appears to be no rainwater goods (by design). Historic England and the Local Authority Conservation Officer have had positive discussions with the building owner and tenant to discuss shared concerns posed by adjacent tree and ivy growth.

Contact: Amanda White 01572 737021



© Historic England

SITE NAME:	Walton Works, Walton Fields Road, Brampton
DESIGNATION:	Listed Building grade II*
CONDITION:	Fair
OCCUPANCY:	Vacant/not in use
PRIORITY CATEGORY:	C (C)
OWNER TYPE:	Private

1391084

Former cotton wick mill, late C18 and later; significant for its early and novel fireproof construction. Mainly three storeys with two and four storey elements. The building is vacant and for sale following closure of the manufacturing business and clearance of the modern buildings from the site. Proposals for conversion of the mill within a mixed use scheme have been submitted to Chesterfield Borough Council.

Contact: Louise Brennan 01604 735460

PRIORITY CATEGORIES

- Immediate risk of further rapid deterioration or loss of fabric; no
- solution agreed. Immediate risk of further rapid deterioration or loss of fabric; solution agreed but not yet implemented.
- Slow decay; no solution agreed.
- Slow decay; solution agreed but F not yet implemented.
- Under repair or in fair to good repair, but no user identified; or under threat of vacancy with no obvious new user (applicable only to buildings capable of beneficial
- Repair scheme in progress and (where applicable) end use or user identified; or functionally redundant buildings with new use agreed but not yet implemented.

Last year's priority category is shown in brackets (otherwise.

New Entry is noted).

I PA ΝP RPG

ABBREVIATIONS

Conservation Area Listed Building Local Planning Authority National Park Registered Park and Garden Scheduled Monument Unitary Authority World Heritage Site

LIST ENTRY NUMBER:



ony Short & Partners

SITE NAME:	Church of St Thomas, Chatsworth Road, Chesterfield
DESIGNATION:	Listed Place of Worship grade II
CONDITION:	Poor
PRIORITY CATEGORY:	D (New entry)
OWNER TYPE:	Religious organisation

1088299

Parish church built in 1830-31 by Woodhead & Hurst, with chancel 1888 by Naylor and Sale and restored 1903 by Adams. The tower slate roof is crowned with an embattled parapet with pinnacles. A steel restraint was introduced to connect pinnacles following the failure of one pinnacle in the early 1970s but it is buckled and defective. Tower roof coverings leak. A Heritage Lottery Fund Repair Grant for Places of Worship was awarded for Stage I in 2015 to develop a repair project. Good progress has been made and repairs may start in 2016.

Contact: Amanda White 01572 737021

DERBYSHIRE DALES



© Historic England

	18, 26 and Aqueduct, Mill Road, Cromford
DESIGNATION:	Listed Building grade I, CA, WHS
CONDITION:	Fair
OCCUPANCY:	Part occupied/part in use
PRIORITY CATEGORY:	F (E)

Cromford Mill, Buildings 1, 17,

Charity (heritage) LIST ENTRY NUMBER: 1248010

OWNER TYPE:

Cotton mills, built from 1771. Gritstone with Welsh slate roofs. The shells of all buildings have been largely repaired. Buildings 18 and 26 were the original mills on the site, with the former once five storeys, now three storeys. Plans for future use(s) of all buildings remain to be finalised, though a masterplan has been developed. Building 17 has been repaired and converted to office use and a visitor gateway to the Derwent Valley World Heritage Site.

Contact: Eilis Scott 01629 653848



© Historic England

SITE NAME:	Stable block and Coach House at Longford Hall Farm, Long Lane, Longford
DESIGNATION:	Listed Building grade II*, CA
CONDITION:	Very bad
OCCUPANCY:	Vacant/not in use
PRIORITY CATEGORY:	A (A)
OWNER TYPE:	Private

LIST ENTRY NUMBER: 1281396

Stable block circa 1760-65 attributed to the Derby architect Joseph Pickford. Red brickwork with stone dressings. Whitehurst of Derby clock on central pediment. Fine stable interior with Tuscan columns. The building continues to deteriorate with no solution agreed. Incidents of heritage crime have caused damage to dressings, loss of historic fabric and water ingress. Temporary fencing to protect public using the adjacent right of way was erected in December 2014.

Contact: Ben Robinson 01604 735460



© Historic England

SITE NAME:	Haarlem Mill, Derby Road, Wirksworth
DESIGNATION:	Listed Building grade II*
CONDITION:	Fair
OCCUPANCY:	Vacant/not in use
PRIORITY CATEGORY:	F (C)
OWNER TYPE:	Commercial company

1335116

LIST ENTRY NUMBER:

Cotton spinning mill, 1777-1780, four storeys, red brick over rubble gritstone ground floor, Welsh slate roof. Vacant for many years, statutory permissions were granted for conversion and alteration of the building for office and light industrial uses in 2015. Repair and conversion work is now underway.

Contact: Ben Robinson 01604 735460



© Historic England

SITE NAME:	Church of St John, Long Lane, Alkmonton
DESIGNATION:	Listed Place of Worship grade II
CONDITION:	Poor
PRIORITY CATEGORY:	C (C)
OWNER TYPE:	Religious organisation

1335021

Simple mid-C19 church of field pebbles with decorative tiled roofs. Internally there is a rare, high quality, painted scheme; plaster ceilings are painted in imitation of timber, the chancel arch, window and door surrounds are painted in imitation of ashlar. There is a long history of movement and a Heritage Lottery Fund grant was awarded for extensive development work in 2011. Structural monitoring, drainage surveys, paint and tree assessments completed. A second Heritage Lottery Fund grant was awarded in 2015 to develop a repair grant.

Contact: Amanda White 01572 737021

PRIORITY CATEGORIES

- Immediate risk of further rapid deterioration or loss of fabric; no
- solution agreed. Immediate risk of further rapid deterioration or loss of fabric; solution agreed but not yet implemented.
- Slow decay; no solution agreed.
- Slow decay; solution agreed but F not yet implemented.
- Under repair or in fair to good repair, but no user identified; or under threat of vacancy with no obvious new user (applicable only to buildings capable of beneficial
- Repair scheme in progress and (where applicable) end use or user identified; or functionally redundant buildings with new use agreed but not yet implemented.

Last year's priority category is shown in brackets (otherwise. New Entry is noted).

Conservation Area Listed Building Local Planning Authority National Park I PA ΝP Registered Park and Garden Scheduled Monument RPG Unitary Authority World Heritage Site

ABBREVIATIONS



© Historic England

© Historic England

SITE NAME:	Church of St Peter, The Green, Edensor
DESIGNATION:	Listed Place of Worship grade I, RPG grade I, CA
CONDITION:	Poor
PRIORITY CATEGORY:	C (C)
OWNER TYPE:	Religious organisation
LIST ENTRY NUMBER:	1088158

GG Scott. The condition of the church is generally fair with the exception of the north nave wall which is showing significant efflorescence due to water ingress over a sustained period of time. Guttering here has recently been renewed and the stonework is beginning to dry out. However, rainwater goods elsewhere need renewing and recovering of the aisle, chancel and chapel roofs will be needed in the near future. Grant funding is being sought.

Church, with fabric from C12 and C15. Rebuilt in 1867 by

Contact: Jon Breckon 01604 735449

Time I	
AND S	

SITE NAME: Church of St Mary, Rakes Lane, Tissington and Lea Hall Listed Place of Worship grade DESIGNATION: II*, CA CONDITION: Poor PRIORITY CATEGORY: C (C) OWNER TYPE: Religious organisation

Medieval C12 church with rebuilding in 1854, constructed of coursed limestone with gritstone dressings and slate roofs. Fabric appears to be in good condition generally and the church is well-maintained. However, there is localised damp staining including to the tympanum over the south door and the nave roof requires re-slating in the near future.

LIST ENTRY NUMBER: 1109271 Contact: Jon Breckon 01604 735449

SITE NAME:	Bradley Park bowl barrow, Bradley		
DESIGNATION:	Scheduled Monument	LIST ENTRY NUMBER:	1008067
CONDITION:	Extensive significant problems	TREND:	Declining
PRINCIPAL VULNERABILITY:	Arable ploughing	NEW ENTRY?:	No
OWNER TYPE:	Private	CONTACT:	Ben Robinson 01604 735460
SITE NAME:	Lumsdale Mills and associated water managen	nent features, Matlock To	own / Tansley
DESIGNATION:	Scheduled Monument, LB grade II, CA	LIST ENTRY NUMBER:	1417570
CONDITION:	Extensive significant problems	TREND:	Declining
PRINCIPAL VULNERABILITY:	Collapse	NEW ENTRY?:	Yes
OWNER TYPE:	Charity (heritage)	CONTACT:	Tim Allen 01604 735460
EREWASH			
SITE NAME:	Ilkeston Town Centre, Ilkeston		
DESIGNATION:	Conservation Area, 11 LBs	NEW ENTRY?:	No
CONDITION:	Poor	TREND:	Deteriorating
VULNERABILITY:	Low	CONTACT:	James White (LPA) 0115 9072244
SITE NAME:	Long Eaton Town Centre, Long Eaton		
DESIGNATION:	Conservation Area, 7 LBs	NEW ENTRY?:	No
CONDITION:	Poor	TREND:	Deteriorating
VULNERABILITY:	Medium	CONTACT:	James White (LPA) 0115 9072244
SITE NAME:	Morley		
DESIGNATION:	Conservation Area, 9 LBs, SM	NEW ENTRY?:	No
CONDITION:	Poor	TREND:	Deteriorating

PRIORITY CATEGORIES

VULNERABILITY:

- Immediate risk of further rapid deterioration or loss of fabric; no
- solution agreed. Immediate risk of further rapid deterioration or loss of fabric; solution agreed but not yet implemented.
- C Slow decay; no solution agreed.
- Slow decay; solution agreed but F not yet implemented.

Medium

- Under repair or in fair to good repair, but no user identified; or under threat of vacancy with no obvious new user (applicable only to buildings capable of beneficial
- Repair scheme in progress and (where applicable) end use or user identified; or functionally redundant buildings with new use agreed but not yet implemented.

CONTACT:

Last year's priority category is shown in brackets (otherwise, New Entry is noted).

ABBREVIATIONS

James White (LPA) 0115 9072244

Conservation Area Listed Building Local Planning Authority National Park LPA ΝP RPG Registered Park and Garden Scheduled Monument Unitary Authority World Heritage Site

HIGH PEAK



© Historic England Archive

SITE NAME The Crescent, Buxton Listed Building grade I, RPG DESIGNATION: grade II, CA

CONDITION: Poor

OCCUPANCY: Vacant/not in use

PRIORITY CATEGORY: F (D)

OWNER TYPE: Local authority, multiple owners

LIST ENTRY NUMBER: 1257876

1780-1790. Lodging Houses and hotel designed by John Carr of York for the 5th Duke of Devonshire as part of the speculative development of Buxton as a spa resort. External repairs were completed 1993-96 after intervention by the Secretary of State. Permission has been given to convert to a luxury spa hotel. The scheme has attracted substantial funding from Heritage Lottery Fund and Historic England. Work on the repair and conversion has started and is estimated to finish in 2018.

Contact: Louise Brennan 01604 735460



© Historic England

SITE NAME: Stodhart Tunnel, Hayfield Road, Chapel-en-le-Frith DESIGNATION: Listed Building grade II* CONDITION: Poor OCCUPANCY: N/A PRIORITY CATEGORY: B (B) OWNER TYPE: Private

LIST ENTRY NUMBER: 1334843

Tramway tunnel entrance, 1796. Considered to be the oldest surviving rail-related tunnel in the world. Some stones missing, repointing and vegetation removal needed. Water penetrating the tunnel roof and attached walls are bowing due to tree roots. Concern over the distorted tunnel lining which requires propping. Local trust formed to take forward repairs, they have referred land ownership problems to Land Registry.

Contact: Jon Breckon 01604 735449



© Historic England

SITE NAME: Cowdale quarry, limestone extraction and processing site, King Sterndale DESIGNATION: Scheduled Monument CONDITION: Very bad OCCUPANCY: N/A PRIORITY CATEGORY: A(A)

OWNER TYPE: Private LIST ENTRY NUMBER: 1399726

Cowdale Quarry retains elements of the complete industrial process of lime quarrying and processing within their original setting. Some of the standing structures are in a very bad condition. Intrusive tree and scrub growth is widespread. Environmental scoping advice has been given to inform a new planning application for a mineral water bottling plant. Development proposals should include provisions to address the condition of the scheduled monument.

Contact: Ben Robinson 01604 735460



© Historic England

Torr Vale Mill, New Mills SITE NAME: DESIGNATION: Listed Building grade II*, CA CONDITION: Very bad OCCUPANCY: Part occupied/part in use PRIORITY CATEGORY: B (B) OWNER TYPE: Commercial company LIST ENTRY NUMBER:

1119721

Remarkable survival of a textile factory, circa 1790. Proposals for comprehensive repair and re-use have not yet come to fruition. However, the owner runs a manufacturing business in part of one block and has converted another range of buildings to holiday accommodation. Historic England worked with the owner to complete a condition survey of the roof of building B and to define suitable repairs. The owner is working on conversion options, including further office use within the main mill.

Contact: Ben Robinson 01604 735460



© Historic England

SITE NAME: Terminal (trans-shipment) Warehouse, Peak Forest Canal, Whaley Bridge DESIGNATION: Listed Building grade II*, CA CONDITION: Fair OCCUPANCY: Vacant/not in use PRIORITY CATEGORY: C (C) OWNER TYPE: Charity (heritage)

1088081

Stone built warehouse of three bays dated 1832. Central bay straddles canal, outer bays formerly housed northern terminus sidings of the Cromford & High Peak Railway. The building is currently vacant. The Canal and River Trust are now exploring options for re-use with the Local Authority and Historic England. A volunteer group has been established, undertaking some basic maintenance, and holding a few events in the building.

Contact: Rosemary Thompson 01604 735460

PRIORITY CATEGORIES

- Immediate risk of further rapid deterioration or loss of fabric; no
- solution agreed. Immediate risk of further rapid deterioration or loss of fabric: solution agreed but not yet implemented.
- Slow decay; no solution agreed.
- Slow decay; solution agreed but not yet implemented.

LIST ENTRY NUMBER:

- Under repair or in fair to good repair, but no user identified; or under threat of vacancy with no obvious new user (applicable only to buildings capable of beneficial
- Repair scheme in progress and (where applicable) end use or user identified; or functionally redundant buildings with new use agreed but not yet implemented.

Last year's priority category shown in brackets (otherwis New Entry is noted).

is e,	CA LB LPA NP	Conservation Area Listed Building Local Planning Authority National Park	
	RPG	Registered Park and Garden	
	SM	Scheduled Monument	
	UA	Unitary Authority	
	WHS	World Heritage Site	

ABBREVIATIONS

LIST ENTRY NUMBER:



0	Historic	England

SITE NAME:	Christ Church, Macclesfield Road, Burbage
DESIGNATION:	Listed Place of Worship grade II
CONDITION:	Poor
PRIORITY CATEGORY:	B (B)
OWNER TYPE:	Religious organisation

1259182

A large church of Romanesque Revival style dating from 1860. The building, by Henry Currey, was funded by the Seventh Duke of Devonshire. Repairs to the south aisle and north slope of the nave have recently been completed following a fundraising campaign. The church was awarded a grant from the Listed Places of Worship Roof Fund in 2015, and re-roofing of the chancel, organ chamber and north east vestry roof has been completed. The interior suffers from significant condensation.

Contact: Jon Breckon 01604 735449

4	1
	**
E	Alala
	UUU.
THE TAKE	

Historic England

SITE NAME:	Church of St Edmund, Back Street, Castleton
DESIGNATION:	Listed Place of Worship grade II*, CA
CONDITION:	Poor
PRIORITY CATEGORY:	C (C)
OWNER TYPE:	Religious organisation
LIST ENTRY NUMBER:	1087866

Parish church of C12 origin with later fabric. The nave roof structure is exposed and has modern infill panels. Rainwater disposal is problematic; there are large damp patches internally and significant condensation sometimes occurs. The nave roof was re-covered with Historic England and Heritage Lottery Fund Repair Grant funding in c1996. Remedial work was also funded in 2010. A Heritage Lottery Fund grant for further investigative work was not successful in 2013. Historic England continues to liaise with the Parochial Church Council to find a positive solution.

Contact: Jon Breckon 01604 735449



© Historic England

SITE NAME:	Church of the Holy Trinity, Grindsbrook Main Street, Edale
DESIGNATION:	Listed Place of Worship grade II, CA
CONDITION:	Poor
PRIORITY CATEGORY:	D (C)
OWNER TYPE:	Religious organisation

1334535

Parish church built in 1885-6 by W Dawes, with the tower completed in 1890. It is constructed of coursed squared and rock-faced gritstone with gritstone dressings and tiled roofs. Generally well-maintained church and grounds but there are clear failures in the south nave roof coverings and rainwater disposal goods. A Heritage Lottery Fund grant aided repair project is due to commence in summer 2016.

Contact: Amanda White 01572 737021

Coke ovens, C19. Divided ownership and in gradual decline. Conservation plan and commissioned survey completed but future management remains unresolved.

NORTH EAST DERBYSHIRE



© Historic England

SITE NAME:	Coke ovens, Dronfield
DESIGNATION:	Scheduled Monument
CONDITION:	Very bad
OCCUPANCY:	N/A
PRIORITY CATEGORY:	D (D)
OWNER TYPE:	Private
LIST ENTRY NUMBER:	1018379

Contact: Ben Robinson 01604 735460



© Historic England

SITE INAME:	Evangelist, Eckington
DESIGNATION:	Listed Place of Worship grade II, CA
CONDITION:	Poor
PRIORITY CATEGORY:	C (C)
OWNER TYPE:	Religious organisation
LIST ENTRY NUMBER:	1054778

Chunch of Calloha the

Church dating from 1838-40. The chancel is used for worship and the remainder of the building for community uses. There are slipped slates, blocked gutters and gulleys, grass and moss to north roofs, woody growths in tower masonry, self-seeded saplings and some ivy growth at wall bases and significant ivy growth up the east face of the tower. There are many significant open joints in masonry. The west wall of the north aisle has suffered movement. A grant from the Listed Places of Worship Roof Fund was awarded in 2015 to address some of these issues.

Contact: Jon Breckon 01604 735449

PRIORITY CATEGORIES

- A Immediate risk of further rapid deterioration or loss of fabric; no solution agreed.
- solution agreed.

 B Immediate risk of further rapid deterioration or loss of fabric; solution agreed but not yet implemented.
- C Slow decay; no solution agreed
- Slow decay; solution agreed but F not yet implemented.

 F. Under repair on in fair to good.

CITE NIAME

- E Under repair or in fair to good repair, but no user identified; or under threat of vacancy with no obvious new user (applicable only to buildings capable of beneficial use).
- Repair scheme in progress and (where applicable) end use or user identified; or functionally redundant buildings with new use agreed but not yet implemented.

Last year's priority category is shown in brackets (otherwise, New Entry is noted).

ABBREVIATIONS CA Conservation Area LB Listed Building LPA Local Planning Authority NP National Park RPG Registered Park and Garden SM Scheduled Monument UA Unitary Authority WHS World Heritage Site

SITE NAME:	Ruins of Trinity Chapel, Brackenfield		
DESIGNATION:	Scheduled Monument, LB grade II	LIST ENTRY NUMBER:	1007037
CONDITION:	Extensive significant problems	TREND:	Declining
PRINCIPAL VULNERABILITY:	Scrub/tree growth	NEW ENTRY?:	No
OWNER TYPE:	Private	CONTACT:	Ben Robinson 01604 735460
SITE NAME:	Clay Cross Town Centre, Clay Cross		
DESIGNATION:	Conservation Area, LB grade II	NEW ENTRY?:	No
CONDITION:	Very bad	TREND:	Improving
VULNERABILITY:	High	CONTACT:	Lisa Walton (LPA) 01246 217180
SITE NAME:	Eckington and Renishaw Park, Eckington, Eckingtor	n / Killamarsh	
DESIGNATION:	Conservation Area, 38 LBs, RPG grade II*, part in SM	NEW ENTRY?:	No
CONDITION:	Very bad	TREND:	Improving
VULNERABILITY:	Medium	CONTACT:	Lisa Walton (LPA) 01246 217180
SITE NAME:	Morton		
DESIGNATION:	Conservation Area, 5 LBs	NEW ENTRY?:	No
CONDITION:	Poor	TREND:	No significant change
VULNERABILITY:	High	CONTACT:	Lisa Walton (LPA) 01246 217180
PEAK DISTRICT (NP)			
SITE NAME:	Alport smelt mill, Harthill, Derbyshire Dales		
DESIGNATION:	Scheduled Monument	LIST ENTRY NUMBER:	1009704

SITE NAME:	Alport smelt mill, Harthill, Derbyshire Dales		
DESIGNATION:	Scheduled Monument	LIST ENTRY NUMBER:	1009704
CONDITION:	Extensive significant problems	TREND:	Declining
PRINCIPAL VULNERABILITY:	Scrub/tree growth	NEW ENTRY?:	No
OWNER TYPE:	Private, multiple owners	CONTACT:	Ben Robinson 01604 735460

SOUTH DERBYSHIRE



© Histori	r England	Way Mr

SITE NAME:	Coalbrookdale footbridge, (on former Egginton Estate), Egginton
DESIGNATION:	Listed Building grade II*
CONDITION:	Very bad
OCCUPANCY:	N/A
PRIORITY CATEGORY:	A (A)
OWNER TYPE:	Private

1140125

Footbridge, 1812. Cast-iron curved bridge. Bears the inscription 'Coalbrookdale 1812'. Structurally unsound. Sections of the ironwork are missing or corroded. The upstream flood arches have partially collapsed. The brick abutment walls are in need of consolidation and repair and the sluice gate appears to be non-functional. Initial discussions held with the landowner about options and funding.

Contact: Jon Breckon 01604 735449



0	Historic	England

SITE NAME:	Elvaston Castle, Borrowash Road, Elvaston
DESIGNATION:	Listed Building grade II*, RPG grade II*
CONDITION:	Fair
OCCUPANCY:	Part occupied/part in use
PRIORITY CATEGORY:	C (C)
OWNER TYPE:	Local authority
LIST ENTRY NUMBER:	1334604

Country house, 1633, altered C18 and early C19, has formal gardens to the south, south east, pleasure grounds to the north and north east, and a range of courtyards and outbuildings to the west. Gardens were laid out 1830-1851 by William Barron. Permanent repairs to garden structures, survey report and strategic options report all completed with grant from Historic England. A 10 year vision and Plan for Elvaston has been produced. Roof repairs have been carried out and funding is being sought for a major repair and refurbishment project.

Contact: Ben Robinson 01604 735460

PRIORITY CATEGORIES

- Immediate risk of further rapid deterioration or loss of fabric; no
- solution agreed. Immediate risk of further rapid deterioration or loss of fabric; solution agreed but not yet implemented.
- C Slow decay; no solution agreed.
- Slow decay; solution agreed but F not yet implemented.

LIST ENTRY NUMBER:

- Under repair or in fair to good repair, but no user identified; or under threat of vacancy with no obvious new user (applicable only to buildings capable of beneficial
- Repair scheme in progress and (where applicable) end use or user identified; or functionally redundant buildings with new use agreed but not yet implemented.

Last year's priority category is shown in brackets (otherwise, New Entry is noted).

ABBREVIATIONS

Conservation Area Listed Building Local Planning Authority National Park I PA ΝP RPG Registered Park and Garden Scheduled Monument Unitary Authority World Heritage Site



© South Derbyshire District Council

SITE NAME:	Shardlow Hall, London Road, Shardlow and Great Wilne
DESIGNATION:	Listed Building grade II*, CA
CONDITION:	Fair
OCCUPANCY:	Part occupied/part in use
PRIORITY CATEGORY:	C (C)
OWNER TYPE:	Private

1088368

LIST ENTRY NUMBER:

Small country house built in 1684. Some remodelling was undertaken in 1726 by Francis Smith of Warwick, and again in 1768 by Joseph Pickford when Palladian flanking wings were added. Was in use as a Preparatory school in the early C20 and used as offices of the Ministry of Agriculture, Fisheries and Food from 1946 to 1986. The hall is now surrounded by poor quality C20 buildings. Roofs are in need of repair.

Contact: Jon Breckon 01604 735449




© Historic England

SITE NAME:	Four bottle kilns at TG Greens Pottery, John Street, Church Gresley, Swadlincote
DESIGNATION:	Listed Building grade II*
CONDITION:	Very bad
OCCUPANCY:	Vacant/not in use
PRIORITY CATEGORY:	A (A)
OWNER TYPE:	Private
LIST ENTRY NUMBER:	1280950

Four C19 pottery kilns and surrounding building complex. Buildings are vacant and have suffered from theft and damage to roof resulting in severe water ingress. Roof trusses are suffering from decay due to wetness and the truss ends are particularly at risk. If decay is allowed to continue there is a risk of collapse. Historic England has discussed proposals for consolidation and urgent repairs with the owner and Local Planning Authority.

LIST ENTRY NUMBER: 1280950 Contact: Ben Robinson 01604 735460



© South Derbyshire District Council

SITE NAME:	Swarkestone Bridge, Stanton by Bridge / Swarkestone
DESIGNATION:	Scheduled Monument and Listed Building grade I, part in CA
CONDITION:	Fair
OCCUPANCY:	N/A
PRIORITY CATEGORY:	F (F)
OWNER TYPE:	Local authority

River bridge and causeway combine to form the largest surviving stone bridge in England. Spans River Trent. Medieval with alterations in C18. Bridge at risk from the volume of traffic. Unacceptable damage to parapets occurring from regular road traffic accidents. Further traffic calming measures and enforcement of weight restrictions are required. Repair and maintenance programme underway within the terms of a management agreement.

LIST ENTRY NUMBER: 1007076 and 1088337 Contact: Ben Robinson 01604 735460



© Historic England

SITE NAME:	Remains of Swarkestone Old Hall, Derby Road, Swarkestone
designation:	Listed Building grade II*, RPG grade II*, CA
CONDITION:	Poor
OCCUPANCY:	N/A
PRIORITY CATEGORY:	D (D)
OWNER TYPE:	Private

1280604

Remains of Swarkestone Old Hall and complex of walls relating to the gardens of the Old Hall, C16. All buildings are in a state of decay with dislodged bricks and stone work particularly prevalent to the tops of walls and in openings. Owner working with Natural England through Environmental Stewardship Scheme to address these issues. Cows now replaced by sheep thereby reducing attrition to walls.

Contact: Ben Robinson 01604 735460



© Historic England

SITE NAME:	Walton Hall, attached stables and garden wall, Main Street, Walton upon Trent
DESIGNATION:	Listed Building grade II*, CA
CONDITION:	Fair
OCCUPANCY:	Part occupied/part in use
PRIORITY CATEGORY:	C (C)
OWNER TYPE:	Private
LIST ENTRY NUMBER:	1159300

Small early C18 country house in red brick with stone detailing, a delightful symmetrical box. The house is generally in good condition, some repairs needed to window joinery. The stables have structural cracks to brickwork, are generally in a poor state of repair and have no use. Grade II outbuildings are in a poor condition.

Contact: Amanda White 01572 737021

PRIORITY CATEGORIES

- A Immediate risk of further rapid deterioration or loss of fabric; no solution agreed.
- solution agreed.

 B Immediate risk of further rapid deterioration or loss of fabric; solution agreed but not yet implemented.
- C Slow decay; no solution agreed.
- D Slow decay; solution agreed but F not yet implemented.

LIST ENTRY NUMBER:

- E Under repair or in fair to good repair, but no user identified; or under threat of vacancy with no obvious new user (applicable only to buildings capable of beneficial use).
- Repair scheme in progress and (where applicable) end use or user identified; or functionally redundant buildings with new use agreed but not yet implemented.

Last year's priority category is shown in brackets (otherwise, New Entry is noted).

ABBREVIATIONS

CA Conservation Area
LB Listed Building
LPA Local Planning Authority
NP National Park
RPG Registered Park and Garden
SM Scheduled Monument
UA Unitary Authority
WHS World Heritage Site



© Historic England

SITE NAME:	Weston Hall, Main Street, Weston upon Trent
DESIGNATION:	Listed Building grade II*
CONDITION:	Poor
OCCUPANCY:	Part occupied/part in use
PRIORITY CATEGORY:	C (C)
OWNER TYPE:	Commercial company

1088352

only partly built. Reputedly used as a barracks for soldiers when Civil War fighting broke out in Weston in 1644. Upper floors are vacant with decay in floor structures. Kitchen and bar facilities were upgraded post 2011 but whilst the business is growing on lower floors, upper floors remain unused and in disrepair. Historic England has awarded a grant towards the cost of a condition assessment to include localised (plaster) floor investigations. Investigations are to be concluded in 2016.

A large and ambitious country house c1625-30, which was

Contact: Amanda White 01572 737021



© Historic England

SITE NAME:	Church of St George and St Mary, Church Street, Church Gresley
DESIGNATION:	Listed Place of Worship grade II*
CONDITION:	Poor
PRIORITY CATEGORY:	C (C)
OWNER TYPE:	Religious organisation

1204963

LIST ENTRY NUMBER:

Largely C14 church, incorporating part of a C12 monastic church. The tower is CI5 and the remainder is CI8 and C19. The church lies to the north of a former colliery site and there is a history of structural movement, including to the stair turret. The Heritage Lottery Fund grant aided localised tree management, drainage and turret structural repairs in 2015. The nave and chancel slate roofs are in poor condition and it is for this reason that St George's remains at risk. Grant funding is being sought to allow for re-slating of roofs.

Contact: Amanda White 01572 737021



SITE NAME:	All Saints Church, Dalbury, Dalbury Lees
DESIGNATION:	Listed Place of Worship grade II*
CONDITION:	Poor
PRIORITY CATEGORY:	D (D)
OWNER TYPE:	Religious organisation
LIST ENTRY NUMBER:	1334550

Parish church dating from C13 with minor C18 alterations. Restored in 1844 and north aisle added. The stonework is in poor condition with widespread use of cementitious pointing and areas of open jointing. The roofs on the nave and chancel are in poor condition, along with the rainwater goods. Internally there is evidence of damp causing rot in the box pews and deterioration of the pulpit and adjacent area. Some repairs have been carried out.

Contact: Jon Breckon 01604 735449



© Historic England

SITE NAME:	Church of St Mary, Hatton Lane, Marston on Dove
DESIGNATION:	Listed Place of Worship grade I
CONDITION:	Poor
PRIORITY CATEGORY:	F (C)
OWNER TYPE:	Religious organisation
LIST ENTRY NUMBER:	1334544

Parish church dating from C13, early C14 and C15. Restored in C19. By 2014, the church had significant ivy growth on the tower, particularly on the north side which had spread internally within the porch. There were significant problems with high level masonry (tower parapet and spire) and rainwater goods were in poor condition. A Heritage Lottery Fund grant was awarded in 2014 to develop repair proposals and a second grant was awarded in 2015 for repairs. Repairs are underway and are due to complete in late 2016.

Contact: Amanda White 01572 737021



© Historic England

SITE NAME:	Church of St James, London Road, Shardlow and Great Wilne
DESIGNATION:	Listed Place of Worship grade II, CA
CONDITION:	Very bad
PRIORITY CATEGORY:	A (A)
OWNER TYPE:	Religious organisation
LIST ENTRY NUMBER:	1088362

Parish church, 1846, by HI Stevens. Four-bay nave with western tower and lower short chancel. There are various masonry defects including isolated open joints and weathered stonework. Of greater concern are the numerous cracks to the second and third stages of the tower and through the tower parapet. There appears to be a long history of iron cramp damage, some previous repairs have failed. Rainwater disposal is problematic and some gulleys are blocked. There are localised roof defects. An application for grant aid has been submitted to the Heritage Lottery Fund in the spring 2016.

Contact: Amanda White 01572 737021

PRIORITY CATEGORIES

- Immediate risk of further rapid deterioration or loss of fabric; no
- solution agreed. Immediate risk of further rapid deterioration or loss of fabric: solution agreed but not yet implemented.
- Slow decay; no solution agreed.
- Under repair or in fair to good repair, but no user identified; or under threat of vacancy with no obvious new user (applicable only to buildings capable of beneficial
- Repair scheme in progress and (where applicable) end use or user identified; or functionally redundant buildings with new use agreed but not yet implemented.

Last year's priority category is shown in brackets (otherwise, New Entry is noted).

ABBREVIATIONS Conservation Area Listed Building Local Planning Authority National Park I PA ΝP Registered Park and Garden Scheduled Monument RPG Unitary Authority World Heritage Site

LIST ENTRY NUMBER:



© Historic England

SITE NAME:	Emmanuel Church, Church Street, Swadlincote
DESIGNATION:	Listed Place of Worship grade II, CA
CONDITION:	Very bad
PRIORITY CATEGORY:	C (C)
OWNER TYPE:	Religious organisation

1334524

A cruciform plan church with polygonal east end, 1846, by HI Stevens. The masonry is generally sound, although there is evidence of damp at low level. Sections of downpipe are missing, broken or displaced and some gulleys are blocked. There are numerous missing, slipped or displaced slates to all slopes. Internally, ceiling boards and internal plaster work has been affected by water ingress. A Heritage Lottery Fund grant was awarded in late 2014 to develop a repair project.

Contact: Amanda White 01572 737021

SITE NAME:	Swarkestone Lows round barrow cemetery and par Lowes Farm, Swarkestone	rt of an aggregate f	ield system 300m north west of The
DESIGNATION:	Scheduled Monument	LIST ENTRY NUMBER:	1019060
CONDITION:	Extensive significant problems	TREND:	Declining
PRINCIPAL VULNERABILITY:	Arable ploughing	NEW ENTRY?:	No
OWNER TYPE:	Private	CONTACT:	Ben Robinson 01604 735460
SITE NAME:	Twyford henge and Round Hill bowl barrow, Twyfo	ord and Stenson	
SITE NAME: DESIGNATION:	Twyford henge and Round Hill bowl barrow, Twyfo	ord and Stenson LIST ENTRY NUMBER:	1011436
	, ,		1011436 Declining
DESIGNATION:	Scheduled Monument	LIST ENTRY NUMBER:	



© Historic England

SITE NAME:	Elvaston Castle, Elvaston
DESIGNATION:	Registered Park and Garden grade II*, 19 LBs
CONDITION:	Generally unsatisfactory with major localised problems
VULNERABILITY:	High
TREND:	Declining
NEW ENTRY?:	No
OWNER TYPE:	Mixed, multiple owners
LIST ENTRY NUMBER:	1000404

A unique Victorian fantasy, the great work of designer William Barron, which showcased the use of native and exotic evergreen trees as a winter garden. Later one of the country's earliest country parks. High use and lack of investment over many years has seen major decline in the condition of infrastructure, built and planted features. Historic England has grant-aided repairs to listed structures within the garden and appraisals to help inform the future direction of the site. A garden maintenance plan is being implemented.

Contact: Ben Robinson 01604 735460

LEICESTER, CITY OF (UA)



© Historic England Archive

SITE NAME:	Abbey ruins, Abbey Park
DESIGNATION:	Scheduled Monument and Listed Buildings - 3 grade I, part in RPG grade II*
CONDITION:	Fair
OCCUPANCY:	N/A
PRIORITY CATEGORY:	F (F)
OWNER TYPE:	Local authority

1012149 and 1074051; LIST ENTRY NUMBER: 1074052; 1361406

Foundations of former Augustinian monastery founded in 1143. The ruins are located in an area which was added to northern end of the C19 public park in the 1930s. Precinct walls are in generally fair condition although further vegetation management and maintenance is required. The site includes grade I remains of Cavendish House, which is also at risk. Work continues towards defining a management plan for the site.

Contact: Ben Robinson 01604 735460

PRIORITY CATEGORIES

- Immediate risk of further rapid deterioration or loss of fabric; no
- solution agreed. Immediate risk of further rapid deterioration or loss of fabric; solution agreed but not yet implemented.
- C Slow decay; no solution agreed.
- Under repair or in fair to good repair, but no user identified; or under threat of vacancy with no obvious new user (applicable only to buildings capable of beneficial
- Repair scheme in progress and (where applicable) end use or user identified; or functionally redundant buildings with new use agreed but not yet implemented.

Last year's priority category is shown in brackets (otherwise, New Entry is noted).

ABBREVIATIONS

Conservation Area Listed Building Local Planning Authority National Park I PA ΝP RPG Registered Park and Garden Scheduled Monument Unitary Authority World Heritage Site



© Historic England

SITE NAME: County Court including remains of Leicester Castle - John O'Gaunts cellar, Castle Yard

Listed Building grade I and Scheduled Monument DESIGNATION:

CONDITION:

OCCUPANCY: Vacant/not in use

PRIORITY CATEGORY: F (C)

OWNER TYPE: Local authority

LIST ENTRY NUMBER: 1200622 and 1012147 Building on the site of Leicester Castle, built by Robert Le Bossu c 1168. The present brick facade dates to c 1695. Converted to courts in 1856, now redundant. Slighted in the Civil War. The medieval John O'Gaunt cellar is still in urgent need of repair. Ingress of water is placing the fabric at risk. However, consents now received for repairs and conversion of the County Court to university teaching facilities. Work is due to be completed in late 2016.

Former HSBC bank, 1872-74 by Joseph Goddard in the French Gothic Revival style. Large banking hall with elaborate timber roof and fine stained glass. Consents are in place for internal and external alterations, including a new two storey extension. The main banking hall is currently used as a temple. Stained glass windows have recently been repaired. The upper floors are in the process of being converted, which is expected to be completed by the end of summer 2016. The roof is in need of further

Contact: Ben Robinson 01604 735460



© Leicester City Council

SITE NAME:	HSBC Bank, 31, Granby Street, Leicester
DESIGNATION:	Listed Building grade II*, CA
CONDITION:	Fair
OCCUPANCY:	Part occupied/part in use
PRIORITY CATEGORY:	E (E)
OWNER TYPE:	Commercial company

LIST ENTRY NUMBER: 1074047 Contact: Ben Robinson 01604 735460

repairs.



© Leicester City Council

SITE NAME:	Former Bank, 2, St Martins, Leicester
DESIGNATION:	Listed Building grade II*, CA
CONDITION:	Fair
OCCUPANCY:	Part occupied/part in use
PRIORITY CATEGORY:	F (F)
OWNER TYPE:	Commercial company

1074810

Former bank 1900-1902, by the Leicester architect S Perkin Pick, in the Baroque Revival style. Later additions in monumental ashlar stone and fine internal fittings to commercial banking hall design. The upper floors are in residential use, but the main banking hall is empty. New uses agreed, consents in place and repair works have been completed. It is anticipated that alterations to facilitate restaurant use will be undertaken by the end of 2016.

Contact: Ben Robinson 01604 735460



© Historic England

SITE NAME:	St Saviour's Church, St Saviour's Road, Leicester
DESIGNATION:	Listed Building grade II*
CONDITION:	Poor
OCCUPANCY:	Vacant/not in use
PRIORITY CATEGORY:	C (C)
OWNER TYPE:	Religious organisation

LIST ENTRY NUMBER:

LIST ENTRY NUMBER:

Religious organisation 1074774

1184902; 1074069; 1200655

Former church built 1875-7 by Sir GG Scott. Brick in the Early English style with a broach spire, gable and rose window which dominates the locality. No longer in ecclesiastical use and vacant. Repairs are required and the future use of the building remains uncertain. It is currently being marketed.

Contact: Ben Robinson 01604 735460



© Historic England

SITE NAME:	Magazine Gateway Regimental Museum, The Newarke, Leicester
DESIGNATION:	Scheduled Monument and Listed Buildings - 3 grade I; I grade II, I3 LBs
CONDITION:	Fair
OCCUPANCY:	Vacant/not in use
PRIORITY CATEGORY:	E (E)
OWNER TYPE:	Local authority

The Eastern Gate of The Newarke, a fortified religious college, built circa 1410. Last used as a regimental museum but vacant since 1999. The City Council has drafted a conservation statement and options appraisal to guide its re-use. Some repairs have been undertaken in recent years, but the building is still vacant.

1012147 and 1200622; Contact: Ben Robinson 01604 735460

PRIORITY CATEGORIES

- Immediate risk of further rapid deterioration or loss of fabric; no
- solution agreed. Immediate risk of further rapid deterioration or loss of fabric: solution agreed but not yet implemented.
- Slow decay; no solution agreed.
- Slow decay; solution agreed but F not yet implemented.

LIST ENTRY NUMBER:

- Under repair or in fair to good repair, but no user identified; or under threat of vacancy with no obvious new user (applicable only to buildings capable of beneficial
- Repair scheme in progress and (where applicable) end use or user identified; or functionally redundant buildings with new use agreed but not yet implemented.

Last year's priority category is shown in brackets (otherwise.

New Entry is noted).

ABBREVIATIONS Conservation Area Listed Building Local Planning Authority National Park I PA ΝP Registered Park and Garden Scheduled Monument RPG Unitary Authority World Heritage Site

LIST ENTRY NUMBER:



© Historic England

SITE NAME:	Church of St Mary De Castro, Castle Yard, Leicester
DESIGNATION:	Listed Place of Worship grade I, SM
CONDITION:	Poor
PRIORITY CATEGORY:	C (C)
OWNER TYPE:	Religious organisation

1074070

Founded c1107 as a collegiate chapel attached to Leicester Castle. Fabric dates from early C13 and C14, with later C15 and C18 alterations, and 1853-4 restoration by Sir George Gilbert Scott. A Heritage Lottery Fund grant was awarded in 2011 for a detailed assessment of the spire which was known to be in poor condition. The condition of masonry was such that urgent dismantling was necessary. This commenced in late 2013 and was completed in summer 2014. Discussions have commenced regarding proposals for a new spire and improved facilities.

Contact: Eilis Scott 01629 653848



© Historic England

SITE NAME:	Leicester Hebrew Congregation, Highfield Street, Leicester
DESIGNATION:	Listed Place of Worship grade II
CONDITION:	Poor
PRIORITY CATEGORY:	A (A)
OWNER TYPE:	Religious organisation
LIST ENTRY NUMBER:	1389696

Synagogue and schoolrooms by A Wakerley, 1897-8 and 1901 with C20 fire escape. Tower dome roof coverings were defective and the fire escape has suffered considerable movement. Subsoil is clay and there is a large tree close by. A Heritage Lottery Repair grant was awarded in March 2012 for investigations and urgent repairs to the fire escape, tower and domed roof. Tower and roof repairs were completed in summer 2014. The structural repair of the fire escape has been postponed in anticipation of a larger scheme to improve access to the synagogue generally.

Contact: Eilis Scott 01629 653848



© Historic England

SITE NAME:	Serbian Orthodox Church of S George, Rutland Street, Leicester
DESIGNATION:	Listed Place of Worship grade II*, CA
CONDITION:	Fair
PRIORITY CATEGORY:	C (C)
OWNER TYPE:	Religious organisation

1299776

Built in 1823-7 by William Parsons; the chancel was added by Sir Arthur Blomfield in 1879. In use as a Serbian Orthodox place of worship in the centre of Leicester. Work to roof coverings and timber repairs, rainwater goods and drainage was funded in two phases via Heritage Lottery Fund Repair Grants, completed in 2014. Some work to stonework and gutters to the chancel is still needed. The church fabric remains at risk from water penetration caused by the blockages of the high level rainwater disposal system, due to the proximity of churchyard trees which are not being adequately managed.

Contact: Penny Evans 01604 735415



© Historic England

SITE NAME:	Church of St Peter, St Peter's Road, Leicester
DESIGNATION:	Listed Place of Worship grade II
CONDITION:	Very bad
PRIORITY CATEGORY:	A (A)
OWNER TYPE:	Religious organisation
LIST ENTRY NUMBER:	1361047

Church, 1872-79 by GE Street in a Gothic style. A fan scaffold has been erected over the west (main) door to protect occupants from falling fragments. The tower stair appears to have moved and its roof covering is in poor condition. Slated roofs appear to be in poor condition generally; there is some slate slippage and water ingress at abutments. Roof coverings are at an age whereby recovering is thought likely. Drains are thought to be defective. The Heritage Lottery Fund has offered a grant for development work and activities are underway.

Contact: Eilis Scott 01629 653848

SITE NAME:	All Saints, Leicester		
DESIGNATION:	Conservation Area	NEW ENTRY?:	No
CONDITION:	Very bad	TREND:	Improving
VULNERABILITY:	Low	CONTACT:	Justin Webber (LPA) 0116 454 4638
SITE NAME:	Churchgate, Leicester		
SITE NAME: DESIGNATION:	Churchgate, Leicester Conservation Area	NEW ENTRY?:	No
		NEW ENTRY?: TREND:	No Deteriorating
DESIGNATION:	Conservation Area		

PRIORITY CATEGORIES

- Immediate risk of further rapid deterioration or loss of fabric; no
- solution agreed. Immediate risk of further rapid deterioration or loss of fabric: solution agreed but not yet implemented.
- Slow decay; no solution agreed.
- Under repair or in fair to good repair, but no user identified; or under threat of vacancy with no obvious new user (applicable only to buildings capable of beneficial
- Repair scheme in progress and (where applicable) end use or user identified; or functionally redundant buildings with new use agreed but not yet implemented.

Last year's priority category is shown in brackets (otherwise. New Entry is noted).

ABBREVIATIONS Conservation Area Listed Building Local Planning Authority National Park I PA ΝP Registered Park and Garden Scheduled Monument RPG Unitary Authority World Heritage Site

SITE NAME:

LIST ENTRY NUMBER:

SITE NAME:	Greyfriars, Cathedral Guildhall, Leicester		
DESIGNATION:	Conservation Area, LB grade II*	NEW ENTRY?:	No
CONDITION:	Very bad	TREND:	Improving significantly
VULNERABILITY:	Low	CONTACT:	Justin Webber (LPA) 0116 454 4638
SITE NAME:	Market Place, Leicester		
SITE NAME: DESIGNATION:	Market Place, Leicester Conservation Area	NEW ENTRY?:	No
	•	NEW ENTRY?: TREND:	No Improving
DESIGNATION:	Conservation Area		

LEICESTERSHIRE

CHARNWOOD



© Historic England

The Temple of Venus, Garendon Park, Ashby Road, Loughborough Listed Building grade II*, RPG DESIGNATION: grade II CONDITION: Fair OCCUPANCY: Vacant/not in use PRIORITY CATEGORY: C (C) OWNER TYPE: Private

1116109

Temple designed by Ambrose Phillipps, 1730s. Located in open parkland, one kilometre SSW of site of Garendon Hall. Aligned on triumphal arch to west along avenue of alternating deciduous and coniferous trees. Temple not used, but in fair condition although not regularly maintained. The outline application for a Sustainable Urban Extension was approved in 2015, subject to a Section 106 Agreement requiring repair and restoration of the park and its buildings.

Contact: Ben Robinson 01604 735460



© Historic England

The Triumphal Arch, Garendon SITE NAME: Park, Ashby Road, Loughborough Listed Building grade I, RPG DESIGNATION: grade II CONDITION: Fair OCCUPANCY: N/A PRIORITY CATEGORY: C (C) OWNER TYPE: Private LIST ENTRY NUMBER: 1361136

Triumphal entrance archway designed by Ambrose Phillipps, 1730s. Located on edge of pleasure grounds around White Lodge, 1100 metres south west of site of Garendon Hall. Aligned on Temple of Venus to east along avenue of alternating deciduous and coniferous trees. Arch and lodge in fair condition although not regularly maintained. The outline application for a Sustainable Urban Extension was approved in 2015, subject to a Section 106 Agreement requiring repair and restoration of the park and its buildings.

Contact: Ben Robinson 01604 735460



© Historic England

SITE NAME:	Taylor's Bell Foundry (on east side of Cobden Street), Freehold Street, Loughborough
DESIGNATION:	Listed Building grade II*
CONDITION:	Very bad
OCCUPANCY:	Occupied/in use
PRIORITY CATEGORY:	F (C)
OWNER TYPE:	Commercial company
LIST ENTRY NUMBER:	1236293

Bell foundry, 1859, with later C19 and early C20 additions and alterations. The only historic purpose-built bell foundry in England still in use for bell making. By 2011 roof coverings and roof drainage were in poor condition and some roof timbers had suffered significant deterioration as a result of water ingress. An initial phase of urgent works is currently underway with funding from Historic England. Discussions are ongoing with the Heritage Lottery Fund regarding a future access and repair project.

Contact: Amanda White 01572 737021

PRIORITY CATEGORIES

- Immediate risk of further rapid deterioration or loss of fabric; no
- solution agreed. Immediate risk of further rapid deterioration or loss of fabric; solution agreed but not yet implemented.
- C Slow decay; no solution agreed.
- Under repair or in fair to good repair, but no user identified; or under threat of vacancy with no obvious new user (applicable only to buildings capable of beneficial
- Repair scheme in progress and (where applicable) end use or user identified; or functionally redundant buildings with new use agreed but not yet implemented.

Last year's priority category is shown in brackets (otherwise. New Entry is noted).

ABBREVIATIONS

Conservation Area Listed Building Local Planning Authority National Park I PA ΝP RPG Registered Park and Garden Scheduled Monument Unitary Authority World Heritage Site



© Historic England

SITE NAME:	Taylor's Bell Foundry (on west side of Cobden Street), Freehold Street, Loughborough
DESIGNATION:	Listed Building grade II*
CONDITION:	Poor

OCCUPANCY: Occupied/in use PRIORITY CATEGORY: F (C)

OWNER TYPE: Commercial company

LIST ENTRY NUMBER: 1264685

LIST ENTRY NUMBER:

LIST ENTRY NUMBER:

Bell foundry, 1859, with later C19 and early C20 additions and alterations. The only historic purpose-built bell foundry in England still in use for bell making. By 2011 roof coverings and roof drainage were in poor condition and some roof timbers had suffered significant deterioration as a result of water ingress. An initial phase of urgent works is currently underway with funding from Historic England. Discussions are ongoing with the Heritage Lottery Fund regarding a future access and repair project.

Contact: Amanda White 01572 737021



© Historic England

SITE NAME:	Ulverscroft Priory ruins, Priory Lane, Ulverscroft
DESIGNATION:	Scheduled Monument and Listed Building grade I
CONDITION:	Very bad
OCCUPANCY:	Part occupied/part in use
PRIORITY CATEGORY:	D (D)
OWNER TYPE:	Private

The Priory of St Mary was founded in 1134 by Robert, Earl of Leicester, and was taken over by the Augustinian order in 1174. Visible remains date to C13, C14 and C15. Parts of the outbuildings have been restored as two cottages. The Parlour/Prior's lodging is propped and has a temporary roof. A schedule of repairs has been prepared.

Contact: Ben Robinson 01604 735460



© Historic England

SITE NAME:	Church of St Mary the Virgin and St John the Baptist, Church Street, Rothley
DESIGNATION:	Listed Place of Worship grade II*, CA
CONDITION:	Poor
PRIORITY CATEGORY:	C (C)

1008554 and 1295073


PRIORITY CATEGORY: C (C)

OWNER TYPE: Religious organisation

LIST ENTRY NUMBER: 1230285

The Church of St Mary and St John is believed to be of Norman foundation and there are contributions from C12, C13 and C15. The chancel was rebuilt and the church comprehensively restored in 1877/8. The building is generally in good to fair order and is clearly well-maintained. A Heritage Lottery Fund Repair Grant for Places of Worship enabled the tower masonry repairs to be completed in summer 2015. Tower roof coverings are in poor condition and in need of replacement.

Contact: Amanda White 01572 737021



© Historic England

SITE NAME:	Church of St Paul, Church Hill, Woodhouse
DESIGNATION:	Listed Place of Worship grade II*, CA
CONDITION:	Poor
PRIORITY CATEGORY:	C (C)
OWNER TYPE:	Religious organisation

1074609

historic crack through the north wall and stained glass has been removed from the westernmost window as a precautionary measure. The crack has been monitored for a number of years and movement observed during this time has been limited. Further investigations are underway with financial support from the Heritage Lottery Fund and technical support from Historic England. Localised foundation repairs and crack stitching are likely to be required.

Victorian parish church. The chancel has a significant

Contact: Amanda White 01572 737021

SITE NAME:	Roman villa north of Hamilton Grounds Farm, Barkby Thorpe		
DESIGNATION:	Scheduled Monument	LIST ENTRY NUMBER:	1005073
CONDITION:	Extensive significant problems	TREND:	Declining
PRINCIPAL VULNERABILITY:	Arable ploughing	NEW ENTRY?:	No
OWNER TYPE:	Private	CONTACT:	Ben Robinson 01604 735460

PRIORITY CATEGORIES

- A Immediate risk of further rapid deterioration or loss of fabric; no solution agreed.
- solution agreed.

 Immediate risk of further rapid deterioration or loss of fabric; solution agreed but not yet implemented.
- C Slow decay; no solution agreed.
- D Slow decay; solution agreed but F not yet implemented.
- E Under repair or in fair to good repair, but no user identified; or under threat of vacancy with no obvious new user (applicable only to buildings capable of beneficial use).
- Repair scheme in progress and (where applicable) end use or user identified; or functionally redundant buildings with new use agreed but not yet implemented.

NOTE Last year's priority category is shown in brackets (otherwise, New Entry is noted).

ABBREVIATIONS CA Conservation Area LB Listed Building LPA Local Planning Authority NP National Park RPG Registered Park and Garden SM Scheduled Monument

Unitary Authority World Heritage Site SITE NAME:



© Historic England

SITE NAME:	Garendon Park, Shepshed
DESIGNATION:	Registered Park and Garden grade II, 12 LBs, SM
CONDITION:	Generally satisfactory but with significant localised problems
VULNERABILITY:	High
TREND:	Declining
NEW ENTRY?:	No
OWNER TYPE:	Private
LIST ENTRY NUMBER:	1000379

A remnant Arcadian landscape c1730, complete with triumphal arch and temple (both buildings at risk), designed by Ambrose Phillipps, a member of the Society of Dilettanti. Now seriously degraded. An outline application for a Sustainable Urban Extension was approved in 2015, subject to a Section 106 Agreement requiring the repair and restoration of the park and its buildings.

Contact: Ben Robinson 01604 735460

SITE NAME:	Shelthorpe		
DESIGNATION:	Conservation Area	NEW ENTRY?:	No
CONDITION:	Poor	TREND:	Deteriorating
VULNERABILITY:	Low	CONTACT:	Mark Fennell (LPA) 01509 634748
SITE NAME:	Shepshed		
SITE NAME: DESIGNATION:	Shepshed Conservation Area, 12 LBs	NEW ENTRY?:	No
	·	NEW ENTRY?: TREND:	No Deteriorating
DESIGNATION:	Conservation Area, 12 LBs		

HARBOROUGH



Withcote Hall, Oakham Road, Withcote DESIGNATION: Listed Building grade II* CONDITION: Poor OCCUPANCY: Part occupied/part in use PRIORITY CATEGORY: A(A)OWNER TYPE: Private

Country house, early C18, incorporating earlier building. Built of golden coloured ironstone with Swithland slate roofs. West entrance front of seven bays. East elevation has derelict wing. Condition survey carried out.

LIST ENTRY NUMBER: 1074844 Contact: Ben Robinson 01604 735460 © Historic England



© Historic England

SITE NAME:	Church of St Mary, Gilmorton Road, Ashby Magna
DESIGNATION:	Listed Place of Worship grade II*
CONDITION:	Poor
PRIORITY CATEGORY:	A (A)
OWNER TYPE:	Religious organisation
LIST ENTRY NUMBER:	1061550

Church of late C13 but restored and provided with a new chancel in 1861. The church comprises a four-stage embattled west tower, nave with north aisle and 'blind' clerestory and chancel with north vestry. Walls are of random granite rubble with field pebble 'galletting' (small stones pushed into mortar to strengthen it) and limestone dressings. The masonry appears in fair order generally; however the rainwater goods are in a poor condition with the downpipes displaced on the south side of the nave. Grant funding is being sought.

Church comprising fabric of early C14 and C15 but restored 1886 by W Basset Smith. The church comprises a three-stage C15 embattled west tower with an extruded staircase turret to south, nave with south porch and chancel with north chapel and vestry. The church has significant masonry defects including badly weathered copings to tower battlements. The rainwater goods are in poor condition. The church has been the victim of heritage

Contact: Jon Breckon 01604 735449

181	

SITE NAME:	Church of St Thomas, Main Road, Catthorpe
DESIGNATION:	Listed Place of Worship grade II*, CA
CONDITION:	Very bad
PRIORITY CATEGORY:	A (A)
OWNER TYPE:	Religious organisation

1061441 Contact: Jon Breckon 01604 735449

PRIORITY CATEGORIES

- Immediate risk of further rapid deterioration or loss of fabric; no
- solution agreed. Immediate risk of further rapid deterioration or loss of fabric; solution agreed but not yet implemented.
- Slow decay; no solution agreed.
- Slow decay; solution agreed but F not yet implemented.

LIST ENTRY NUMBER:

- Under repair or in fair to good repair, but no user identified; or under threat of vacancy with no obvious new user (applicable only to buildings capable of beneficial
- Repair scheme in progress and (where applicable) end use or user identified; or functionally redundant buildings with new use agreed but not yet implemented.

Last year's priority category is shown in brackets (otherwise. New Entry is noted).

ABBREVIATIONS

Conservation Area Listed Building Local Planning Authority National Park I PA ΝP Registered Park and Garden Scheduled Monument RPG Unitary Authority World Heritage Site



© Historic England

SITE NAME:	Church of St Peter, Loddington Road, Tilton on the Hill, Tilton
DESIGNATION:	Listed Place of Worship grade I, CA
CONDITION:	Very bad
PRIORITY CATEGORY:	B (A)
OWNER TYPE:	Religious organisation

A parish church in a prominent position in the village. The earliest fabric dates from the late C12; the spire and south aisle are mid to late C14 and the whole was restored in 1854 by RC Hussey. Urgent spire masonry repairs were undertaken and with a Heritage Lottery Fund grant in 2014. The Heritage Lottery Fund grant aided a Stage I pass for a second phase of repairs to include urgent work to tower masonry in 2014. It is hoped that repair work will commence on site in 2016.

Contact: Amanda White 01572 737021

K-201	柳		-
		-	
	· II		
	M		n
		LIEVY V	

SITE NAME: Church of St Thomas a Becket, Main Street, Tugby and Keythorpe Listed Place of Worship grade DESIGNATION: II*, CA CONDITION: Very bad PRIORITY CATEGORY: D (New entry) OWNER TYPE: Religious organisation

1074839

Church of late Anglo Saxon origin with early C14 and Victorian contributions. Tower roof is a shallow pitched pyramidal structure with asphalt covering. Shallow parapet gutters drain via a single small outlet to a downpipe then to the nave roof below. Tower roof coverings are defective and there is significant timber decay in the ancient roof structure. A Heritage Lottery Fund Grant for Places of Worship was awarded in 2015 and a repair project is currently in development.

© Historic England LIST ENTRY NUMBER: 1326673 Contact: Amanda White 01572 737021

SITE NAME:	Moated site at Ingarsby, Hungarton		
DESIGNATION:	Scheduled Monument	LIST ENTRY NUMBER:	1010839
CONDITION:	Extensive significant problems	TREND:	Declining
PRINCIPAL VULNERABILITY:	Vehicle damage/erosion - extensive	NEW ENTRY?:	No
OWNER TYPE:	Private	CONTACT:	Ben Robinson 01604 735460

HINCKLEY AND BOSWORTH



© Hinckley and Bosworth Borough

SITE NAME:	Stables and kennels to Bradgate House, Bradgate Hill, Groby
DESIGNATION:	Listed Building grade II*
CONDITION:	Very bad
OCCUPANCY:	Vacant/not in use
PRIORITY CATEGORY:	A (A)
OWNER TYPE:	Commercial company

1361383

Complex of brick stables and kennels built 1856 to accommodate the 7th Earl of Stamford's 47 horses. Vaguely Jacobean style. Largely ruinous before 1988. Now derelict and in very bad condition. Future uses constrained by location near to mineral workings. Consolidation works completed but some areas have deteriorated further. Structural failure is visible at the junction of main tower and courtyard ranges.

Contact: Rosemary Thompson 01604 735460



© Historic England

SITE NAME:	Church of St John the Evangelist, Church Lane, Shenton, Sutton Cheney
DESIGNATION:	Listed Place of Worship grade II*, CA
CONDITION:	Poor
PRIORITY CATEGORY:	A (A)
OWNER TYPE:	Religious organisation

1074247

Church mostly dating to 1860, replacing an earlier building. West tower with small extension to the north; nave, south porch; east and west transepts and relatively narrow but tall chancel. There are some significant masonry defects including failed copings and open joints and the rainwater goods are in a very poor condition. Drainage around the church is poor and there is cracking to the chancel. The tower roof, in need of repair, is inaccessible due to timber decay in the belfry. A Listed Places of Worship Roof Repairs grant was offered in July 2016 and will address some of the work needed.

Contact: Jon Breckon 01604 735449

SITE NAME:	Barwell B (Arthur Street), Barwell		
DESIGNATION:	Conservation Area	NEW ENTRY?:	No
CONDITION:	Poor	TREND:	Deteriorating
VULNERABILITY:	Low	CONTACT:	Paul Grundy (LPA) 01455 255671

PRIORITY CATEGORIES

- Immediate risk of further rapid deterioration or loss of fabric; no
- solution agreed. Immediate risk of further rapid deterioration or loss of fabric; solution agreed but not yet implemented.
- Slow decay; no solution agreed.

LIST ENTRY NUMBER:

LIST ENTRY NUMBER:

- Under repair or in fair to good repair, but no user identified; or under threat of vacancy with no obvious new user (applicable only to buildings capable of beneficial
- Repair scheme in progress and (where applicable) end use or user identified; or functionally redundant buildings with new use agreed but not yet implemented.

Last year's priority category is shown in brackets (otherwise.

I PA ΝP New Entry is noted). RPG

ABBREVIATIONS Conservation Area Listed Building Local Planning Authority National Park Registered Park and Garden Scheduled Monument Unitary Authority World Heritage Site

LIST ENTRY NUMBER:

SITE NAME:	Hinckley Hollycroft, Hinckley		
DESIGNATION:	Conservation Area	NEW ENTRY?:	No
CONDITION:	Very bad	TREND:	No significant change
VULNERABILITY:	Low	CONTACT:	Paul Grundy (LPA) 01455 255671
SITE NAME:	Hinckley Town Centre		
SITE NAME: DESIGNATION:	Hinckley Town Centre Conservation Area, 23 LBs, SM	NEW ENTRY?:	No
	,	NEW ENTRY?: TREND:	No Deteriorating
DESIGNATION:	Conservation Area, 23 LBs, SM		

MELTON



© Historic England

SITE NAME: Church of All Saints, Church Lane, Asfordby Listed Place of Worship grade I, DESIGNATION: CA CONDITION: Poor PRIORITY CATEGORY: A (A) OWNER TYPE: Religious organisation

1360866

A large rural parish church with fabric dating from the C14 with C15 and C19 work. Restored by GG Scott in 1866-67 (chancel) and again in 1868-9 (main body of the church). The roof coverings require renewal and repair. Water ingress has been a long-term problem as evidenced by timber decay. Some repairs have been carried out but further work is required. The rainwater dispersal system is not functioning as efficiently as it should and there are leaking downpipes and gutters.

Contact: Jon Breckon 01604 735449



© Historic England

SITE NAME:	Church of St Peter, Main Street Kirby Bellars
DESIGNATION:	Listed Place of Worship grade I
CONDITION:	Very bad
PRIORITY CATEGORY:	C (C)
OWNER TYPE:	Religious organisation

LIST ENTRY NUMBER: 1261717 A large church, thought to have been a former priory church, of C13 origin with C14, C15 and C16 work. Restored late C18, in 1820, and again late C19. Walling is ironstone and the spire is limestone. By 2011, tower masonry was severely eroded and spire masonry had suffered movement. Spire repairs were undertaken in 2013 with assistance from the Heritage Lottery Fund. An application in 2016 for a Listed Places of Worship Scheme grant for roof and drainage repairs was unsuccessful. Tower repairs remain urgently necessary.

Contact: Amanda White 01572 737021



© Historic England

SITE NAME:	Church of St John the Baptist, Church Lane, Muston
DESIGNATION:	Listed Place of Worship grade II*
CONDITION:	Very bad
PRIORITY CATEGORY:	C (C)
OWNER TYPE:	Religious organisation
LIST ENTRY NUMBER:	1360899

Church, C13 nave and aisles, C14 tower and chancel. Restored 1875-6 by C Kirk. The roofs are covered in different materials (the south aisle is covered in felt). There are no flashings to the south porch roof. The redundant boiler room roof is part filled with rubble. Repointing is required to the ironstone tower and there is poor cementitious pointing to walls elsewhere. Rainwater goods are blocked with vegetation and there is a large shrub growing out of the south porch parapet. The nave and chancel roofs have been repaired this year.

Contact: Jon Breckon 01604 735449



© Historic England

SITE NAME:	Church of St Peter, Main Street, Redmile
DESIGNATION:	Listed Place of Worship grade II*, CA
CONDITION:	Fair
PRIORITY CATEGORY:	C (C)
OWNER TYPE:	Religious organisation
LIST ENTRY NUMBER:	1075013

Parish church, C13 fabric with C14 tower and chancel. C15 and C19 re-modelling. The south aisle roof was re-covered in felt during the 1980s; however by 2011 the covering had reached the end of its life. A Heritage Lottery Fund grant was awarded in December 2011 for urgent works and these were completed in summer 2013. Internally there are substantial full height vertical cracks in the masonry at the west end of the north nave and south clerestory wall. These are thought to be stable and the result of past local mining activity and it is for this reason St Peter's remains on the Register.

Contact: Amanda White 01572 737021

PRIORITY CATEGORIES

- Immediate risk of further rapid deterioration or loss of fabric; no
- solution agreed. Immediate risk of further rapid deterioration or loss of fabric: solution agreed but not yet implemented.
- C Slow decay; no solution agreed.
- Under repair or in fair to good repair, but no user identified; or under threat of vacancy with no obvious new user (applicable only to buildings capable of beneficial
- Repair scheme in progress and (where applicable) end use or user identified; or functionally redundant buildings with new use agreed but not yet implemented.

Last year's priority category is shown in brackets (otherwise,

New Entry is noted).

I PA ΝP RPG

ABBREVIATIONS Conservation Area Listed Building Local Planning Authority National Park Registered Park and Garden Scheduled Monument Unitary Authority World Heritage Site

LIST ENTRY NUMBER:

LIST ENTRY NUMBER:

NORTH WEST LEICESTERSHIRE



© Historic England

SITE NAME:	Snibston Colliery, Ashby Road
DESIGNATION:	Scheduled Monument
CONDITION:	Fair
OCCUPANCY:	N/A
PRIORITY CATEGORY:	E (E)
OWNER TYPE:	Local authority

1018472

Buildings, structures, machinery and buried remains of former Snibston Colliery and adjoining railway, built 1832-4 by the engineers George and Robert Stephenson. Leicestershire County Council has completed a major scheme of repairs under Scheduled Monument Consent. However, further repairs are necessary and the future management of the colliery is uncertain following the County Council's closure and demolition of the Discovery Museum.

Contact: Ben Robinson 01604 735460



© North West Leicestershire District Council

SITE NAME:	Former Midland Railway Station, Station Road, Ashby-de-la- Zouch
DESIGNATION:	Listed Building grade II*, CA
CONDITION:	Fair
OCCUPANCY:	Part occupied/part in use
PRIORITY CATEGORY:	F (E)
OWNER TYPE:	Private
LIST ENTRY NUMBER:	1361623

Former railway station, opened in 1849 and closed in 1964, it was subsequently converted to offices. Tracks ran both sides of the building. The building is in a Greek Classical style and may be by the little known architect Robert Chaplin who designed the nearby hotel and the now demolished spa baths in the same style. It was vacant for several years and suffered from heritage crime. The building is now partly converted to a home design showroom. There are plans for further conversion.

Contact: Ben Robinson 01604 735460



© Historic England

SITE NAME:	Church of St Michael and All Angels, Church Street, Appleby Magna
DESIGNATION:	Listed Place of Worship grade II*, CA
CONDITION:	Poor
PRIORITY CATEGORY:	D (C)
OWNER TYPE:	Religious organisation

1177814

A church of possibly C14 origin, occupying elevated position west of a former moated manor house. A Listed Places of Worship Scheme grant was awarded in 2015 to renew and extend below-ground drainage and to repair low level damp affected plaster and pew platforms. Repairs are due to commence in summer 2016 and should be complete by the end of the year.

Contact: Amanda White 01572 737021



© Historic England

SITE NAME:	Church of St John the Baptist, Market Place, Whitwick
DESIGNATION:	Listed Place of Worship grade II*
CONDITION:	Poor
PRIORITY CATEGORY:	C (C)
OWNER TYPE:	Religious organisation
LIST ENTRY NUMBER:	1178164

Parish church, late C13, with nave, aisles, chancel, south porch and tower. In 2008 the nave, north and south aisle roofs were repaired and associated rainwater goods were renewed with Historic England and Heritage Lottery Fund grant aid. Some further repair work to roofs and gutters has been completed this year. Fabric is generally in good order. However, there is a need for structural repairs to the south porch. Ground investigations are required to understand the cause of the problem.

Contact: Jon Breckon 01604 735449



© Historic England

SITE NAME:	Measham Baptist Church, Chapel Street, Measham
DESIGNATION:	Listed Place of Worship grade II, CA
CONDITION:	Poor
PRIORITY CATEGORY:	B (A)
OWNER TYPE:	Religious organisation
LIST ENTRY NUMBER:	1307227

Chapel of 1841. Built of red brick in Flemish bond, with stone pediment cornice and stone first floor sill band to front elevation. The chapel is well maintained and masonry is generally in fair order. However there is a clear history of movement. Internally there are several raking cracks to walls and numerous cracks across the ceiling. A small section of ceiling plaster and cornice has been lost. Historic England grant aided a condition assessment of the ceiling in 2014. A further Historic England grant will enable repairs to commence later this year.

Contact: Jon Breckon 01604 735449

PRIORITY CATEGORIES

- A Immediate risk of further rapid deterioration or loss of fabric; no solution agreed.
- solution agreed.

 B Immediate risk of further rapid deterioration or loss of fabric; solution agreed but not yet implemented.
- C Slow decay; no solution agreed.
- Slow decay; solution agreed but F not yet implemented.

 F. Under repair on in fair to good.
- E Under repair or in fair to good repair, but no user identified; or under threat of vacancy with no obvious new user (applicable only to buildings capable of beneficial use).
- Repair scheme in progress and (where applicable) end use or user identified; or functionally redundant buildings with new use agreed but not yet implemented.

Last year's priority category is shown in brackets (otherwise, New Entry is noted).

ABBREVIATIONS

CA Conservation Area
LB Listed Building
LPA Local Planning Authority
NP National Park
RPG Registered Park and Garden
SM Scheduled Monument
UA Unitary Authority
WHS World Heritage Site

LINCOLNSHIRE

BOSTON



© Historic England

SITE NAME:	All Saints Church, Main Road, Benington
DESIGNATION:	Listed Building grade I
CONDITION:	Poor
OCCUPANCY:	N/A
PRIORITY CATEGORY:	B (B)
OWNER TYPE:	Charity (heritage)

1062077

LIST ENTRY NUMBER:

LIST ENTRY NUMBER

Restored by James Fowler in 1873. Closed as a church in 2003. Urgent repairs undertaken to north aisle roof in 2012. Further repair work still needed. Stage 2 grant funding from the Heritage Lottery Fund and other sources has been secured to use the building as a centre for heritage activities and community uses, including repairs. The necessary consents have been obtained and the church has been leased to Benington Community Heritage Trust.

Early C13 ashlar faced church with late C14 tower.

Contact: David Walsh 01472 399976



© Historic England

SITE NAME:	Rochford Tower, Rochford Tower Lane, Fishtoft
DESIGNATION:	Scheduled Monument and Listed Building grade I, LB grade II
CONDITION:	Very bad
OCCUPANCY:	N/A
PRIORITY CATEGORY:	A (A)
OWNER TYPE:	Private

1016693 and 1062088

Brick tower, c1460 with C17 and C19 alterations. There are vertical cracks in the brickwork on the north and west elevations. The infill in the original west window is collapsing inwards. Brickwork on the parapet is unstable together with timber and floor remnants in the unroofed interior. Minimal repairs were carried out in 1988, including repointing the south east turret. Nothing has been done since. Currently discussing grant aid for a condition survey with the owner.

Contact: Ben Robinson 01604 735460



© Historic England

SITE NAME:	Parish Church of St Botolph, Church Close, Boston
DESIGNATION:	Listed Place of Worship grade I, CA
CONDITION:	Poor
PRIORITY CATEGORY:	C (New entry)
OWNER TYPE:	Religious organisation
LIST ENTRY NUMBER:	1388844

One of Lincolnshire's most impressive churches, the medieval church was built from 1309 - 1390. The tower, at 272 ft, is the highest in England, It was started in 1425 and the crowning octagon lantern completed 1510-20, Restorations took place in the 1840s, and 1928-33. The church suffers from a risk of flooding. Below ground drainage needs improving. The belfry roof at over 100 ft. needs re-covering, and the tower west elevation awaits repointing and some stone repair.

Contact: Penny Evans 01604 735415



SITE NAME:

Church of St Peter and St Paul, Church Lane, Algarkirk

DESIGNATION:

Listed Place of Worship grade I

CONDITION:

POOR

PRIORITY CATEGORY:

D (D)

OWNER TYPE:

Religious organisation

LIST ENTRY NUMBER:

1164857

Parish church dating from the C12. The roof slopes were in poor condition and required extensive re-roofing and this was completed in 2014 under a Heritage Lottery Fund Repair grant for Places of Worship. Improvement to the below-ground drainage system is required. The church is also experiencing structural movement, cracking to walling and damage to windows. The church has been a victim of heritage crime.

Contact: Penny Evans 01604 735415

M	
À.	

© Historic England

© Historic England

SITE NAME:	Church of All Saints, Old Main Road, Fosdyke
DESIGNATION:	Listed Place of Worship grade II
CONDITION:	Poor
PRIORITY CATEGORY:	C (C)
OWNER TYPE:	Religious organisation
LIST ENTRY NUMBER:	1360494

Church of 1871 in the Geometric style constructed from red brick with ashlar dressings and slate roof with covered spire. The building is in poor condition. Rainwater goods are defective and numerous downpipes and gutters leak. There is evidence of movement between the tower and aisle; defects in the valley gutter between the two have allowed water to penetrate inside. There is a large crack to the east window and signs of movement elsewhere.

Contact: Jon Breckon 01604 735449

PRIORITY CATEGORIES

- A Immediate risk of further rapid deterioration or loss of fabric; no solution agreed.
- solution agreed.

 B Immediate risk of further rapid deterioration or loss of fabric; solution agreed but not yet implemented.
- C Slow decay; no solution agreed.
- Slow decay; solution agreed but F not yet implemented.

 Lindon repair on in fair to good.
- E Under repair or in fair to good repair, but no user identified; or under threat of vacancy with no obvious new user (applicable only to buildings capable of beneficial use).
- Repair scheme in progress and (where applicable) end use or user identified; or functionally redundant buildings with new use agreed but not yet implemented.

Last year's priority category is shown in brackets (otherwise, New Entry is noted).

ABBREVIATIONS CA Conservation Area LB Listed Building LPA Local Planning Authority NP National Park RPG Registered Park and Garden SM Scheduled Monument UA Unitary Authority WHS World Heritage Site



SITE NAME:	Church of St James, Church End Road, Freiston
DESIGNATION:	Listed Place of Worship grade I
CONDITION:	Poor
PRIORITY CATEGORY:	A (A)
OWNER TYPE:	Religious organisation
LIST ENTRY NUMBER:	1308415

Large parish church of C12 and later date, with pre-Conquest origins, formerly the church of Freiston Priory. The church forms one element of the wider Priory and post-Dissolution complex. There is significant direct risk of damage to fabric and loss of associated archaeological remains which comprise an important part of the setting of the church. The church is tightly bounded by modern agricultural activities.

Contact: Ben Robinson 01604 735460

© Historic England

© Historic England



SITE NAME:	Church of St Mary, Station Road, Sutterton
DESIGNATION:	Listed Place of Worship grade I
CONDITION:	Very bad
PRIORITY CATEGORY:	C (C)
OWNER TYPE:	Religious organisation
LIST ENTRY NUMBER:	1360517

A large limestone Fenland church of C12, C13, C14, C15, containing extensive Romanesque survivals. The crossing tower, aisles and south transept were remodelled by Edward Browning 1861-3. The north transept has a large C15 traceried window for which the older roof beams were cut, causing a structural weakness. The north transept clerestories contain C13 paired lights. Its roof has been leaking for many years and the timbers are affected by rot; the gable wall is potentially unstable. The stonework needs extensive repointing; some C19 stone is poor quality and needs replacement.

Contact: Penny Evans 01604 735415

SITE NAME Multon Hall moated site, Frampton LIST ENTRY NUMBER: DESIGNATION: 1018584 Scheduled Monument CONDITION: TREND: Extensive significant problems Declining PRINCIPAL VULNERABILITY: NEW ENTRY?: Arable ploughing No OWNER TYPE: Private CONTACT: Ben Robinson 01604 735460 SITE NAME: Boston, Boston Town Centre DESIGNATION Conservation Area, 225 LBs NEW ENTRY?: Nο CONDITION: TREND: Very bad **Improving** VUI NERABII ITY-Chris Holliday (LPA) 01205 314337 Medium CONTACT: SITE NAME: Kirton

NEW ENTRY?:

TREND:

CONTACT:

EAST LINDSEY

DESIGNATION:

CONDITION:

VULNERABILITY:



THE RESIDENCE OF THE PARTY OF T	TEST/
TO TO THE REAL PROPERTY.	600
© Historic England	

SITE NAME:	Church Close (The Old Parsonage), High Street, Coningsby
DESIGNATION:	Listed Building grade I
CONDITION:	Poor
OCCUPANCY:	Part occupied/part in use
PRIORITY CATEGORY:	C (C)
OWNER TYPE:	Private

1215282

Former rectory, now house. C14 and C15 with later additions and alterations. Rare domestic example of a C14 cruck framed hall, with high status carvings. Only the C19 wing is occupied. Water ingress from roof, decaying timberwork, and cracks in brickwork. A condition survey and development appraisal was carried out in 2014, funded by Historic England. Proposals for residential development and refurbishment have not progressed.

Chris Holliday (LPA) 01205 314337

Contact: Ben Robinson 01604 735460

No

Deteriorating

PRIORITY CATEGORIES

- A Immediate risk of further rapid deterioration or loss of fabric; no
- solution agreed.

 B Immediate risk of further rapid deterioration or loss of fabric; solution agreed but not yet implemented.
- C Slow decay; no solution agreed.
- D Slow decay; solution agreed but F not yet implemented.

LIST ENTRY NUMBER:

Conservation Area, 10 LBs

Poor

High

- E Under repair or in fair to good repair, but no user identified; or under threat of vacancy with no obvious new user (applicable only to buildings capable of beneficial use).
- Repair scheme in progress and (where applicable) end use or user identified; or functionally redundant buildings with new use agreed but not yet implemented.

NOTE
Last year's priority category is shown in brackets (otherwise, New Entry is noted).

egory is Li erwise, Li N R

ABBREVIATIONS

CA Conservation Area
LB Listed Building
LPA Local Planning Authority
NP National Park
RPG Registered Park and Garden
SM Scheduled Monument
UA Unitary Authority
WHS World Heritage Site

LIST ENTRY NUMBER:

LIST ENTRY NUMBER:

LIST ENTRY NUMBER:



© East Lindsey District Council

SITE NAME:	Friskney Methodist Chapel, Chapel Lane, Friskney
DESIGNATION:	Listed Building grade II*
CONDITION:	Fair
OCCUPANCY:	Part occupied/part in use
PRIORITY CATEGORY:	F (E)
OWNER TYPE:	Private

1267369

Typical Fenland chapel of 1839, with later alterations. No longer used for worship.

Contact: Ben Robinson 01604 735460

F XX

© Historic England

SITE NAME:	Remains of Roman wall, Horncastle
DESIGNATION:	Scheduled Monument and Listed Buildings - 5 grade I, 2 LBs, CA
CONDITION:	Poor
OCCUPANCY:	N/A
PRIORITY CATEGORY:	C (C)
OWNER TYPE:	Other not for profit group

1005034 and 1063769;

1251668; 1262504; 1262720;

ownerships. One visible section has been incorporated into Horncastle Library. The condition of each section of the monument varies, but uncontrolled vegetation growth and weathering threatens the exposed sections. Historic England is in discussion with the owner of two significant sections of wall regarding management and repairs.

Roman curtain wall, late C3 to mid C4, which survives as both standing masonry and as buried remains in various

Contact: Ben Robinson 01604 735460

Contact: Jon Breckon 01604 735449

Contact: Ben Robinson 01604 735460



© East Lindsey District Council

SITE NAME:	St Margaret's Church, Church Lane, Keddington
DESIGNATION:	Listed Building grade II*
CONDITION:	Fair
OCCUPANCY:	Vacant/not in use
PRIORITY CATEGORY:	F (F)
OWNER TYPE:	Private

1262704

Former church, early C12 to C14. Restored 1862. External repairs required, fair condition overall. Local Planning Authority has granted consent for conversion to residential use. Re-roofed and some repairs undertaken. Still vacant.



© Historic England

SITE NAME:	The Sycamores, Westgate, Louth
DESIGNATION:	Listed Building grade II*, CA
CONDITION:	Poor
OCCUPANCY:	Part occupied/part in use
PRIORITY CATEGORY:	C (C)
OWNER TYPE:	Private

1063180

1359987

House, early C19, in Elizabethan style. Some repairs recently carried out, further repairs still necessary and overall condition is deteriorating. Temporary roof coverings have been replaced.



© East Lindsey District Council

SITE NAME:	Church of All Saints, Church Lane, Maltby Le Marsh
DESIGNATION:	Listed Building grade II*
CONDITION:	Fair
OCCUPANCY:	Vacant/not in use
PRIORITY CATEGORY:	D (D)

Former parish church, late C13 to early C14, tower rebuilt in 1700, chancel altered 1788. The building has been sold and Planning Permission has been granted for change of use to an artist's studio. Some repairs have been carried out.

OWNER TYPE: Private LIST ENTRY NUMBER: 1146990

Contact: Jon Breckon 01604 735449

PRIORITY CATEGORIES

- Immediate risk of further rapid deterioration or loss of fabric; no
- solution agreed. Immediate risk of further rapid deterioration or loss of fabric; solution agreed but not yet implemented.
- Slow decay; no solution agreed.
- Slow decay; solution agreed but F not yet implemented.
- Under repair or in fair to good repair, but no user identified; or under threat of vacancy with no obvious new user (applicable only to buildings capable of beneficial
- Repair scheme in progress and (where applicable) end use or user identified; or functionally redundant buildings with new use agreed but not yet implemented.

Last year's priority category is shown in brackets (otherwise, New Entry is noted).

ABBREVIATIONS Conservation Area Listed Building Local Planning Authority National Park I PA ΝP Registered Park and Garden Scheduled Monument RPG Unitary Authority World Heritage Site



© Historic England

SITE NAME:	Revesby Abbey and stable yard, Main Road, Revesby
DESIGNATION:	Listed Building grade I, RPG

grade II, CA

CONDITION: Very bad

OCCUPANCY: Vacant/not in use

Private

PRIORITY CATEGORY: A(A)

LIST ENTRY NUMBER: | 1288|57

LIST ENTRY NUMBER:

LIST ENTRY NUMBER:

Country house and stable block, 1845. Approached from the south by a 1km drive, set in a medieval deer park, landscaped in late C18. House, gardens and stable privately owned. Current owner has made progress with repairs to the stable block, but the main house is still at serious risk.

Contact: Ben Robinson 01604 735460



© Historic England

SITE NAME:	Wall to the South of Holy Trinity Church, Tattershall
DESIGNATION:	Scheduled Monument, 6 LBs, CA
CONDITION:	Poor
OCCUPANCY:	N/A
PRIORITY CATEGORY:	C (C)
OWNER TYPE:	Religious organisation

1018394

The upstanding remains of the wall to the south of the Church of the Holy Trinity are believed to be part of the former Tattershall College. Of C15 or C16 origin and brick built. Previous extensive ivy growth has been checked and controlled, but vegetative growth remains intrusive. Large sections of the wall are open-jointed, and wall heads are exposed in areas. There has been historic settlement. Burrowing animals are disturbing the ground close to footings. A condition assessment and related investigations have been funded by a Historic England grant.

Brick tower, C15. Former hunting lodge. An octagonal stair tower and buried remains survive. Structurally stable, but brickwork requires consolidation. Repair work on site in 2016 funded by a Historic England Repair grant.

This large stone parish church has a tall four-stage tower. Some of the tower pinnacles are unstable and have been taken down for safety. The nave roof is a C16 tie beam timber structure suffering timber decay due to roof leaks. The covering is no longer watertight as the material has

Contact: Penny Evans 01604 735415



© Historic England

SITE NAME:	The Tower on the Moor, Horncastle Road, Woodhall Spa
DESIGNATION:	Scheduled Monument and Listed Building grade II*
CONDITION:	Poor
OCCUPANCY:	N/A
PRIORITY CATEGORY:	F (D)
OWNER TYPE:	Private

Contact: Penny Evans 01604 735415



© Historic England

SITE NAME:	Church of St Peter and St Paul, High Street, Burgh Le Marsh
DESIGNATION:	Listed Place of Worship grade I, CA
CONDITION:	Very bad
PRIORITY CATEGORY:	C (C)

1017216 and 1359921

Religious organisation

1222765 Contact: Penny Evans 01604 735415

started to fail.



© Historic England

SITE NAME:	Church of St Helen, Biscathorpe, Gayton Le Wold
DESIGNATION:	Listed Place of Worship grade II*
CONDITION:	Poor
PRIORITY CATEGORY:	C (C)
OWNER TYPE:	Religious organisation
LIST ENTRY NUMBER:	1168152

and there is evidence of water ingress through the tower and nave roofs. Isolated iron cramp damage. The church is presently disused.

Small rural parish church of 1847 by WA Nicholson of Lincoln in a Gothic style. Lined stucco render with ashlar dressings and a slated roof. There is localised render failure and broken glass. Localised slate roof defects are evident,

Contact: Jon Breckon 01604 735449

PRIORITY CATEGORIES

- A Immediate risk of further rapid deterioration or loss of fabric; no
- solution agreed.

 B Immediate risk of further rapid deterioration or loss of fabric; solution agreed but not yet implemented.
- C Slow decay; no solution agreed.
- Slow decay; solution agreed but F not yet implemented.

 Full ladar repair on in fair to good.
- E Under repair or in fair to good repair, but no user identified; or under threat of vacancy with no obvious new user (applicable only to buildings capable of beneficial use).
- Repair scheme in progress and (where applicable) end use or user identified; or functionally redundant buildings with new use agreed but not yet implemented.

NOTE
Last year's priority category is shown in brackets (otherwise, New Entry is noted).

ABBREVIATIONS CA Conservation Area LB Listed Building LPA Local Planning Authority NP National Park RPG Registered Park and Garden SM Scheduled Monument

SM Scheduled Monumen
UA Unitary Authority
WHS World Heritage Site



© Historic England

© Historic England

© Historic England

SITE NAME:	Church of St Clement, Church Lane, Grainthorpe
DESIGNATION:	Listed Place of Worship grade I
CONDITION:	Very bad
PRIORITY CATEGORY:	A (New entry)
OWNER TYPE:	Religious organisation
LIST ENTRY NUMBER:	1308429

1308429

A spacious Marshland church, dating from the C12, with decorated and perpendicular phases. There is evidence of a restoration circa 1740 when the battlemented parapets and the ogee north door might have been constructed. The chancel was restored and shortened in 1876 by Fowler. The north aisle roof is of considerable age, with graffiti, including hands and boots and three splendid sailing ships, one dated 1740. Roof coverings and stonework are in poor repair. A Heritage Lottery Fund Repair grant for Places of Worship was offered in 2015.

Contact: Penny Evans 01604 735415



SITE NAME:	Church of St Edith, Tinkle Street, Grimoldby
DESIGNATION:	Listed Place of Worship grade I
CONDITION:	Very bad
PRIORITY CATEGORY:	D (D)
OWNER TYPE:	Religious organisation
LIST ENTRY NUMBER:	1359986

A substantial church of Spilsby greensand with much eroded stone. Its C16 roof structure still survives, but this ancient timberwork is suffering from extensive dampness due to defective roof coverings and very bad high level rainwater disposal arrangements. Structural movement to the tower and south aisle gives cause for concern. A Heritage Lottery Fund Repair grant for Places of Worship was offered for roof repairs in 2014.

Contact: Penny Evans 01604 735415



SITE NAME:	Church of St Andrew, Holegate, Halton Holegate
DESIGNATION:	Listed Place of Worship grade II*
CONDITION:	Very bad
PRIORITY CATEGORY:	A (B)
OWNER TYPE:	Religious organisation
LIST ENTRY NUMBER:	1359727

A large parish church. The nave rises with high clerestory windows above north and south aisles. Early work dates from C14 with an early C15 west tower. Fine internal ceiling to chancel and angels affixed to corbel brackets in nave. The tower has had recent repairs. With funding from the Heritage Lottery Fund Repair grant for Places of Worship scheme and other substantial donors, work on the nave roof was completed in 2015. Further phases are needed to repair the aisle and porch roofs. Stonework is also in bad condition.

Contact: Penny Evans 01604 735415



SITE NAME:	Church of St Benedict, Church Lane, Scrivelsby
DESIGNATION:	Listed Place of Worship grade II*
CONDITION:	Poor
PRIORITY CATEGORY:	A (New entry)
OWNER TYPE:	Religious organisation
LIST ENTRY NUMBER:	1252195

Picturesquely situated in an open field, the church dates from C13 and C15, with chancel and nave and an arcaded Early English north aisle. To the north west end is the tower and spire built from Ancaster limestone in the 1860s. The building exterior was remodelled in the 1860s and 1870s. Nave and north aisle roofs need re-slating. The church is damp. Below ground drainage needs repair.

Contact: Penny Evans 01604 735415

© Historic England



© Historic England

SITE NAME:	Church of St Oswald, Church Lane, Strubby with Woodthorpe
DESIGNATION:	Listed Place of Worship grade II*
CONDITION:	Poor
PRIORITY CATEGORY:	C (New entry)
OWNER TYPE:	Religious organisation
LIST ENTRY NUMBER:	1062988

This small parish church was largely rebuilt in 1857 by Maughan and Fowler, and the chancel by Ewan Christian in 1874. The construction is banded brickwork and greenstone, there is an open timber bellcote and facetted copper spirelet. The building suffers from seasonal ground movement. The north vestry is attached to the chancel but is inadequately founded and has suffered irreversible structural movement and needs to be rebuilt.

Contact: Penny Evans 01604 735415

PRIORITY CATEGORIES

- Immediate risk of further rapid deterioration or loss of fabric; no
- solution agreed. Immediate risk of further rapid deterioration or loss of fabric; solution agreed but not yet implemented.
- Slow decay; no solution agreed.
- Slow decay; solution agreed but F not yet implemented.
- Under repair or in fair to good repair, but no user identified; or under threat of vacancy with no obvious new user (applicable only to buildings capable of beneficial
- Repair scheme in progress and (where applicable) end use or user identified; or functionally redundant buildings with new use agreed but not yet implemented.

Last year's priority category is shown in brackets (otherwise. New Entry is noted).

ABBREVIATIONS Conservation Area Listed Building Local Planning Authority National Park I PA ΝP

Registered Park and Garden Scheduled Monument RPG Unitary Authority World Heritage Site

SITE NAME:



		Theddlethorpe St. Helen
1	DESIGNATION:	Listed Place of Worship grade II*
	CONDITION:	Poor
	PRIORITY CATEGORY:	A (A)
	OWNER TYPE:	Religious organisation
2000	LIST ENTRY NUMBER:	1147259

This parish church dates from the CI4; CI5 tower constructed of squared green sandstone with limestone bands, chancel and aisles were rebuilt by SS Teulon in 1866 using mixed stone rubble. Clerestory stonework is eroding and render lumps are falling onto south aisle roof. East nave wall is holed; stone fall has damaged the chancel roof slating. Gutters and downpipes are in very bad condition and are not discharging water away from the building. South nave rainwater is eroding south aisle buttress stonework.

Contact: Penny Evans 01604 735415

© Historic England



SITE NAME:	Church of St Margaret, Church Lane, Thimbleby
DESIGNATION:	Listed Place of Worship grade II, CA
CONDITION:	Very bad
PRIORITY CATEGORY:	A (A)
OWNER TYPE:	Religious organisation
LIST ENTRY NUMBER:	1147090

Church of St Helen, Main Road,

Helen

The church is a rebuilding by James Fowler of 1879, of Spilsby sandstone with Ancaster Limestone dressings. The spire and belfry turret stonework has been seriously eroded by migrating salts. The spire was considered unsafe and dismantled in 2014. The turret stonework is in very poor condition. Ground drainage is not functioning and the rainwater disposal system is inadequate.

Contact: Penny Evans 01604 735415 1147090

© Historic England



SITE NAME:	Church of St Andrew, Church Lane, Utterby
DESIGNATION:	Listed Place of Worship grade II*
CONDITION:	Poor
PRIORITY CATEGORY:	C (New entry)
OWNER TYPE:	Religious organisation
LIST ENTRY NUMBER:	1063086

A village church dating from the C14 and C15, The wall construction is an attractive mix of white chalk block and golden ironstone, its appearance highly textured as the stone has weathered down. The church interior is damp; rainwater disposal and below ground drainage is defective and removal of cement mortars from the tower stonework and some careful repointing is needed.

Contact: Penny Evans 01604 735415

© Historic England

SITE NAME: Neolithic long barrow 350m south west of Sycamore Farm, Binbrook DESIGNATION: Scheduled Monument LIST ENTRY NUMBER: 1018893 CONDITION: Extensive significant problems TREND: Declining PRINCIPAL VULNERABILITY: Arable ploughing NEW ENTRY?: NO OWNER TYPE: Private CONTACT: Ben Robinson 01604 SITE NAME: Slight univallate hillfort on Swinhope Hill 430m north west of Glen Innes House, Binbrook	
CONDITION: Extensive significant problems TREND: Declining PRINCIPAL VULNERABILITY: Arable ploughing NEW ENTRY?: No OWNER TYPE: Private CONTACT: Ben Robinson 01604 SITE NAME: Neolithic long barrow 350m south west of Sycamore Farm, Binbrook DESIGNATION: Scheduled Monument LIST ENTRY NUMBER: 1018893 CONDITION: Extensive significant problems TREND: Declining PRINCIPAL VULNERABILITY: Arable ploughing NEW ENTRY?: No OWNER TYPE: Private CONTACT: Ben Robinson 01604 SITE NAME: Slight univallate hillfort on Swinhope Hill 430m north west of Glen Innes House, Binbrook	
PRINCIPAL VULNERABILITY: Arable ploughing New Entry?: No OWNER TYPE: Private CONTACT: Ben Robinson 01604 SITE NAME: Neolithic long barrow 350m south west of Sycamore Farm, Binbrook DESIGNATION: Scheduled Monument LIST ENTRY NUMBER: 1018893 CONDITION: Extensive significant problems TREND: Declining PRINCIPAL VULNERABILITY: Arable ploughing NEW ENTRY?: No OWNER TYPE: Private CONTACT: Ben Robinson 01604 SITE NAME: Slight univallate hillfort on Swinhope Hill 430m north west of Glen Innes House, Binbrook	LIST ENTRY NUMBER: 1004955
OWNER TYPE: Private CONTACT: Ben Robinson 01604 SITE NAME: Neolithic long barrow 350m south west of Sycamore Farm, Binbrook DESIGNATION: Scheduled Monument LIST ENTRY NUMBER: 1018893 CONDITION: Extensive significant problems TREND: Declining PRINCIPAL VULNERABILITY: Arable ploughing NEW ENTRY?: No OWNER TYPE: Private CONTACT: Ben Robinson 01604 SITE NAME: Slight univallate hillfort on Swinhope Hill 430m north west of Glen Innes House, Binbrook	TREND: Declining
SITE NAME: Neolithic long barrow 350m south west of Sycamore Farm, Binbrook DESIGNATION: Scheduled Monument LIST ENTRY NUMBER: 1018893 CONDITION: Extensive significant problems TREND: Declining PRINCIPAL VULNERABILITY: Arable ploughing NEW ENTRY?: NO OWNER TYPE: Private CONTACT: Ben Robinson 01604 SITE NAME: Slight univallate hillfort on Swinhope Hill 430m north west of Glen Innes House, Binbrook	NEW ENTRY?: No
DESIGNATION: Scheduled Monument LIST ENTRY NUMBER: 1018893 CONDITION: Extensive significant problems TREND: Declining PRINCIPAL VULNERABILITY: Arable ploughing NEW ENTRY?: NO OWNER TYPE: Private CONTACT: Ben Robinson 01604 SITE NAME: Slight univallate hillfort on Swinhope Hill 430m north west of Glen Innes House, Binbrook	CONTACT: Ben Robinson 01604 735460
CONDITION: Extensive significant problems TREND: Declining PRINCIPAL VULNERABILITY: Arable ploughing NEW ENTRY?: No OWNER TYPE: Private CONTACT: Ben Robinson 01604 SITE NAME: Slight univaliate hillfort on Swinhope Hill 430m north west of Glen Innes House, Binbrook	h west of Sycamore Farm, Binbrook
PRINCIPAL VULNERABILITY: Arable ploughing NEW ENTRY?: No OWNER TYPE: CONTACT: Ben Robinson 01604 SITE NAME: Slight univallate hillfort on Swinhope Hill 430m north west of Glen Innes House, Binbrook	LIST ENTRY NUMBER: 1018893
OWNER TYPE: Private CONTACT: Ben Robinson 01604 SITE NAME: Slight univallate hillfort on Swinhope Hill 430m north west of Glen Innes House, Binbrook	TREND: Declining
SITE NAME: Slight univallate hillfort on Swinhope Hill 430m north west of Glen Innes House, Binbrook	NEW ENTRY?: No
Signit univariate minor to it swimbpe min 430m nor universe of Clerk mines mouse, binbrook	CONTACT: Ben Robinson 01604 735460
	ope Hill 430m north west of Glen Innes House, Binbrook
DESIGNATION: Scheduled Monument LIST ENTRY NUMBER: 1018839	LIST ENTRY NUMBER: 1018839
CONDITION: Extensive significant problems TREND: Declining	TREND: Declining
PRINCIPAL VULNERABILITY: Arable ploughing NEW ENTRY?: No	NEW ENTRY?: No
OWNER TYPE: Private CONTACT: Ben Robinson 01604	CONTACT: Ben Robinson 01604 735460

PRIORITY CATEGORIES

- Immediate risk of further rapid deterioration or loss of fabric; no
- solution agreed. Immediate risk of further rapid deterioration or loss of fabric; solution agreed but not yet implemented.
- Slow decay; no solution agreed.
- Slow decay; solution agreed but F not yet implemented.
- Under repair or in fair to good repair, but no user identified; or under threat of vacancy with no obvious new user (applicable only to buildings capable of beneficial
- Repair scheme in progress and (where applicable) end use or user identified; or functionally redundant buildings with new use agreed but not yet implemented.

Last year's priority category is shown in brackets (otherwise. New Entry is noted).

ABBREVIATIONS

Conservation Area Listed Building Local Planning Authority National Park I PA ΝP Registered Park and Garden Scheduled Monument RPG Unitary Authority World Heritage Site

SITE NAME:	Neolithic long barrow 280m south of Burgh Top	Farm, Burgh on Bain	
Designation:	Scheduled Monument	LIST ENTRY NUMBER:	1013904
CONDITION:	Generally unsatisfactory with major localised problems	TREND:	Declining
PRINCIPAL VULNERABILITY:	Arable clipping	NEW ENTRY?:	No
OWNER TYPE:	Private	CONTACT:	Ben Robinson 01604 735460
SITE NAME:	Neolithic long barrow, three Bronze Age bowl b Calcethorpe with Kelstern	arrows and enclosure	e 600m and 785m east of Poke Holes
DESIGNATION:	Scheduled Monument	LIST ENTRY NUMBER:	1018892
CONDITION:	Extensive significant problems	TREND:	Declining
PRINCIPAL VULNERABILITY:	Arable ploughing	NEW ENTRY?:	No
OWNER TYPE:	Private	CONTACT:	Ben Robinson 01604 735460
SITE NAME:	Neolithic long barrow 525m north east of Valley St. Andrew	House: one of a gro	up known as Deadmen's Graves, Clas
DESIGNATION:	Scheduled Monument	LIST ENTRY NUMBER:	1017464
CONDITION:	Extensive significant problems	TREND:	Declining
PRINCIPAL VULNERABILITY:	Arable ploughing	NEW ENTRY?:	No
OWNER TYPE:	Private	CONTACT:	Ben Robinson 01604 735460
SITE NAME:	Bowl barrow 600m WSW of New Buildings, Do	nington on Bain	
DESIGNATION:	Scheduled Monument	LIST ENTRY NUMBER:	1013893
CONDITION:	Extensive significant problems	TREND:	Declining
PRINCIPAL VULNERABILITY:	Arable ploughing	NEW ENTRY?:	No
OWNER TYPE:	Private	CONTACT:	Ben Robinson 01604 735460
SITE NAME:	Bowl barrow 420m ESE of South Walk Farm, Ga	yton Le Wold	
DESIGNATION:	Scheduled Monument	LIST ENTRY NUMBER:	1013925
CONDITION:	Generally unsatisfactory with major localised problems	TREND:	Declining
PRINCIPAL VULNERABILITY:	Arable clipping	NEW ENTRY?:	No
OWNER TYPE:	Private	CONTACT:	Ben Robinson 01604 735460
SITE NAME:	St Peter's Church, Low Toynton		
DESIGNATION:	Scheduled Monument, LB grade II*	LIST ENTRY NUMBER:	1004937
CONDITION:	Generally unsatisfactory with major localised problems	TREND:	Declining
PRINCIPAL VULNERABILITY:	Scrub/tree growth	NEW ENTRY?:	No
OWNER TYPE:	Private	CONTACT:	Ben Robinson 01604 735460
SITE NAME:	Bowl barrow 100m south west of Gally Hill Farr	n, Ludford	
DESIGNATION:	Scheduled Monument	LIST ENTRY NUMBER:	1013891
CONDITION:	Generally unsatisfactory with major localised problems	TREND:	Declining
PRINCIPAL VULNERABILITY:	Animal burrowing - moderate	NEW ENTRY?:	No
OWNER TYPE:	Private	CONTACT:	Ben Robinson 01604 735460

- Immediate risk of further rapid deterioration or loss of fabric; no
- B Immediate risk of further rapid deterioration or loss of fabric; solution agreed but not yet implemented.

 C Slow decay; no solution agreed.

- D Slow decay; solution agreed but not yet implemented.

 E Under repair or in fair to good repair, but no user identified; or under threat of vacancy with no obvious new user (applicable only to buildings capable of beneficial use) use).

Repair scheme in progress and (where applicable) end use or user identified; or functionally redundant buildings with new use agreed but not yet implemented.

NOTE Last year's priority category is shown in brackets (otherwise, New Entry is noted).

ABBREVIATIONS

HERITAGE AT RISK 2016 / EAS	T MIDLANDS / EAST LINDSEY		
SITE NAME:	Neolithic long barrow 680m west of Maid	lenwell House, Maidenwell	
DESIGNATION:	Scheduled Monument	LIST ENTRY NUMBER:	1018891
CONDITION:	Extensive significant problems	TREND:	Declining
PRINCIPAL VULNERABILITY:	Arable ploughing	NEW ENTRY?:	No
OWNER TYPE:	Private	CONTACT:	Ben Robinson 01604 735460
SITE NAME:	Neolithic long barrow 850m ENE of Ruck	land House, Maidenwell	
DESIGNATION:	Scheduled Monument	LIST ENTRY NUMBER:	1013913
CONDITION:	Extensive significant problems	TREND:	Declining
PRINCIPAL VULNERABILITY:	Arable ploughing	NEW ENTRY?:	No
OWNER TYPE:	Private	CONTACT:	Ben Robinson 01604 735460
ITE NAME:	Neolithic long barrow 870m ENE of Ruck	land House, Maidenwell	
DESIGNATION:	Scheduled Monument	LIST ENTRY NUMBER:	1015203
CONDITION:	Extensive significant problems	TREND:	Declining
PRINCIPAL VULNERABILITY:	Arable ploughing	NEW ENTRY?:	No
OWNER TYPE:	Private	CONTACT:	Ben Robinson 01604 735460
SITE NAME:	Neolithic long barrow 300m south east of	f Flint Hill House, Scamblesb	у
DESIGNATION:	Scheduled Monument	LIST ENTRY NUMBER:	1015196
CONDITION:	Extensive significant problems	TREND:	Declining
PRINCIPAL VULNERABILITY:	Arable ploughing	NEW ENTRY?:	No
OWNER TYPE:	Private	CONTACT:	Ben Robinson 01604 735460
SITE NAME:	Neolithic long barrow and two Bronze Ag	ge bowl barrows 250m nortl	h east of Cold Harbour Farm, Stenigo
DESIGNATION:	Scheduled Monument	LIST ENTRY NUMBER:	1016670
CONDITION:	Extensive significant problems	TREND:	Declining
PRINCIPAL VULNERABILITY:	Arable ploughing	NEW ENTRY?:	No
OWNER TYPE:	Private	CONTACT:	Ben Robinson 01604 735460
SITE NAME:	Small multivallate hillfort 340m south east	of North Road Farm, Tatte	rshall Thorpe
DESIGNATION:	Scheduled Monument	LIST ENTRY NUMBER:	1018353
CONDITION:	Extensive significant problems	TREND:	Declining
PRINCIPAL VULNERABILITY:	Arable ploughing	NEW ENTRY?:	No
OWNER TYPE:	Private	CONTACT:	Ben Robinson 01604 735460
SITE NAME:	Neolithic long barrow 300m east of Fordi	ngton House Farm, Ulceby v	with Fordington
DESIGNATION:	Scheduled Monument	LIST ENTRY NUMBER:	1013902
CONDITION:	Extensive significant problems	TREND:	Declining
PRINCIPAL VULNERABILITY:	Arable ploughing	NEW ENTRY?:	No
OWNER TYPE:	Private	CONTACT:	Ben Robinson 01604 735460
SITE NAME:	Neolithic long barrow 320m north west o	of Skendleby Psalter, Ulceby	with Fordington
DESIGNATION:	Scheduled Monument	LIST ENTRY NUMBER:	1013918
CONDITION:	Extensive significant problems	TREND:	Declining
PRINCIPAL VULNERABILITY:	Arable ploughing	NEW ENTRY?:	No
OWNER TYPE:	Private	CONTACT:	Ben Robinson 01604 735460

- Immediate risk of further rapid deterioration or loss of fabric; no
- B Immediate risk of further rapid deterioration or loss of fabric; solution agreed but not yet implemented.

 C Slow decay; no solution agreed.

- D Slow decay; solution agreed but not yet implemented.

 E Under repair or in fair to good repair, but no user identified; or under threat of vacancy with no obvious new user (applicable only to buildings capable of beneficial use) use).

Repair scheme in progress and (where applicable) end use or user identified; or functionally redundant buildings with new use agreed but not yet implemented.

NOTE Last year's priority category is shown in brackets (otherwise, New Entry is noted).

ABBREVIATIONS

SITE NAME:	Neolithic long barrow 750m north west of Fordington	of Lodge Farm: also known a	s Giants Hills III, Ulceby with
DESIGNATION:	Scheduled Monument	LIST ENTRY NUMBER:	1014935
CONDITION:	Extensive significant problems	TREND:	Declining
PRINCIPAL VULNERABILITY:	Arable ploughing	NEW ENTRY?:	No
OWNER TYPE:	Private	CONTACT:	Ben Robinson 01604 735460
SITE NAME:	Iron Age and Romano-British enclosure, s	south of village, Welton Le V	Vold
DESIGNATION:	Scheduled Monument	LIST ENTRY NUMBER:	1004936
CONDITION:	Extensive significant problems	TREND:	Declining
PRINCIPAL VULNERABILITY:	Arable ploughing	NEW ENTRY?:	No
OWNER TYPE:	Private	CONTACT:	Ben Robinson 01604 735460
ITE NAME:	Neolithic long barrow 575m WSW of Ma	nor Warren Farm, Welton I	Le Wold
DESIGNATION:	Scheduled Monument	LIST ENTRY NUMBER:	1013908
CONDITION:	Extensive significant problems	TREND:	Declining
PRINCIPAL VULNERABILITY:	Arable ploughing	NEW ENTRY?:	No
OWNER TYPE:	Private	CONTACT:	Ben Robinson 01604 735460
ITE NAME:	Two Neolithic long barrows 400m west of	of Field Farm, West Ashby	
DESIGNATION:	Scheduled Monument	LIST ENTRY NUMBER:	1013915
CONDITION:	Extensive significant problems	TREND:	Declining
PRINCIPAL VULNERABILITY:	Arable ploughing	NEW ENTRY?:	No
OWNER TYPE:	Private	CONTACT:	Ben Robinson 01604 735460
SITE NAME:	Small multivallate hillfort 460m east of Ol	d Abbey Farm, Woodhall Sp	a
DESIGNATION:	Scheduled Monument	LIST ENTRY NUMBER:	1017880
CONDITION:	Extensive significant problems	TREND:	Declining
PRINCIPAL VULNERABILITY:	Arable ploughing	NEW ENTRY?:	No
OWNER TYPE:	Private	CONTACT:	Ben Robinson 01604 735460
SITE NAME:	Alford, town centre, Alford		
DESIGNATION:	Conservation Area, 46 LBs	NEW ENTRY?:	No
CONDITION:	Very bad	TREND:	Deteriorating
/ULNERABILITY:	Medium	CONTACT:	Robert Walker (LPA) 01507 61314
ITE NAME:	Binbrook, village centre, Binbrook		
DESIGNATION:	Conservation Area, 9 LBs, SM	NEW ENTRY?:	No
CONDITION:	Poor	TREND:	Deteriorating
/ULNERABILITY:	High	CONTACT:	Robert Walker (LPA) 01507 61314
ITE NAME:	Old Bolingbroke, Bolingbroke		
DESIGNATION:	Conservation Area, 9 LBs, SM	NEW ENTRY?:	No
CONDITION:	Optimal	TREND:	Deteriorating
VULNERABILITY:	High	CONTACT:	Robert Walker (LPA) 01507 613142

- Immediate risk of further rapid deterioration or loss of fabric; no
- solution agreed. Immediate risk of further rapid deterioration or loss of fabric; solution agreed but not yet
- implemented.

 C Slow decay; no solution agreed.
- D Slow decay; solution agreed but not yet implemented.

 E Under repair or in fair to good repair, but no user identified; or under threat of vacancy with no obvious new user (applicable only to buildings capable of beneficial use) use).

Repair scheme in progress and (where applicable) end use or user identified; or functionally redundant buildings with new use agreed but not yet implemented.

NOTE Last year's priority category is shown in brackets (otherwise, New Entry is noted).

ABBREVIATIONS

SITE NAME:	South Willingham, village core, South Willin	gham	
DESIGNATION:	Conservation Area, 7 LBs	NEW ENTRY?:	Yes
CONDITION:	Poor	TREND:	Deteriorating
VULNERABILITY:	High	CONTACT:	Robert Walker (LPA) 01507 613142
SITE NAME:	Spilsby, town centre, Spilsby		
DESIGNATION:	Conservation Area, 32 LBs, SM	NEW ENTRY?:	No
CONDITION:	Very bad	TREND:	Deteriorating
VULNERABILITY:	High	CONTACT:	Robert Walker (LPA) 01507 613142
SITE NAME:	Wainfleet, All Saints and St Marys, Wainflee	et All Saints / Wainfleet	St. Mary / Croft
DESIGNATION:	Conservation Area, 24 LBs, 2 SMs	NEW ENTRY?:	No
CONDITION:	Very bad	TREND:	Deteriorating
VULNERABILITY:	High	CONTACT:	Robert Walker (LPA) 01507 613142
SITE NAME:	Wragby, village centre, Wragby		
DESIGNATION:	Conservation Area, 10 LBs	NEW ENTRY?:	Yes
CONDITION:	Fair	TREND:	Deteriorating
VULNERABILITY:	High	CONTACT:	Robert Walker (LPA) 01507 613142

LINCOLN



© Historic England

SITE NAME:	Greyfriars former monastic building, Broadgate
DESIGNATION:	Scheduled Monument, LB grade I, CA
CONDITION:	Poor
OCCUPANCY:	Vacant/not in use
PRIORITY CATEGORY:	C (A)

Local authority

1005029

LIST ENTRY NUMBER:

The building is believed to be one of the earliest Franciscan churches in Europe and the oldest friary building in England. It was remodelled for other functions, both before and after the Dissolution, including use as a school and latterly a museum. The main clay tile roof covering is in a poor condition. Repairs to the Welsh slate roof of the small C19 extension have been undertaken. The building is currently vacant. However, the City of Lincoln Council recently has committed to finding partners to help implement a repair project and find new uses.

Contact: Ben Robinson 01604 735460



© Historic England

SITE NAME:	Colonia wall and lower west gate, The Park, Lincoln
DESIGNATION:	Scheduled Monument and Listed Building grade I, CA
CONDITION:	Very bad
OCCUPANCY:	N/A
PRIORITY CATEGORY:	A (A)
OWNER TYPE:	Local authority

The remains of the lower west gate of the Roman colonia and adjoining walls. The remains were excavated in the 1970s and now serve as a thoroughfare. Weathering and vandalism have caused significant fabric loss. Vegetation is encroaching on the length of colonia wall north of the gate. Historic England has provided management advice to City of Lincoln Council and has discussed a repair and landscaping project, but no progress has been made yet.

LIST ENTRY NUMBER: 1004986 and 1388731

Contact: Ben Robinson 01604 735460



© Historic England

SITE NAME:	Church of St Swithin, Free School Lane, Lincoln
DESIGNATION:	Listed Place of Worship grade II*, CA
CONDITION:	Poor
PRIORITY CATEGORY:	C (C)
OWNER TYPE:	Religious organisation
LIST ENTRY NUMBER:	1388543

Built in the 1860s-70s by James Fowler of Louth and considered by Pevsner to be 'without doubt his most important church'. In the Early English style. Repairs to the chancel roof and parapet gutters and high level stonework were completed in 2013 and a medieval sculpture on the east gable was conserved. However, there is still extensive wall stonework decay and the condition of the chancel windows is still a major concern.

Contact: Penny Evans 01604 735415

PRIORITY CATEGORIES

- Immediate risk of further rapid deterioration or loss of fabric; no
- solution agreed. Immediate risk of further rapid deterioration or loss of fabric; solution agreed but not yet implemented.
- Slow decay; no solution agreed.
- Slow decay; solution agreed but F not yet implemented.
- Under repair or in fair to good repair, but no user identified; or under threat of vacancy with no obvious new user (applicable only to buildings capable of beneficial
- Repair scheme in progress and (where applicable) end use or user identified; or functionally redundant buildings with new use agreed but not yet implemented.

Last year's priority category is shown in brackets (otherwise, New Entry is noted).

ABBREVIATIONS

Conservation Area Listed Building Local Planning Authority National Park I PA ΝP Registered Park and Garden Scheduled Monument RPG Unitary Authority World Heritage Site



© Historic England

SITE NAME: Church of St Peter at Gowts, High Street, Lincoln

Listed Place of Worship grade I, DESIGNATION:

CONDITION: Poor PRIORITY CATEGORY: C (C)

OWNER TYPE: Religious organisation

LIST ENTRY NUMBER: 1388599 Ancient church with CII nave and tower. Some general erosion of stonework and pointing. The tower in particular has evidence of past structural movement possibly related to decay in the bell frame. Further investigation of cause and monitoring may be required.

Contact: Ben Robinson 01604 735460

	BA A A
1	
	MARRON I
	The alle
	THE REAL PROPERTY.
	A A JA JO A A A A
	222226

© Historic England

SITE NAME: Cathedral Church of the Blessed Virgin Mary, Minster Yard, Lincoln Listed Place of Worship grade I, DESIGNATION: CONDITION: Fair PRIORITY CATEGORY: F (F)

Religious organisation

LIST ENTRY NUMBER: 1388680

OWNER TYPE:

One of England's finest cathedrals and an iconic Lincolnshire landmark. Established in 1072, with works C12, C13, C14 and C15. Ongoing programmes of repair are addressing the progressive decay of historic fabric. The overall condition of high level masonry and some roofs remain of particular concern due to the large repairs deficit identified in the Cathedrals Fabric Survey. Historic England has funded repairs to the southwest and northwest turrets. Funding for further repair programmes has been secured from the First World War Centenary Cathedrals Repair Fund and other sources.

Contact: Ben Robinson 01604 735460

SITE NAME:	Lincoln Roman colonia wall at Cecil Street		
DESIGNATION:	Scheduled Monument, 7 LBs, CA	LIST ENTRY NUMBER:	1003569
CONDITION:	Extensive significant problems	TREND:	Declining
PRINCIPAL VULNERABILITY:	Deterioration - in need of management	NEW ENTRY?:	No
OWNER TYPE:	Local authority	CONTACT:	Ben Robinson 01604 735460
SITE NAME:	Carline, Lincoln		
DESIGNATION:	Conservation Area, LB grade II*	NEW ENTRY?:	No
CONDITION:	Poor	TREND:	Deteriorating
VULNERABILITY:	Medium	CONTACT:	Sarah Harrison (LPA) 01522 873760
SITE NAME:	Cathedral and City Centre, Lincoln		
DESIGNATION:	Conservation Area, 321 LBs, 21 SMs	NEW ENTRY?:	No
CONDITION:	Poor	TREND:	Deteriorating significantly
VULNERABILITY:	Medium	CONTACT:	Sarah Harrison (LPA) 01522 873760
SITE NAME:	Gowts Bridge, Lincoln		
DESIGNATION:	Conservation Area, LB grade II	NEW ENTRY?:	No
CONDITION:	Poor	TREND:	Deteriorating
VULNERABILITY:	Medium	CONTACT:	Sarah Harrison (LPA) 01522 873760
SITE NAME:	Lindum and Arboretum, Lincoln		
DESIGNATION:	Conservation Area, 20 LBs, RPG grade II	NEW ENTRY?:	No
CONDITION:	Poor	TREND:	Deteriorating
VULNERABILITY:	Medium	CONTACT:	Sarah Harrison (LPA) 01522 873760
SITE NAME:	Swanpool, Lincoln		
DESIGNATION:	Conservation Area	NEW ENTRY?:	No
CONDITION:	Poor	TREND:	Deteriorating
VULNERABILITY:	Medium	CONTACT:	Sarah Harrison (LPA) 01522 873760

PRIORITY CATEGORIES

- Immediate risk of further rapid deterioration or loss of fabric; no
- solution agreed. Immediate risk of further rapid deterioration or loss of fabric; solution agreed but not yet implemented.
- C Slow decay; no solution agreed.
- Slow decay; solution agreed but F not yet implemented.
- Under repair or in fair to good repair, but no user identified; or under threat of vacancy with no obvious new user (applicable only to buildings capable of beneficial
- Repair scheme in progress and (where applicable) end use or user identified; or functionally redundant buildings with new use agreed but not yet implemented.

Last year's priority category is shown in brackets (otherwise, New Entry is noted).

ABBREVIATIONS

Conservation Area Listed Building Local Planning Authority National Park I PA ΝP RPG Registered Park and Garden Scheduled Monument Unitary Authority World Heritage Site

OWNER TYPE:

SITE NAME:	West Parade and Brayford, Lincoln		
DESIGNATION:	Conservation Area, 9 LBs, SM	NEW ENTRY?:	No
CONDITION:	Poor	TREND:	Deteriorating significantly
VULNERABILITY:	Medium	CONTACT:	Sarah Harrison (LPA) 01522 873760

NORTH KESTEVEN



© Historic England

SITE NAME:	Somerton Castle and outbuildings, Castle Lane, Boothby Graffoe
DESIGNATION:	Scheduled Monument and Listed Buildings - 2 grade I, LB grade I
CONDITION:	Poor
OCCUPANCY:	Vacant/not in use
PRIORITY CATEGORY:	F (F)

LIST ENTRY NUMBER: 1005015 and 1360511; 1061975

Private

Early C14 castle with C17 farmhouse and later outbuildings. The extensive property had fallen into disrepair and the farm buildings were largely redundant. A new owner is undertaking a major repair and conversion project. This has been informed by thorough surveys and archaeological investigations, and advised by the Local Planning Authority and Historic England. The repair of the house and construction of a new extension is well underway. Repairs are due to be carried out on the detached medieval towers and farm outbuildings during late 2016.

Contact: Ben Robinson 01604 735460



© North Kesteven District Council

SITE NAME:	The Manor House, Sleaford, Helpringham
DESIGNATION:	Listed Building grade II*, CA
CONDITION:	Very bad
OCCUPANCY:	Vacant/not in use
PRIORITY CATEGORY:	B (A)
OWNER TYPE:	Private
LIST ENTRY NUMBER:	1061814

Largely C17 and earlier, with C18 and C19 alterations. Severe structural problems to oldest wing, dendro-dated to C15. An Urgent Works Notice, underwritten by Historic England, has been served and implemented previously. Further repairs are now required. Proposals for the repair and renovation have been received and approved by the Local Planning Authority. Work is due to start on site in summer 2016.

Contact: Rosemary Thompson 01604 735460



© Historic England Archive

SITE NAME:	Former maltings of Bass Industrial Estate, Mareham Lane, Sleaford	1
DESIGNATION:	Listed Building grade II*	ľ
CONDITION:	Poor	١
OCCUPANCY:	Part occupied/part in use	
PRIORITY CATEGORY:	D (D)	
OWNER TYPE:	Commercial company	
LICT EN ITDV NILIMADED	10/2154	

Maltings, 1892-1905. Only partly used and deteriorating. Although partly destroyed by fire this is a robust building. A feasibility study has been undertaken in collaboration with Phoenix Trust. Building sold. Planning Permission and Listed Building Consent given for mixed use conversion, but not implemented.

LIST ENTRY NUMBER: 1062154 Contact: Ben Robinson 01604 735460



© Historic England

SITE NAME:	Parish Church of St Denys, Main Street, Aswarby and Swarby
DESIGNATION:	Listed Place of Worship grade I, CA
CONDITION:	Very bad
PRIORITY CATEGORY:	A (New entry)
OWNER TYPE:	Religious organisation
LIST ENTRY NUMBER:	1360619

Church of C12 origins with later C14 and C15 work. Restored in 1850 by Edward Blore. The stability of the masonry spire is of concern and the top courses were taken down for safety reasons in 2015. There are numerous open joints which have allowed water to penetrate inside. Roof coverings to the nave and chancel are in need of repair and numerous rainwater goods are defective. There is established vegetation growth in some gutters and hoppers. The church has been offered a Heritage Lottery Fund Repair grant for Places of Worship to tackle the repair work.

Contact: Penny Evans 01604 735415

PRIORITY CATEGORIES

- A Immediate risk of further rapid deterioration or loss of fabric; no
- solution agreed.

 B Immediate risk of further rapid deterioration or loss of fabric; solution agreed but not yet implemented.
- C Slow decay; no solution agreed.
- D Slow decay; solution agreed but F not yet implemented.
- E Under repair or in fair to good repair, but no user identified; or under threat of vacancy with no obvious new user (applicable only to buildings capable of beneficial use).
- Repair scheme in progress and (where applicable) end use or user identified; or functionally redundant buildings with new use agreed but not yet implemented.

Last year's priority category is shown in brackets (otherwise, New Entry is noted).

ABBREVIATIONS

CA Conservation Area
LB Listed Building
LPA Local Planning Authority
NP National Park
RPG Registered Park and Garden
SM Scheduled Monument
UA Unitary Authority
WHS World Heritage Site



SITE NAME:	Church of All Saints, Main Street, Beckingham
DESIGNATION:	Listed Place of Worship grade I
CONDITION:	Poor
PRIORITY CATEGORY:	C (C)
OWNER TYPE:	Religious organisation
LIST ENTRY NUMBER:	1360525

Medieval church. The chancel, organ chamber/vestry, nave and north aisle have all been re-roofed with Historic England and Heritage Lottery Fund grant aid. Repairs to the south aisle and south porch roofs have been previously undertaken and repairs to the tower roof and associated timber work have recently been completed. Further repairs are needed including work to the pew platform and chancel.

Contact: Ben Robinson 01604 735460

© Historic England



Church of St Michael, Church Street, Billinghay

DESIGNATION:

CONDITION:

PRIORITY CATEGORY:

CONNER TYPE:

Church of St Michael, Church Street, Billinghay

Listed Place of Worship grade I, CA

CON Worship grade II

CON WORSHIP GRADE I A

CON WORSH

A village centre parish church dating from C12, C14, and C15. The tower and spire were rebuilt in 1787, the spire rebuilt again in 1912. The north aisle was rebuilt in 1856. The roofs to the chancel, south porch and organ chamber are in poor condition and need re-slating.

LIST ENTRY NUMBER: | 204770 Contact: Penny Evans 01604 735415

SETE NAME: Haverholme Priory, Ewerby and Evedon DESIGNATION: Scheduled Monument, 3 LBs LST ENTRY NUMBER: 1004984 CONDITION: Extensive significant problems TRAND: Declining PRINCIPAL VULNERABILITY: Arable ploughing NEW ENTRY: No OWNER TYPE: Settlement site 650yds (600m) east of Holme House, Heckington DESIGNATION: Scheduled Monument LST ENTRY NUMBER: 1004927 CONDITION: Extensive significant problems TRAND: Declining PRINCIPAL VULNERABILITY: Arable ploughing NEW ENTRY: No OWNER TYPE: Private CONTACT: Ben Robinson 01604 735460 SITE NAME: ROMAN WILLIAM SCHED SCH				
CONDITION: Extensive significant problems TREND: Declining PRINCIPAL VULNERABILITY: Arable ploughing New ENTRY? No OWNER TYPE: Private CONTACT: Ben Robinson 01604 735460 STEE NAME: Settlement site 650yds (600m) east of Holme House, Heckington DESIGNATION: Scheduled Monument LIST ENTRY NUMBER: 1004927 CONDITION: Extensive significant problems TREND: Declining PRINCIPAL VULNERABILITY: Arable ploughing NEW ENTRY? No OWNER TYPE: Private Roman villa west of Hill Holt Farm, Norton Disney DESIGNATION: Scheduled Monument LIST ENTRY NUMBER: 1005018 STEE NAME: Roman villa west of Hill Holt Farm, Norton Disney DESIGNATION: Scheduled Monument LIST ENTRY NUMBER: 1005018 CONDITION: Extensive significant problems TREND: Declining PRINCIPAL VULNERABILITY: Animal burrowing - Badger - moderate NEW ENTRY: No OWNER TYPE: Private Scheduled Monument LIST ENTRY NUMBER: 1018899 STEE NAME: Butt Mound bowl barrow, Butt Lees, Silk Willoughby DESIGNATION: Scheduled Monument LIST ENTRY NUMBER: 1018899 CONDITION: Generally unsatisfactory with major localised problems PRINCIPAL VULNERABILITY: Arable clipping NEW ENTRY: No DESIGNATION: Scheduled Monument LIST ENTRY NUMBER: No OWNER TYPE: Private CONTACT: Ben Robinson 01604 735460 STEE NAME: Folk Moot bowl barrow, Butt Lees, Silk Willoughby DESIGNATION: Scheduled Monument LIST ENTRY NUMBER: 1018900 STEE NAME: Folk Moot bowl barrow, Butt Lees, Silk Willoughby DESIGNATION: Scheduled Monument LIST ENTRY NUMBER: 1018900 STEE NAME: Folk Moot bowl barrow, Butt Lees, Silk Willoughby DESIGNATION: Scheduled Monument LIST ENTRY NUMBER: 1018900 STEENAME: Folk Moot bowl barrow, Butt Lees, Silk Willoughby DESIGNATION: Scheduled Monument LIST ENTRY NUMBER: 1018900 STEENAME: Folk Moot bowl barrow, Butt Lees, Silk Willoughby DESIGNATION: Scheduled Monument LIST ENTRY NUMBER: 1018900 STEENAME: Folk Moot bowl barrow, Butt Lees, Silk Willoughby DESIGNATION: Scheduled Monument LIST ENTRY NUMBER: 1018900	SITE NAME:	Haverholme Priory, Ewerby and Evedon		
PRINCIPAL VULNERABILITY: Arable ploughing NEW ENTRY: No OWNER TYPE: Private CONTACT: Ben Robinson 01604 735460 SITE NAME: Settlement site 650yds (600m) east of Holme House, Heckington DESIGNATION: Scheduled Monument UST ENTRY NUMBER: 1004927 CONDITION: Extensive significant problems TREND: Declining PRINCIPAL VULNERABILITY: Arable ploughing NEW ENTRY: No OWNER TYPE: Private CONTACT: Ben Robinson 01604 735460 SITE NAME: Roman villa west of Hill Holt Farm, Norton Disney DESIGNATION: Scheduled Monument UST ENTRY NUMBER: 1005018 CONDITION: Extensive significant problems TREND: Declining PRINCIPAL VULNERABILITY: Animal burrowing - Badger - moderate NEW ENTRY: NO OWNER TYPE: Private CONTACT: Ben Robinson 01604 735460 SITE NAME: Butt Mound bowl barrow, Butt Lees, Silk Willoughby DESIGNATION: Scheduled Monument UST ENTRY NUMBER: 1018899 CONDITION: Scheduled Monument UST ENTRY NUMBER: 1018899 PRINCIPAL VULNERABILITY: Arable clipping NEW ENTRY: No OWNER TYPE: Private CONTACT: Ben Robinson 01604 735460 SITE NAME: Private CONTACT: Ben Robinson 01604 735460 SITE NAME: Private CONTACT: Ben Robinson 01604 735460 SITE NAME: Folk Moot bowl barrow, Butt Lees, Silk Willoughby DESIGNATION: Scheduled Monument UST ENTRY NUMBER: 1018900 CONDITION: Scheduled Monument UST ENTRY NUMBER: 1018900 SITE NAME: Folk Moot bowl barrow, Butt Lees, Silk Willoughby DESIGNATION: Scheduled Monument UST ENTRY NUMBER: 1018900 CONDITION: Generally unsatisfactory with major localised problems FINALE: Folk Moot bowl barrow, Butt Lees, Silk Willoughby DESIGNATION: Scheduled Monument CONDITION: Generally unsatisfactory with major localised problems FINALE: Folk Moot bowl barrow, Butt Lees, Silk Willoughby DESIGNATION: Scheduled Monument CONDITION: RETURN NUMBER: 1018900 Declining REMEDITARY: NUMBER: 1018900 Declining REMEDITARY: NUMBER: 1018900 Declining REMEDITARY: NUMBER: 1018900 Declining REMEDITARY: NUMBER: 1018900 DESIGNATION: Scheduled Monument DESIGNATION: SCHEDULED NUMBER: 1018900 DESIGNATION: SCHEDULED NUMBER:	DESIGNATION:	Scheduled Monument, 3 LBs	LIST ENTRY NUMBER:	1004984
OWNER TYPE: Settlement site 650yds (600m) east of Holme House, Heckington DESIGNATION: Scheduled Monument LIST ENTRY NUMBER: 1004927 CONDITION: Extensive significant problems TREND: Declining PRINCIPAL VULNERABILITY: Arable ploughing NEW ENTRY: No OWNER TYPE: Private CONTACT: Ben Robinson 01604 735460 SITE NAME: Roman villa west of Hill Holt Farm, Norton Disney DESIGNATION: Scheduled Monument LIST ENTRY NUMBER: 1005018 CONDITION: Extensive significant problems TREND: Declining PRINCIPAL VULNERABILITY: Animal burrowing - Badger - moderate NEW ENTRY: No OWNER TYPE: Private CONTACT: Ben Robinson 01604 735460 SITE NAME: Butt Mound bowl barrow, Butt Lees, Silk Willoughby DESIGNATION: Scheduled Monument LIST ENTRY NUMBER: 1018899 DESIGNATION: Scheduled Monument LIST ENTRY NUMBER: 1018899 CONDITION: Generally unsatisfactory with major localised problems PRINCIPAL VULNERABILITY: Arable clipping NEW ENTRY: No OWNER TYPE: Private Lees, Silk Willoughby ESIGNATION: Scheduled Monument LIST ENTRY: NUMBER: 101890 SITE NAME: Folk Moot bowl barrow, Butt Lees, Silk Willoughby DESIGNATION: Scheduled Monument LIST ENTRY NUMBER: 1018900 CONDITION: PRINCIPAL VULNERABILITY: Arable clipping NEW ENTRY: No	CONDITION:	Extensive significant problems	TREND:	Declining
SITE NAME: Settlement site 650yds (600m) east of Holme House, Heckington DESIGNATION: Scheduled Monument UST ENTRY NUMBER: 1004927 CONDITION: Extensive significant problems TREND: Declining RRINCIPAL VULNERABILITY: Arable ploughing NEW ENTRYY: No OWNER TYPE: Roman villa west of Hill Holt Farm, Norton Disney DESIGNATION: Scheduled Monument UST ENTRY NUMBER: 1005018 CONDITION: Extensive significant problems TREND: Declining RRINCIPAL VULNERABILITY: Animal burrowing - Badger - moderate NEW ENTRY: No OWNER TYPE: Private Butt Mound bowl barrow, Butt Lees, Silk Willoughby DESIGNATION: Scheduled Monument UST ENTRY NUMBER: 1018899 CONDITION: Scheduled Monument UST ENTRY NUMBER: 1018899 CONDITION: Scheduled Monument UST ENTRY NUMBER: 1018899 CONDITION: PRINCIPAL VULNERABILITY: Arable clipping NEW ENTRY: No OWNER TYPE: Private CONTACT: Ben Robinson 01604 735460 TREND: Declining PRINCIPAL VULNERABILITY: No OWNER TYPE: Private CONTACT: Ben Robinson 01604 735460 TREND: Declining	PRINCIPAL VULNERABILITY:	Arable ploughing	NEW ENTRY?:	No
DESIGNATION: Scheduled Monument LIST ENTRY NUMBER: 1004927 CONDITION: Extensive significant problems TREND: Declining PRINCIPAL VULNERABILITY: Arable ploughing NEW ENTRY!: No OWNER TYPE: Private CONTACT: Ben Robinson 01604 735460 SITE NAME: Roman villa west of Hill Holt Farm, Norton Disney DESIGNATION: Scheduled Monument LIST ENTRY NUMBER: 1005018 CONDITION: Extensive significant problems TREND: Declining PRINCIPAL VULNERABILITY: Animal burrowing - Badger - moderate NEW ENTRY!: No OWNER TYPE: Private CONTACT: Ben Robinson 01604 735460 SITE NAME: Butt Mound bowl barrow, Butt Lees, Silk Willoughby DESIGNATION: Scheduled Monument LIST ENTRY NUMBER: 1018899 CONDITION: Scheduled Monument LIST ENTRY NUMBER: 1018899 CONDITION: Generally unsatisfactory with major localised problems PRINCIPAL VULNERABILITY: Arable clipping NEW ENTRY!: No OWNER TYPE: Private CONTACT: Ben Robinson 01604 735460 SITE NAME: Butt Mound bowl barrow, Butt Lees, Silk Willoughby DESIGNATION: Scheduled Monument LIST ENTRY NUMBER: 1018899 CONDITION: Private CONTACT: Ben Robinson 01604 735460 SITE NAME: Folk Moot bowl barrow, Butt Lees, Silk Willoughby DESIGNATION: Scheduled Monument LIST ENTRY NUMBER: 1018900 CONDITION: Scheduled Monument LIST ENTRY NUMBER: 1018900 CONDITION: Generally unsatisfactory with major localised problems DESIGNATION: Scheduled Monument LIST ENTRY NUMBER: 1018900 CONDITION: Arable clipping NEW ENTRY: No	OWNER TYPE:	Private	CONTACT:	Ben Robinson 01604 735460
CONDITION: Extensive significant problems TREND: Declining PRINCIPAL VULNERABILITY: Arable ploughing NEW ENTRYP: No OWNER TYPE: Private CONTACT: Ben Robinson 01604 735460 SITE NAME: Roman villa west of Hill Holt Farm, Norton Disney DESIGNATION: Scheduled Monument LIST ENTRY NUMBER: 1005018 CONDITION: Extensive significant problems TREND: Declining PRINCIPAL VULNERABILITY: Animal burrowing - Badger - moderate NEW ENTRYP: No OWNER TYPE: Private CONTACT: Ben Robinson 01604 735460 SITE NAME: Butt Mound bowl barrow, Butt Lees, Silk Willoughby DESIGNATION: Scheduled Monument LIST ENTRY NUMBER: 1018899 CONDITION: Generally unsatisfactory with major localised problems PRINCIPAL VULNERABILITY: No OWNER TYPE: Private CONTACT: Ben Robinson 01604 735460 SITE NAME: Private CONTACT: Ben Robinson 01604 735460 SITE NAME: Folk Moot bowl barrow, Butt Lees, Silk Willoughby DESIGNATION: Scheduled Monument LIST ENTRY NUMBER: 1018899 FRINCIPAL VULNERABILITY: No OWNER TYPE: Private CONTACT: Ben Robinson 01604 735460 SITE NAME: Folk Moot bowl barrow, Butt Lees, Silk Willoughby DESIGNATION: Scheduled Monument LIST ENTRY NUMBER: 1018900 CONDITION: Generally unsatisfactory with major localised problems FRINCIPAL VULNERABILITY: No	SITE NAME:	Settlement site 650yds (600m) east of Holme Ho	ouse, Heckington	
PRINCIPAL VULNERABILITY: Arable ploughing New Entry: No OWNER TYPE: Private CONTACT: Ben Robinson 01604 735460 SITE NAME: Roman villa west of Hill Holt Farm, Norton Disney DESIGNATION: Scheduled Monument UST ENTRY NUMBER: 1005018 CONDITION: Extensive significant problems TREND: Declining PRINCIPAL VULNERABILITY: Animal burrowing - Badger - moderate NEW ENTRY: No OWNER TYPE: Private CONTACT: Ben Robinson 01604 735460 SITE NAME: Butt Mound bowl barrow, Butt Lees, Silk Willoughby DESIGNATION: Scheduled Monument UST ENTRY NUMBER: 1018899 CONDITION: Generally unsatisfactory with major localised problems PRINCIPAL VULNERABILITY: Arable clipping NEW ENTRY: No OWNER TYPE: Private CONTACT: Ben Robinson 01604 735460 SITE NAME: Folk Moot bowl barrow, Butt Lees, Silk Willoughby DESIGNATION: CONTACT: Ben Robinson 01604 735460 TREND: Declining PRINCIPAL VULNERABILITY: No OWNER TYPE: Private CONTACT: Ben Robinson 01604 735460 SITE NAME: Folk Moot bowl barrow, Butt Lees, Silk Willoughby DESIGNATION: Scheduled Monument UST ENTRY NUMBER: 1018900 CONDITION: Generally unsatisfactory with major localised problems PRINCIPAL VULNERABILITY: Arable clipping NEW ENTRYY: No	DESIGNATION:	Scheduled Monument	LIST ENTRY NUMBER:	1004927
OWNER TYPE: Private CONTACT: Ben Robinson 01604 735460 SITE NAME: Roman villa west of Hill Holt Farm, Norton Disney DESIGNATION: Scheduled Monument UST ENTRY NUMBER: 1005018 CONDITION: Extensive significant problems TREND: Declining PRINCIPAL VULNERABILITY: Animal burrowing - Badger - moderate NEW ENTRY?: No OWNER TYPE: Private CONTACT: Ben Robinson 01604 735460 SITE NAME: Butt Mound bowl barrow, Butt Lees, Silk Willoughby DESIGNATION: Scheduled Monument UST ENTRY NUMBER: 1018899 CONDITION: Generally unsatisfactory with major localised problems PRINCIPAL VULNERABILITY: Arable clipping NEW ENTRY?: No OWNER TYPE: Private CONTACT: Ben Robinson 01604 735460 SITE NAME: Folk Moot bowl barrow, Butt Lees, Silk Willoughby DESIGNATION: Scheduled Monument UST ENTRY NUMBER: 1018900 CONDITION: Scheduled Monument UST ENTRY NUMBER: 1018900 CONDITION: Generally unsatisfactory with major localised problems FINAME: Folk Moot bowl barrow, Butt Lees, Silk Willoughby DESIGNATION: Scheduled Monument UST ENTRY NUMBER: 1018900 CONDITION: Generally unsatisfactory with major localised problems REND: Declining PRINCIPAL VULNERABILITY: Arable clipping NEW ENTRY?: No	CONDITION:	Extensive significant problems	TREND:	Declining
SITE NAME: Roman villa west of Hill Holt Farm, Norton Disney DESIGNATION: Scheduled Monument LIST ENTRY NUMBER: 1005018 CONDITION: Extensive significant problems TREND: Declining PRINCIPAL VULNERABILITY: Animal burrowing - Badger - moderate NEW ENTRY!: No OWNER TYPE: Private CONTACT: Ben Robinson 01604 735460 SITE NAME: Butt Mound bowl barrow, Butt Lees, Silk Willoughby DESIGNATION: Scheduled Monument LIST ENTRY NUMBER: 1018899 CONDITION: Generally unsatisfactory with major localised problems PRINCIPAL VULNERABILITY: Arable clipping NEW ENTRY!: No OWNER TYPE: Private CONTACT: Ben Robinson 01604 735460 SITE NAME: Folk Moot bowl barrow, Butt Lees, Silk Willoughby DESIGNATION: Scheduled Monument LIST ENTRY NUMBER: 1018900 CONDITION: Generally unsatisfactory with major localised problems Folk Moot bowl barrow, Butt Lees, Silk Willoughby DESIGNATION: Scheduled Monument LIST ENTRY NUMBER: 1018900 CONDITION: Generally unsatisfactory with major localised problems FRINCIPAL VULNERABILITY: Arable clipping NEW ENTRY!: No	PRINCIPAL VULNERABILITY:	Arable ploughing	NEW ENTRY?:	No
DESIGNATION: Scheduled Monument LIST ENTRY NUMBER: 1005018 CONDITION: Extensive significant problems TREND: Declining PRINCIPAL VULNERABILITY: Animal burrowing - Badger - moderate NEW ENTRY!: No OWNER TYPE: Private CONTACT: Ben Robinson 01604 735460 SITE NAME: Butt Mound bowl barrow, Butt Lees, Silk Willoughby DESIGNATION: Scheduled Monument LIST ENTRY NUMBER: 1018899 CONDITION: Generally unsatisfactory with major localised problems PRINCIPAL VULNERABILITY: Arable clipping NEW ENTRY!: No OWNER TYPE: Private CONTACT: Ben Robinson 01604 735460 SITE NAME: Folk Moot bowl barrow, Butt Lees, Silk Willoughby DESIGNATION: Scheduled Monument LIST ENTRY NUMBER: 1018900 CONDITION: Generally unsatisfactory with major localised problems PRINCIPAL VULNERABILITY: Arable clipping NEW ENTRY! NUMBER: 1018900 CONDITION: Generally unsatisfactory with major localised problems PRINCIPAL VULNERABILITY: Arable clipping NEW ENTRY! NO	OWNER TYPE:	Private	CONTACT:	Ben Robinson 01604 735460
CONDITION: Extensive significant problems TREND: Declining PRINCIPAL VULNERABILITY: Animal burrowing - Badger - moderate NEW ENTRY?: No OWNER TYPE: Private CONTACT: Ben Robinson 01604 735460 SITE NAME: Butt Mound bowl barrow, Butt Lees, Silk Willoughby DESIGNATION: Scheduled Monument LUST ENTRY NUMBER: 1018899 CONDITION: Generally unsatisfactory with major localised problems PRINCIPAL VULNERABILITY: Arable clipping NEW ENTRY?: No OWNER TYPE: Private CONTACT: Ben Robinson 01604 735460 SITE NAME: Folk Moot bowl barrow, Butt Lees, Silk Willoughby DESIGNATION: Scheduled Monument LUST ENTRY NUMBER: 1018900 CONDITION: Generally unsatisfactory with major localised problems PRINCIPAL VULNERABILITY: Arable clipping NEW ENTRY?: No CONDITION: Scheduled Monument LUST ENTRY NUMBER: 1018900 CONDITION: Generally unsatisfactory with major localised problems PRINCIPAL VULNERABILITY: Arable clipping NEW ENTRY?: No	SITE NAME:	Roman villa west of Hill Holt Farm, Norton Disr	ney	
PRINCIPAL VULNERABILITY: Animal burrowing - Badger - moderate NEW ENTRY?: No OWNER TYPE: Private Private Butt Mound bowl barrow, Butt Lees, Silk Willoughby DESIGNATION: Scheduled Monument Generally unsatisfactory with major localised problems PRINCIPAL VULNERABILITY: Arable clipping NEW ENTRY?: No OWNER TYPE: Private Folk Moot bowl barrow, Butt Lees, Silk Willoughby DESIGNATION: Scheduled Monument LIST ENTRY NUMBER: 1018899 Declining NEW ENTRY?: No OWNER TYPE: Private CONTACT: Ben Robinson 01604 735460 SITE NAME: Folk Moot bowl barrow, Butt Lees, Silk Willoughby DESIGNATION: Scheduled Monument CONDITION: Generally unsatisfactory with major localised problems PRINCIPAL VULNERABILITY: Arable clipping NEW ENTRY?: No	DESIGNATION:	Scheduled Monument	LIST ENTRY NUMBER:	1005018
OWNER TYPE: Private Butt Mound bowl barrow, Butt Lees, Silk Willoughby DESIGNATION: Scheduled Monument LIST ENTRY NUMBER: 1018899 CONDITION: Generally unsatisfactory with major localised problems PRINCIPAL VULNERABILITY: Arable clipping NEW ENTRY?: No OWNER TYPE: Private CONTACT: Ben Robinson 01604 735460 SITE NAME: Folk Moot bowl barrow, Butt Lees, Silk Willoughby DESIGNATION: Scheduled Monument LIST ENTRY NUMBER: 1018900 CONDITION: Generally unsatisfactory with major localised problems PRINCIPAL VULNERABILITY: Arable clipping NEW ENTRY?: No	CONDITION:	Extensive significant problems	TREND:	Declining
SITE NAME: Butt Mound bowl barrow, Butt Lees, Silk Willoughby DESIGNATION: Scheduled Monument LIST ENTRY NUMBER: 1018899 CONDITION: Generally unsatisfactory with major localised problems NEW ENTRY?: Arable clipping NEW ENTRY?: NO OWNER TYPE: Folk Moot bowl barrow, Butt Lees, Silk Willoughby DESIGNATION: Scheduled Monument LIST ENTRY NUMBER: 1018900 CONDITION: Generally unsatisfactory with major localised problems PRINCIPAL VULNERABILITY: Arable clipping NEW ENTRY: NO	PRINCIPAL VULNERABILITY:	Animal burrowing - Badger - moderate	NEW ENTRY?:	No
DESIGNATION: Scheduled Monument LIST ENTRY NUMBER: 1018899 CONDITION: Generally unsatisfactory with major localised problems PRINCIPAL VULNERABILITY: Arable clipping OWNER TYPE: Private Folk Moot bowl barrow, Butt Lees, Silk Willoughby DESIGNATION: Scheduled Monument CONDITION: Generally unsatisfactory with major localised problems PRINCIPAL VULNERABILITY: Arable clipping NEW ENTRY: 1018899 TREND: Declining Declining NEW ENTRY: NUMBER: 1018900 TREND: Declining NEW ENTRY: No	OWNER TYPE:	Private	CONTACT:	Ben Robinson 01604 735460
Generally unsatisfactory with major localised problems PRINCIPAL VULNERABILITY: Arable clipping NEW ENTRY: No OWNER TYPE: Private CONTACT: Ben Robinson 01604 735460 SITE NAME: Folk Moot bowl barrow, Butt Lees, Silk Willoughby DESIGNATION: Scheduled Monument LIST ENTRY NUMBER: 1018900 CONDITION: Generally unsatisfactory with major localised problems PRINCIPAL VULNERABILITY: Arable clipping NEW ENTRY: No	SITE NAME:	Butt Mound bowl barrow, Butt Lees, Silk Willou	ghby	
PRINCIPAL VULNERABILITY: Arable clipping NEW ENTRY?: No OWNER TYPE: Private CONTACT: Ben Robinson 01604 735460 SITE NAME: Folk Moot bowl barrow, Butt Lees, Silk Willoughby DESIGNATION: Scheduled Monument LIST ENTRY NUMBER: 1018900 CONDITION: Generally unsatisfactory with major localised problems PRINCIPAL VULNERABILITY: Arable clipping NEW ENTRY?: No	DESIGNATION:	Scheduled Monument	LIST ENTRY NUMBER:	1018899
OWNER TYPE: Private CONTACT: Ben Robinson 01604 735460 SITE NAME: Folk Moot bowl barrow, Butt Lees, Silk Willoughby DESIGNATION: Scheduled Monument LIST ENTRY NUMBER: 1018900 CONDITION: Generally unsatisfactory with major localised problems PRINCIPAL VULNERABILITY: Arable clipping NEW ENTRY?: No	CONDITION:		TREND:	Declining
Folk Moot bowl barrow, Butt Lees, Silk Willoughby DESIGNATION: Scheduled Monument LIST ENTRY NUMBER: 1018900 CONDITION: Generally unsatisfactory with major localised problems PRINCIPAL VULNERABILITY: Arable clipping NEW ENTRY?: No	PRINCIPAL VULNERABILITY:	Arable clipping	NEW ENTRY?:	No
DESIGNATION: Scheduled Monument LIST ENTRY NUMBER: 1018900 CONDITION: Generally unsatisfactory with major localised problems TREND: Declining PRINCIPAL VULNERABILITY: Arable clipping NEW ENTRY?: No	OWNER TYPE:	Private	CONTACT:	Ben Robinson 01604 735460
CONDITION: Generally unsatisfactory with major localised problems PRINCIPAL VULNERABILITY: Arable clipping New Entry: No	SITE NAME:	Folk Moot bowl barrow, Butt Lees, Silk Willougl	hby	
problems PRINCIPAL VULNERABILITY: Arable clipping New entry: No	DESIGNATION:	Scheduled Monument	LIST ENTRY NUMBER:	1018900
· · ·	CONDITION:		TREND:	Declining
OWNER TYPE: Private CONTACT: Ben Robinson 01604 735460	PRINCIPAL VULNERABILITY:	Arable clipping	NEW ENTRY?:	No
	OWNER TYPE:	Private	CONTACT:	Ben Robinson 01604 735460

PRIORITY CATEGORIES

- A Immediate risk of further rapid deterioration or loss of fabric; no solution agreed.
- solution agreed.

 B Immediate risk of further rapid deterioration or loss of fabric; solution agreed but not yet implemented.
- C Slow decay; no solution agreed.
- D Slow decay; solution agreed but F not yet implemented.
- Under repair or in fair to good repair, but no user identified; or under threat of vacancy with no obvious new user (applicable only to buildings capable of beneficial use).
- Repair scheme in progress and (where applicable) end use or user identified; or functionally redundant buildings with new use agreed but not yet implemented.

NOTE

Last year's priority category is shown in brackets (otherwise, New Entry is noted).

ABBREVIATIONS

CA Conservation Area
LB Listed Building
LPA Local Planning Authority
NP National Park
RPG Registered Park and Garden
SM Scheduled Monument
UA Unitary Authority
WHS World Heritage Site

SITE NAME:	Silkby Chapel remains, Butt Lees, Silk Willoughby	, ,	
DESIGNATION:	Scheduled Monument	LIST ENTRY NUMBER:	1018901
CONDITION:	Generally unsatisfactory with major localised problems	TREND:	Declining
PRINCIPAL VULNERABILITY:	Arable ploughing	NEW ENTRY?:	No
OWNER TYPE:	Private	CONTACT:	Ben Robinson 01604 735460
SITE NAME:	Rauceby Hospital, Sleaford		
DESIGNATION:	Conservation Area, part in RPG grade II	NEW ENTRY?:	No
CONDITION:	Very bad	TREND:	Deteriorating significantly
VULNERABILITY:	Medium	CONTACT:	Marianna Porter (LPA) 01529 414155
CITE NAME			
SITE NAME:	Sleaford No. 1, Sleaford No. 2 and Sleaford External	nsion, Sleaford	
DESIGNATION:	Conservation Area, 141 LBs, SM	NEW ENTRY?:	No
CONDITION:	Very bad	TREND:	Deteriorating
VULNERABILITY:	Low	CONTACT:	Marianna Porter (LPA) 01529 414155

SOUTH HOLLAND



© Historic England

SITE NAME:	Crowland Manor, 5, East Street Crowland
DESIGNATION:	Listed Building grade II*, CA
CONDITION:	Very bad
OCCUPANCY:	Occupied/in use
PRIORITY CATEGORY:	A (A)
OWNER TYPE:	Private
LIST ENTRY NILIMBER:	1359273

Former manor, 1690, with mid-C18 additions possibly by William Sands the younger of Spalding. Limestone ashlar north front and red brick south front with ashlar dressings. Some work undertaken internally but this together with external repair work was incomplete at the time of the sale of the property. Missing stone slates from areas of the roof has led to water ingress. Brickwork bulging, but the extent of current structural movement is uncertain. The new owner has cleared the grounds, carried out repairs to drainage and plans are being developed for structural repairs.

Contact: Ben Robinson 01604 735460



© Historic England

SITE NAME:	Sneaths Mill, Lutton Gowts, Lutton
DESIGNATION:	Listed Building grade I
CONDITION:	Fair
OCCUPANCY:	Vacant/not in use
PRIORITY CATEGORY:	E (E)
OWNER TYPE:	Charity (heritage)
LIST ENTRY NUMBER:	1064530

Octagonal brick tower windmill, 1779. Unique in Lincolnshire and the oldest surviving tower mill in the county. Ceased to work in the 1930s and emergency repairs carried out in 1992. Urgent repairs to make the building weathertight and secure were completed in 2011 with Historic England grant aid and support from other sources. Sneaths Mill Trust is seeking funding for further work and is considering options for a viable use for the site.

Contact: Jon Breckon 01604 735449



© Historic England

SITE NAME:	Old office block of Land Settlement Association, Mallard Road, Low Fulney, Spalding
DESIGNATION:	Listed Building grade II*
CONDITION:	Very bad
OCCUPANCY:	Vacant/not in use
PRIORITY CATEGORY:	A (A)
OWNER TYPE:	Private

1359567

House, C17 refronted in the C18 and incorporating medieval monastic ruins. Stands within an area of intensive market gardens with no curtilage. Suffering serious structural damage. There is uncontrolled woody plant growth to one elevation. Urgent works were carried out in 2004, underwritten by Historic England grant aid. In 2008 permission was granted to build glasshouses near to the building, further restricting the curtilage.

Contact: Ben Robinson 01604 735460

PRIORITY CATEGORIES

- Immediate risk of further rapid deterioration or loss of fabric; no
- solution agreed. Immediate risk of further rapid deterioration or loss of fabric; solution agreed but not yet implemented.
- C Slow decay; no solution agreed.

LIST ENTRY NUMBER:

- Under repair or in fair to good repair, but no user identified; or under threat of vacancy with no obvious new user (applicable only to buildings capable of beneficial
- Repair scheme in progress and (where applicable) end use or user identified; or functionally redundant buildings with new use agreed but not yet implemented.

Last year's priority category is shown in brackets (otherwise, New Entry is noted).

ABBREVIATIONS

Conservation Area Listed Building Local Planning Authority National Park I PA ΝP RPG Registered Park and Garden Scheduled Monument Unitary Authority World Heritage Site

LIST ENTRY NUMBER:

LIST ENTRY NUMBER:

LIST ENTRY NUMBER:



© Historic England

© Historic England

© Historic England

SITE NAME:	Moulton Windmill, High Street, Moulton
DESIGNATION:	Listed Building grade I, CA
CONDITION:	Very bad
OCCUPANCY:	Occupied/in use
PRIORITY CATEGORY:	B (New entry)
OWNER TYPE:	Charity (heritage)

1308557

Tower mill and adjoining granary, built around 1822 by Robert King. Following a programme of restoration by a local charitable trust which commenced in 2003, it became the tallest working windmill in England. Unfortunately, extensive timber decay has been discovered in the fan tail and staging. Temporary supports are in place to prevent collapse and the fan has been removed. Historic England has offered a grant for urgent repairs. It is hoped that work will commence on site this summer.

Contact: Jon Breckon 01604 735449



SITE NAME:

Church of Holy Trinity, Hillgate, Gedney Hill

DESIGNATION:

Listed Place of Worship grade II*

CONDITION:

Poor

PRIORITY CATEGORY:

C (C)

OWNER TYPE:

Religious organisation

1146771

Parish church dating from the late C14 and mid C15, restored by James Fowler of Louth in the 1870s. The church is unusual for Lincolnshire for its internal timber frame and fine timber nave arcades. There are deeply eroded sections of pointing to the tower, decay to structural timbers to the tower roof and water ingress via the tower roof covering. Re-covering of part of the south aisle roof is also needed.

Contact: Jon Breckon 01604 735449



SITE NAME:

Chapel of St James, Roman Road, Moulton

DESIGNATION:

Listed Place of Worship grade II*

CONDITION:

Very bad

PRIORITY CATEGORY:

B (B)

OWNER TYPE:

Religious organisation

LIST ENTRY NUMBER:

1359293

This tiny and unusual church designed by William Sands of Spalding in 1722 was originally an octagonal single cell building. Red brick with a moulded cornice and giant order brick pilasters of very high quality, with limestone ashlar capitals and bases, an octagonal slate covered roof and an open bell turret or cupola. The condition of the roofs is poor, causing damage to the interior plasterwork. External brickwork also needs careful conservation. Repairs funded by a Heritage Lottery Fund Repair grant for Places of Worship are due to start in 2016.

Contact: Penny Evans 01604 735415



© Historic England

SITE NAME:	Broad Street Methodist Church and attached Sunday School, Broad Street, Spalding
DESIGNATION:	Listed Place of Worship grade II, CA
CONDITION:	Poor
PRIORITY CATEGORY:	C (F)
OWNER TYPE:	Religious organisation

Methodist church, built by F Boreham in 1887. The attached Sunday School serves as a church hall and provides services to the wider community. Red brick construction with ashlar dressings and decorative banding. The extensive slate roofs suffer widespread nail fatigue. Reroofing of the church was completed in 2014 following a Heritage Lottery Fund Repair grant for Places of Worship. Plans for re-roofing the Sunday School are well advanced.

Contact: Penny Evans 01604 735415



© Historic England

SITE NAME:	Church of St Paul, Holbeach Road, Spalding
DESIGNATION:	Listed Place of Worship grade I
CONDITION:	Poor
PRIORITY CATEGORY:	F (F)
OWNER TYPE:	Religious organisation
LIST ENTRY NUMBER:	1306702

1067614

A large Victorian church on the edge of Spalding, c1878, designed by George Gilbert Scott in the Early English Gothic style. Roof repairs and high level stonework replacement works funded by a Heritage Lottery Fund Repair grant for Places of Worship are nearing completion in 2016.

Contact: Penny Evans 01604 735415

PRIORITY CATEGORIES

- A Immediate risk of further rapid deterioration or loss of fabric; no solution agreed.
- solution agreed.

 B Immediate risk of further rapid deterioration or loss of fabric; solution agreed but not yet implemented.
- C Slow decay; no solution agreed.
- Slow decay; solution agreed but F not yet implemented.
- E Under repair or in fair to good repair, but no user identified; or under threat of vacancy with no obvious new user (applicable only to buildings capable of beneficial use).
- Repair scheme in progress and (where applicable) end use or user identified; or functionally redundant buildings with new use agreed but not yet implemented.

NOTE Last year's priority category is shown in brackets (otherwise, New Entry is noted).

ABBREVIATIONS CA Conservation Area LB Listed Building LPA Local Planning Authority NP National Park RPG Registered Park and Garden SM Scheduled Monument UA Unitary Authority WHS World Heritage Site

SITE NAME:	Settlement north east of Whitebread Farm,	Crowland	
DESIGNATION:	Scheduled Monument	LIST ENTRY NUMBER:	1004978
CONDITION:	Extensive significant problems	TREND:	Declining
PRINCIPAL VULNERABILITY:	Arable ploughing	NEW ENTRY?:	No
OWNER TYPE:	Private	CONTACT:	Ben Robinson 01604 735460
SITE NAME:	Settlement north of The Parks, Deeping St.	Nicholas	
DESIGNATION:	Scheduled Monument	LIST ENTRY NUMBER:	1004980
CONDITION:	Extensive significant problems	TREND:	Declining
PRINCIPAL VULNERABILITY:	Arable ploughing	NEW ENTRY?:	No
OWNER TYPE:	Private	CONTACT:	Ben Robinson 01604 735460
SITE NAME:	Settlement south west of The Parks, Deepii	ng St. Nicholas	
DESIGNATION:	Scheduled Monument	LIST ENTRY NUMBER:	1004981
CONDITION:	Extensive significant problems	TREND:	Declining
PRINCIPAL VULNERABILITY:	Arable ploughing	NEW ENTRY?:	No
OWNER TYPE:	Private	CONTACT:	Ben Robinson 01604 735460
SITE NAME:	Settlement south east of Lower Delgate Far	rm, Weston	
DESIGNATION:	Scheduled Monument	LIST ENTRY NUMBER:	1002945
CONDITION:	Extensive significant problems	TREND:	Declining
PRINCIPAL VULNERABILITY:	Arable ploughing	NEW ENTRY?:	No
OWNER TYPE:	Private	CONTACT:	Ben Robinson 01604 735460
SITE NAME:	Dawsmere, Gedney		
DESIGNATION:	Conservation Area, 3 LBs	NEW ENTRY?:	No
CONDITION:	Very bad	TREND:	Deteriorating significantly
VULNERABILITY:	High	CONTACT:	Paul Jackson (LPA) 01775 764402
SITE NAME:	Long Sutton		
DESIGNATION:	Conservation Area, 29 LBs	NEW ENTRY?:	No
CONDITION:	Very bad	TREND:	No significant change
VULNERABILITY:	Medium	CONTACT:	Paul Jackson (LPA) 01775 764402

SOUTH KESTEVEN



SITE NAME:	Angel and Royal Hotel, High Street, Grantham
DESIGNATION:	Listed Building grade I, CA
CONDITION:	Fair
OCCUPANCY:	Occupied/in use
PRIORITY CATEGORY:	C (C)
OWNER TYPE:	Commercial company
LIST ENTRY NUMBER:	1062486

Medieval inn dating from C15 with substantial C18 additions at the rear. Currently in use as a hotel, much of the ornately decorated stone frontage has suffered severe erosion, and many of the corniced figures are now unrecognisable or missing. The building is otherwise in good condition.

Contact: Ben Robinson 01604 735460 © Historic England

PRIORITY CATEGORIES

- Immediate risk of further rapid deterioration or loss of fabric; no
- solution agreed. Immediate risk of further rapid deterioration or loss of fabric; solution agreed but not yet implemented.
- C Slow decay; no solution agreed.
- D Slow decay; solution agreed but F not yet implemented.
 - Under repair or in fair to good repair, but no user identified; or under threat of vacancy with no obvious new user (applicable only to buildings capable of beneficial
- Repair scheme in progress and (where applicable) end use or user identified; or functionally redundant buildings with new use agreed but not yet implemented.

Last year's priority category is shown in brackets (otherwise, New Entry is noted).

ABBREVIATIONS

Conservation Area Listed Building Local Planning Authority National Park LPA NP RPG Registered Park and Garden Scheduled Monument UA Unitary Authority
WHS World Heritage Site

OWNER TYPE:

LIST ENTRY NUMBER:



© Historic England

SITE NAME:	Bridge over lake, Grantham Road, Harlaxton
DESIGNATION:	Listed Building grade II*, RPG grade II*
CONDITION:	Poor
OCCUPANCY:	N/A
PRIORITY CATEGORY:	A (A)

1187968

Educational (independent)

Circa 1822-1838. Impressive stone bridge over lake: important part of the historic landscape. Several balusters missing and vegetation growing out of parapets. Evidence of severe frost shattering and crumbling stonework.

Ornamental garden steps, 1838-1844, situated in the early C19 formal gardens to the south west of the house. Retaining wall in poor condition. Steps are sound although some rebedding needed. Repointing needed for open joints. Significant erosion of detail. Condition survey undertaken with Historic England grant aid.

Contact: Penny Evans 01604 735415

4	
Tium 2	Timura .

© Historic England

SITE NAME:	Ornamental garden steps 50 metres south west of Harlaxton Manor, Grantham Road, Harlaxton
DESIGNATION:	Listed Building grade II*, RPG grade II*
CONDITION:	Poor
OCCUPANCY:	N/A
PRIORITY CATEGORY:	C (C)
OWNER TYPE:	Educational (independent)
LIST ENTRY NUMBER:	1236717

Contact: Penny Evans 01604 735415



© Historic England

SITE NAME:	Railway tunnel attached to Harlaxton Manor, Grantham Road, Harlaxton
DESIGNATION:	Listed Building grade I, RPG grade II*
CONDITION:	Poor
OCCUPANCY:	N/A
PRIORITY CATEGORY:	C (C)

OWNER TYPE: Educational (independent) LIST ENTRY NUMBER: 1298440 Contact: Penny Evans 01604 735415

brickwork and masonry repair and repointing is needed.

Curved brick viaduct containing a narrow gauge railway for supplying the service courtyard, 1838-1844. Part repaired;

screen wall and platform remain in derelict state. Further



© Historic England

SITE NAME:	Walls, steps and gazebos south west of forecourt at Harlaxton Manor, Grantham Road, Harlaxton
DESIGNATION:	Listed Building grade I, RPG grade II*
CONDITION:	Very bad
OCCUPANCY:	N/A
PRIORITY CATEGORY:	F(D)
OWNER TYPE:	Educational (independent)
LIST ENTRY NUMBER:	1187969

Walls, steps and gazebos, 1838-1854, situated in the early C19 formal gardens to the south west of the house. Retaining wall and gazebo to south west are in very bad condition; gate piers and ironwork to south west lower lawn also in very bad condition. Other structures in poor condition. Condition survey undertaken and further grant aid was awarded by Historic England. Repairs to the SW gazebo and the gates started on site in 2016.

Contact: Penny Evans 01604 735415

PRIORITY CATEGORIES

- Immediate risk of further rapid deterioration or loss of fabric; no
- solution agreed. Immediate risk of further rapid deterioration or loss of fabric; solution agreed but not yet implemented.
- C Slow decay; no solution agreed.
- Slow decay; solution agreed but F not yet implemented.
- Under repair or in fair to good repair, but no user identified; or under threat of vacancy with no obvious new user (applicable only to buildings capable of beneficial
- Repair scheme in progress and (where applicable) end use or user identified; or functionally redundant buildings with new use agreed but not yet implemented.

Last year's priority category is shown in brackets (otherwise, New Entry is noted).

ABBREVIATIONS

Conservation Area Listed Building Local Planning Authority National Park I PA ΝP RPG Registered Park and Garden Scheduled Monument UA Unitary Authority
WHS World Heritage Site



© Historic England

SITE NAME:	Greyfriars Gate, Stamford
DESIGNATION:	Scheduled Monument, part in CA
CONDITION:	Fair
OCCUPANCY:	Vacant/not in use
PRIORITY CATEGORY:	E (E)
OWNER TYPE:	Health authority
LIST ENTRY NUMBER:	1005006

Part late C14 or early C15, restored with substantial late C19 additions. The lodges and chamber are no longer used. Some evidence of historic structural movement is visible. The chamber over the arch and south lodge suffered water ingress and the north lodge roof decayed beyond repair. Roofs have now been replaced and repaired, masonry repairs have been carried out and the building is secure. However, there is not yet a firm plan to re-use the building.

Contact: Ben Robinson 01604 735460



© Historic England

SITE NAME:	Seats, balustrades and terraces to east of Stoke Rochford Hall, Stoke Rochford
DESIGNATION:	Listed Building grade I, RPG grade II*
CONDITION:	Poor
OCCUPANCY:	N/A
PRIORITY CATEGORY:	A (A)
OWNER TYPE:	Private

Seats, balustrades and terraces to the east of Stoke Rochford Hall. 1841-45, by William Burn. Terrace walls are in very poor condition as a result of rusting iron cramps, and possibly poor original detailing. Damage is progressive and accelerating. Some balusters are loose. Historic England has had some discussion with the management company and is keen to consider grant aiding development work and an initial phase of repairs.

Contact: Amanda White 01572 737021



© Historic England

SITE NAME:	Parish Church of St Vincent, Church Lane, Caythorpe
DESIGNATION:	Listed Place of Worship grade I, CA
CONDITION:	Poor
PRIORITY CATEGORY:	F (B)
OWNER TYPE:	Religious organisation

1317320

1360353

Parish church with work dating from the C13, C14, C16, C17 and C18 and an 1860 addition and restoration by Sir GG Scott. A well maintained church which is unusual in that it has a central arcade to the nave. Repairs to the spire stonework and south transept roof were completed in 2013/14. A second phase of repairs, to the nave roof, funded by a Heritage Lottery Fund Repair grant Places of Worship, is in progress and due to complete in 2016.

Contact: Penny Evans 01604 735415



© Historic England

SITE NAME:	Church of St Michael and All Angels, Main Street, Edenham
DESIGNATION:	Listed Place of Worship grade I
CONDITION:	Poor
PRIORITY CATEGORY:	C (B)
OWNER TYPE:	Religious organisation
LIST ENTRY NUMBER:	1146587

d

LIST ENTRY NUMBER:

LIST ENTRY NUMBER:

Parish church with C8, C12, C13, C15 and early C16 fabric, plus C19 work. The chancel and south aisle roof coverings have been renewed and parapet stone work secured in 2014-15, funded by a Heritage Lottery Fund Repair grant for Places of Worship. The nave roof is leaking and the significant monuments in the chancel require conservation due to continued damaged by damp conditions over many years. The porch barrel-vaulted plaster ceiling is damaged from water ingress although the porch roof slating has now been renewed. The belowground drainage has been renewed.

Contact: Penny Evans 01604 735415



© Historic England

SITE NAME:	Church of St Bartholomew, Main Street, Ingoldsby
DESIGNATION:	Listed Place of Worship grade I
CONDITION:	Poor
PRIORITY CATEGORY:	F (D)
OWNER TYPE:	Religious organisation
LIST ENTRY NUMBER:	1146549

Dating from the C14-C15, the church is of local stone with a crenelated tower apparently refaced in the C18. The timber roof to the nave is C16. The chancel was largely rebuilt in C19. Repair work to the tower and south aisle roof commenced on site in 2016 supported by a Heritage Lottery Fund Repair grant for Places of Worship.

Contact: Penny Evans 01604 735415

PRIORITY CATEGORIES

- A Immediate risk of further rapid deterioration or loss of fabric; no solution agreed.
- solution agreed.

 B Immediate risk of further rapid deterioration or loss of fabric; solution agreed but not yet implemented.
- C Slow decay; no solution agreed.
- Slow decay; solution agreed but F not yet implemented.

 F. Under repair or in fair to good.

 F. Under repair or in fair to good.
- E Under repair or in fair to good repair, but no user identified; or under threat of vacancy with no obvious new user (applicable only to buildings capable of beneficial use).
- Repair scheme in progress and (where applicable) end use or user identified; or functionally redundant buildings with new use agreed but not yet implemented.

Last year's priority category is shown in brackets (otherwise, New Entry is noted).

ABBREVIATIONS CA Conservation Area LB Listed Building LPA Local Planning Authority NP National Park

RPG Registered Park and Garden
SCHEDULE SCHEDULE
SCHEDULE STATE
WHS World Heritage Site

LIST ENTRY NUMBER:

LIST ENTRY NUMBER:



© Historic England

© Historic England

SITE NAME:	Church of St James, Church Street, Skillington
DESIGNATION:	Listed Place of Worship grade I, CA
CONDITION:	Poor
PRIORITY CATEGORY:	A (A)
OWNER TYPE:	Religious organisation

1168300

Religious organisation

There is water ingress to several roofs. Ivy growth has taken hold externally to the tower and vestry.

Contact: Jon Breckon 01604 735449

SITE NAME:	Church of St James, Main Street, Westborough and Dry
	Doddington
DESIGNATION:	Listed Place of Worship grade II*
CONDITION:	Poor
PRIORITY CATEGORY:	C (B)
OWNER TYPE:	Religious organisation
LIST ENTRY NUMBER:	1253449

Rural parish church pleasantly situated on broad village green. C12 with C14 tower now demonstrating a pronounced but apparently stable lean toward the west. The lias rubble walling suffers from continued erosion. Repairs to the tower masonry were funded by a Heritage Lottery Fund grant and competed in 2015. The condition of the timber flooring in the nave gives concern.

A church dating from the CII (with later alterations). There are problems with rising damp and the belowground drainage system and water dispersal from the building needs to be addressed. It is possible that part of the nave requires re-roofing, and the north aisle and south transept/chapel and porch roof coverings require repair.

Contact: Ben Robinson 01604 735460

CK	1			1
	A	Ţ.	1	1
	(de)		V	No.
力	MY			
			10	
100		1		

© Historic England

SITE NAME:	Church of St James, Village Street, Woolsthorpe By Belvoir
DESIGNATION:	Listed Place of Worship grade II, CA
CONDITION:	Poor
PRIORITY CATEGORY:	C (F)
OWNER TYPE:	Religious organisation

1168645

Church, 1847 by GG Place of Nottingham. Built in the early C14 style on the site of the former St Mary's Chapel of Ease. The church has suffered problems associated with structural movement and roofing defects. A Heritage Lottery Fund Repair grant for Places of Worship funded the renewal of nave and south aisle roofing and extensive roof timber repairs and structural works in 2014-15. The condition of the stonework to the tower and the main body of the church is of concern and the interior needs repair following many years of damage from water ingress.

Contact: Penny Evans 01604 735415

SITE NAME:	Roman marching camp, Ancaster		
DESIGNATION:	Scheduled Monument	LIST ENTRY NUMBER:	1004958
CONDITION:	Extensive significant problems	TREND:	Declining
PRINCIPAL VULNERABILITY:	Arable ploughing	NEW ENTRY?:	No
OWNER TYPE:	Private	CONTACT:	Ben Robinson 01604 735460
SITE NAME:	Dovecote at Barholm Old Hall, Barholm and Stowe		
DESIGNATION:	Scheduled Monument, LB grade II*, CA	LIST ENTRY NUMBER:	1018683
CONDITION:	Generally unsatisfactory with major localised problems	TREND:	Declining
PRINCIPAL VULNERABILITY:	Collapse	NEW ENTRY?:	No
OWNER TYPE:	Private	CONTACT:	Penny Evans 01604 735415
SITE NAME:	Bronze Age saltern, Billingborough		
DESIGNATION:	Scheduled Monument	LIST ENTRY NUMBER:	1004961
CONDITION:	Generally unsatisfactory with major localised problems	TREND:	Declining
PRINCIPAL VULNERABILITY:	Animal burrowing - moderate	NEW ENTRY?:	No
OWNER TYPE:	Private	CONTACT:	Ben Robinson 01604 735460

PRIORITY CATEGORIES

- Immediate risk of further rapid deterioration or loss of fabric; no
- solution agreed. Immediate risk of further rapid deterioration or loss of fabric; solution agreed but not yet implemented.
- C Slow decay; no solution agreed.
- Slow decay; solution agreed but F not yet implemented.
- Under repair or in fair to good repair, but no user identified; or under threat of vacancy with no obvious new user (applicable only to buildings capable of beneficial
- Repair scheme in progress and (where applicable) end use or user identified; or functionally redundant buildings with new use agreed but not yet implemented.

Last year's priority category is shown in brackets (otherwise. New Entry is noted).

ABBREVIATIONS

Conservation Area Listed Building Local Planning Authority National Park I PA ΝP RPG Registered Park and Garden Scheduled Monument Unitary Authority World Heritage Site

SITE NAME:	Roman site, Priors Meadow, Deeping St. James		
DESIGNATION:	Scheduled Monument	LIST ENTRY NUMBER:	1004985
CONDITION:	Extensive significant problems	TREND:	Declining
PRINCIPAL VULNERABILITY:	Arable ploughing	NEW ENTRY?:	No
OWNER TYPE:	Private	CONTACT:	Ben Robinson 01604 735460
SITE NAME:	Five barrows north west of Heath Farm, Great	Ponton	
designation:	Scheduled Monument	LIST ENTRY NUMBER:	1004998
CONDITION:	Extensive significant problems	TREND:	Declining
PRINCIPAL VULNERABILITY:	Arable ploughing	NEW ENTRY?:	No
OWNER TYPE:	Private	CONTACT:	Ben Robinson 01604 735460
SITE NAME:	Settlement site at Greatford, Greatford / Barhol	m and Stowe	
DESIGNATION:	Scheduled Monument	LIST ENTRY NUMBER:	1004957
CONDITION:	Extensive significant problems	TREND:	Declining
PRINCIPAL VULNERABILITY:	Arable ploughing	NEW ENTRY?:	No
OWNER TYPE:	Private	CONTACT:	Ben Robinson 01604 735460
SITE NAME:	Settlement site east of Greatford village, Greatfo	ord / Barholm and Sto	we
DESIGNATION:	Scheduled Monument	LIST ENTRY NUMBER:	1004934
CONDITION:	Extensive significant problems	TREND:	Declining
PRINCIPAL VULNERABILITY:	Arable ploughing	NEW ENTRY?:	No
OWNER TYPE:	Private	CONTACT:	Ben Robinson 01604 735460
SITE NAME:	Settlement between Long Drove and Dowsby D	Prain, Rippingale	
DESIGNATION:	Scheduled Monument	LIST ENTRY NUMBER:	1004977
CONDITION:	Extensive significant problems	TREND:	Declining
PRINCIPAL VULNERABILITY:	Arable ploughing	NEW ENTRY?:	No
OWNER TYPE:	Private	CONTACT:	Ben Robinson 01604 735460
SITE NAME:	Settlement between Rippingale Running Dike an	d Long Drove, Ripping	gale
DESIGNATION:	Scheduled Monument	LIST ENTRY NUMBER:	1004976
CONDITION:	Extensive significant problems	TREND:	Declining
PRINCIPAL VULNERABILITY:	Arable ploughing	NEW ENTRY?:	No
OWNER TYPE:	Private	CONTACT:	Ben Robinson 01604 735460
SITE NAME:	Causewayed camp, Uffington		
DESIGNATION:	Scheduled Monument	LIST ENTRY NUMBER:	1004938
CONDITION:	Extensive significant problems	TREND:	Declining
PRINCIPAL VULNERABILITY:	Arable ploughing	NEW ENTRY?:	No
OWNER TYPE:	Private	CONTACT:	Ben Robinson 01604 735460
SITE NAME:	Barrow south west of Stroxton, on parish bound	dary, Wyville cum Hu	ngerton / Little Ponton and Stroxton
DESIGNATION:	Scheduled Monument	LIST ENTRY NUMBER:	1004999
DESIGNATION.			
CONDITION:	Generally unsatisfactory with major localised problems	TREND:	Declining
	Generally unsatisfactory with major localised problems Arable ploughing	TREND: NEW ENTRY?:	Declining No

- Immediate risk of further rapid deterioration or loss of fabric; no
- solution agreed.
 Immediate risk of further rapid deterioration or loss of fabric; solution agreed but not yet implemented.
- C Slow decay; no solution agreed.
- D Slow decay; solution agreed but not yet implemented.

 E Under repair or in fair to good repair, but no user identified; or under threat of vacancy with no obvious new user (applicable only to buildings capable of beneficial use) use).
 - Repair scheme in progress and (where applicable) end use or user identified; or functionally redundant buildings with new use agreed but not yet implemented.

NOTE Last year's priority category is shown in brackets (otherwise, New Entry is noted).

ABBREVIATIONS



© Historic England

SITE NAME:	Harlaxton Manor, Harlaxton
DESIGNATION:	Registered Park and Garden grade II*, 17 LBs
CONDITION:	Generally satisfactory but with significant localised problems
VULNERABILITY:	Medium
TREND:	Improving
NEW ENTRY?:	No
OWNER TYPE:	Educational (independent)
LIST ENTRY NUMBER:	1000982

A mid-C19 prospective park and gardens with contemporary Jacobean/Baroque garden buildings, walled kitchen garden and house. Split management of landscape and historic conversion of house and gardens to institutional use, deterioration of built features (buildings at risk) and decline of wider parkland due to arable agriculture. Several garden buildings and structures have now been repaired with Historic England grants and other funds. Harlaxton College has now acquired extensive parkland formerly in separate ownership, offering the prospect of a holistic management plan for the park.

Contact: Ben Robinson 01604 735460

SITE NAME:	Grantham		
DESIGNATION:	Conservation Area, 156 LBs, 2 SMs	NEW ENTRY?:	No
CONDITION:	Very bad	TREND:	Improving
VULNERABILITY:	Low	CONTACT:	Kerry Walmsley (LPA) 01476 406472

WEST LINDSEY



Holgate Monument, Brocklesby SITE NAME: Park, Brocklesby Listed Building grade I, RPG DESIGNATION: grade I CONDITION: Fair OCCUPANCY: N/A PRIORITY CATEGORY: C (C) OWNER TYPE: Private

Monument 1785, by James Wyatt. Set in C19 formal garden of Brocklesby Hall. The pedestal stone needs to be reset and there are minor cracks to the urn. Condition assessed and repairs discussed.

© Historic England LIST ENTRY NUMBER: 1063417 Contact: Ben Robinson 01604 735460



© Historic England

SITE NAME:	Newsham Bridge, Brocklesby Park, Brocklesby
DESIGNATION:	Listed Building grade I, RPG grade I
CONDITION:	Poor
OCCUPANCY:	N/A
DDIODITY CATECORY.	C (C)

PRIORITY CATEGORY: C(C)OWNER TYPE: Private LIST ENTRY NUMBER: 1063419

Late C18 gothic bridge, circa 1772, probably designed by Lancelot 'Capability' Brown. Brown's work at Brocklesby Park included the extension of Newsham Lake, in the C17 and C18 parkland to the east of the Hall. Stonework chipped, details broken away. Prone to vandalism. Cap removed from one end of the piers. A condition survey has been carried out. Saplings and weed growth removed. Management plan in preparation as part of a Higher Level Stewardship scheme, including repairs and works to lake. Hydrological survey report completed.

Contact: Ben Robinson 01604 735460



© Historic England

SITE NAME:	Newsham Lodge, Brocklesby Park, Brocklesby
DESIGNATION:	Listed Building grade II*, RPG grade I
CONDITION:	Fair
OCCUPANCY:	Vacant/not in use
PRIORITY CATEGORY:	F (E)
OWNER TYPE:	Private
LIST ENTRY NUMBER:	1166070

Gate lodge to Brocklesby Park, early C19. Decay of stonework and details. Roof repairs and associated works to make the building wind and water tight and address dry rot have been carried out. Some structural work is still needed to the tower masonry and repair/reinstatement of stonework details, windows and internal furnishings. Works ongoing. Permissions have been obtained to restore the building to residential use.

Contact: Ben Robinson 01604 735460

PRIORITY CATEGORIES

- Immediate risk of further rapid deterioration or loss of fabric; no
- solution agreed. Immediate risk of further rapid deterioration or loss of fabric; solution agreed but not yet implemented.
- Slow decay; no solution agreed.
- Under repair or in fair to good repair, but no user identified; or under threat of vacancy with no obvious new user (applicable only to buildings capable of beneficial
- Repair scheme in progress and (where applicable) end use or user identified; or functionally redundant buildings with new use agreed but not yet implemented.

Last year's priority category is shown in brackets (otherwise, New Entry is noted).

ABBREVIATIONS

Conservation Area Listed Building Local Planning Authority National Park I PA ΝP Registered Park and Garden Scheduled Monument RPG Unitary Authority World Heritage Site



© Historic England

ITE NAME:	Gateway, lodge and wall, Fillingham Castle, Ermine Street, Fillingham
DESIGNIATION:	Listed Building grade II*, RPG

grade II

CONDITION: Very bad

OCCUPANCY: Vacant/not in use

Private

PRIORITY CATEGORY: A(A)

OWNER TYPE:

LIST ENTRY NUMBER: 1309134 Main gateway and entrance lodges to country house park. Known as Ermine Lodge, circa 1775. Battlemented Gothick style. The turret to the right hand lodge has missing stonework at the top and is in danger of further collapse. The screen wall at the far right is leaning inwards. The main lodge rooms in the turrets flanking the entrance arch are roofless with saplings growing inside. A condition survey funded by a grant from Historic England was carried out in 2015.

Contact: Penny Evans 01604 735415



SITE NAME: Bridge over lakes at Norton Place, Norton Place, Glentham DESIGNATION: Listed Building grade II* CONDITION: Very bad OCCUPANCY: N/A PRIORITY CATEGORY: A(A)OWNER TYPE: Private

Bridge, 1776 by John Carr. Parapet has collapsed and damage is occurring from tree roots; the sluice gate and weirs are blocked. Some trees have been removed but bridge continues to deteriorate. TCV (The Conservation Volunteers) have retrieved pieces of the balustrade from the water.

© Historic England

LIST ENTRY NUMBER: 1165038

Contact: Ben Robinson 01604 735460



SITE NAME: Church of St George, Goltho Road, Goltho DESIGNATION: Listed Building grade II* CONDITION: Very bad OCCUPANCY: Vacant/not in use PRIORITY CATEGORY: C (C)

This enigmatic small brick church is in the care of the Churches Conservation Trust. It has a C16 nave and late C17 or early C18 chancel and is surrounded by the buried remains of the settlement it once served. Its simply furnished interior and roof were destroyed by fire on 21 October 2013. The shell of the building has been secured and stabilised pending a decision on repair options.

© Historic England

OWNER TYPE: Charity (heritage) 1308371 LIST ENTRY NUMBER:

Contact: Ben Robinson 01604 735460

Contact: Ben Robinson 01604 735460



© Historic England

SITE NAME:	Mausoleum, Brocklesby Park, Great Limber
DESIGNATION:	Listed Building grade I, RPG grade I
CONDITION:	Poor
OCCUPANCY:	N/A
PRIORITY CATEGORY:	C (C)
OWNER TYPE:	Private

The Pelham Mausoleum, 1787-1792, by Wyatt; based on the Temple of Sibyl at Tivoli. Deteriorating stonework and evidence of water ingress. Loss of detail at high level. Rainwater goods were repaired. Historic England grantaided a trial area of repair. Management plan in preparation as part of a Higher Level Stewardship scheme, condition survey obtained, weed growth controlled.

Gate, mounting block and wall, Kettlethorpe Hall, Hall Lane,

1063361

Gateway, C14 with C18 alterations. Eroded brickwork, repointing and repair required.



© Historic England Archive

SITE NAME:	Gate, mounting block and wall, Kettlethorpe Hall, Hall Lane, Kettlethorpe
DESIGNATION:	Listed Building grade II*
CONDITION:	Fair
OCCUPANCY:	N/A
PRIORITY CATEGORY:	C (C)
OWNER TYPE:	Private

1147172

Contact: Jon Breckon 01604 735449

PRIORITY CATEGORIES

- Immediate risk of further rapid deterioration or loss of fabric; no
- solution agreed. Immediate risk of further rapid deterioration or loss of fabric; solution agreed but not yet implemented.
- Slow decay; no solution agreed.
- Slow decay; solution agreed but F not yet implemented.

LIST ENTRY NUMBER:

LIST ENTRY NUMBER:

- Under repair or in fair to good repair, but no user identified; or under threat of vacancy with no obvious new user (applicable only to buildings capable of beneficial
- Repair scheme in progress and (where applicable) end use or user identified; or functionally redundant buildings with new use agreed but not yet implemented.

Last year's priority category is shown in brackets (otherwise. New Entry is noted).

ABBREVIATIONS Conservation Area Listed Building Local Planning Authority National Park I PA ΝP Registered Park and Garden Scheduled Monument RPG Unitary Authority World Heritage Site



© Historic England

SITE NAME:	Gates and piers to Nettleham Hall, Hall Lane, Nettleham
DESIGNATION:	Listed Building grade I
CONDITION:	Very bad
OCCUPANCY:	N/A
PRIORITY CATEGORY:	A (A)
OWNER TYPE:	Private

1165868

Gate and gate piers, circa 1720. Attributed to Francis or William Smith of Warwick. Relocated from the demolished St Peter at Arches Church in Lincoln and once led to Nettleham Hall. Badly corroded ironwork, displaced stonework. Some Victorian railings have been stolen from the side walls. Damaged stonework.

Remains of country house of 1560 slighted in the Civil War (west wall and part of south wall remain). Major structural repairs were carried out in 1991 and a watching brief was maintained. The main structure appears stable but repairs to exposed brickwork required. Fabric and buried remains under threat from vegetation growth. A condition survey has been carried out and options for repairs, access and

Contact: Ben Robinson 01604 735460



© Historic England

SITE NAME:	Torksey Castle, Trent Side, Torksey
DESIGNATION:	Scheduled Monument and Listed Building grade I
CONDITION:	Poor
OCCUPANCY:	N/A
PRIORITY CATEGORY:	C (C)

LIST ENTRY NUMBER:

LIST ENTRY NUMBER:

Other not for profit group

1005056 and 1064079

Contact: Ben Robinson 01604 735460

interpretation have been investigated.



© Historic England

SITE NAME:	Torksey Viaduct over River Trent, Trent Side, Torksey / Rampton
DESIGNATION:	Listed Building grade II*
CONDITION:	Fair
OCCUPANCY:	N/A
PRIORITY CATEGORY:	D (D)
OWNER TYPE:	Private

Tubular iron girder railway bridge and viaduct, 1849. Designed by John Fowler. The main span was strengthened in 1897. Disused since the closure of the line in 1959 and decayed slowly thereafter. Repairs carried out in 2015 to enable a public footpath to be constructed along one side of the viaduct. The footpath opened in April 2016.



© Historic England

SITE NAME:	Church of St Peter and St Paul, Church Street, Caistor
DESIGNATION:	Listed Place of Worship grade I, CA
CONDITION:	Poor
PRIORITY CATEGORY:	C (New entry)
OWNER TYPE:	Religious organisation
LIST ENTRY NUMBER:	1063382

1359456

This large parish church is centrally located in the market town of Caistor; part of the town's Roman wall can be seen along the southern graveyard perimeter. It is built largely of ironstone but with some rebuilding in limestone ashlar; Norman work is visible in the tower, the body of the church is C12, C13 & C14. The nave roof was reconstructed during Butterfield's restoration of 1856-63 and covered in Westmorland slate; it is in need of reroofing, the tower roof finish also requires replacement. A decorative painted scheme on the nave ceiling has been damaged by roof leaks.

Contact: Rosemary Thompson 01604 735460

Contact: Penny Evans 01604 735415



© Historic England

SITE NAME:	Church of All Saints, Lincoln Road, Holton cum Beckering
DESIGNATION:	Listed Place of Worship grade I
CONDITION:	Poor
PRIORITY CATEGORY:	A (A)
OWNER TYPE:	Religious organisation
LIST ENTRY NUMBER:	1064035

and CI5. Later CI9 restorations by GG Scott. Rainwater goods in poor state, they are rusty, broken and have missing components. South slope of nave roof is tingled, with some slipped slates. Some urgent repairs have been undertaken.

Rural parish church. C13 origin and contributions of C14

Contact: Jon Breckon 01604 735449

PRIORITY CATEGORIES

- Immediate risk of further rapid deterioration or loss of fabric; no
- solution agreed. Immediate risk of further rapid deterioration or loss of fabric: solution agreed but not yet implemented.
- Slow decay; no solution agreed.
- Slow decay; solution agreed but F not yet implemented.
- Under repair or in fair to good repair, but no user identified; or under threat of vacancy with no obvious new user (applicable only to buildings capable of beneficial
- Repair scheme in progress and (where applicable) end use or user identified; or functionally redundant buildings with new use agreed but not yet implemented.

Last year's priority category is shown in brackets (otherwise. New Entry is noted).

ABBREVIATIONS Conservation Area Listed Building Local Planning Authority National Park I PA ΝP Registered Park and Garden Scheduled Monument RPG Unitary Authority World Heritage Site



	CONDITION:	Very bad
1 4 1 1 1	PRIORITY CATEGORY:	A (A)
	OWNER TYPE:	Religious organisation
6	LIST ENTRY NUMBER:	1359514
DECEMBER OF SECURITION OF SECU		

SITE NAME:

DESIGNATION:

Victorian church of 1848-50 by SS Teulon. Widespread roof defects to all slated roofs, with nave requiring reroofing. The west elevation has widespread open joints. Some missing eaves stones to north of nave. Evidence of water ingress internally. Some gutters to the nave south slope have become detached.

Contact: Jon Breckon 01604 735449

© Historic England

© Historic England



SITE NAME:	Church of St Margaret, Usselby, Osgodby
DESIGNATION:	Listed Place of Worship grade II
CONDITION:	Poor
PRIORITY CATEGORY:	A (A)
OWNER TYPE:	Religious organisation
LIST ENTRY NUMBER:	1166119

Church of St Michael, East

Listed Place of Worship grade II

Torrington, Legsby

Two cell C14 church, restored C18 and C19. Nave, chancel and west bellcote. Random rubble ironstone with gauged brick window arches, roofs are diminished random slate. Timber window frames, cast iron casements and plain leaded glazing. Numerous issues including ivy growth, blocked and slipped downpipes, localised defects and cracks and broken glass. Roofs appear to be in good order but bellcote at risk of immediate loss.

Contact: Jon Breckon 01604 735449

Church of St John the Baptist, High Street, Scampton

DESIGNATION: Listed Place of Worship grade II*

CONDITION: Poor

PRIORITY CATEGORY: F (C)

OWNER TYPE: Religious organisation

LIST ENTRY NUMBER: 1359492

Dating from the C14, the church had a major restoration by Bodley & Garner 1876-7. This would appear to be the date of the nave and chancel roof structures. The church lies on the edge of the village and is surrounded by a churchyard, part of which contains the graves of 64 airmen, maintained by the Commonwealth War Graves Commission. Repair work is underway on the north aisle, vestry and chancel roofs in 2016 funded by the Listed Places of Worship Roof Repairs Grant.

Contact: Penny Evans 01604 735415

© Historic England



© Historic Engla	and
------------------	-----

SITE NAME:	Church of St Lawrence and St George, School Lane, Springthorpe
DESIGNATION:	Listed Place of Worship grade I, CA
CONDITION:	Poor
PRIORITY CATEGORY:	C (C)
OWNER TYPE:	Religious organisation

1146616

goods and a poor drainage system have led to decay of historic fabric, evident in open joints, and frost-damaged stonework at hopper locations. Evidence of rising damp through loss of detail to C12 inner south porch doorway. The slate roofs are being maintained but some slopes are heavily tingled indicating that extensive nail fatigue may be present and that roofs may require re-roofing.

A parish church dating to CII. Inadequate rusty rainwater

Contact: Jon Breckon 01604 735449



© Historic England

SITE NAME:	Church of St Mary, Church Lane, Stow
DESIGNATION:	Listed Place of Worship grade I, \ensuremath{SM}
CONDITION:	Poor
PRIORITY CATEGORY:	C (B)
OWNER TYPE:	Religious organisation
LIST ENTRY NUMBER:	1146624

A parish church of lofty proportions which includes the transepts and crossing of an early collegiate church, dating from the C11. The nave and chancel are C12. There was a major restoration by JL Pearson in 1850-67 when the chancel vaulting was reconstructed. Several re-roofing projects have recently been completed but the nave roof is yet to be re-covered. The church is damp having suffered water ingress through defective roof coverings and underground drainage for many years.

Contact: Penny Evans 01604 735415

PRIORITY CATEGORIES

- A Immediate risk of further rapid deterioration or loss of fabric; no solution agreed.
- solution agreed.

 B Immediate risk of further rapid deterioration or loss of fabric; solution agreed but not yet implemented.
- C Slow decay; no solution agreed.
- Slow decay; solution agreed but F not yet implemented.

 F. Under repair or in fair to good.

LIST ENTRY NUMBER:

- E Under repair or in fair to good repair, but no user identified; or under threat of vacancy with no obvious new user (applicable only to buildings capable of beneficial use).
- Repair scheme in progress and (where applicable) end use or user identified; or functionally redundant buildings with new use agreed but not yet implemented.

Last year's priority category is shown in brackets (otherwise, New Entry is noted).

ABBREVIATIONS

CA Conservation Area
LB Listed Building
LPA Local Planning Authority
NP National Park
RPG Registered Park and Garden
SM Scheduled Monument
UA Unitary Authority
WHS World Heritage Site

SITE NAME:	D-shaped barrow and enclosure 250m east of N	ew Close Plantation,	Glentham
DESIGNATION:	Scheduled Monument	LIST ENTRY NUMBER:	1017333
CONDITION:	Extensive significant problems	TREND:	Declining
PRINCIPAL VULNERABILITY:	Arable ploughing	NEW ENTRY?:	No
OWNER TYPE:	Private	CONTACT:	Ben Robinson 01604 735460
SITE NAME:	Roman fort, Marton		
DESIGNATION:	Scheduled Monument	LIST ENTRY NUMBER:	1004935
CONDITION:	Extensive significant problems	TREND:	Declining
PRINCIPAL VULNERABILITY:	Arable ploughing	NEW ENTRY?:	No
OWNER TYPE:	Private	CONTACT:	Ben Robinson 01604 735460
SITE NAME:	Hengiform monument 260m north west of Hone	eypot Cottage, Owml	ру
DESIGNATION:	Scheduled Monument	LIST ENTRY NUMBER:	1017020
CONDITION:	Extensive significant problems	TREND:	Declining
PRINCIPAL VULNERABILITY:	Arable ploughing	NEW ENTRY?:	No
OWNER TYPE:	Private	CONTACT:	Ben Robinson 01604 735460
SITE NAME:	Owmby Roman settlement, Owmby / Fillingham		
DESIGNATION:	Scheduled Monument, part in RPG grade II	LIST ENTRY NUMBER:	1004922
CONDITION:	Extensive significant problems	TREND:	Declining
PRINCIPAL VULNERABILITY:	Arable ploughing	NEW ENTRY?:	No
OWNER TYPE:	Private	CONTACT:	Ben Robinson 01604 735460
SITE NAME:	Ash Hill long barrow in Swinhope Park, Swinhop	e	
DESIGNATION:	Scheduled Monument	LIST ENTRY NUMBER:	1013886
CONDITION:	Generally unsatisfactory with major localised problems	TREND:	Declining
PRINCIPAL VULNERABILITY:	Animal burrowing - moderate	NEW ENTRY?:	No
OWNER TYPE:	Private	CONTACT:	Ben Robinson 01604 735460
SITE NAME:	Cromwell's Grave, a Neolithic long barrow 300r	n west of Hoe Hill Fa	rm, Swinhope
Designation:	Scheduled Monument	LIST ENTRY NUMBER:	1013885
CONDITION:	Extensive significant problems	TREND:	Declining
	Extensive significant problems Animal burrowing - moderate	TREND: NEW ENTRY?:	Declining No
PRINCIPAL VULNERABILITY:			
PRINCIPAL VULNERABILITY: OWNER TYPE:	Animal burrowing - moderate	NEW ENTRY?: CONTACT:	No
PRINCIPAL VULNERABILITY: DWNER TYPE: SITE NAME:	Animal burrowing - moderate Private	NEW ENTRY?: CONTACT:	No
PRINCIPAL VULNERABILITY: DWNER TYPE: SITE NAME: DESIGNATION:	Animal burrowing - moderate Private Neolithic long barrow 450m west of Hoe Hill Fa	NEW ENTRY?: CONTACT:	No Ben Robinson 01604 735460
PRINCIPAL VULNERABILITY: OWNER TYPE: SITE NAME: DESIGNATION: CONDITION:	Animal burrowing - moderate Private Neolithic long barrow 450m west of Hoe Hill Fa	NEW ENTRY?: CONTACT: Irm, Swinhope LIST ENTRY NUMBER:	No Ben Robinson 01604 735460
PRINCIPAL VULNERABILITY: OWNER TYPE: SITE NAME: DESIGNATION: CONDITION: PRINCIPAL VULNERABILITY:	Animal burrowing - moderate Private Neolithic long barrow 450m west of Hoe Hill Fa Scheduled Monument Extensive significant problems	NEW ENTRY?: CONTACT: Irm, Swinhope LIST ENTRY NUMBER: TREND:	No Ben Robinson 01604 735460 1013901 Declining
CONDITION: PRINCIPAL VULNERABILITY: OWNER TYPE: SITE NAME: DESIGNATION: CONDITION: PRINCIPAL VULNERABILITY: OWNER TYPE: SITE NAME:	Animal burrowing - moderate Private Neolithic long barrow 450m west of Hoe Hill Fa Scheduled Monument Extensive significant problems Arable ploughing	NEW ENTRY?: CONTACT: Irm, Swinhope LIST ENTRY NUMBER: TREND: NEW ENTRY?: CONTACT:	No Ben Robinson 01604 735460 1013901 Declining No Ben Robinson 01604 735460
PRINCIPAL VULNERABILITY: OWNER TYPE: SITE NAME: DESIGNATION: CONDITION: PRINCIPAL VULNERABILITY: OWNER TYPE:	Animal burrowing - moderate Private Neolithic long barrow 450m west of Hoe Hill Fa Scheduled Monument Extensive significant problems Arable ploughing Private	NEW ENTRY?: CONTACT: Irm, Swinhope LIST ENTRY NUMBER: TREND: NEW ENTRY?: CONTACT:	No Ben Robinson 01604 735460 1013901 Declining No Ben Robinson 01604 735460
PRINCIPAL VULNERABILITY: OWNER TYPE: SITE NAME: DESIGNATION: CONDITION: PRINCIPAL VULNERABILITY: OWNER TYPE: SITE NAME:	Animal burrowing - moderate Private Neolithic long barrow 450m west of Hoe Hill Fa Scheduled Monument Extensive significant problems Arable ploughing Private Neolithic long barrow 380m south west of Thor	NEW ENTRY?: CONTACT: Irm, Swinhope LIST ENTRY NUMBER: TREND: NEW ENTRY?: CONTACT: rganby House, Thorga	No Ben Robinson 01604 735460 1013901 Declining No Ben Robinson 01604 735460
PRINCIPAL VULNERABILITY: OWNER TYPE: SITE NAME: DESIGNATION: CONDITION: PRINCIPAL VULNERABILITY: OWNER TYPE: SITE NAME: DESIGNATION:	Animal burrowing - moderate Private Neolithic long barrow 450m west of Hoe Hill Fa Scheduled Monument Extensive significant problems Arable ploughing Private Neolithic long barrow 380m south west of Thor Scheduled Monument	NEW ENTRY?: CONTACT: Irm, Swinhope LIST ENTRY NUMBER: TREND: NEW ENTRY?: CONTACT: Irganby House, Thorgatist Entry Number:	No Ben Robinson 01604 735460 1013901 Declining No Ben Robinson 01604 735460 nby 1020359

- Immediate risk of further rapid deterioration or loss of fabric; no
- B Immediate risk of further rapid deterioration or loss of fabric; solution agreed but not yet implemented.

 C Slow decay; no solution agreed.

- D Slow decay; solution agreed but not yet implemented.

 E Under repair or in fair to good repair, but no user identified; or under threat of vacancy with no obvious new user (applicable only to buildings capable of beneficial use) use).

Repair scheme in progress and (where applicable) end use or user identified; or functionally redundant buildings with new use agreed but not yet implemented.

NOTE Last year's priority category is shown in brackets (otherwise, New Entry is noted).

SITE NAME:	Site of medieval to	wn, Torksey		
DESIGNATION:	Scheduled Monume	ent	LIST ENTRY NUMBER:	1004991
CONDITION:	Extensive significant	Extensive significant problems		Declining
PRINCIPAL VULNERABILITY:	Arable ploughing	Arable ploughing		No
OWNER TYPE:	Private		CONTACT:	Ben Robinson 01604 735460
SITE NAME:	Neolithic long barr	row 300m ESE of Walesby Top Fa	ırm, Walesby	
DESIGNATION:	Scheduled Monume	ent	LIST ENTRY NUMBER:	1013914
CONDITION:	Extensive significant	t problems	TREND:	Declining
PRINCIPAL VULNERABILITY:	Arable ploughing	Arable ploughing		No
OWNER TYPE:	Private		CONTACT:	Ben Robinson 01604 735460
SITE NAME:	Neolithic long mor Walesby	tuary enclosure and two Bronze	Age bowl barrows	s immediately north of Otby Top Farm
DESIGNATION:	Scheduled Monume	ent	LIST ENTRY NUMBER:	1018862
CONDITION:	Extensive significant	t problems	TREND:	Declining
PRINCIPAL VULNERABILITY:	Arable ploughing		NEW ENTRY?:	No
OWNER TYPE:	Private		CONTACT:	Ben Robinson 01604 735460
	100	Brocklesby Park, Brocklesby / Cabourne / Caistor / Great Limber / Kirmington / Swallow /	Humphry Reptor buildings in park	8 landscape park by Lancelot Brown, n and Thomas White. Numerous Classi and pleasure groundies. Remnant early C



© Historic England

SITE NAME:	Brocklesby Park, Brocklesby / Cabourne / Caistor / Great Limber / Kirmington / Swallow / Ulceby
DESIGNATION:	Registered Park and Garden grade I, 39 LBs, part in CA
CONDITION:	Generally satisfactory but with significant localised problems
VULNERABILITY:	Medium
TREND:	Stable
NEW ENTRY?:	No
OWNER TYPE:	Private
LIST ENTRY NUMBER:	1000971

formal gardens around house. Edwardian formal gardens removed and the replacement scheme remains incomplete. Important at risk listed structures within landscape are being addressed under a Higher Level Stewardship Scheme. Land and woodland management is improving. A high percentage of park remains under an arable regime.

Contact: Ben Robinson 01604 735460

SITE NAME:	Bridge Street, Saxilby, Saxilby with Ingleby		
DESIGNATION:	Conservation Area	NEW ENTRY?:	No
CONDITION:	Very bad	TREND:	Deteriorating
VULNERABILITY:	High	CONTACT:	John Leney (LPA) 01427 676653
SITE NAME:	Gainsborough Town, Gainsborough		
SITE NAME: DESIGNATION:	Gainsborough Town, Gainsborough Conservation Area, 39 LBs	NEW ENTRY?:	No
		NEW ENTRY?: TREND:	No Improving

PRIORITY CATEGORIES

- Immediate risk of further rapid deterioration or loss of fabric; no
- solution agreed. Immediate risk of further rapid deterioration or loss of fabric; solution agreed but not yet implemented.
- C Slow decay; no solution agreed.
- Slow decay; solution agreed but F not yet implemented. D
- Under repair or in fair to good repair, but no user identified; or under threat of vacancy with no obvious new user (applicable only to buildings capable of beneficial
- Repair scheme in progress and (where applicable) end use or user identified; or functionally redundant buildings with new use agreed but not yet implemented.

NOTE Last year's priority category is shown in brackets (otherwise, New Entry is noted).

ABBREVIATIONS

Conservation Area Listed Building Local Planning Authority National Park LPA NP RPG Registered Park and Garden Scheduled Monument UA Unitary Authority
WHS World Heritage Site

NORTHAMPTONSHIRE

CORBY



© Historic England

SITE NAME Church of St Leonard, Rockingham, Rockingham Listed Place of Worship grade DESIGNATION: II*, SM, CA CONDITION: Poor PRIORITY CATEGORY: C (New entry) OWNER TYPE: Religious organisation

1286197

LIST ENTRY NUMBER:

LIST ENTRY NUMBER:

Church, of C13 origin. Rebuilt in 1660-70 after it was destroyed in the Civil War and then restored in the CI9. The church has suffered from structural movement and a more dramatic shift occurred in 2014. It is thought that the ground drainage system has collapsed. External defects to roof coverings and valley gutters, combined with defective rainwater goods, have led to water penetration internally and damage to the plasterwork. A Listed Places of Worship Roof Repairs grant was offered in 2016 which will address some of the work needed.

Contact: Jon Breckon 01604 735449

DAVENTRY



© Historic England

SITE NAME:	Old Church of St John the Baptist, Matton Lane, Boughton
DESIGNATION:	Scheduled Monument, LB grade II
CONDITION:	Poor
OCCUPANCY:	N/A
PRIORITY CATEGORY:	C (New entry)
OWNER TYPE:	Religious organisation
LIST ENTRY NUMBER:	1003894

A ruined church of Norman origin but the visible upstanding masonry to the nave, chancel and aisles is largely C14 and C15. The building lies close to the site of a well-known medieval fair from the middle of the CI4. The ruin has extensive ivy growth to most elevations and it appears that this is deep rooted within the masonry. Stonework has been displaced in more vulnerable areas. The site is isolated and is understood to be prone to antisocial behaviour. Historic England is considering a project development grant to look at options and longer term solutions for the site.

Contact: Amanda White 01572 737021



© Historic England

SITE NAME:	Dower House, Fawsley Park, Fawsley
DESIGNATION:	Scheduled Monument, LB grade II, RPG grade II*
CONDITION:	Poor
OCCUPANCY:	N/A
PRIORITY CATEGORY:	F(C)
OWNER TYPE:	Private

1003890

Former hunting lodge with watchtower of early C16, and extended soon afterwards to form a small H-plan Dower House. Of ironstone ashlar and brick, and identified by Pevsner as the earliest brick-built structure in Northamptonshire. There has been localised collapse of stonework to the north elevation and on-going structural concerns elsewhere. Repairs are being carried out under a Natural England stewardship scheme.

Contact: Tim Allen 01604 735460



© Historic England

SITE NAME:	Canal enclosure walls to north, Bridge Street, Lower Weedon, Weedon Bec
DESIGNATION:	Listed Building grade II*
CONDITION:	Poor
OCCUPANCY:	N/A
PRIORITY CATEGORY:	A (B)
OWNER TYPE:	Private
LIST ENTRY NUMBER:	1076513

Canal walls, early C19. Part of an extraordinary military complex built during the Napoleonic era. Brickwork is falling away, copings missing, damaged by vegetation growth, in need of repointing. Site underused for many years and in poor condition. Outline scheme for reuse of site agreed at Public Inquiry in 2000 but has never been implemented. The Weedon Depot complex was sold in early 2013 and the site is now home to various businesses. It is anticipated that a fabric condition survey will be prepared to inform priorities for action and establish costs for repair.

Contact: Ben Robinson 01604 735460

PRIORITY CATEGORIES

- Immediate risk of further rapid deterioration or loss of fabric; no
- solution agreed. Immediate risk of further rapid deterioration or loss of fabric: solution agreed but not yet implemented.
- Slow decay; no solution agreed.
- Slow decay; solution agreed but F not yet implemented.
- Under repair or in fair to good repair, but no user identified; or under threat of vacancy with no obvious new user (applicable only to buildings capable of beneficial
- Repair scheme in progress and (where applicable) end use or user identified; or functionally redundant buildings with new use agreed but not yet implemented.

Last year's priority category is shown in brackets (otherwise. New Entry is noted).

ABBREVIATIONS Conservation Area Listed Building Local Planning Authority National Park I PA ΝP Registered Park and Garden Scheduled Monument RPG Unitary Authority World Heritage Site



© Historic England

SITE NAME:	Canal enclosure walls to south, Weedon Bec
DESIGNATION:	Listed Building grade II*
CONDITION:	Poor
OCCUPANCY:	N/A
PRIORITY CATEGORY:	A (B)
OWNER TYPE:	Private

1281680

LIST ENTRY NUMBER:

LIST ENTRY NUMBER:

Canal walls, early C19. Part of an extraordinary military complex built during the Napoleonic era. Brickwork is falling away, copings missing, damaged by vegetation growth, in need of repointing. Site underused for many years and in poor condition. Outline scheme for reuse of site agreed at Public Inquiry in 2000 but has never been implemented. The Weedon Depot complex was sold in early 2013 and the site is now home to various businesses. It is anticipated that a fabric condition survey will be prepared to inform priorities for action and establish costs for repair.

Contact: Ben Robinson 01604 735460



© Historic England

SITE NAME:	Outer wall and north west bastion, Weedon Bec
DESIGNATION:	Listed Building grade II*
CONDITION:	Poor
OCCUPANCY:	N/A
PRIORITY CATEGORY:	A (A)
OWNER TYPE:	Private
LIST ENTRY NUMBER:	1076512

Defensive walls and bastions, early C19. Part of an extraordinary military complex built during the Napoleonic era. Brickwork is falling away, damaged by vegetation growth, in need of repointing. Site underused for many years and in poor condition. Outline scheme for reuse of site agreed at Public Inquiry in 2000 but has never been implemented. The Weedon Depot complex was sold in early 2013 and the site is now home to various businesses. It is anticipated that a fabric condition survey will be prepared to inform priorities for action and establish costs for repair.

Contact: Ben Robinson 01604 735460



© Historic England

SITE NAME:	Outer wall and south east bastion, Bridge Street, Lower Weedon, Weedon Bec
DESIGNATION:	Listed Building grade II*
CONDITION:	Poor
OCCUPANCY:	N/A
PRIORITY CATEGORY:	A (A)
OWNER TYPE:	Private

1342980

Defensive walls and bastions, early C19. Part of an extraordinary military complex built during the Napoleonic era. Site underused for many years and in poor condition. Ongoing deterioration of outer walls, vegetation growth, and failure of localised joints. Outline scheme for reuse of site agreed at Public Inquiry in 2000 but has never been implemented. The Weedon Depot complex was sold in early 2013 and the site is now home to various businesses. It is anticipated that a fabric condition survey will be prepared to inform priorities for action and establish costs for repair.

Contact: Ben Robinson 01604 735460



© Historic England

SITE NAME:	Outer walls and north east bastion, Bridge Street, Lower Weedon, Weedon Bec
DESIGNATION:	Listed Building grade II*
CONDITION:	Poor
OCCUPANCY:	N/A
PRIORITY CATEGORY:	A (A)
OWNER TYPE:	Private
LIST ENTRY NUMBER:	1281700

Defensive walls and bastions, early C19. Part of an extraordinary military complex built during the Napoleonic era. Site underused for many years and in poor condition. Ongoing deterioration of outer walls, vegetation growth, and failure of localised joints. Outline scheme for reuse of site agreed at Public Inquiry in 2000 but has never been implemented. The Weedon Depot complex was sold in early 2013 and the site is now home to various businesses. It is anticipated that a fabric condition survey will be prepared to inform priorities for action and establish costs for repair.

Contact: Ben Robinson 01604 735460



© Historic England

SITE NAME:	West lodge, Weedon Depot, Bridge Street, Lower Weedon, Weedon Bec
DESIGNATION:	Listed Building grade II*
CONDITION:	Fair
OCCUPANCY:	Part occupied/part in use
PRIORITY CATEGORY:	F (E)
OWNER TYPE:	Private

1203443

Lodge/gatehouse, early C19. Part of an extraordinary military complex built during the Napoleonic era. All structural repairs now complete and external steps reinstated. Building fully weathertight and in business use. Associated structures and surroundings not repaired and maintained.

Contact: Ben Robinson 01604 735460

PRIORITY CATEGORIES

- A Immediate risk of further rapid deterioration or loss of fabric; no solution agreed.
- solution agreed.

 B Immediate risk of further rapid deterioration or loss of fabric; solution agreed but not yet implemented.
- C Slow decay; no solution agreed.
- D Slow decay; solution agreed but F not yet implemented.

LIST ENTRY NUMBER:

- E Under repair or in fair to good repair, but no user identified; or under threat of vacancy with no obvious new user (applicable only to buildings capable of beneficial use).
- Repair scheme in progress and (where applicable) end use or user identified; or functionally redundant buildings with new use agreed but not yet implemented.

NOTE Last year's priority category is shown in brackets (otherwise, New Entry is noted).

ABBREVIATIONS CA Conservation Area LB Listed Building LPA Local Planning Authority NP National Park RPG Registered Park and Garden SM Scheduled Monument UA Unitary Authority WHS World Heritage Site



© Historic England

ITE NAME:	Gate arch south of south front
	of Manor House, Winwick
	Manor, Winwick

DESIGNATION: Listed Building grade II*

condition: Fair

OCCUPANCY: N/A

PRIORITY CATEGORY: D (D)

OWNER TYPE: Private

LIST ENTRY NUMBER: | 27896 |

LIST ENTRY NUMBER:

Gate arch, early C17. Some open joints and stonework decay. There is a gradual loss of decorative details from natural erosion. Repairs planned but not yet implemented.

Contact: Jon Breckon 01604 735449



© Historic England

SITE NAME:	Church of All Saints, Church Lane, Clipston
DESIGNATION:	Listed Place of Worship grade I
CONDITION:	Very bad
PRIORITY CATEGORY:	C (C)
OWNER TYPE:	Religious organisation

1067033

Early C13 church in ironstone and limestone with broach stone spire; contains monuments to the Buswells. The tower was rebuilt in the restoration of 1884-85. Aisled nave, the south aisle and vestry have tall three-light windows and plain glass. A C20 extension provides chapel, kitchen and WCs. The south aisle roof is leaking and external drainage is defective. The church is damp internally.

Contact: Penny Evans 01604 735415



© Historic England

SITE NAME:	Church of St Mary, Fawsley
DESIGNATION:	Listed Place of Worship grade I, RPG grade II*
CONDITION:	Poor
PRIORITY CATEGORY:	C (New entry)
OWNER TYPE:	Religious organisation
LIST ENTRY NUMBER	1343552

Medieval church, C13 and C14 origins, with a chancel rebuilt in 1690. The church, containing many fine monuments to the Knightleys, is set within Fawsley landscaped park. The building has been the victim of heritage crime. The interior has suffered from water ingress. Temporary roof coverings are in place to the nave, chancel and south aisle but leaks persist. There are signs of slippage to the clay tiles of the south porch roof. A Listed Places of Worship Roof Repair grant has been offered in 2016 which will hopefully address the work needed.

Contact: Jon Breckon 01604 735449



© Historic England

SITE NAME:	Church of All Saints, Daventry Road, Norton
DESIGNATION:	Listed Place of Worship grade I
CONDITION:	Poor
PRIORITY CATEGORY:	C (C)
OWNER TYPE:	Religious organisation
LIST ENTRY NUMBER:	1076507

A large ironstone church whose tower dates from the C13; its C16 and C17 history is connected with Norton Hall which was demolished 1945. Internally a fine C18 threestorey west screen, as high as the nave, and many monuments. South aisle stained glass by Willement c1850. The condition of high level stonework is very bad; and below ground rainwater disposal is not functional and urgently needs repair. The condition of the windows is poor with broken glass and deteriorating stonework. The interior is damp.

Contact: Penny Evans 01604 735415



© Historic England

SITE NAME:	Church of St Peter and St Paul, Church Lane, Watford
DESIGNATION:	Listed Place of Worship grade I
CONDITION:	Very bad
PRIORITY CATEGORY:	A (C)
OWNER TYPE:	Religious organisation
LIST ENTRY NUMBER:	1077018

Church, possibly C14 origin with C15 and C18 work. Restored C19. Masonry is a combination of ironstone and sandstone and there is significant weathering of masonry and mortars. A Heritage Lottery Fund grant was awarded in December 2011 for urgent tower and some drainage repairs. This work was completed by late 2013 but further drainage, low level masonry repairs and chancel roof repairs are required. There is some damp internally and some areas of flooring may require specialist cleaning to remove algae. The church has been the victim of heritage crime

Contact: Jon Breckon 01604 735449

PRIORITY CATEGORIES

- A Immediate risk of further rapid deterioration or loss of fabric; no
- solution agreed.

 B Immediate risk of further rapid deterioration or loss of fabric; solution agreed but not yet implemented.
- C Slow decay; no solution agreed.
- Slow decay; solution agreed but F not yet implemented.

 F. Under repair or in fair to good.
- E Under repair or in fair to good repair, but no user identified; or under threat of vacancy with no obvious new user (applicable only to buildings capable of beneficial use).
- Repair scheme in progress and (where applicable) end use or user identified; or functionally redundant buildings with new use agreed but not yet implemented.

Last year's priority category is shown in brackets (otherwise, New Entry is noted).

ABBREVIATIONS CA Conservation Area LB Listed Building LPA Local Planning Authority NP National Park RPG Registered Park and Garden SM Scheduled Monument UA Unitary Authority WHS World Heritage Site



SITE NAME:	Church of St Mary, Woodford Halse, Woodford cum Membris
DESIGNATION:	Listed Place of Worship grade II*
CONDITION:	Poor
PRIORITY CATEGORY:	C (C)
OWNER TYPE:	Religious organisation
LIST ENTRY NUMBER:	1203286

Church, C13 origins, with some C15 work. Restored 1878. There is a temporary roof covering to the vestry. Flashings to the north aisle have become detached and there is evidence of water ingress internally. The south porch roof has numerous slipped slates. There are localised stonework defects. Drainage at ground level appears defective in places. A Listed Places of Worship Roof Repair grant has been offered in 2016 which will hopefully address the repair work.

Contact: Jon Breckon 01604 735449

© Historic England

SITE NAME:	Univallate hillfort 250m south and a bowl barro	w 300m south east of	Castle Dykes Farm, Farthingstone
DESIGNATION:	Scheduled Monument	LIST ENTRY NUMBER:	1018857
CONDITION:	Extensive significant problems	TREND:	Declining
PRINCIPAL VULNERABILITY:	Arable ploughing	NEW ENTRY?:	No
OWNER TYPE:	Private	CONTACT:	Ben Robinson 01604 735460
SITE NAME:	Two bowl barrows and a henge 600m east of M	fill Hill Farm, Naseby	
DESIGNATION:	Scheduled Monument	LIST ENTRY NUMBER:	1012148
CONDITION:	Extensive significant problems	TREND:	Declining
PRINCIPAL VULNERABILITY:	Arable ploughing	NEW ENTRY?:	No
OWNER TYPE:	Private	CONTACT:	Ben Robinson 01604 735460
SITE NAME:	Site of Bannaventa, Norton / Whilton		
DESIGNATION:	Scheduled Monument	LIST ENTRY NUMBER:	1003879
CONDITION:	Extensive significant problems	TREND:	Declining
PRINCIPAL VULNERABILITY:	Arable ploughing	NEW ENTRY?:	No
OWNER TYPE:	Private	CONTACT:	Ben Robinson 01604 735460

EAST NORTHAMPTONSHIRE



© Historic England

© Historic England

SITE NAME:	Apethorpe Palace, Apethorpe
DESIGNATION:	Listed Building grade I, RPG grade II
CONDITION:	Fair
OCCUPANCY:	Part occupied/part in use
PRIORITY CATEGORY:	E (E)
OWNER TYPE:	Private

Country house, late C15/early C17. Following Public Inquiry in 2004 the Secretary of State confirmed the Compulsory Purchase Order. Historic England took possession of the site in September 2004 and carried out a programme repairs over the following decade. The building was purchased by a private buyer in 2015. Intrusive former school buildings have been demolished and further repairs and renovations are planned. Public access for 50 days a year is managed by English Heritage.

LIST ENTRY NUMBER: 1040083 Contact: Dale Dishon 01604 735460



	SITE NAME:	Ashton Mill, Oundle Road, Ashton
	DESIGNATION:	Listed Building grade II*, CA
	CONDITION:	Fair
	OCCUPANCY:	Vacant/not in use
	PRIORITY CATEGORY:	C (C)
	OWNER TYPE:	Commercial company
	LIST ENTRY NUMBER:	1040278

Former water-powered corn mill, adapted circa 1900 to form electricity-generating and water-pumping station for the Ashton Estate. Housed the Dragonfly Museum until 2001, since unoccupied. Historic England grant aided localised urgent repairs of building fabric in 2014/15 and urgent mill machinery repairs in early 2016. The mill remains unused and it is for this reason the mill remains on the register.

Contact: Amanda White 01572 737021

PRIORITY CATEGORIES

- Immediate risk of further rapid deterioration or loss of fabric; no
- solution agreed. Immediate risk of further rapid deterioration or loss of fabric; solution agreed but not yet implemented.
- C Slow decay; no solution agreed.
- Slow decay; solution agreed but F not yet implemented.

- Under repair or in fair to good repair, but no user identified; or under threat of vacancy with no obvious new user (applicable only to buildings capable of beneficial
- Repair scheme in progress and (where applicable) end use or user identified; or functionally redundant buildings with new use agreed but not yet implemented.

Last year's priority category is shown in brackets (otherwise. New Entry is noted).

ABBREVIATIONS Conservation Area Listed Building Local Planning Authority National Park I PA ΝP Registered Park and Garden Scheduled Monument RPG Unitary Authority World Heritage Site

LIST ENTRY NUMBER:

LIST ENTRY NUMBER:

LIST ENTRY NUMBER:



© Historic England

SITE NAME:	Lilford Hall, Lilford-cum- Wigsthorpe
DESIGNATION:	Listed Building grade I
CONDITION:	Poor
OCCUPANCY:	Part occupied/part in use
PRIORITY CATEGORY:	C (C)
OWNER TYPE:	Private

1189554

Country house, 1635 and 1656, extended and altered in C18 by Henry Flitcroft and in C19 and early C20. The roof covering is in poor condition leading to water ingress and distress to the upper storeys. The front bays require structural attention. A schedule of urgent repairs has been identified but not implemented, and no long-term solution has been agreed.

Contact: Ben Robinson 01604 735460



© Historic England

SITE NAME:	Gates, gatepiers and attached screens approx 600m SE of south front of Drayton House, Drayton Road, Lowick
DESIGNATION:	Listed Building grade I, RPG grade I
CONDITION:	Poor
OCCUPANCY:	N/A
PRIORITY CATEGORY:	F (B)
OWNER TYPE:	Private

1040294

Early C18 gates, gate piers and screens for the Duchess of Norfolk. Ironwork had steadily deteriorated since circa 1900. The Estate took preventative action in circa 1970 by removing and storing the ironwork panels. Stone piers had suffered as a result of the expansion of internal ironwork. Historic England grant aided a small development project in 2013-14 and Natural England are grant aiding repairs.
These are currently underway and should be completed gates and screens reinstalled - in 2016.

Contact: Amanda White 01572 737021



© Historic England

SITE NAME:	Dovecote on site of manor house and gardens, Wakerley
DESIGNATION:	Scheduled Monument, part in LB grade II, CA
CONDITION:	Poor
OCCUPANCY:	N/A
PRIORITY CATEGORY:	A (A)
OWNER TYPE:	Other not for profit group

Roofless ruin of rectangular stone dovecote, C16-C18. Stone nesting boxes with alighting steps inside. Partial collapse of the internal east wall nesting boxes has occurred and the wall to the north has collapsed to a few courses above ground level. There is evidence of structural instability to the south and east elevations. It is likely that livestock is contributing to the displacement of stonework. Positive discussions have been held with the agent about the need for repair and management.

Contact: Jon Breckon 01604 735449



© Historic England

SITE NAME:	Church of St Nicholas, Main Street, Bulwick
DESIGNATION:	Listed Place of Worship grade I, CA
CONDITION:	Poor
PRIORITY CATEGORY:	C (C)
OWNER TYPE:	Religious organisation
LIST ENTRY NUMBER:	1191576

1191576

1003626

Mainly C13 and C14 church, restored 1870 by Slater & Carpenter. Rainwater goods are in poor condition and many leak badly, with some sections broken. Maintenance or repair is urgently needed. Some gutters are blocked with grass and vegetation. External drainage and water dispersal in general is poor, with ineffective drainage channels contributing to dampness internally. Some evidence of leaks to the nave and south aisle roofs, and the chancel ridge is also letting in water. Sources of grant funding are being explored.

Contact: Jon Breckon 01604 735449



© Historic England

SITE NAME:	Church of St Mary and All Saints, Main Street, Fotheringhay
DESIGNATION:	Listed Place of Worship grade I, CA
CONDITION:	Poor
PRIORITY CATEGORY:	C (C)
OWNER TYPE:	Religious organisation
LIST ENTRY NUMBER:	1371944

The church is a fine example of Perpendicular architecture with a long historical association with Fotheringhay Castle and the House of York. The present church, started in the early C15, formed the western part of a much larger church and grouping of collegiate buildings which extended to the east and south of the site. The church is at risk from dampness and suffers from poor external ground drainage, deteriorating ageing coverings to all roofs and some disrepair to stonework. A first phase of repair work commenced in 2016.

Contact: Penny Evans 01604 735415

PRIORITY CATEGORIES

- Immediate risk of further rapid deterioration or loss of fabric; no
- solution agreed. Immediate risk of further rapid deterioration or loss of fabric: solution agreed but not yet implemented.
- Slow decay; no solution agreed.
- Slow decay; solution agreed but F not yet implemented.
- Under repair or in fair to good repair, but no user identified; or under threat of vacancy with no obvious new user (applicable only to buildings capable of beneficial
- Repair scheme in progress and (where applicable) end use or user identified; or functionally redundant buildings with new use agreed but not yet implemented.

Last year's priority category is shown in brackets (otherwise,

New Entry is noted).

ABBREVIATIONS Conservation Area Listed Building Local Planning Authority National Park I PA ΝP Registered Park and Garden Scheduled Monument RPG Unitary Authority World Heritage Site

CONDITION:

PRIORITY CATEGORY:



© Historic	England

SITE NAME:	Church of St Margaret, Luddington
DESIGNATION:	Listed Place of Worship grade II*
CONDITION:	Very bad
PRIORITY CATEGORY:	D (C)
OWNER TYPE:	Religious organisation

SITE NAME: Church of St Peter, Berrister Place, Raunds DESIGNATION: Listed Place of Worship grade I

Very bad

B (A)

1040228

OWNER TYPE: Religious organisation LIST ENTRY NUMBER: 1192206

© Historic England

C13 to C16 church in limestone. C13 west tower has broach spire, rebuilt in C19. C19 chancel has a slated roof. Some structural settlement has occurred to the chancel south side. Nave and south aisle roof coverings have reached the end of life and are leaking extensively. There are isolated slate failures. Rainwater goods and external drainage are also in poor condition. The interior is damp and rot is starting to appear in pews. Heritage Lottery Fund grant-aided repairs to commence in July 2016 and should be complete at the end of the year.

Contact: Amanda White 01572 737021

Large urban church of C12-C13 and C14 with important wall paintings. Restored C19. History of movement at the west end. Localised defects including poor rainwater disposal and flashings may have contributed. Some glass has been removed and set aside. The northwest corner of the north aisle has settled; local underpinning is required here and the south aisle requires tying. Monitoring suggests no significant on-going movement. A Heritage Lottery Fund grant was awarded to develop a repair project and tender invitations have been issued. Historic England has provided technical advice.

Contact: Amanda White 01572 737021

SITE NAME: Crow Hill Iron Age hillfort with associated Iron Age, Roman and Medieval settlements, Irthlingborough DESIGNATION: Scheduled Monument LIST ENTRY NUMBER: 1013267 CONDITION: Extensive significant problems PRINCIPAL VULNERABILITY: Arable ploughing OWNER TYPE: Private Roman villa, Little Addington DESIGNATION: Scheduled Monument LIST ENTRY NUMBER: 1003630 CONDITION: Extensive significant problems TREND: Declining PRINCIPAL VULNERABILITY: No OWNER TYPE: No OWNER TYPE: Private CONTACT: Ben Robinson 01604 735460				
CONDITION: Extensive significant problems PRINCIPAL VULNERABILITY: Arable ploughing OWNER TYPE: No CONTACT: Ben Robinson 01604 735460 SITE NAME: Roman villa, Little Addington DESIGNATION: Scheduled Monument CONDITION: Extensive significant problems PRINCIPAL VULNERABILITY: Arable ploughing NEW ENTRY?: No	SITE NAME:	Crow Hill Iron Age hillfort with associated Iron A	Age, Roman and Med	ieval settlements, Irthlingborough
PRINCIPAL VULNERABILITY: Arable ploughing NEW ENTRY?: No OWNER TYPE: Private CONTACT: Ben Robinson 01604 735460 SITE NAME: Roman villa, Little Addington DESIGNATION: Scheduled Monument LIST ENTRY NUMBER: 1003630 CONDITION: Extensive significant problems TREND: Declining PRINCIPAL VULNERABILITY: Arable ploughing NEW ENTRY?: No	DESIGNATION:	Scheduled Monument	LIST ENTRY NUMBER:	1013267
OWNER TYPE: Private CONTACT: Ben Robinson 01604 735460 SITE NAME: Roman villa, Little Addington DESIGNATION: Scheduled Monument LIST ENTRY NUMBER: 1003630 CONDITION: Extensive significant problems TREND: Declining PRINCIPAL VULNERABILITY: Arable ploughing NEW ENTRY?: No	CONDITION:	Extensive significant problems	TREND:	Declining
SITE NAME: Roman villa, Little Addington DESIGNATION: Scheduled Monument LIST ENTRY NUMBER: 1003630 CONDITION: Extensive significant problems TREND: Declining PRINCIPAL VULNERABILITY: Arable ploughing NEW ENTRY?: No	PRINCIPAL VULNERABILITY:	Arable ploughing	NEW ENTRY?:	No
DESIGNATION: Scheduled Monument LIST ENTRY NUMBER: 1003630 CONDITION: Extensive significant problems PRINCIPAL VULNERABILITY: Arable ploughing New Entry: No	OWNER TYPE:	Private	CONTACT:	Ben Robinson 01604 735460
CONDITION: Extensive significant problems TREND: Declining PRINCIPAL VULNERABILITY: Arable ploughing NEW ENTRY?: No	SITE NAME:	Roman villa, Little Addington		
PRINCIPAL VULNERABILITY: Arable ploughing NEW ENTRY?: No	DESIGNATION:	Scheduled Monument	LIST ENTRY NUMBER:	1003630
, ,	CONDITION:	Extensive significant problems	TREND:	Declining
OWNER TYPE: CONTACT: Ben Robinson 01604 735460	PRINCIPAL VULNERABILITY:	Arable ploughing	NEW ENTRY?:	No

KETTERING



© Historic England

SITE NAME:	Dovecote, circa 160 metres north east of Newton Field Centre, Newton and Little Oakley
DESIGNATION:	Listed Building grade I, SM
CONDITION:	Poor
OCCUPANCY:	Vacant/not in use
PRIORITY CATEGORY:	C (C)
OWNER TYPE:	Private
LIST ENTRY NUMBER:	1192042

An exceptionally large late C16/early C17 dovecote of squared coursed limestone, closely laid in tight courses, with stone slate roof and hipped lanterns. Central coping ornamented with Tresham trefoils. Two low round-headed and chamfered doors; one retains its heavy double-rebated door. Interior has around 2000 nesting boxes in two separate lofty chambers. Masonry is generally in fair/good order albeit there are a few isolated missing stones. Roof slates and lanterns are in poor condition. Some patch roof repairs undertaken in 2015 but re-roofing is required.

Contact: Ben Robinson 01604 735460

PRIORITY CATEGORIES

- Immediate risk of further rapid deterioration or loss of fabric; no
- solution agreed. Immediate risk of further rapid deterioration or loss of fabric; solution agreed but not yet implemented.
- Slow decay; no solution agreed.
- Under repair or in fair to good repair, but no user identified; or under threat of vacancy with no obvious new user (applicable only to buildings capable of beneficial
- Repair scheme in progress and (where applicable) end use or user identified; or functionally redundant buildings with new use agreed but not yet implemented.

Last year's priority category is shown in brackets (otherwise. New Entry is noted).

ABBREVIATIONS

Conservation Area Listed Building Local Planning Authority National Park I PA ΝP Registered Park and Garden Scheduled Monument RPG Unitary Authority World Heritage Site

NORTHAMPTON



© Historic England

SITE NAME: 8, 8a, 9 and 9a, George Row DESIGNATION: Listed Building grade II*, CA CONDITION: Poor OCCUPANCY: Occupied/in use PRIORITY CATEGORY: C (C) OWNER TYPE: Private

1039667

The Northampton & County Club occupies one of the town's most important buildings; its medieval vaulted stone cellars a survivor of the Great Fire of Northampton of 1675. Extended in C18 to form Northampton's first Infirmary. There is a fine C17 staircase and ceiling and an almost intact C19 billiards room. The Club building suffers from cumulative alterations, under-use and lack of repair, especially to its rear C18 stone elevations. Condition survey and options appraisal completed with Historic England funding in 2014. Repair options under discussion.

Contact: Ben Robinson 01604 735460

	 4	i.	
no.T			

© Historic England

SITE NAME:	Delapre Abbey, Northampton
DESIGNATION:	Listed Building grade II*, RB, CA
CONDITION:	Poor
OCCUPANCY:	Vacant/not in use
PRIORITY CATEGORY:	F (E)
OWNER TYPE:	Local authority
LIST ENTRY NUMBER:	1039791

House incorporating remains of medieval abbey, C16 and C17, within registered battlefield and public park. Areas of stone erosion to ashlar dressings, poor pointing, most window frames in need of repair and rusty rainwater goods. Several roofs were in very poor condition. Historic England grant-aided works for urgently necessary repairs to the roofs have been completed. The Heritage Lottery Fund Stage 2 works are in advanced stages, to convert Delapre into a heritage attraction. This will secure repair and enhancement work to the south range as the first phase.

Contact: Dale Dishon 01604 735460

SITE NAME:	Multivallate hillfort at Hunsbury Hill		
DESIGNATION:	Scheduled Monument	LIST ENTRY NUMBER:	1012150
CONDITION:	Extensive significant problems	TREND:	Declining
PRINCIPAL VULNERABILITY:	Scrub/tree growth	NEW ENTRY?:	No
OWNER TYPE:	Local authority	CONTACT:	Ben Robinson 01604 735460
SITE NAME:	St Crispin Hospital, Upton, Upton		
DESIGNATION:	Conservation Area, 2 LBs	NEW ENTRY?:	No
CONDITION:	Very bad	TREND:	Deteriorating significantly
VULNERABILITY:	Medium	CONTACT:	Anne Ross (LPA) 01604 837787

SOUTH NORTHAMPTONSHIRE



© Historic England

SITE NAME:	Terrace gardens, Castle Ashby Park, Castle Ashby
DESIGNATION:	Listed Building grade II*, RPG grade I, CA
CONDITION:	Very bad
OCCUPANCY:	N/A
PRIORITY CATEGORY:	A (A)
OWNER TYPE:	Private

Terraced gardens, 1864, to north and east of Castle Ashby House. Designed by WB Thomas with decorated Blashfield terracotta balustrading and other features. Balustrade in very poor state and has largely been dismantled or lost. Large sections of replacement with Jesmonite artificial replica. End bastion section and fountains still intact.

LIST ENTRY NUMBER: 1189676 Contact: Ben Robinson 01604 735460



© Historic England Archive

SITE NAME:	Astwell Castle Farm (Gatehouse Tower), Helmdon
DESIGNATION:	Scheduled Monument
CONDITION:	Poor
OCCUPANCY:	Vacant/not in use
PRIORITY CATEGORY:	B (New entry)
OWNER TYPE:	Private
LIST ENTRY NUMBER:	1003902

The three storey gatehouse tower with stair and garderobe turrets originally formed the east range of a moated courtyard house and now represents the sole standing remains of the C15 house incorporated into an early Č17 manor house. A condition survey has identified the level of intervention required to repair structural defects including significant cracking in the tower.

Contact: Helen Woodhouse 01604 735460

PRIORITY CATEGORIES

- Immediate risk of further rapid deterioration or loss of fabric; no
- solution agreed. Immediate risk of further rapid deterioration or loss of fabric; solution agreed but not yet implemented.
- Slow decay; no solution agreed.
- Slow decay; solution agreed but F not yet implemented.
- Under repair or in fair to good repair, but no user identified; or under threat of vacancy with no obvious new user (applicable only to buildings capable of beneficial
- Repair scheme in progress and (where applicable) end use or user identified; or functionally redundant buildings with new use agreed but not yet implemented.

Last year's priority category is shown in brackets (otherwise. New Entry is noted).

ABBREVIATIONS

Conservation Area Listed Building Local Planning Authority National Park I PA ΝP Registered Park and Garden Scheduled Monument RPG Unitary Authority World Heritage Site



© Historic England

SITE NAME:	Church of St Mary, Horton
DESIGNATION:	Listed Building grade II*
CONDITION:	Poor
OCCUPANCY:	Vacant/not in use
PRIORITY CATEGORY:	C (C)
OWNER TYPE:	Religious organisation

1190174

Former church, C13 and C14 fabric, repaired and altered c1720 at the expense of the Earl of Halifax. There is a known history of seasonal structural movement, and internal plasterwork has fallen as a result. Rainwater goods are in very bad condition. There are areas of poor stonework, such as to the tower and areas affected by leaking gutters. The chancel roof covering is in poor condition, with slipped and missing slates. The building is being marketed as a residential property by the Church Commissioners.

Contact: Jon Breckon 01604 735449



STE NAME:

Stable block and outbuildings at Wakefield Lodge, Potterspury

DESIGNATION:

Listed Building grade II*

CONDITION:

Poor

OCCUPANCY:

Part occupied/part in use

PRIORITY CATEGORY:

D (E)

OWNER TYPE:

Private

LIST ENTRY NUMBER

Stable block, outbuildings and attached walls and gate piers. Mid C18. The building was re-roofed and is watertight but some maintenance works are required to the exterior, including rainwater pipes and repointing of brickwork. The interior is still in poor condition and requires maintenance.

© Historic England

© Historic England

England LIST ENTRY NUMBER: | 190683

Contact: Jon Breckon 01604 735449



SITE NAME:	Church of St John the Baptist, Church Road, Boddington
DESIGNATION:	Listed Place of Worship grade I
CONDITION:	Poor
PRIORITY CATEGORY:	C (C)
OWNER TYPE:	Religious organisation
LIST ENTRY NUMBER:	1041214

C13, C14 and C17 church, comprising aisled nave, chancel, south transept and C14 three-stage west tower, all of squared coursed ironstone. Square-headed windows to north and south and clerestories with reticulated, cusping and quatrefoil tracery. The four bay nave arcade has alternate round and octagonal piers. The nave roof of C19 has C14 corbels. Ground drainage is poor, church is damp internally. Hood moulds and other protective stonework are in poor condition; window tracery is spalling and needs conservation.

Contact: Penny Evans 01604 735415



SITE NAME:	Church of St Mary Magdalen, Castle Ashby Park, Castle Ashby, Castle Ashby
DESIGNATION:	Listed Place of Worship grade I, RPG grade I, CA
CONDITION:	Poor
PRIORITY CATEGORY:	C (New entry)
OWNER TYPE:	Religious organisation

Medieval church built in the C14 and C15, restored in 1869 by GE Street. The church lies within the grounds of Castle Ashby Park and the north and west sides of the church are not accessible from public rights of way. The church appears generally well- maintained but there are areas of weathered stonework, notably on the chancel and porch and some damp plaster work internally in the south aisle. The south aisle roof covering is failing and requires replacement.

© Historic England LIST ENTRY NUMBER: 1294095 Contact: Penny Evans 01604 735415



© Historic England

SITE NAME:	Church of St Mary the Virgin, Gayton
DESIGNATION:	Listed Place of Worship grade II*, CA
CONDITION:	Poor
PRIORITY CATEGORY:	C (New entry)
OWNER TYPE:	Religious organisation
LIST ENTRY NUMBER:	1041071

Ironstone parish church in village centre dating from C13; the base of the tower is Norman. Restored in 1827-28, by Reverend Dr Butler, a ceiling inserted and the interior was plastered; a further restoration in 1874 by E F Law, and 1881-83 by Matthew Holding when the upper stages of the tower were rebuilt. The nave roof needs re-covering and repairs to rainwater disposal are needed.

Contact: Penny Evans 01604 735415

PRIORITY CATEGORIES

- A Immediate risk of further rapid deterioration or loss of fabric; no
- solution agreed.

 B Immediate risk of further rapid deterioration or loss of fabric; solution agreed but not yet implemented.
- C Slow decay; no solution agreed.
- Slow decay; solution agreed but F not yet implemented.
- E Under repair or in fair to good repair, but no user identified; or under threat of vacancy with no obvious new user (applicable only to buildings capable of beneficial use).
- Repair scheme in progress and (where applicable) end use or user identified; or functionally redundant buildings with new use agreed but not yet implemented.

Last year's priority category is shown in brackets (otherwise, New Entry is noted).

ABBREVIATIONS

CA Conservation Area
LB Listed Building
LPA Local Planning Authority
NP National Park
RPG Registered Park and Garden
SM Scheduled Monument
UA Unitary Authority
WHS World Heritage Site



© Historic England

SITE NAME:	Church of All Saints, Church Lane, Middleton Cheney
DESIGNATION:	Listed Place of Worship grade I, CA
CONDITION:	Poor
PRIORITY CATEGORY:	C (C)
OWNER TYPE:	Religious organisation

1371514

funding to tackle the repairs. Contact: Jon Breckon 01604 735449

SITE NAME:	Church of St Andrew, High Street, Yardley Hastings
DESIGNATION:	Listed Place of Worship grade II*, CA
CONDITION:	Very bad
PRIORITY CATEGORY:	C (New entry)
OWNER TYPE:	Religious organisation

A lofty church with short early C13 west tower and C14 arcades. Under restoration 1883-8 the chancel, both aisles and south porch were rebuilt. The nave and north aisle roof coverings are failing, admitting rainwater to the interior. High level parapet stonework is unstable and some pieces have been taken down for safekeeping.

A large parish church, C14 with a Perpendicular tower, restored in 1865 by GG Scott. There are signs internally that the nave and chancel roofs are leaking; water staining is evident and is damaging the painted scheme, designed by William Morris. Rainwater goods are in poor condition generally. Some downpipes are heavily rusted, and stonework behind leaking hoppers and pipes has markedly deteriorated. The church has plans to apply for grant

LIST ENTRY NUMBER: 1041535 Contact: Penny Evans 01604 735415 © Historic England

SITE NAME:	Roman villa, Chipping Warden and Edgcote		
DESIGNATION:	Scheduled Monument	LIST ENTRY NUMBER:	1006616
CONDITION:	Generally satisfactory but with significant localised problems	TREND:	Improving
PRINCIPAL VULNERABILITY:	Development requiring planning permission	NEW ENTRY?:	No
OWNER TYPE:	Private	CONTACT:	Ben Robinson 01604 735460
SITE NAME:	Roman villa south east of Cosgrove Hall, Cosgrove	!	
DESIGNATION:	Scheduled Monument, part in CA	LIST ENTRY NUMBER:	1003874
CONDITION:	Extensive significant problems	TREND:	Declining
PRINCIPAL VULNERABILITY:	Arable ploughing	NEW ENTRY?:	No
OWNER TYPE:	Private	CONTACT:	Ben Robinson 01604 735460
SITE NAME:	Roman villa north of Road Hill Farm, Harpole		
DESIGNATION:	Scheduled Monument	LIST ENTRY NUMBER:	1003901
CONDITION:	Extensive significant problems	TREND:	Declining
PRINCIPAL VULNERABILITY:	Arable ploughing	NEW ENTRY?:	No
OWNER TYPE:	Private	CONTACT:	Ben Robinson 01604 735460
SITE NAME:	Roman villa south east of Stokegap Lodge, Stoke B	ruerne	
DESIGNATION:	Scheduled Monument	LIST ENTRY NUMBER:	1003878
CONDITION:	Extensive significant problems	TREND:	Declining
PRINCIPAL VULNERABILITY:	Arable ploughing	NEW ENTRY?:	No
OWNER TYPE:	Private	CONTACT:	Ben Robinson 01604 735460
SITE NAME:	Sulgrave bowl barrow, Sulgrave		
DESIGNATION:	Scheduled Monument	LIST ENTRY NUMBER:	1010248
CONDITION:	Generally unsatisfactory with major localised problems	TREND:	Declining
PRINCIPAL VULNERABILITY:	Animal burrowing - moderate	NEW ENTRY?:	No
OWNER TYPE:	Private	CONTACT:	Ben Robinson 01604 735460

PRIORITY CATEGORIES

- Immediate risk of further rapid deterioration or loss of fabric; no
- solution agreed. Immediate risk of further rapid deterioration or loss of fabric; solution agreed but not yet implemented.
- C Slow decay; no solution agreed.
- Slow decay; solution agreed but F not yet implemented.
- Under repair or in fair to good repair, but no user identified; or under threat of vacancy with no obvious new user (applicable only to buildings capable of beneficial
- Repair scheme in progress and (where applicable) end use or user identified; or functionally redundant buildings with new use agreed but not yet implemented.

Last year's priority category is shown in brackets (otherwise, New Entry is noted).

ABBREVIATIONS

Conservation Area Listed Building Local Planning Authority National Park LPA ΝP Registered Park and Garden Scheduled Monument Unitary Authority World Heritage Site

SITE NAME: Former World War I National Filling Factory, Banbury, Warkworth			
DESIGNATION:	Scheduled Monument	LIST ENTRY NUMBER:	1409811
CONDITION:	Extensive significant problems	TREND:	Declining
PRINCIPAL VULNERABILITY:	Scrub/tree growth	NEW ENTRY?:	No
OWNER TYPE:	Private	CONTACT:	Ben Robinson 01604 735460

WELLINGBOROUGH



SITE NAME-Chester House, Higham Road, Irchester DESIGNATION: Listed Building grade II* CONDITION: Fair OCCUPANCY: Vacant/not in use PRIORITY CATEGORY: F (F) OWNER TYPE: Local authority

Farmhouse, late C17 and C18. It suffered a serious fire in May 2010, leading to complete loss of the roof and gutting of the interior. Repair of the roof and external envelope was completed in early 2013. A £4m Heritage Lottery Fund grant was awarded in July 2013 to develop the Chester Farm site (including SM and Grade II farm buildings) for heritage, education and commercial uses. Plans have been drawn up as part of a HLF Stage 2 grant to restore the interior of the house for use as a cafe, visitor centre and apartment, and are awaiting consent.

Contact: Dale Dishon 01604 735460

LIST ENTRY NUMBER: 1371729 © Historic England

SITE NAME:	Site revealed by aerial photography north o	f Easton Lodge, Easton Ma	udit
DESIGNATION:	Scheduled Monument	LIST ENTRY NUMBER:	1003876
CONDITION:	Extensive significant problems	TREND:	Declining
PRINCIPAL VULNERABILITY:	Arable ploughing	NEW ENTRY?:	No
OWNER TYPE:	Private	CONTACT:	Ben Robinson 01604 735460
SITE NAME:	Romano-British settlement and pottery kiln	s west of Ecton North Loc	dge, Ecton / Sywell
DESIGNATION:	Scheduled Monument	LIST ENTRY NUMBER:	1006636
CONDITION:	Extensive significant problems	TREND:	Declining
PRINCIPAL VULNERABILITY:	Arable ploughing	NEW ENTRY?:	No
OWNER TYPE:	Private	CONTACT:	Ben Robinson 01604 735460
SITE NAME:	Wellingborough Town Centre		
DESIGNATION:	Conservation Area	NEW ENTRY?:	No
CONDITION:	Poor	TREND:	Deteriorating
VULNERABILITY:	Low	CONTACT:	John Udall (LPA) 01933 231925

NORTH EAST LINCOLNSHIRE (UA)



© E.Ravenscroft/ENGIE/NELC

SITE NAME:	Grimsby Haven Lock and Dock Wall 58 metres Long adjoining to West, Lock Hill
DESIGNATION:	Listed Building grade II*
CONDITION:	Poor
OCCUPANCY:	Vacant/not in use
PRIORITY CATEGORY:	C (New entry)
OWNER TYPE:	Commercial company

1379856

Lock basin and quayside wall by John Rennie, built 1798/1799. This lock separated the tidal haven from the Humber estuary, creating the first dock at Grimsby. Vaulted dock walls were employed here; an innovative form of dock construction later replicated at Hull and Grimsby on a much larger scale. The lock and dock walls are now partly covered by spoil. Localised collapse, open joints, missing and broken bollards and railings signal the neglect suffered by this historic structure.

Contact: Ben Robinson 01604 735460

PRIORITY CATEGORIES

- Immediate risk of further rapid deterioration or loss of fabric; no
- solution agreed. Immediate risk of further rapid deterioration or loss of fabric; solution agreed but not yet implemented.
- C Slow decay; no solution agreed.
- Slow decay; solution agreed but F not yet implemented.

LIST ENTRY NUMBER:

- Under repair or in fair to good repair, but no user identified; or under threat of vacancy with no obvious new user (applicable only to buildings capable of beneficial
- Repair scheme in progress and (where applicable) end use or user identified; or functionally redundant buildings with new use agreed but not yet implemented.

Last year's priority category is shown in brackets (otherwise, New Entry is noted).

ABBREVIATIONS

Conservation Area Listed Building Local Planning Authority National Park I PA ΝP RPG Registered Park and Garden Scheduled Monument Unitary Authority World Heritage Site

LIST ENTRY NUMBER:



© Historic England

SITE NAME:	The Grimsby Ice Factory, Gorton Street, Grimsby
DESIGNATION:	Listed Building grade II*
CONDITION:	Very bad
OCCUPANCY:	Vacant/not in use
PRIORITY CATEGORY:	A (A)
OWNER TYPE:	Commercial company

1379842

Ice production works dating from 1900-1910 with later additions and alterations. The Ice Factory served the Grimsby fishing fleet, facilitating its development and international renown during the C20. The factory closed in 1990. It is thought that this is the earliest surviving ice factory in Britain, and the sole survivor from this period to retain its machinery. The loss of roof coverings and the security of openings are of particular concern. The interior, including extensive wooden floors and machinery, has been exposed to increasing levels of weather damage and bird infestation.

Contact: Ben Robinson 01604 735460



© Historic England Archive

SITE NAME:	Church of Saint Margaret, Barton Street, Hawerby cum Beesby
DESIGNATION:	Listed Building grade II*
CONDITION:	Very bad
OCCUPANCY:	Vacant/not in use
PRIORITY CATEGORY:	F(D)
OWNER TYPE:	Private

1310283

Former parish church. C12, C13 and C17 with mid C19 restorations. Empty and disused since closed in 1978. Suffering from neglect, with localised collapses of walling. Scaffold propping and a temporary roof have been erected. Grant offered towards full repair and repairs are underway.

Contact: Giles Proctor 01904 601981



© E.Ravenscroft/ENGIE/NELC

SITE NAME:	Former Heavy Anti-Aircraft Gun Site, Keelby Road, Stallingborough
DESIGNATION:	Listed Building grade II*
CONDITION:	Very bad
OCCUPANCY:	Vacant/not in use
PRIORITY CATEGORY:	C (New entry)
OWNER TYPE:	Private

Second World War and early post-War Heavy Anti-Aircraft gun site. One of only six of the surviving 5.25 inch HAA sites known nationally. The site is overgrown and suffers from vandalism. The condition of the structures is declining.

LIST ENTRY NUMBER: 1403222 Contact: Ben Robinson 01604 735460

SITE NAME:	Civil War earthwork fort 350m north east of Wall	< Farm, Irby	
DESIGNATION:	Scheduled Monument	LIST ENTRY NUMBER:	1007735
CONDITION:	Generally satisfactory but with significant localised problems	TREND:	Declining
PRINCIPAL VULNERABILITY:	Scrub/tree growth	NEW ENTRY?:	No
OWNER TYPE:	Private	CONTACT:	Ben Robinson 01604 735460
SITE NAME:	Premonstratensian priory chapel 170m south west	of Priory Farm, W	est Ravendale
DESIGNATION:	Scheduled Monument, LB grade II	LIST ENTRY NUMBER:	1019867
CONDITION:	Generally unsatisfactory with major localised problems	TREND:	Declining
PRINCIPAL VULNERABILITY:	Arable clipping	NEW ENTRY?:	No
OWNER TYPE:	Private	CONTACT:	Ben Robinson 01604 735460
SITE NAME:	Central Area, Grimsby		
DESIGNATION:	Conservation Area, 23 LBs	NEW ENTRY?:	No
CONDITION:	Very bad	TREND:	No significant change
VULNERABILITY:	Medium	CONTACT:	Emilie Ravenscroft (LPA) 01472 324266

PRIORITY CATEGORIES

- Immediate risk of further rapid deterioration or loss of fabric; no
- solution agreed. Immediate risk of further rapid deterioration or loss of fabric; solution agreed but not yet implemented.
- C Slow decay; no solution agreed.
- Slow decay; solution agreed but F not yet implemented.
- Under repair or in fair to good repair, but no user identified; or under threat of vacancy with no obvious new user (applicable only to buildings capable of beneficial
- Repair scheme in progress and (where applicable) end use or user identified; or functionally redundant buildings with new use agreed but not yet implemented.

Last year's priority category is shown in brackets (otherwise, New Entry is noted).

ABBREVIATIONS

Conservation Area Listed Building Local Planning Authority National Park LPA ΝP RPG Registered Park and Garden Scheduled Monument Unitary Authority World Heritage Site

SITE NAME:	Central Sea Front, Cleethorpes		
DESIGNATION:	Conservation Area, 11 LBs	NEW ENTRY?:	No
CONDITION:	Very bad	TREND:	Improving
VULNERABILITY:	Low	CONTACT:	Emilie Ravenscroft (LPA) 01472 324266
SITE NAME:	Holme Hill, Grimsby		
DESIGNATION:	Conservation Area, 8 LBs	NEW ENTRY?:	No
CONDITION:	Very bad	TREND:	No significant change
VULNERABILITY:	Medium	CONTACT:	Emilie Ravenscroft (LPA) 01472 324266
SITE NAME:	Victoria Mills, Grimsby		
DESIGNATION:	Conservation Area, 3 LBs	NEW ENTRY?:	No
CONDITION:	Very bad	TREND:	No significant change
VULNERABILITY:	Medium	CONTACT:	Emilie Ravenscroft (LPA) 01472 324266
SITE NAME:	Wellow, Grimsby		
DESIGNATION:	Conservation Area, 26 LBs, RPG grade II*	NEW ENTRY?:	No
CONDITION:	Very bad	TREND:	Deteriorating
VULNERABILITY:	Medium	CONTACT:	Emilie Ravenscroft (LPA) 01472 324266

NORTH LINCOLNSHIRE (UA)



© Historic England Archive

Hibaldstow Mill and walls to mill pond and wheel race, Ings Lane, Hibaldstow Scheduled Monument and Listed DESIGNATION: Buildings - I grade II*; I grade II CONDITION: Fair OCCUPANCY: Part occupied/part in use

PRIORITY CATEGORY: C (C)

LIST ENTRY NUMBER: 1008528 and 1083709; 1162093

Private

Combined wind and watermill, 1802, by James Middleton of Hibaldstow. Some repairs undertaken, but further work required to both exterior and interior.

SITE NAME: Manor Farmhouse, East Halton Road, North Killingholme DESIGNATION: Listed Building grade II*, SM CONDITION: Very bad OCCUPANCY: Vacant/not in use

A (A)

Private

LIST ENTRY NUMBER: 1346854 © Historic England Archive

OWNER TYPE:

PRIORITY CATEGORY:

SITE NAME:

OWNER TYPE:

Medieval, C17 to C19 manor house on a scheduled moated site. Exceptional multi-period survival for this region. The roof was repaired in 1980, but little has been done since and the interior is propped with scaffolding. A feasibility study has been completed.

Contact: Ben Robinson 01604 735460

Contact: Ben Robinson 01604 735460

PRIORITY CATEGORIES

- Immediate risk of further rapid deterioration or loss of fabric; no
- solution agreed. Immediate risk of further rapid deterioration or loss of fabric; solution agreed but not yet implemented.
- C Slow decay; no solution agreed.
- Slow decay; solution agreed but F not yet implemented.
- Under repair or in fair to good repair, but no user identified; or under threat of vacancy with no obvious new user (applicable only to buildings capable of beneficial
- Repair scheme in progress and (where applicable) end use or user identified; or functionally redundant buildings with new use agreed but not yet implemented.

Last year's priority category is shown in brackets (otherwise, New Entry is noted).

ABBREVIATIONS

Conservation Area Listed Building Local Planning Authority National Park I PA ΝP RPG Registered Park and Garden Scheduled Monument Unitary Authority World Heritage Site



© Historic England

SITE NAME:	Church of St Andrew, St Andrews Street, Kirton in Lindsey
DESIGNATION:	Listed Place of Worship grade I, CA
CONDITION:	Poor
PRIORITY CATEGORY:	D (D)
OWNER TYPE:	Religious organisation

1083025

This is a large town church with a very substantial three-stage tower from the C13. Various public footpaths pass through the churchyard, including one at the foot of the tower. The stonework to the tower is eroded especially at the higher and exposed levels. There is a risk of frost damage and water ingress to the walls. Some of the shafts to the paired bell opening surrounds have fractured. There are missing protective hood moulds and string courses. Pigeon guano deposited in the tower gutters is blocking proper water disposal. A Heritage Lottery Fund grant is funding repairs in 2015-16.

Contact: Penny Evans 01604 735415



© Historic England

SITE NAME:	Church of the Holy Trinity, Temperance Avenue, Messingham
DESIGNATION:	Listed Place of Worship grade II*
CONDITION:	Very bad
PRIORITY CATEGORY:	D (New entry)
OWNER TYPE:	Religious organisation
LIST ENTRY NUMBER:	1346835

The church's external envelope has been largely rebuilt around its medieval core: the west tower in 1784 by Thomas Bell following collapse of the spire, the chancel, nave and aisles in 1817 to 1818 by Edward Wilson. The short elevations of the south aisle signal that at one time the aisle roof was dual pitched and a box gutter located at the foot of the clerestory. The main roofs all have low pitches and are covered in Westmorland slate, laid to diminishing courses; they are leaking and now require renewal. Interior plasterwork is damaged due to dampness, ground drainage also needs repair.

Contact: Penny Evans 01604 735415



© Historic England

SITE NAME:	Church of All Saints, Church Lane, Saxby All Saints
designation:	Listed Place of Worship grade II, CA
CONDITION:	Fair
PRIORITY CATEGORY:	C (F)
OWNER TYPE:	Religious organisation

1103702

Late C13 church rebuilt between 1845 and 1849 by George Gilbert Scott in the Decorated style, with tower rebuilt by Neville in 1873. Roofs repairs funded by the Heritage Lottery Fund Repair Grants for Places of Worship in 2013 are complete. A further phase of works is needed to repair the tower masonry.

Contact: Ben Robinson 01604 735460



© Historic England

SITE NAME:	Church of St Etheldreda, Coleby Road, West Halton
DESIGNATION:	Listed Place of Worship grade II*
CONDITION:	Poor
PRIORITY CATEGORY:	D (New entry)
OWNER TYPE:	Religious organisation
LICT ENITDY NILIMBED.	1270244

A small village church much rebuilt, reusing the medieval masonry, after a fire in 1692. Fowler's restoration in 1876 rebuilt the chancel. The steeply raked, late Georgian west gallery, supported on two iron columns, all intact, was added c1837. The church interior is damp. The nave urgently needs a properly designed, permanent roof covering. Areas of wall plaster internally are loose on key. The perimeter drainage appears blocked, with standing water in gullies.

Contact: Penny Evans 01604 735415



© Historic England

SITE IVALIE.	Side, Winterton
DESIGNATION:	Listed Place of Worship grade I, CA
CONDITION:	Poor
PRIORITY CATEGORY:	C (New entry)
OWNER TYPE:	Religious organisation
LIST ENTRY NUMBER:	1117004

Church of All Saints Church

The church dates from C11, the tower middle stage Anglo-Norman with C13 stage above. There was a restoration in 1867 to plans by GG Scott, and a reordering by CH Fowler in 1904. Further significant repairs date from c1950. A Heritage Lottery Fund Grant funded re-roofing and reordering in 2014-15. The masonry generally is local limestone rubble of poor quality, in need of repair and repointing. The tower is a concern as pieces have fallen onto the footpath and the newly slated roofs. The middle stages to the south elevation appear the worst affected. Below ground drainage needs replacement.

Contact: Penny Evans 01604 735415

PRIORITY CATEGORIES

- A Immediate risk of further rapid deterioration or loss of fabric; no
- solution agreed.

 B Immediate risk of further rapid deterioration or loss of fabric; solution agreed but not yet implemented.
- C Slow decay; no solution agreed.
- Slow decay; solution agreed but F not yet implemented.
- E Under repair or in fair to good repair, but no user identified; or under threat of vacancy with no obvious new user (applicable only to buildings capable of beneficial use).
- Repair scheme in progress and (where applicable) end use or user identified; or functionally redundant buildings with new use agreed but not yet implemented.

Last year's priority category is shown in brackets (otherwise, New Entry is noted).

ABBREVIATIONS

CA Conservation Area
LB Listed Building
LPA Local Planning Authority
NP National Park
RPG Registered Park and Garden
SM Scheduled Monument
UA Unitary Authority
WHS World Heritage Site

HERITAGE AT KISK 2016 / EAS	I MIDLANDS / NORTH LINCOLNSHIRE (UA)		
SITE NAME:	Money Field Roman site, Dragonby		
DESIGNATION:	Scheduled Monument	LIST ENTRY NUMBER:	1005224
CONDITION:	Extensive significant problems	TREND:	Declining
PRINCIPAL VULNERABILITY:	Arable ploughing	NEW ENTRY?:	No
OWNER TYPE:	Private	CONTACT:	Ben Robinson 01604 735460
SITE NAME:	Heavy Anti-aircraft gunsite 220m east of West M	arsh Cottage, Barrov	v upon Humber
DESIGNATION:	Scheduled Monument	LIST ENTRY NUMBER:	1020024
CONDITION:	Generally satisfactory but with minor localised problems	TREND:	Declining
PRINCIPAL VULNERABILITY:	Deterioration - in need of management	NEW ENTRY?:	No
OWNER TYPE:	Private	CONTACT:	Ben Robinson 01604 735460
SITE NAME:	Moated site 285m east of Castlethorpe House, B	roughton	
DESIGNATION:	Scheduled Monument	LIST ENTRY NUMBER:	1016429
CONDITION:	Generally unsatisfactory with major localised problems	TREND:	Declining
PRINCIPAL VULNERABILITY:	Drainage/dewatering	NEW ENTRY?:	No
OWNER TYPE:	Private	CONTACT:	Ben Robinson 01604 735460
SITE NAME:	Yarborough Camp large univallate hillfort, Croxt	on	
DESIGNATION:	Scheduled Monument	LIST ENTRY NUMBER:	1016427
CONDITION:	Generally unsatisfactory with major localised problems	TREND:	Declining
PRINCIPAL VULNERABILITY:	Scrub/tree growth	NEW ENTRY?:	No
OWNER TYPE:	Private	CONTACT:	Ben Robinson 01604 735460
SITE NAME:	Romano-British settlement near Staniwells Farm,	Hibaldstow	
DESIGNATION:	Scheduled Monument	LIST ENTRY NUMBER:	1005221
CONDITION:	Extensive significant problems	TREND:	Declining
PRINCIPAL VULNERABILITY:	Arable ploughing	NEW ENTRY?:	No
OWNER TYPE:	Private	CONTACT:	Ben Robinson 01604 735460
SITE NAME:	Roman settlement, Kirmington		
DESIGNATION:	Scheduled Monument	LIST ENTRY NUMBER:	1005206
CONDITION:	Extensive significant problems	TREND:	Declining
PRINCIPAL VULNERABILITY:	Metal detecting - unlicensed	NEW ENTRY?:	No
OWNER TYPE:	Private	CONTACT:	Ben Robinson 01604 735460
SITE NAME:	Romano-British villa at Mount Pleasant Farm, Kir	ton in Lindsey	
DESIGNATION:	Scheduled Monument	LIST ENTRY NUMBER:	1013627
CONDITION:	Extensive significant problems	TREND:	Declining
PRINCIPAL VULNERABILITY:	Arable ploughing	NEW ENTRY?:	No
OWNER TYPE:	Private	CONTACT:	Ben Robinson 01604 735460

PRIORITY CATEGORIES

- Immediate risk of further rapid deterioration or loss of fabric; no
- solution agreed. Immediate risk of further rapid deterioration or loss of fabric; solution agreed but not yet
- implemented.

 C Slow decay; no solution agreed.
- D Slow decay; solution agreed but F not yet implemented.

 E Under repair or in fair to good repair, but no user identified; or under threat of vacancy with no obvious new user (applicable only to buildings capable of beneficial use) use).

Repair scheme in progress and (where applicable) end use or user identified; or functionally redundant buildings with new use agreed but not yet implemented.

NOTE Last year's priority category is shown in brackets (otherwise, New Entry is noted).

ABBREVIATIONS

CA Conservation Area Listed Building LPA Local Planning Author NP National Park RPG Registered Park and G SM Scheduled Monumen UA Unitary Authority WHS World Heritage Site Conservation Area Listed Building Local Planning Authority National Park Registered Park and Garden Scheduled Monument

	T MIDLANDS / NORTH LINCOLNSHIRE (UA)		
SITE NAME:	North Garth moated site and associated enclosure	s, North Killingholi	me
DESIGNATION:	Scheduled Monument	LIST ENTRY NUMBER:	1007815
CONDITION:	Generally satisfactory but with significant localised problems	TREND:	Declining
PRINCIPAL VULNERABILITY:	Drainage/dewatering	NEW ENTRY?:	No
OWNER TYPE:	Private	CONTACT:	Ben Robinson 01604 735460
ITE NAME:	Kinaird motte and bailey castle, Owston Ferry		
DESIGNATION:	Scheduled Monument	LIST ENTRY NUMBER:	1017556
CONDITION:	Generally satisfactory but with significant localised problems	TREND:	Declining
PRINCIPAL VULNERABILITY:	Scrub/tree growth	NEW ENTRY?:	No
OWNER TYPE:	Private	CONTACT:	Ben Robinson 01604 735460
ITE NAME:	Old Winteringham Roman settlement, Winteringha	ım	
DESIGNATION:	Scheduled Monument	LIST ENTRY NUMBER:	1005243
CONDITION:	Extensive significant problems	TREND:	Declining
PRINCIPAL VULNERABILITY:	Arable ploughing	NEW ENTRY?:	No
OWNER TYPE:	Private	CONTACT:	Ben Robinson 01604 735460
ITE NAME:	Howe Hill bowl barrow, Wootton		
DESIGNATION:	Scheduled Monument	LIST ENTRY NUMBER:	1009346
CONDITION:	Generally unsatisfactory with major localised problems	TREND:	Declining
PRINCIPAL VULNERABILITY:	Arable clipping	NEW ENTRY?:	No
OWNER TYPE:	Private	CONTACT:	Ben Robinson 01604 735460
ITE NAME:	Roman site 400yds (370m) north east of Worlaby (Church, Worlaby	
DESIGNATION:	Scheduled Monument	LIST ENTRY NUMBER:	1005233
CONDITION:	Extensive significant problems	TREND:	Declining
PRINCIPAL VULNERABILITY:	Arable ploughing	NEW ENTRY?:	No
OWNER TYPE:	Private	CONTACT:	Ben Robinson 01604 735460
SITE NAME:	Crowle		
DESIGNATION:	Conservation Area, 14 LBs	NEW ENTRY?:	No
CONDITION:	Very bad	TREND:	Improving
VULNERABILITY:	Low	CONTACT:	lan Goldthorpe (LPA) 01724 29739
ITE NAME:	Winterton		
DESIGNATION:	Conservation Area, 25 LBs	NEW ENTRY?:	No
CONDITION:	Poor	TREND:	Deteriorating
/ULNERABILITY:	Medium	CONTACT:	lan Goldthorpe (LPA) 01724 29739

PRIORITY CATEGORIES

- Immediate risk of further rapid deterioration or loss of fabric; no
- B Immediate risk of further rapid deterioration or loss of fabric; solution agreed but not yet implemented.

 C Slow decay; no solution agreed.

- D Slow decay; solution agreed but not yet implemented.

 E Under repair or in fair to good repair, but no user identified; or under threat of vacancy with no obvious new user (applicable only to buildings capable of beneficial use) use).

Repair scheme in progress and (where applicable) end use or user identified; or functionally redundant buildings with new use agreed but not yet implemented.

NOTE Last year's priority category is shown in brackets (otherwise, New Entry is noted).

ABBREVIATIONS

CA Conservation Area Listed Building LPA Local Planning Author NP National Park RPG Registered Park and G SM Scheduled Monumen UA Unitary Authority WHS World Heritage Site Conservation Area Listed Building Local Planning Authority National Park Registered Park and Garden Scheduled Monument

NOTTINGHAM, CITY OF (UA)



© Historic England

SITE NAME:	Bromley House, 13, 14 and 15, Angel Row
DESIGNATION:	Listed Building grade II*, CA
CONDITION:	Poor
OCCUPANCY:	Occupied/in use
PRIORITY CATEGORY:	C (New entry)

Charity (heritage)

LIST ENTRY NUMBER: 1246247

OWNER TYPE:

Built in 1752 for George Smith, banker and grandson of the founder of Smith's Bank, this former Georgian town house was converted to a subscription library in 1822. It remains in use as an independent library to this day. The building includes one of the earliest commercial photographic studios in the country. The building has suffered from water ingress for a long period of time due to a complicated rainwater management system. Roof coverings are in need of repair. Grant funding is being sought to address fabric defects to protect the important collections inside, and improve access.

Contact: Eilis Scott 01629 653848



© Historic England

SITE NAME:	Church of Holy Trinity, Church Street, Nottingham
DESIGNATION:	Listed Place of Worship grade II*, CA
CONDITION:	Poor
PRIORITY CATEGORY:	F (B)
OWNER TYPE:	Religious organisation
LIST ENTRY NUMBER:	1247151

Church, built in 1841-2 in the Early English style, which lies at the heart of the New Lenton conservation area west of Nottingham City Centre. By 2014 nave and aisle slating was in poor condition. There was visible water damage to high level plaster and discolouration of roof trusses consistent with significant timber decay. The height and inaccessibility of roof slopes makes routine maintenance very difficult and has allowed minor defects to remain unrepaired. The Heritage Lottery Fund grant-aided an initial phase of repairs in 2015. A second grant-aided phase of work will be completed soon.

Contact: Amanda White 01572 737021



© Historic England

SITE NAME:	Church of St Mary, High Pavement, Nottingham
DESIGNATION:	Listed Place of Worship grade I, CA
CONDITION:	Poor
PRIORITY CATEGORY:	B (B)
OWNER TYPE:	Religious organisation
LIST ENTRY NUMBER:	1342118

Urban parish church, built to a grand scale. Mostly C15 with a later phase of Victorian restoration by George Gilbert Scott. There are several areas where routine masonry repair work is becoming urgent. In addition, several roofs require repair and the rainwater disposal system is in need of attention to prevent water ingress and decay. A Grant for Places of Worship was offered by the Heritage Lottery Fund enabling the nave roof covering to be repaired.

Contact: Ben Robinson 01604 735460



© Historic England

SITE NAME:	Church of St Peter, St Peter's Gate, Nottingham
DESIGNATION:	Listed Place of Worship grade I, CA
CONDITION:	Poor
PRIORITY CATEGORY:	C (New entry)
OWNER TYPE:	Religious organisation

1255013

A large church in the heart of the city of Nottingham. C12 origins though mainly CI5 in date with some CI3 and CI4 work. Later C19 and C20 additions. The nave and south aisle roof coverings are letting in rainwater despite numerous and extensive patch repairs. New roof coverings are needed. The slated chancel roof is showing signs of slippage and requires repair. Grant fund sources are being explored.

Contact: Jon Breckon 01604 735449

SITE NAME:	Alfreton Road/Gamble Street, Nottingham		
DESIGNATION:	Conservation Area, 2 LBs	NEW ENTRY?:	No
CONDITION:	Very bad	TREND:	Improving
VULNERABILITY:	Medium	CONTACT:	Thomas Street (LPA) 0115 8764149
SITE NAME:	Canning Circus, Nottingham		
SITE NAME: DESIGNATION:	Canning Circus, Nottingham Conservation Area, 25 LBs, RPG grade II	NEW ENTRY?:	No
		NEW ENTRY?: TREND:	No Deteriorating
DESIGNATION:	Conservation Area, 25 LBs, RPG grade II		

PRIORITY CATEGORIES

- Immediate risk of further rapid deterioration or loss of fabric; no
- solution agreed. Immediate risk of further rapid deterioration or loss of fabric; solution agreed but not yet implemented.
- Slow decay; no solution agreed.
- Slow decay; solution agreed but F not yet implemented.

LIST ENTRY NUMBER:

- Under repair or in fair to good repair, but no user identified; or under threat of vacancy with no obvious new user (applicable only to buildings capable of beneficial
- Repair scheme in progress and (where applicable) end use or user identified; or functionally redundant buildings with new use agreed but not yet implemented.

Last year's priority category is shown in brackets (otherwise. New Entry is noted).

ABBREVIATIONS

Conservation Area Listed Building Local Planning Authority National Park I PA ΝP Registered Park and Garden Scheduled Monument RPG Unitary Authority World Heritage Site

	E ST THE BUNDS / NOTTH OFFICE (OA)		
SITE NAME:	Hine Hall, Nottingham		
DESIGNATION:	Conservation Area	NEW ENTRY?:	No
CONDITION:	Poor	TREND:	Deteriorating
vulnerability:	Low	CONTACT:	Thomas Street (LPA) 0115 8764149
SITE NAME:	Mapperley Hospital, Nottingham		
DESIGNATION:	Conservation Area, LB grade II	NEW ENTRY?:	No
CONDITION:	Very bad	TREND:	Improving
VULNERABILITY:	Low	CONTACT:	Thomas Street (LPA) 0115 8764149
SITE NAME:	New Lenton, Nottingham		
DESIGNATION:	Conservation Area, 8 LBs	NEW ENTRY?:	No
CONDITION:	Very bad	TREND:	Deteriorating
/ULNERABILITY:	Low	CONTACT:	Thomas Street (LPA) 0115 8764149
SITE NAME:	Nottingham Canal, Nottingham		
DESIGNATION:	Conservation Area, 8 LBs	NEW ENTRY?:	No
CONDITION:	Very bad	TREND:	Improving significantly
vulnerability:	Low	CONTACT:	Thomas Street (LPA) 0115 8764149
SITE NAME:	Old Market Square, Nottingham		
DESIGNATION:	Conservation Area, 123 LBs, SM	NEW ENTRY?:	Yes
CONDITION:	Very bad	TREND:	Improving
VULNERABILITY:	Medium	CONTACT:	Thomas Street (LPA) 0115 8764149
SITE NAME:	Old Sneinton, Nottingham		
DESIGNATION:	Conservation Area, 7 LBs	NEW ENTRY?:	No
CONDITION:	Very bad	TREND:	Improving
vulnerability:	Low	CONTACT:	Thomas Street (LPA) 0115 8764149
SITE NAME:	Sneinton Market, Nottingham		
DESIGNATION:	Conservation Area, 9 LBs	NEW ENTRY?:	No
CONDITION:	Very bad	TREND:	Improving
VULNERABILITY:	Low	CONTACT:	Thomas Street (LPA) 0115 8764149
SITE NAME:	Star Buildings, Nottingham		
DESIGNATION:	Conservation Area	NEW ENTRY?:	No
CONDITION:	Very bad	TREND:	Deteriorating
vulnerability:	Low	CONTACT:	Thomas Street (LPA) 0115 8764149
SITE NAME:	The Arboretum, Nottingham		
DESIGNATION:	Conservation Area, 39 LBs, RPG grade II*	NEW ENTRY?:	No
CONDITION:	Very bad	TREND:	No significant change
vulnerability:	Low	CONTACT:	Thomas Street (LPA) 0115 8764149
SITE NAME:	The Lace Market, Nottingham		
DESIGNATION:	Conservation Area, 118 LBs, SM	NEW ENTRY?:	Yes
CONDITION:	Very bad	TREND:	Improving
VULNERABILITY:	Medium	CONTACT:	Thomas Street (LPA) 0115 8764149
OLINEIVADILITT.	riedium	CONTACT:	THOMAS Sureet (LFA) UTTS 8/64145

PRIORITY CATEGORIES

- Immediate risk of further rapid deterioration or loss of fabric; no
- solution agreed. Immediate risk of further rapid deterioration or loss of fabric; solution agreed but not yet
- implemented.

 C Slow decay; no solution agreed.
- D Slow decay; solution agreed but F not yet implemented.

 E Under repair or in fair to good repair, but no user identified; or under threat of vacancy with no obvious new user (applicable only to buildings capable of beneficial use) use).
 - Repair scheme in progress and (where applicable) end use or user identified; or functionally redundant buildings with new use agreed but not yet implemented.

NOTE Last year's priority category is shown in brackets (otherwise, New Entry is noted).

ABBREVIATIONS

CA Conservation Area Listed Building LPA Local Planning Author NP National Park RPG Registered Park and G SM Scheduled Monumen UA Unitary Authority WHS World Heritage Site Conservation Area Listed Building Local Planning Authority National Park Registered Park and Garden Scheduled Monument

SITE NAME:	The Station, Nottingham		
DESIGNATION:	Conservation Area, 5 LBs	NEW ENTRY?:	No
CONDITION:	Very bad	TREND:	Improving significantly
VULNERABILITY:	Low	CONTACT:	Thomas Street (LPA) 0115 8764149

NOTTINGHAMSHIRE

ASHFIELD

SITE NAME:	Wansley Hall manorial site, Selston		
DESIGNATION:	Scheduled Monument, LB grade II, part in CA	LIST ENTRY NUMBER:	1019869
CONDITION:	Generally satisfactory but with significant localised problems	TREND:	Declining
PRINCIPAL VULNERABILITY:	Collapse	NEW ENTRY?:	No
OWNER TYPE:	Private	CONTACT:	Ren Robinson 01604 735460



© Historic England

SITE NAME:	Annesley Hall, Annesley
DESIGNATION:	Registered Park and Garden grade II*, 5 LBs, 2 SMs
CONDITION:	Generally satisfactory but with significant localised problems
VULNERABILITY:	High
TREND:	Stable
NEW ENTRY?:	No
OWNER TYPE:	Mixed, multiple owners
LIST ENTRY NUMBER:	1001077

C13 park with remains of C13 motte and bailey castle. C17 terraces about the Hall with late C19 garden, pleasure grounds and walled garden. Site at risk due to lack of cohesive management and internal and external development pressures. The Hall (grade II) suffered a serious fire in May 2015. Historic England in discussion with the owner regarding a parkland management plan.

Contact: Ben Robinson 01604 735460

SITE NAME:	Sutton in Ashfield Church and Market Place		
DESIGNATION:	Conservation Area	NEW ENTRY?:	Yes
CONDITION:	Very bad	TREND:	Improving
VULNERABILITY:	Medium	CONTACT:	Simon Britt (LPA) 01909 533427

BASSETLAW



© Historic England

SITE NAME:	Worksop Priory gatehouse, Cheapside, Worksop
DESIGNATION:	Listed Building grade I, CA
CONDITION:	Poor
OCCUPANCY:	Part occupied/part in use
PRIORITY CATEGORY:	D (D)
OWNER TYPE:	Religious organisation

1045028

requires comprehensive repair, as demonstrated by a condition survey funded by grant aid from Historic England. An initial body of repairs focusing on the shrine, funded by a Repair Grant for Places of Worship, was completed this summer. Further repairs are needed to the interior, stonework, rainwater goods and statues.

Gatehouse, early C14, with a slightly later south porch containing what is believed to be the only surviving English medieval 'walk through' shrine. The main first floor hall was recently in partial use as a dance studio. The gatehouse

Contact: Jon Breckon 01604 735449



© Historic England

SITE NAME: Remains of cloister wall adjoining Church of St Cuthbert and St Mary, Worksop Priory, Priorswell Road, Worksop DESIGNATION: Listed Building grade I, CA CONDITION: Poor OCCUPANCY: N/A PRIORITY CATEGORY: D (D) OWNER TYPE: Religious organisation

1156758

Remains of cloister wall to Augustinian monastery, founded in C12. The surviving elements are exposed to the weather and are in poor condition. There is extensive loose and friable material, and vegetation has taken hold in exposed areas. The modern hard surface to the north is impermeable, and is accelerating the rate of decay. The structure is vulnerable to vandalism. Historic England has offered a repair grant to address fabric issues. Funding has also been secured from the Local Authority and other sources. Repairs will commence on site soon and should be completed by late summer 2016.

Contact: Jon Breckon 01604 735449

PRIORITY CATEGORIES

- Immediate risk of further rapid deterioration or loss of fabric; no
- solution agreed. Immediate risk of further rapid deterioration or loss of fabric; solution agreed but not yet implemented.
- Slow decay; no solution agreed.
- Slow decay; solution agreed but F not yet implemented.

LIST ENTRY NUMBER:

LIST ENTRY NUMBER:

- Under repair or in fair to good repair, but no user identified; or under threat of vacancy with no obvious new user (applicable only to buildings capable of beneficial
- Repair scheme in progress and (where applicable) end use or user identified; or functionally redundant buildings with new use agreed but not yet implemented.

Last year's priority category is shown in brackets (otherwise.

New Entry is noted).

ABBREVIATIONS Conservation Area Listed Building Local Planning Authority National Park I PA ΝP Registered Park and Garden Scheduled Monument RPG UA Unitary Authority WHS World Heritage Site



© Historic England

SITE NAME:	Church of St Oswald, Main Street, Dunham-on-Trent
DESIGNATION:	Listed Building grade I
CONDITION:	Very bad
OCCUPANCY:	Vacant/not in use
PRIORITY CATEGORY:	A (New entry - re-assessed)
OWNER TYPE:	Religious organisation

1370101

Former church, C15 in origin, and with the exception of the tower all rebuilt in 1862 by TC Hine. There are serious concerns about the tracery work to the very large belfry openings, and the structural integrity is severely compromised in several places. There are localised stonework defects elsewhere. The slated roofs, gutters and downpipes are all in very poor condition. Water ingress is evident in numerous places. The building is being marketed.

Contact: Jon Breckon 01604 735449



© Historic England

SITE NAME:	Church of St James, Haughton
DESIGNATION:	Scheduled Monument and Listed Building grade II*
CONDITION:	Poor
OCCUPANCY:	N/A
PRIORITY CATEGORY:	D (D)
OWNER TYPE:	Religious organisation

1006396 and 1267085

Ruined church dating to early C12, of ashlar, dressed rubble and coursed rubble. Remains include nave, chancel, and north chantry. A condition survey was completed 2013, and Historic England grant for development investigations and repairs was offered in December 2014. Vegetation and accumulated debris has now been removed and it is anticipated that repair and consolidation work of the standing masonry will commence during the summer of 2016.

Contact: Jon Breckon 01604 735449



© Historic England

SITE NAME:	Hodsock Priory Gatehouse, Hodsock
DESIGNATION:	Listed Building grade I
CONDITION:	Fair
OCCUPANCY:	Vacant/not in use
PRIORITY CATEGORY:	C (C)
OWNER TYPE:	Private

1187689

LIST ENTRY NUMBER:

LIST ENTRY NUMBER:

LIST ENTRY NUMBER:

LIST ENTRY NUMBER:

Early C16 gatehouse and bridge. Imposing entrance to later house with gardens. Whilst the house is occupied and used as a wedding venue, the gatehouse is unused and requires comprehensive maintenance. Historic England has encouraged the development of options for reuse of the gatehouse combined with full repair of the structure. Following the commissioning of a condition survey, essential repairs have now been carried out. The owners are considering a bid to the Heritage Lottery Fund for educational and restoration works.

Contact: Eilis Scott 01629 653848



© Historic England

SITE NAME:	Gateway and walls from Manor Farm to churchyard, Torksey Street, Rampton
DESIGNATION:	Listed Building grade I
CONDITION:	Poor
OCCUPANCY:	N/A
PRIORITY CATEGORY:	C (C)
OWNER TYPE:	Private

1276407

Limestone gateway and brick walls, mid C16. Stonework on the south face is very eroded, particularly on decorative plaques and lintel above the gateway; repair is needed. The north face (including plaques) is less eroded, but repointing also needed. The mortar joints to the brick wall are now deeply recessed and in need of repointing. Ivy growth is extensive to walls in particular, and is displacing stone copings.

Contact: Jon Breckon 01604 735449



© Historic England

SITE NAME:	East stable and outbuildings at Shireoaks Hall, Thorpe Lane, Shireoaks
DESIGNATION:	Listed Building grade II*, RPG grade II*, SM, CA
CONDITION:	Poor
OCCUPANCY:	Vacant/not in use
PRIORITY CATEGORY:	C (C)
OWNER TYPE:	Private

1045054

Early C18 stable and outbuildings, possibly by Sir Thomas Hewitt, located to north west of the Hall, and set in C17 and early C18 formal landscape. A pair to the West Stable. Partially renovated but in need of further repair principally to the roof, rainwater goods and joinery; upper floor of outbuilding in very poor condition.

Contact: Rosemary Thompson 01604 735460

PRIORITY CATEGORIES

- A Immediate risk of further rapid deterioration or loss of fabric; no solution agreed.
- solution agreed.

 B Immediate risk of further rapid deterioration or loss of fabric; solution agreed but not yet implemented.
- C Slow decay; no solution agreed.
- D Slow decay; solution agreed but F not yet implemented.
- E Under repair or in fair to good repair, but no user identified; or under threat of vacancy with no obvious new user (applicable only to buildings capable of beneficial use).
- Repair scheme in progress and (where applicable) end use or user identified; or functionally redundant buildings with new use agreed but not yet implemented.

NOTE Last year's priority category is shown in brackets (otherwise,

New Entry is noted).

ABBREVIATIONS

CA Conservation Area
y is LB Listed Building
lise, LPA Local Planning Authority
NP National Park
RPG Registered Park and Garden
SM Scheduled Monument
UA Unitary Authority
WHS World Heritage Site

LIST ENTRY NUMBER:



© Historic England

SITE NAME:	Shireoaks Hall, Thorpe Lane, Shireoaks
DESIGNATION:	Listed Building grade II*, RPG grade II*, SM, CA
CONDITION:	Very bad
OCCUPANCY:	Vacant/not in use
PRIORITY CATEGORY:	A (A)
OWNER TYPE:	Private

1370408

Country house, circa 1600 with later alterations, set in remains of C17 and early C18 gardens. Rubble eroded. In need of repointing. Structural cracks, sections of ashlar dressings missing. Some parts unroofed, some windows unglazed/unboarded. North east elevation is partially collapsed and overgrown. Large cracks visible on upper storey raising risk of further significant deterioration and possible collapse.

Contact: Rosemary Thompson 01604 735460



© Historic England

SITE NAME:	West stable at Shireoaks Hall, Thorpe Lane, Shireoaks
DESIGNATION:	Listed Building grade II*, RPG grade II*, SM, CA
CONDITION:	Poor
OCCUPANCY:	Vacant/not in use
PRIORITY CATEGORY:	C (C)
OWNER TYPE:	Private
LIST ENTRY NUMBER:	1045055

Early C18 stable and outbuildings, possibly by Sir Thomas Hewitt, located to north west of the Hall, and set in C17 and early C18 formal landscape. A pair to the East Stable. Partially renovated but in need of further repairs especially to roof and also stonework of the outbuilding.

Contact: Rosemary Thompson 01604 735460



© Historic England

SITE NAME:	Arch at Serlby Park, Serlby Road, Serlby, Styrrup with Oldcotes
DESIGNATION:	Listed Building grade II*
CONDITION:	Poor
OCCUPANCY:	N/A
PRIORITY CATEGORY:	C (C)
OWNER TYPE:	Private

1224495

Early C18 archway which lies on an axis of Serlby Hall. Dressed coursed rubble stone and brick. The stonework is heavily eroded in places, particularly to the southern elevation and the voussoirs. There is extensive open mortar jointing across most elevations. Self-seeded trees require removal, however extensive ivy growth has been removed and cleared from the vicinity of the structure.

Contact: Jon Breckon 01604 735449



© Soul Architects

SITE NAME:	Methodist Church, Grove Street
DESIGNATION:	Listed Place of Worship grade II, CA
CONDITION:	Poor
PRIORITY CATEGORY:	A (New entry)
OWNER TYPE:	Religious organisation
LIST ENTRY NUMBER:	1393069

Church and meeting rooms of 1880 by Bellamy and Hardy. Part of a plaster ceiling fell in 2014, requiring the closure of the main part of the building. Investigations early in 2015 into the ceiling structure have revealed the likely cause of the problem. In addition, there are concerns about structural movement to the stair tower and this is being monitored. Below ground drainage works may be needed if found to be contributing to movement.

Contact: Jon Breckon 01604 735449



٥	Historic	England

SITE NAME:	Parish Church of St Michael the Archangel, Bridgegate, West Retford
DESIGNATION:	Listed Place of Worship grade II*, CA
CONDITION:	Poor
PRIORITY CATEGORY:	C (C)
OWNER TYPE:	Religious organisation
LIST ENTRY NUMBER:	1370357

Large urban church with tall decorative tower and spire. Earliest sections date to C14 but church extensively restored C19 and extended C20. Masonry is generally in fair condition but poor parapet abutment details persist and various localised repairs are evident. There is significant erosion of jamb stones and jointing to south porch arch and gable. Roof coverings leak at abutments and there is water ingress damage internally. A Listed Places of Worship Roof Repair grant has meant that roofs and rainwater goods have been repaired in 2016. Other work is needed.

Contact: Jon Breckon 01604 735449

PRIORITY CATEGORIES

- Immediate risk of further rapid deterioration or loss of fabric; no
- solution agreed. Immediate risk of further rapid deterioration or loss of fabric: solution agreed but not yet implemented.
- Slow decay; no solution agreed.
- Slow decay; solution agreed but F not yet implemented.
- Under repair or in fair to good repair, but no user identified; or under threat of vacancy with no obvious new user (applicable only to buildings capable of beneficial
- Repair scheme in progress and (where applicable) end use or user identified; or functionally redundant buildings with new use agreed but not yet implemented.

Last year's priority category is shown in brackets (otherwise, New Entry is noted).

ABBREVIATIONS Conservation Area Listed Building Local Planning Authority National Park I PA ΝP Registered Park and Garden Scheduled Monument RPG UA Unitary Authority WHS World Heritage Site



© Historic England

SITE NAME:	Church of St Swithun, Churchgate, East Retford
DESIGNATION:	Listed Place of Worship grade II*, CA
CONDITION:	Poor
PRIORITY CATEGORY:	A (B)
OWNER TYPE:	Religious organisation

1370346

1370105

Church of St Giles, Piper Lane,

Church in the centre of East Retford. C13 origins, with major rebuilding work in the 1650s following the collapse of the central tower. The church has been suffering from many leaks. Nave and aisle roof coverings have been repaired with a Heritage Lottery Fund grant in 2010 and a second phase of repairs to transept roofs and tower recently completed. Further roofing and masonry repairs still urgently required to other areas although date for this to be agreed as funding allows.

Contact: Jon Breckon 01604 735449



Clumber and Hardwick DESIGNATION: Listed Place of Worship grade II* CONDITION: Poor PRIORITY CATEGORY: C (C) OWNER TYPE: Religious organisation

LIST ENTRY NUMBER:

LIST ENTRY NUMBER:

LIST ENTRY NUMBER:

SITE NAME:

Simple parish church of C12/C13 origins now consisting principally of a combined nave/chancel with bellcote to the west and mono-pitch vestry to the north side of the chancel. To the south side a series of infilled arcade arches indicate presence of a previous south aisle structure now lost. Externally the church has a cementitious render coat and there is evidence of structural movement to the east end gable. Nave roof covering appears functional but slated vestry roof is in need of repair.

Contact: Jon Breckon 01604 735449



© Historic England

© Historic England

SITE NAME:	Church of St Peter and St Paul, North Green, East Drayton
DESIGNATION:	Listed Place of Worship grade I, CA
CONDITION:	Poor
PRIORITY CATEGORY:	F (C)
OWNER TYPE:	Religious organisation

1212946

A parish church of late C12 origins with C13 and C15 work. Restored in 1857 by the Ecclesiastical Commissioners. Heavily embattled and described by Pevsner as a 'very complete' late medieval church externally. Extensive works recently completed to nave roof and medieval timber structure under a Heritage Lottery Fund grant. South aisle requires repair but a Listed Places of Worship Roof Fund grant awarded in 2015 should complete this work.

Contact: Ben Robinson 01604 735460



© Historic England

SITE NAME:	Church of St Peter, Rectory Lane, Gamston
DESIGNATION:	Listed Place of Worship grade I, CA
CONDITION:	Poor
PRIORITY CATEGORY:	C (C)
OWNER TYPE:	Religious organisation
LIST ENTRY NUMBER:	1224125

C13 parish church with C14 and C15 work. Restored 1855 by Gilbert Scott. The nave roof south gutter has failed and water ingress over several years has penetrated the wall head. Internally, the south aisle and tower plaster work has been removed to facilitate drying of the fabric and the interior is in poor condition. There is a pervasive damp problem at low level. Some structural issues exist at the stair turret.

Contact: Jon Breckon 01604 735449



© Historic England

SITE NAME:	Church of All Saints, Church Street, Misterton
DESIGNATION:	Listed Place of Worship grade I
CONDITION:	Poor
PRIORITY CATEGORY:	C (New entry)
OWNER TYPE:	Religious organisation
LIST ENTRY NUMBER:	1302717

Church, with fabric dating from the C13 but with C14, C15, C17, C19 and C20 contributions. The tower and spire was rebuilt in 1847-8 and there was a partial restoration elsewhere. The north aisle has suffered from structural movement and defective ground drainage is suspected. Further investigation into the cause of the movement is needed before repairs are implemented. North aisle buttresses are unstable in places and there is a need for repointing once movement has stabilised. The tower stonework at belfry stage is open jointed and localised repair is needed.

Contact: Jon Breckon 01604 735449

PRIORITY CATEGORIES

- Immediate risk of further rapid deterioration or loss of fabric; no
- solution agreed. Immediate risk of further rapid deterioration or loss of fabric: solution agreed but not yet implemented.
- Slow decay; no solution agreed.
- Under repair or in fair to good repair, but no user identified; or under threat of vacancy with no obvious new user (applicable only to buildings capable of beneficial
- Repair scheme in progress and (where applicable) end use or user identified; or functionally redundant buildings with new use agreed but not yet implemented.

Last year's priority category is shown in brackets (otherwise. New Entry is noted).

ABBREVIATIONS Conservation Area Listed Building Local Planning Authority National Park I PA ΝP

Registered Park and Garden Scheduled Monument RPG Unitary Authority World Heritage Site

HERITAGE AT RISK 2016 / EAST	r midlands / bassetl	AW / BROXTOWE		
SITE NAME:	Roman fort an	d a section of Roman road 350m nor	th west of Holly H	louse Farm, Scaftworth
DESIGNATION:	Scheduled Mor	nument	LIST ENTRY NUMBER:	1018529
CONDITION:	Extensive signif	icant problems	TREND:	Declining
PRINCIPAL VULNERABILITY:	Drainage/dewa	atering	NEW ENTRY?:	No
OWNER TYPE:	Private		CONTACT:	Ben Robinson 01604 735460
	SITE NAME:	Shireoaks Hall, Shireoaks		xtensive late C17 and early C18 landscape
	DESIGNATION:	Registered Park and Garden	feature. The site	CI7 gardens and a grand late CI7 water is deteriorating, in multiple ownership



© Historic England

SITE NAME:	Shireoaks Hall, Shireoaks
DESIGNATION:	Registered Park and Garden grade II*, 4 LBs, part in SM, part in CA
CONDITION:	Extensive significant problems
VULNERABILITY:	High
TREND:	Declining
NEW ENTRY?:	No
OWNER TYPE:	Private, multiple owners

1000367

with buildings at risk and a lack of strategic management. External development has had an impact upon its setting and appreciation.

Contact: Ben Robinson 01604 735460

SITE NAME:	Nether Langwith, Langwith		
DESIGNATION:	Conservation Area	NEW ENTRY?:	No
CONDITION:	Very bad	TREND:	No significant change
VULNERABILITY:	Low	CONTACT:	Simon Britt (LPA) 01909 533427
SITE NAME:	Worksop		
SITE NAME: DESIGNATION:	Worksop Conservation Area, 60 LBs, SM	NEW ENTRY?:	No
	'	NEW ENTRY?: TREND:	No No significant change
DESIGNATION:	Conservation Area, 60 LBs, SM		

BROXTOWE



© Historic England

SITE NAME:	Bennerley Viaduct, Awsworth Road (part located in Erewash Borough), Awsworth
DESIGNATION:	Listed Building grade II*
CONDITION:	Fair
OCCUPANCY:	N/A
PRIORITY CATEGORY:	C (C)
OWNER TYPE:	Charity (non-heritage)

LIST ENTRY NUMBER: 1140437

Railway viaduct, 1878-9. Lattice ironwork structure. Disused but partly repaired. The risk arises from the need for continuing maintenance. Projects for further repairs, greater public awareness and access are currently in development, with possible future grant applications to the Heritage Lottery Fund.

Contact: Ben Robinson 01604 735460



© Historic England

SITE NAME:	Remains of Beauvale Priory, New Road, Greasley
DESIGNATION:	Scheduled Monument and Listed Buildings - I grade II*; I grade II, 2 LBs
CONDITION:	Poor
OCCUPANCY:	N/A
PRIORITY CATEGORY:	F (D)
OWNER TYPE:	Private

Founded in 1343 by Sir Nicholas de Cantilupe, Beauvale Priory was one of only nine Carthusian Houses to be built in England. The site now includes earthworks, buried and standing remains of buildings including the former Prior's lodgings and gatehouse range. Extensive repairs have already been carried out with grant aid, and Historic England has offered a Repair Grant for further urgent work on the gatehouse. Work is underway and should complete in 2016.

1002920 and 1278052; 1248104 Contact: Jon Breckon 01604 735449

PRIORITY CATEGORIES

- Immediate risk of further rapid deterioration or loss of fabric; no
- solution agreed. Immediate risk of further rapid deterioration or loss of fabric; solution agreed but not yet implemented.
- C Slow decay; no solution agreed.
- Slow decay; solution agreed but F not yet implemented.

LIST ENTRY NUMBER:

- Under repair or in fair to good repair, but no user identified; or under threat of vacancy with no obvious new user (applicable only to buildings capable of beneficial
- Repair scheme in progress and (where applicable) end use or user identified; or functionally redundant buildings with new use agreed but not yet implemented.

Last year's priority category is shown in brackets (otherwise, New Entry is noted).

ABBREVIATIONS

Conservation Area Listed Building Local Planning Authority National Park I PA ΝP RPG Registered Park and Garden Scheduled Monument Unitary Authority World Heritage Site

OWNER TYPE:

LIST ENTRY NUMBER:



© Historic England

SITE NAME:	Summerhouse at the Yews, Kimberly Road, Nuthall
DESIGNATION:	Listed Building grade II*, CA
CONDITION:	Poor
OCCUPANCY:	Vacant/not in use
PRIORITY CATEGORY:	C (C)

Private

1248177

A Gothic summerhouse dating to 1759, probably by Thomas Wright, formerly in the garden of Nuthall Temple. Coursed and square rubble and brick with ashlar dressings and pantile roof. Significant vegetation growth around and over roofs into upper gutters. Loss of roof covering allowing structural timber decay and localised instability in decayed masonry, particularly the rear gable masonry which is at risk of collapse if continued water ingress is not prevented.

Contact: Jon Breckon 01604 735449

SITE NAME:	Greasley Castle, Greasley		
DESIGNATION:	Scheduled Monument, 3 LBs	LIST ENTRY NUMBER:	1020943
CONDITION:	Generally unsatisfactory with major localised problems	TREND:	Declining
PRINCIPAL VULNERABILITY:	Deterioration - in need of management	NEW ENTRY?:	No
OWNER TYPE:	Private	CONTACT:	Jon Breckon 01604 735449
SITE NAME:	Eastwood		
DESIGNATION:	Conservation Area, 4 LBs	NEW ENTRY?:	No
CONDITION:	Very bad	TREND:	No significant change
VULNERABILITY:	High	CONTACT:	Dave Lawson (LPA) 0115 917 3452
SITE NAME:	Kimberley		
DESIGNATION:	Conservation Area, LB grade II	NEW ENTRY?:	No
CONDITION:	Very bad	TREND:	Unknown
VULNERABILITY:	Medium	CONTACT:	Dave Lawson (LPA) 0115 917 3452
SITE NAME:	Nuthall		
DESIGNATION:	Conservation Area, 12 LBs	NEW ENTRY?:	No
CONDITION:	Very bad	TREND:	No significant change
VULNERABILITY:	High	CONTACT:	Dave Lawson (LPA) 0115 917 3452

GEDLING



© Historic England

SITE NAME:	The Cannon Fort and adjoining dock, Newstead Park, Newstead
DESIGNATION:	Listed Building grade II*, RPG grade II*
CONDITION:	Fair
OCCUPANCY:	N/A
PRIORITY CATEGORY:	C (C)
OWNER TYPE:	Local authority

1264406

Mock fort, circa 1750 built as an eye-catcher to be seen across the lake and as a mooring for the ship which the fifth Lord Byron kept for entertaining his friends with mock naval battles. Upper lake of medieval origin, extended in the 1740s, is located in the grounds to the west of the abbey. Structurally sound but needs maintenance to masonry and clearance of adjacent dock area.

Contact: Ben Robinson 01604 735460

PRIORITY CATEGORIES

- Immediate risk of further rapid deterioration or loss of fabric; no
- solution agreed. Immediate risk of further rapid deterioration or loss of fabric; solution agreed but not yet implemented.
- C Slow decay; no solution agreed.
- Slow decay; solution agreed but F not yet implemented.

LIST ENTRY NUMBER:

- Under repair or in fair to good repair, but no user identified; or under threat of vacancy with no obvious new user (applicable only to buildings capable of beneficial
- Repair scheme in progress and (where applicable) end use or user identified; or functionally redundant buildings with new use agreed but not yet implemented.

Last year's priority category is shown in brackets (otherwise, New Entry is noted).

ABBREVIATIONS

Conservation Area Listed Building Local Planning Authority National Park LPA NP RPG Registered Park and Garden Scheduled Monument UA Unitary Authority
WHS World Heritage Site



© Historic England

SITE NAME: Newstead Abbey and adjoining boundary wall, Newstead Park, Newstead

DESIGNATION: Listed Building grade I, RPG grade II*

CONDITION: Poor

OCCUPANCY: Part occupied/part in use

PRIORITY CATEGORY: D (D)

OWNER TYPE: Local authority

LIST ENTRY NUMBER: 1265325

Priory circa 1165, country house, now museum. Home of Lord Byron, poet. Set in formal gardens with medieval origins. Grant funding has been secured for repairs to the ruined west front.

Contact: Ben Robinson 01604 735460



Church of the Good Shepherd, Thackery's Lane, Woodthorpe

DESIGNATION: Listed Place of Worship grade II*

CONDITION: Poor

PRIORITY CATEGORY: C (C)

OWNER TYPE: Religious organisation

LIST ENTRY NUMBER: 1376603

A significant modern concrete church designed on Liturgical Movement principles with stained glass windows by Patrick Reyntiens. The church is suffering severe concrete decay problems requiring urgent specialist attention to avoid loss of historic fabric. Recent extensive programme of grant-assisted repairs has successfully renewed complex roofing and ensured concrete facing panels are safe and weather tight. Further repairs needed to mullions and glazing.

Contact: Ben Robinson 01604 735460

© Historic	Eng	lanc
------------	-----	------

SITE NAME:	Round Hill, Lambley		
DESIGNATION:	Scheduled Monument	LIST ENTRY NUMBER:	1006379
CONDITION:	Generally satisfactory but with significant localised problems	TREND:	Declining
PRINCIPAL VULNERABILITY:	Arable clipping	NEW ENTRY?:	No
OWNER TYPE:	Private	CONTACT:	Ben Robinson 01604 735460

MANSFIELD



SITE NAME:	Church of St John the Evangelist, St John Street, Mansfield
DESIGNATION:	Listed Place of Worship grade II, CA
CONDITION:	Poor
PRIORITY CATEGORY:	B (B)
OWNER TYPE:	Religious organisation

Large urban church in central Mansfield. Most of the church was built as a single design 1855-56 although the north porch is a later addition c1906. Many of the slates across all the roofs are 'tingled' and many more have slipped or are missing. The roof is suffering from extensive nail fatigue hence regular attention is needed and the very high roofs make this difficult. Following completion of development work, the Heritage Lottery Fund awarded a grant in March 2016 for repairs. Work is anticipated to be on site during the summer of 2016.

© Historic England LIST ENTRY NUMBER: 1215129 Contact: Ben Robinson 01604 735460

SITE NAME:	Roman villa ESE of Northfield House		
DESIGNATION:	Scheduled Monument	LIST ENTRY NUMBER:	1006387
CONDITION:	Extensive significant problems	TREND:	Declining
PRINCIPAL VULNERABILITY:	Arable ploughing	NEW ENTRY?:	No
OWNER TYPE:	Private	CONTACT:	Ben Robinson 01604 735460
SITE NAME:	Bridge Street, Mansfield		
DESIGNATION:	Conservation Area, 27 LBs	NEW ENTRY?:	No
CONDITION:	Very bad	TREND:	Deteriorating
VULNERABILITY:	Medium	CONTACT:	Denise Varley (LPA) 01623 463806

PRIORITY CATEGORIES

- A Immediate risk of further rapid deterioration or loss of fabric; no solution agreed.
- solution agreed.

 B Immediate risk of further rapid deterioration or loss of fabric; solution agreed but not yet implemented.
- C Slow decay; no solution agreed.
- Slow decay; solution agreed but F not yet implemented.
- E Under repair or in fair to good repair, but no user identified; or under threat of vacancy with no obvious new user (applicable only to buildings capable of beneficial use).
- Repair scheme in progress and (where applicable) end use or user identified; or functionally redundant buildings with new use agreed but not yet implemented.

Last year's priority category is shown in brackets (otherwise, New Entry is noted).

ABBREVIATIONS

CA Conservation Area
LB Listed Building
LPA Local Planning Authority
NP National Park
RPG Registered Park and Garden
SM Scheduled Monument
UA Unitary Authority
WHS World Heritage Site

NEWARK AND SHERWOOD



© Copyright G.Jackson/Pullan Homes

Ollerton Hall, Main Street, Ollerton
Listed Building grade II*, CA
Poor
Vacant/not in use
C (C)

Commercial company

LIST ENTRY NUMBER: 1045598

OWNER TYPE:

LIST ENTRY NUMBER:

Country house, circa 1700. Sold by Local Authority to a developer in 2007. The new owner subsequently started to execute the 1990 permission for care home use. Repairs to the envelope of the building have been carried out.

Unoccupied wing of the Hotel. The Hotel (including the north range) has been dated at circa 1460 with early and late C19 and C20 alterations and additions. The north range is a two storey six bay range of timber-framed close studding with brick underbuild and nogging. Irregular fenestration with mainly late C19 casements. Some decay, collapse of the lime ash floor and limited penetration by

Contact: Louise Brennan 01604 735460



© Alan Joyce, Architects

SITE NAME:	North range at The Saracen's Head, Market Place, Southwell
DESIGNATION:	Listed Building grade II*, CA
CONDITION:	Poor
OCCUPANCY:	Vacant/not in use
PRIORITY CATEGORY:	C (C)
OWNER TYPE:	Commercial company

1369925

Contact: Rosemary Thompson 01604 735460

vegetation.



© Historic England

SITE NAME:	Upton Hall, Main Road, Upton
DESIGNATION:	Listed Building grade II*, CA
CONDITION:	Poor
OCCUPANCY:	Occupied/in use
PRIORITY CATEGORY:	D (D)
OWNER TYPE:	Educational (independent)
LIST ENTRY NUMBER:	1179760

Country house, 1832, by WJ Donthorn. Now used by the British Horological Institute as offices, education and a clock museum. Roof coverings are in fair condition but rainwater disposal is poor, with corresponding internal dampness. Brickwork is decayed and numerous window frames are rotten. The adjacent stables and courtyard structures contribute to the setting of the hall and are now in very poor condition with some sections partially collapsed and all at significant risk of loss. It is hoped that a Heritage Lottery Fund grant, offered in 2015, will address repairs to the building.

Contact: Eilis Scott 01629 653848



© Historic England

SITE NAME:	Church of St Margaret, Church Hill, Bilsthorpe
DESIGNATION:	Listed Place of Worship grade I, CA
CONDITION:	Very bad
PRIORITY CATEGORY:	A (A)
OWNER TYPE:	Religious organisation
LIST ENTRY NUMBER:	1045616

Small parish church centrally located in an elevated churchyard. Tower, nave, chancel, south porch and chapel, north vestry. There is general masonry decay in several areas and deep open jointing to walling which is becoming unstable. Improvements are required to high level rainwater goods, provision for managing rainwater drainage away from the building and on-going maintenance.

Contact: Jon Breckon 01604 735449



© Historic England

SITE NAME:	Church of All Saints, Chapel Lane, Coddington
DESIGNATION:	Listed Place of Worship grade II*, CA
CONDITION:	Poor
PRIORITY CATEGORY:	C (F)
OWNER TYPE:	Religious organisation
LIST ENTRY NUMBER:	1157230

Large church, possibly of C13 or C14 origin, with a plain clay tile roof. There was a significant restoration in 1864-5 by GF Bodley. A Heritage Lottery Fund grant was offered in 2012 for repairs to the nave roofs and high level masonry. This work was completed in 2015. However, the north aisle roof is in need of repair and areas of masonry all around the church require work. There is some structural movement to the tower which requires monitoring. A Listed Places of Worship Roof Repair fund grant was offered in July 2016 to address some of the repair work.

Contact: Ben Robinson 01604 735460

PRIORITY CATEGORIES

- A Immediate risk of further rapid deterioration or loss of fabric; no
- solution agreed.

 B Immediate risk of further rapid deterioration or loss of fabric; solution agreed but not yet implemented.
- C Slow decay; no solution agreed.
- Slow decay; solution agreed but F not yet implemented.

 Full ladar repair on in fair to good.
- E Under repair or in fair to good repair, but no user identified; or under threat of vacancy with no obvious new user (applicable only to buildings capable of beneficial use).
- Repair scheme in progress and (where applicable) end use or user identified; or functionally redundant buildings with new use agreed but not yet implemented.

Last year's priority category is shown in brackets (otherwise, New Entry is noted).

ABBREVIATIONS

CA Conservation Area
LB Listed Building
LPA Local Planning Authority
NP National Park
RPG Registered Park and Garden
SM Scheduled Monument
UA Unitary Authority
WHS World Heritage Site



SITE NAME:	Church of St Lawrence, Thurgarton Road, Gonalston
DESIGNATION:	Listed Place of Worship grade II
CONDITION:	Poor
PRIORITY CATEGORY:	C (C)
OWNER TYPE:	Religious organisation
LIST ENTRY NUMBER:	1302344

churchyard are generally well maintained despite the limited access. However, the building has urgent need of roof repair and renewals of rainwater goods and drainage, particularly to nave and south porch roofs. Localised repair and renewal are required to high level stonework and parapets. A Listed Places of Worship Roof Fund grant was awarded in March 2015 and will address some of these problems.

Built in the C14 and rebuilt in 1843 by Hine, the church and

Contact: Jon Breckon 01604 735449

© Historic England

© Historic England

© Historic England

1	H	
1		

SITE NAME:	Church of St Nicholas, Church Lane, Hockerton
DESIGNATION:	Listed Place of Worship grade II*
CONDITION:	Very bad
PRIORITY CATEGORY:	A (A)
OWNER TYPE:	Religious organisation
LIST ENTRY NUMBER:	1045486

Parish church, C12 to C14 work, with a restoration by Hodgson Fowler in 1876. The church is in very bad condition. Previous historic movement is evident to the stonework, and it is possible this is still ongoing. Rainwater goods are defective and choked with vegetation and detritus. There are numerous slipped and missing slates to pitched roofs and some ridge tiles are loose. Mature trees in close proximity to the north elevations have branches brushing against roof coverings. The church is presently disused.

Contact: Jon Breckon 01604 735449

SITE NAME:	Church of St Giles, Langford Lane, Holme
DESIGNATION:	Listed Place of Worship grade I
CONDITION:	Poor
PRIORITY CATEGORY:	C (C)
OWNER TYPE:	Religious organisation
LIST ENTRY NUMBER:	1302380

Substantial rural church with west tower and spire, double plan nave and chancel, south porch and turret stair. Steeply pitched clay pantiled roofs. Internally in good order and generally well maintained. Some recent repair work has been completed to the tower masonry, valley gutters and external rendering. Repairs still needed to rainwater goods and areas of poor stonework, particularly to the tower, south porch and turret.

Contact: Jon Breckon 01604 735449

SITE NAME:	Church of St Mary, Church Lane, Kilvington	
DESIGNATION:	Listed Place of Worship grade II	
CONDITION:	Poor	
PRIORITY CATEGORY:	A (A)	
OWNER TYPE:	Religious organisation	
LIST ENTRY NUMBER:	1178578	

Small church. Rebuilt in 1852 on the site of the earlier church. Built in lias walling, there is a consequent widespread stone erosion issue and the south porch has a significant structural fault resulting in a displaced gable and arch masonry. Associated accumulation of general maintenance needs and low level damp-related decay.

Contact: Ben Robinson 01604 735460

© Historic England



© Historic England

SITE IVALIE.	Street, North Muskham
DESIGNATION:	Listed Place of Worship grade I
CONDITION:	Very bad
PRIORITY CATEGORY:	A (A)
OWNER TYPE:	Religious organisation
LIST ENTRY NILIMBER:	1178997

Church of St Wilfrid Main

Church, C12 origin. Nave, chancel, tower with north and south aisles. Recent work to add WC and servery but considerable masonry repair still needed in many areas and some stonework is becoming unstable. Guttering and downpipes are in need of refurbishment and a longstanding parapet gutter leak is noted to the tower north side. Without urgent repair there is potential for loss of historic fabric and the church is therefore at risk. The church has been the victim of heritage crime. A Listed Places of Worship Roof Repair Fund grant has been offered in 2016.

Contact: Ben Robinson 01604 735460

PRIORITY CATEGORIES

- Immediate risk of further rapid deterioration or loss of fabric; no
- solution agreed. Immediate risk of further rapid deterioration or loss of fabric; solution agreed but not yet implemented.
- Slow decay; no solution agreed.
- Slow decay; solution agreed but F not yet implemented.

SITE NAME

- Under repair or in fair to good repair, but no user identified; or under threat of vacancy with no obvious new user (applicable only to buildings capable of beneficial
- Repair scheme in progress and (where applicable) end use or user identified; or functionally redundant buildings with new use agreed but not yet implemented.

Last year's priority category is shown in brackets (otherwise. New Entry is noted).

ABBREVIATIONS Conservation Area Listed Building Local Planning Authority National Park I PA ΝP Registered Park and Garden Scheduled Monument RPG Unitary Authority World Heritage Site

Extensive significant problems RAPADE Declining Private CONSTRUCT: Ben Robinson 01604 735460 SCHOOLING Scheduled Monument LIST DATES MANDED CONSTRUCT: Ben Robinson 01604 735460 SCHOOLING Scheduled Monument LIST DATES MANDED CONSTRUCT: Ben Robinson 01604 735460 SCHOOLING Scheduled Monument LIST DATES MANDED CONSTRUCT: Ben Robinson 01604 735460 SCHOOLING Scheduled Monument LIST DATES Declining Arable ploughing New Manuers Iron Age settlement, South Musikham CONSTRUCT: Ben Robinson 01604 735460 SCHOOLING Scheduled Monument LIST DATES NAMED CONSTRUCT: Ben Robinson 01604 735460 SCHOOLING Scheduled Monument LIST DATES NAMED CONSTRUCT: Ben Robinson 01604 735460 STENAME SCHOOLING SCHOOLING SCHOOLING STENAME STENAME STENAME SCHOOLING SCHOOLING SCHOOLING STENAME SCHOOLING SCHOOLING SCHOOLIN	SITE NAME:	Site discovered by aerial photography NNE of villa	ge, Cromwell	
Arable ploughing New INTERN. No CONTACT: Ben Robinson 01604 735460 Development Contact: Ben Robinson 01604 735460 Development Scheduled Monument Ust ENTRY NUMBER. 1018121 Declining NEW DITTOR. No Declining NEW DITTOR. No CONTACT: Ben Robinson 01604 735460 Development Scheduled Monument Ust ENTRY NUMBER. 1003493 Development Scheduled Monument Ust ENTRY NUMBER. 1003494 Development Scheduled Monument Ust ENTRY NUMBER. 1003493 Development Scheduled Monument Ust ENTRY NUMBE	DESIGNATION:	Scheduled Monument	LIST ENTRY NUMBER:	1003487
Private Roman camp 470m south of Carr Banks Farm, Farnsfield Scheduled Monument UST DYNTRYNUMBER: 1018121 SCHORDION Extensive significant problems Private CONTACT: Ben Robinson 01604 735460 SCHORDION Extensive significant problems Private CONTACT: Ben Robinson 01604 735460 SCHORDION Extensive significant problems IST ENTRYNUMBER: No SCHORDION Extensive significant problems IST ENTRYNUMBER: 1003494 CONTACT: Ben Robinson 01604 735460 SCHORDION Extensive significant problems IST ENTRYNUMBER: 1003494 CONTACT: Ben Robinson 01604 735460 SCHORDION Extensive significant problems IST ENTRYNUMBER: 1003494 CONTACT: Ben Robinson 01604 735460 STENAME Stee of jit alignments, South Muskham SCHORDION Extensive significant problems INEND. Declining SCHORDION Extensive significant problems INEND. Unknown Arable ploughing NEWENTRY. No CONTACT: Ben Robinson 01604 735460 SCHORDION Extensive significant problems INEND. Unknown Arable Decompliant Problems INEND. Unknown Arable	CONDITION:	Extensive significant problems	TREND:	Declining
Scheduled Monument UST ENTRY NUMBER 1018121 SCHEDITION Extensive significant problems TEND: Declining SWEATIFIE Private CONTACT: Ben Robinson 01604 735460 SEGIGNATION Extensive significant problems TEND: No SWEATIFIE Private CONTACT: Ben Robinson 01604 735460 SWEATIFIE Private UST ENTRY NUMBER 1003494 SCHEDULED Private UST ENTRY NUMBER 1003494 SCHEDULED Private UST ENTRY NUMBER 1003494 SCHEDULED Private Scheduled Monument UST ENTRY NUMBER 1003494 SCHEDULED Private CONTACT: Ben Robinson 01604 735460 SWEATIFIE Private CONTACT: Ben Robinson 01604 735460 SWEATIFIE Private UST ENTRY NUMBER 1003493 SWEATIFIE SITE OF JRICE AND SCHEDULED PRIVATE NO SWEATIFIE NO SWEATIFIE SITE OF JRICE AND SCHEDULED PRIVATE NO SWEATIFIE NO	PRINCIPAL VULNERABILITY:	Arable ploughing	NEW ENTRY?:	No
Scheduled Monument LIST ENTRY NUMBER 1018121 CONDITION: Extensive significant problems TREND: Declining RENCIPAL VUNERABUTY: Arable ploughing NEW PRITRY: NO CONTACT: Ben Robinson 01604 735460 SIENAME: Iron Age settlement, South Muskham SIENAME: Declining SIENAME: Declining SIENAME: Declining SIENAME: Declining SIENAME: Stee of pit alignments, South Muskham SIENAME: Site of pit alignments, South Muskham SIENAME: Stee of pit alignments, South Muskham SIENAM	OWNER TYPE:	Private	CONTACT:	Ben Robinson 01604 735460
EXERNITION: Extensive significant problems TREND: Declining RENDERAL VILLINERABILITY: Arable ploughing RENDERAL VILLINERABILITY: Arable ploughing RENDERAL VILLINERABILITY: Arable ploughing RENDERAL VILLINERABILITY: Private CONDITION: Extensive significant problems RENDERAL VILLINERABILITY: Arable ploughing RENDERAL VILLINERABILITY: Private CONDITION: Extensive significant problems RENDERAL VILLINERABILITY: No CONDITION: Extensive significant problems RENDERAL VILLINERABILITY: No CONDITION: Extensive significant problems RENDERAL VILLINERABILITY: Private CONDITION: Extensive significant problems RENDERAL VILLINERABILITY: No CONDITION: Extensive significant problems RENDERAL VILLINERABILITY: No CONDITION: Extensive significant problems RENDERAL VILLINERABILITY: Arable ploughing RENDERAL VILLINERABILITY: No CONDITION: Extensive significant problems RENDERAL VILLINERABILITY: No CONDITION: Extensive significant problems RENDERAL VILLINERABILITY: No CONDITION: Extensive significant problems RENDERAL VILLINERABILITY: No CONDITION: Private CONTACT: Ben Robinson 01604 735460 RENDERAL VILLINERABILITY: No CONTACT: Ben Robinson 01604 735460 RENDERAL VILLINERABILITY: No CONTACT: Amy Schofield (LPA) 01636 65585 RENDERAL VILLINERABILITY: No CONTACT: Amy Schofield (LPA) 01636 65585 RENDERABILITY: Medium CONTACT: Amy Schofield (LPA) 01636 65585 RENDERAL VILLINERABILITY: Medium CONTACT: Amy Schofield (LPA) 01636 65585 RENDERAL VILLINERABILITY: No CONTACT: Amy Schofield (LPA) 01636 65585 RENDERAL VILLINERABILITY: No CONTACT: Amy Schofield (LPA) 01636 65585 RENDERAL VILLINERABILITY: No CONTACT: Amy Schofield (LPA) 01636 65585	SITE NAME:	Roman camp 470m south of Carr Banks Farm, Far	nsfield	
Arable ploughing New Entry: No Ben Robinson 01604 735460 OWNER TYPE: Private CONTACT: Ben Robinson 01604 735460 OWNER TYPE: Private CONTACT: Ben Robinson 01604 735460 OWNER TYPE: Private CONTACT: Ben Robinson 01604 735460 OWNER TYPE: Declining New Entry Number: 1003494 CONDITION: Extensive significant problems IPEND: Declining New Entry: No Ben Robinson 01604 735460 OWNER TYPE: Private CONTACT: Ben Robinson 01604 735460 OWNER TYPE: Site of pit alignments, South Muskham CONDITION: Extensive significant problems IPEND: Declining New Entry: No Dec	DESIGNATION:	Scheduled Monument	LIST ENTRY NUMBER:	1018121
Designation Private Private Private Private Double Dou	CONDITION:	Extensive significant problems	TREND:	Declining
Iron Age settlement, South Muskham SESGNATION: Scheduled Monument UST ENTRY NUMBER: 1003494 CONDITION: Extensive significant problems RINCIPAL VULNERABILITY: Arable ploughing RINCIPAL VULNERABILITY:	PRINCIPAL VULNERABILITY:	Arable ploughing	NEW ENTRY?:	No
Scheduled Monument LIST ENTERY NUMBER: 1003494 EXTENSIVE Significant problems TREND: Declining PRIVATE CONTACT: Ben Robinson 01604 735460 STENAME Site of pit alignments, South Muskham SENGRATION: Scheduled Monument LIST ENTERY NUMBER: 1003493 EXCENDITION: Scheduled Monument LIST ENTERY NUMBER: 1003493 EXCENDITION: Scheduled Monument LIST ENTERY NUMBER: 1003493 EXCENDITION: Extensive significant problems TREND: Declining PRIVATE CONTACT: Ben Robinson 01604 735460 STENAME: Bowl barrow 160m south east of Wharf Farm, Thorpe DESIGNATION: Scheduled Monument LIST ENTERY NUMBER: 1017563 SENGRATION: CONTACT: Ben Robinson 01604 735460 SENGRATION: CONTACT: Ben Robinson 01604 735460 SENGRATION: CONTACT: Amy Schofield (LPA) 01636 65585 SENAME: Ollerton, Ollerton and Boughton SENGRATION: Conservation Area, 10 LBs NEW ENTERY: No CONTACT: Amy Schofield (LPA) 01636 65585 SENAME: Upton SENGRATION: CONTACT: Amy Schofield (LPA) 01636 65585 SENAME: Upton SENGRATION: CONTACT: Amy Schofield (LPA) 01636 65585 SENAME: Upton SENGRATION: CONTACT: Amy Schofield (LPA) 01636 65585	OWNER TYPE:	Private	CONTACT:	Ben Robinson 01604 735460
Extensive significant problems TRIND: Declining NEW ENTRY: No DENORMER TYPE: Private Site of pit alignments, South Muskham DESIGNATION: Scheduled Monument DESIGNATION: Declining DENORMER TYPE: No DESIGNATION: Declining DENORMER TYPE: No DENORMER TYPE: No DENORMER TYPE: Private Bowl barrow 160m south east of Wharf Farm, Thorpe DESIGNATION: Scheduled Monument DESIGNATION: Scheduled Monument DESIGNATION: Scheduled Monument DESIGNATION: Declining DENORMER TYPE: No DESIGNATION: Declining DENORMER TYPE: No DENORMER TYPE: N	SITE NAME:	Iron Age settlement, South Muskham		
RENCIPAL VULNERABILITY: Arable ploughing NEWENTRY: No DUNNER TYPE Private CONTACT: Ben Robinson 01604 735460 STE NAME: Site of pit alignments, South Muskham Scheduled Monument UST ENTRY NUMBER: 1003493 CONDITION: Extensive significant problems TREND: Declining RENCIPAL VULNERABILITY: Arable ploughing NEWENTRY: No DOWNER TYPE: Private CONTACT: Ben Robinson 01604 735460 STE NAME: Bowl barrow 160m south east of Wharf Farm, Thorpe SEGIGNATION: Scheduled Monument UST ENTRY NUMBER: 1017563 CONDITION: Extensive significant problems TREND: Declining PRINCIPAL VULNERABILITY: Arable ploughing NEWENTRY: No DOWNER TYPE: Private CONTACT: Ben Robinson 01604 735460 STE NAME: Newark CESIGNATION: Conservation Area, 351 LBs, RPG grade II, 5 SMs NEWENTRY: No CONDITION: Very bad TREND: Unknown AULINERABILITY: Medium CONTACT: Amy Schofield (LPA) 01636 65585 STE NAME: Ollerton, Ollerton and Boughton CONTACT: Amy Schofield (LPA) 01636 65585 STE NAME: Upton DESIGNATION: Conservation Area, 10 LBs NEWENTRY: No AULINERABILITY: Medium CONTACT: Amy Schofield (LPA) 01636 65585 STE NAME: Upton DESIGNATION: Conservation Area, 22 LBs NEWENTRY: No DESIGNATION: Conservation Area, 22 LBs NEWENTRY: No DESIGNATION: Conservation Area, 22 LBs NEWENTRY: No	designation:	Scheduled Monument	LIST ENTRY NUMBER:	1003494
Deviner TYPE: Streame: Site of pit alignments, South Muskham Scheduled Monument Extensive significant problems Extensive significant problems Reincipal vulnerability: Arable ploughing Bowl barrow 160m south east of Wharf Farm, Thorpe Scheduled Monument UST ENTRY NUMBER: 1003493 Declining NEW ENTRY: No Declining Reincipal vulnerability: Arable ploughing Bowl barrow 160m south east of Wharf Farm, Thorpe Scheduled Monument UST ENTRY NUMBER: 1017563 Extensive significant problems TREND: Declining Reincipal vulnerability: Arable ploughing New ENTRY: No Descination Conservation Area, 351 LBs, RPG grade II, 5 SMs New ENTRY: No Descination: Conservation Area, 351 LBs, RPG grade II, 5 SMs New ENTRY: No Descination: Conservation Area, 10 LBs NEW ENTRY: No Descination: Conservation Area, 10 LBs NEW ENTRY: No Descination: Conservation Area, 10 LBs New ENTRY: No Descination: Conservation Area, 22 LBs New ENTRY: No Descination: Conservation Area, 22 LBs New ENTRY: No Unknown Hedium Contact: Amy Schofield (LPA) 01636 65585 STE NAME Upton Designation: Conservation Area, 22 LBs New ENTRY: No Unknown Hedium Contact: Amy Schofield (LPA) 01636 65585	CONDITION:	Extensive significant problems	TREND:	Declining
SITE NAME: Site of pit alignments, South Muskham Scheduled Monument LIST ENTRY NUMBER: 1003493 Extensive significant problems TREND: Declining RENDIAN VULNERABILITY: Arable ploughing NEW ENTRYP: No DEVINER TYPE: Private CONTACT: Ben Robinson 01604 735460 SITE NAME: Bowl barrow 160m south east of Wharf Farm, Thorpe DESIGNATION: Scheduled Monument LIST ENTRY NUMBER: 1017563 CONDITION: Extensive significant problems TREND: Declining REND: Declining REND: Declining NEW ENTRYP: No DOWNER TYPE: Private CONTACT: Ben Robinson 01604 735460 SITE NAME: Newark DESIGNATION: CONSERVATION: CONTACT: Ben Robinson 01604 735460 SITE NAME: Newark DESIGNATION: CONSERVATION: CONSERVATION: CONTACT: Ben Robinson 01604 735460 SITE NAME: Newark DESIGNATION: CONSERVATION: CONSERVATION Area, 351 LBs, RPG grade II, 5 SMs NEW ENTRYP: No CONDITION: Very bad TREND: Unknown AULINERABILITY: Medium CONTACT: Amy Schofield (LPA) 01636 65585 SITE NAME: Ollerton, Ollerton and Boughton CONSTRUCT: Amy Schofield (LPA) 01636 65585 SITE NAME: Upton DESIGNATION: CONSERVATION Area, 22 LBs NEW ENTRYP: No DESIGNATION: Very bad TREND: Unknown	PRINCIPAL VULNERABILITY:	Arable ploughing	NEW ENTRY?:	No
Scheduled Monument UST ENTRY NUMBER: 1003493 CONDITION: Extensive significant problems TREND: Declining NEW ENTRY!: No CONTACT: Ben Robinson 01604 735460 BETE NAME: Bowl barrow 160m south east of Wharf Farm, Thorpe DESIGNATION: Scheduled Monument UST ENTRY NUMBER: 1017563 CONDITION: Extensive significant problems TREND: Declining RINGUIPAL VULNERABILITY: Arable ploughing NEW ENTRY: No CONTACT: Ben Robinson 01604 735460 DESIGNATION: CONTACT: May Schofield (LPA) 01636 65585 SETE NAME: Newark DESIGNATION: CONTACT: Amy Schofield (LPA) 01636 65585 SETE NAME: Ollerton, Ollerton and Boughton DESIGNATION: Conservation Area, 10 LBs NEW ENTRY: No CONTACT: Amy Schofield (LPA) 01636 65585 SETE NAME: Ollerton, Ollerton and Boughton CONTACT: Amy Schofield (LPA) 01636 65585 SETE NAME: Upton DESIGNATION: Conservation Area, 22 LBs NEW ENTRY: No LINKNOWN DESIGNATION: Conservation Area, 22 LBs NEW ENTRY: No LINKNOWN DESIGNATION: Conservation Area, 22 LBs NEW ENTRY: No LINKNOWN DESIGNATION: Conservation Area, 22 LBs NEW ENTRY: No LINKNOWN	OWNER TYPE:	Private	CONTACT:	Ben Robinson 01604 735460
Extensive significant problems TREND: Declining RINCIPAL VULNERABILITY: Arable ploughing Private Private Bowl barrow 160m south east of Wharf Farm, Thorpe DESIGNATION: Scheduled Monument DESIGNATION: Extensive significant problems Private Declining RINCIPAL VULNERABILITY: Arable ploughing RINCIPAL VULNERABILITY: No DESIGNATION: Conservation Area, 351 LBs, RPG grade II, 5 SMs REW ENTRY: No DESIGNATION: Very bad TREND: Unknown VULNERABILITY: Medium CONTACT: Amy Schofield (LPA) 01636 65585 SITE NAME: Ollerton, Ollerton and Boughton CONTACT: Amy Schofield (LPA) 01636 65585 SITE NAME: Ollerton: Conservation Area, 10 LBs NEW ENTRY: No CONTACT: Amy Schofield (LPA) 01636 65585 SITE NAME: Upton Very bad TREND: Unknown VULNERABILITY: Medium CONTACT: Amy Schofield (LPA) 01636 65585 SITE NAME: Upton Very bad TREND: Unknown Very bad TREND: Unknown Very bad TREND: Unknown	SITE NAME:	Site of pit alignments, South Muskham		
REINCEIPAL VULNERABILITY: Arable ploughing NEW ENTRYP: No DENORTHYPE: Private CONTACT: Ben Robinson 01604 735460 STE NAME: Bowl barrow 160m south east of Wharf Farm, Thorpe DESIGNATION: Scheduled Monument LIST ENTRY NUMBER: 1017563 CONDITION: Extensive significant problems TREND: Declining REINCIPAL VULNERABILITY: Arable ploughing NEW ENTRYP: No DOWNER TYPE: Private CONTACT: Ben Robinson 01604 735460 STE NAME: Newark DESIGNATION: Conservation Area, 351 LBs, RPG grade II, 5 SMs NEW ENTRYP: No CONDITION: Very bad TREND: Unknown AULNERABILITY: Medium CONTACT: Amy Schofield (LPA) 01636 65585 STE NAME: Ollerton, Ollerton and Boughton CONTACT: Amy Schofield (LPA) 01636 65585 STE NAME: Ulnknown AULNERABILITY: Medium CONTACT: Amy Schofield (LPA) 01636 65585 STE NAME: Ulnknown AULNERABILITY: Medium CONTACT: Amy Schofield (LPA) 01636 65585 STE NAME: Ulnknown AULNERABILITY: Medium CONTACT: Amy Schofield (LPA) 01636 65585 STE NAME: Ulnknown AULNERABILITY: Medium CONTACT: Amy Schofield (LPA) 01636 65585 STE NAME: Ulnknown AULNERABILITY: Medium CONTACT: Amy Schofield (LPA) 01636 65585 STE NAME: Ulnknown AULNERABILITY: Medium CONTACT: Amy Schofield (LPA) 01636 65585	DESIGNATION:	Scheduled Monument	LIST ENTRY NUMBER:	1003493
DWINER TYPE: Private CONTACT: Ben Robinson 01604 735460 BITE NAME: Bowl barrow 160m south east of Wharf Farm, Thorpe DESIGNATION: Scheduled Monument LIST ENTRY NUMBER: 1017563 CONDITION: Extensive significant problems TREND: Declining PRINCIPAL VULNERABILITY: Arable ploughing NEW ENTRY: No DWINER TYPE: Private CONTACT: Ben Robinson 01604 735460 BITE NAME: Newark DESIGNATION: Conservation Area, 351 LBs, RPG grade II, 5 SMs NEW ENTRY: No CONDITION: Very bad TREND: Unknown AULINERABILITY: Medium CONTACT: Amy Schofield (LPA) 01636 65585 BITE NAME: Ollerton, Ollerton and Boughton CONDITION: Very bad TREND: Unknown AULINERABILITY: No CONDITION: Very bad TREND: Unknown AULINERABILITY: Medium CONTACT: Amy Schofield (LPA) 01636 65585 BITE NAME: Ultron Wedium CONTACT: Amy Schofield (LPA) 01636 65585 BITE NAME: Ultron CONTACT: Amy Schofield (LPA) 01636 65585 BITE NAME: Upton CONTACT: Amy Schofield (LPA) 01636 65585 BITE NAME: Upton CONTACT: Amy Schofield (LPA) 01636 65585 BITE NAME: Upton CONTACT: Amy Schofield (LPA) 01636 65585 BITE NAME: Upton CONTACT: Amy Schofield (LPA) 01636 65585 BITE NAME: Upton CONTACT: Amy Schofield (LPA) 01636 65585 BITE NAME: Upton CONTACT: Amy Schofield (LPA) 01636 65585 BITE NAME: Upton CONTACT: Amy Schofield (LPA) 01636 65585	CONDITION:	Extensive significant problems	TREND:	Declining
BOWL BATTON: Scheduled Monument LIST ENTRY NUMBER: 1017563 CONDITION: Extensive significant problems TREND: Declining PRINCIPAL VULNERABILITY: Arable ploughing NEW ENTRY?: No DESIGNATION: Conservation Area, 351 LBs, RPG grade II, 5 SMs NEW ENTRY?: No CONTACT: Ben Robinson 01604 735460 TREND: Unknown Very bad TREND: Unknown Volunerability: Medium Contact: Amy Schofield (LPA) 01636 65585 TREND: Unknown Very bad TREND: Unknown	PRINCIPAL VULNERABILITY:	Arable ploughing	NEW ENTRY?:	No
Designation: Scheduled Monument LIST ENTRY NUMBER: 1017563 CONDITION: Extensive significant problems TREND: Declining PRINCIPAL VULNERABILITY: Arable ploughing NEW ENTRY): No DEVINER TYPE: Private CONTACT: Ben Robinson 01604 735460 SITE NAME: Newark DESIGNATION: Conservation Area, 351 LBs, RPG grade II, 5 SMs NEW ENTRY): No CONDITION: Very bad TREND: Unknown AMULIERABILITY: Medium CONTACT: Amy Schoffield (LPA) 01636 65585 SITE NAME: Ollerton, Ollerton and Boughton DESIGNATION: Conservation Area, 10 LBs NEW ENTRY): No CONDITION: Very bad TREND: Unknown AMULIERABILITY: Medium CONTACT: Amy Schoffield (LPA) 01636 65585 SITE NAME: Unknown AMULIERABILITY: Medium CONTACT: Amy Schoffield (LPA) 01636 65585 SITE NAME: Upton CONTACT: Amy Schoffield (LPA) 01636 65585 SITE NAME: Upton CONTACT: Amy Schoffield (LPA) 01636 65585 SITE NAME: Upton CONTACT: Amy Schoffield (LPA) 01636 65585	OWNER TYPE:	Private	CONTACT:	Ben Robinson 01604 735460
Extensive significant problems TREND: Declining NEW ENTRYP: No Development Type: Private Private Newark Designation: Conservation Area, 351 LBs, RPG grade II, 5 SMs NEW ENTRYP: No CONDITION: Very bad TREND: Unknown Amy Schofield (LPA) 01636 65585 SITE NAME: Ollerton, Ollerton and Boughton Designation: Conservation Area, 10 LBs NEW ENTRYP: No CONDITION: Very bad TREND: Unknown CONTACT: Amy Schofield (LPA) 01636 65585 SITE NAME: Ollerton, Ollerton and Boughton CONTACT: Amy Schofield (LPA) 01636 65585 SITE NAME: Unknown CONTACT: Amy Schofield (LPA) 01636 65585 SITE NAME: Unknown CONTACT: Amy Schofield (LPA) 01636 65585 SITE NAME: Unknown CONTACT: Amy Schofield (LPA) 01636 65585 SITE NAME: Upton CONTACT: Amy Schofield (LPA) 01636 65585 SITE NAME: Upton CONTACT: Amy Schofield (LPA) 01636 65585 SITE NAME: Upton CONTACT: Amy Schofield (LPA) 01636 65585 SITE NAME: Upton CONTACT: No CONTACT: Amy Schofield (LPA) 01636 65585 SITE NAME: Upton CONTACT: Amy Schofield (LPA) 01636 65585 SITE NAME: Upton CONTACT: Amy Schofield (LPA) 01636 65585 SITE NAME: Upton CONTACT: Amy Schofield (LPA) 01636 65585 SITE NAME: Upton CONTACT: Amy Schofield (LPA) 01636 65585	SITE NAME:	Bowl barrow 160m south east of Wharf Farm, Tho	orpe	
PRINCIPAL VULNERABILITY: Arable ploughing NEW ENTRY?: No DESIGNATION: Conservation Area, 351 LBs, RPG grade II, 5 SMs NEW ENTRY?: No CONDITION: Very bad TREND: Unknown WULNERABILITY: Medium CONTACT: Amy Schofield (LPA) 01636 65585 SITE NAME: Ollerton, Ollerton and Boughton CONDITION: Very bad TREND: Unknown CONDITION: Conservation Area, 10 LBs NEW ENTRY?: No CONDITION: Very bad TREND: Unknown WULNERABILITY: Medium CONTACT: Amy Schofield (LPA) 01636 65585 SITE NAME: Unknown WULNERABILITY: Medium CONTACT: Amy Schofield (LPA) 01636 65585 SITE NAME: Unknown WULNERABILITY: Medium CONTACT: No CONDITION: Very bad TREND: Unknown WULNERABILITY: No CONTACT: Amy Schofield (LPA) 01636 65585 SITE NAME: Upton CONTACT: Amy Schofield (LPA) 01636 65585 SITE NAME: Upton CONTACT: No CONTACT: Amy Schofield (LPA) 01636 65585 SITE NAME: Upton CONTACT: No CONTACT: Amy Schofield (LPA) 01636 65585 SITE NAME: Upton CONTACT: No CONTACT: Amy Schofield (LPA) 01636 65585 SITE NAME: Upton CONTACT: Amy Schofield (LPA) 01636 65585 SITE NAME: Upton CONTACT: Amy Schofield (LPA) 01636 65585 SITE NAME: Upton CONTACT: Amy Schofield (LPA) 01636 65585 SITE NAME: Upton CONTACT: Amy Schofield (LPA) 01636 65585 SITE NAME: Upton CONTACT: Amy Schofield (LPA) 01636 65585	Designation:	Scheduled Monument	LIST ENTRY NUMBER:	1017563
Private Private CONTACT: Ben Robinson 01604 735460 SITE NAME: Newark DESIGNATION: Conservation Area, 351 LBs, RPG grade II, 5 SMs NEW ENTRY: No CONDITION: Very bad TREND: Unknown AULNERABILITY: Medium CONTACT: Amy Schofield (LPA) 01636 65585 SITE NAME: Ollerton, Ollerton and Boughton CONDITION: Very bad TREND: Unknown AULNERABILITY: No CONDITION: Very bad TREND: Unknown AULNERABILITY: Medium CONTACT: Amy Schofield (LPA) 01636 65585 SITE NAME: Unknown AULNERABILITY: No CONDITION: Very bad TREND: Unknown AULNERABILITY: No CONTACT: Amy Schofield (LPA) 01636 65585 SITE NAME: Upton CONTACT: No CONTACT: N	CONDITION:	Extensive significant problems	TREND:	Declining
Newark Conservation Area, 35 I LBs, RPG grade II, 5 SMs New entry: No Condition: Very bad Trend: Unknown Medium Contact: Amy Schofield (LPA) 01636 65585 SITE NAME: Ollerton, Ollerton and Boughton Conservation Area, 10 LBs New entry: No Condition: Very bad Trend: Unknown Medium Contact: Amy Schofield (LPA) 01636 65585 STE NAME: Ollerton, Ollerton and Boughton Conservation Area, 10 LBs New entry: No Condition: Very bad Trend: Unknown Medium Contact: Amy Schofield (LPA) 01636 65585 SITE NAME: Upton Conservation Area, 22 LBs New entry: No Condition: Very bad Trend: Unknown Contact: No Conservation Area, 22 LBs New entry: No Condition: Very bad Trend: Unknown	PRINCIPAL VULNERABILITY:	Arable ploughing	NEW ENTRY?:	No
Conservation Area, 35 I LBs, RPG grade II, 5 SMs NEW ENTRY?: No CONDITION: Very bad TREND: Unknown WULNERABILITY: Medium CONTACT: Amy Schofield (LPA) 01636 65585 SITE NAME: Ollerton, Ollerton and Boughton CONDITION: Conservation Area, 10 LBs NEW ENTRY?: No CONDITION: Very bad TREND: Unknown WULNERABILITY: Medium CONTACT: Amy Schofield (LPA) 01636 65585 SITE NAME: Upton DESIGNATION: Conservation Area, 22 LBs NEW ENTRY?: No CONDITION: Very bad TREND: Unknown DESIGNATION: Conservation Area, 22 LBs NEW ENTRY?: No CONDITION: Very bad TREND: Unknown	OWNER TYPE:	Private	CONTACT:	Ben Robinson 01604 735460
Very bad TREND: Unknown WULNERABILITY: Medium CONTACT: Amy Schofield (LPA) 01636 65585 SITE NAME: Ollerton, Ollerton and Boughton CONDITION: Conservation Area, 10 LBs NEW ENTRY?: No CONDITION: Very bad TREND: Unknown WULNERABILITY: Medium CONTACT: Amy Schofield (LPA) 01636 65585 SITE NAME: Upton DESIGNATION: Conservation Area, 22 LBs NEW ENTRY?: No CONDITION: Very bad TREND: Unknown DESIGNATION: Conservation Area, 22 LBs NEW ENTRY?: No CONDITION: Very bad TREND: Unknown	SITE NAME:	Newark		
Medium CONTACT: Amy Schofield (LPA) 01636 65585 SITE NAME: Ollerton, Ollerton and Boughton DESIGNATION: Conservation Area, 10 LBs Very bad TREND: Unknown VULNERABILITY: Amy Schofield (LPA) 01636 65585 SITE NAME: Upton DESIGNATION: Conservation Area, 22 LBs NEW ENTRY?: No TREND: Unknown NEW ENTRY?: No Upton DESIGNATION: Conservation Area, 22 LBs NEW ENTRY?: No Unknown	DESIGNATION:	Conservation Area, 351 LBs, RPG grade II, 5 SMs	NEW ENTRY?:	No
Ollerton, Ollerton and Boughton Conservation Area, 10 LBs NEW ENTRY?: No CONDITION: Very bad TREND: Unknown CONTACT: Amy Schofield (LPA) 01636 65585 SITE NAME: Upton DESIGNATION: Conservation Area, 22 LBs NEW ENTRY?: No Unknown Unknown Very bad TREND: Unknown	CONDITION:	Very bad	TREND:	Unknown
CONSERVATION: Conservation Area, 10 LBs NEW ENTRY?: No TREND: Unknown VULNERABILITY: Medium CONTACT: Amy Schofield (LPA) 01636 65585 SITE NAME: Upton DESIGNATION: Conservation Area, 22 LBs NEW ENTRY?: No TREND: Unknown	VULNERABILITY:	Medium	CONTACT:	Amy Schofield (LPA) 01636 655857
Very bad TREND: Unknown WULNERABILITY: Medium CONTACT: Amy Schofield (LPA) 01636 65585 SITE NAME: Upton DESIGNATION: Conservation Area, 22 LBs NEW ENTRY?: No CONDITION: Very bad TREND: Unknown	SITE NAME:	Ollerton, Ollerton and Boughton		
Medium CONTACT: Amy Schofield (LPA) 01636 65585 SITE NAME: Upton DESIGNATION: Conservation Area, 22 LBs Very bad TREND: Unknown	DESIGNATION:	Conservation Area, 10 LBs	NEW ENTRY?:	No
Upton DESIGNATION: Conservation Area, 22 LBs NEW ENTRY?: No CONDITION: Very bad TREND: Unknown	CONDITION:	Very bad	TREND:	Unknown
DESIGNATION: Conservation Area, 22 LBs NEW ENTRY?: No CONDITION: Very bad TREND: Unknown	VULNERABILITY:	Medium	CONTACT:	Amy Schofield (LPA) 01636 655857
CONDITION: Very bad TREND: Unknown	SITE NAME:	Upton		
,	designation:	Conservation Area, 22 LBs	NEW ENTRY?:	No
VULNERABILITY: Low CONTACT: Amy Schofield (LPA) 01636 65585	CONDITION:	Very bad	TREND:	Unknown
	VULNERABILITY:	Low	CONTACT:	Amy Schofield (LPA) 01636 655857

PRIORITY CATEGORIES

- Immediate risk of further rapid deterioration or loss of fabric; no
- solution agreed. Immediate risk of further rapid deterioration or loss of fabric; solution agreed but not yet
- implemented.

 C Slow decay; no solution agreed.
- D Slow decay; solution agreed but not yet implemented.

 E Under repair or in fair to good repair, but no user identified; or under threat of vacancy with no obvious new user (applicable only to buildings capable of beneficial use) use).


Repair scheme in progress and (where applicable) end use or user identified; or functionally redundant buildings with new use agreed but not yet implemented.

NOTE Last year's priority category is shown in brackets (otherwise, New Entry is noted).

ABBREVIATIONS

CA Conservation Area Listed Building LPA Local Planning Author NP National Park RPG Registered Park and G SM Scheduled Monumen UA Unitary Authority WHS World Heritage Site Conservation Area Listed Building Local Planning Authority National Park Registered Park and Garden Scheduled Monument

RUSHCLIFFE



© Historic England

SITE NAME: Conservatory at Flintham Hall,

Listed Building grade I, RPG DESIGNATION: grade II, CA

Private

CONDITION: Poor

OCCUPANCY: Occupied/in use

PRIORITY CATEGORY: F(C)

OWNER TYPE:

LIST ENTRY NUMBER:

LIST ENTRY NUMBER: 1272727 Conservatory, 1853-59, integral to house. Cast iron superstructure with high percentage of original glass, deteriorating and failing due in part to ventilation problems and water ingress leading to loss of historic fabric. Water damage to interior stonework. Some repair work has been carried out.

Contact: Ben Robinson 01604 735460



© Historic England

SITE NAME:	Church of St Giles, Fern Road, Cropwell Bishop	
DESIGNATION:	Listed Place of Worship grade I	
CONDITION:	Poor	
PRIORITY CATEGORY:	C (F)	
OWNER TYPE:	Religious organisation	
LIST ENTRY NUMBER:	1045650	

Church dating back to the C13, with numerous problems. There are signs that extensive structural movement is causing damage to the historic fabric. It is not clear if this movement is ongoing. Repairs required to the rainwater goods, drainage and roofs were completed in 2015. A period of monitoring should follow to establish effect on ground movement and any corresponding movement cracks in masonry.

Contact: Jon Breckon 01604 735449




© Historic England

SITE NAME:	Parish Church of St Andrew, Church Lane, Langar, Langar cum Barnstone
DESIGNATION:	Listed Place of Worship grade I, CA
CONDITION:	Poor
PRIORITY CATEGORY:	C (C)
OWNER TYPE:	Religious organisation

Prominent crossing tower with crenellated parapets. Structural repairs to the north transept were completed in 2013 via a Repair Grant for Places of Worship scheme, funded by the Heritage Lottery Fund. There remain a number of rainwater management issues and dampness in low level masonry still threatens several important monuments within the church.

A large village church. Heavily restored in the 1860s.

Contact: Jon Breckon 01604 735449



© Historic England

SITE NAME:	Church of St Helen, Church Lane, Thoroton
DESIGNATION:	Listed Place of Worship grade I, CA
CONDITION:	Very bad
PRIORITY CATEGORY:	A (A)
OWNER TYPE:	Religious organisation
LIST ENTRY NUMBER:	1272720

1264793

Church, C12 origin with C13 and C14 work. Restored and partly rebuilt in 1869 by J Hakewill. The church has numerous problems, such as heavily eroded and unstable masonry, structural faults, slipped slates and leaking rainwater goods. A Heritage Lottery Fund grant for urgent masonry repairs was awarded in 2015. It is expected that repair works to tackle some of the problems will commence in summer 2016.

Contact: Ben Robinson 01604 735460

SITE NAME:	Margidunum Roman Station, East Bridgford / Shelford and Newton / Bingham / Car Colston		
DESIGNATION:	Scheduled Monument	LIST ENTRY NUMBER:	1006395
CONDITION:	Extensive significant problems	TREND:	Declining
PRINCIPAL VULNERABILITY:	Arable ploughing	NEW ENTRY?:	No
OWNER TYPE:	Private	CONTACT:	Ben Robinson 01604 735460

PRIORITY CATEGORIES

- Immediate risk of further rapid deterioration or loss of fabric; no
- solution agreed. Immediate risk of further rapid deterioration or loss of fabric; solution agreed but not yet implemented.
- Slow decay; no solution agreed.
- Slow decay; solution agreed but F not yet implemented.
- Under repair or in fair to good repair, but no user identified; or under threat of vacancy with no obvious new user (applicable only to buildings capable of beneficial
- Repair scheme in progress and (where applicable) end use or user identified; or functionally redundant buildings with new use agreed but not yet implemented.

Last year's priority category is shown in brackets (otherwise, New Entry is noted).

ABBREVIATIONS

Conservation Area Listed Building Local Planning Authority National Park I PA ΝP Registered Park and Garden Scheduled Monument RPG Unitary Authority World Heritage Site

LIST ENTRY NUMBER:

SITE NAME:	Succession of rectilinear enclosures south west of Shelford Manor, Shelford and Newton		
DESIGNATION:	Scheduled Monument	LIST ENTRY NUMBER:	1006372
CONDITION:	Extensive significant problems	TREND:	Declining
PRINCIPAL VULNERABILITY:	Arable ploughing	NEW ENTRY?:	No
OWNER TYPE:	Private	CONTACT:	Ben Robinson 01604 735460

RUTLAND (UA)



© Historic England

SITE NAME:	Old Hall ruins, Exton Park, Exton
DESIGNATION:	Scheduled Monument and Listed Building grade II, RPG grade II
CONDITION:	Fair
OCCUPANCY:	N/A
PRIORITY CATEGORY:	C (C)
OWNER TYPE:	Private

1005477 and 1073771

is being managed, but the ruins are decaying steadily. Parts are well preserved, particularly the south elevation and chimneys. The west gable is vulnerable with cracks, open joints and unsupported masonry.

Remains of a Hall house, late C16/early C17, located in C19 pleasure grounds, c150 metres south of house, with remains of C17 terraces to south east. Vegetation growth

Contact: Ben Robinson 01604 735460

25
3

0	Historic	England
---	----------	---------

SITE NAME:	Oakham Castle walls, Market Place, Oakham
DESIGNATION:	Scheduled Monument, 2 LBs, CA
CONDITION:	Poor
OCCUPANCY:	N/A
PRIORITY CATEGORY:	F (B)
OWNER TYPE:	Local authority

1010702

Remains of the curtain walls of Oakham castle, set within earthen ramparts, thought to date to the C12 and C13. The exposed stonework has been subject to decay and displacement by vegetation. In August 2014, a second phase Heritage Lottery Fund grant application was successful for a major programme of essential restoration and development of the site as a cultural centre for Rutland, with improved visitor and community facilities. Works to remove vegetation and consolidate the curtain walls are currently underway and it is possible that this work will be complete by the time of publication.

Contact: Helen Woodhouse 01604 735460



© Historic England

SITE NAME:	Church of St Mary, Church Lane, Greetham
DESIGNATION:	Listed Place of Worship grade I, CA
CONDITION:	Poor
PRIORITY CATEGORY:	C (New entry)
OWNER TYPE:	Religious organisation
LIST ENTRY NUMBER:	1073218

Church, mainly C13-C15 work but with some early C11 remains. The church was restored in 1897 by JA Cossins. The nave roof covering is over 100 years old and has been extensively patch repaired, but leaks persist. Some of the gutters are holding water and there is timber decay to the roof structure internally. The nave roof and associated timberwork requires repair and renewal. The church is seeking grants to assist with the problems.

Contact: Jon Breckon 01604 735449

PRIORITY CATEGORIES

- Immediate risk of further rapid deterioration or loss of fabric; no
- solution agreed. Immediate risk of further rapid deterioration or loss of fabric; solution agreed but not yet implemented.
- C Slow decay; no solution agreed.
- Slow decay; solution agreed but F not yet implemented.
- Under repair or in fair to good repair, but no user identified; or under threat of vacancy with no obvious new user (applicable only to buildings capable of beneficial
- Repair scheme in progress and (where applicable) end use or user identified; or functionally redundant buildings with new use agreed but not yet implemented.

Last year's priority category is shown in brackets (otherwise. New Entry is noted).

ABBREVIATIONS

Conservation Area Listed Building Local Planning Authority National Park I PA ΝP RPG Registered Park and Garden Scheduled Monument Unitary Authority World Heritage Site

This document is one in a series of publications produced as part of Historic England's national Heritage at Risk programme. More information about Heritage at Risk and other titles in the series can be found at HistoricEngland.org.uk/har

Heritage at Risk

Published October 2016

1 Waterhouse Square

138–142 Holborn

London EC1N 2ST

© Copyright Historic England 2016

