


Dutch who cleared the land, traded with the Indians and built farms. Seeking social contact and outlets for their products, they established the first public ferry in 1750, to Bergen Point in New Jersey.


Staten Island transportation took its second step in 1764, when the route of a New York-Philadelphia stagecoach service, using ferries to connect to Manhattan Island and New Jersey, lay across the island. One of the ferries was across the Kill van Kull, roughly where the Bayonne Bridge now stands.

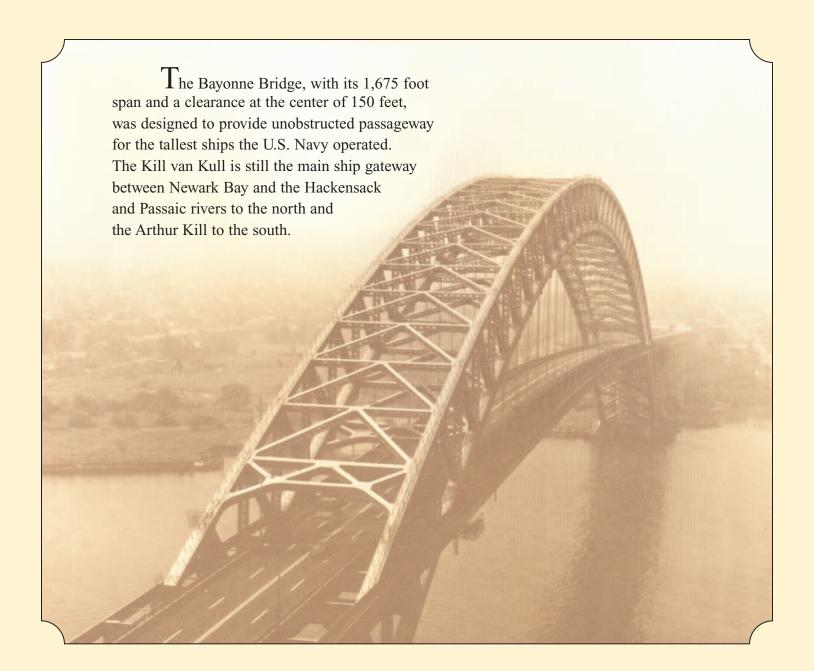
Eventually the ferries were converted to steam and their service expanded, but they served only to move local people and goods to and from the island. It was only with the invention of the automobile, the vehicle that changed the economic complexion of the nation, that throughways to connect distant communities were warranted.











## BAYONNE BRIDGE CHRONOLOGY

1928 July 1931 May 5th	Construction on the Bridge begins  Official resolution designating name of Kill van Kull Bridge "The Bayonne Bridge."	1964 1964	Staten Island Bridges Administration Headquarters shifted from the Bayonne Administration Building to Goethals Bridge. Willowbrook Expressway connection opens
1931	Bridge Dedication Nov. 14 - The Bridge, then the longest steel arch in the world, was opened to traffic on Nov. 15 with a four-lane roadway and one sidewalk.	1970	between Bayonne Bridge and Staten Island Expressway connecting Bayonne and Verrazano- Narrows Bridge. One-way toll collection implemented.
1931	American Institute of Steel Construction awarded the Bayonne Bridge its annual award of merit as the most beautiful steel bridge in Class A.	1976	Cumulative vehicle traffic reaches 100 million.
		1980	Cumulative vehicle traffic reaches 116.5 million.
1932	462,800 vehicles cross the Bridge in its first full year of operation.	1981	The Bayonne Bridge 50th Anniversary and Rededication
1940	The 5¢ toll for pedestrians was discontinued.	1991	Ship collides into the Bayonne Bridge on October 12, resulting in complete closure of span and
1951	The Port Authority and City of Bayonne redesigned the Bayonne Bridge plaza, putting in new strubbery		considerable repairs.
	and trees, benches and walks.	1997	E-ZPass, an electronic form of toll collection, debuts at Bayonne Bridge June 29.
1953	Cumulative vehicle traffic reaches 25 million.	1997	Cumulative vehicle traffic reaches 200 million.
1956	Land under Bayonne Bridge approach was donated by Port Authority to the Bayonne community for the Juliette Street Playground.	1999	PA began \$33 Million multi-year Bayonne Bridge Deck Rehabilitation project. This was the first replacement of any of the bridge's primary
1956	Silver anniversary of Bayonne Bridge.		structural elements.
1962	Cumulative vehicle traffic reach 50 million.	2006	Diamond anniversary of Bayonne Bridge.
1964	Completion of \$2.8 million toll plaza in Staten Island for the Bayonne Bridge which included a new one-story field office and six toll lanes.	2011	80th anniversary of Bayonne Bridge.

