2013 WORLD POPULATION DATA SHEET



Explore population trends through interactive graphics

POPULATION DATA / 2

REGIONAL CLOSE-UP / 3

FACTORS THAT AFFECT POPULATION GROWTH / 4

REGIONAL TOTAL FERTILITY RATE / 5

DEMOGRAPHIC DIVIDE: NIGER & NETHERLANDS / 6

30 MOST POPULOUS CITIES / 7

POOREST COUNTRIES/GREATEST POPULATION INCREASE / 8

WEALTH DISPARITIES / 9

CASE STUDY: UGANDA & CAMBODIA / 10

CREDITS / 11



POPULATION **DATA**



REGIONAL CLOSE-UP

CLICK A REGION FOR COUNTRY BREAKDOWNS



LATIN AMERICA & THE CARIBBEAN

2013: **606 Million**

2050: **780 Million**

-HILLION REPORTED HONOR PROPERTY OF THE

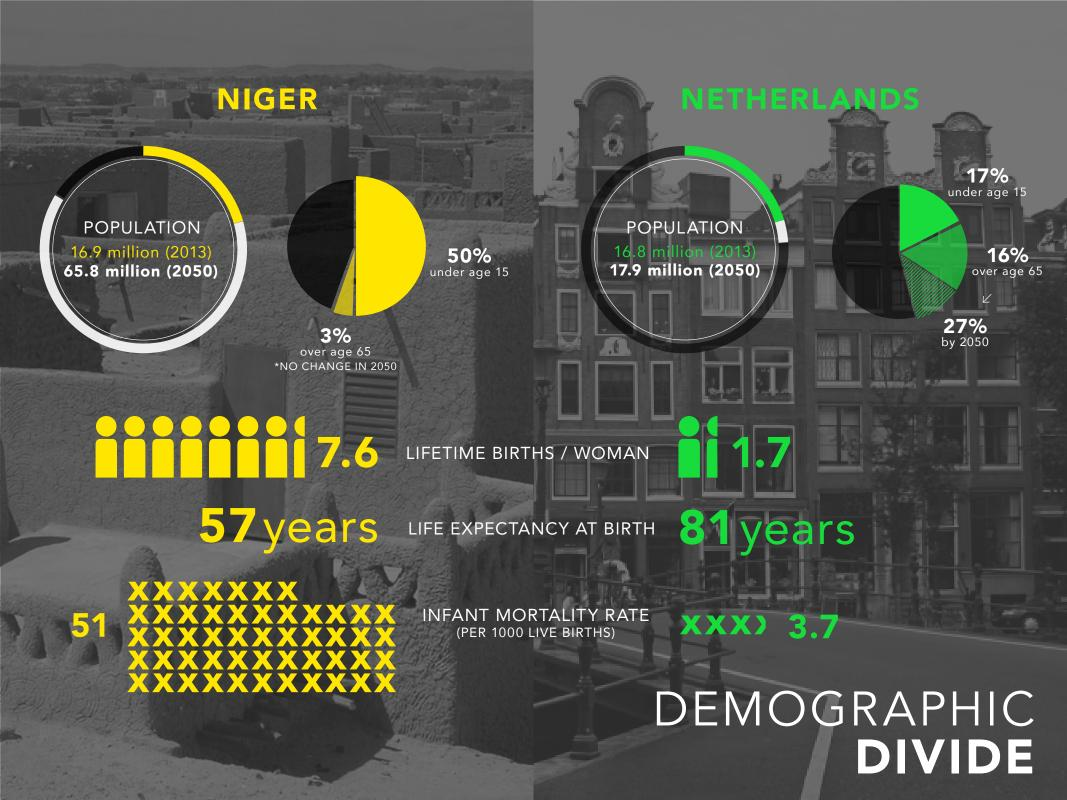
EUROPE

2013: **740 Million**

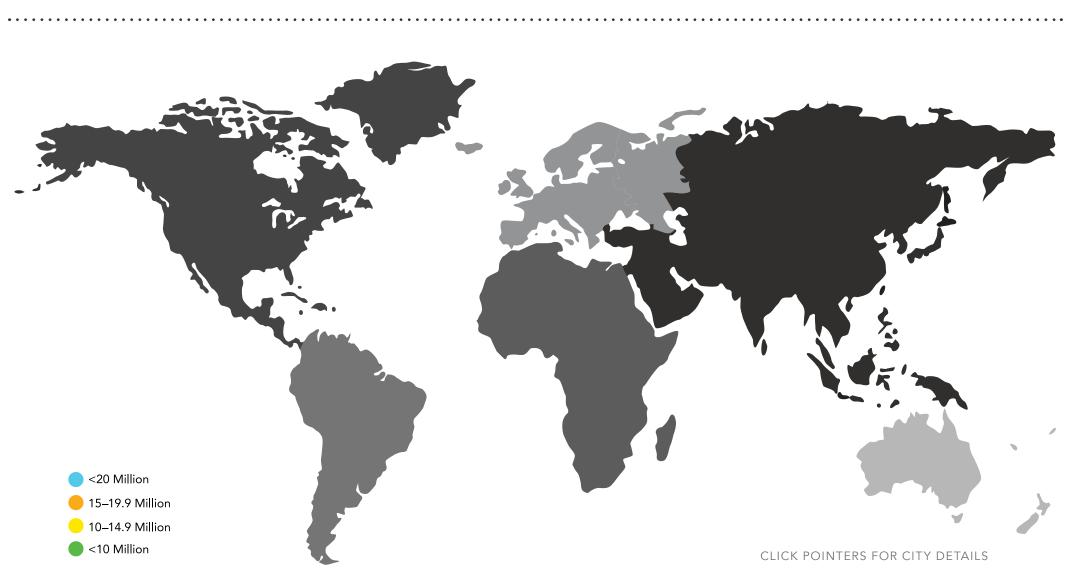
2050: **726 Million**







MOST POPULOUS CITIES



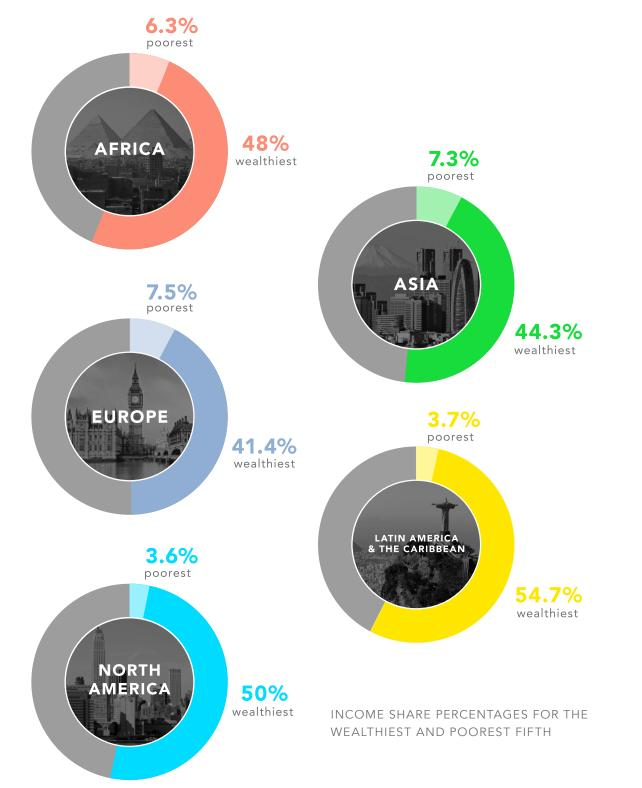
AFRICA 34 COUNTRIES





LATIN AMERICA & THE CARIBBEAN1 COUNTRY

POOREST COUNTRIES /
GREATEST POPULATION
INCREASE
CLICK A REGION FOR PROJECTED INCREASES



WEALTH DISPARITIES

Inequality in income and wealth is generally large around the world, especially in developing countries. Regionally, the percent share of income doesn't fluctuate greatly, with the wealthiest fifth generally receiving around half of the income and the poorest fifth receiving less than 10%. The wealthiest fifth has also accumulated almost five times the amount of wealth than the poorest fifth.


WENDY BALDWIN




CASE STUDY **UGANDA & CAMBODIA**

In Uganda, women from the poorest fifth of families have twice the number of children than those from the wealthiest fifth. In Cambodia, children in the poorest fifth of families are three times more likely to die before turning 5 than their counterparts in the wealthiest fifth of families.

Births per Woman



Deaths of Children Under Age 5 (per 1,000 Live Births)



Wealth Quintile

2013 **WORLD POPULATION**DATA SHEET

The Population Reference Bureau **informs** people around the world about population, health, and the environment, and **empowers** them to use that information to **advance** the well-being of current and future generations. PRB's 2013 World Population Data Sheet contains the latest demographic indicators for more than 200 countries, including current and projected population by country and region, births, deaths, natural increase, infant mortality, migration, life expectancy, HIV/AIDS prevalence, contraceptive use, and percent share of income of the poorest fifth and wealthiest fifth.

PHOTO CREDITS:

- ² Ken Usami/Photodisc/Getty Images
- ³ Gallo Images/the Agency Collection/Getty Images kokoroimages.com/Flickr/Getty Images lightkey/Vetta/Getty Images Manuel ROMARíS/Flickr/Getty Images Marcos Semola/Photographer's Choice RF/Getty Images Snap Decision/Photographer's Choice RF/Getty Images
- 4 Helena Lovincic/E+/Getty Images
- ⁵ IMAGEMORE Co., Ltd./Imagemore/Getty Images
- Trevor Kittelty/Shutterstock
 Floriano Rescigno/E+/Getty Images
- ⁸ Gallo Images/the Agency Collection/Getty Images

- kokoroimages.com/Flickr/Getty Images Manuel ROMARíS/Flickr/Getty Images Marcos Semola/Photographer's Choice RF/Getty Images
- Gallo Images/the Agency Collection/Getty Images kokoroimages.com/Flickr/Getty Images lightkey/Vetta/Getty Images Manuel ROMARíS/Flickr/Getty Images Marcos Semola/Photographer's Choice RF/Getty Images Snap Decision/Photographer's Choice RF/Getty Images
- ¹⁰ IMAGEMORE Co., Ltd./Imagemore/Getty Images MShep2/Vetta/Getty Images



POPULATION REFERENCE BUREAU PRB.ORG

1875 CONNECTICUT AVE., NW, SUITE 520 WASHINGTON, D.C. 20009 U.S.A.

202.483.1100 phone 202.328.3937 fax POPRFF@PRB.ORG e-mail DESIGNED BY EYES OF THE WORLD MEDIA GROUP EOWMG.COM

PRODUCED BY ERICHA GUDMASTAD MULTIMEDIA PRODUCER, PRB

© 2013 POPULATION REFERENCE BUREAU. ALL RIGHTS RESERVED.