USDA

United States Department of Agriculture





### Welcome

The Lassen National Forest is one of 155 national forests across the United States and one of 18 national forests in California. Covering 1.2 million acres, it lies at the crossroads of the Modoc Plateau, the Great Basin, the Cascade Range, and the Sierra Nevada Mountains in northeast California. The Lassen National Forest is a tremendous public asset that provides a variety of outdoor recreation opportunities to forest visitors.

Enjoy relaxing and camping at our many campgrounds, fishing at Lake Almanor, Eagle Lake, and Hat Creek, or hiking the Pacific Crest Trail. I'm sure you will find that perfect activity that will leave you wanting more.

I invite you to explore the Lassen National Forest and discover the abundant adventures that await you.

Jerry Bird Forest Supervisor

#### Supervisor's Office:

2550 Riverside Dr., Susanville, CA 96130 (530) 257-2151 TDD: (530) 257-6244 Hat Creek Ranger District: 43225 Hwy 299E, PO Box 220 Fall River Mills, CA. 96028 (530) 336-5521

Forest Service Pacific Southwest Region

REST SERVICE

(530) 336-5521
Eagle Lake Ranger District:
477-050 Eagle Lake Road,
Susanville, CA 96130
(530) 257-4188
Almanor Ranger District:
PO Box 767,
Chester, CA 96020

Chester, CA 96020 (530) 258-2141 (voice/TDD)





Photo: Antelope Creek, Almanor Ranger District

The Lassen National Forest has been an eyewitness to history. From the first Paleo-Indian hunter to follow big game through the area 12,000 years ago to the construction of a NASA-designed lookout tower in the 20th century, new people and new



technology have always been a part of the forest landscape here. Native peoples have called this area home for more than ten millennia and their descendants still live, work, and carry on cultural traditions in forest communities. Euro-American explorers and emigrants came to the forest during the 1800s on foot, horseback, or driving ox carts laden with the possessions of their life's work. They settled in this country and scratched out a living farming, ranching, and harvesting timber. President Teddy Roosevelt officially

recognized the Lassen National Forest as part of a "forest reserve" system in the West in 1905. It formally became a "national forest" in 1908. People from all over the world continue to come to the forest to recreate on the ancient landscapes and in doing so, walk, hike, and bike the paths of history.

Lassen National Forest website: www.fs.fed.us/lassen

## **Major Recreation Areas**

## Hat Creek

In the shadow of Lassen Peak, six campgrounds and four picnic areas are nestled along ten miles of Hat

Creek. There are opportunities for fishing, hiking, camping, picnicking, and viewing wildlife. Hat Creek also has lava tubes, massive lava flows




and spattercones that reveal an exciting volcanic past.

### Lake Almanor

In a scenic mountain setting, Lake Almanor is one of the largest man-made lakes in California at 75 square

miles. It offers fishing, boating, water skiing, swimming, camping, and picnicking. The Almanor Recreation Trail winds along



the west side of Almanor, providing views of the lake, the mountains, wildflowers, and wildlife. Family and group campgrounds, boat launch facilities, and private marinas are available.

## Eagle Lake

The second largest natural lake in California, Eagle Lake is framed by pine and sage. Camping, fishing,

swimming, picnicking, and boating are popular activities. Family and group campgrounds, naturalist activities, marina, boat launch



facilities, a store, laundry, and showers are available. The seven-mile long South Shore Trail is ideal for bicycles or just a pleasant stroll. Eagle Lake is famed for its trophy trout.

## **CAMPGROUND INFORMATION**

#### **Developed Campsites**

Lassen National Forest operates the recreation facilities at Almanor and Hat Creek Ranger Districts. Eagle Lake Recreation Area, which includes the marina, campgrounds, and day-use facilities are operated by the Lassen College Foundation under a special use permit with the Lassen National Forest.

All campgrounds have fire rings, tables, and restroom facilities. Most developed campgrounds have a "host," a resident camper who can provide campsite information, monitor campground use, and contact forest officers in the event of problems.

#### Reservations

Most forest campgrounds are available on a first come, first served basis. Some have a loop or group area for reservation. Reservations for these campgrounds can be made through the National Recreation Reservation Service by calling toll free: Phone 877-444-6777 TDD: 877-833-6777 Internet: www.Recreation.gov

#### Accessible Fishing and Camping

Lassen National Forest offers a number of recreational facilities designed with accessibility in mind for persons with disabilities. Accessible fishing piers are located at Cave Campground and at the Old Station Day Use Area.

Cave, North Almanor, Eagle, and Christie campgrounds have specially designed campsites available. The breakwater at Eagle Lake's Gallatin Marina is fully accessible. The South Eagle Lake Trail is a 10-foot wide, five-mile long, paved trail winding through the pines, revealing scenic views of Eagle Lake.

The Almanor Recreation Trail is an accessible trail that winds along the western edge of Lake Almanor, giving the visitor glimpses of the lake, wildlife, and timber.

#### Hat Creek Ranger District Developed Campsites

**Bridge:** On Highway 89. Fee, elevation 4000', 25 sites, no drinking water. Season: late April -October.

**Big Pine:** On Highway 89. Fee, elevation 4500', 19 sites, handpump water. Season: May - October

**Cave:** On Highway 89. Fee, elevation 4300', 46 sites, water. Season: late April - October. 16 sites open all year, facilities and fishing accessible.

**Dusty:** Off Highway 89. On gravel road on Lake Britton. Fee, elevation 3000', 7 sites which consist of 2 groups sites (up to 25 people) and 5 family sites (up to 10 people), no drinking water available, vault toilets. Operated by PG&E.

**Hat Creek (Hat):** On Highway 89. Fee, elevation 4300', 75 sites, water. Season: late April - October.

**Hat Creek Group:** On Highway 89. Fee, elevation 4300', 3 group sites, water, **reservation required**. Season: late April - October.

**Rocky:** On Highway 89. Fee, elevation 4000', 8 sites, no drinking water available. Season: late April - October.

**Honn:** On Highway 89. Fee, elevation 3500', 6 sites, no drinking water available. Season: late April - October.

#### Almanor Ranger District Developed Campsites

Alder Creek: On Highway 32. Fee, elevation 3900', 6 sites, stream water. Season: Late April - Nov. 1, weather permitting.

Almanor: On Lake Almanor. Fee, elevation 4550', 103 sites, reservations available on 19 sites, 1 site with accessible restroom at Almanor North, piped water. Season: May 1 - November 1, weather permitting.

**Almanor Group:** On Highway 89. Fee, elevation 4550', **reservations required**. Season: May 1 - November 1, weather permitting.

**Battle Creek:** On Highway 36. Fee, elevation 4800', 50 sites, piped water, season late April – November 1, weather permitting.

**Black Rock:** On Ponderosa Way. Fee, elevation 2100', 6 sites, stream water, season all year, weather permitting. Road not maintained Nov.-May.

**Butte Meadows:** Off Highway 32. Fee, elevation 4600', 13 sites, piped water, season late April – November 1, weather permitting.

**Cherry Hill:** Off Highway 32. Fee, elevation 4700', 26 sites, piped water, season late April – November 1, weather permitting.

**Domingo Springs:** Off Highway 36. Fee, elevation 5060', 18 sites, piped water, season late May – November 1, weather permitting.

**Elam:** On Highway 32. Fee, elevation 4400', 15 sites, piped water. Season: mid April - November 1, weather permitting.

**Gurnsey:** On Highway 36. Fee, elevation 4700', 52 sites, piped water, season May 1 – November 1, weather permitting.

**Gurnsey Group:** On Highway 36, fee, elevation 4700', piped water, reservations, season May 1 - November 1, weather permitting.

**High Bridge:** Off Highway 36. Fee, elevation 5200', 12 sites, piped water, season late May - November 1 weather permitting.

**Hole-in-the-Ground:** Off Highway 36. Fee, elevation 4300', 13 spaces, piped water. Season: late April - November 1, weather permitting.

**Potato Patch:** On Hwy. 32. Fee, elevation 3400', 32 sites, piped water. Season: April - November 1, weather permitting.

**Rocky Knoll:** At Silver Lake. Fee, elevation 6000', 18 sites, piped water. Season: late May - November 1, weather permitting.

**Silver Bowl:** At Silver Lake. Fee, elevation 6000', 18 sites, piped water. Season: late

May - November 1 weather permitting.

Soldier Creek: Off Road 308, out of Butte Meadows. Fee, elevation 4890', site numbers vary, stream water. Season: late May - November 1, weather permitting.




#### Eagle Lake Ranger District Developed Campsites

**Aspen Grove:** At south end of Eagle Lake. Fee, elevation 5100', 26 sites, tents-only campground, dump station 3.5 miles, piped water. Season: May - September.

**Bogard:** Off Highway 44. Fee, elevation 5600', 11 sites, handpump water, maximum length 25', dump station 27 miles. Season: May - October.

**Butte Creek:** Off Highway 44. **No fee**, elevation 5600', 10 sites, unimproved campsites, no drinking water available, dump station 10 miles. Season: May - October.

**Crater Lake:** Off Highway 44. 7 mile steep, rough road to campground. Fee, elevation 6800', 17 sites, handpump water, no motors on boats, dump station 34 miles, motorhomes and large trailers not recommended, Season: June - October.



The rich history of the Lassen National Forest is captured in the remnants and ruins left by its visitors for more than 12,000 years.

Archaeological sites and artifacts are protected by law. Look, but please do not disturb or remove traces of Lassen's past.

The Lassen National Forest Heritage Program offers opportunities for visitors and volunteers to work side by side with professional archaeologists and historians to document, research, and preserve its past. Please contact the local Forest Service office for more information.

Remember... the past belongs to the future, but only the present can protect it.

### The Old Station Visitor Information Center

Open five days a week in the summer months.

Wednesdays -- Sundays 8:30 a.m. -- 4:00 p.m.

The friendly staff is ready to provide information on sightseeing, fishing, hiking, and camping opportunities in Lassen National Forest and the surrounding areas.

Flashlights are available to rent for a small fee for your tour of Subway Cave.

**Christie:** At south end of Eagle Lake. Fee, elevation 5100', 69 sites, accessible facilities, piped water, dump station 2.5 miles, some pull-through sites for large equipment (check with campground host). Season: May - September,

**Eagle:** At south end of Eagle Lake. Fee, elevation 5100', 50 sites, accessible facilities, piped water, dump station 1.5 miles. **Reservations only beginning May 15**. Season: May - September.

**Goumaz:** Off Highway 36 or 44. Fee, elevation 5200', 5 sites, unimproved campsites for small equipment, drinking water available, dump station 18 miles. Season: May - October.

**Merrill:** At south end of Eagle Lake. Fee, elevation 5100', 173 sites, newly renovated with full and partial hook-ups, longer spurs, and more accessibility. Season: May - October.

**Roxie Peconom:** Off Highway 36. **No fee**, elevation 4800', 10 sites, park in lot, walk into camp sites, handpump water, dump station 7 miles. Season: May - October.

**West Eagle Group #1:** At south end of Eagle Lake. Fee, elevation 5100', maximum of 100 people, parking lot available, piped water, dump station 1.5 miles. Season: May - October. **Reservations only**.

**West Eagle Group #2:** At south end of Eagle Lake. Fee, elevation 5100', maximum 75 people, parking lot available, piped water, dump station 1.5 miles. Season: May - October. **Reservations only**.

## **Outdoor Safety Tips**

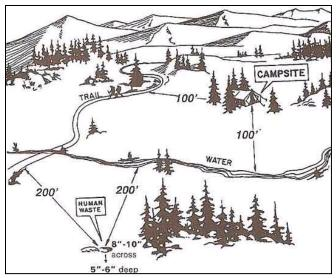
The most effective way to prevent mishaps is to adequately prepare for the trip. Knowledge of the area, weather, terrain, limitations of your body, plus a little bit of common sense can help ensure a safe and enjoyable trip.

- **Be in good physical condition.** Set a comfortable pace as you hike. If your trip will be strenuous, get into good physical before setting out. If you plan to climb or travel to high altitudes, make plans for proper acclimatization to the altitude.
- **Check your equipment.** Keep your equipment in good working order. Inspect it before your trip.
- Think before you drink! Pack your water in or purify through chemical treatment.
- **Be weather wise.** Keep an eye on current and predicted weather conditions.
- Wear appropriate clothing. Think of the trail conditions and the season. Dress in layers as conditions change.
- **Travel with a companion.** You don't want to be by yourself in case of an emergency.
- **Learn basic first aid.** Know how to identify and treat injuries and illnesses.
- **Think about your footing.** Stay on developed trails or dry, solid, rock areas with good footing.
- Be alert for slippery areas. Take your time to avoid tripping. Alcohol and cliffs don't mix! If you drink, stay away from the cliffs. Judgment, agility, and balance are all reduced be alcohol consumption.

#### Make camp before dark. Traveling after darkness has resulted in many accidents from falls, so travel only during daylight.



## Leave No Trace



# Please follow these principles when visiting the Lassen National Forest:

- Plan Ahead and Prepare
- Travel and Camp on Durable Surfaces
- Dispose of Waste Properly
- Leave What You Find
- Minimize Campfire Impacts
- Respect Wildlife
- Be Considerate of Other Visitors

Thank you for keeping our public lands a resource for generations to come! For more information please visit The Learning Center on the Lassen National Forest Website or the Leave No Trace organization at http://www.lnt.org/

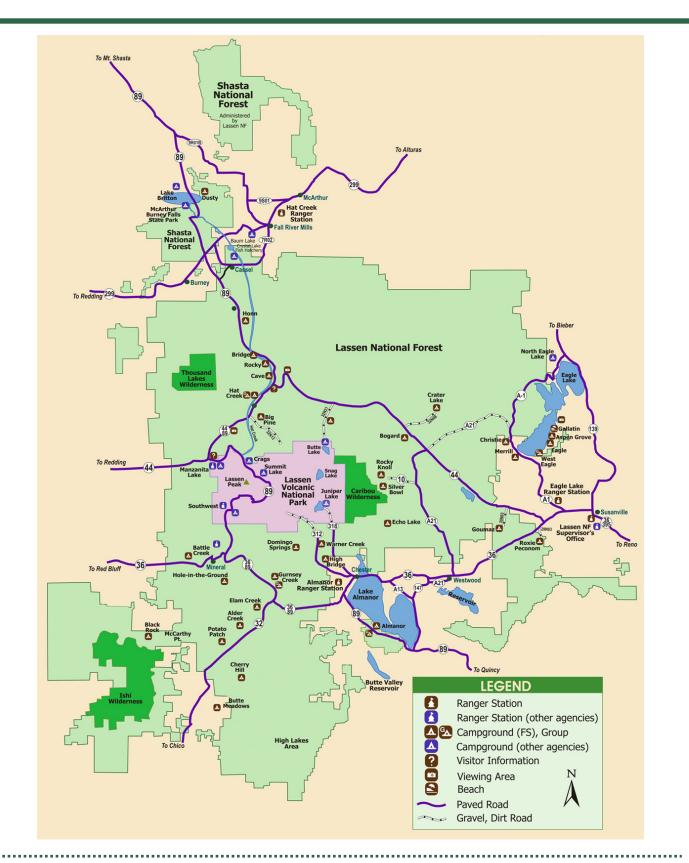
## **Campfire Safety**

**Obtain a California Campfire Permit** in person from any Forest Service, Bureau of Land Management, or Cal Fire office **before** heading into the Forest.

When building your fire, clear all flammable material away from the fire area for a **minimum of five feet** in all directions and select a **level spot** a safe distance away from trees, overhead branches, bushes, dry grass or logs to prevent escape of the fire.

Have a **responsible person** in attendance at all times. Have a **shovel available** at the campfire site for preparing and extinguishing campfires.

Extinguish campfire with water, using the "drown, stir, and feel" method.



The U.S. Department of Agriculture (USDA) prohibits discrimination in all its programs and activities on the basis of race, color, national origin, age, disability, and where applicable, sex, marital status, familial status, parental status, religion, sexual orientation, genetic information, political beliefs, reprisal, or because all or part of an individual's income is derived from any public assistance program. (Not all prohibited bases apply to all programs.) Persons with disabilities who require alternative means for communication of program information (Braille, large print, audiotape, etc.) should contact USDA's TARGET Center at (202) 720-2600 (voice and TDD). To file a complaint of discrimination, write to USDA, Director, Office of Civil Rights, 1400 Independence Avenue, S.W., Washington, D.C. 20250-9410, or call (800) 795-3272 (voice) or (202) 720-6382 (TDD). USDA is an equal opportunity provider and employer.