STE FILE COPY UNITED STATES DEPARTMENT OF THE INTERIOR NATIONAL PARK SERVICE

NATIONAL REGISTER OF HISTORIC PLACES INVENTORY - NOMINATION FORM

STATE:	
Missouri	
COUNTY:	
Jackson	
FOR NPS USE OF	NLY
ENTRY NUMBER	DATE
	

1.	(Type a	all entries	– complete app	dicable section	e)	ENTRY NUMBER	DATE	
		m chines	- complete app	meane section	3)			*****
	NAME							****
		Hoion (Ctation					
	AND/OR HISTORICE	onion a	Station		<u> </u>	······································		_
		(Kansa	s City) Unio	n Station		,		
2	LOCATION	(S OZCJĄ ONZC	on occurrent				****
100000000000000000000000000000000000000	STREET AND NUMB	ER:						*****
	1	Pershi	ng Road & Ma	in Street	*			
	CITY OR TOWN:							_
	_	Kansas	City					
	STATE		· · ·	CODE	OUNTY:		cod	ΣĒ
	<u> </u>	Missour	ri <u>64108</u>	29	Jac	kson	09	5
3,	CLASSIFICATION							
	CATEGORY	,		OWNERSHIP		STATUS	ACCESSIBLE	- 1
	(Check One))		- Carrettorni			TO THE PUBL	IC.
	District 🔀	Building	☐ Public	Public Acquisitio	n:	☑ Occupied	Yes:	İ
	Site :	Structure	🔀 Private	☐ In Proce	55	Unoccupied	Restricted	.
	☐ Object	ì	☐ Both	☐ Being C	onsidered	☐ Preservation work	Unrestricted	d i
						in progress	□ No	
	PRESENT USE (Che	ck One or M	ore as Appropriate)	· · · · · · · · · · · · · · · · · · ·			• · · · · · · · · · · · · · · · · · · ·	
	Agricultural			Park		Transportation	Comments	
	▼ Commercial	☐ Ind	lustrial [_ Private Residen	_	Other (Specity)	<u> </u>	
	☐ Educational	☐ Mil	litary [Religious				_
	☐ Entertainment	☐ Mus	seum [Scientific				_
4	OWNER OF PROPE	PTV						
20.6333	OWNER'S NAME:							- I
		Kansas	City Termin	al Railway	Company			Missouri
	STREET AND NUMB							ļĕ.
		Union S	Station					Ĕ
	CITY OR TOWN:				STATE:		CODE] ፟
		Kansas			M	issouri 6410	8 29]
5.	LOCATION OF LEG							
	COURTHOUSE, REGI					•		اير
	STREET AND NUMB	<u>Office</u>	of the Reco	rder of Dee	ds. Jacks	on	<u> </u>	Jack
	STREET AND NUMB		Courthouse		-		Charach-	SO
	CITY OR TOWN:		Courthouse		-	12th and Oak		cson
			Courthouse		y Annex),		Streets	cson
		County			y Annex),	12th and Oak	CODE	cson
6.	CITY OR TOWN:	County Kansas	City		y Annex),		CODE	cson
6.		County Kansas IN EXIST	City		y Annex),	12th and Oak	CODE	cson
3.	CITY OR TOWN:	County Kansas IN EXIST	City ING SURVEYS	(Kansas Cit	y Annex),	12th and Oak	6 29	son
<u> </u>	REPRESENTATION	County Kansas IN EXIST	City ING SURVEYS	(Kansas Cit	y Annex),	12th and Oak issouri 6410	6 29	son
6.	REPRESENTATION	Kansas IN EXIST Missour 1928	City ING SURVEYS ri's Contrib	(Kansas Cit	y Annex), STATE M erican Ar	12th and Oak issouri 6410	6 29	son
6.	CITY OR TOWN: REPRESENTATION TITLE OF SURVEY: DATE OF SURVEY: DEPOSITORY FOR SE	Kansas IN EXIST Missour 1928 URVEY REC	City ING SURVEYS ri's Contrib	(Kansas Cit	y Annex), STATE M erican Ar	12th and Oak issouri 6410	6 29 ohn A. Bry	son
6.	CITY OR TOWN: REPRESENTATION TITLE OF SURVEY:	Kansas IN EXIST Missour 1928 URVEY REC	City ING SURVEYS ri's Contrib	(Kansas Cit	y Annex), STATE M erican Ar	12th and Oak issouri 6410 chitecture (J	6 29 ohn A. Bry	son
6.	CITY OR TOWN: REPRESENTATION TITLE OF SURVEY: DATE OF SURVEY: DEPOSITORY FOR SI STREET AND NUMBER	Kansas IN EXIST Missour 1928 URVEY REC	City ING SURVEYS ri's Contrib	(Kansas Cit	y Annex), STATE M erican Ar State is Archit	12th and Oak issouri 6410 chitecture (J	ohn A. Bry	son
6.	CITY OR TOWN: REPRESENTATION TITLE OF SURVEY: DATE OF SURVEY: DEPOSITORY FOR SE	Kansas IN EXIST Missour 1928 URVEY REG	City ING SURVEYS ri's Contrib	(Kansas Cit	y Annex), STATE M erican Ar State is Archit	12th and Oak issouri 6410 chitecture (Jectural Club,	ohn A. Bry Local 1928	son
6	CITY OR TOWN: REPRESENTATION TITLE OF SURVEY: DATE OF SURVEY: DEPOSITORY FOR SI STREET AND NUMBER	Kansas IN EXIST Missour 1928 URVEY REG	City ING SURVEYS ri's Contrib	(Kansas Cit	y Annex), STATE M erican Ar State is Archit	12th and Oak issouri 6410 chitecture (J	ohn A. Bry	son

UNITED STATES DEPARTMENT OF THE INTERIOR NATIONAL PARK SERVICE

NATIONAL REGISTER OF HISTORIC PLACES INVENTORY - NOMINATION FORM

STATE	
Missouri	
COUNTY	
Jackson	
FOR NPS USE ONL	Υ
ENTRY NUMBER	DATE
_	

(Continuation Sheet)

(Number all entries)

6. (Kansas City) UNION STATION

Jefferson City, Missouri 65101

Missouri State Historical Survey (state) 1971 Missouri State Park Board P.O. Box 176 1204 Jefferson Building

Code: 29

¢	4	•
٠	•	•
ſ		
•	•	
F		,
•	۰	•
•		_
2	Z	_
t	1	1
-		ſ
_		_
;	•	,
C		
٠		•
(_	
ŧ		,
-	_	,
_		1
-		_
C)
2	Z	
4	•	,

	DESCRIPTION						
					(Check One)	н	
	CONDITION	☐ Excellent	☑ Good	☐ Fair	Deteriorated	Rvins	☐ Unexposed
ı	CONDITION		(Check Or	ie)		(Che	ck One)
i		(X) After	red	□ Unaltered		☐ Moved	Original Site
1							

CRIBE THE PRESENT AND ORIGINAL (II KNOWN) PHYSICAL APPEARANCE

7. (KANSAS CITY) UNION STATION

The Kansas City Union Station is a monumental scale, "T" plan, railroad station designed by Jarvis Hunt, Chicago architect, in the Beaux-Arts Classic style. The building was constructed primarily of grey-white Bedford limestone and polished New England granite. The station was opened in 1914. The structure is oriented approximately 15° east of north-south, and is located at the northwest corner of the intersection of Pershing Road and Main Street in Kansas City, Missouri. The building and its appurtenant structures cover an area of 5.57 acres.

EXTERIOR

Main Block

The building is reminiscent of the large-scale spaces and facade treatment of a Roman bath. Three major arches, each nearly 90 feet in height, create a vast openness on both long sides of the rectangular-plan, 510 x 150 foot, front block. The front block, or headhouse, stands 126 feet high above the surface of the south parking lot, formerly a plaza.

Each arch is flanked by columns, giving paired columns to either side of the central arch on the primary (south) facade. The wall protrudes in a massive pylon at either end of the long sides of the main block. The walls are granite at the base and limestone above. Each course of stone blocks is rusticated for half the height of the walls and columns. The upper halves of the flanking pylons have alternating courses of rusticated and flat-faced stone.

The entablature design is based on the Roman Doric Order with Beaux-Arts mannerisms. The pediments are unornamented. A parapet wall rises above the entablature. Podiums topping each pylon, and above the apex of both pediments, suggest that acroteria originally intended for the building were never installed.

On the primary facade the arch stonework is refined by a concave surface immediately surrounding each window. This surface enriches the visual impact of the building by dramatizing the multi-planar wall surface varying from thick, stone masonry to a broad expanse of paned glass in the round-arched windows.

The primary entranceways to the building are through doorways under the two side arches on the south facade. Both main entranceways have metal and glass marquees extending over a broad sidewalk in front of the building. The central, arched window frames a monumental podium, apparently also intended to receive an ornamental sculpture which was never installed.

The pedimented end walls of the main block have a single, large window centered under the entablature.

UNITED STATES DEPARTMENT OF THE INTERIOR NATIONAL PARK SERVICE

NATIONAL REGISTER OF HISTORIC PLACES INVENTORY - NOMINATION FORM

TATE	
Missouri	
OUNTY	
Jackson	
FOR NPS USE ON	LY
ENTRY NUMBER	DATE

(Continuation Sheet)# 1

(Number all entries)

7. (KANSAS CITY) UNION STATION

Side Wings

The side wings are three stories high with masonry courses of alternating rusticated and flat-faced limestone on a polished granite base. The three exposed walls of both wings have five windows on each floor plus a terminal pavilion at their distal corners. The pavilions rise higher than the roof of the rest of the side wings and have one window on each floor centered on each face. Each tier of three windows is framed by a pair of recessed columns, and set in a niche. Each of these four end pavilions could also have served as a podium for ornamental sculpture.

Rear "T"

The rear "T" extends 450 feet north bridging the through track system which serves the station. This portion of the building joins the front main block at the central third of the rear (north) wall. The length of this extension approximately equals the length of the front block plus side wings. The "T" has 8 bays each containing a segment arch window in the clerestory and a flat arch window in the main story. Stone mullions partition each window into thirds.

INTERIOR

The front main block houses the 240×100 foot ticket lobby. The ceiling is 108 feet high. The lobby is the major circulation area and service center for the station facility.

The side wings house terminal company offices, baggage service areas, and a restaurant. A large clock is suspended from the soffit of the archway connecting the front main lobby with the waiting room in the rear "T."

The rear "T" was, until recent months the waiting room. East and west doorways in the waiting room open into the intermediary Midway, or concourse, which connects by means of stairways and escalators to the tracks below. Persons arriving from trains are channeled through the east and west concourses toward the ticket lobby rather than into the waiting room. The design thereby provides for separate ingress and egress. Active involvement in meeting or leaving trains was also separated from the more sedentary activity of awaiting trains. The waiting room is now partitioned off with a wood panel. Passengers now wait in the ticket lobby.

Marble in varying, warm, rosy-brown shades was used as the predominate interior finish on floors and walls. The original light fixtures and other fittings are in place. The rooms have flat ceilings, heavily coffered in ornamental plaster.

UNITED STATES DEPARTMENT OF THE INTERIOR NATIONAL PARK SERVICE

NATIONAL REGISTER OF HISTORIC PLACES INVENTORY - NOMINATION FORM

STATE	
Missouri	
OUNTY	
Jackson	
FOR NPS USE ON	LY
ENTRY NUMBER	DATE

(Continuation Sheet) # 2

(Number all entries)

7. (KANSAS CITY) UNION STATION

The major alteration to the interior is the removal of original waiting benches and installation of plastic seats within recent years, and additions of various service machines. The ticket counter has been altered from its original semi-circular plan; and the restaurant arrangement and decor are of recent design. In 1947 escalators were installed to augment vertical circulation between the tracks and the waiting room above. The remainder of the building survives with a high degree of original fabric undisturbed.

Setting

A parking lot served by a circle drive off Pershing Road creates a broad, open area in front of the station enabling passers-by to view the entire facade.

A roofed driveway entrance is located at the extreme west end of the building beyond the west side wing.

The rear "T" provides access by stairways and escalators to the tracks over which it is built. There is no train shed <u>per se</u>. Passengers were sheltered by platform canopies. The area being nominated to the National Register includes most of the tracks immediately adjacent to the building.

To the south the building faces the Liberty Memorial (designed by Harold Van Buren Magonigle, dedicated November 11, 1926), a Kansas City monument to World War I Veterans, set at the edge of a limestone bluff. A small park, named Washington Park, is located east of the station. Crown Center, a major new commercial development, is currently under construction at the southeast corner of the intersection of Pershing Road and Main Street.

FOOTNOTES

- 1. William H. Wilson, The City Beautiful Movement in Kansas City (Columbia, Missouri: University of Missouri Press, University of Missouri Studies, Vol. XL, 1964), p. 118.
- John V. Hanna, Chief Engineer, Kansas City Terminal Railway, "Kansas City Union Station," <u>Railway and Engineering Review</u>, Vol. 53 (March 15, 1913), pp. 228-29.

•	
Z	•
C	
-	
H	
Ĺ	•
=	>
Ω	
H	
U	,
2	
_	
Ľ	j
U	
v	7

PERIOD (Check One or More as	Appropriate)		•
☐ Pre-Columbian	☐ 16th Century	☐ 18th Century	20th Century
☐ 15th Century	☐ 17th Century	☐ 19th Century	
SPECIFIC DATE(S) (Il Applicat	le and Known) 1901 -	1906 - 1914	
AREAS OF SIGNIFICANCE (Chi	ock One or More as Appropri	ste)	
Abor iginal	■ Education	Political	📆 Urban Planning
☐ Prehistoric	Engineering	Religion/Phi-	Other (Specify)
🛗 Historie 🖟	☐ Industry	losophy	·
Agriculture	nvention	Science	
Architecture	Landscape	Sculpture	
Art .	Architecture	Social/Human-	
Commerce	Literature	itarian	
Communications	☐ Military	Theater	
Conservation	Music	Transportation	

STATEMENT OF SIGNIFICANCE

8. (KANSAS CITY) UNION STATION

Kansas City's Union Station, opened on October 30, 1914, is significant as: 1) a monumentally proportioned Beaux-Arts Classic style railroad terminal building; 2) the most prominent architectural contribution to the City Beautiful Movement in Kansas City; and 3) the facility serving the transportation and commercial needs of a growing major metropolitan area for 30-40 years from the time of its opening until the 1940's and 1950's.

The Kansas City Union Station was built during an era of railroad station construction classified as "The Third Phase; Meglomania (1890-1914)" by Carroll L.V. Meeks in his authoritative treatise on railroad terminal architecture, The Railroad Station, An Architectural History. Meeks describes this period as follows:

The peaceful years which were brought to a tragic conclusion by the catastrophe of 1914 exhibited the positive and negative qualities of a late period. Elephantiasis overtook every aspect of railroading, including the terminals, now built to dimensions never before approached. Aesthetically, the obviously striking effects of the previous more romantic decades were replaced by the equally obvious appeal of unprecedented size...

The impression of monumentality which the station gives on the exterior, and the generousity of its interior spaces, especially in the ticket lobby of the front main block, characterize the Kansas City Union Station as an example of this phase of railroad station architecture.

Dr. George Ehrlich, Professor of Art History and Chairman of the Department of Art and Art History, University of Missouri--Kansas City, offers the following commentary on the Union Station:

Representative of a genre of architecture that combined a complex engineering problem with the esthetic problem of creating a new type of City Gate for a technological era,

D.

UNITED STATES DEPARTMENT OF THE INTERIOR NATIONAL PARK SERVICE

NATIONAL REGISTER OF HISTORIC PLACES INVENTORY - NOMINATION FORM

(Continuation Sheet) # 1

STATE	
Missouri	
COUNTY	
Jackson	
FOR NPS USE ON	LY
ENTRY NUMBER	DATE

(Number all entries)

8. (KANSAS CITY) UNION STATION

the Union Station in Kansas City ranks as a major achievement in this synthesis. It is not a great train shed as is common in Europe or in St. Louis; rather it is a monumental interior, one of the best in the United States now that so many other railway stations have been demolished. In a unique location with considerable open space on all sides and adjacent to a major redevelopment project, the Union Station functions as a monumental exterior and it can serve as a focal point for myriad activities even if it is no longer a principal port to the city. ⁶

The City Beautiful Movement, a mode of urban planning, flourished in Kansas City during the late nineteenth and early twentieth centuries. George E. Kessler, one of Kansas City's early planners, was primarily responsible for developing the plan. This aspect of Kansas City's development is fully discussed by Wilson. In essence the City Beautiful planning method involves the "deliberate use of naturally scenic topography whenever and wherever possible."7

The City Beautiful Movement reflects the thinking of a number of late nineteenth century planners including Ebenezer Howard. Howard desired to dismantle the city by relocating urbanites in medium-sized, self-sufficient towns. The "Garden City" was an alternative to the city, and although an impractical ideal, nevertheless provided an intellectual antecedent to the "City Beautiful."

Urban planners in the late nineteenth century substantially agreed that cities were congested, sordid, impoverished, sinful and basically "evil." Cities were viewed as bastions of vice, as homes of vile political "machines," and places where the materialistic glitter of the "gilded age" found its truest expression. On the other hand, planners believed that "nature," the rural countryside, was a place of spiritual renewal and moral enlightenment. The ethic of rural superiority, dating from the writings of J. Hector St. John De Crevecoeur in the eighteenth century, became deeply ingrained in American philosophy throughout the 1800's, and is evidenced in urban planning which attempted to harmonize the virtuous countryside with the wicked city.

Parks, wide streets, tree belts, play grounds, school lots, green lawns, shrubbery and trees, when interspersed with tall buildings supposedly provided a place for city kids to know "nature" and therefore be exposed to the influence of the "good earth." If Howard was unable to take city

UNITED STATES DEPARTMENT OF THE INTERIOR NATIONAL PARK SERVICE

NATIONAL REGISTER OF HISTORIC PLACES INVENTORY - NOMINATION FORM

Missouri	
Jackson	
FOR NPS USE ON	ILY
ENTRY NUMBER	DATE

(Continuation Sheet) # 2

(Number all entries)

8. (KANSAS CITY) UNION STATION

dwellers back to the country, later planners were going to bring the fields into the city.

The City Beautiful Movement evolved not only from the agrarian bias, but also from a desire to create physical order within the city. Inefficient and chaotic urban development would have to be rationalized. Small and uneven structures were to be removed and replaced by mammoth buildings around which would be placed spacious greenbelts. Thus emerged the "City Monumental" which found expression in the civic plan Chicago authored by Daniel H. Burnham, and was manifested in two great fairs, The World's Columbian Exposition, 1893, at Chicago, and the Louisiana Purchase Exposition, 1904, at St. Louis, as well as in Le Corbusier's "Radiant City." The "City Beautiful" was a culmination of the need to create order in a chaotic landscape, and a method of incorporating nature within the urban matrix.8

Kansas City being a fast-developing city which had been a frontier cowtown of approximately 700 in 1850⁹ had exploded to a population of 165,752 by 1900.¹⁰ The city was still highly rural in flavor—a favorable psychological climate for the floresence of the City Beautiful Movement.

In regard to architecture the City Beautiful format placed buildings in an appropriate, scenic, landscape setting for which the architecture provides visual climax to geography and the open space affords a better appreciation of the architecture. In fulfillment of these tenents topography determined the southerly orientation of the Union Station headhouse, i.e. away from the Kansas City Central Business District, and the placement of the track areas in the areas of lowest elevation.

Architect Jarvis Hunt devised a scheme for comprehensive development of the station site and the area extending south to Twenty-Seventh Street, three long blocks south of the station. His plan called for a civic center and what might have been the "center for all Kansas City's major public buildings." The idea came to partial fruition in the Liberty Memorial.

ARCHITECT

Planning for a new Kansas City Union Station began in 1901 when the Kansas City Terminal Railway Company secretly commissioned Chicago architect Jarvis Hunt to design a new station. The new station was the third for Kansas City. It replaced an outmoded station on Union Avenue built in 1878 on the city's west bottoms. Two architectural firms were also commissioned to draw plans for the new station. They were Daniel H.

UNITED STATES DEPARTMENT OF THE INTERIOR NATIONAL PARK SERVICE

NATIONAL REGISTER OF HISTORIC PLACES INVENTORY - NOMINATION FORM

(Continuation Sheet) # 3

TATE		
Missouri		
OUNTY		
Jackson		
FOR NPS USE ON	LY	
ENTRY NUMBER	DATE	
		

(Number all entries)

8. (KANSAS CITY) UNION STATION

Burnham and Co. of Chicago; and Howe, Hoit and Cutler of Kansas City. Hunt was selected in 1906.13 Fuller Construction Company of Chicago received the contract for general construction. 14

After numerous delays and postponments the \$5,850,381.18¹⁵ structure opened with a gala city-wide celebration. On the following day, November 1, 1914, regularly scheduled passenger train service began. 16

Jarvis Hunt (1859-1941), was a nephew of New York architect, Richard Morris Hunt, "One of the nation's most distinguished nineteenth century architects..."17 Richard M. Hunt was the first American architect to attend the Ecole des beaux-arts in Paris. 18 His nephew followed him both in his profession and in his design predilection. Jarvis Hunt was born in Wethersfield, Vermont. He was educated at Harvard University and at the Massachusetts Institute of Technology. He went to Chicago in 1893 to supervise construction of the Vermont State Building and remained there. His other major commissions included the railroad terminals at Dallas, Texas, and Joliet, Illinois; the Newark, New Jersey Museum; the original group of buildings at Great Lakes Naval Training Station, Oak Bluffs, Illinois; and the Lake Shore Athletic Club. 19

Carl W. Condit describes Jarvis Hunt as "... a highly successful Chicago eclecticist whose largest commission was Kansas City Union Station (1910-13). His best-known works in Chicago are the American Trust and Savings Bank (1906), the Lake Shore Club (1924) and the 900 North Michigan Avenue Building (1927)."20

PRESENT STATUS OF THE STATION

Although the station originally accommodated some 300 passenger trains daily, with the general demise of the rail passenger industry it serves approximately half a dozen trains daily at present.

A restaurant, The Landmark, recently opened in the east side wing, serves a gourmet business luncheon and evening meals. The restaurant is promisingly active.

Tentative plans to reuse the 54 acre complex for high-rise apartments, offices, a shopping plaza, transportation facilities, and parking areas were announced in June 1971. These plans call for <u>demolition</u> of the terminal building.

The Landmarks Commission of the City of Kansas City, Missouri has urged expedition of the Union Station nomination to the National Register of

UNITED STATES DEPARTMENT OF THE INTERIOR NATIONAL PARK SERVICE

NATIONAL REGISTER OF HISTORIC PLACES INVENTORY - NOMINATION FORM

STATE	
Missouri	
COUNTY	
Jackson	
FOR NPS USE ONLY	′
ENTRY NUMBER	DATE

(Continuation Sheet) #4

(Number all entries)

8. (KANSAS CITY) UNION STATION

Historic Places as an aid to preservation of this important Kansas City structure. 22

Adaptive uses for the station are currently being considered. They may incorporate the proposed shopping plaza use with retention of the building. A symposium on the building as a preservation problem, to be sponsored by the University of Missouri at Kansas City, is planned for Spring 1972.

FOOTNOTES

- 4. New Haven: Yale University Press, 1956.
- 5. p. 109.
- 6. Dr. George Ehrlich, Letter to the State Historical Survey and Planning Office, Missouri State Park Board, September 9, 1971, on file at the Missouri State Park Board, P.O. Box 176, 1204 Jefferson Building, Jefferson City, Missouri 65101.
- 7. Wilson, p. 139.
- 8. Jane Jacobs, The Death and Life of Great American Cities (New York: Vintage Books, 1961), p. 17 ff; and Carl W. Condit, American Building Art, The Twentieth Century (New York: Oxford University Press, 1961), pp. 278-79.
- 9. Henry C. Haskell, Jr., and Richard B. Fowler, City of the Future (Kansas City: Frank Glenn Publishing Co., Inc., 1950), p. 35.
- 10. Haskell and Fowler, p. 78.
- 11. Ibid., p. 107.
- 12. Wilson, p. 92.
- 13. <u>Ibid.</u>, p. 104, cites the Kansas City Terminal Railway Company, Secretary's Record, 1906-07.
- 14. Giles Carroll Mitchell, There Is No Limit: Architecture and Sculpture in Kansas City (Kansas City: Brown-White Company, 1934), p. 45.
- 15. Wilson, p. 156.
- 16. The Kansas City Star, October 30, 1914, p. 1.

UNITED STATES DEPARTMENT OF THE INTERIOR NATIONAL PARK SERVICE

NATIONAL REGISTER OF HISTORIC PLACES INVENTORY - NOMINATION FORM

STATE	
Missouri	
COUNTY	· · · · · · · · · · · · · · · · · · ·
Jackson	
FOR NPS USE ON	LY
ENTRY NUMBER	DATE

(Continuation Sheet) #5

(Number all entries)

- 8. (KANSAS CITY)UNION STATION
- 17. Henry F. Withey, A.I.A., and Elsie Rathburn Withey, <u>Biographical</u>
 <u>Dictionary of American Architects (Deceased)</u> (Los Angeles: New Age
 Publishing Co., 1956), p. 308.
- 18. Marcus Whiffen, American Architecture Since 1780, A Guide to the Styles (Cambridge, Massachusetts: The M.I.T. Press, 1969), p. 150.
- 19. Withey and Withey, p. 308; and Carl W. Condit, <u>The Chicago School of Architecture</u> (Chicago: University of Chicago Press [1964]), p. 189.
- 20. Condit, [1964], p. 189.
- 21. <u>Kansas City Star</u>, June 30, 1971, p. 1; and <u>Kansas City Union Station</u>
 <u>Development</u>, (n. pl., n. publ., n.d.).
- 22. Landmarks Commission of the City of Kansas City, Letter to the State Historical Survey and Planning Office, Missouri State Park Board, July 7, 1971, on file at the Missouri State Park Board, P.O. Box 176, 1204 Jefferson Building, Jefferson City, Missouri 65101.

UNITED STATES DEPARTMENT OF THE INTERIOR NATIONAL PARK SERVICE

NATIONAL REGISTER OF HISTORIC PLACES INVENTORY - NOMINATION FORM

TATE	
Missouri	
OUNTY	
Jackson	
FOR NPS USE ON	LY
ENTRY NUMBER	DATE

(Continuation Sheet) # 1

(Number all entries)

- 9. (KANSAS CITY)UNION STATION
- 4. Haskell, Henry C., Jr., and Richard B. Fowler. City of the Future, A Narrative History of Kansas City, 1850-1950. Kansas City, Missouri: Frank Glenn Publishing Co., Inc., 1950.
- 5. Jacobs, Jane. The Death and Life of Great American Cities. New York: Vintage Books, 1961.
- 6. Kansas City Southern Railway. Photograph files.
- 7. Kansas City Star, October 30, 1914, p. 1.
- 8. Kansas City Star, June 30, 1971, p. 1, cols. 1-4.
- 9. Kansas City Union Station Development, brochure, n. pl.: n. publ, [1971].
- 10. Landmarks Commission of the City of Kansas City, letter to the State Historical Survey and Planning Office, Missouri State Park Board, July 7, 1971, on file at the Missouri State Park Board, P.O. Box 176, Jefferson Building, Jefferson City, Missouri 65101.
- 11. Meeks, Carroll L.V. The Railroad Station, An Architectural History. New Haven: Yale University Press, 1956.
- 12. Mitchell, Giles Carroll. There Is No Limit: Architecture and Sculpture in Kansas City. Kansas City: Brown-White Company, 1934.
- 13. Whiffen, Marcus. American Architecture Since 1780, A Guide to the Styles. Cambridge, Massachusetts: The M.I.T. Press, 1969.
- 14. Wilson, William H. The City Beautiful Movement in Kansas City. Columbia, Missouri: University of Missouri Press, 1964.
- 15. Withey, Henry F., A.I.A., and Elsie Rathburn Withey. <u>Biographical Dictionary of American Architects (Deceased)</u>. Los Angeles: New Age Publishing Co., 1956.

OTHER PERTINENT REFERENCES

- 1. Adams, H.H. "Kansas City's New Union Station," The Rotarian, Vol. IV, No. 9 (May 1914), p. 31, p. 57.
- Eberlein, Harold D. "Recent Railway Stations in American Cities," <u>Architectural Record</u>, Vol. 36 (August 1914), pp. 112-119.

UNITED STATES DEPARTMENT OF THE INTERIOR NATIONAL PARK SERVICE

NATIONAL REGISTER OF HISTORIC PLACES INVENTORY - NOMINATION FORM

STATE	
Missouri	
COUNTY	
Jackson	
FOR NPS USE OF	NLY
ENTRY NUMBER	DATE

(Continuation Sheet) # 2

(Number all entries)

- 9. (KANSAS CITY) UNION STATION
- X 3. Hunt, Jarvis, "Union Passenger Station, Kansas City, Missouri,"
 Architecture and Building (June 1915), pp. 226-240.
 - 4. Kansas City Star, October 30, 1914.
 - 5. Kansas City Star, July 1, 1971.
 - 6. Kansas City Star, July 3, 1971.
 - 7. Kansas City Star, July 8, 1971.
 - 8. Kansas City Star, July 9, 1971.
 - 9. Weimer, David R., ed. <u>City and Country in America</u>. New York: Appleton-Century-Crofts, 1962.
 - 10. Weirick, Ray Floyd. "The Park and Boulevard System of Kansas City, Missouri," American City, Vol. 3, (1910), pp. 211-18.

RE INSTRUCTIONS	U	7
- N S T R C C T - O N	п	1
N S T R C C T - O N	П	7
STRUCTION	_	_
TRUCTION	2	_
R C T I O N		
UCTION		
CTON		
T - 0 N		
— О Х		
0 Z		
	C)
S	2	_
	U	,

9.	MAJOR	BIBLIOGRAPHICAL	. REFEREN	CES					
		Condit, Carl Vork: Oxford					g Art, The Twentieth Ce	ntury. Ne	W
	2.	Chicago, [196)1 of	Archi	t e	ecture. Chicago: Univ	ersity of	
	3.		ation," <u>E</u>	-	•		ansas City Terminal Rai Engineering Review, Vol		
10	. GEOG	RAPHICAL DATA							
٠	ı	LATITUDE AND LONG IING A RECTANGLE L			_	O R	OF LESS THAN TO	TOF A PROPE	
	CORNER	LATITUDE	LO	NGITUC	Œ	 '`	LATITUDE	LONGITUDE	
		Degrees Minutes Secon	1 -				1 *	rees Minutes	Seconds
	NW	94° 35′ 17		05'	07"		0. , •	•	-
į	NE SE	94° 35' 03		05	11"			•	
	SW.	94 ° 34 ′ 58 94 ° 35 ′ 14	39°	05'	04" 00"	ļ			
Ì		MATE ACREAGE OF				20	0.24		
	LIST ALL	STATES AND COUN	TIES FOR PRO	PERTI	ES OVER		PPING STATE OR COUNTY BOUND.	ARIES	
	STATE:	•			CODE		COUNTY		CODE
ĺ	STATE:				CODE	\Box	COUNTY:		CODE
ļ			**,			4			
l	STATE:				CODE	4	COUNTY:	ļ	CODE
-	ETATE.				CODE	+	COUNTY:		CODE
	STATE:				CODE	-	COUNTY		-
	FODU	PREPARED BY			L	1			
		I OLI MILLO DI				100000			
	M. Pat	ricia Holmes,	Chief Ar	chite	ectura	1	Historian		
ı	ORGANIZ	ATION					Missouri State	ATE	,
l	State	Historical Su	rvey & Pl	annir	ıg Off	ic	ce, Park Board N	ovember 12	. 1971
	STREET	AND NUMBER:							,
	P.O. B	ox 176, 1204.	<u>Jeffersor</u>	<u>Buil</u>	ding,	_1	<u>lefferson City, Missour</u>	1_65101_	, -
	CITY OR					ļ.	TATE	- 1	CODE
8323	<u>Jeffer</u>	son City	Valencia	* > 1 O M		33 B	Missouri 65101	EDIEIGITION	29
	SIAIE	LIAISON OFFICER	CERTIFIC	ATTON		4	NATIONAL REGISTER V	CRIFICATION	
	tional 89-665 in the	e designated State L Historic Preservation 5), I hereby nominate National Register an	on Act of 196 this property nd certify the	6 (Publ y for ind it it has	ic Law clusion s been		I hereby certify that this propert National Register.	ty is included i	n the
. •		ated according to the		_		- K			
	1	by the National Park			mended	ı	Chief, Office of Archeology and	l Historic Pres	ervation
٠.	į	of significance of the	is nomination ite 🔲	Local		-			*
	"	ational 🗓 Sta	rice []	Local	ш	Í	•		
							Date		
	Name	Joseph J	aeger, Jı			- ∦	ATTEST:		
	Title	Dimonton Mi		- A			•		
		Director, Mis					F2		
	Offi	rd, and Missou Leer	rr state	Llals	son		Keeper of The Nation	nal Register	!
	Date						Date		

--

٠.

EE INSTRUCTIONS

¹Form 10-301 (July 1969) UNITED STATES DEPARTMENT OF THE INTERIOR NATIONAL PARK SERVICE

NATIONAL REGISTER OF HISTORIC PLACES PROPERTY MAP FORM

(Type all entries - attach to or enclose with map)

1. Property broundaries where required.

3. Latitude and longitude reference.

2. North arrow.

STATE	
Missouri	•
COUNTY	
Jackson	
FOR NPS USE ON	ILY
ENTRY NUMBER	DATE
	


04/20000				***************************************				
	NAME							
	COMMON:	Union Sta	tion					,
	AND/OR HISTORIC:	(Kansas C	ity) Union St	ation				
2.	LOCATION							
	STREET AND NUMBER	R:						
		Pershing '	Road & Main	Street				
	CITY OR TOWN:							. -
		Kansas Ci	tv			_		
	STATE:			CODE	COUNTY		<u>.</u>	CODE
		Missouri	64108	29	,	Jackson_		095
3.	MAP REFERENCE							
-	SOURCE:			,				
		Kansas Ci	tv. Citv_Dev	elopmer	it Depar	tment Ae:	rial Photogr	aph
	SCALE:	n.t.s.		****			<u>.</u>	
	DATE:	September	1969					
4.	REQUIREMENTS				•			
	TO BE INCLUDED ON	ALL MAPS						

UNION STATION

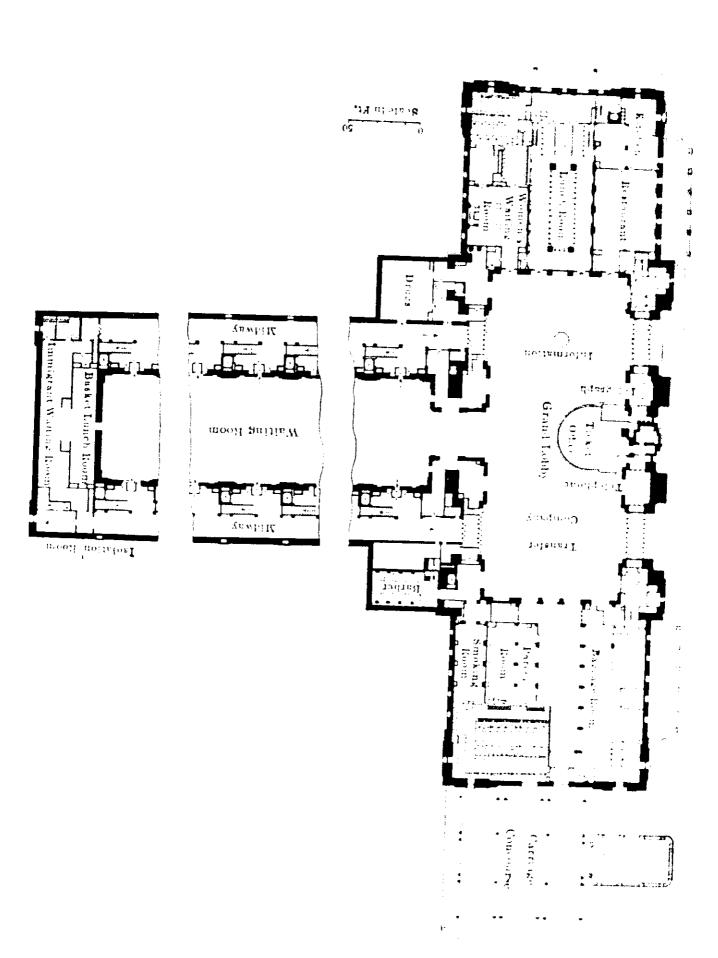
KANSAS CITY

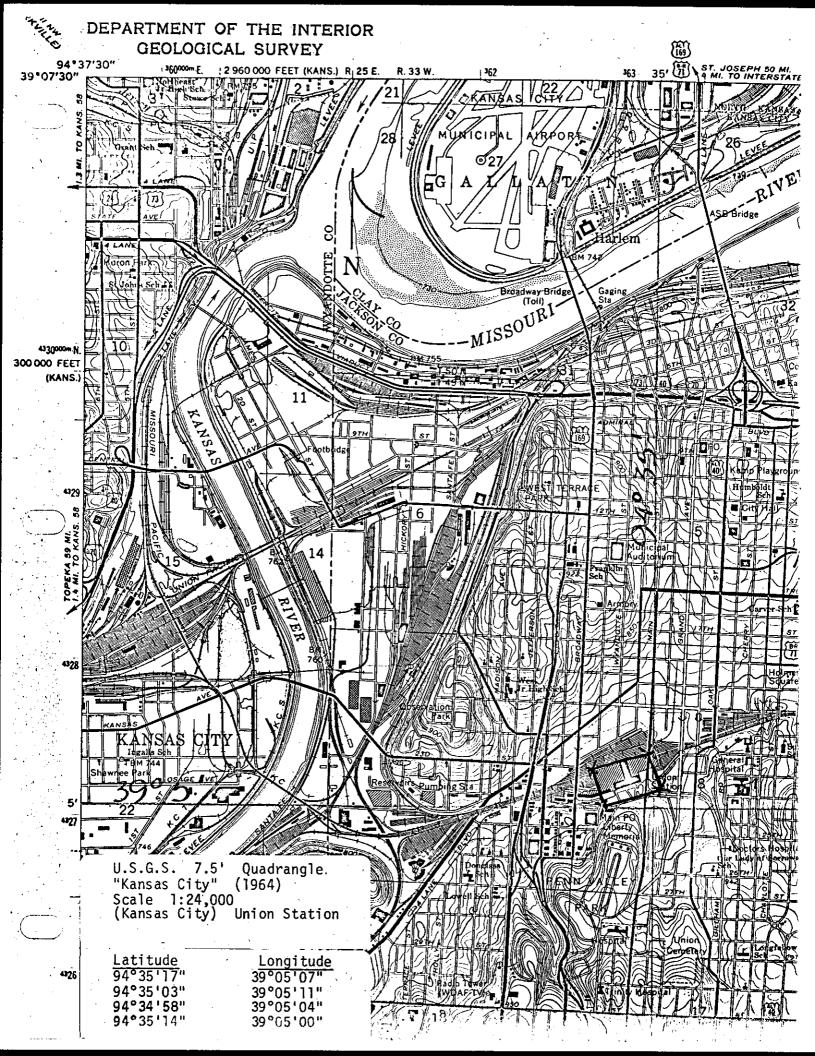
Area being nominated to the National Register of Historic Places.

M.S.H.S. November 5, 1971.



UNITED STATES DEPARTMENT OF THE INTERIOR NATIONAL PARK SERVICE STATE Form 10-301 (July 1969) Missouri COUNTY NATIONAL REGISTER OF HISTORIC PLACES Jackson PROPERTY MAP FORM FOR NPS USE ONLY ENTRY NUMBER DATE (Type all entries - attach to or enclose with map) 1. NAME Union Station COMMON: AND/OR HISTORIC (Kansas City) Union Station 2. LOCATION STREET AND NUMBER: Pershing Road & Main Street CITY OR TOWN: Kansas City STATE: COUNTY: CODE CODE Missouri 64108 29 095 Jackson 3. MAP REFERENCE SOURCE: "Kansas City" U.S.G.S. Quadrangle 1:24,000 SCALE: DATE: 1964 4. REQUIREMENTS TO BE INCLUDED ON ALL MAPS 1. Property broundaries where required. 2. North arrow. 3. Latitude and longitude reference.





E E INSTRUCTIONS

Form	10-301
(July	1969)

UNITED STATES DEPARTMENT OF THE INTERIOR NATIONAL PARK SERVICE

NATIONAL REGISTER OF HISTORIC PLACES PROPERTY MAP FORM

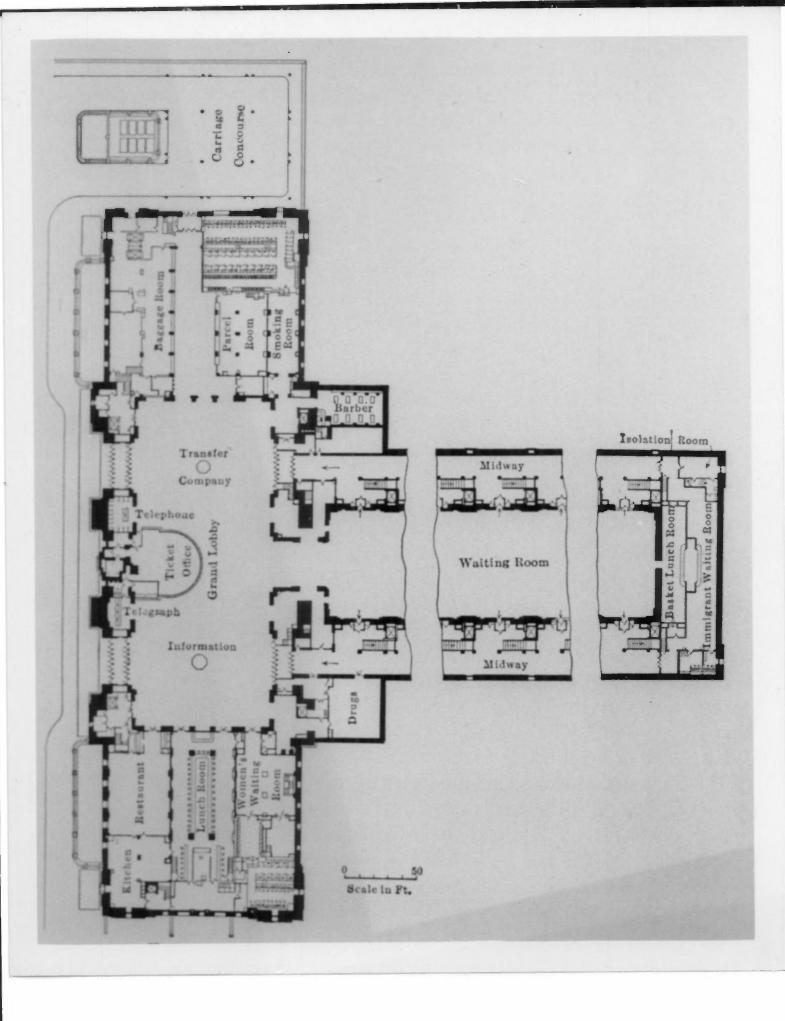
(Type all entries - attach to or enclose with map)

STATE	
Missouri	
COUNTY	
Jackson	
FOR NPS USE ON	LY
ENTRY NUMBER	DATE
ENTRY NOMBER	DATE

-					
1.	NAME				
	COMMON:	Union Station			
	AND/OR HISTORIC:	(Kansas City) Union S	tation		
2.	LOCATION				
	STREET AND NUMB	ER:			
		Pershing Road & Main	Street		
	CITY OR TOWN:				
		Kansas City			
	STATE:		CODE	COUNTY:	CODE
		Missouri 64108	29	Jackson	095
3.	MAP REFERENCE				
	SOURCE:	John A. Droege. Pass	enger	Terminals and Trains (New Yo	rk:
		McGraw-Hill Book Comp	any, I	nc., 1916), p. 94	
	SCALE:	as indicated on plan			
	DATE:	published 1916.			
4.	REQUIREMENTS			•	
	1				

TO BE INCLUDED ON ALL MAPS

- 1. Property broundaries where required.
- 2. North arrow.
- 3. Latitude and longitude reference.



UNITED STATES DEPARTMENT OF THE INTERIOR NATIONAL PARK SERVICE

NATIONAL REGISTER OF HISTORIC PLACES PROPERTY PHOTOGRAPH FORM

(Type all entries - attach to or enclose with photograph)

STATE	
Missouri	
COUNTY	
Jackson	
FOR NPS USE ON	ILY
ENTRY NUMBER	DATE


COMMON:	Union Station					
AND/OR HISTOR	ic: (Kansas City) Unio	n Station				
LOCATION						
STREET AND NU	STREET AND NUMBER:					
	Pershing Road and Main Street					
CITY OR TOWN:						
	Kansas City					
		CODE	COUNTY:	CODE		
STATE:						
STATE:	Missouri 64108	29	Jackson			
PHOTO REFERE		29	Jackson	095		
	NCE · · · ›		Jackson orical Survey and Plann	9		

4. IDENTIFICATION

 \propto

ш Ш

> DESCRIBE VIEW, DIRECTION, ETC. Looking north from the Liberty Memorial. View of the primary (south) facade. Parking lot replaces the original landscaped park in front of the station. Building is essentially unaltered from the original condition. The three arched windows are approximately 90 feet high. Building is south of the Kansas City Downtown, and faces away from it.




	UNITED STATES DEPARTMENT OF THE INTERIOR NATIONAL PARK SERVICE NATIONAL REGISTER OF HISTORIC PLACES			STATE Missouri			
	PRO	FOR NPS USE ONL					
	(Type all entries - attach to or enclose with photograph)			ENTRY NUMBER	DATE		
1.	NAME.						
	COMMON:	Union Station					
	AND/OR HISTORIC:	(Kansas City) Union Station					
2.	LOCATION '						
	CITY OR TOWN:	Pershing Road & Mai Kansas City	n Street				
	STATE:	Nanous OLLY	CODE COUNT	Y:	COD		
		Missouri 64108	29	Jackson	09		
3.	PHOTO REFERENCE		1 47	Jackson			
	PHOTO CREDIT:	Kansas City Southern Railway					
	DATE OF PHOTO:	ca. 1925					
	NEGATIVE FILED AT	Copy negative: Missouri State Park Board, P.O. Box 176, 1204 Jefferson Building, Jefferson City, Missouri 65101					
4.	IDENTIFICATION	NTIFICATION					
	DESCRIBE VIEW, D	View from southeast, looking northwest. Old view of the Kansas City Union Station. Front main block at center, flanked by west (left) and east (right) side wings. Buildin has the same appearance at present (1971).					

.



STATE UNITED STATES DEPARTMENT OF THE INTERIOR NATIONAL PARK SERVICE Missouri COUNTY NATIONAL REGISTER OF HISTORIC PLACES Jackson PROPERTY PHOTOGRAPH FORM FOR NPS USE ONLY ENTRY NUMBER DATE (Type all entries - attach to or enclose with photograph) Z 1. NAME 0 COMMON: Union Station AND/OR HISTORIC: (Kansas City) Union Station 2. LOCATION STREET AND NUMBER: Pershing Road and Main Street CITY OR TOWN: 2 Kansas City STATE: COUNTY: CODE CODE 095 29 Missouri 64108 Jackson PHOTO REFERENCE H. Roger Grant, State Historical Survey and Planning Office PHOTO CREDIT: Missouri State Park Board DATE OF PHOTO: February 2, 1970 NEGATIVE FILED AT: Missouri State Park Board, P.O. Box 176 1204 Jefferson Building, Jefferson City, Missouri 65101 4. IDENTIFICATION DESCRIBE VIEW, DIRECTION, ETC. Looking southwest from northeast. Front main block and east side wing at left, rear "T" at right, tracks with platform canopies in passenger area. Tracks do not terminate at station, but pass under the rear wing and continue on far side, making a "through" station. Main Street, located on viaduct elevated over tracks in middle ground, forms the eastern border of area being nominated to the National Register



STATE UNITED STATES DEPARTMENT OF THE INTERIOR NATIONAL PARK SERVICE Missouri COUNTY NATIONAL REGISTER OF HISTORIC PLACES Jackson PROPERTY PHOTOGRAPH FORM FOR NPS USE ONLY ENTRY NUMBER (Type all entries - attach to or enclose with photograph) S Z 1. NAME 0 COMMON: Union Station AND/OR HISTORICE (Kansas City) Union Station 2. LOCATION STREET AND NUMBER: Pershing Road and Main Street CITY OR TOWN: α Kansas City COUNTY: STATE: CODE Missouri 64108 29 095 Jackson PHOTO REFERENCE PHOTO CREDIT: H. Roger Grant, State Historical Survey and Planning Office Missouri State Park Board DATE OF PHOTO: February 2, 1970 ш NEGATIVE FILED AT: Missouri State Park Board, P.O. Box 176 1204 Jefferson Building, Jefferson City, Missouri 65101 4. IDENTIFICATION DESCRIBE VIEW, DIRECTION, ETC. Looking northwest, view from southeast. Interior view of front main block. Arched portal at right gives access to the waiting lobby in the rear "T."



NATIONAL REGISTER OF HISTORIC PLACES PROPERTY PHOTOGRAPH FORM (Type all entries - attach to or enclose with photograph 1. NAME 0 Union Station AND/OR HISTORIC: (Kansas City) Union Station 2. LOCATION STREET AND NUMBER: Pershing Road and Main Street CITY OR TOWN: 2 Kansas City COUNT STATE: CODE Missouri 64108 29 3. PHOTO REFERENCE Z PHOTO CREDIT: H. Roger Grant, State Historical DATE OF PHOTO: February 2, 1970 NEGATIVE FILED AT: Missouri State Park Board, P.O. 1204 Jefferson Building, Jeffers 4. IDENTIFICATION DESCRIBE VIEW, DIRECTION, ETC. Looking 15° east of south from 15° west of north. View of central arched window in front main block from midpoint in the rear "T" waiting room. Since photo was taken in February 1970, a wood


wooden waiting benches.

partition has been installed under the central clock, making the waiting room inaccessible. Plastic seats are recent replacements of original

UNITED STATES DEPARTMENT OF THE INTERIOR NATIONAL PARK SERVICE

	Missouri					
	COUNTY					
	Jackson					
	FOR NPS USE ONLY					
h)	ENTRY NUMBER	DATE				
.,						
		42437412				
Υ:		CODE				
	Jackson	095				
		•				
Sı	rvey & Planning Off	ice				
N	Missouri State Park	Board				
	176,					
son	City, Missouri 651	01				

STATE



STATE UNITED STATES DEPARTMENT OF THE INTERIOR NATIONAL PARK SERVICE Missouri COUNTY NATIONAL REGISTER OF HISTORIC PLACES Jackson PROPERTY PHOTOGRAPH FORM FOR NPS USE ONLY ENTRY NUMBER DATE (Type all entries - attach to or enclose with photograph) Z 1. NAME 0 COMMON: Union Station (Kansas City) Union Station AND/OR HISTORIC: 2. LOCATION STREET AND NUMBER: Pershing Road and Main Street \supset CITY OR TOWN: α Kansas City STATE: COUNTY: CODE CODE Missouri 64108 29 Jackson 3. PHOTO REFERENCE Z PHOTO CREDIT: H. Roger Grant, State Historical Survey and Planning Office DATE OF PHOTO: February 2, 1970 Missouri State Park Board ш NEGATIVE FILED AT: Missouri State Park Board, P.O. Box 176 1204 Jefferson Building, Jefferson City, Missouri 65101 4. IDENTIFICATION DESCRIBE VIEW, DIRECTION, ETC. Detail of the plasterwork in coffered ceiling of the front main block interior, Kansas City Union Station.

