Fort Stedman (VA084)

Location City of Petersburg

Campaign Richmond-Petersburg Campaign (June 1864-March 1865)

Battle Date(s) March 25, 1865

Principal Commanders Maj. Gen. John G. Parke [US]; Gen. Robert E. Lee and

Maj. Gen. John B. Gordon [CS]

Forces Engaged Corps (14,898 US; 10,000 CS)

Results Union victory

Study Area 1.874.25 acres

The revised Study Area includes positions of both Union and

Confederate supporting units.

Potential National Register Lands

1,346.83 acres

Protected Lands 935.00 acres

National Park Service, fee simple

Publicly Accessible Lands 935.00 acres

Petersburg National Battlefield, National Park Service

Management Area Petersburg National Battlefield

Friends Group(s) None

Preservation Activities Since 1993

Advocacy

Cultural Resource Surveys and Inventories

Fundraising

Interpretation Projects

Land or Development Rights Purchased

Legislation

Planning Projects

Research and Documentation

Public Interpretation

Since 1993

Brochure(s)

Driving Tour

Living History

Maintained Historic Features/Areas

Visitor Center

Walking Tour/Trails

Wayside Exhibits/Signs

Website(s)

Other

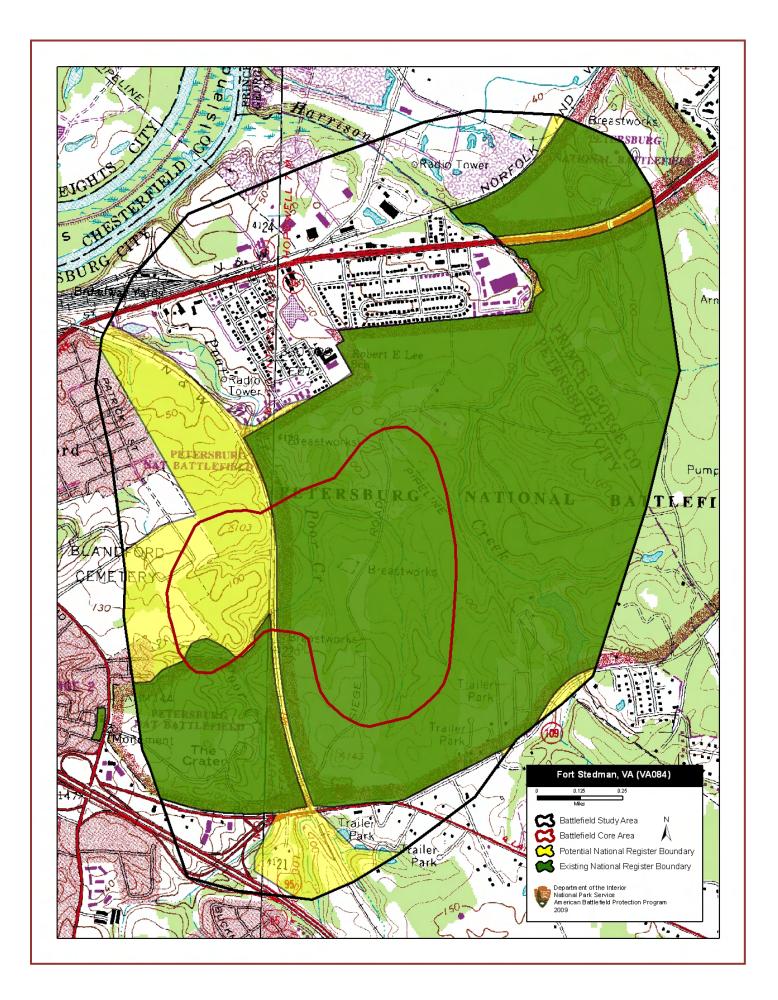
Audio Tour Tapes

Condition Statement Half of this battlefield is already protected by the National

> Park Service. A small piece of land to the west of the park also survives. No other lands associated with the battle retain

integrity.

Historical Designation Petersburg National Battlefield (1926)



Fredericksburg I (VA028)

Location Spotsylvania County and City of Fredericksburg

Campaign Fredericksburg Campaign (November-December 1862)

Battle Date(s) December 11-15, 1862

Principal Commanders Maj. Gen. Ambrose E. Burnside [US]; Gen. Robert E. Lee [CS]

Forces Engaged Armies (100,007 US; 72,497 CS)

Results Confederate victory

Study Area 13,188.00 acres

The CWSAC Study Area included lands on the south end of the battlefield that were not directly associated with the battle (as determined by NPS). The revised Study Area omits those lands, reducing the size of the boundary by about 2,000 acres.

Potential National Register Lands 3,290.59 acres

Protected Lands 1,959.62 acres

National Park Service, 1,374.02 acres, fee simple Virginia Outdoors Foundation, 213.13 acres, easement

Civil War Preservation Trust, 208.00 acres, fee simple (with easement

held by Virginia Department of Historic Resources)

Central Virginia Battlefields Trust, 104.85 acres, easement (transferred

to National Park Service in 2007)

George Washington's Fredericksburg Foundation, 29.98, fee simple (with easement held by Virginia Department of Conservation and

Recreation)

George Washington's Fredericksburg Foundation, 18.38, fee simple Central Virginia Battlefields Trust, 11.26 acres, fee simple (transferred

to the City of Fredericksburg in 2008)

Publicly Accessible Lands 1,478.87 acres

Fredericksburg and Spotsylvania National Military Park, National

Park Service

Management Area Fredericksburg and Spotsylvania National Military Park

Friends Group(s) Friends of Fredericksburg Area Battlefields (1997)

Preservation Activities
Since 1993

Advocacy

Cultural Resource Surveys and Inventories

Fundraising

✓ Interpretation Projects

✓ Land or Development Rights Purchased

Legislation

✓ Planning Projects

✓ Research and Documentation

Public Interpretation Since 1993

✓ Brochure(s)

Driving Tour

✓ Living History

✓ Maintained Historic Features/Areas

Visitor Center

- ✓ Walking Tour/Trails
- ✓ Wayside Exhibits/Signs
- ✓ Website(s)
- ✓ Other

Audio Tour Tapes

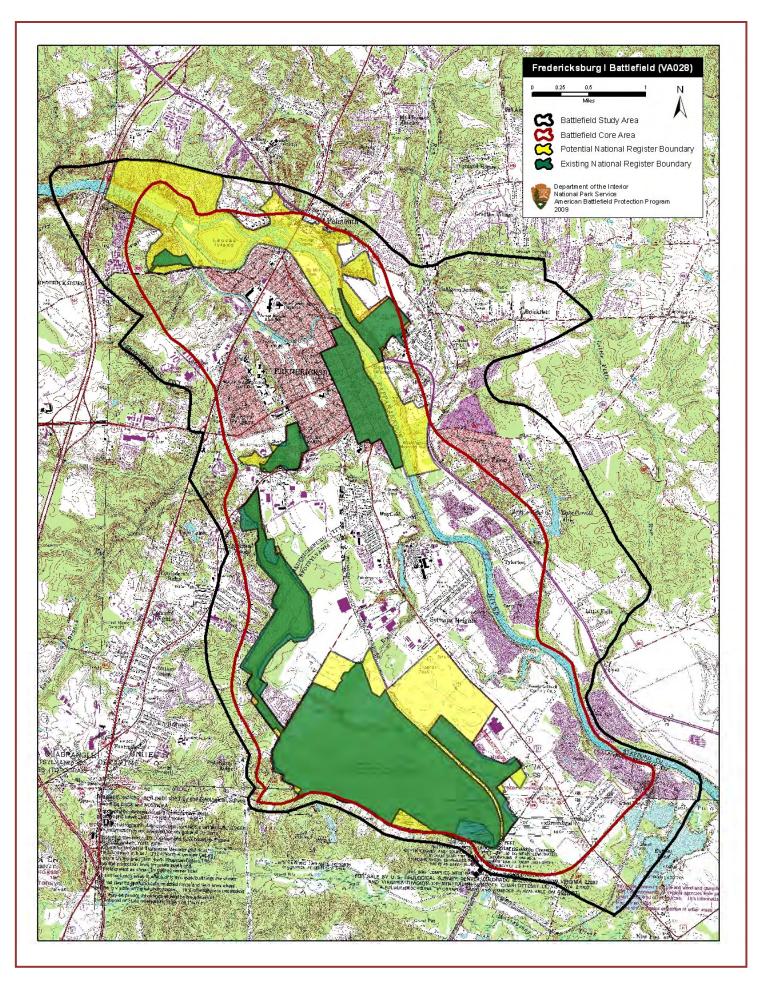
Other Activities Internship program

Condition Statement Meaningful landscape preservation at Fredericksburg is

complete. While a few scattered, unprotected parcels remain,

most of the battlefield is now developed. Numerous commemorative and interpretive opportunities exist.

Historical Designation Fredericksburg and Spotsylvania National Military Park (1927)



Fredericksburg II (VA034)

Location City of Fredericksburg

Campaign Chancellorsville Campaign (April-May 1863)

Battle Date(s) May 3, 1863

Principal Commanders Maj. Gen. John Sedgwick [US]; Maj. Gen. Jubal A. Early [CS]

Forces Engaged Corps (approximately 25,000 US; approximately 12,000 CS)

Results Union victory

Study Area 12,649.15 acres

The revised Study Area includes a lengthened Confederate

approach/withdrawal route along Route 3.

Potential National Negister Lands 2,838.23 acres

Protected Lands 1,959.62 acres

National Park Services, 1,374.02 acres, fee simple Virginia Outdoors Foundation, 213.13 acres, easement

Civil War Preservation Trust, 208.00 acres, fee simple (with easement

held by Virginia Department of Historic Resources)

Central Virginia Battlefields Trust, 104.85 acres, easement (transferred

to National Park Service in 2007)

George Washington's Fredericksburg Foundation, 29.98 acres, fee

simple with easement

George Washington's Fredericksburg Foundation, 18.38 acres, fee simple Central Virginia Battlefields Trust, 11.26 acres, fee simple (transferred

to the City of Fredericksburg in 2008)

Publicly Accessible Lands 1,478.87 acres

Fredericksburg and Spotsylvania National Military Park, National

Park Services

Management Area Fredericksburg and Spotsylvania National Military Park

Friends Group(s) Friends of Fredericksburg Area Battlefields (1997)

Preservation Activities Since 1993

Advocacy

✓ Cultural Resource Surveys and Inventories

Fundraising

✓ Interpretation Projects

✓ Land or Development Rights Purchased

Legislation

✓ Planning Projects

Research and Documentation

Public Interpretation Since 1993

Brochure(s)

✓ Driving Tour

Living History

Maintained Historic Features/Areas

Visitor Center

Walking Tour/Trails

Wayside Exhibits/Signs

Website(s)
Other

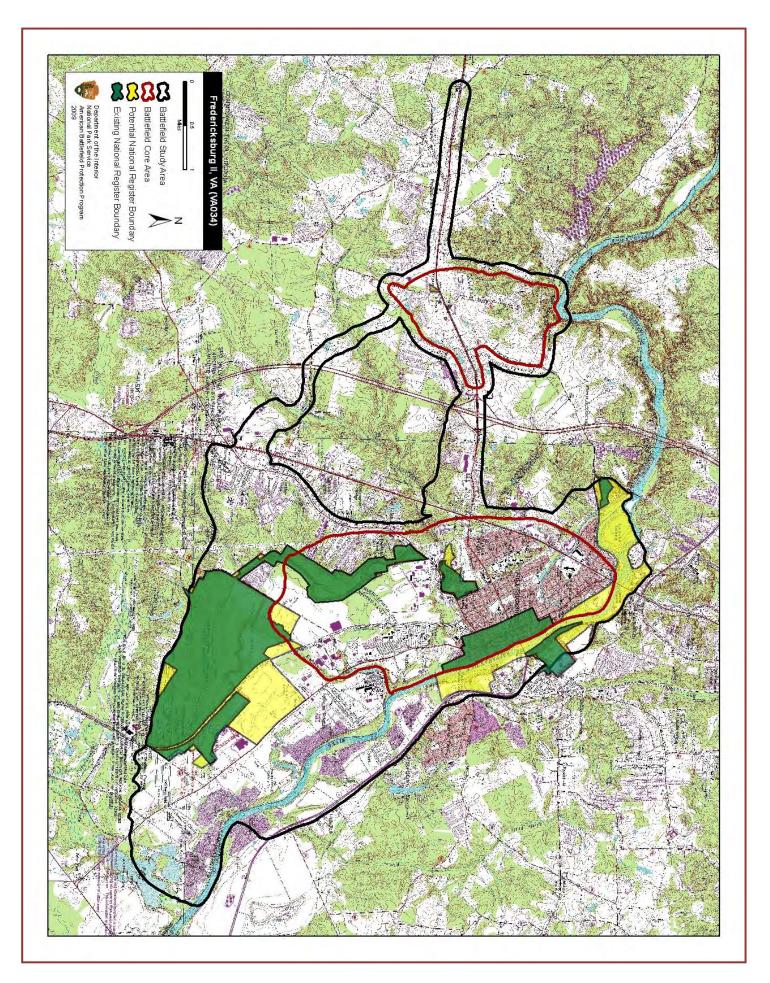
Other Activities Internship program

Condition Statement Meaningful landscape preservation at Fredericksburg II is

complete. While a few scattered, unprotected parcels remain, most of the battlefield is now developed. Commemorative

opportunities exist.

Historical Designation Fredericksburg and Spotsylvania National Military Park (1927)



Front Royal (VA103)

Location Warren County

Campaign Jackson's Shenandoah Valley Campaign (1862)

Battle Date(s) May 23, 1862

Principal Commanders Col. John R. Kenly [US]; Maj. Gen. Thomas J. Jackson [CS]

Forces Engaged Garrison, 1,063 US; Brigade, 3,000 CS

Results Confederate victory

Study Area 6,030.48 acres

The revised Study Area includes the route of the Confederates'

lengthy flank march.

Potential National Register Lands 0.00 acres

Protected Lands 0.00 acres

Publicly Accessible Lands 0.00 acres

Management Area None

Friends Group(s) None

Preservation Activities

Since 1993

✓ Advocacy

Cultural Resource Surveys and Inventories

Fundraising

✓ Interpretation Projects

Land or Development Rights Purchased

Legislation

✓ Planning Projects

✓ Research and Documentation

Public Interpretation Since 1993

✓ Brochure(s)

✓ Driving Tour

Living History

Maintained Historic Features/Areas

Visitor Center

Walking Tour/Trails

✓ Wayside Exhibits/Signs

Website(s)

Other

Other Activities Grant-funded executive administration position for Shenandoah

Valley Heritage, Inc.

Condition Statement Several of pockets of historic terrain survive, but overall the

landscape is highly fragmented. Commemorative

opportunities exist.

Historical Designation None

