
# **ANNUAL REPORT** 2007-08



## ANNUAL REPORT 2007-08

Rural Development Department Government of Orissa

#### **CONTENTS**

Foreword		
Preface		
Chapter-1	-	Achievement and Highlights 2007-08
Chapter-2	-	Rural Development Department – An Overview
Chapter-3	-	Bharat Nirman
Chapter-4	-	Rural Works
Chapter-5	-	Rural Drinking Water Supply
Chapter-6	-	Total Sanitation Campaign
Chapter-7	-	Transparency, accountability & PRI interface
Chapter-8	-	Plan Outlay 2008-09 – yearmarked for district sector
Chapter-9	-	Press Clippings
Annexure-1	-	Surface Status of RD Roads
Annexure-2	-	Physical and Financial Progress of PMGSY
Annexure-3	-	Bridges and Road Projects Completed under NABARD
Annexure-4	-	On going Bridge and Road projects under RIDF scheme
Annexure-5	-	Projects cleared by HPC in RIDF XIII
Annexure-6	-	Status of Buildings
Annexure-7	-	Budgetary Release and Utilization of Funds: Rural Works
Annexure-8	-	Status of drinking water sources : Spot sources
Annexure-9	-	Piped Water Supply Schemes: Mission-1000+
Annexure-10	-	Budgetary Release and Utilization of Funds : CSP Sector
Annexure-11	-	Budgetary Release and Utilization of Funds: State MNP Sector
Annexure-12	-	Sub-Mission Projects
Annexure-13	-	Drinking Water Supply Program – 2008-09
Annexure-14	-	Status of Swajaldhara Projects
Annexure-15	-	Status of Individual Household Latrines (IHL)
Annexure-16	-	Status of School and Anganwadi Toilets
Annexure-17	-	Financial Progress under TSC
4 10		

Submission of UC of Central Assistance

Annexure-18 -





Shri Biswabhusan Harichandan, Minister, Rural Development, Industries and Law

#### **FOREWORD**

#### Message

I am very happy to know that Department of Rural Development is bringing out its Annual Report for the financial year 2007-08. Whereas it is a matter of pride that department has been able to get over 75% proposal under rural connectivity sanctioned including the record sanction of Rs.2669 crore for phase-VII of PMGSY. I am happy to know that tenders for over Rs.1800 crores were finalized by the High Power Committee during the financial year 2007-08. I am very pleased with not only the meeting but also exceeding the expectation by RWSS functionaries in completing over 1010 Piped water supply schemes with in a financial year under Mission-1000+.

The new operational guidelines and technology options booklet brought out by OSWSM is a timely action as it may help members of Panchayati Raj Institutions and other stakeholders in implementing total sanitation in a campaign mode.

We have miles to go in improving the physical quality of life of our people. Rural Development is a mission and not an administration and let us all work with this mind-set.

I wish this endeavor all success.

**BB** Harichandan

#### **PREFACE**

#### Rural Development: Connectivity, Water and Sanitation

A community without road has no way out.....

#### **Connectivity:**

The history of road transport is built on two separate but interwoven threads: that of wheeled vehicles and their users and that of the roads they run on. The former, of course, has set the pace: the development of vehicles has been one of restless innovation while that of roads one of grumbling adaptation. The former clamour for more and better roads in the harsh light of progress: the latter for patience and restraint in the gloom of restricted funds. Although it would be interesting to trace the history of the wheel and the road from its beginnings to take up the story at the point where the Romans, mainly for military reasons, developed their extensive road system and the road-building techniques that underpinned it.

#### **Roads reduce poverty:**

Poverty is easy to recognize but difficult to define. Vollmann has proposed the following characteristics of being poor. "They are invisible and excluded from society, often deformed or in pain, without hope, unwanted, totally dependent, and vulnerable. It is a chasm into which many fall. Its width and depth, defining the chances of falling in and getting out again, depend on the wealth of the country and its will to distribute it. Like the circles of hell, there are many levels". Once at the lower ones, it is unlikely that roads, or any other measure to reduce their isolation, can be of help. Poverty reduction has become an overriding objective for governments. However, too great a faith was placed in maximising economic growth, with the result that differences between rich and poor often increased rather than decreased. In the very long run, everyone may benefit from growth. In the shorter term, the one we live in, those already well off are too often the best placed to take advantage. Traditional criteria for roads prioritisation, generally favouring economic activity, have been clearly ineffective in targeting poverty. Roads may contribute to mobility, but the poor are often the worst placed to profit from it. Careful targeting is therefore necessary to ensure that road improvements reach those where poor access to where they need to go is definitely a contributing factor to their deprivation. But are these the best ways to reduce poverty and stimulate growth in rural areas? It has been long argued that rural areas need, above all, connectivity. The cities have been connected to the global economy and have taken off. Do the same for rural areas and they will take off too? Today, alas, many villages are not even connected by road or telecom to the closest town, let alone the world.

Roads are not, of course, the only things that matter - other rural projects and policies matter a great deal too. But connectivity enhances the value of every other rural investment, since it empowers people through improved mobility and access. People can more easily buy agricultural inputs and sell their produce. Children can go more easily to schools, cattle can more easily get veterinary help, and the sick can get to health centres. Remote areas have, by definition, the worst connectivity. They are among the poorest and slowest-growing, but accelerate when given connectivity. Roads can incubate a thousand

small businesses, and can convert villages into towns. Government staffs are much more willing to be posted to places with good connectivity, so roads improve administration. Rural productivity cannot be high without roads, but can be very high with them.

This was first demonstrated in India in Punjab and Haryana, which historically had the most dynamic rural economies and lowest poverty rates. Economist Ashok Gulati relates a conversation with M S Gill, who was agriculture secretary in New Delhi and development commissioner in Punjab before becoming election commissioner. Gill said that in developing Punjab, he concentrated on a one-point agenda: build all-weather (pucca) roads, and the people will take care of the rest. This approach succeeded. The green revolution in Punjab hinged not only on R&D but roads too. Indeed, the returns to road investment were even higher then than today. Gulati says that studies by IFPRI (International Food Policy Research Institute) in China, Vietnam and some African countries point to the same conclusion - rural roads do more for growth and poverty mitigation than virtually anything else.

A recent IFPRI paper by Fan, Gulati and Thorat estimated the impact of different government programmes on rural growth and poverty reduction in recent decades. The poverty-reduction data for the 1990s are given in the accompanying table. Road investment gave the biggest bang for buck, followed by agricultural R&D, with education lagging some way behind. Subsidies on fertiliser, credit and power achieved rather little. For every million rupees spent, roads raised 335 people above the poverty line, and R&D 323. Every million rupees spent on education reduced poverty by 109 people, and on irrigation by 67 people. The lowest returns came from subsidies that are the most popular with politicians subsidies on credit (42 people), power (27 people) and fertilizers (24 people). Exactly the same picture emerged when the researchers estimated the agricultural growth impact of these factors. Roads and agricultural R&D contributed by far the most to growth. Lower down was investment in education and irrigation. At the bottom came subsidies for credit, power and fertilizers. The IFPRI research paper did not estimate the impact of telecom, which had very little rural penetration in the 1990s. But rural telecom is now booming and has become a major force in increasing connectivity.

For decades, rural roads in India were neglected. Besides, rural employment schemes, starting with Maharashtra's Employment Gurantee Scheme in the 1970's, created the illusion that durable rural roads could be built with labour-intensive techniques. In practice labour-intensive roads proved not durable at all, and those built in the dry season vanished in the monsoons. This finally changed with the Pradhan Mantri Gram Sadak Yojana (PMGSY) launched in 2000. This, for the first time, ordained mechanised techniques to provide high-quality, all-weather roads to 1.6 lakh rural habitations without pucca roads. It also upgraded roads that had collapsed. Panchayats were made responsible for maintenance. Conversations with experts suggest that this is one of the best-functioning programmes in rural development. We may conclude by recalling what economist Robert Chambers said back in the 1970s. "If I had money, I would use it to build roads. If I had more money, I would build more roads."

#### **Drinking Water:**

"If hygiene and sanitation don't go together with water, then the issue of poverty becomes pretty tough. One of the things we are stressing is that the education, especially of girls, is affected by their inability to go to school on a regular basis because of lack of access to water, and sanitation and hygiene."

Orissa's surge in growth and expansion in public spending in the past decade has created new possibilities for its social protection system. Social protection strategy must aim at mitigating water poverty in rural areas. The Government is firmly committed to the goal of providing safe drinking water and sanitation facilities to the entire population of the State. The Government is equally committed to the objective of ensuring source and system sustainability. Despite the efforts put forth in the past, there is a growing concern over the widening gap between the expectations of the people and the achievements. Paucity of funds, over-exploitation of water resources, degradation of water recharge structures, competing demand on the available water resources, depleting water availability due to continuous failure of monsoon are some of the factors that cause concern on the supply front. In addition, on the demand side, factors like growing urbanisation, increase in population, changing life styles, tariff structures which do not reflect the scarcity and economic value of water, inadequate institutional and legislative framework also increase the complexity of the problem. A comprehensive approach of Jaldhara is called for to address the issues facing the sector.

#### Jaldhara Initiative:

Under the Jaldhara Initiative launched by Hon'ble Chief Minister on 15<sup>th</sup> August 2007 attempt has been made to associate stakeholders from concept to commissioning of rural water supply systems in rural area. Each Gram Panchayat may pass a resolution to agree to operate and maintain PWS schemes.

Traditional water bodies like ponds minor and medium irrigation projects and lift irrigation points can be sources for PWS. Source identification and electrification must be the first charge on TFC fund. Institutionalization of community participation is going to be the key to success of such initiatives. Where as, bigger villages would be the primary focus for providing PWS problem areas must be given priority. No PWS shall be deemed to have been completed unless it provides necessary access to vulnerable sections like SC ST and minorities. Self Employed Mechanic (SEM) would be engaged as pump operator. Panchayats must have taken to stock and maintained spot sources and PWS if any. Panchayats may consider levying user charges for sustainable water supply systems and provide house connection on payment of cost of installation and service charges as may be resolved by Panchayat

There is urgent need for convergence of OSWSM and RWSS under a single umbrella to benefit from each other's strength. Where as, OSWSM has been able to create a network of NGO's to motivate and deliver sanitation at the doorstep with stake holder's participation, the RWSS is yet to learn from it.

With the success of Mission-1000+ RWSS is emerging as an efficient organization to build, operate and transfer PWS to PRI's but it lacks orientation and incentive to work with people's organizations. PRIs, especially, Gram Panchayats as institutions of local self-government must also emerge as effective instruments for delivering public good equitably with a definite bias towards the poor and vulnerable. The emergence of a large number of elected women representatives mostly in the productive age group can be motivated to generate demand for total sanitation and safe and sustainable water supply systems in rural areas.

#### **Sanitation: Sanjog Initiative**

Each functionary of Gram Panchayats including Ward Members PS Member and Sarpanch must agree and attempt to construct toilets in their own households. Accordingly, the Water, Health & Sanitation Committee would be reconstituted with members having toilets in their households. They may lead by example as envisaged in SANJOG Campaign launched by the Hon'ble Chief Minister in June 2007. Panchayats must take a leading role in providing toilets in Gram Panchayat office, Primary School, and Anganwadi Centre. Panchayats must take lead role in TSC campaign to provide individual household latrines to all BPL households and persuade APL households have toilets. Planning for each habitation with sustainable water supply scheme must be initiated.

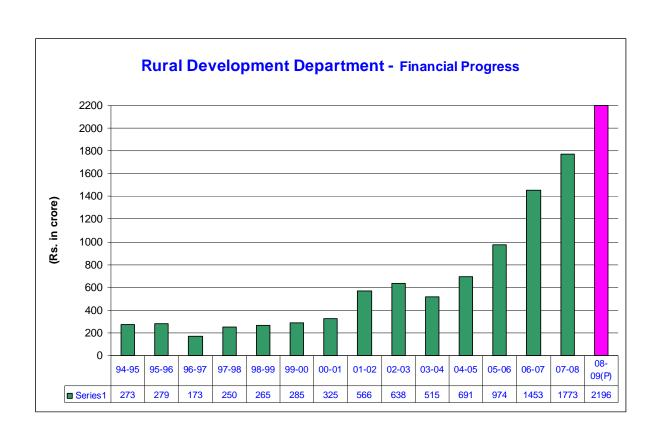
Sanitation is essential to ensure a better quality of life among all sections of people in rural and urban areas. 80% of common diseases are caused by lack of sanitation and personal hygiene practices. Total Sanitation Campaign (TSC) does not limit itself to safe disposal of human excreta; it forms a comprehensive concept that includes safe disposal of solid and liquid waste, food hygiene, domestic and personal hygiene. TSC in Orissa—is being implemented in 30 districts of the State. The Programme is "community led" and "people centred" with increased stress on awareness creation and demand generation from people for sanitary facilities in households, schools, anganwadis, community and for cleaner environment. The present Operational Guideline and booklet on Technology Options are developed to guide district as well as field functionaries and core team members in the smooth implementation of the TSC programme. This has been necessitated because of low coverage of IHL construction and less involvement of Panchayat Raj Institutions specifically sarapanchs in the program.

The sarpanch will monitor the progress of the household, school and anganwadi sanitation in the GP. He /she will be supported by a team of AWWs, ASHA, SEM and village motivators to make household visits, and assess the participation of the households, installation of complete and usable toilets, technologically appropriate and fitted correctly to ensure best benefits to the community. An appropriate superstructure should also be done to render the toilet usable immediately. They should also emphasize the importance of other associated hygiene practices, hand washing with soap after defecation and before handling food, safe disposal of child faeces, safe disposal of waste water and solid waste, cleanliness around hand pumps, clean tube well platforms etc.

#### **Financial Outlays & Budget Provisions:**

Rural Development Department is in charge of construction and maintenance of Rural Roads and bridges, Buildings and Rural Water Supply & Sanitation. Two organizations namely Rural Works (RW) Organisation and Rural Water Supply and Sanitation (RWSS) Organisation are functioning under the Department. The RD Department has gradually evolved over the years and is now in a position to now grown up to utilise larger share of plan and non-plan allocation as may be seen from the table:

		Fin	nancial Outlay	ys & Budge	et Provision u	ınder Dema	nd No.28		
									(Rs. in crore)
Year	Non-Plan	State Plan	Central Plan	CSP	Total	PMGSY	TSC	SWAJALDHARA	Grand Total
94-95	73.25	154.81	0.33	44.37	272.76	0	0	0	272.76
95-96	88.57	154.22	0.33	36.03	279.15	0	0	0	279.15
96-97	77.22	66.41	0.10	29.46	173.19	0	0	0	173.19
97-98	87.42	114.24	0.00	48.44	250.10	0	0	0	250.10
98-99	78.45	132.12	0.12	54.31	265.00	0	0	0	265.00
99-00	86.36	154.24	0.08	43.83	284.51	0	0	0	284.51
00-01	96.88	141.65	0.08	86.45	325.06	0	0	0	325.06
01-02	130.78	325.36	0.00	71.49	527.63	36.34	1.72	0	565.69
02-03	97.33	230.89	0.00	67.01	395.23	238.58	0.63	3.68	638.12
03-04	100.84	169.61	0.00	82.98	353.43	133.80	24.29	3.89	515.41
04-05	128.24	195.89	0.00	78.92	403.05	267.41	16.72	3.53	690.71
05-06	164.26	220.94	0.00	173.62	558.82	377.37	32.56	4.89	973.64
06-07	364.03	245.39	0.00	225.78	835.20	582.81	26.30	8.44	1452.75
07-08	406.06	276.22	0.00	311.93	994.21	677.41	93.75	7.32	1772.69
08-09(P)	423.40	317.20	0.00	348.33	1088.93	1000.00	100.00	7.46	2196.39



#### **CHAPTER-1**

#### Achievements and Highlights: 2007-08

"The conversion from Outlays to Outcomes is what constitutes the essence of good governance." An Outcome Budget is a progress card on what the department has done with the outlay announced in the Annual Budget. It is a performance measurement tool that helps in better service delivery, decision – making, evaluating programme performance and results, communicating programme goals and improving programme effectiveness.

#### **Physical Outcomes**

- The Rural Development Department has commissioned 1010 Piped Water Supply schemes in 2850 habitations out of 7248 spot sources in 6552 habitations.
- Under PMGSY, 1836 kms of road was constructed, which provided connectivity to 621 habitations.
- 16 bridges were constructed and 18 roads (213.925 km) were completed under RIDF.
- 2606 rural buildings including schools, Primary Health Centers (PHC) and buildings belonging to Revenue, Finance, Veterinary, SC & ST, Home and Tourism Departments were improved.
- A Special drive was taken to provide water supply and sanitation in 1056 SC/ST Girls' hostels. 396 hostels have already been covered and work is in progress at 312 places.
- In accordance with the 73rd Amendment of the Constitution of India the Department devolved fund, function and functionaries to the Panchayati Raj Institutions (PRI) for operation and maintenance of drinking water supply schemes.
- Facilitated construction of toilets in 4,74,957 households, 15,763 schools and 4681 Aganwadi centers.
- Undertook maintenance of 27120 kms of RD Roads and 245000 tube wells.

#### **Financial Outlay**

- The Department Utilized Rs.677.41 crores in PMGSY, Rs.75.55 crores under RIDF and Rs.176.78 crores under the Twelfth Finance Commission Grant.
- Rs.256.54 crores was utilized out of the State Plan, Rs.404.47 crores from Non-Plan and Rs.311.48 crores under Centrally Sponsored Programmes.

- Rural Works Organization utilized Rs.98.84 crores out of a budget provision of Rs.112.69 crores under the State Plan.
- Accelerated Rural Water Supply Project accounted for Rs.311.48 crores and Total Sanitation Campaign for Rs.18 crores under CSP.

#### **RURAL WORKS**

- To improve Human Resources Development, the Department imparted / sponsored delegates to the Indian Roads Congress (IRC) held at Jaipur in Rajasthan.
- Training of 200 in- service Assistant Engineers and Junior Engineers of Rural Works Organization in the Central Laboratory (R&B), Bhubaneswar on Quality Control, Design and construction of bridges and laboratory testing practices for rural roads and bridges.
- Officers were sent to Engineering Staff College of India (ESCI) at Hyderabad on Rural Road Construction Technology.
- Training for Divisional Accounts Officer (DAO) on OMMAS Administrative and Program Fund under PMGSY.

#### **Review**

- The Sub-Committee-II of the Standing Committee of Parliament on Rural Development visited the State to study the progress of PMGSY and drinking water schemes in the State.
- The Regional Review Meeting of PMGSY was chaired by Hon'ble Union Minister for Rural Development, Dr. Raghuvansh Singh Prasad at Bhubaneswar.
- Dr. Subas Pani, Secretary, Rural Development, Government of India reviewed the States performance under PMGSY at Bhubaneswar.
- Hon'ble Chief Minister, Orissa reviewed the progress of PMGSY.
- Dr. R.N.Bohidar IAS, Additional Chief Secretary-cum-Development Commissioner addressed the workshop of Contractors, Bankers and Machine Manufacturers on capacity enhancement.
- Sri S.P. Nanda, Agriculture Production Commissioner (APC), chaired a review meeting of all Superintending and Executive Engineers on PMGSY.

#### **E-Initiatives**

• Electronic monitoring of letters and files through the "IntraGov" was initiated.

- Orissa is online on PMGSY by updating all the records on OMMAS. All Accounts,
   Utilisation Certificates and Audit Reports have been updated online.
- Web-based Betan Software for drawing salary has been introduced in all Circles and Divisions including the Office of Chief Engineer, Rural Works. Attempt shall be made to cover RWSS division next year.
- Geographical Information Systems (GIS) complete with details of all roads of the State is underway in collaboration with C-DAC, Pune and ORSAC.
- Discussion with C-DAC, Pune has been held on automation of billing and accounts software to be introduced in Rural Works.
- Computers have been supplied to all the New Divisions, OSRRA and the Chief Engineers office resulting in improved Data management.

#### **Infrastructure**

- 12 new Rural Works (RW) Divisions were created and made operational.
- 12 new posts of Executive Engineers, 36 Assistant Engineers and 45 Junior Engineers were created.
- Rs.354 lakhs has been provided in the budget for construction of 30 new buildings of Executive Engineers.
- Steps have been taken to involve Orissa Construction Corporation (OCC) and Orissa Bridge & Construction Corporation (OB&CC) in execution of PMGSY and their capacity building efforts.

#### **System Improvement**

- For expeditious decisions on Tenders, avoid delay and maintain transparency.
- More financial powers have been delegated to the Chief Engineer and Superintending Engineers. Superintending Engineers can now accept tenders up to Rs.5.00 crores and the Chief Engineer from Rs.5.00 crores to Rs.10.00 crores under PMGSY if the bid is at par or below the schedule of rate.
- In case of single tenders in which the value is equal to or within the estimated cost put to tender, the next higher authority i.e. the S.E. will obtain the approval of Chief Engineer and likewise the Chief Engineer from Government.
- A High Powered Committee (HPC) under the Chairmanship of APC has been constituted to decide tenders with high premium.

• Tenders valued at Rs.1785 crores were finalized under PMGSY during the year 2007-08.

#### RURAL WATER SUPPLY & SANITATION (RWS&S)

#### Learning from success in other regions / Lessons from successes

• A Team of officers visited Gujrat and Maharastra to study their method of implementation of Total Sanitation Campaign (TSC).

#### **Human Resource Development**

- All drinking water supply schemes were transferred to Gram Panchayats for operation and maintenance from 21.10. 2006. Besides, the services of 2387 staff of RWS&S and 7203 Self Employed Mechanics's (SEM) have been placed with the Panchayats as part of devolution of power along with fund, function and functionaries.
- Regular orientation training of technical personnel is being conducted on water quality and sanitation.
- A Workshop on water quality and surveillance was conducted at Bhubaneswar.
- The personnel of RWS&S are being sent to Uttaranchal Academy of Administration for training on sanitation.
- Seventeen (17) newly appointed JEs were imparted training.
- Thirty (30) Laboratory Assistants were trained for smooth management of district level laboratories.
- The Hon'ble Minister for Rural Development, Industry and Law chaired a Training session in December 2007.
- The Commissioner-cum-Secretary to Government, Rural Development Department Interacted with Collectors and Executive Engineers at the three Revenue Divisions at Cuttack, Berhampur and Sambalpur.

#### Review

Smt. Santha Sheela Nair, Secretary, Department of Drinking Water Supply,
Government of India visited the State. She reviewed the progress of RWS&S
sector. She made some field visits to assess the kind and quality of work in the rural
areas of Ganjam, Khurdha and Puri districts.

#### **E-Initiatives**

- Reports on TSC and Swajaldhara are submitted to Government of India on-line.
- The database for Bharat Nirman relating to drinking water supply has been updated for about 141368 habitations.
- Management Information System (MIS) is being developed for all the drinking water projects.
- Online reporting and monitoring of drinking water projects has been introduced.
- Computers and new vehicles have been supplied to the new divisions and computers have been provided up to section levels.
- Remote sensing maps of Ground Water potential prepared by National Remote Sensing Authority, Hyderabad are being utilized for creation of source for drinking water supply projects.
- All J.E's have been provided with mobile phones for faster and convenient complaints registration and problem mitigation.
- "IntraGov" has been introduced in Rural Development Departments.
- Toll free number has been provided for registering complaints on drinking water supply projects.

#### **Infrastructure**

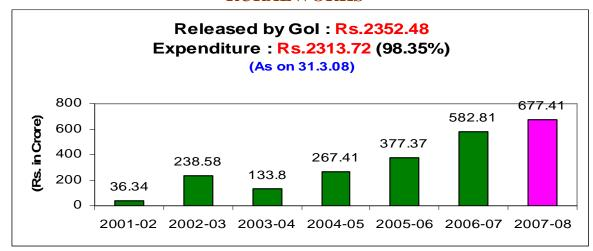
- One new Division has been created at Deogarh.
- Sixty (66) posts of J.E's have been filled up on a consolidated salary basis.
- Water quality testing Laboratories have been made operational in all the 30 district headquarters and one each at Bhanjanagar and Rairangpur.
- Diploma Engineers have been engaged as TSC Block Co-ordinators at block level.
- GPS system has been provided to each and every division of RWS&S organization.
- Survey instruments have been procured for all divisions.

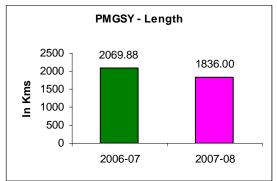
#### **System Improvement**

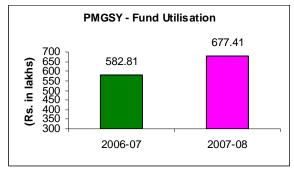
 With intent to decentralize powers, ensure prompt / timely decision on Administrative Approvals to be accorded, the powers of the Chief Engineer has been enhanced with the approval of Finance Department from Rs.12.00 lakhs to Rs. 50.00 lakhs.

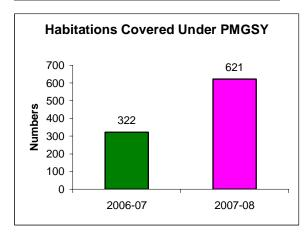
#### RURAL DEVELOPMENT – AT A GLANCE

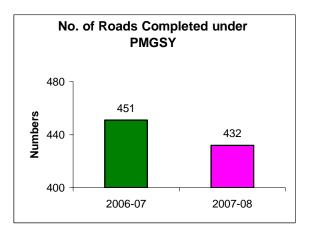
#### **RURALWORKS**

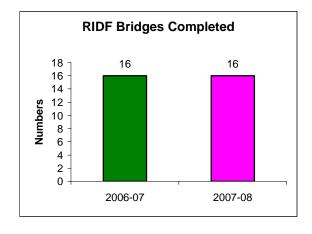


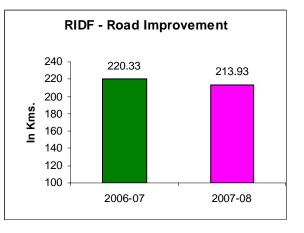




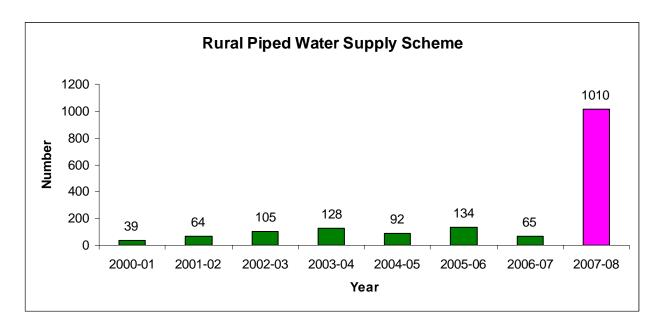


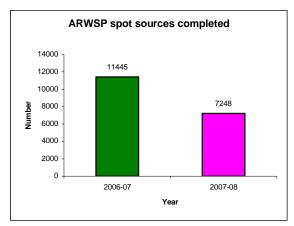


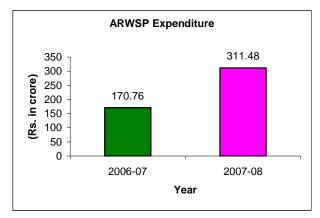


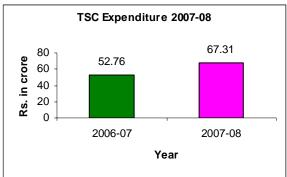


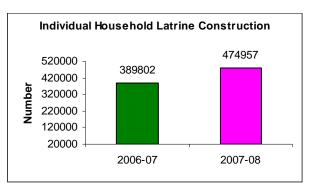
#### **RURAL WATER SUPPLY AND SANITATION**

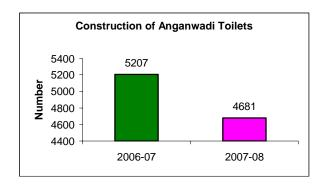


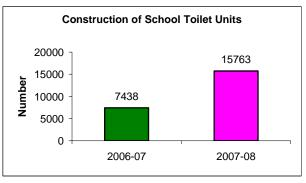












#### **CHAPTER-2**

#### RURAL DEVELOPMENT DEPARTMENT

#### **Introduction:** Rural Development Department – An Overview

The Rural Development Department was created on July 1, 1990 to deal with Minor Irrigation, Lift Irrigation, Rural Roads, Rural Water Supply and Sanitation sectors. Later, in 1996, the Department was restructured and Minor Irrigation and Lift Irrigation were transferred to Water Resources Department, thus bringing together all irrigation works under one Department. The Rural Development Department in its present form consists of two organizations, Rural Works and Rural Water Supply & Sanitation.

The Rural Works (RW) organization implements rural connectivity programme by accessing funds under various schemes such as Pradhan Mantri Gram Sadak Yojana (PMGSY) programmes with NABARD Assistance under RIDF, Special Central Assistance (SCA) under RLTAP for KBK districts and Constituency-wise Allotment (CWA). This year there is a major shift in policy of the State from Tube well to piped water supply schemes with over-head tanks in rural areas. Rural Works also looks after the maintenance and upkeep of public buildings in rural areas.

The Rural Water Supply & Sanitation (RWSS) organization implements rural drinking water supply programme by utilizing the outlay under

- Accelerated Rural Water Supply Programme (ARWSP),
- Special Central Assistance (SCA) under RLTAP for KBK districts and
- Swajaldhara programme.

Orissa Water and Sanitation Mission (OSWSM) implements rural sanitation programme under the centrally sponsored Total Sanitation Campaign (TSC). Besides implementing the schemes and programmes in currency, both these organizations provide emergency support service during natural calamities. In order to improve the quality of life in rural areas and address the multi-dimensional problems of the people living in those areas, several programmes have been conceived and implemented.

The success of a rural development programme largely depends upon organizational arrangements, a clear priority for investment in different sectors and sub-sectors and adoption of an appropriate strategy for optimum utilization of resources and opportunities.

#### **Rural Works Organization**

The development and maintenance of an extensive road network is the pre-requisite for all round development of the State. Since sizable population lives in villages, the road connectivity plays a vital role in socio economic development of the people. The development of agriculture, small-scale cottage industries, extension of public distribution network, improved access to health care and education are to a large extent dependant upon stable all weather road communication. Above all, good roads improve accessibility of the rural population to markets and facilitate better delivery of services. Therefore, the Govt. strategy in this sector is to provide all-weather road to rural habitations. According to estimates of the Planning Commission, only 40% of the approximately 50000 villages in Orissa have all weather connectivity as compared to the national average of 60%.

The Pradhan Mantri Gram Sadak Yojana (PMGSY) was conceived as a centrally sponsored programme to overcome this vital deficiency. This programme has commenced from 2000-01 and is continuing. Further, the PMGSY covers only small cross drainage works up to a maximum of 25mt span. So other element such as major bridges shall have to be taken up with funding from other sources such as NABARD, etc. Under PMGSY, Govt. of India releases 100% assistance in the form of grant directly to "Orissa State Rural Road Agency (OSRRA)" and it is not routed through State budget.

**Staff Position of Engineering Personnel under Rural Works Organization (Vacant)** 

Sl.No.	Posts	Sanctioned	2006-07	2007-08
1	Chief Engineer	3	0	0
2	Superintending Engineer	10	1	1
3	Executive Engineers	57	1	6
4	Assistant Executive Engineers	22	9	14
5	Assistant Engineers	215	8	45
6	Junior Engineers	658	10	18
	Total	965	29	84

#### **Rural Water Supply & Sanitation**

#### **Drinking Water Supply**

The availability of safe drinking water plays a pivotal role in the health and well being of the people. The rural water supply & sanitation organization, which is functioning under the Rural Development Department, primarily aims at providing safe drinking water to the rural people of the State. As this organization has fully covered 1,41,099 earlier identified

habitations of the State, the thrust is now to augment & maintain the water supply system in the State, promote sustainability of sources and to maintain the quality of service. The Department of Drinking Water, Govt. of India is also providing funds under Accelerated Rural Water Supply Programme under Centrally sponsored Plan.

#### **Rural Sanitation**

In order to address the Rural Sanitary needs through community empowerment, the centrally sponsored "Total Sanitation Campaign" (TSC) is being implemented in all the 30 districts of the State. The entire operation under this campaign is being looked after by "Orissa State Water & Sanitation Mission" of R. D. Department and the District Water and Sanitation Mission. Government of India directly releases funds to the missions and the State Govt. releases funds to the missions after making appropriate provision in its budget.

### Staff Position of Engineering Personnel under Rural Water Supply & Sanitation Organization (Vacant)

Sl.No.	Post	Sanctioned	2006-07	2007-08
1	Chief Engineer	2	0	0
2	Superintending Engineer	6	3	3
3	Executive Engineers	29	0	0
4	Assistant Executive Engineers	11	9	11
5	Assistant Engineers	129	24	17
6	Junior Engineers	443	73	73
	Total	620	109	104

#### Budget 2007-08 Rural Works

(Rs.in lakhs)

Sector	Budget 2007-08	Expenditure	Percentage
State Plan	11269.01	9884.14	87.71
Non-Plan	43800.56	40447.17	92.35
Total	55069.57	50331.31	91.39

#### **Rural Water Supply and Sanitation**

Sector	Budget 2007-08	Expenditure	% Expenditure
Non Plan	3524.49	3391.81	96.24
(including			
Surcharge-			
Rs.1218.68)			
State Plan	14353.00	13970.43	97.33
State Plan	-	-	
(Other Deptt.)			
CSP	31194.28	31148.26	99.85
Total	49071.77	48510.50	98.86
Sanitation	1800.00	1800.00	100
Grand Tot	50871.77	50310.50	98.90

#### **CHAPTER-3**

#### **BHARAT NIRMAN**

Bharat Nirman is a time-bound plan for Rural Infrastructure implemented by the Government of India in partnership with State Governments and Panchayati Raj Institutions.

#### **Tasks**

- Every habitation over 1000 population and above (500 in hilly and tribal areas) should be provided an all-weather road.
- Every habitation should have a safe source of drinking water. In addition all
  habitations which have slipped back from full coverage to partial coverage due to
  failure of source and habitations which have water quality problems should be
  addressed.

#### **Rural Connectivity**

		2005-06	2006-07	2007- 08	2008- 09	Total
Total no of v	Total no of villages to be connected					
1000+ Popula	ation	276	535	1149	1009	2969
500+ Populat	tion	37	166	512	1271	1986
(in scheduled	area)					
Total Target	Total Target Habitations.		701	1661	2280	4955
New Connec	New Connectivity in Km.		2751	5594	5181	14968
Up gradation of	Up gradation	160	699	2985	3815	7659
through routes in Km.	Renewal	-	1400	1700	2006	5106
Total Length		1602	4850	10279	11002	27733

By the end of FY 2007 -08, 1454 DPRs for 309 habitations with population of 1000 and 1145 habitations with population 500+ needs to be sanctioned to cover the remaining Bharat Nirman target.

#### **Bharat Nirman – PMGSY (Achievement)**

Component	2005-06	2006-07	2007-08
Habitations connected	262	322	621
New connectivity length in Km.	1391.62	1601.92	1398.04
Upgradation length in Km	103.48	467.96	437.99
Renewal in Km		502.47	962.18
Total length in Km	1602.00	2752.35	2798.22
Funds utilization (Rs. In Crores)	377.37	582.81	675.97

#### **Drinking Water Supply**

The primary responsibility of providing drinking water facilities in the country rests with State Governments. Government of India supplements the efforts of State Governments by providing financial assistance under the Centrally Sponsored Scheme of Accelerated Rural Water Supply Programme (ARWSP). ARWSP has been under implementation since 1972-73. In 1986, the National Drinking Water Mission, renamed as Rajiv Gandhi National Drinking Water Mission in 1991, was launched and further in 1999, the Department of Drinking Water Supply was created, to provide a renewed focus with mission approach to implement programmes for rural drinking water supply.

The strategy proposed for coverage in respect of rural drinking water supply under Bharat Nirman is for

- Coverage of rural schools with drinking water supply.
- Consolidation of coverage by providing drinking water facilities in slipped back habitations.
- Tackling of water quality problem in affected habitations.

#### Target for Orissa under rural drinking water supply

Not Covered Habitation	18798
Partially Covered Habitations	13085
School Water Supply	46691
<b>Quality Affected Habitations</b>	28016

#### Physical target and achievement for the year 2007-08

Scheme	Item	200	6 – '07	2007 – '08		
		Target Achievement		Target	Achievement	
1	2	3	4	5	6	
Coverage of						
habitations						
NC	Sinking of	9188	6484	4169	4264	
PC	tube wells	4706	1627	4031	2288	
Coverage of Schools		4937	3536	1000	629	
Coverage of quality	Piped	1726	314	5577	1827 + 1250	
affected habitations	Water				through sport	
	Supply				sources	

#### **CHAPTER-4**

#### **RURAL WORKS**

#### **RURAL ROADS**

Rural connectivity is one of the key factors for the socio-economic development of the State.

#### Status of Rural Connectivity in Orissa (Based on 2001 population census)

As on 31.03.2007	1000 +	> 500	> 250	< 250	Total
Total number of Habitations	9173	12474	12932	15520	50099
(as on 01.04.2000)					
Total number of connected Habitations (as on 01.04.2000)	5470	5759	5011	4838	21078
Total number of Unconnected Habitations (as on 01.04.2000)	3703	6715	7921	10682	29021
Coverage of Habitations (through PMGSY, Phases -I to VII & ADB Batch-II)	1693	888	491	305	3377
Habitation covered through other schemes	78	19	0	0	97
Unconnected habitations	1932	5808	7403	10377	25547

One of the major activities of the Rural Development Department is construction and improvement of rural roads. The Department has been entrusted with the responsibility of maintaining 27120.00 kms of rural roads. Besides, there are 769 major bridges under this Department.

District-wise information of these roads along with their surface status is presented in Annexure - 1.

#### Major Schemes/programmes under implementation in rural connectivity are

- Pradhan Mantri Gram Sadak Yojana (PMGSY)
- Rural Infrastructure Development Fund (RIDF)
- Special Connectivity Programme for KBK Districts
- Constituency-wise Allotment
- Additional Central Assistance (ACA)
- Twelfth Finance Commission Award Work (Roads & Buildings)
- Natural Calamity Relief Fund
- Special Repair (Roads & Buildings)

#### PRADHAN MANTRI GRAM SADAK YOJANA (PMGSY)

#### • Project Identification and Selection

A core network of roads has been prepared for each district in consultation with Panchayati Raj Institutions at the block level and approved by the Zilla Parishad at the district level. The projects that are taken up under PMGSY are identified from the core network in accordance with the PMGSY guidelines prescribed by the Ministry of Rural Development (MORD), Government of India (GOI), and, as recommended by the Zilla Parishad of each district each year. The projects so recommended by the Zilla Parishads are approved by the State Level Standing Committee's (SLSC) and submitted to Government of India for approval by the Empowered Committee.

#### • Preparation of Detailed Project Report

Detail Project Reports (DPR) are prepared by Project Implementation Units (PIU) headed by the Executive Engineers of Rural Works Divisions at district level. The DPR's are scrutinized by the State Technical Agencies (STA) namely College of Engineering and Technology, Bhubaneswar, University College of Engineering, Burla, National Institute of Technology, Rourkela and Indira Gandhi Institute & Technology, Saranga. The Empowered Committee at the State level then submits these to the MORD for approval.

#### • Quality Control

Strict quality control measures are taken to ensure that the roads are constructed as per rural roads specification. To ensure this, three-tier quality control machinery is put in place.

#### **Quality Control Tier**

1 <sup>st</sup> Tier
Executive Engineer & Field Staff
Responsible to ensure the prescribed quality and specifications
2 <sup>nd</sup> Tier
State Quality Monitors
(31 retired Chief Engineers/ Superintending Engineers)
Inspect the works and check the quality of work. They submit their reports
independently to the Chief Engineer as well as to the Govt
3 <sup>rd</sup> Tier
National Quality Monitors
Inspect the quality of works over and above the State Quality Monitors.
Final payments are made to the contractors only after the objections pointed out by
the monitors, if any, are complied with and labeled "satisfactory".

The scheme envisages provision for defect liability in respect of such roads for a period of 5 years after construction by the agencies at their own cost.

#### • Online Management Monitoring and Accounting System (OMMAS)

Online Management, Monitoring and Accounting System (OMMAS) has been developed by C-DAC, Pune and managed by the NRRDA, New Delhi for program monitoring of PMGSY. All Divisions furnish online data in respect of transactions carried out by them in the relevant module of OMMAS.

#### • Physical and Financial Progress under PMGSY/ ADB Assisted PMGSY

Year	Funds	Roads	Habitations	Length	Expenditure
	received	completed	connected	in Km	(Rs. in crores)
	(Rs in crores)				
2000 - 01	179.70	0	0	0	0
2001 - 02	175.00	0	0	27.84	36.34
2002 - 03	170.09	464	660	1090.40	238.58
2003 - 04	175.00	403	587	993.87	133.80
2004 - 05	175.00	364	589	979.85	267.41
2005 - 06	305.29	341	604	1494.40	377.37
2006 - 07	624.57	451	697	2069.90	582.81
2007 - 08	546.83	432	621	1836.00	677.41
Total	2351.48	2455	3758	8492.26	2313.72

#### • Missing Links on PMGSY roads

Ministry of Rural Development Department in consultation with NABARD decided that the un-bridged crossings of more than 25-meter length could be taken up with assistance under RIDF. The cost up to 25 meter will be borne by MoRD and additional cost will be borne by State. During the year, 33 projects have been cleared for NABARD funding under RIDF XIII amounting to Rs. 55.92 Crores.

#### • Important Circulars on PMGSY works

- § Installation of Citizen Information Board (Government of India letter No. P-17025/4/2005/P-III, dt.21.12.2005). To maintain transparency in the PMGSY work, it has been decided to install the Citizen Information Board in all the PMGSY/ADB roads, wherein the details of the cost involved, quantity of materials used and details of the road crust design are provided.
- § Association of public representatives in PMGSY work, MoRD, GoI vide letter no. 17025/24/2007/RC, dt.27.06.2007 have instructed all the States to introduce a system of inviting public representatives for joint inspection of PMGSY projects and accordingly the same has been followed in the State.

#### Rural Infrastructure Development Fund (RIDF)

The Government of India in the Budget of 1995-1996 announced the scheme for setting up of Rural Infrastructure Development Fund (RIDF) to be made operational by NABARD for financing of the ongoing as well as the new infrastructure projects.

#### **Achievement under RIDF (Roads and Bridges)**

•	Budget Provision	8859.92 lakh
•	Amount Utilised	7554.64 lakh
•	Roads (Nos / Kms)	28 / 238.693

• Bridges 18

The list of completed and ongoing bridge and road projects under RIDF Scheme is presented at Annexure 3 & 4.

#### **Constituency-Wise Allotment (CWA)**

The constituency-wise allocation was conceptualized to place Rs.10.00 lakh to each constituency, so that critical road projects can be taken up in rural areas in consultation with the local Representatives (MLA's) to address the urgent needs of the locality. During 2007-'08 Rs. 1450 lakhs was provided to 145 Assembly Constituencies.

•	Budget Provision (in Lakhs)	1450
•	Amount Utilised	1450
•	No of Roads completed	749
•	No of CD projects completed	136

#### **Additional Central Assistance (ACA)**

"Construction of R.D. Road to Kumari (Dauli) Hill Top in the District of Jajpur" was taken up under the A.C.A. Kumari (Dauli) Hill Top is full of Buddhist monuments. The Estimated Cost of the work is Rs. 95,89,784/- would cover the cost of 1.100 kms of concrete road and 1.400 kms of bituminous road and 7 CD works. During the year 90.09 lakhs was allotted and utilized.

#### **Twelfth Finance Commission (TFC) Grant**

The Central Government supplements the State requisite fund to meet the gap in budgetary provision of the State under the heads Buildings and Roads through the 12<sup>th</sup> Finance Commission Grant.

 There is a provision of Rs.540.00 crores for maintenance of Rural Roads and Rs.167.14 crores for maintenance of Non-Residential Buildings spread over a period of four years from 2006-07 to 2009-10.

**Achievement during 2007-08** 

Component	Roads	Buildings
Budget Provision (in Lakhs)	13,500.00	4,178.00
Amount Utilized	13,500.00	4,178.00
No. of projects taken up	291	2608
No. of projects completed	270	2294

#### **National Calamity Contingency Fund (NCCF)**

Floods had caused damage to 2022 roads of a length of 5,813 kms in 12 districts. There were breaches to the extent of 64120-meter length and 2539 cross drainage works had either been damaged or washed away. The Rural Works wing received Rs.47.36 crores for restoration works.

Component	Roads
Allocation (in lakhs)	Rs. 4736.00
Amount utilized (in lakhs)	Rs. 3997.00
No. of projects taken up	1601
No. of projects completed	1580

#### **Special Repair (Roads)**

There are approximately 27120 kms of rural roads under Rural Development Department. State government provides budgetary support each year for maintenance and upkeep of these roads and CD works. During 2007-08 there was an allocation of Rs.103.70 crores (Rs.10370 lakhs) for special repair of roads. Besides, Rs.15.00 crores (1500 lakhs) was allocated for strengthening and widening of 291 important rural roads.

#### **Rural Buildings**

Rural Development Department is entrusted with construction and maintenance of all Government buildings located in rural areas. The RW Organization maintains 11,83,198 sqm of 12077 residential buildings and 32,99,832 sqm of 14,443 non-residential buildings.

#### **Building Works during 2007-08**

During the financial year 2007-08, an amount of Rs.50.00 lakhs was received from Health and Family Welfare Department for construction/ repair of 9 buildings. The Revenue department had further placed Rs.100.00 lakhs for construction/repair of 23 R.I. Offices-cum-residences. Works in respect of all the buildings of H & FW Department are in progress. Besides, Rs.2546 lakhs was provided in the Non-plan Budget for maintenance of non-residential buildings and Rs.1848.99 lakhs for residential buildings borne in the Books of R.D. Department.

#### SC / ST School and Hostel Building

Out of 25 schools and hostels of the SC / ST department for which funds have ben provided during 1990-91 to 1995-96, 24 were completed during the year 2007-'08 by providing an additional amount of Rs.80.00 lakhs out of non-plan (critical).

#### PLINTH AREA OF BUILDINGS UNDER R.D DEPARTMENT

Sl.	Name of the	Non-R	esidential	Residential		TOTAL	
No.	Department	No of Buildings	Plinth Area (In Sqm)	No of Buildings	Plinth Area (In Sqm)	No of Buildings	Plinth Area (In Sqm)
1	Education	5769	1997989.48	889	108971.43	6658	2106960.907
2	Health	3100	421012.039	4323	414380.804	7423	835392.843
3	Home	542	86343.52	1390	135923.05	1932	222266.57
4	Revenue	1498	170729.28	859	91414.49	2357	262143.77
5	R.D	334	46191.89	518	79100.1	852	125291.99
6	Others	3200	577565.609	4098	353407.826	7298	930973.435
	Total	14443	3299831.82	12077	1183197.7	26520	4483029.515

#### **CHAPTER-5**

#### RURAL DRINKING WATER SUPPLY

The role of water in alleviating poverty, reducing illness, enhancing economic growth and improving peoples' quality of life has risen to the forefront of the development agenda in recent years. The 10<sup>th</sup> Plan accords topmost priority to provision of stipulated quantity of drinking water to "Not Covered" (NC) habitations, followed by coverage of "Partially Covered" (PC) and the quality affected habitations. The State Government has a clear commitment to cover all uncovered rural habitations and schools. The State is taking all possible measures to achieve the Millennium Development Goals of the United Nations.

#### The Rural Water Supply sector implements two major schemes

- Accelerated Rural Water Supply Programme (ARWSP)
- Swajaldhara

#### **Accelerated Rural Water Supply Programme (ARWSP)**

The State Government provides a matching share of Central Assistance released for implementation of ARWSP.

#### **Funding**

The fund position of Rural Water Supply program for 2007-08 was as follows:

Rs. In Lakhs	GoI Share	GoO Share	Total
Opening Balance (01.04.2007)	5778.90	-	5778.90
Fund Received During 2007-08	29188.00	14353.06	43541.06
Total Fund Available	34966.90	14353.06	49319.96
Utilisation during 2007-'08 (Prov.)	31108.58	14236.26	45344.84
Closing Balance	3858.32	116.80	3975.12

#### **Achievement**

Rural water supply scheme envisages provision of piped water supply schemes, hand pump tube wells and sanitary wells from funds provided under different ongoing programmes/schemes and the Calamity Relief Fund (CRF). The tube well programme continued to focus on coverage of NC and problematic PC habitations.

Schemes	2007-08	
	Target	Achievement
Tube Well	8200	6888
Pipe Water Supply	1000	1010
Sanitary Wells	1000	360
Total	10200	8258

The district-wise physical target and achievement of spot sources (tube wells and sanitary wells) and pipe water supply projects commissioned during 2007-08 is presented at Annexure.

#### District-wise status of drinking water sources

As on March end there were 2,57,597 functional tube wells, 8669 sanitary wells, 191 spring-based sources and 2136 Commissioned water supply projects in the State. The district-wise distribution of drinking water sources is presented at Annexure 11.

The figures relating to functional drinking water sources, especially tube wells are dynamic. The average life span of a hand pump tube well is about 10 years. [Source: Handbook on Technology and Water Quality for Sustainability published by the Department of Drinking Water Supply, Ministry of Rural Development during March, 2004]. Annually, an estimated 4-5% of the tube wells are becoming defunct.

#### **Status of Coverage**

As per the last survey conducted in 1.4.2003 there were 1,41,368 habitations in rural Orissa. Of the identified habitations, 1,00,669 were Fully Covered (FC), 12,528 were Partially Covered (PC) and the remaining 28,171 were Not Covered (NC). The coverage of rural habitations and schools between 2005-06 and 2007-08 is as follows:

Year	Coverage of rural habitations and schools				
	NC	PC	Total	School	
2005-06	9763	1550	11313	9476	
2006-07	6741	1737	8478	3546	
2007-08	4264	2288	6552	629	
Total	20511	5465	25976	13641	

Sustained coverage of rural habitations with the stipulated norms of drinking water supply depends not only on the quantity of water available but also on the quality and

sustainability. The emphasis is, therefore, on participatory approach. Selection of affordable drinking water schemes as per local demand, technology backup with sound R&D inputs offering cost affective solutions to problems encountered on the ground and community participation in the planning, designing, implementation, operation and maintenance of the schemes are extremely critical for sustainable coverage.

#### Water Quality: A New Horizon

Government has made significant interventions to improve the availability of drinking water in rural areas. Until recently, activities relating to water quality were limited to testing of water source at the time of commissioning the PWS projects and provision of alternative water supply through Sub-Mission projects for areas where occurrence of fluoride, salinity and iron in ground water is beyond the permissible limit.

The absence of water quality surveillance is brought into focus during the spread of waterborne epidemics.

There is growing realization within the State and Union governments that for commensurate health benefits, people should have access to safe drinking water on a sustained basis.

#### The action points are:

- Monitoring and surveillance of water quality with appropriate institutional framework.
- Integration of community water supply projects with hygiene education and sanitation.
- Participation of the users in water quality monitoring and surveillance and developing necessary competencies for participation from within the community.
- Dissemination of technological solution to tackle water quality problems.

#### **Rural Water Quality Monitoring and Surveillance**

Government has conceptualized an ambitious programme to introduce a community-based mechanism for water quality monitoring and surveillance on a 'Catchments Area Approach'. The programme would be implemented at 3 levels consisting of a nodal unit at the State level, district laboratories at the intermediary level and +2 Science colleges at the grass root level.

PH Engineering laboratory, Palasuni, Bhubaneswar has been identified as the State referral laboratory. Steps are being taken to strengthen district laboratories and to set up new laboratory in districts where such facility is not available. The district laboratories will be electronically connected / networked with the State referral laboratory. The grass root level institutions will carry out preliminary water testing. More than 274 Science Colleges have been identified for this purpose. The programme envisages provision of Field Test Kits at the GP level. The test kits will be operated, maintained and replenished by community efforts.

#### • Water Quality Problem Mitigation: Sub-Mission Projects

ARWSP funds can be utilized for Sub-Mission projects to overcome water quality problems. Govt. of India has been sanctioning funds separately for taking up projects under the Sub-Mission Programme. There are 1573 projects under this scheme as of March end 2008. The number of commissioned and continuing Sub-Mission projects has been indicated district-wise in Annexure 12.

#### • Consultations on Fluoride Problem Mitigation

Presence of fluoride beyond permissible limits has been the cause of concern to people in certain areas of the State. Owing to lack of infrastructure in terms of water testing laboratories in rural areas, a clear picture on the extent and intensity of this problem is not readily available. However, available information suggests that the problem of fluoride content is sporadically distributed over 65 out of 314 blocks and is most pronounced in Boden and Bolgarh blocks.

#### • Rural Drinking Water Supply Programme, 2008 – 09

Keeping in view the quantum of fund likely to be made available for implementation of important activities during 2008-09, the district-wise distribution of tube wells is presented at Annexure 12.

#### **Revised Long Term Action Plan (RLTAP) for KBK Districts**

RLTAP for KBK districts includes plan of action for rural drinking water supply. Additional Central Assistance (ACA)/ Special Central Assistance (SCA) have been made available under RLTAP since 1999-2000 (except in 2000-01) to complement and supplement the interventions in rural water supply sector. Since the year 2006-'07 funds have been placed to the districts directly by P&C Department.

#### **Provision of Urban Amenities In Rural Areas (PURA)**

Government of India has supplied a list of 402 villages across 28 districts of Orissa for implementation of the scheme. As per verification report, of the 402 identified villages, 25 are uninhabited, 2 have been shifted due to mining operation by MCL and urban quality facility is available to 2 villages. Projects have been sanctioned Schemes have been worked out to upgrade the existing water supply up to 100-lpcd levels in 373 identified villages. The projects will be completed in three years at a cost of Rs.7585.04 lakhs. Proposal in this regard has been forwarded to the Department of Drinking Water Supply, Govt. of India, with financial projection of Rs.7585.04 lakh to be made available in a span of 3 years as per the following break up. However, no funds have been sanctioned under the scheme.

Year	Fund Requirement		
	(Rs. in Lakh)		
2005 – 06	3528.00		
2006 – 07	2459.07		
2007 – 08	1597.97		

#### **Training and Development**

The RWS&S organization has been organizing trainings and orientation programmes from time to time for upgrading efficiency of engineering personnel to enable them to accept challenges effectively at field level, to prepare project proposals and execute works as per desired quality and norms of MoRD, Govt. of India. Training programs were conducted on Computers for Junior Engineer (JE) and Laboratory Assistants.

Sl.	Subject	Trainer	Period	Total no. of
No.				Engineers
				trained
1	Computer	NIC	2007	572
2	Junior Engineer (JE)	Training center	20.9.07 &29.9.07 &	66
		at Palasuni	11.3.08 to 11.4.08	
3	Lab. Assistant	-do-	-do-	30
		Total		668

#### **SWAJALDHARA**

The reforms in rural drinking water supply that was launched in 2000 in three pilot districts of the State and 67 pilot districts of the Country were scaled up to all the districts on December 25, 2002. Presently Swajaldhara a community based drinking water supply management program is ongoing in all the districts of the State.

 Rural Water Supply & Sanitation (RWS&S) is implementing Swajaldhara in the state. The scheme has been discontinued in its current format with effect from current financial year. Status of Swajaldhara Schemes is as follows:

Sl.	Year	Funds	Funds	Schemes	Schemes	Expenditure
No.		Allocated	Released	Sanctioned	Completed	
			(GoI)			
1	2002-03	668.29	655.75	287	279	588.40
2	2003-04	733.29	698.98	316	294	631.82
3	2004-05	863.42	753.64	275	248	729.10
4	2005-06	1807.27	1355.45	467	289	1124.32
5	2005-06	602.60	451.94	130	53	171.81
	(Addl.)					
6	2006-07	0	0	0	0	0
	Total	4674.87	3915.76	1475	1163	3245.15

#### **CHAPTER-6**

#### TOTAL SANITATION CAMPAIGN

The Total Sanitation Campaign (TSC) is changing the sanitation scenario across the State. The programme is currently being implemented in all the 30 districts of the State. The Campaign views the sanitation problem holistically and looks at important tools and approaches that create demand for sanitation. The Government of India has approved the revised project proposals submitted to it on TSC.

#### **Project Funding**

The revised total approved outlay for the TSC projects implemented in 30 districts is Rs.105296.30 lakhs, which has been revised from the original outlay of Rs. 43973.42.Of this, GoI share is Rs.68921.73 lakhs and that of the Government of Orissa is Rs.22505.87 lakhs. The balance of Rs.13868.65 lakhs accounts for contribution from beneficiaries.

The Government of India has released a total amount of Rs.15395.34 lakhs to the TSC projects and Government of Orissa has provided Rs.3741.72 lakh towards matching contribution under TSC.

#### **Physical Achievement**

The year wise achievement of various total sanitation campaign components namely Individual Household Latrine (IHL), School & Anganwadi Toilets and Community Sanitary Complex for Women (CSW) is presented below:

Component	2001-02	2002-03	2003-04	2004-05	2005-06	2006-07	2007-08	Total
IHL BPL	13332	44876	220780	217645	269023	341787	415602	1523045
IHL APL	0	0	0	95479	29745	48015	59355	232594
TOTAL IHL(BPL+APL)	13332	44876	220780	313124	298768	389802	474957	1755639
Sanitary Complex	0	0	1	0	8	2	2	13
School Toilets	2	1582	3942	1781	2369	7458	15763	32897
Angnawadi Toilets	0	0	0	25	853	5207	4681	10564

The district-wise physical achievement on construction of Individual Household Latrines (IHL), School & Anganwadi Toilets constructed during the year 2007-08 is presented at Annexure 15 & 16.

The project wise utilization of funds has been presented at Annexure 17 & 18.

#### **Capacity Building**

- Orissa State Water & Sanitation Mission launched an intensive Mass Convergance Campaign for successful implementation of Total Sanitation in the State from 18<sup>th</sup>-30<sup>th</sup> June 2007 with Women & Child Development, Health & Family Welfare, School & Mass Education, Panchayati Raj departments. All these departments had joined the campaign named "SANJOG". The campaign aims to mobilize the front line grassroots level and 1<sup>st</sup> level of mobilisers/motivators of the respective departments to first construct toilets in their households under the TSC programme so that they can ideally motivate others in the village to have toilets in their households.
- State level consultation workshop on the Role of NGOs, Production Centres and Engineers in implementation of TSC was organized separately by OSWSM. The objective of the workshop was to bring together all the stakeholders on a single platform where they could share their experiences, the success they achieved and the difficulties they encountered.
- Ninety-two newly recruited Junior Engineers of RWS&S department were trained
  in three batches on water supply and sanitation in Indira Gandhi Training Institute
  at Palasuni. The objective was to familiarize these engineers with the TSC and
  water supply system so that they can discharge their duties in the field effectively.
- 35 Lab technicians from 30 Districts were oriented on the objective of water quality monitoring programme and the method being adopted by the state govt. to operationalise the same in Indira Gandhi Training Institute at Palasuni.
- Twenty-seven Sarapanchs, two block Chairmen and five district coordinators
  participated in the training on role of PRIs in TSC at Environmental Sanitation
  Institute, Ahemedabad organized by Govt. of India.
- Exposure visit of two composite Groups of state and district level officials, NGOs and PRIs to Maharastra and Gujurat was organized by SWSM in collaboration with UNICEF.
- Parimala Mitra Award was announced as a special package to encourage Sarapanchas to promote households toilets in between 2<sup>nd</sup> Oct. 2007 to 1<sup>st</sup> April 2008. The award caries a cash incentive of Rs. 1 lakh for achieving 1000 toilets or Rs.50000/- for achieving 500 toilets to the sarapanch in his /her GP.
- Operational guidelines for implementation of TSC has been prepared after a state level workshop inviting consultants from Gujurat, Uttar Pradesh, UNICEF Delhi,

EE RWS&S cum- member secretary DWSC, District Project coordinators of all 30 districts.

- 314 Junior Engineers have been appointed as block level coordinators on contractual basis in all blocks for implementation of TSC as well as to ensure better operation and management of water supply.
- IEC materials were produced by OSWSM targeting PRIs, Production Centres, motivators and Implementers.

### **Production of IEC materials:**

Sl.No.	Materials Type	Target Group	Purpose
1.	Operational Guideline	Implementers	Clarity in
	(Eng)		implementation.
2	Technical Option	Engineers and	Low cost technical
	(Eng)	Supply chain	options promotion
		managers	
3	FAQs in Oriya	Village motivators	To convince people and
	(Booklet)		motivate them for toilet
			installation and its use
4	Nirmala Gram	Sarapanchas	To know about Nirmal
	Puraskar 2007		Gram Puraskar
	(Booklet in Oriya)		

#### **CHAPTER-7**

# TRANSPARENCY, ACCOUNATBILTY & PRI INTERFACE

- One joint meeting of Monitoring and Vigilance Committee with PR and RD was conducted under the Chairmanship of Hon'ble Minister Rural Development.
- In all the PMGSY work the Citizen Information Boards are installed which display
  the people's / project estimate along with the cost of tender, the stipulated
  commencement and completion dates.
- All drinking water supply schemes have been transferred to Gram Panchayats on 21.10.2006. Also 2387 nos. of staff and 7203 Self Employed Mechanics (SEM) have been transferred to Panchayati Raj Department.
- One Chief Vigilance Officer has been designated in the department.
- For ensuring quality and proper utilization of funds under PMGSY and RIDF, 31 independent State Quality Monitors have been appointed. They are all retired engineers of repute and not below the rank of Superintending Engineer. (repetition)
- Hon'ble members of Standing Committee of Orissa Legislative Assembly and PRIs along with the officials are jointly inspecting PMGSY road works.

#### **CHAPTER-8**

#### PLAN OUTLAY-2008-09

During current year i.e. 2008-09, the total Plan outlay is Rs.627.83 crores (both under State Plan and CSP) earmarked for implementation of various schemes/programs under Rural Works, Rural Water Supply & Sanitation organization and Total Sanitation Campaign. Out of this Rs.627.83 crores, Rs.574.52 crores have been provided under district sectors, which comes to 91.50% of the total plan outlay. The details of sector-wise and districtwise provision under State Plan are given at annexure-20, where as the abstract is summarized below:

(Rs. in crore)

Sl. No.	Sector	State Plan	District Sector
1.	Rural Works	96.50	75.00
2.	RWS&S	163.00	136.66
3.	Total Sanitation Campaign	20.00	20.00
	Total	279.50	231.66
4.	CSP	348.33	342.86
	Grand Total	627.83	574.52

#### **CHAPTER-9**

#### PRESS CLIPPINGS



17.03.2008 STATE

# Piped water relieves them of nightmare

Bargarh, March 16: Sufficient drinking Bargarh, March 16: Sufficient drinking water was a dream for the people of Bidaigarh in Ambhabaona Block of the district. Collection of drinking water was considered to be the most tedious job and the entire family would get engaged in the process of collecting a garia (brass por full) of water.

But things have changed for better for the vallagers, including 57-yeur-old Sabirti Pradham who waited with patience with her family sometime throughout the day and night at water source.

and night at water source.

Sabitir recalls her ordeal of sitting by Kenkeradi noulah (stream) and waiting for her turn to collect water from small Bali Chuan (small holes) dug up on the riverbeds. "It took us more than an hour to collect a bucket-full of water with the help of ginn is small bowly and the situation hadn't changed since I came to his village as a young girl." Sabitri said. Sabitri does not even remember when she had a good and long hath.

Things looked up in the past one and a half monthe. "Thanks to the

Government for bringing water to our doorsteps, "said Niyali Padhan (35) as she collected water from one of the eight standposts installed for water

eight standposts installed to supply.

Talking about the hardship they faced to fetch water for cattle, village elder Muns! Sa said he had seen his father and brother leave at night with bullock-carts loaded with empty containers to Kenkeradi nullah. He said thait earlier water was being pumped into Kenkeradi nullah (Kenkeradi nullah nullah (Ken

Entire family would get engaged in collection of drinking water

water across neighbouring Chhattisgarh and later channelised to the water body in

later channelised to the water body in the village.

Attributing the success to the government scheme under Rural Water Supply and Sainitation System (RWSS), executive engineer, Rural Water Supply, Bargarh, Shankar Prasad Mishra informed that the project has been fraplemented at a cost of Rs 28.69 lakh. It has been designed to last 20 years. He said three water posts have also been provided in the school and proposal is on the anvil to construct a 10,000-litre overhead tank.

The New Indian Express 17th March 2008

# pioneer

31/3/08

Sanitation campaign percolades to GPs in Gajapati

PIONEER 31 March 2008 T.

#### PIONE CRITICIST 5,000 villages to get PMGSY roads in 4 yrs

PMS | Bhubaneswar

**PIONEER** 17 March 2008

### **Surface Status of RD Roads**

Sl.	Name of	No. of			L	ength in Km			
No.	Division	Roads	BT	MT	MSB	Earthen	CC Road	M. Link	Total
1	2	3	4	5	6	7	8	9	10
1	Anandapur	58	292.890	130.330	35.480	43.960	0.000	0.000	502.660
2	Angul	69	301.260	209.874	5.272	151.788	13.222	0.000	681.416
3	Balasore	99	327.422	217.524	52.867	139.902	25.668	2.235	765.618
4	Bargarh	117	524.249	437.997	35.662	73.810	25.467	0.000	1097.185
5	Baripada	165	716.293	521.009	6.719	18.244	0.000	0.000	1262.265
6	Bhadrak	103	319.604	317.360	28.729	217.383	4.547	0.000	887.623
7	Bhawanipatna	60	261.300	259.085	3.690	42.564	3.391	7.570	577.600
8	Bhubaneswar	183	624.228	184.826	11.757	90.104	20.090	0.000	931.005
9	Bolangir	87	498.622	218.290	6.731	130.732	66.005	0.000	920.380
10	Cuttack	203	800.372	341.742	3.160	105.119	16.889	1.745	1269.027
11	Deogarh	50	284.630	229.797	30.393	60.005	15.275	0.000	620.100
12	Dharmagarh	52	130.419	249.836	15.585	19.120	2.120	1.756	418.836
13	Dhenkanal	88	372.474	286.154	2.315	40.517	13.242	0.000	714.702
14	Gajapati	68	329.250	67.684	11.515	41.279	5.178	9.150	464.056
15	Ganjam-I	222	683.822	348.538	41.558	169.443	1.225	12.386	1256.972
16	Ganjam-II	212	586.285	351.047	0.000	79.583	30.402	14.290	1061.607
17	Jagatsinghpur	142	374.218	307.276	16.730	94.494	14.952	0.000	807.670
18	Jajpur	148	426.332	347.241	13.620	183.609	49.123	0.000	1019.925
19	Jaleswar	48	96.901	60.605	18.582	148.481	26.415	2.970	353.954
20	Jharsuguda	48	325.062	81.528	17.940	55.595	1.515	0.000	481.640
21	Karanjia	99	253.478	452.973	7.610	206.971	1.188	0.000	922.220
22	Kendrapara	62	192.929	81.473	16.846	18.100	17.840	0.650	327.838
23	Kendrapara - II	74	122.813	174.477	6.107	66.613	39.119	1.000	410.129
24	Keonjhar	67	423.017	159.001	30.285	107.082	10.957	0.000	730.342
25	Koraput	42	228.217	111.418	2.196	78.169	0.000	0.000	420.000
26	Malkanagiri	172	198.370	288.393	29.605	190.930	0.200	0.000	707.498
27	Nabarangapur	95	358.725	333.637	5.800	57.123	2.005	0.000	757.290
28	Nayagarh	74	324.350	162.168	2.700	37.132	9.134	27.000	562.484
29	Nimapada	56	119.939	93.579	26.188	68.532	27.942	24.534	360.714
30	Nuapada	31	157.723	91.902	0.150	6.475	1.350	5.800	263.400
31	Phulbani	91	556.582	377.924	4.495	286.463	1.065	0.000	1226.529
32	Puri	105	227.617	135.435	12.171	50.596	14.872	0.000	440.691
33	Rayagada	84	406.030	257.740	11.000	263.120	0.000	0.000	937.890
34	Sambalpur	55	269.866	213.837	8.610	98.006	4.401	0.000	594.720
35	Sonepur	43	228.135	115.858	0.000	26.862	3.555	0.000	374.410
36	Sunabeda	21	99.231	81.422	0.000	30.527	0.000	210.900	422.080
37	Sundargarh	154	729.534	31.946	81.776	158.965	1.806	0.000	1004.027
38	Titilagarh	18	128.357	39.439	7.374	25.030	0.000	0.000	200.200
	TOTAL:	3565	13297.543	8663.365	601.298	3845.549	390.160	321.986	27119.901

### District wise physical and financial progress of PMGSY roads under Phase I to Phase VII & ADB Batch I & II works

As on 31.03.2008

(Length in km. & Rs. in lakhs)

Sl. No.	Name of the Districts	Sanctioned Length	Length of road completed	Sanctioned cost	Expenditure
1	2	3	4	5	6
1	Angul	671.17	394.13	189.63	95.44
2	Balasore	1143.26	442.05	439.25	128.40
3	Bargarh	833.77	437.45	235.91	120.02
4	Bhadrak	795.11	223.19	306.81	75.99
5	Bolangir	772.81	603.11	191.18	131.56
6	Boudh	285.64	117.53	66.95	25.50
7	Cuttack	687.89	247.36	229.21	72.48
8	Deogarh	190.92	110.13	58.00	31.62
9	Dhenkanal	676.73	290.08	210.04	77.54
10	Gajapati	417.83	132.75	163.01	39.98
11	Ganjam	805.79	370.11	236.56	104.79
12	Jagatsinghpur	360.76	164.99	125.97	51.53
13	Jajpur	551.73	202.94	205.27	60.61
14	Jharsuguda	227.74	152.70	55.59	32.00
15	Kalahandi .	870.09	417.82	250.95	145.50
16	Kendrapara	585.03	193.10	236.23	68.22
17	Keonjhar	1214.87	385.87	370.58	104.06
18	Khurda	454.27	276.91	144.87	79.18
19	Koraput	933.35	334.58	310.99	104.62
20	Malkangiri	477.00	93.68	130.26	36.04
21	Mayurbhanj	1437.61	474.85	426.86	99.89
22	Nowarangapur	529.54	270.47	133.10	65.45
23	Nayagarh	227.65	140.18	66.38	37.39
24	Nuapada	414.29	244.62	120.41	64.74
25	Phulbani	536.62	200.64	156.58	41.29
26	Puri	896.91	358.61	381.54	126.72
27	Rayagada	588.73	285.57	153.87	71.62
28	Sambalpur	446.95	306.39	117.34	73.58
29	Sonepur	426.63	255.75	111.76	66.89
30	Sundargarh	702.70	364.72	185.84	81.06
	Total	19163.39	8492.27	6010.95	2313.72

# **Bridges and Road Projects Completed under NABARD**As on 31.03.2008

(Rs. in Crore)

Sl.No.	Districts Projects Completed		1	Toal Cost		
		I	Bridges		Roads	
		Nos	Project Cost	Nos	Project Cost	
1	2	3	4	5	6	7
1	Angul	9	10.93			10.93
2	Balasore	5	3.37	4	4.60	7.97
3	Bargarh	8	10.97	4	5.84	16.81
4	Bhadrak	4	2.61	2	2.31	4.92
5	Bolangir	8	17.49			17.49
6	Cuttack	16	44.78	7	12.79	57.57
7	Deogarh	5	5.48	1	1.63	7.11
8	Dhenkanal	7	7.57	6	13.45	21.02
9	Gajapati	6	6.34	1	2.85	9.19
10	Ganjam	14	15.48	4	5.21	20.69
11	Jagatsinghpur	5	2.95	7	13.10	16.05
12	Jajpur	3	5.99	7	7.11	13.10
13	Jharsuguda	2	2.01			2.01
14	Kalahandi	3	2.32	3	6.59	8.91
15	Kendrapada	11	56.8	7	12.14	68.94
16	Keonjhar	4	6.00	1	2.32	8.32
17	Khurda	4	2.57	6	8.08	10.65
18	Koraput	9	6.64			6.64
19	Malkangiri	1	0.54			0.54
20	Mayurbhanj	12	16.12	8	10.99	27.11
21	Nabarangapur	7	5.99			5.99
22	Nayagarh	10	7.33			7.33
23	Nuapara	3	4.85			4.85
24	Phulbani	6	4.68			4.68
25	Puri	11	20.44	7	11.15	31.59
26	Rayagada	15	15.47			15.47
27	Sambalpur	7	9.81			9.81
28	Sonepur	4	4.28			4.28
29	Sundargarh	8	5.93	2	5.08	11.01
	TOTAL	207	305.74	77	125.24	430.98

# On going Bridge and Road projects under RIDF scheme

#### As on 31.03.2008

(Rs. in lakhs)

			1	(Rs. in lakhs)
Sl. No.	Name of District	Name of the Project	Span <u>arrangement</u> Length of road	NABARD sanction
1	2	3	4	5
		Bridge Proects		
1	Angul	S.B. over Aunli nallah at 1st. Km. on Tangiri-Patakumunda road	20 x 10.77m.	236.40
2	Bhadrak	Bridge over Salandi on Bonth Mohantypada road.	10 x 8.77m. on raft foundation	56.88
3	Bhadrak	S.B.over Kaudia nallah on Chandabali Aradei road.	1x21.3m.+2x10.5m.well foundation	66.63
4	Bhadrak	Bridge over river Reba on Majuri- Govindapur near Tarago road	3x6.00m on raft foundation	45.82
5	Bhadrak	S.B. over river Sanakapali on Ganijanga- Ramakrushnapur road	3x8.77	64.61
6	Bhadrak	S.B. over river Sanakapali on Chhayalsingh-Binjha-Sendhatira road	3x6.00m on raft foundation	58.97
7	Cuttack	H.L. Bridge over Kandal near Kundimuhan at 8th Km. on Salei Baharana rd	14 x 30.63m.	836.58
8	Cuttack	S.B. over Champia nallah at 1st. Km. on Khuntuni-Madhapur-Kanyashram road	5x8.77 On raft foundation	75.41
9	Cuttack	Bridge over Siaria nallah at 10th km. on Nuatalia-Bangrisinga road	6x8.77 on raft foundation	105.03
10	Cuttack	Bridge over Siria nallah at Balichatra on Diniary-Tunupur road	3x25.35 on well foundation	231.80
11	Deogarh	S.B. over Matuali river at 4th km. on Balam Suguda road.	2 x 30.63 m. on well foundation	109.00
12	Deogarh	Bridge over river Tikira on Kundheigola- Nuapada road.	6 x 30m. + 2 x 14.50m.	363.85
13	Dhenkanal	H.L. bridge over Ramial on Mathakaragola - Arakhapal Jiral road.	7 x 30.3m. + 2 x 14.50m. on well foundation	280.14
14	Dhenkanal	H.L. bridge over Lingara nallah on Khajuriakata-Sanjapada road	4 x 30m.	0.00
15	Dhenkanal	Bridge over Chaturi, Kundi &Kunria nallah on Ratanpur-Godimagura road.	3x10.77/3x8.77/3x10.77	193.31
16	Dhenkanal	Bridge over Daunri nallah at 2nd Km. on Khankar-Thakurpal-Kaluria road	2 x 30.63m.	118.98
17	Gajapati	H.L. bridge over Harabhangi nallah on PWDroad-Karchabadi	3 x 24.75m. + 2 x 14.50m.	289.17
18	Ganjam	S.B over Baghua - Buguda - Budhakhola road.	3 x 30.30m. on well foundation	152.00
19	Ganjam	H.L. bridge over Rushikulya on Nuagaon Gupteswar Antarigaon Alipur Sikiri MDR- 64 rd.	10 x 30.30m. on well foundation	917.32
20	Ganjam	Bridge over Bodanadi at 3rd Km. on Kadapada Jhadabhumi rd.	10 x 8.77m.	106.90
21	Ganjam	H.L. bridge over river Badanadi on Nahada-Gadanga road	10x30.63mtr on well foundation	562.88
22	Jagatsindhpur	Extension of bridge over river Biluakhai on Kamalpur-Bansadhara road(Baisimouza)	extension of 4x30.63 mtr on well foundation	387.94
23	Jajpur	S.B. over Sagadia nallah on 11th KM of Achutpur Badabarisahi Road	8x10.77 on raft foundation	119.00

24	Jajpur	H.L. bridge over river Kharasrota on Bari- Binjharpur road	10x30.63mtr on well foundation	628.81
25	Kalahandi	H.L. bridge over river Tel at 17th km. on Brundabahal-Daspur-Nandol road	10 x 30m. + 2 x 10m.	873.68
26	Kandhamal	S.B.over Kudutuli nallah at 3rd km. on Nuagaon PWD road to Sainipada rd.	3 x 21.75m. on well foundation	48.50
27	Kandhamal	S.B. over Salki nallah at 1st. Km. on Baghiapada-Sagada road	12x10.77mtr on raft foundation	0.00
28	Kendrapara	Bridge over Gobari at 4th Km. Baro - Angulai road.	2 x 30.63m.	205.00
29	Keonjhar	S.B. over Ardei nallah at 3rd. km. on Palaspanga Parjanpur road.	10 x 10.77m.	115.03
30	Koraput	H.L bridge over Satiguda nallah on Jaypur - Boipariguda road.	3x24.75+2x11.00m on well foundation	161.05
31	Mayurbhanj	S.B. over Badajore nallah at 3rd. Km. on PaunsiaMazana road	6 x 10.77m.	108.22
32	Mayurbhanj	S.B. over Kantakhairi at 2nd. Km. on Pandabilla-Kasipal-Arjunbilla road.	10 x 8.77m.	236.51
33	Nuapada	H.L. bridge over river Sunder at 2nd. Km. on Krishna-Vella road	3 x 30.63m.	215.45
34	Puri	Bridge over Bhargabi at 11th Km (Garhmrugasira) on Malatipur Charishree Salipatna road.	7 x 30.63m. + 2 x 18.75m	473.60
35	Rayagada	H.L. bridge over Bansadhara-II at 5/8 km. on Muniguda-Kumudabali road	4 x 30.63m.	175.42
36	Sambalpur	H.L. bridge over Haradajore nallah at 4th km. on NH6-Gambhariakata road	11 x 10.77m. Open foundation	165.29
37	Sambalpur	H.L. bridge over Mahanadi on Charpalli- Tulandikud-Gunderpur road	14 x 30.63m. + 2 x 15.13m.	738.07
38	Sonepur	H.L. bridge over Ong at 1st. Km. on Lachipur-Tileimal road.	11 x 30m,	581.42
39	Sundargarh	S.B. over Basundhara nallah at 1st. km.on Darlipali-Langalkata-Raidihi rd	9 x 9m	127.40

### **Road Proects**

40	Balasore	Bidu-Jageswarpada via-Anji & Avana Road	33.000	557.27
41	Bargarh	Ambabhana to Ruchida Road.	4.618	96.07
42	Bhadrak	Bhadrak Geltua Kaupur Road.	10.000	170.72
43	Bhadrak	Bhadrak Chandbali PWD Road-Matiasahi	8.000	154.59
44	Bhadrak	Dhamara-Basasada Road.	8.000	185.33
45	Cuttack	Banki-Baideswar-Kalapathar Road.	15.000	162.80
46	Cuttack	Berhampura to Durgapur Via Mahaparbata Road.	3.700	83.15
47	Cuttack	Umer Kandal Road	6.500	90.88
48	Cuttack	Haladia to Dampada Road	13.800	144.72
49	Cuttack	Deuli Madhupur Madhubana Fakirapada Road	4.700	73.38
50	Cuttack	Mahanga-Bagsarpur Road	9.000	145.47
51	Dhenkanal	Aluajharan Bhalumunda Road.	17.445	154.22
52	Dhenkanal	Anantapur Balibo Mahulpal Road	11.600	141.27
53	Ganjam	Mukundapur to Taratarini Temple at Hill top RD Road.	6.350	75.33
54	Ganjam	Kalamba-Paika Jamuna via-Ghodapalan Road	12.600	69.33
55	Ganjam	Biranchipur-Jeerabadi Road	21.400	401.20

56	Ganjam	Chikili-Khandadeuli Road	6.800	103.42
57	Jagatsinghpur	Patenigaon Palasola Road.	8.500	127.94
58	Jajpur	Dharmasala Kabatbandha Road	22.150	292.28
59	Jajpur	Danagadi to Bankarakota Road	26.000	361.56
60	Jajpur	NH5-Jahala-Jamuna Road	14.000	275.70
61	Kalahandi	Biswanathpur Bijepur Road	21.400	206.96
62	Kalahandi	Khajurpada - Turkel Road	15.000	160.80
63	Kendrapara	Pegarpada Manpur Road	3.400	64.50
64	Kendrapara	Pehenta Pesta Road including minor bridge.	4.020	163.34
65	Kendrapara	Pattamundai Indupur Road.	15.300	264.38
66	Kendrapara	Tiara Chhak to Naukana Road	5.000	94.51
67	Mayurbhanj	Golamundhakata Kanchhinda Road	41.500	394.97
68	Mayurbhanj	Sirsa Murunia Bagbuda Road	18.000	150.23
69	Mayurbhanj	Musabani Dumuria Satpura Bangriposi Road	22.000	203.92
70	Mayurbhanj	Raruan Fagu Road	11.000	85.13
71	Mayurbhanj	Raruan Naksara Road	25.800	187.42
72	Nayagarh	Andharikote to Ghugudipada including Bridge	10.000	159.00
73	Nayagarh	Kankanmendhi Kujamendhi Road	13.800	190.16
74	Puri	Lendu Kaduaghat Road	9.100	146.86

# **Projects cleared by HPC in RIDF XIII**

(Rs. in Lakh)

	ı		(Rs. in Lakh)
Sl.No.	Name of Districts	Name of works	Project Cost
1	2	3	4
1	Angul	S.B.Over Chilanti nallah at 7th Km. on Rengali-Kuluma-Nailoo	120.70
2	Angul S.B.over Khairasahi nallah at 1st Km. on Thakurgarh-Kantapada road		368.26
3	Angul	Box cell bridge over Talpadar Nallah on Talapada Durgapur road	68.34
4	Baleswar	H.L.Bridge over Subarnarekha river on O.T. road to Chansla 12x30.63 mtr.)	1037.33
5	Baleswar	Bridge over Sungamuha nallah on Bakuaoak-Nayabali road	188.79
6	Bargarh	H.L.Bridge over river Jhauna on Kadobahal-Jhiliminda road	705.24
7	Bargarh	H.L.Bridge over river Ong at 2nd Km. on PWD road -Munikel road 5x22.35m.	210.49
8	Bargarh	H.L.Bridge over river Ranj at 5th Km. on Kainsir-Patkulunda road (3x30.63+ 2x14.50)	506.43
9	Bargrh	Bridge over Girsul Nallah on Kusunpuri-Khaliapali R.D.Road to Kanakbira	250.62
10	Bhadrak	H.L.Bridge over river Genguti at 10/200 Km. on Mangarajpur- Kampada-Iswarpur road	311.09
11	Bhadrak	Bridge over Reba Jhatisahi-Mangalpur road	326.13
12	Bhadrak	Bridge over river Salandi on Chandbali-Aradi road	962.42
13	Bolangir	H.L.Bridge over river Rahul at 1st Km. on Gudvela-Jamut road	466.52
14	Bolangir	S.B.over Mayabati at 1st. Km. on Sarmuhana-Sunamudi road 4x30m	303.06
15	Bolangir	H.L.Bridge over Lanth on Ampali-Belagaon road (11x30.63mtr)	873.44
16	Bolangir	Bridge over Ghesali nallah on Agalpur-Nuagaon Via- Mahakhanda road 4x24.75mtr)	259.09
17	Bolangir	S.B. over Kharijore nallah at 3rd Km. on SH2-Kuturamunda road	160.27
18	Bolangir	Bridge over Tendipali nallah at 12th Km. on Sonepur PWD road- Daspur road	162.42
19	Bolangir	Bridge over Sujia (Kusangei) at 2nd Km. nallah on Magnhira- Suja road	268.36
20	Boudh	S.B.Over Laxmi nallah at 21st K.M. on Boudh-Dhalpur road	465.75
21	Boudh	Bridge over Bhimdei Nallah at 3.85 Km. on PWD (SH-41) to Uma road	158.63
22	Cuttack	H.L.Bridge over river Birupa on Bheda-Anandabazar road 11x30.63m.	857.92
23	Cuttack	Bridge over Lunisara nallah on R.D.Road to Baraput	225.12
24	Cuttack	H.L.Bridge over river Kathajodi on Jhinkiria-Bintakar-Chanduli road	3105.00
25	Deogarh	S.B.Over Bounsajore nallah at 3rd. Km. on Taranga Tuhilamal road (2x30.63mtr)	180.91
26	Deogarh	NH6-Rengalbeda road Via Gohira	550.00
27	Deogarh	Bridge over Matuali nallah on NH 6 to Sunapasi road	101.25
28	Dhenkanal	S.B. over Benga nallah at 6th Km. on Bhapur-Abhimanpur road 6x8.77m	215.99
29	Dhenkanal	S.B.Over Bridge over river Lunibandha at 8th K.M. on Bidharpur-Joranda road.	174.32
30	Dhenkanal	S.B.over river Kandabila on Kadua-Bhagirathipur road	266.29
31	Dhenkanal	Bridge over Dollia Nallah PWD Road to Kantapal	160.16
32	Dhenkanal	Bridge over Gohira Nallah on R.d.Road to Jayapur	290.41

33	Gajapati	H.L.Bridge over river Mahendratanaya near Burujanga on Krushnapur-Burujanga road	402.83
34	Gajapati	H.L.Bridge over river Mahendratanaya at 3/800 Km. on Gosani-Gurandi-Lingipur-Upalada road	519.23
35	Gajapati`	Bridge over Ramagiri Nallah on Ramagiri to Anugha road	131.95
36	Ganjam	Sikharapur-Sahapur road	175.00
37	Ganjam	H.L.Bridge over Kharkhari nallah on Sama-Phasipada rod	292.30
38	Ganjam	Purusottampur-Kulasing-Bhimpur road	150.00
39	Ganjam	9th Distribution-Canal embankment road	175.00
40	Ganjam	Kaleswar-Pandia-Jaugarh road including CD works	180.00
41	Ganjam	Bridge over Koklaba Nallah on Lembhei-Raipalli road.	391.46
42	Jagatsinghpur	Bridge over river Hansua on Badilo-Champahat road	209.53
43	Jagatsinghpur	Kamarapada-Gadama road (9Km.)	232.06
44	Jajpur	Bridge over Tenta nallah on Sayedpur-Sasanpada road	93.63
45	Jajpur	N.H.200-Hatibari road	344.81
46	Jajpur	Kabatabandha-Rekhideipur road (7Km.)	162.50
47	Jajpur	Bridge over river Gobari on N.H.5 to Panasudha road	530.29
48	Jajpur	Bridge over river Benga on B.C.J.High School-Badakunal road	206.31
49	Jajpur	Bridge at Namtikiri over HLC Range-II & Jamuna on Ankula- Panikoili road	108.00
50	Jharsugada	Laikera-Sahaspur-Bamara road (19.50Km.)	517.24
51	Jharsuguda	Bridge over Baghdia Nallah (Suldia) on Beheraguda-Ubuda road	106.96
52	Kalahandi	Bridge over Rekhapur nallah on SH 6A to Rekhapur road	65.00
53	Kalahandi	Bridge over Perancho on Talapada-Badabandha road (9x8.77 mtr.)	423.42
54	Kalahandi	H.L.Bridge over river Hati at 2nd Km on Kalampur-Mandala road	567.52
55	Kalahandi	H.L.Bridge over river Udanti on Udenshrung-Kuhura road	891.00
56	Kandhamal	Bridge over Local nallah at 0/6 Km. (Kandhamal) Kelapada to Bandaguda road	80.00
57	Kandhamal	H.L.Bridge over river Khadaga on Baliguda-Katikia-Sindhigam road(4x30.63mtr)	292.16
58	Kandhamal	H.L.Bridge over river Salki at 2nd Km. on Kainjhar-Gutingia Via-Katadi road (3x30.63 mtr.)	381.91
59	Kandhamal	Raikia-Simanbadi rod (from 6/300 to 10/300 Km.)	100.00
60	Kandhamal	Masiripada-Kelapada-Sadingia-Balandapada road (19/0 to 25/0 Km)	150.00
61	Kandhamal	Gochhapada-Balandapada-Malikikud road	623.00
62	Kendrapara	Bridge over Brahmani drainage cut at 8th Km. on dobandha-Ghagara road (3x10.77 mtr.)	82.22
63	Kendrapara	Bridge over Guptagiri nallah on Gojabandha-Ramangar road	247.60
64	Kendrapara	Bridge over Ahar Nallah on Chandiagadi to Manikpatana road	474.14
65	Kendrapara	Bridge over Gobari near Benipur on Laxminarayanpur-Benipur road	1755.00
66	Keonjhar	H.L.Bridge over river Kusei at 16th Km. on Harichandanpur- Daitary road.	191.09
67	Keonjhar	S.B. over Ghagara nallah on Anandapur-Golamunda-Panasadiha road	171.45
68	Keonjhar	Bridge over Kainjhari nallah on Kholap to Kathabari road.	202.50
69	Khurdha	Bridge over Dhanua at 5th Km. on Narada-Dalaksati-Rajas road (3x30.63mtr.)	296.19
70	Khurdha	Hantuada-Dhuanlo road (6.5 Km.)	151.50
71	Khurdha	Bridge over Hada Nallah Bankoi to Asharala road	150.735
72	Khurdha	S.B.Over Laxmi nallah on N.H.5 to Chattabar road at 3rd Km.	163.35
73	Koraput	H.L.Bridge over river Kolab at 28th Km. on Ramgiri-Raniguda road	443.09
74	Koraput	Bridge over Beda nallah at 6th Km. on Subei-Kunduli road	127.00

75	Koraput	H.L.Bridge and approach road over river Deogarh nallah & Muran nallah at 8th Km & 10th Km. on Dasamantapur-Lulla road	777.00
76	Koraput	H.L.Bridge over river Telingiri at 4th Km. on Mundaguda- Semiaguda-Nakulguda road	552.89
77	Malkangiri	Bridge over Chekabuka nallah at 45 th Km.on Govindapalli Salim Mahupadar road	321.78
78	Malkangiri	S.B.Over Lamtaguda nallah at 3rd Km. on Kumarput Mathili road (3x8.77m)	148.94
79	Malkangiri	Bridge over Local nallah at 1st Km. on Bhejangiwada-Malkangiri Poteru Village-38 road	233.55
80	Mayurbhanja	Bridge over Sono on Jaipur-Baradhi-Debagaon road (7x30.63mtr.)	582.15
81	Mayurbhanja	S.B.Over river Tentua at 3rd Km. on Aunlabeni-Baunsanali road (6.8.77m)	252.28
82	Mayurbhanja	S.B.Over river Kanhu at 12th Km. on Jamada-Hensada road	336.21
83	Mayurbhanja	Bridge over Nuani Nallah on Brundagodi-Sriramchandrapur road.	173.67
84	Nabarangapur	Bridge over Kursi Nallah on PWD Road to Tohra via- Limaguda,Kursi	132.80
85	Nabarangpur	S.B. over Chitrangi nallah at 15th Km. on Jharigam Dhamanaguda road (7x8.77 mtr.)	112.41
86	Nabarangpur	S.B.Over Amrali nallah at 7th Km. on Jharigam-Dhamanaguda road (5x8.77 mtr.)	95.35
87	Nabarangpur	H.L.Bridge over Indrabati at 8th K.M. on Rajoda-Benia Nadighat road	1419.26
88	Nayagarh	New bridge over Brutanga on Andarikote-Ghugudupada road	444.11
89	Nayagarh	Bridge over Nuagaon Nallah SH-1 at Pankua to Kalaskhaman Nuagaon road	243.73
90	Nayagarh	H.L.Bridge over river Dahuka at 5th Km. Tulasipur-Khandugaon road	279.45
91	Nuapada	Nuapada-Kuliabandha road	450.00
92	Nuapada	H.L.Bridge over Sundar on Khariar Dumerjore road (5x30.63 mtr.)	423.56
93	Nuapada	H.L.Bridge over Kharkhara nallah at 5th Km. on Khariar-Saliha road	325.00
94	Puri	Bridge over Dhanua Nallah near Boitabhanga on Subarnapur-Gabakunda road (3x24.75mtr)	391.38
95	Puri	Bridge over river Dhanua nallah on Sanapalli to Podapada road.	535.00
96	Puri	Bridge over Kadua at 8th K.M. on Rahulpatna-Dhanitri road	404.80
97	Puri	Bridge over river Daya on Baraora to Gopinathpur Via-Sanaora road	556.48
98	Rayagada	Bridge over Tumadi nallah on Kutraguda Jagdalpur Ambadola road	127.50
99	Rayagada	Bridge over Bansadhara at 1st. Km. on Dangasorada-Piskapanga road (3x30.63 mtr+2x14.50)	324.48
100	Rayagada	Bridge over Nagavali nallah at 2nd Km. on Jimidipeta-Pipalguda rod	922.17
101	Sambalpur	Tulub bridge over river Bhanjapur-Jamankia road (1x30.63+2x20mtr)	240.40
102	Sambalpur	H.L.Bridge over Kulerijore nallah at 2nd Km. on Bhaliapalli- Dalbi road	195.92
103	Sambalpur	Saida-Purunapani road	280.00
104	Sambalpur	Bridge over Champali nallah at 10th Km. on PWD road to rail road	228.987
105	Sambalpur	Bridge over Khalbal Nallah on Balgaon to Jamjuri road	290.89
106	Sambalpur	S.B.Over Tangajore nallah at 5th Km.on Garposh-Muapali road	209.25
107	Sonepur	H.L.Bridge over Uttali nallah at 1st. Km. on Lachhipur-Kutasinga	449.64

108	Sonepur	H.L.Bridge over Mahanadi at 6th Km. on Sambalpur-Sonepur road to Chadheipanka-Binica road	4860.00
109	Sonepur	Bridge over Amarpali Nallah on Bimaharajpur to Amarpali road.	166.77
110	Sonepur	S.B. over Murmuri Nallah at Village Asuragarh (6x8.77 mtr.)	171.66
111	Sundargarh	Bridge over Chandipose Nallah on Dumerjore-Kuarmunda Via- Jagdishpur R.D.Road (9x10.77 mtr.)	200.62
112	Sundargarh	Bridge over Safei nallah at 2nd Km. on Talasara-Bijadihi road	597.52
113	Sundargarh	Bridge over river Safei on Pamra Ekma road	195.23
		TOTAL	45913.55

## **Rural Buildings**

### Plinth Area of Buildings under R.D. Department (Non-Residential)

								Non-	Residential					(Plinth Are	ea in Sqm.)
SI	District	I	R.D.	Н	ome	Edi	ucation	Re	venue	Н	ealth	Ot	hers	T	otal
No		No of Bld	Plinth Area	No of Bld	Plinth Area	No of Bld	Plinth Area								
1	2	3	4	5	6	7	8	9	10	11	12	13	14	15	16
1	Angul	8	1360	15	2384	203	170909	49	4270	55	6968	59	9651	389	195542
2	Balasore	19	3423	34	6493	607	172054	94	8189	177	22547	123	21809	1054	234515
3	Bargarh	9	803	12	2021	195	41209	58	6585	107	12174	148	22533	529	85325
4	Cuttack	15	1756	26	4628	403	109328	105	10609	217	21595	107	13848	873	161764
5	Deogarh	6	333	9	1880	12	3602	20	1743	31	4264	56	7613	134	19434
6	Dhenkanal	6	643	10	1659	191	53082	30	1925	87	8849	60	11836	384	77993
7	Gajapati	10	1002	17	3948	125	30895	60	6421	95	10608	55	11715	362	64589
8	Ganjam	27	2997	8	1115	662	163506	117	5746	220	29590	132	19113	1166	222066
9	Jagatsinghpur	14	1413	28	2410	102	26425	42	5163	115	10544	220	54264	521	100220
10	Kendrapara	9	1104	15	1525	271	88869	73	12564	65	8104	43	4722	476	116888
11	Koraput	15	2440	22	2118	98	9098	65	5912	89	11549	250	41221	539	72338
12	Malkangiri	7	602	9	300	22	3568	15	2318	55	6968	24	1922	132	15678
13	Nawarangpur	22	1870	25	3434	135	14992	13	1980	54	6973	81	10621	330	39870
14	Nuapada	3	348	3	533	2	194	6	437	0	0	30	2465	44	3976
15	Phulbani	20	1,005	26	5140	220	04012	07	12004	101	10100	166	22406	920	165544
16	Boudh	39	1695	26	5148	330	94012	97	12994	181	19199	166	32496	839	165544
17	Puri	15	2655	12	1998	105	91590	31	3253	137	14544	70	8225	370	122264
18	Sambalpur	1.4	2000	1.5	1025	150	45,000	20	2440	0.1	10207	100	15620	401	70017
19	Jharsuguda	14	2088	15	1835	152	45609	30	3440	81	10207	109	15639	401	78817
20	Bhadrak	0	0	23	1807	68	14477	69	6939	65	7346	217	74899	442	105468
21	Bolangir	6	880	19	4993	321	98105	36	3906	85	11452	73	16750	540	136086
22	Jajpur	0	0	8	1045	271	248412	41	5077	142	11845	54	9190	516	275569
23	Kalahandi	9	1261	40	4396	60	13861	39	4464	55	6226	90	10004	293	40211
24	Keonjhar	0	0	15	1527	72	20457	57	7274	120	14568	192	34647	456	78473
25	Khurda	33	00.00	5.4	0066	480	260507	115	12400	264	70570	110	10440	1050	392160
26	Nayagarh	33	9069	54	9066	480	269597	115	12400	264	72578	112	19449	1058	392100
27	Mayurbhanj	26	2583	38	4793	337	50987	141	21127	288	29095	407	49956	1237	158540
28	Rayagada	8	1877	17	4437	270	32079	34	8265	70	19925	167	43476	566	110059
29	Sonepur	3	482	7	1308	85	33779	8	1057	37	5167	16	1192	156	42985
30	Sundargarh	11	3509	35	9545	190	97292	53	6674	208	38126	139	28310	636	183456
	Total:	334	46192	542	86344	5769	1997989	1498	170729	3100	421012	3200	577566	14443	3299832
DIA	Buildings				<u>_</u>							<u>_</u>	<u>_</u>	· ·	

Bld- Buildings

				Plint	h Area	of B	uilding	s und	ler R.I	D. Dej	oartmer	nt (Re	esidenti	al)	
Sl.	Name of the	F	R.D.	Н	lome	Edi	ucation	Re	venue	Н	ealth	0	thers	Т	'otal
No.	Districts	No of Bld	Plinth Area	No of Bld	Plinth Area										
1	2	3	4	5	6	7	8	9	10	11	12	13	14	15	16
1	Angul	45	3017	31	2153	32	3577	4	843	131	6006	52	5205	295	20801
2	Balasore	26	2430	44	6307	25	1729	7	768	182	16552	146	13581	430	41367
3	Bargarh	3	333	37	4721	25	3347	104	6997	163	12755	161	14461	493	42614
4	Bhadrak	0	0	22	2993	29	2909	15	2171	78	7071	79	4393	223	19537
5	Bolangir	31	1889	35	6916	2	180	51	7994	108	10937	14	11703	241	39619
6	Cuttack	5	477	39	4083	68	9386	35	3319	242	19764	160	12125	549	49154
7	Deogarh	15	585	22	3071	0	0	2	131	57	3991	52	3413	148	11190
8	Dhenkanal	11	974	21	1672	17	1849	7	733	119	14758	104	10728	279	30714
9	Gajapati	11	1027	17	2002	75	8420	21	1874	148	11730	81	4432	353	29485
10	Ganjam	16	1693	20	2443	15	6829	22	2629	232	34413	78	6318	383	54324
11	Jagatsinghpur	9	843	23	2295	20	3001	22	1842	124	11062	77	5009	275	24052
12	Jajpur	0	0	23	2625	19	1948	24	1545	155	11603	86	6600	307	24321
13	Kalahandi	23	2149	71	4178	34	2995	25	2040	253	14775	109	7329	515	33466
14	Kendrapara	8	971	21	2661	25	2506	34	3648	208	13580	94	5384	390	28750
15	Keonjhar	0	0	38	3685	28	3449	32	2625	197	15458	280	19535	575	44752
16	Khurda	59	4380	98	12175	86	14200	16	4200	190	50111	203	51816	652	136882
17	Nayagarh	39	4360	70	12175	80	14200	10	4200	190	30111	203	31810	032	130862
18	Koraput	87	45042	166	8072	21	1181	110	6722	199	11459	517	30340	1100	102816
19	Malkangiri	7	431	27	1599	6	333	21	1101	131	6006	129	4824	321	14294
20	Mayurbhanj	28	2894	63	7581	51	7184	103	20349	304	27697	319	19305	868	85009
21	Nawarangpur	27	1717	22	2814	9	195	41	1088	85	5773	134	5893	318	17480
22	Nuapada	0	0	3	285	9	633	3	375	41	2400	38	3663	94	7355
23	Phulbani	14	2221	35	12575	24	6672	31	2678	298	29614	224	19970	626	73730
24	Boudh	14	2221	33	12373	24	0072	31	2076	290	29014	224	19970	020	73730
25	Puri	29	2613	25	2650	32	3391	16	980	151	14093	88	6231	341	29958
26	Rayagada	4	476	32	9360	45	4310	45	7582	73	20268	214	27340	413	69336
27	Sambalpur	23	2025	28	3952	22	3229	44	2634	112	11073	86	17816	205	40728
28	Jharsuguda		2025		3932	32	3229	44	2034	112	110/3	80	1/810	325	40728
29	Sonepur	6	300	42	2201	3	323		2903	63	3772	122	7107	236	16606
30	Sundargarh	31	611	385	20855	157	15196	24	1644	279	27662	451	28888	1327	94855
	Total	518	79100	1390	135923	889	108971	859	91414	4323	414381	4098	353408	12077	1183198

## **Budgetary Release and Utilisation of Funds, 2007-08: Rural Works**

### State Plan Schemes for the year 2007-08

(Rs.in Lakhs)

Sl.	Head of A/C	Budget	Expenditure	Remarks
No.		Provision		
1	D.No. 28-4059 (R.W. Buildings and Other	454.00	454.00	
	Buildings)			
2	D.No. 28-4210 PHC Buildings	50.00	50.00	
3	D.No. 28-5054-RIDF	8859.92	7554.64	
4	D.No. 28-5054-CWA	1450.00	1450.00	
5	D.No. 28-5054-Decretal Dues	50.00	29.02	
6	D.No. 28-5054-S&I	185.00	185.00	
7	D.No. 28-5054-L.A. Charges	20.00	12.76	
8	D.No. 28-5054-Technical Training	10.00	10.00	
9	D.No. 28-5054-RDP (ACA)	90.09	90.09	
10	D.No. 28-5054-PMGSY- OSRRA	100.00	100.00	Transferred to
				OSRRA
	Total	11269.01	9935.51	(88.16%)

### Non-Plan Schemes for the year 2007-08

	11011-1 Ian Schemes			
Sl	Head of A/C	Budget	Expenditure	Remarks
No.		Provision		
1	D.No. 28- 2059-D&A	3271.01	3271.01	
2	D.No. 28-2059-N.R. Buildings	2546.01	2546.01	
3	D.No. 28-2059-Critical	900.00	900.00	
4	D.No. 28-2059-TFC	4178.00	4178.00	
5	D.No. 28-2059-M&E	202.85	202.84	
6	D.No. 28-2059-Suspense	500.00	-	
7	D.No. 28-2216-Res. Buildings	1848.99	1843.49	
8	D.No. 28-2116-Critical	660.00	660.00	
9	D.No. 28-3054-Road Maintenance	10370.00	10367.00	
10	D.No. 28-3054-Critical	1500.00	1500.00	
11	D.No. 28-3054-TFC	13500.00	13500.00	
12	D.No. 28-3054-OSRRA	1500.00	1500.00	Transferred to
				OSRRA
13	D.No. 28-4059-R.D. Buildings/ Treasury	265.70	265.70	
	Buildings			
14	D.No. 28-4216-Treasury & R.W. Buildings	50.00	50.00	
	(Res.)			
15	D.No. 28-5054-Completion of incomplete	2500.00	2500.00	
	Road and Bridges			
16	D.No. 28-2230-L&E	8.00	8.00	
	Total	43800.56	43292.05	(98.83%)
1	D.No. 3-2245-RANC-FDR	4736.40	3996.97	•

# **Spot sources installed during 2007-08**

SI	District		Installat	ion of Spot Sou	rces during	2007-08	
No		Plan Prog (Includin		Deposit & Program		To	otal
		TWs	SWs	TWs	SWs	TWs	SWs
1	Angul	282	16	5	0	287	16
2	Balasore	364	0	0	0	364	0
3	Bargarh	350	0	0	0	350	0
4	Bhadrak	422	0	0	0	422	0
5	Bolangir	312	0	5	0	317	0
6	Boudh	109	12	30	0	139	12
7	Cuttack	426	8	1	0	427	8
8	Deogarh	199	11	0	0	199	11
9	Dhenkanal	255	24	0	0	255	24
10	Gajapati	86	57	0	0	86	57
11	Ganjam(BMR)	275	6	0	0	275	6
	Ganjam(BNJ)	273	5	1	0	274	5
12	Jagatsinghpur	489	0	11	0	500	0
13	Jajpur	353	0	0	0	353	0
14	Jharsuguda	111	0	0	0	111	0
15	Kalahandi	48	54	0	0	48	54
16	Kendrapara	486	0	2	0	488	0
17	Keonjhar	338	25	7	0	345	25
18	Khurda	398	3	0	0	398	3
19	Koraput	141	95	87	0	228	95
20	Malkangiri	127	38	157	0	284	38
21	Mayurbhanj	296	32	4	0	300	32
22	Nawarangpur	154	11	0	0	154	11
23	Nayagarh	380	96	0	0	380	96
24	Nuapada	76	17	0	0	76	17
25	Phulbani	161	113	0	0	161	113
26	Puri	316	35	0	0	316	35
27	Rayagada	92	47	7	0	99	47
28	Sambalpur	277	17	0	0	277	17
29	Sonepur	156	0	0	0	156	0
30	Sundergarh	210	7	0	0	210	7
	Total	7962	729	317	0	8279	729

# **Running Spot Sources existing as on 31.03.2008**

SI. No.	District	TWs	SWs	SB	Total
1	Angul	9175	111		9286
2	Balasore	13073	27		13100
3	Bargarh	8142	19		8161
4	Bhadrak	9564	83		9647
5	Bolangir	9581	1		9582
6	Boudh	3890	97		3987
7	Cuttack	13318	14		13332
8	Deogarh	3064	107		3171
9	Dhenkanal	7269	89		7358
10	Gajapati	3156	1145	3	4304
11	Ganjam	7477	259		7736
	Ganjam	7809	65		7874
12	Jagatsinghpur	9396	1		9397
13	Jajpur	9389	6		9395
14	Jharsuguda	3478	0		3478
15	Kalahandi	11086	412		11498
16	Kendrapara	11761	0		11761
17	Keonjhar	10300	855		11155
18	Khurda	10257	112		10369
19	Koraput	7721	1505	190	9416
20	Malkangiri	4991	369	5	5365
21	Mayurbhanj	14972	37		15009
22	Nawarangpur	8253	199		8452
23	Nayagarh	7754	405		8159
24	Nuapada	5201	140		5341
25	Phulbani	7330	1095		8425
26	Puri	11474	272		11746
27	Rayagada	6893	830	20	7743
28	Sambalpur	6709	86		6795
29	Sonepur	4314	3		4317
30	Sundergarh	11140	339		11479
	Total	257937	8683	218	266838

# **List of Piped Water Supply Schemes completed during 2007-08**

	DISTRICT		Angul				
	Angul Block		Banarpal Block	18	Bhaliabeda (Tala sahi)		Pallahara
1	Badadandasahi	11	Apartipur	19	Gaham (Nuasahi)	26	Gadaramunda
2	Badkera	12	Boinda		,	27	Jharalo (Jharbeda)
3	Baluakata	13	Nuapada		Kishorenagar	28	Kalanda
4	Bedasasan	14	Pandaravarania	20	Angapada & Turuda		
5	Gouda sahi			21	Badadangiani		
6	Karamangasahi		Chhendipada Block	22	Handapa & its adj.		
O	Athamallick Block	15	Balipata	23	Jiral		
7	Rugudiapada	16	Naupada	24	Luhamunda & its adj.		
8	Akharakata	10	raupada	25	Raghunathpur ( Urukula)		
9	Jharboinda		Kaniha	23	Ragnanaurpar ( Orakara)		
10	Paika Sahi	17	Baradangua				
	District		Balasore				
							Fakirmohan nagar
	Bahanaga		Bhograi	55	Saladahar	71	(Karanjia)
29	Kuruda	42	Bajitpur	56	Balipal & its adj.	72	Ganeswarpur
30	Anji	43	Balim	57	Baunsapal	73	Haripur & adj
		44	Mohagab	58	Begunia	74	Mahmadabad
	Balasore sadar			59	Dhobsila	75	Nuaparhi
31	Bardhanpur		Jaleswar	60	Jaganathpur & its adj.	76	Srijang & its adj.
32	Bhimpur	45	Bhadua	61	K.C.Pur (Betakata)	77	Talapada
33	Chandipur & its adj.	46	Mauhuma (Mahuduma)	62	Kathagochhi		
34	Fulwarkasaba & its adj.	47	Olmara	63	Mahisapatta		Simulia
35	Kasafal	48	Paschimbad & its adj.	64	Mardarajpur	78	Bati & Adj Vill
36	Sartha		· ·	65	Patna Jambani	79	Jamjhadi & Adj Vill
			Khaira	66	Salabani	80	Maitapur
	Baliapal	49	Banaparia (Banapadhia)			81	Maitapur & Adj Vill
37	Dagara	50	Dungura & Adj Vill		Oupada	82	Shyamsundarpur
38	Ratei	51	Garsang & Adj Vill	67	Badhi	02	Siryamsundarpur
30	Ratei	52	Rapeya & its adj.	68	Baunsabania		Soro
	Basta	32	Kapeya & its auj.	69	Kandagaradi	83	Nadigaon Nadigaon
20			Nilo aini	09	Kandagaradi	84	_
39	Darada	52	Nilagiri		D.		Sarasankha
40	Jamalpur	53	Kansa	70	Remuna	85	Tentei
41	Kusudiha	54	Narasinghpur	70	Bhimpura & its adj.		
	District		Bargarh				
	Ambabhona	106	Sodhapali		Bijepur		Padampur
86	Bhoinatora		Barapalli		Arda	139	Chandipali
87	Biligarh	107	Agalpur	124	Badbaunsen	140	Charpali
88	Jharpali	108	Kanbar	125	Gudimunda	141	Dahigaon
89	Kandpala	109	Lenda	126	Jalpali	142	Kansingha
90	Narangpur		Bargarh	127	Jokhipali		
91	Teleimal	110	Kalapani	128	Kurkuta		Paikamal
	Atabira	111	Kuruan	129	Kurlamunda	143	Mithapali
92	Kultatukura	112	Nuagudeisira	130	Saipali	144	Chetgaon
93	Larasara	113	S.Dumerpali				
94	Katabaga				Budhapali		Sohela
95	Kharmunda		Bhatli	131	Budhapali	145	Barpadar
96	Kuketira	114	Bhadigaon			146	Birjam
97	Lachida & adj.	115	Chadeigaon		Gaisilat	147	Chhuriapali
98	Laderpali	116	Keseipali	132	Jagalpat	148	Jhar
99	Lahanda	117	Kharsal	133	Gourenmunda	149	Kanapali
00	Lurupali	118	Nuagarh	134	Guderpali		
01	Nuapada		Bheden	135	Kandagarh		
102	Saranda & Chakuli	119	Bakti	136	Kermeli		
103	Sareikela	120	Hatgaon	130	Jharbandh		
			_	137			
					-		
104 105	Sindurbahal Singhpali	121 122	Piplipali & Saharatikira Telmenda	137 138	Bhandarpuri Jagdalpur		

	District		Bhadrak				
	Bhadrak		Bonth	154	Jashipur		Tihidi
150	Kaupur	152	Chhayalsingh & adj.	155	Panchutikiri	158	Gadi (Rajnagar)
				156	Nalagohira	159	Kolha
	Bhandaripokhari		Chandabali		Dhamnagar		
151	Banasta	153	Baligaon	157	Chudakuti		
	District		Bolangir				
	Agalpur	172	Mundapadar	182	Gurjibhata	192	Jamgaon
160	Badkholliopolly	173	Themra & Jamtara	183	Kandajuri	1)2	Jungaon
161	Samelmunda	173	Themra & Jamara	184	Loisingha		Saintala
162	Tentulikhunthi		Deogaon	185	Pandarani	193	Brahmani
102	Tentunknunun	174	Dumerpita	186	Pipili	194	Deng
	Bolangir	175	Gambharimal	100	трш	195	Kandhakelgaon
163	Bidighat (Paridhiapali)	176	Ratanpur		Muribahal	196	Mahagaon
164	Hardatal	177	Satighat	187	Belpadar	197	Samara
165	Nuapada	178	Tangurupadar	188	Malisira	198	Santuper
166	Patherchepa	1/0	rangurupadar	189	Tentelkhunti	198	Sargipali
167	Rinbachan		Gudvela	109	Temerkhunu	199	Sargipan
168	Sibtala	179	Santarakmunda		Dotnogouh		Titilogowh
100	Sibiaia	179	Santarakinunua	100	Patnagarh	200	<b>Titilagarh</b> Gandhargala
	D		Laisinaka	190	Dumerpadar	200	Gandhargara
160	Balgomunda	100	Loisingha		Duintala		Tuncileda
169	Belpada Bhalumunda	180	Ambapali	101	<b>Puintala</b> Bhaller	201	Tureikela
170		181	Banipali	191	Bnaller	201	Dhumsu
171	Jharial						
	District		Cuttack				
	Banki Damapada	220	Kurangsasan		Narasinghpur		Salipur
202	Padanpur	221	Maidharpada	243	Badabhuin & adj.	267	Betei
	-	222	Sainso	244	Baselihata & adj	268	Bhimdaspur
	Athagarh			245	Ekadal & adj.	269	Laxminarayanpur
	Mancheswar & Adj				J		• •
203	Villages		Cuttack Sadar	246	Kanpur ( Aug )	270	Mohanpur
204	Brahmanbasta	223	Bamburi	247	Odasinga	271	Pradhanpada
205	Ghantikhal & adj	224	Barada	248	Padamal	272	Raisunguda
206	Megha & adj.	225	Biribati	249	Trilochanpur		
		226	Gatiroutpatna	250	Sagar & Salasala		Tangi Choudwar
	Banki Damapada	227	Jhinkiria	251	Kakudia	273	Alana
207	Singhanathpur	228	Kandarpur	252	Kamaladiha	274	Agrahata
		229	Nimesapur	253	Rusipada & its adj	275	Amarabatipur
	Banki-I		•	254	Siaria & adj.	276	Bhatiamunda & Adj Vil
208	Baraput		Kantapada			277	Guali
	•	230	Bagalpur		Niali	278	Madhapur
	Baramba	231	Dhanmandal	255	Jallarpur & adj.	279	Mahishalanda
209	Gopapur & its adj.	232	Gunadol	256	Kanitsal	280	Nuapatna
210	Janisahi	233	Sundargram	257	Madhaba & Adj Vill		1
211	Jhajia		2	258	Nati		Tigiria
							Bindhanima & Adj
212	Mahulia & adj.		Mahanga	259	Ratanpur	281	Villages
213	Manpur	234	Anandapur		•	282	Pankal
	•	235	Gokan & adj.		Nischintakoili	283	Tigiria & Adj Villages
			Gopalpur, Sukleswar &				. , .
	Barang	236	Adj Villages	260	Assureswar		
214	Sumandi	237	Jaleswarpur	261	Buhalpur		
215	Belagachhia & adj.	238	Jhadeswarpur	262	Katarapada		
216	Brahmanjharilo	239	Kurjanga	263	Kulanganisalo		
217	Khalarda	240	Mouda	264	Lendura Bhagabanpur		
218	Korakora	241	Nurtang	265	Mallickpur		
219	Kurangapradhan	242	Rahania	266	Nemalo		
	District		Daggark				
	District Barkote		Deogarh Tilebani				
284		297	Suguda				
284 285	Gurusang Jharakandhal	287 288	_				
		288	Kansare Majhipali				
286	Kaliapal						

	District		Dhenkanal				
	Dhaalaaal		C1'-		17 l d - l d	301	Keundupada, Tentulei
300	Dhenkanal	20.4	Gandia	207	Kankadahad		Gundulei
289	Kaimati	294	Bidharpur	297	Chandapur	302	Podapada
	<b>5.</b>		*** 1 1	298	Gadapalasuni		<b>.</b>
	Dhenkanalsadar		Hindol	299	Mahabirod & Adj Vill		Parjanga
290	Gohirakhal	295	Kunua			303	Ambapalsa
291	Kakudibhag	296	Sarasanga		Odapada		
292	Kankadahad			300	Balaramprasad & its adj.		
293	Manipur						
	District		Gajapati				
	Gosani	323	Talatandaranga	341	Jodamba	357	Jullasahi
304	Ariba	324	Tamosingi	342	Kamalapur	358	Kanakata
305	B.Sitapur	325	Tandaranga	343	Kidasingi	359	Mahendragada
,05	Badakatu, Sanakatu &	323	Tandaranga	343	Kidasingi	337	Wancharagada
306	adj.			344	Lobarsingi	360	Raibada
307	Bapujipentha		Kashinagar	345	Malasapadar	361	Ramagiri
308	Bomika	326	Kidigam	5-15		362	Randiva, Parisal & adj
309	Kerandi	327	Ranipeta		Nuagada	363	Subalada
310	M.S.Pur	328	Hadubhangi	346	Badapada	364	Tikamal
811	M.S.Pur Vinala	328 329	Jodur Bhuinyasahi	346 347	Baroi	365	Ranadevi
)11	Villala	330	Sidhamadanga	347	Janapada	303	Kanauevi
	Gumma	330	Siunamauanga	349	Parimala		Rayagada
312	Ambaruda		Mohana	350	Putrupada	366	Abasing
313	Ashrayagada	331	Aliganda	351	Sambalpur	367	Cherusahi
314	Dantara	332	Antarba	351	•	368	Gandahati
	Dantara Gaiba			332	Tedugu		
315		333	Badapur		B 111 11	369	Jinpur
316	Gira	334	Badasindhiba	252	Paralakhemundi	370	Marlaba
317	Jhami	335	Bandhaguda	353	Badanilapur	371	Narayanpur
318	K.C.Pur	336	Chandiput	354	Sardhapur	372	Uparanlabour
319	Kandheising	337	Dhadiamba				
320	Kitamba	338	Govindapur		R.Udayagiri		
321	Kujasing	339	Gundima	355	Bariamara		
322	Laxmipur	340	Jaganathpur	356	Chelagada		
	District		Ganjam				
	District Aska		Ganjam Dharakote		Kabisuryanagar		Polosara
373	Aska	386		396	<b>Kabisuryanagar</b> Baunsia	409	
	Aska Bhetanai Panchayat Sahi	386 387	<b>Dharakote</b> Dakibaja	396 397	Baunsia	409	S.Baragaon
374	Aska Bhetanai Panchayat Sahi Gangapur	387	<b>Dharakote</b> Dakibaja Kadaguda		Baunsia Sunapali	409	S.Baragaon <b>Purusottampur</b>
374	Aska Bhetanai Panchayat Sahi		<b>Dharakote</b> Dakibaja	397	Baunsia		S.Baragaon
374 375	Aska Bhetanai Panchayat Sahi Gangapur Mukundapur ( H. Sahi)	387	Dharakote Dakibaja Kadaguda Masanibhaga	397	Baunsia Sunapali Luhardhepa	410	S.Baragaon <b>Purusottampur</b> Gopinathpur
374 375 376	Aska Bhetanai Panchayat Sahi Gangapur Mukundapur ( H. Sahi) Bhanajanagar	387 388	Dharakote Dakibaja Kadaguda Masanibhaga Digapahandi	397 398	Baunsia Sunapali Luhardhepa <b>Khallikote</b>	410	S.Baragaon Purusottampur Gopinathpur Rajpur
374 375 376 377 378	Aska Bhetanai Panchayat Sahi Gangapur Mukundapur ( H. Sahi)  Bhanajanagar Kaindi Jhaliagocha Mujagada Sanakodanda, Jogimari	387 388 389	Dharakote Dakibaja Kadaguda Masanibhaga Digapahandi	397 398 399 400 401	Baunsia Sunapali Luhardhepa <b>Khallikote</b> Kanaka	410 411	S.Baragaon Purusottampur Gopinathpur Rajpur  Rangeilunda Chikarada Indrakhi
374 375 376 377 378	Aska Bhetanai Panchayat Sahi Gangapur Mukundapur ( H. Sahi)  Bhanajanagar Kaindi Jhaliagocha Mujagada Sanakodanda, Jogimari & adj.	387 388	Dharakote Dakibaja Kadaguda Masanibhaga  Digapahandi Bhusunda	397 398 399 400	Baunsia Sunapali Luhardhepa  Khallikote Kanaka Keshapur	410 411 412	S.Baragaon Purusottampur Gopinathpur Rajpur  Rangeilunda Chikarada
374 375 376 377 378	Aska Bhetanai Panchayat Sahi Gangapur Mukundapur ( H. Sahi)  Bhanajanagar Kaindi Jhaliagocha Mujagada Sanakodanda, Jogimari	387 388 389	Dharakote Dakibaja Kadaguda Masanibhaga  Digapahandi Bhusunda  Ganjam	397 398 399 400 401	Baunsia Sunapali Luhardhepa  Khallikote Kanaka Keshapur Odia Alapur	410 411 412 413	S.Baragaon Purusottampur Gopinathpur Rajpur  Rangeilunda Chikarada Indrakhi
374 375 376 377 378	Aska Bhetanai Panchayat Sahi Gangapur Mukundapur ( H. Sahi)  Bhanajanagar Kaindi Jhaliagocha Mujagada Sanakodanda, Jogimari & adj.	387 388 389	Dharakote Dakibaja Kadaguda Masanibhaga  Digapahandi Bhusunda  Ganjam	397 398 399 400 401 402	Baunsia Sunapali Luhardhepa  Khallikote Kanaka Keshapur Odia Alapur  Pathara	410 411 412 413 414	S.Baragaon Purusottampur Gopinathpur Rajpur  Rangeilunda Chikarada Indrakhi Markandi
374 375 376 377 378	Aska Bhetanai Panchayat Sahi Gangapur Mukundapur ( H. Sahi)  Bhanajanagar Kaindi Jhaliagocha Mujagada Sanakodanda, Jogimari & adj.	387 388 389	Dharakote Dakibaja Kadaguda Masanibhaga  Digapahandi Bhusunda  Ganjam Podagada	397 398 399 400 401 402	Baunsia Sunapali Luhardhepa  Khallikote Kanaka Keshapur Odia Alapur  Pathara	410 411 412 413 414 415	S.Baragaon Purusottampur Gopinathpur Rajpur  Rangeilunda Chikarada Indrakhi  Markandi Ralaba
374 375 376 377 378 379 380	Aska Bhetanai Panchayat Sahi Gangapur Mukundapur ( H. Sahi)  Bhanajanagar Kaindi Jhaliagocha Mujagada Sanakodanda, Jogimari & adj. Mudulipali	387 388 389 390	Dharakote Dakibaja Kadaguda Masanibhaga  Digapahandi Bhusunda  Ganjam Podagada  Hinjilicut	397 398 399 400 401 402	Baunsia Sunapali Luhardhepa  Khallikote Kanaka Keshapur Odia Alapur  Pathara Samal	410 411 412 413 414 415	S.Baragaon Purusottampur Gopinathpur Rajpur  Rangeilunda Chikarada Indrakhi  Markandi Ralaba
374 375 376 377 378 379 380	Aska Bhetanai Panchayat Sahi Gangapur Mukundapur ( H. Sahi)  Bhanajanagar Kaindi Jhaliagocha Mujagada Sanakodanda, Jogimari & adj. Mudulipali  Buguda Bhagabanpur	387 388 389 390	Dharakote Dakibaja Kadaguda Masanibhaga  Digapahandi Bhusunda  Ganjam  Podagada  Hinjilicut Khandra	397 398 399 400 401 402 403	Baunsia Sunapali Luhardhepa  Khallikote Kanaka Keshapur Odia Alapur  Pathara Samal  Kukudakhandi	410 411 412 413 414 415	S.Baragaon Purusottampur Gopinathpur Rajpur  Rangeilunda Chikarada Indrakhi  Markandi Ralaba Randha
374 375 376 377 378 379 380	Aska Bhetanai Panchayat Sahi Gangapur Mukundapur ( H. Sahi)  Bhanajanagar Kaindi Jhaliagocha Mujagada Sanakodanda, Jogimari & adj. Mudulipali  Buguda	387 388 389 390	Dharakote Dakibaja Kadaguda Masanibhaga  Digapahandi Bhusunda  Ganjam  Podagada  Hinjilicut Khandra Nandika	397 398 399 400 401 402 403	Baunsia Sunapali Luhardhepa  Khallikote Kanaka Keshapur Odia Alapur  Pathara Samal  Kukudakhandi Ankuspur	410 411 412 413 414 415 416	S.Baragaon Purusottampur Gopinathpur Rajpur  Rangeilunda Chikarada Indrakhi  Markandi Ralaba Randha  Sheragada Kanjiama
374 375 376 377 378 379 380	Aska Bhetanai Panchayat Sahi Gangapur Mukundapur ( H. Sahi)  Bhanajanagar Kaindi Jhaliagocha Mujagada Sanakodanda, Jogimari & adj. Mudulipali  Buguda Bhagabanpur Nagudu ( H. Sahi)	387 388 389 390	Dharakote Dakibaja Kadaguda Masanibhaga  Digapahandi Bhusunda  Ganjam  Podagada  Hinjilicut Khandra	397 398 399 400 401 402 403	Baunsia Sunapali Luhardhepa  Khallikote Kanaka Keshapur Odia Alapur  Pathara Samal  Kukudakhandi Ankuspur New Boulajholi	410 411 412 413 414 415 416	S.Baragaon Purusottampur Gopinathpur Rajpur  Rangeilunda Chikarada Indrakhi  Markandi Ralaba Randha  Sheragada
374 375 376 3377 3378 339 380	Aska Bhetanai Panchayat Sahi Gangapur Mukundapur ( H. Sahi)  Bhanajanagar Kaindi Jhaliagocha Mujagada Sanakodanda, Jogimari & adj. Mudulipali  Buguda Bhagabanpur Nagudu ( H. Sahi)  Chikiti	387 388 389 390 391 392	Dharakote Dakibaja Kadaguda Masanibhaga  Digapahandi Bhusunda  Ganjam  Podagada  Hinjilicut Khandra Nandika  Jagannathprasad B.D.Pur	397 398 399 400 401 402 403 404 405	Baunsia Sunapali Luhardhepa  Khallikote Kanaka Keshapur Odia Alapur  Pathara Samal  Kukudakhandi Ankuspur New Boulajholi  Patrapur	410 411 412 413 414 415 416	S.Baragaon Purusottampur Gopinathpur Rajpur  Rangeilunda Chikarada Indrakhi  Markandi Ralaba Randha  Sheragada Kanjiama Pitala & its adj.
373 374 375 376 377 378 379 380 381 382	Aska Bhetanai Panchayat Sahi Gangapur Mukundapur ( H. Sahi)  Bhanajanagar Kaindi Jhaliagocha Mujagada Sanakodanda, Jogimari & adj. Mudulipali  Buguda Bhagabanpur Nagudu ( H. Sahi)	387 388 389 390 391 392	Dharakote Dakibaja Kadaguda Masanibhaga  Digapahandi Bhusunda  Ganjam  Podagada  Hinjilicut Khandra Nandika  Jagannathprasad	397 398 399 400 401 402 403	Baunsia Sunapali Luhardhepa  Khallikote Kanaka Keshapur Odia Alapur  Pathara Samal  Kukudakhandi Ankuspur New Boulajholi	410 411 412 413 414 415 416	S.Baragaon Purusottampur Gopinathpur Rajpur  Rangeilunda Chikarada Indrakhi  Markandi Ralaba Randha  Sheragada Kanjiama

421	Balikuda		Erasama	451	Balia & adj.		Tirtol
741	Alavara	437	Baleipur			466	Behedapur & adj.
422	Ambasal	438	Chatua		Naugaon	467	Bodhei
423	Badagaon & Adj Vill	439	Kankardia	452	Arakhapari & Adj Vill	468	Jadatira
	C v		Krushnachandrapur &				
424	Basendra	440	adj.	453	Chakulipada & adj.	469	Manijanga & Adj Vill
			Pokhariapada & Adj		1 3		<i>y c y</i>
425	Dhaniso	441	Villages	454	Garei	470	Porgadei
426	Ichhapur		C	455	Jamugaon	471	Posal
427	Kalio		Jagatsinghpur	456	Sikhar & Osakana	472	Salampur
428	Serailo	442	Adhanga	457	Gajarajpur	172	Salampar
420	Scrano	443	Alipangala & Adj Vill	437	Gajarajpui		Tirtol/Marshaghai
	D::4:	444	Jahanpur		Da ahaan adhaasa	172	Samantarapur & Paila
120	Biridi			450	Raghunathpur	473	Samamarapur & Pana
429	Arana	445	Palasola & adj.	458	Adheikul		
430	Baridia	446	Sidhala & adj.	459	Baragola		
431	Chasikhanda	447	Titigaon	460	Bidyadharpur		
432	Gopinathpur & adj.			461	Chhapada		
433	Hajipur & Adj Vill		Kujang	462	Chikinia & adj.		
434	Manguli	448	Chardia	463	Gualipur		
435	Purana & adj Villages	449	Khuntal	464	Puruna Basanta & adj.		
436	Ukundara	450	Teramanapur	465	Redhua & Adj Villages		
.50	- 1.01.001.0	.50		.55			
	District		Jajpur				
	Dharamasala		Rasulpur				
474	Narasinghpur & adj.	476	Prathamakhandi				
	Narasıngnpur & auj. Deoda		Rahamba				
475	Deoda	477	Ranamba				
	District		Jharsuguda				
	Jharsuguda		Kirmira		Laikera		Lakhanpur
170		485	Jharmunda	489		494	Gudhiali
478	Badamal Sahupada				Aitapali		
479	Dalki	486	Sulehi	490	Khuntamal	495	Kanaktora
				491	Pakelpada		Kndeikela
480	Jamera (Pt)				-	496	
480	Jamuapali		Kolabira	492	Sarangloi	497	Kumbharbandh
480 481	Jamuapali Katapali (			492	Sarangloi		Kumbharbandh
480 481 482	Jamuapali Katapali ( Kukurjhangha)	487	Gucchapali		-	497	Kumbharbandh <b>Laxmanpur</b>
480 481	Jamuapali Katapali ( Kukurjhangha) Marakuta	487 488		492	Sarangloi		Kumbharbandh
480 481 482	Jamuapali Katapali ( Kukurjhangha)		Gucchapali	492	Sarangloi	497	Kumbharbandh <b>Laxmanpur</b>
480 481 482 483	Jamuapali Katapali ( Kukurjhangha) Marakuta Talpatia & Tangarpali		Gucchapali Pokharasale	492	Sarangloi	497	Kumbharbandh <b>Laxmanpur</b>
480 481 482 483	Jamuapali Katapali ( Kukurjhangha) Marakuta Talpatia & Tangarpali	488	Gucchapali Pokharasale <b>Kalahandi</b>	492	Sarangloi Talmunda	497	Kumbharbandh <b>Laxmanpur</b> Remenda & Bhutia
480 481 482 483 484	Jamuapali Katapali ( Kukurjhangha) Marakuta Talpatia & Tangarpali  District Bhawanipatna	504	Gucchapali Pokharasale <b>Kalahandi</b> Merghara	492 493	Sarangloi Talmunda Junagarh	497 498	Kumbharbandh  Laxmanpur  Remenda & Bhutia  M.Rampur
480 481 482 483 484 499	Jamuapali Katapali ( Kukurjhangha) Marakuta Talpatia & Tangarpali  District Bhawanipatna Duarsuni & Beheraguda	488	Gucchapali Pokharasale <b>Kalahandi</b>	492	Sarangloi Talmunda  Junagarh Naktiguda	497 498 514	Kumbharbandh  Laxmanpur Remenda & Bhutia  M.Rampur Alatara
480 481 482 483 484 499 500	Jamuapali Katapali ( Kukurjhangha) Marakuta Talpatia & Tangarpali  District Bhawanipatna Duarsuni & Beheraguda Goikela	504	Gucchapali Pokharasale  Kalahandi  Merghara Rajmoter	492 493 509	Sarangloi Talmunda  Junagarh Naktiguda Karlamunda	497 498	Kumbharbandh  Laxmanpur Remenda & Bhutia  M.Rampur Alatara Bomok
480 481 482 483 484 499 500 501	Jamuapali Katapali ( Kukurjhangha) Marakuta Talpatia & Tangarpali  District Bhawanipatna Duarsuni & Beheraguda Goikela Kamthana(Balijore)	504	Gucchapali Pokharasale  Kalahandi Merghara Rajmoter  Golamunda	492 493	Sarangloi Talmunda  Junagarh Naktiguda Karlamunda Pourkela	497 498 514	Kumbharbandh  Laxmanpur Remenda & Bhutia  M.Rampur Alatara
480 481 482 483 484 499 500	Jamuapali Katapali ( Kukurjhangha) Marakuta Talpatia & Tangarpali  District Bhawanipatna Duarsuni & Beheraguda Goikela	504 505 506	Gucchapali Pokharasale  Kalahandi  Merghara Rajmoter	492 493 509	Sarangloi Talmunda  Junagarh Naktiguda Karlamunda	497 498 514 515	Kumbharbandh  Laxmanpur Remenda & Bhutia  M.Rampur Alatara Bomok
480 481 482 483 484 499 500 501	Jamuapali Katapali ( Kukurjhangha) Marakuta Talpatia & Tangarpali  District Bhawanipatna Duarsuni & Beheraguda Goikela Kamthana(Balijore)	504 505	Gucchapali Pokharasale  Kalahandi Merghara Rajmoter  Golamunda	492 493 509 510	Sarangloi Talmunda  Junagarh Naktiguda Karlamunda Pourkela	497 498 514 515	Kumbharbandh  Laxmanpur Remenda & Bhutia  M.Rampur Alatara Bomok
480 481 482 483 484 499 500 501	Jamuapali Katapali ( Kukurjhangha) Marakuta Talpatia & Tangarpali  District Bhawanipatna Duarsuni & Beheraguda Goikela Kamthana(Balijore) Risigaon	504 505 506	Gucchapali Pokharasale  Kalahandi Merghara Rajmoter  Golamunda Gandamer	492 493 509 510	Sarangloi Talmunda  Junagarh Naktiguda Karlamunda Pourkela Regeda	497 498 514 515	Kumbharbandh  Laxmanpur Remenda & Bhutia  M.Rampur Alatara Bomok Madanpur
480 481 482 483 484 499 500 501	Jamuapali Katapali ( Kukurjhangha) Marakuta Talpatia & Tangarpali  District Bhawanipatna Duarsuni & Beheraguda Goikela Kamthana(Balijore) Risigaon  Dharamgarh	504 505 506 507	Gucchapali Pokharasale  Kalahandi Merghara Rajmoter  Golamunda Gandamer Kodobhata	492 493 509 510 511 512	Sarangloi Talmunda  Junagarh Naktiguda Karlamunda Pourkela Regeda Koksara Ampani	497 498 514 515 516	Kumbharbandh  Laxmanpur Remenda & Bhutia  M.Rampur Alatara Bomok Madanpur  Narla Godabandh
480 481 482 483 484 499 500 501 502	Jamuapali Katapali ( Kukurjhangha) Marakuta Talpatia & Tangarpali  District Bhawanipatna Duarsuni & Beheraguda Goikela Kamthana(Balijore) Risigaon	504 505 506 507	Gucchapali Pokharasale  Kalahandi Merghara Rajmoter  Golamunda Gandamer Kodobhata	492 493 509 510 511	Sarangloi Talmunda  Junagarh Naktiguda Karlamunda Pourkela Regeda Koksara	497 498 514 515 516	Kumbharbandh  Laxmanpur Remenda & Bhutia  M.Rampur Alatara Bomok Madanpur  Narla
480 481 482 483 484 499 500 501 502	Jamuapali Katapali ( Kukurjhangha) Marakuta Talpatia & Tangarpali  District Bhawanipatna Duarsuni & Beheraguda Goikela Kamthana(Balijore) Risigaon  Dharamgarh	504 505 506 507	Gucchapali Pokharasale  Kalahandi Merghara Rajmoter  Golamunda Gandamer Kodobhata	492 493 509 510 511 512	Sarangloi Talmunda  Junagarh Naktiguda Karlamunda Pourkela Regeda Koksara Ampani	497 498 514 515 516	Kumbharbandh  Laxmanpur Remenda & Bhutia  M.Rampur Alatara Bomok Madanpur  Narla Godabandh
480 481 482 483 484 499 500 501 502	Jamuapali Katapali ( Kukurjhangha) Marakuta Talpatia & Tangarpali  District Bhawanipatna Duarsuni & Beheraguda Goikela Kamthana(Balijore) Risigaon  Dharamgarh Badbasul	504 505 506 507	Gucchapali Pokharasale  Kalahandi Merghara Rajmoter  Golamunda Gandamer Kodobhata Deykote	492 493 509 510 511 512	Junagarh Naktiguda Karlamunda Pourkela Regeda Koksara Ampani Kasibahal	497 498 514 515 516	Kumbharbandh  Laxmanpur Remenda & Bhutia  M.Rampur Alatara Bomok Madanpur  Narla Godabandh
480 481 482 483 484 499 500 501 502	Jamuapali Katapali ( Kukurjhangha) Marakuta Talpatia & Tangarpali  District Bhawanipatna Duarsuni & Beheraguda Goikela Kamthana(Balijore) Risigaon  Dharamgarh Badbasul  District Aul	504 505 506 507 508	Gucchapali Pokharasale  Kalahandi Merghara Rajmoter  Golamunda Gandamer Kodobhata Deykote  Kendrapara Garadpur	492 493 509 510 511 512 513	Junagarh Naktiguda Karlamunda Pourkela Regeda Koksara Ampani Kasibahal  Marshaghai Bachharai &	497 498 514 515 516 517 518	Kumbharbandh  Laxmanpur Remenda & Bhutia  M.Rampur Alatara Bomok Madanpur  Narla Godabandh Lakhguda  Rajkanika
480 481 482 483 484 499 500 501 502	Jamuapali Katapali ( Kukurjhangha) Marakuta Talpatia & Tangarpali  District Bhawanipatna Duarsuni & Beheraguda Goikela Kamthana(Balijore) Risigaon  Dharamgarh Badbasul	504 505 506 507	Gucchapali Pokharasale  Kalahandi Merghara Rajmoter  Golamunda Gandamer Kodobhata Deykote  Kendrapara	492 493 509 510 511 512	Junagarh Naktiguda Karlamunda Pourkela Regeda Koksara Ampani Kasibahal	497 498 514 515 516	Kumbharbandh  Laxmanpur Remenda & Bhutia  M.Rampur Alatara Bomok Madanpur  Narla Godabandh Lakhguda
480 481 482 483 484 499 500 501 502	Jamuapali Katapali ( Kukurjhangha) Marakuta Talpatia & Tangarpali  District Bhawanipatna Duarsuni & Beheraguda Goikela Kamthana(Balijore) Risigaon  Dharamgarh Badbasul  District Aul	504 505 506 507 508	Gucchapali Pokharasale  Kalahandi Merghara Rajmoter  Golamunda Gandamer Kodobhata Deykote  Kendrapara Garadpur	492 493 509 510 511 512 513	Junagarh Naktiguda Karlamunda Pourkela Regeda Koksara Ampani Kasibahal  Marshaghai Bachharai &	497 498 514 515 516 517 518	Kumbharbandh  Laxmanpur Remenda & Bhutia  M.Rampur Alatara Bomok Madanpur  Narla Godabandh Lakhguda  Rajkanika
480 481 482 483 484 499 500 501 502 503	Jamuapali Katapali ( Kukurjhangha) Marakuta Talpatia & Tangarpali  District Bhawanipatna Duarsuni & Beheraguda Goikela Kamthana(Balijore) Risigaon  Dharamgarh Badbasul  District  Aul Badanko	504 505 506 507 508	Gucchapali Pokharasale  Kalahandi Merghara Rajmoter  Golamunda Gandamer Kodobhata Deykote  Kendrapara Garadpur Bangalpur	492 493 509 510 511 512 513	Junagarh Naktiguda Karlamunda Pourkela Regeda Koksara Ampani Kasibahal  Marshaghai Bachharai & Baikunthanathpur	497 498 514 515 516 517 518	Kumbharbandh  Laxmanpur Remenda & Bhutia  M.Rampur Alatara Bomok Madanpur  Narla Godabandh Lakhguda  Rajkanika  Baghabuda & adj
480 481 482 483 484 499 500 501 502	Jamuapali Katapali ( Kukurjhangha) Marakuta Talpatia & Tangarpali  District Bhawanipatna Duarsuni & Beheraguda Goikela Kamthana(Balijore) Risigaon  Dharamgarh Badbasul  District Aul  Badanko Saliancha	504 505 506 507 508 525 526 527	Gucchapali Pokharasale  Kalahandi Merghara Rajmoter  Golamunda Gandamer Kodobhata Deykote  Kendrapara Garadpur  Bangalpur Kalabuda Nadiabarei	492 493 509 510 511 512 513	Junagarh Naktiguda Karlamunda Pourkela Regeda Koksara Ampani Kasibahal  Marshaghai Bachharai & Baikunthanathpur Gopei & Raichand	497 498 514 515 516 517 518	Kumbharbandh  Laxmanpur Remenda & Bhutia  M.Rampur Alatara Bomok Madanpur  Narla Godabandh Lakhguda  Rajkanika Baghabuda & adj  Rajnagar
480 481 482 483 484 499 500 501 502 503	Jamuapali Katapali ( Kukurjhangha) Marakuta Talpatia & Tangarpali  District Bhawanipatna Duarsuni & Beheraguda Goikela Kamthana(Balijore) Risigaon  Dharamgarh Badbasul  District Aul  Badanko Saliancha  Derabish	504 505 506 507 508	Gucchapali Pokharasale  Kalahandi Merghara Rajmoter  Golamunda Gandamer Kodobhata Deykote  Kendrapara Garadpur Bangalpur Kalabuda	509 510 511 512 513 530 531	Junagarh Naktiguda Karlamunda Pourkela Regeda Koksara Ampani Kasibahal  Marshaghai Bachharai & Baikunthanathpur Gopei & Raichand  Pattamundai	497 498 514 515 516 517 518	Kumbharbandh  Laxmanpur Remenda & Bhutia  M.Rampur Alatara Bomok Madanpur  Narla Godabandh Lakhguda  Rajkanika  Baghabuda & adj  Rajnagar Badanaukana & adj.
480 481 482 483 484 499 500 501 502 503 519 520	Jamuapali Katapali ( Kukurjhangha) Marakuta Talpatia & Tangarpali  District Bhawanipatna Duarsuni & Beheraguda Goikela Kamthana(Balijore) Risigaon  Dharamgarh Badbasul  District Aul  Badanko Saliancha  Derabish Chandol & Adj Villages	504 505 506 507 508 525 526 527	Gucchapali Pokharasale  Kalahandi Merghara Rajmoter  Golamunda Gandamer Kodobhata Deykote  Kendrapara Garadpur  Bangalpur Kalabuda Nadiabarei Patkura	509 510 511 512 513 530 531	Junagarh Naktiguda Karlamunda Pourkela Regeda Koksara Ampani Kasibahal  Marshaghai Bachharai & Baikunthanathpur Gopei & Raichand  Pattamundai Chandan Nagar & adj.	497 498 514 515 516 517 518 535	Kumbharbandh  Laxmanpur Remenda & Bhutia  M.Rampur Alatara Bomok Madanpur  Narla Godabandh Lakhguda  Rajkanika  Baghabuda & adj  Rajnagar Badanaukana & adj. Bhatapada & adj.
480 481 482 483 484 499 500 501 502 503 519 520 521 522	Jamuapali Katapali ( Kukurjhangha) Marakuta Talpatia & Tangarpali  District Bhawanipatna Duarsuni & Beheraguda Goikela Kamthana(Balijore) Risigaon  Dharamgarh Badbasul  District Aul  Badanko Saliancha  Derabish Chandol & Adj Villages Jaanrabarimul	504 505 506 507 508 525 526 527 528	Gucchapali Pokharasale  Kalahandi Merghara Rajmoter  Golamunda Gandamer Kodobhata Deykote  Kendrapara Garadpur Bangalpur Kalabuda Nadiabarei Patkura  Kendrapara	509 510 511 512 513 530 531 532 533	Junagarh Naktiguda Karlamunda Pourkela Regeda Koksara Ampani Kasibahal  Marshaghai Bachharai & Baikunthanathpur Gopei & Raichand  Pattamundai Chandan Nagar & adj. Damarpur	497 498 514 515 516 517 518 535 536 537 538	Kumbharbandh  Laxmanpur Remenda & Bhutia  M.Rampur Alatara Bomok Madanpur  Narla Godabandh Lakhguda  Rajkanika  Baghabuda & adj  Rajnagar Badanaukana & adj. Bhatapada & adj. Gopalpur & adj.
480 481 482 483 484 499 500 501 502 503 519 520 521 522 523	Jamuapali Katapali ( Kukurjhangha) Marakuta Talpatia & Tangarpali  District Bhawanipatna Duarsuni & Beheraguda Goikela Kamthana(Balijore) Risigaon  Dharamgarh Badbasul  District Aul  Badanko Saliancha  Derabish Chandol & Adj Villages Jaanrabarimul Naraharipur	504 505 506 507 508 525 526 527	Gucchapali Pokharasale  Kalahandi Merghara Rajmoter  Golamunda Gandamer Kodobhata Deykote  Kendrapara Garadpur  Bangalpur Kalabuda Nadiabarei Patkura	509 510 511 512 513 530 531	Junagarh Naktiguda Karlamunda Pourkela Regeda Koksara Ampani Kasibahal  Marshaghai Bachharai & Baikunthanathpur Gopei & Raichand  Pattamundai Chandan Nagar & adj.	497 498 514 515 516 517 518 535	Kumbharbandh  Laxmanpur Remenda & Bhutia  M.Rampur Alatara Bomok Madanpur  Narla Godabandh Lakhguda  Rajkanika  Baghabuda & adj  Rajnagar Badanaukana & adj. Bhatapada & adj.
480 481 482 483 484 499 500 501 502 503 519 520 521 522	Jamuapali Katapali ( Kukurjhangha) Marakuta Talpatia & Tangarpali  District Bhawanipatna Duarsuni & Beheraguda Goikela Kamthana(Balijore) Risigaon  Dharamgarh Badbasul  District Aul  Badanko Saliancha  Derabish Chandol & Adj Villages Jaanrabarimul	504 505 506 507 508 525 526 527 528	Gucchapali Pokharasale  Kalahandi Merghara Rajmoter  Golamunda Gandamer Kodobhata Deykote  Kendrapara Garadpur Bangalpur Kalabuda Nadiabarei Patkura  Kendrapara	509 510 511 512 513 530 531 532 533	Junagarh Naktiguda Karlamunda Pourkela Regeda Koksara Ampani Kasibahal  Marshaghai Bachharai & Baikunthanathpur Gopei & Raichand  Pattamundai Chandan Nagar & adj. Damarpur	497 498 514 515 516 517 518 535 536 537 538	Kumbharbandh  Laxmanpur Remenda & Bhutia  M.Rampur Alatara Bomok Madanpur  Narla Godabandh Lakhguda  Rajkanika  Baghabuda & adj  Rajnagar Badanaukana & adj. Bhatapada & adj. Gopalpur & adj.

451

Balia & adj.

Tirtol

District

Balikuda

Jagatsinghpur

Erasama

	District		Keonjhar				
	Anandapur	544	Bala	550	Purumunda		Jamudola
540	Kolimati	545	Karanjia	551	Basantpur	556	Jamudola
		546	Nisagadia				Sadar
	Bansapal	547	Rajia (Pt) & Dolita(Pt)		Harichandanpur	557	Naranpur & adj
541	Kumundi		Ghasipura	552	Badadumuria		
542	Kanjipani	548	Alati & its adj.	553	Bhagamunda		Saharpada
					Hatadihi	558	Udayapur
	Champua		Ghatagaon	554	Bancho		Telkoi
543	Badani	549	Kasibeda	555	Danar	559	Khuntapada
							_
	District		Khurda		Dl.,.l.,		T-4
	Balianta Badachhelipatna & its		Banapur		Bhubaneswar		Jatani
560	adj.	584	Bhapur	609	Kantabada	633	Madanpur (Chhanaghar
561	Bainchua & Bhelurihat	585	Dikhitipada	610	Paikarapur	634	Padanpur (Cimanagnar
			Godijhar		Tikarpada	635	Pradhan sahi
562	Benupur	586	Goradajhari	611	Bolagarh		
563	Brhamanasuanlo	587	3	<b>C10</b>		636	Badaraghunathpur
564	Budhapada	588	Khananta & its adj.	612	Arakhapalli	637	Jamukoli & its adj.
565	Janmejayapur	589	Nachuni	613	Asanpalli	638	Janala
566	Jhintisasan & its adj	590	Sanahantuada	614	Bhabanipur & its adj.	639	Kaimatia Patana
567	Kari ( Pariapatpur)	591	Trilochanpur	615	Fasioda (Tangi sahi)		
568	Prataprudrapur	592	Veteswar	616	Srichandanpur & its adj.		Khurda
569	Puranasasan			617	Chuda & its adj.	640	Chandaka & its adj.
570	Sarakana		Begunia	618	Dabarudhua & its adj.	641	Dhaulimuhan
			Siko (Chhima) & its				
571	Sudhasarangi	593	adj.	619	Kalanga	642	Mallipur
572	Alarpur	594	Akhupadar & its adj.	620	Nandapalli & adj.	643	Palatotapada
		595	Atri & adj.	621	Paikasahi & adj.		
		596	Badaberana				Tangi
	Balipatna	597	Baghamari		Chilika	644	Chhanagiri & its adj.
573	Athantara	598	Basudebapur & its adj.	622	Ankula	645	Kamaguru
574	Bhagalpur	599	Chandiapalla	623	Balinasi	646	Krupasindhupur
	<b>5</b> 1		•		Barunapada(Mansinghpur		• •
575	Biswanathpur & adj.	600	Godi & its adj.	624	)	647	Manapurpatna & its adj
576	Guapur & adj.	601	Goudiapada	625	Dhunala	648	Nirakarpur
577	Kulantragram	602	Hirapur	626	Hatabaradi & its adj.	649	Orada
578	Kurujipur & adj.	603	Khadipadar & its adj.	627	Kaithapala	650	Panaspurpatna & its adj
579	Narada	604	Kunjari	628	Kalakaleswar	651	Pariorada
580	Nariso	605	Manapurpatna & adj.	629	Kharibandha	652	Ratamati & its adj.
581	Pampalo	606	Radhakantapur	630	Putana	653	Ratanpur
582	Rajas	607	Routpada	631	Rahanbeli & its adj.	654	Singarama
583	Turintra & its adj.	608	Suanlo & its adj.	632	Rajendrapur	655	Tangi
303	rumita & its adj.	000	Suamo & no adj.	032	Rajonarapar	055	Tungi
	District		Koraput				
	Boipariguda	671	Kumuli	685	Dangarchinchi	698	Bhusangaguda & adj.
656	Chandrapada & adj.	672	Nuagam & adj.	686	Dhanpur	699	Ghumar
657	Dasamantpur & adj.	673	Pondasguda	687	Ekamba		
658	Doraguda & adj.	674	Ranaspur	688	Gadapadar		Lamtaput
659	Haladikund	675	Sarigiguda	689	Kaliagaon	700	Tusuba
660	Kenduguda & adj.	676	Sasahandi (Sasahabada)	690	Konga		
561	Mahuli	0.0	Susuriurur (Susuriususus)	691	Tankua		Laxmipur
			Dasamantapur	0/1	- 34444	701	Toyaput
	Borigumma	677	Podagada		Koraput	,01	Ισμαραί
562	_		-	602			Naravannatna
562	Benasur & adj.	678	Chikamba	692	Devighat(Deoghat)	700	Narayanpatna
563	Bijapur & adj.	679	Gadiaguda	693	Lankaput	702	Balipeta & adj.
664	Bodigam	680	Giriligumma		** · •		<b>T</b>
565	Gujuniguda	681	Mujanga		Kotpad		Pottangi
666	Gumuda	682	Murkar	694	Chandili	703	Kotia
667	Jujhari & adj.			695	Dhamanahandi		Semiliguda
	Kamara		Jeypore	696	Girla	704	Dalaiguda
668 669	Katharagada Konagam (Kanagam)	683	Anta		<b>Kundra</b> Bagderi	705	Gunthaput Khudi & Adj. Villages.

707 708	District		Malkangiri				
708	Kalimela		Korukonda		Malkangiri		Padia
	Manyamkonda & adj.	714	Chalanguda & adj.	718	Sindhirimala	724	MV-76
	Maranapally		0 3	719	Tamasa	725	Bapanapally & adj.
709	MPV-21 & Arunamal		Kudumuluguma			726	MPV-66
710	MPV-33	715	Maheswarpur & adj.		Mathili	727	MPV-79
711	MPV-83	716	MV 38	720	Ambaguda	728	MV 58
712	MV-67	717	Somanathpur	721	Chaulmendi & adj.	729	MV-96
/12	Khairput	/1/	Somanaciipui	722	Salimi	12)	IVI V - 20
713	_			723	Udulibeda & adj.		
/13	Khemaguru			123	Odunbeda & adj.		
	District		Mayurbhanj				
	Badasahi		Bisoi		Rairangpur		Samakhunta
730	Baincha	739	Luhakani	748	Guhaldangiri	759	Paikabasa
	Bahalda		Joshipur				
731	Jharadihi	740	Kaluakhaman		Raruan		Saraskana
				749	Baidyanath	760	Joka
	Bangriposti		Karanjia	750	Budamara		
732	Punasia & adj.	741	Batpalsa	751	Durdura		Sukruli
		742	Bala	752	Ghagarbeda	761	Tangia
	Baripada	743	Kerkera	753	Godapalsa	,01	1 migru
733	Budhikhamari	743	Puruna Baripada	754	Jhumkapal		Suliapada
734	Patharchakuli	744	i uruna Daripada	755	Narasandah	762	Kanimahhuli
134			Kuliana			762	
725	Betanati	745		756	Nuagaon	/03	Maghianitofa
735	Chachinapada	745	Kaubuda	757	Santabandha		
736	Tentuligaon		Kusumi				
		746	Hatabadra		Rasgobindapur		
	Bijatala			758	Chhatna		
737	Khanta		Morada				
738	Bijetola	747	Khuruntia				
	District		Nawarangpur				
			Kottagam & its adj.				
	Dabugam	770	Villages		Papadahandi		Tentulikhunti
764	Borigam	771	Motigam	778	Charmula	784	Kamta
765	Jabaguda		C	779	Semelaguda		
			Nabarangpur				Umerkote
	Jharigam	772	Bhatrasiuni		Raighar	785	Hirapur
766	Bakadabeda	773	Mantriguda	780	Gona	786	Karagam
767	Belgam	774	Sindhigam	781	Jalangpara	787	Mundibeda(Mendabeda)
768	Ekamba-B	774	Nandahandi	782	Kacharapara	788	Semela
/08	Ekalliba-B	775			•	/00	Semera
	***	775	Dhandra	783	Parichipara		
	Kosagumuda	776	Maliguda				
769	Bankuli	777	Podalguda				
769	District		Podalguda  Nayagarh				
769	District	777	Nayagarh	011	Jemadeipurpatna & its		Odogoon
	District  Bhapur	801	Nayagarh  Karadapada & its adj.	814	adj.	920	Odagaon
789	District  Bhapur Badasahara	777	Nayagarh	815	adj. Khamarisahi & its adj.	830	Darapada
789 790	District  Bhapur Badasahara Kainfulia	801	Nayagarh  Karadapada & its adj. Ostia	815 816	adj. Khamarisahi & its adj. Lathipada & its adj.	831	Darapada Gandhabaran
789	District  Bhapur Badasahara	801 802	Nayagarh  Karadapada & its adj. Ostia  Khandapada	815 816 817	adj. Khamarisahi & its adj. Lathipada & its adj. Nadiali & its adj	831 832	Darapada Gandhabaran Gotisahi
789 790	District  Bhapur  Badasahara  Kainfulia  Salapada	801 802 803	Nayagarh  Karadapada & its adj. Ostia  Khandapada Kunjabiharipur	815 816 817 818	adj. Khamarisahi & its adj. Lathipada & its adj. Nadiali & its adj Pratapprasad & its adj.	831 832 833	Darapada Gandhabaran Gotisahi Gunthasahi
789 790 791	District  Bhapur Badasahara Kainfulia Salapada  Dasapalla	801 802	Nayagarh  Karadapada & its adj. Ostia  Khandapada	815 816 817 818 819	adj. Khamarisahi & its adj. Lathipada & its adj. Nadiali & its adj Pratapprasad & its adj. Ratanpur	831 832 833 834	Darapada Gandhabaran Gotisahi Gunthasahi Komanda & Udayapur
789 790 791	District  Bhapur  Badasahara  Kainfulia Salapada  Dasapalla  Buguda	801 802 803	Nayagarh  Karadapada & its adj. Ostia  Khandapada  Kunjabiharipur	815 816 817 818	adj. Khamarisahi & its adj. Lathipada & its adj. Nadiali & its adj Pratapprasad & its adj.	831 832 833 834 835	Darapada Gandhabaran Gotisahi Gunthasahi Komanda & Udayapur Madangadia
789 790 791 792 793	District  Bhapur Badasahara Kainfulia Salapada  Dasapalla Buguda Banigochha	801 802 803	Nayagarh  Karadapada & its adj. Ostia  Khandapada Kunjabiharipur Singhapada  Nayagarh	815 816 817 818 819 820	adj. Khamarisahi & its adj. Lathipada & its adj. Nadiali & its adj Pratapprasad & its adj. Ratanpur	831 832 833 834 835 836	Darapada Gandhabaran Gotisahi Gunthasahi Komanda & Udayapur Madangadia Saradhapur
789 790 791	District  Bhapur  Badasahara  Kainfulia Salapada  Dasapalla  Buguda	801 802 803	Nayagarh  Karadapada & its adj. Ostia  Khandapada  Kunjabiharipur Singhapada	815 816 817 818 819	adj. Khamarisahi & its adj. Lathipada & its adj. Nadiali & its adj Pratapprasad & its adj. Ratanpur Tulasipur & its adj.	831 832 833 834 835	Darapada Gandhabaran Gotisahi Gunthasahi Komanda & Udayapur Madangadia
789 790 791 792 793	District  Bhapur Badasahara Kainfulia Salapada  Dasapalla Buguda Banigochha	801 802 803 804	Nayagarh  Karadapada & its adj. Ostia  Khandapada Kunjabiharipur Singhapada  Nayagarh	815 816 817 818 819 820	adj. Khamarisahi & its adj. Lathipada & its adj. Nadiali & its adj Pratapprasad & its adj. Ratanpur Tulasipur & its adj. Nuagaon	831 832 833 834 835 836	Darapada Gandhabaran Gotisahi Gunthasahi Komanda & Udayapur Madangadia Saradhapur
789 790 791 792 793 794 795	District  Bhapur Badasahara Kainfulia Salapada  Dasapalla Buguda Banigochha Bhogabadi Bhogara	801 802 803 804	Nayagarh  Karadapada & its adj. Ostia  Khandapada Kunjabiharipur Singhapada  Nayagarh Anandapalli & its adj. Baulasahi	815 816 817 818 819 820	adj. Khamarisahi & its adj. Lathipada & its adj. Nadiali & its adj Pratapprasad & its adj. Ratanpur Tulasipur & its adj. Nuagaon Badhulipur Chahali	831 832 833 834 835 836 837	Darapada Gandhabaran Gotisahi Gunthasahi Komanda & Udayapur Madangadia Saradhapur Solapata
789 790 791 792 793 794 795 796	District  Bhapur Badasahara Kainfulia Salapada  Dasapalla Buguda Banigochha Bhogabadi Bhogara Dihagaon	801 802 803 804 805 806 807	Nayagarh  Karadapada & its adj. Ostia  Khandapada Kunjabiharipur Singhapada  Nayagarh Anandapalli & its adj. Baulasahi Bhatasahi	815 816 817 818 819 820 821 822 823	adj. Khamarisahi & its adj. Lathipada & its adj. Nadiali & its adj Pratapprasad & its adj. Ratanpur Tulasipur & its adj. Nuagaon Badhulipur Chahali Durudura	831 832 833 834 835 836 837	Darapada Gandhabaran Gotisahi Gunthasahi Komanda & Udayapur Madangadia Saradhapur Solapata Sunamuhin
789 790 791 792 793 794 795 796 797	District  Bhapur Badasahara Kainfulia Salapada  Dasapalla Buguda Banigochha Bhogabadi Bhogara Dihagaon Dindabhuin	801 802 803 804 805 806 807 808	Nayagarh  Karadapada & its adj. Ostia  Khandapada Kunjabiharipur Singhapada  Nayagarh Anandapalli & its adj. Baulasahi Bhatasahi Champatipur	815 816 817 818 819 820 821 822 823 824	adj. Khamarisahi & its adj. Lathipada & its adj. Nadiali & its adj Pratapprasad & its adj. Ratanpur Tulasipur & its adj. Nuagaon Badhulipur Chahali Durudura Haripur	831 832 833 834 835 836 837 838	Darapada Gandhabaran Gotisahi Gunthasahi Komanda & Udayapur Madangadia Saradhapur Solapata Sunamuhin Ranapur
789 790 791 792 793 794 795 796	District  Bhapur Badasahara Kainfulia Salapada  Dasapalla Buguda Banigochha Bhogabadi Bhogara Dihagaon	801 802 803 804 805 806 807	Nayagarh  Karadapada & its adj. Ostia  Khandapada Kunjabiharipur Singhapada  Nayagarh Anandapalli & its adj. Baulasahi Bhatasahi Champatipur Dengaragodi	815 816 817 818 819 820 821 822 823	adj. Khamarisahi & its adj. Lathipada & its adj. Nadiali & its adj Pratapprasad & its adj. Ratanpur Tulasipur & its adj. Nuagaon Badhulipur Chahali Durudura	831 832 833 834 835 836 837	Darapada Gandhabaran Gotisahi Gunthasahi Komanda & Udayapur Madangadia Saradhapur Solapata Sunamuhin
789 790 791 792 793 794 795 796 797 798	District  Bhapur Badasahara Kainfulia Salapada  Dasapalla Buguda Banigochha Bhogabadi Bhogara Dihagaon Dindabhuin Kauda	801 802 803 804 805 806 807 808 809	Nayagarh  Karadapada & its adj. Ostia  Khandapada Kunjabiharipur Singhapada  Nayagarh Anandapalli & its adj. Baulasahi Bhatasahi Champatipur Dengaragodi Gambaharidihi & its	815 816 817 818 819 820 821 822 823 824 825	adj. Khamarisahi & its adj. Lathipada & its adj. Nadiali & its adj Pratapprasad & its adj. Ratanpur Tulasipur & its adj. Nuagaon Badhulipur Chahali Durudura Haripur Hatiasila	831 832 833 834 835 836 837 838	Darapada Gandhabaran Gotisahi Gunthasahi Komanda & Udayapur Madangadia Saradhapur Solapata Sunamuhin  Ranapur Khairapalli & adj.
789 790 791 792 793 794 795 796 797	District  Bhapur Badasahara Kainfulia Salapada  Dasapalla Buguda Banigochha Bhogabadi Bhogara Dihagaon Dindabhuin	801 802 803 804 805 806 807 808 809	Nayagarh  Karadapada & its adj. Ostia  Khandapada Kunjabiharipur Singhapada  Nayagarh Anandapalli & its adj. Baulasahi Bhatasahi Champatipur Dengaragodi Gambaharidihi & its adj.	815 816 817 818 819 820 821 822 823 824 825	adj. Khamarisahi & its adj. Lathipada & its adj. Nadiali & its adj Pratapprasad & its adj. Ratanpur Tulasipur & its adj. Nuagaon Badhulipur Chahali Durudura Haripur Hatiasila Jagannath Prasad	831 832 833 834 835 836 837 838	Darapada Gandhabaran Gotisahi Gunthasahi Komanda & Udayapur Madangadia Saradhapur Solapata Sunamuhin  Ranapur Khairapalli & adj.  Kotansila
789 790 791 792 793 794 795 796 797 798	District  Bhapur  Badasahara  Kainfulia Salapada  Dasapalla  Buguda Banigochha Bhogabadi Bhogara Dihagaon Dindabhuin Kauda  Poibadi	801 802 803 804 805 806 807 808 809 810 811	Nayagarh  Karadapada & its adj. Ostia  Khandapada Kunjabiharipur Singhapada  Nayagarh Anandapalli & its adj. Baulasahi Bhatasahi Champatipur Dengaragodi Gambaharidihi & its adj. Ghadual & its adj.	815 816 817 818 819 820 821 822 823 824 825	adj. Khamarisahi & its adj. Lathipada & its adj. Nadiali & its adj Pratapprasad & its adj. Ratanpur Tulasipur & its adj. Nuagaon Badhulipur Chahali Durudura Haripur Hatiasila  Jagannath Prasad Jagannathpur	831 832 833 834 835 836 837 838	Darapada Gandhabaran Gotisahi Gunthasahi Komanda & Udayapur Madangadia Saradhapur Solapata Sunamuhin  Ranapur Khairapalli & adj.
789 790 791 792 793 794 795 796 797 798	District  Bhapur Badasahara Kainfulia Salapada  Dasapalla Buguda Banigochha Bhogabadi Bhogara Dihagaon Dindabhuin Kauda	801 802 803 804 805 806 807 808 809	Nayagarh  Karadapada & its adj. Ostia  Khandapada Kunjabiharipur Singhapada  Nayagarh Anandapalli & its adj. Baulasahi Bhatasahi Champatipur Dengaragodi Gambaharidihi & its adj.	815 816 817 818 819 820 821 822 823 824 825	adj. Khamarisahi & its adj. Lathipada & its adj. Nadiali & its adj Pratapprasad & its adj. Ratanpur Tulasipur & its adj. Nuagaon Badhulipur Chahali Durudura Haripur Hatiasila Jagannath Prasad	831 832 833 834 835 836 837 838	Darapada Gandhabaran Gotisahi Gunthasahi Komanda & Udayapur Madangadia Saradhapur Solapata Sunamuhin  Ranapur Khairapalli & adj.  Kotansila

	District		Nuapada				
	D 1	0.42	Jhimisikhol		NT 1		a. n.
10	Boden	843	(Jhirinikhol)	0.45	Nuapada	0.46	Sinapalli
342	Dotto	844	Nimina & its adj.	845	Saipala	846	Kendumunda
	District		Phulbani				
	Chakapad		G.Udayagiri		Phiringia	860	Keredi
347	Arabaka	851	Gresingia	855	Bandhagada		
		852	Ratingia & Padikia	856	Dindragaon		Tikabali
	Daringibadi			857	Kasinipadar	861	Koinjhar
							Malerimaha &
348	Badabanga		Khajuripada	858	Kelapada	862	Damiguda
349	Danekabadi	853	Dutipada		Phulbani		
350	Kisubadi	854	Gudari	859	Alami		
	District		Puri				
	Astarang		Gop	876	Arakhakuda		Puri Sadar
363	Bandal	870	Tarokara			883	Basudevpur
					Nimapada	884	Biraharekrushnapur
					Khellar & its adj		
	Brahmagiri		Kakatpur	877	vill.(Rench Khellar)	885	Gopalpur & its adj.
061	Dhuhang	071	Dhanitri	070	Rench sasan & its adj.	007	Comingtheren
364	Bhubanpur	871	Dhanitri	878	vill.	886	Gopinathpur
365	Gadarodhanga		Vanas	879	Brahmakundi	887	Markandapur & its adj
366	Jagadala & Adj. Vill		<b>Kanas</b> Gopinathpur & Adj.		Pipili	888	Ola
367	Kapileswarpur	872	Vill	880	Nua Sasan	889	Samanga & its adj.
368	Ranapada	873	Karamala	881	Panidol	890	Uttarkana
300	Kanapaua	673	Krushnaprasad	001	i allidoi	891	Betal
	Delang	874	Gangadharpur		Puri	892	Kamasasan
869	Odalanga	875	Kamalasingh	882	Bedarpada	672	Kamasasan
307	Odaranga	015	Kamarasingn	862	Bedarpada		
	District		Rayagada				
	B.Cuttack		Gudari		K.Singhpur		Kolanara
393	Dukkum	896	Seriguda	900	Sunakhandi & Alginiguda	905	Kolanara ( Aug)
							Padmapur
	Bissamcuttack				Kashipur	906	Padmapur(Aug)
394	Bissam Cuttack ( Aug)		Gunupur	901	Kashipur ( Aug)		Ramanaguda
		897	Chalkhamba	902	Podapadi & Mundagaon	907	Ramanguda ( Aug)
	Chandrapur	898	Jagannathpur	903	Puhundi		Rayagada
895	Chandrapur ( Aug)	899	Puttasingi	904	Sankarada	908	Kereda
	District		Sambalpur				
	Bamra	917	Kardola		Kuchinda	930	Similipal
909	Baddumermunda	918	Sankarma	925	Ardabahal	931	Batgaon
910	Kechhupani		Jamankira	926	Bauriguda & adj.		C
911	Kinabaga	919	Dumermunda & adj.		3		Rairakhol
	· ·	920	Kenadhipa		Maneswar	932	Charmal
	Dhankauda		•	927	Gunderpur	933	Kadaligarh
912	Baijamunda		Jujumara	928	Themera		Ü
913	Basantapur	921	Bhandarimal	-			Rengali
914	Bisipali & adj	922	Giripalli			934	Nuapali & adj.
915	Gadamunda	923	Kabrapalli		Nakatideul	935	Ramachandranagar
916	Kalamati	924	Kansar	929	Sahebi	936	Rengloi
	District		Comonu				
	District P.M. pure		Sonepur	050	Chhakormal	059	Vumbharmunda
127	B.M.pur	044	Birmaharajpur	950		958	Kumbharmunda
937	Adal	944	Badkhamar Tebhapadar &	951	Kalapathar	959	Pua
938	Sangrampur	945	Amsarbhatta	952	Khaliapalli	960	Ranisarda
,50	Sangrampui	743	1 misarollatta	952 953	Khari	961	Singhari
	Diniko		Dungurinali	953 954	Mayurudan	901	Singuari
939	<b>Binika</b> Antarda	946	Dunguripali	954 955	-		Illunda
			Bankipali	933	Narayanpur	962	<b>Ullunda</b> Nimina
940	Bhandar	947	Cherupali		Tawaya		
941	Bisalpali	948	Digsira	056	Tarava	963	Panchamahal
942 943	Gullunda Mahulpali	0.40	Sonepur Daladi	956	Badabhainro		
	waniinali	949	Baladi	957	Charvata		

	District		Sundergarh				
	Balisankara		Hemgir		Lathikata	1000	Garvana
964	Birkaldihi	976	Chiletmunda	986	Balanda		
965	Kusumura	977	Gaikonpali(Topria)	987	Bhatatola		Sadar
966	Milenjore			988	Birida	1001	Ledhimong
967	Sapdagar		Koira	989	Chikatmati		
		978	K.Balang	990	Suidihi		Subdega
	Bargaon					1002	Deogaon
	Barangakachhar(Baragao						
968	nkachhar)		Kuarmunda		Lefripada	1003	Jaisar
969	Dandjamira	979	Raiboga	991	Dumabahal	1004	Tangargaon
970	Padampur			992	Kulabira		Sundergarh
971	Rungaon		Kutra	993	Sarafgarh	1005	Amasaranga
	Bisra	980	Budhakata		Nuagaon	1006	Gadiajore
972	Bhalulata(Station tola)	981	Gangajal	994	Jahartoli	1007	Salangabud
973	Bondamunda	982	Gyanpali	995	Karkatnasa	1008	Tilingapali
	Bonai	983	Jharbeda		Rajagangpur		
974	Kendrikela	984	Latalaga	996	Kukuda		
				997	Kunmur		Tangarpali
	Gurundia		Lahunipara	998	Alanda	1009	Gambharidihi
975	Sole	985	Kendudihi	999	Kutuniya	1010	Tumbapali

# **Budgetary Release and Utilization of Funds during 2007-08**

# **CSP Sector** (As on 31.3.2008)

(Rs. in lakhs)

Sl No	Head / Sub head	Budget	Budgetary release	Expenditure
NO		provision	reiease	
1	Installation of tube wells	1632.00	1632.00	1632.00
2	Installation of sanitary wells	480.00	480.00	480.00
3	Execution of drinking water sources for rural Primary schools under PM's announcement	-	-	-
4	Improvement of traditional drinking water sources under PM's announcement	-	-	-
5	Source sustainability measures - Ground water recharge pits	700.01	700.01	700.01
6	Source sustainability measures- Hydrofracturing	40.00	40.00	40.00
7	Laboratory equipment	150.00	150.00	150.00
8	Execution of PWS schemes (Continuing)	12109.44	12109.44	12109.44
9	Execution of Sub-Mission projects (PWS)	8755.24	8755.24	8755.24
10	Survey & Investigation	350.00	350.00	350.00
11	MIS & Computerization	100.00	56.99	56.99
12	Operation & Maintenance	631.95	631.95	631.95
13	Machinery & Equipments	50.00	50.00	50.00
14	New Projects	3071.38	3071.38	3071.38
15	Renovation	2000.00	2000.00	2000.00
16	Establishment	11.50	11.50	10.00
17	IEC Activities	126.14	126.14	126.14
18	Monitoring & Surveillance activities	65.20	65.20	65.20
19	HRD activities	172.66	172.66	172.66
20	Drought Extn. of riser pipes	591.25	591.25	591.25
	Others	156.00	156.00	156.00
	Total	31193.28	31150.27	31108.58

# **Budgetary Release and Utilization of Funds during 2007-08**

### **State MNP Sector**

(Rs. in lakhs)

Sl. No.	Head / Sub Head	<b>Budget Provision</b>	Budgetary release	Expenditure (Provisional)
State	Share - MNP			
1	Direction & Administration	2024.18	2024.18	1908.88
2	Inv. Unit Estt.			
3	M.Cell (MIS - OE OC)	36.00	36.00	36.00
4	M.Cell Estt.	11.50	11.50	10.00
5	Water Testing Lab. Equip	100.03	100.03	100.03
6	Advertisement & Publicity	1.00	1.00	1.00
7	Elect. Dues	50.00	50.00	50.00
8	Decretal dues	10.00	10.00	10.00
9	4059-Office Building	208.01	208.01	208.01
10	4216-Housing	46.00	46.00	46.00
	Total A			
PMG:	Y – DRINKING WATER SUPPLY			
1	Installation of TWs	2304.00	2304.00	2304.00
2	Improvement of Traditional. Sources	100.00	100.00	100.00
3	Sustainability measures:-			
	Rain Water Harvesting Structures	-	-	-
	Ground Water Recharge Pits	72.00	72.00	72.00
	Survey & Investigation	100.00	100.00	100.00
4	Installation of Sanitary well	120.00	120.00	120.00
5	4215-PWS- Submission	3599.19	3599.19	3599.19
6	4215-PWS – Ongoing	2549.44	2549.44	2549.44
7	Machinery & equipment	432.00	432.00	432.00
8	Operation & maintenance	326.74	326.74	326.74
9	Digging of tubewells	-	-	-
10	4215-New Projects	2262.97	2262.97	2262.97
	TOTAL			
	Grand Total	14353.06	14353.06	14236.26

# Status of drinking water sources & Sub-Mission Projects

Sl. No.	District	No. of	drinking	water s	ources existing	Status of Submission Projects			
		TW	SW	SS	Commissioned PWS	Projects	Projects Comm	Proj in prog	
1	Angul	9116	111		53	41	11	23	
2	Balasore	13068	27		104	100	31	21	
3	Bargarh	8133	19		125	73	5	28	
4	Bhadrak	9564	83		34	69	3	9	
5	Bolangir	9393	1		116	61	7	19	
6	Boudh	3889	92		10	55	1	4	
7	Cuttack	13318	14		141	152	15	17	
8	Deogarh	2949	102		15	51	3	7	
9	Dhenkanal	7231	70		48	60	11	18	
10	Gajapati	3132	1121	3	93	34	14	2	
11	Ganjam	15212	320		176	216	16	53	
12	Jagatsinghpur	9396	1		96	64	12	12	
13	Jajpur	9354	6		38	47	0	0	
14	Jharsuguda	3478	0		35	49	3	5	
15	Kalahandi	11069	404		52	26	0	6	
16	Kendrapara	11734	0		58	96	4	13	
17	Keonjhar	10215	841		52	50	7	1	
18	Khurda	10194	112		131	226	44	78	
19	Koraput	7619	1441	163	104	71	1	0	
20	Malkanagir	4866	338	5	54	41	2	0	
21	Mayurbhanj	14900	21		66	170	1	4	
22	Nawarangpur	8244	188		63	74	2	0	
23	Nayagarh	7682	321		91	150	27	64	
24	Nuapada	5165	123		32	68	2	15	
25	Phulbani	7329	1058		32	41	0	0	
26	Puri	11406	260		67	98	20	63	
27	Rayagada	6878	819	20	64	59	5	0	
28	Sambalpur	6696	79	-	63	55	7	15	
29	Sonepur	4287	3		46	28	0	17	
30	Sundergarh	11140	339		77	74	1	0	
	Total	256657	8314	191	2136	2399	255	494	

# **Drinking Water Supply Program 2008-09**

Sl. No.	District	Tube Wells/ Sanitary Wells & Tubewell for School	PWS
1	Angul	260	82
2	Balasore	380	77
3	Baragarh	340	80
4	Bhadrak	340	51
5	Bolangir	240	76
6	Boudh	160	39
7	Cuttack	380	87
8	Deogarh	160	28
9	Dhenkanal	260	64
10	Gajapati	240	30
11	Ganjam	540	85
12	Jagatsinghpur	260	51
13	Jajpur	300	61
14	Jharsuguda	200	31
15	Kalahandi	360	66
16	Kendrapara	280	75
17	Keonjhar	360	30
18	Khurda	300	101
19	Koraput	380	68
20	Malkangiri	240	69
21	Mayurbhanj	620	126
22	Nawarangpur	200	73
23	Nayagarh	300	110
24	Nuapada	260	87
25	Phulbani	340	60
26	Puri	320	80
27	Rayagada	320	60
28	Sambalpur	280	25
29	Sonepur	220	40
30	Sundergarh	440	90
	Total	9280	2002

# **Status of Swajaldhara Projects**

# YEAR WISE PHYSICAL PROGRESS, FUND RECEIVED AND EXPENDITURE INCURRED UNDER SWAJALDHARA AS ON 31.03.2008

(Rs. In lakh)

		Financia	l Progress						Physical	Progress					Physical Progress									
SL	Year	Gol Grant received during the year	Expenditure incurred	No. of Projects sanctioned during the year.				No. of Projects Completed during the year				No. of Projects under progress as on date												
24.			during the year		TW√SW4	Schools	Total	PWS	TW//SWx	Schools	Tetal	PWS	TW√SW <sub>4</sub>		Total									
1	2	3	4	5	6	7	8	9	10	- 11	12	13	14	15	16									
1	2002-2003	650.52	367.88	154	133	0	287	-	27		- 1													
2	2003-2004	594.43	388.92	115	119	82	316		2		-			-										
3	2004-2005	654.61	352.52	140	.112	23	275	25	110	23	158	384	254	82	72									
4	2005-2006	1355.45	488.93	303	182	112	597	30	161	35	226	657	275	159	109									
5	2006-2007	660.75	844.30					289	195	78	562	368	80	81	52									
6	2007-2008	0.00	802.60		+	+		130	40	47	217	238	40	34	31									
Total		3915.76	3245.15	712	546	217	1475	474	506	183	1163													

## **Status of Individual Household Latrines (IHL)**

Sl. No.	District	Total Target	During 2007-08	Cumulative Progress
1	ANGUL	186809	13483	34923
2	BALANGIR	342234	9117	50475
3	BALESWAR	384003	9323	221307
4	BARGARH	315882	22946	47738
5	BHADRAK	218481	7337	77850
6	BOUDH	92672	13089	18779
7	CUTTACK	364874	28167	82356
8	DEBAGARH	62958	4329	15222
9	DHENKANAL	190307	8947	38113
10	GAJAPATI	110192	5270	10943
11	GANJAM	451316	36531	175417
12	JAGATSINGHAPUR	212333	17647	55066
13	JAJAPUR	354399	17933	80042
14	JHARSUGUDA	67929	2853	9458
15	KALAHANDI	296373	22720	33221
16	KANDHAMAL	155540	8278	21885
17	KENDRAPARA	216192	4564	68564
18	KENDUJHAR	263448	17384	40142
19	KHORDHA	230593	7482	99785
20	KORAPUT	264201	13265	62270
21	MALKANGIRI	131708	11687	15791
22	MAYURBHANJ	562768	65256	107911
23	NABARANGAPUR	254495	10909	31395
24	NAYAGARH	207312	20401	63510
25	NUAPADA	128790	9908	13438
26	PURI	231132	28161	69375
27	RAYAGADA	212204	19511	29223
28	SAMBALPUR	148615	11774	32528
29	SONEPUR	107118	12518	22157
30	SUNDARGARH	291770	14167	126755
	GRAND TOTAL	7056648	474957	1755639

# **Status of School and Anganwadi Toilets**

Sl.	District		School Toile	ets	A	nganwadi To	oilets
No.		Total Target	<b>During</b> 2007-08	Cumulative Progress	Total Target	During 2007-08	Cumulative Progress
1	ANGUL	2040	1108	1518	795	150	377
2	BALANGIR	2400	764	1701	915	621	803
3	BALESWAR	3787	230	1700	1849	60	113
4	BARGARH	2393	1184	2136	361	35	385
5	BHADRAK	1855	163	949	1190	30	319
6	BOUDH	1033	527	713	258	166	241
7	CUTTACK	2426	855	1219	42	40	41
8	DEBAGARH	620	340	615	190	0	221
9	DHENKANAL	2065	715	1001	690	181	296
10	GAJAPATI	1438	250	619	630	217	456
11	GANJAM	4235	860	2110	2505	696	786
12	JAGATSINGHAPUR	2434	1004	1105	955	34	36
13	JAJAPUR	3414	475	1115	1355	29	30
14	JHARSUGUDA	811	329	786	433	207	431
15	KALAHANDI	2330	334	435	676	110	208
16	KANDHAMAL	1812	262	578	937	167	278
17	KENDRAPARA	2583	408	989	1064	0	0
18	KENDUJHAR	5428	580	1189	1590	103	546
19	KHORDHA	2431	312	1476	150	0	184
20	KORAPUT	2659	1105	1883	1130	289	619
21	MALKANGIRI	1650	214	549	534	138	252
22	MAYURBHANJ	4642	507	1202	1698	55	1560
23	NABARANGAPUR	1838	285	475	378	220	394
24	NAYAGARH	1993	232	1078	34	0	123
25	NUAPADA	941	522	624	585	374	523
26	PURI	2250	477	850	1130	57	85
27	RAYAGADA	2931	296	596	1001	84	108
28	SAMBALPUR	2217	566	1039	480	161	453
29	SONEPUR	1563	439	702	214	107	140
30	SUNDARGARH	2444	420	1945	1391	148	556
	GRAND TOTAL	70663	15763	32897	25160	4479	10564

# **Financial Progress under TSC**

(Rs. in lakhs)

			Release	Amount		]	Expenditure	e Amonun	
Sl.	District	(withi	in finance y		2008)		in finance y		
No.		Center	State	Comm	Total	Center	State	Comm	Total
1	ANGUL	336.06	105.63	32.5	474.29	177.30	57.31	32.5	267.11
2	BALESWAR	221.37	170.20	41.64	313.01	65.18	21.68	11.75	98.61
3	BARGARH	459.67	50.00	43.90	562.49	251.5	92.36	43.9	387.76
4	BHADRAK	0	146.61	23.82	44.46	80.18	27.17	18.44	125.79
5	BALANGIR	0	20.64	22.92	193.12	201.6	37.22	22.92	261.74
6	BOUDH	197.88		16.09	213.97	111.35	18.78	16.09	146.21
7	CUTTACK	0	86.00	0	86.00	401.24	56.78	0	458.01
8	DEBAGARH	0	46.46	0	56.46	46.68	17.48	4.32	68.48
9	DHENKANAL	0	86.00	0	86.00	103.82	36.86	27.07	167.75
10	GAJAPATI	220.37	50.00	15.00	285.37	138.93	51.13	15.00	205.07
11	GANJAM	0	171.00	102.53	273.53	441.12	145.66	102.53	689.31
12	JAGATSINGHAPUR	0	149.56	2.44	127.00	164.78	40.77	2.44	207.99
13	JAJAPUR	488.07		42.79	530.86	141.9	1.88	42.79	186.57
14	JHARSUGUDA	0	39.79	8.21	200.35	125.59	22.31	0.52	148.42
15	KALAHANDI	0		0	0	130.78	39.45	0	170.23
16	KANDHAMAL	338.09		0	338.09	145.41	0.98	0	146.39
17	KENDRAPARA	0	54.01	0	55	102.01	18.64	0	120.66
18	KENDUJHAR	0		59.43	59.43	199.66	42.01	58.65	300.32
19	KHORDHA	646.39	31.25	18.94	696.58	145.26	31.23	18.94	195.43
20	KORAPUT	0	97.10	51.33	148.43	231.07	83.38	39.13	353.58
21	MALKANGIRI	305.71	50.00	51.48	861.07	87.96	49.78	49.76	187.5
22	MAYURBHANJ	928.15	52.90	100.28	1038.79	446.56	155.46	100.28	702.3
23	NUAPADA	274.88		21.63	296.51	161.96	43.98	21.63	227.56
24	NABARANGAPUR	403.33	60.80	0	403.33	14.17	4.04	0	18.21
25	NAYAGARH	0		62.65	123.45	212.67	82.42	62.65	357.74
26	PURI	0	181.00	90.48	271.48	348.75	129.92	90.48	569.16
27	RAYAGADA	479.58	50.00	26.79	506.37	108.4	29.49	28.36	166.25
28	SAMBALPUR	301.90		30.06	331.96	175.04	0	30.06	205.10
29	SONEPUR	256.95		35.62	292.57	120.86	23.52	20.77	165.15
30	SUNDARGARH	0	100.95	38.46	239.4	212.59	75.54	40.61	328.74
	Total	5858.40	1799.90	938.99	9109.37	5294.31	1437.23	901.59	7633.12

### **Submission of UC in respect of Central Assistance Received, Rural Development Department**

	Name of the Scheme	UC pending	C.A.	UC furnis	shed during	1.4.07 to	Balance UC	Balance UC	Total UC
		as on 1.4.07	received		28.2.07		to be	to be	pending as
		against C.A.	during				furnished	furnished	on 1.3.08
		received up	1.4.07 to				out of Col.2	out of Col.3	(7+8)
		to 31.3.07	28.2.08				(2-4)	(3-5)	, ,
	1	2	3	4	5	6	7	8	9
I	СР								
II	CSP								
(a)	ARWSP, Normal	8556.40	12953.20	8556.40	8190.88	16747.28		4762.32	4762.32
(b)	ARWSP, Drought	591.75					591.75		
(c)	ARWSP PM Announcement								
(d)	M&I Unit Estt.								
(e)	MIS & Computerisation	56.99					56.99		56.99
(f)	Dist. Lab. Buldg &								
	Equipment*								
(g)	ARWSP- Submission	1747.22	10064.00	813.20		813.20	934.02	10064.00	10998.02
	Programme for Water Quality								
(h)	Water Quality Monitoring and	65.20						65.20	65.20
	Surveillance Programme								
	(NRDWQM&SP) Monitoring								
	& Surveillance Activities								
	Total CSP	11017.56	23017.20	9369.30	8190.88	17560.48	1582.76	14891.52	15882.53
III	State Plan								
(a)	KBK-RLTAP (RWSS)								
(b)	KBK-RLTAP (RW)								
(c)	PMGY- Drinking Water								
	Total SP	0.00	0.00	0.00	0.00	0.00	0.00	0.00	0.00
IV	Non-Plan								
(a)	CRF/NCCF(RWSS)	1334.86	613.76	1294.29	0.00	1294.29	40.57	613.76	654.33
(b)	CRF/NCCF (RW)								
	Total NP (CRF/NCC)								
	G.Total	12352.42	23630.96	10663.89	8190.88	18854.77	1623.33	15505.28	18636.86

## **Districtwise Abstract of Plan funds (SP + CSP)**

(Rs. in lakh)

Sl.	District	RW	RW	SS	TSC	Total
No.			SP	CSP		
1	Angul	207.00	307.93	940.19	54.66	1509.78
2	Balasore	352.75	520.11	1323.33	82.42	2278.61
3	Bargarh	4.00	495.17	1183.10	68.72	1750.99
4	Bhadrak	418.00	364.75	968.95	76.99	1828.69
5	Bolangir	263.00	404.82	1080.85	54.20	1802.87
6	Boudh	0.00	159.14	456.73	33.34	649.21
7	Cuttack	595.00	733.59	1706.15	77.65	3112.39
8	Deogarh	143.00	224.50	542.46	22.86	932.82
9	Dhenkanal	737.00	430.52	1153.08	59.36	2379.96
10	Gajpati	103.00	258.06	543.76	37.38	942.20
11	Ganjam	476.75	791.82	2163.14	123.59	3555.30
12	Jagatsinghpur	305.00	527.12	1302.19	51.34	2185.65
13	Jajpur	443.00	474.52	1166.76	85.64	2169.92
14	Jharsuguda	2.00	170.38	557.98	21.70	752.06
15	Kalahandi	264.00	417.73	959.08	84.53	1725.34
16	Kendrapara	91.00	427.36	1006.63	60.22	1585.21
17	Keonjhar	13.00	474.37	1028.41	114.09	1629.87
18	Khurda	66.00	803.13	2260.54	62.68	3192.35
19	Koraput	124.00	425.27	1067.07	91.85	1708.19
20	Malkangiri	63.00	289.57	701.73	47.37	1101.67
21	Mayurbhanj	574.50	935.66	2122.34	153.81	3786.31
22	Nawarangpur	83.64	401.93	937.73	67.55	1490.85
23	Nayagarh	79.00	570.00	1952.95	64.45	2666.40
24	Nuapada	134.36	232.63	572.56	45.33	984.88
25	Phulbani	342.00	439.92	998.60	51.14	1831.66
26	Puri	157.00	739.67	1858.30	79.49	2834.46
27	Rayagada	218.00	471.66	1047.20	69.55	1806.41
28	Sambalpur	290.25	448.79	909.56	49.35	1697.95
29	Sonepur	431.25	177.38	523.12	41.40	1173.15
30	Sundergarh	62.00	548.60	1251.56	67.36	1929.52
	Lump	457.50				457.50
	TOTAL	7500.00	13666.10	34286.07	2000.02	57452.19

# District-wise Distribution (State Plan) - RWSS

										(Rs.	in lakhs)
Sl. No	District	Spot Sources	PWS schemes	Sub Mission PWS	Sustainab ility measures	Survey & Inv.	O&M	Building (Non- Resi)	Building (Res.)	Lab. Infrst	Total
								, i			
1	Angul	31.05	137.65	65.00	20.00	2.56	26.85	15.00	6.00	3.82	307.93
2	Balasore	93.69	205.77	117.29	30.67	3.36	49.60	0.00	14.00	5.73	520.11
3	Bargarh	68.76	206.47	82.00	30.67	3.84	52.70	15.00	30.00	5.73	495.17
4	Bhadrak	102.28	120.44	58.97	18.00	2.24	30.48	15.00	14.00	3.34	364.75
5	Bolangir	35.24	222.92	28.01	35.65	4.48	57.83	4.00	10.00	6.69	404.82
6	Boudh	27.18	51.62	14.89	8.00	0.96	17.06	23.00	15.00	1.43	159.14
7	Cuttack	147.30	240.89	207.61	35.68	4.48	60.94	16.00	14.00	6.69	733.59
8	Deogarh	43.62	51.62	16.81	8.00	0.96	17.06	55.00	30.00	1.43	224.50
9	Dhenkanal	73.71	137.65	147.93	20.00	2.56	26.85	12.00	6.00	3.82	430.52
10	Gajpati	15.26	138.41	0.00	18.00	2.24	39.81	29.00	12.00	3.34	258.06
11	Ganjam	122.81	360.59	102.28	56.00	7.04	81.60	21.00	30.00	10.50	791.82
12	Jagatsinghpur	147.41	137.65	169.96	20.00	2.56	26.72	10.00	9.00	3.82	527.12
13	Jajpur	115.61	168.29	108.95	25.47	3.20	38.22	10.00	0.00	4.78	474.52
14	Jharsuguda	12.89	86.04	18.56	12.67	1.60	22.22	4.00	10.00	2.40	170.38
15	Kalahandi	60.27	223.70	1.67	33.33	4.16	58.39	15.00	15.00	6.21	417.73
16	Kendrapara	125.92	154.86	63.93	22.93	2.88	32.54	15.00	5.00	4.30	427.36
17	Keonjhar	111.95	223.70	5.09	33.33	4.16	73.93	0.00	16.00	6.21	474.37
18	Khurda	66.83	172.06	397.71	25.33	3.20	38.22	85.00	10.00	4.78	803.13
19	Koraput	20.09	240.90	18.86	35.67	4.48	79.58	9.00	10.00	6.69	425.27
20	Malkangiri	66.94	124.21	6.03	18.00	2.24	39.81	15.00	14.00	3.34	289.57
21	Mayurbhanj	130.43	447.36	41.96	66.34	8.32	147.82	40.00	41.00	12.43	935.66
22	Nawarangpur	110.99	172.06	3.70	25.33	3.20	56.87	15.00	10.00	4.78	401.93
23	Nayagarh	106.15	137.65	252.97	20.00	2.56	26.85	12.00	8.00	3.82	570.00
24	Nuapada	18.48	86.04	34.22	12.67	1.60	22.22	35.00	20.00	2.40	232.63
25	Phulbani	55.55	209.89	0.00	30.67	3.84	68.24	56.00	10.00	5.73	439.92
26	Puri	128.07	189.26	316.34	28.00	3.52	53.23	10.00	6.00	5.25	739.67
27	Rayagada	87.67	189.28	27.39	28.00	3.52	62.55	58.00	10.00	5.25	471.66
28	Sambalpur	136.34	154.86	36.51	22.93	2.88	44.97	16.00	30.00	4.30	448.79
29	Sonepur	7.31	103.25	0.00	15.33	1.92	24.70	12.00	10.00	2.87	177.38
30	Sundergarh	40.20	292.51	29.36	43.33	5.44	96.64	18.00	15.00	8.12	548.60
	TAL	2310.00	5387.60	2374.00	800.00	100.00	1474.50	640.00	430.00		13666.10

## **District-wise Distribution (C.S.P.) - RWSS**

								(F	Rs. in lakh)
Sl. No.	District	Outlay for spot sources	Rain water Harv structure, Hydrofracturing & Ground	Survey & Inv.	PWS schemes	Sub Mission PWS	O&M	Lab. Infrast ructure	Total
			water recharge						
1	Angul	31.59	pit 38.22	12.75	286.89	496.03	68.35	6.37	940.19
2	Balasore	66.81	57.32	12.73	430.33	637.69	102.52	9.55	1323.33
3	Bargarh	49.47	57.32	19.11	430.33	514.80	102.52	9.55	1183.10
4	Baripada	104.49	124.20	41.40	932.38	677.39	222.08	20.70	2122.64
5	Bhadrak	73.44	33.44	11.15	251.02	534.54	59.80	5.56	968.95
6	Bolangir	24.48	66.88	22.29	502.05	334.44	119.56	11.15	1080.85
7	Boudh	25.53	14.33	4.78	107.58	276.49	25.63	2.39	456.73
8	Cuttack	111.84	66.88	22.29	502.05	872.38	119.56	11.15	1706.15
9	Deogarh	38.40	14.33	4.78	107.58	349.35	25.63	2.39	542.46
10	Dhenkanal	54.03	38.22	12.74	286.89	686.49	68.35	6.37	1153.08
11	Gajpati	24.63	33.44	11.15	251.02	158.15	59.80	5.57	543.76
12	Ganjam	92.49	105.10	35.04	788.94	936.09	187.96	17.52	2163.14
13	Jagatsinghpur	104.55	38.22	12.74	286.89	785.27	68.16	6.37	1302.19
14	Jajpur	82.11	47.77	15.92	358.61	568.95	85.44	7.96	1166.76
15	Jharsuguda	9.18	23.89	7.96	179.30	290.95	42.72	3.98	557.98
16	Kalahandi	86.25	62.10	20.70	466.19	202.42	111.07	10.35	959.08
17	Kendrapara	90.78	42.99	14.33	322.75	451.72	76.89	7.17	1006.63
18	Keonjhar	91.74	62.10	20.70	466.19	266.26	111.07	10.35	1028.41
19	Khurda	52.08	47.77	15.92	358.61	1692.76	85.44	7.96	2260.54
20	Koraput	30.72	66.88	22.29	502.05	314.42	119.56	11.15	1067.07
21	Malkangiri	71.52	33.44	11.15	251.02	269.23	59.80	5.57	701.73
22	Nawarangpur	110.04	47.77	15.92	358.61	311.99	85.44	7.96	937.73
23	Nayagarh	86.01	38.22	12.74	286.89	1454.38	68.35	6.37	1952.95
24	Nuapada	12.75	23.89	7.96	179.30	301.96	42.72	3.98	572.56
25	Phulbani	88.59	57.32	19.11	430.33	291.18	102.52	9.55	998.60
26	Puri	112.62	52.55	17.50	394.47	1178.42	93.98	8.76	1858.30
27	Rayagada	97.86	52.55	17.52	394.47	382.06	93.98	8.76	1047.20
28	Sambalpur	107.07	42.99	14.33	322.75	338.36	76.89	7.17	909.56
29 30	Sonepur	5.10	28.66	9.55	215.16	208.74	51.12	4.78	523.12
30	Sundergarh TOTAL	34.83 <b>1971.00</b>	81.21 <b>1500.00</b>	27.07 <b>500.00</b>	609.63 <b>11260.27</b>	340.09 <b>16123.00</b>	145.19 <b>2682.10</b>	13.54 <b>250.00</b>	1251.56 <b>34286.37</b>
	IUIAL	19/1.00	1200.00	500.00	11400.47	10123.00	2002.10	<b>450.00</b>	34400.37

# Districtwise Distribution (State Plan) - RW

(Rs. in lakh)

Sl	District		R.	I.D.F. Schen	ne			R	LTAP Scl		(S. in takn)
No.		TASP	SCP-SC	Other Expr.	Total	Total No. of projects	TASP	SCP- SC	Other Expr.	Total	Total No. of projects
1	2	3	4	5	6	7	8	9	10	11	12
1	Angul		21.00	186.00	207.00	5				0	
2	Bargarh		1.00	3.00	4.00	4				0	
3	Bhadrak		1.00	417.00	418.00	10				0	
4	Cuttack		70.00	525.00	595.00	13				0	
5	Gajapati	101.00	1.00	1.00	103.00	5				0	
6	Ganjam		168.75	308.00	476.75	13				0	
7	Jagatsinghpur		301.00	4.00	305.00	5				0	
8	Jajpur		76.00	367.00	443.00	12				0	
9	Kalahandi	2.00	42.00	160.00	204.00	10		25.00	35.00	60	4
10	Kandhamal	61.00	281.00		342.00	10				0	
11	Khurda		62.00	4.00	66.00	6				0	
12	Malkanagiri	2.00	31.00		33.00	4		30.00		30	2
13	Nayagarh	20.00	57.00	2.00	79.00	6				0	
14	Nuapada		86.00	7.00	93.00	4			41.36	41.36	2
15	Sambalpur	49.00	9.25	232.00	290.25	8				0	
16	Deogarh	36.00		107.00	143.00	6				0	
17	Keonjhar	11.00		2.00	13.00	4				0	
18	Koraput	34.00			34.00	5	90.00			90	4
19	Mayurbhanj	574.50			574.50	11				0	
20	Nawarangpur	45.00			45.00	4	23.64		15.00	38.64	2
21	Rayagada	178.00			178.00	4	40.00			40	2
22	Sundergarh	62.00			62.00	4				0	
23	Balasore			352.75	352.75	5				0	
24	Bolangir			198.00	198.00	9		10.00	55.00	65	4
25	Boudh				0.00					0	
26	Dhenkanal			737.00	737.00	15				0	
27	Jharsuguda			2.00	2.00	2				0	
28	Kendrapara			91.00	91.00	8				0	
29	Puri			157.00	157.00	7				0	
30	Sonepur			396.25	396.25	6			35.00	35	2
	Lump	457.50			457.50					0	
	Total	1633.00	1208.00	4259.00	7100.00	205	153.64	65.00	181.36	400.00	22

# Districtwise proposed outlays under District Sector Schemes for Annual Plan 2008-09 (Rural Sanitation)

	(Rs. in lakh)									
SI.	Name of th	SP/SS	CP/CS of		<u> </u>	tlays (2007-12	<u> </u>			
No.	Dist.	of CSP	CSP		out of		SP out of			
				Col.3	Col.4	Col.3	Col.4			
1	2	3	4	5	6	7	8			
1	Angul	54.66	566.82	12.30	66.15	8.88	97.49			
2	Balasore	82.42	858.19	18.54	177.04	13.39	145.21			
3	Bargarh	68.72	726.40	15.46	81.94	11.17	136.85			
4	Bhadrak	76.99	799.56	17.32	154.80	12.51	154.88			
5	Bolangir	54.20	559.38	12.19	10.52	8.81	120.27			
6	Boudh	33.34	350.64	7.50	43.72	5.42	76.72			
7	Cuttack	77.65	810.00	17.47	28.92	12.62	154.55			
8	Deogarh	22.86	244.53	5.14	82.16	3.71	37.58			
9	Dhenkanal	59.36	617.81	13.36	79.02	9.65	114.23			
10	Gajapati	37.38	388.03	8.41	197.04	6.07	29.10			
11	Ganjam	123.59	1267.61	27.81	36.51	20.08	235.39			
12	Jagatsinghpur	51.34	524.21	11.55	4.30	8.34	110.35			
13	Jajpur	85.64	878.15	19.27	68.14	13.92	201.89			
14	Jharsuguda	21.70	226.58	4.88	71.01	3.53	38.68			
15	Kalahandi	84.53	881.90	19.02	252.67	13.74	155.83			
16	Kandhamal	51.14	524.96	11.51	272.77	8.31	88.67			
17	Kendrapara	60.22	616.85	13.55	3.21	9.79	126.58			
18	Keonjhar	114.09	1146.77	25.67	510.31	18.54	133.26			
19	Khurda	62.68	646.39	14.10	33.48	10.19	87.52			
20	Koraput	91.85	948.74	20.67	470.77	14.93	123.72			
21	Malkangiri	47.37	492.04	10.66	282.58	7.70	105.05			
22	Mayurbhanj	153.81	1577.00	34.61	892.58	24.99	121.11			
23	Nawarangpur	67.55	698.71	15.20	384.50	10.98	98.52			
24	Nayagarh	64.45	671.91	14.50	39.51	10.47	94.34			
25	Nuapada	45.33	480.49	10.20	166.78	7.37	65.44			
26	Puri	79.49	829.99	17.89	2.49	12.92	151.31			
27	Rayagada	69.55	716.37	15.65	399.45	11.30	99.72			
28	Sambalpur	49.35	507.87	11.10	175.21	8.02	86.54			
29	Subarnapur	41.40	429.58	9.31	42.01	6.73	101.47			
30	Sundergarh	67.36	689.03	15.16	345.82	10.95	59.39			
	Total	2000.00	20676.52	450.00	5375.41	325.00	3351.64			

# Telephone Numbers RURAL DEVELOPMENT DEPARTMENT

Sl. No.	Name	Office		Res	Mobile / E-mail
1	Sri Biswabhusan Harichandan, Hon'ble Minister, Rural Development	2322178	2536962	2536652	
2	Sri Surendra Nath Tripathi, IAS, Commissioner-Cum-Secretary	2322698	2536740	2394661 2536502	rdsec@ori.nic.in 9937255500
3	CTM. Suguna, IAS Special Secretary	2531690	2322708		
4	Sri V. V. Yadav, IAS, Additional Secretary	2392261		3246379	9437352995
5	F.A.	2322701	2392465		
6	Sri N. Mishra, A.F.A.	2322707	2421051		
7	Sri B. Mishra, Joint Secretary	2322702	2393262		
8	Sri C. R. Mohanty, Under Secretary	2322703			

### RURAL WORKS : OFFICE OF THE CHIEF ENGINEER, RURLA WORKS

Sl. No.	Name & Designation	Office	Res	Mobile
1	Sri P. K. Pradhan, Chief Engineer, RW-I	2392776	2547011	9437366172
2.	Sri Jagannath Patel, Chief Engineer, RW-II	2392916		9437121246
3.	Sri Bansidhar Behera, Chief Engineer, RW-III	2393418	2352780	9437126327
4.	Sri B. Bal, Superintending Engineer (P&D)	2394688		9937150015
5.	Superintending Engineer (SQC) ADB	6538541	5538541	
6.	Sri P. Panda (I/C), Superintending Engineer, PMGSY	2536928		9437068049
7.	Sri P. Panda (I/C),SE (SQC), ADB	6538541		9437068049
8.	Asst. to Chief Engineer-I	2391928		
9.	Sri H. K. Dutta, Asst. to Chief Engineer – II	2393617	2565223	9437283401
10.	Sri S. K. Mohanty, Executive Engineer Engineer – II	23964 17		9437255729
11.	Sri G. Prasad, Executive Engineer -III, PMGSY	2536928		9437004444
12.	Executive Engineer - IV	5538541		
13.	Sri M. R. Naik, A.O.	2394924		9437092628
14.	Sri A. Mishra, Asst. Engineer			9861342574
15.	Sri C. B. Das, Assistant Engineer			9437229256
16.	Sri A. K. Mohapatra,			9437179025
	Assistant Engineer			
17.	Sri P. C. Behera, S.O. (Estt.)			9437305233
18.	Sri Rabi Das		2565532	9437282615
19.	B. C. Sahoo, P.A. to Chief Enigneer – II	2392964		

Executive Engineer, Rural Works

Sl.	Division	Executive	STD	Office	Res	Mobile	E-mail
<b>No.</b> 1.	Anandapur	Engineer Rashmi Ranjan	956731	220387		9437172735	annuana@ani nia in
1.	Anandapur	Ray	930/31	220387		943/1/2/33	eerwana@ori.nic.in
2.	Angul	A. Ku. Pradhan	956764	237092	236629	9437090608	eerwang@ori.ni.in
3.	Balasore - I	R. N. Mishra	956782	262723	262588	9437301881	eerwbal@ori.nic.in
4.	Balasore – II	H. Acharya				9861017963	
5.	Baragarh – I	Chandeswar	956646	230137	230096	9437116077	eerwbgh@ori.nic.in
		Behera					
6.	Baragarh-II	P. Dehuri				9437495298	
7	(Padmapur)	77 TZ G	05.6702	260207	252675	0.427200221	1 10 111
7. 8.	Baripada Bhadrak – I	Y. K. Sarangi S. Behera	956792 956784	260207 250251	252675 243048	9437380331 9437265058	eerwbpd@ori.nic.in eerwbdk@ori.nic.in
8. 9.	Bhadrak – II	R. C. Behera	956784	250251	243048	9437265058	eerwbak@on.mc.m
10.	Bhawanipatna	D. P. Mishra	956670	230656	230574	9937016236	eerwbha@ori.nic.in
11.	Bhubaneswar	P. K. Patra	95674	2301787	230374	9861119364	eerwbhu@ori.nic.in
12.	Bolangir	P. K. Senapati	956652	232862	232436	9938424035	eerwbol@ori.nic.in
13.	Boudh	S. N. Behera (I/C)	70000			9437150209	
14.	Cuttack – I	T. Debta	95671	2440662		9437066663	eerwctc@ori.nic.in
15.	Cuttack – II	S. K. Routray				9437004848	
16.	Deogarh	R. G. Baliveda	956641	226238		9437038326	Eerwdeo@ori.nic.in
17.	Dharmagarh	B. Prusty	956672	242765		9938630040	eerwdha@ori.nic.in
18.	Dhenkanal-I	Anadi Ch. Sahoo	956762	226706	224535	9437191122	eerwdhe@ori.nic.in
19.	Dhenkanal-II	Anadi Ch. Sahoo	956762	226706	224535	9437191122	
20.	Gajapati	R. K. Moharana	956815	222303	222451		eerwgaj@ori.nic.in
21.	Ganjam-I	K.B.N. Patra	95680	2291405	2206847	9437212847	Eerwga1@ori.nic.in
22.	Ganjam-II	R. K. Nayak	95680	2404096	22224	9437154926	Eerwga2@ori.nic.in
23.	Jagatsinghpur	S. K. Panda	956724	221779	222224	9437161627	eerwjag@ori.nic.in
24.	Jajpur – I	S. K. Samal	956728	222059		9437085047	eerwjaj@ori.nic.in
25.	Jajpur – II	Panchanan Behera	956728	274243	260225	9437001496	7 0 1 1 1
26.	Jaleswar	G. R. Beura Sreepati Panda	956781	237908	269235	9437105035	eerwjha@ori.nic.in
27. 28.	Jharsuguda Karanjia	S. N. Mahanty	956796	221755	2420674	9437254147 9437162829	eerwjha@ori.nic.in eerwkar@ori.nic.in
29.	Karanjia Kendrapara-I	D. P. Das	956727	230096	232656	9437034321	Eerwke1@ori.nic.in
30.	Kendrapara-II	S. R. Nayak	956727	230428	232030	9437365602	Eerwke2@ori.nic.in
31.	Kendrapara-II Keonjhar – I	T. R. Parida	956766	253105		94370030159	eerwkeo@ori.nic.in
51.	1100iijiiui 1	1. It. I urruu	250700	233103		937245791	cor wico c orrano.m
32.	Keonjhar – II	P. K. Pradhan					
33.	Koraput	Jagannath Mohini	956852	251263	251327	9437649498	Eerwkor@ori.nic.in
34.	Malkangiri-I	M. Hussain	956861	231450	230204	9437037861	eerwmal@ori.nic.in
35.	Malkangiri-II	M. Hussain(I/C)			230204	9437037861	
36.	Nawarangpur-I	Homesingh Majhi	956858	222023	222103	9437071759	eerwnab@ori.nic.in
37.	Nawarangpur-II	Rabindra Rout				9437835254	
38.	Nayagarh	C. R. Pattanaik	956753	252049		9437029692	eerwnay@ori.nic.in
39.	Nimapada	A.U.N. Subudhi	956758	250838	252222	9437269472	eerwnim@ori.nic.in
40.	Nuapada	P. K. Panda	956678	223083	252239	9437162854	eerwnua@ori.nic.in
41.	Phulbani Puri	S. N. Behera	956842	253708 222092	253734	9437150209 9437010348	eerwphy@ori.nic.in
42. 43.	Rayagada	S. Chakraborty L. N. Nayak	956752 956856	222188		99375929369	eerwpur@ori.nic.in
43.	Kayagaua	L. IN. INAYAK	220030	222100		438223933	eerwray@ori.nic.in
44.	Rairangpur	S. N. Mohanty				9437162829	
45.	Sambalpur	Damodar Sahoo	95663	2401850	2548799	9437283467	eerwsam@ori.nic.in
46.	Sonepur	B. Sahoo	956654	221436	20.0777	9437891767	eerwson@ori.nic.in
47.	Sunabeda	M. M. Achari	956853	221521		9437066643	eerwsnb@ori.nic.in
48.	Sundargarh – I	B. K. Das	95662	2272280			eerwsnd@ori.nic.in
49.	Sundargarh – II		95662			9437088901	
50.	Titlagarh	Albert Ekka				9437082837	eerwtit@ori.nic.in
51.	S.E. Electrical, BBSR	B. Bal (I/C)	95674	2545794		9937150015	
52.	E.E. Electrical, BBSR	A. K. Sastri	95674	2301829	2720667	9437203866	
53.	S. E. (PH), BBSR	P. Panda	95674	2543792	2434936	9437058049	
53	E.E. (PH), BBSR	P. K. Swain	95674	2301801	2503676	9437044997	
54.	E.E.(Mech), BBSR	Bhabani Ch. Das	95674	2301350		9437294759	

#### TELEPHONE NUMBER OF RWSS ORGANISATION


SI.No	Name	Designation	Office	Residence	Mobile Number
1	Sri P.K.Panigrahi, Type-VI,Qr.No.4/1,Unit-1	Chief Engineer,RWSS	2395734 2394946 (Fax)	2391717	943715832 943755832
2	Sri Budhimanta Hota	Chief Engineer, OSWSM	2395202/2393298		943708801
3	Sri B.K.Senapati.	Asst.Chief Engineer	95674-2392738		9438420098
4	Sri Sudhir Kumar Samal	E.E. (MC-I)	95674-2393611		943716129
5	Sri K.C.Khatua	E.E.(MC-II)	95674-2392739		9438419917
6	Sri S.B.Mahapatra.	E.E.(Designs)	95674-2392739		9438420144
7	Sri P.N.Sethi	E.E.(TP)		95671-2341765	943705094
8	Smt. Sailabala Dei	Accounts Officer	95674-2392739		943730776
9	Sri P.C.Debo	Statistician	95674-2393017 2539160 (Fay)		923850031
10	Sri T.K.Mishra	S.E.,Berhampur	95680-2202390	95680-2202301	943852099
11	Sri Simanchal Das.	E.E.Berhampur	95680-2296344	95680-2225413	943732322
12	Sri Ananta Nayak	E.E.,Phulbani	956842-253314	956842-253307	943842002
13	Sri N.P.Mohapatra	E.E.Bhanjanagar-	956821-241026	956821-241079	943841998
14	Sri P.K.Pani	E.E.Boudh.I/C, E.E.	956841-223515		943842003
15	Sri N.Panda	E.E.Gajapati I/C. E.E.	956815-224803		943842001
16	Sri C.R.Mohanty I/c.	S.E.,Bhubaneswar	95874-2384285		943701988
17	Sri S.K.Harichandan	E.E.Bhubaneswar	95674-2384108	95671-2605570	943842010
18	Sri S.B.Mahapatra	E.E.Nayagarh I/C.E.E.	956753-252173		943842014
19	Sri B.Dalai	E.E.,Puri	956752-223276	956752-223292	943842015
20	Sri.Kalpataru .Sethi.	E.E. Angul.	956760-240762		943842017
21	Sri G.B.Behera	E.E.Dhenkanal	956762-225080	956760-240772	943842016
22	Sri B.Mohapatra	S.E.Cuttack	95671-2442163		943706292
23	Sri A.K.Biswal.	E.E.,Cuttack	95671-2441619		943842018
24	Sri Arun Nayak	E.E.Jagatsinghpur	956724-223485		943842020
25	Sri B.K.Senapati.	E.E.,Kendrapara.	956727-230416		943842009
26	Sri S.N.B.Chudamani	E.E.Jajpur	956725-220338	956725-221454	943841987
27	Sri S.K.Dash.	E.E.,Balasore	956782-262249	956782-262429	943841986
28	Sri P.M.Parida I/c.	E.E. Bhadrak	956784-240827		943841989
29	A.Nayak	E.E.Rairangpur I/C.E.E.	956794-223901		943731654
30	Sri R.N.Nayak	E.E.Baripada	956792-	956792-259769	943842011
31	Sri G.C.Pattnaik	S.E.,Koraput	956852-250640	956852-250641	943744860
32	Sri Basanta Kumar Nayak	E.E.,Koraput	956852-	955852-250680/	943842003
33	Sri T.Rout I/c.	E.E.Malkangiri	250281/252889/M\ 956861-230257	2525520 (B)	943842005
	Sri S.K.Padhi.	E.E. Rayagada	956856-236189	956856-223190	943842008
34	Sri S.Tudu	E.E.,Nawarangpur	956858-222643	956858-222474	943842004
35	Sri R.N.Nayak	E.E.,Kalahandi	956670-230784	956670-230529	943842006
36	Sri Asutosh Pattnaik I/c.	E.E.Nuapada	956678-223274		943842008
7538	Sri S.P.Mishra	S.E.,Sambalpur	95663-2412063	95663-2412727	943788173
38	Sri B.P.Routray	E.E.Jharsuguda	956645-270219		943841997
39 40	Sri S.Mahanta	E.E.Deogarh	956641-226452		943841996
	Sri Nihar Ranjan Das	E.E.Sambalpur	95663-2412825	95663-2520824	943841996
41	Sri B.B.Dash	E.E.Sonepur	956654-220259		943841998
42	Sri S.P.Mishra	E.E. Bargarh	956646-233220	958646-2403688/	943841994
43	Sri Ramesh Ch.Sahoo	E.E.Bolangir	956652-232173	236083 (SBP) 956652-232151	943841993
44	Sri K.C.Khatua	E.E.,Keonjhar	956766-255442	956766-255486/	943841991
45	Sri J.Sethi	E.E.Sundergarh	956622-272369	2742027 956622-273253	943841989
46	Sri B.Mohapatra	S.E.,PMDI,BBSR	2393078	2554281/2557370	943706292
47	Sri B.Nayak	E.E.,Mech.BBSR	2583946	2534317	943704046
48	Sri Nihar Ranjan Das	E.E.Mech,Sambalpur	95663-2540982	95663-2410892	943796039

### **PHOTOGRAPH**

### **RURAL ROAD AND BRIDGES**




### **RURAL WATER SUPPLY & SANITATION**















INDIVIDUAL HOUSEHOLD LATRINES

