

This PDF is provided by the International Telecommunication Union (ITU) Library & Archives Service from an officially produced electronic file.

Ce PDF a été élaboré par le Service de la bibliothèque et des archives de l'Union internationale des télécommunications (UIT) à partir d'une publication officielle sous forme électronique.

Este documento PDF lo facilita el Servicio de Biblioteca y Archivos de la Unión Internacional de Telecomunicaciones (UIT) a partir de un archivo electrónico producido oficialmente.

، قسم المكتبة والمحفوظات، وهي مأخوذة من ملف إلكتروني جرى (ITU) مقدمة من الاتحاد الدولي للاتصالات PDF هذه النسخة بنسق إعداده رسمياً.

本 PDF 版本由国际电信联盟(ITU)图书馆和档案服务室提供。来源为正式出版的电子文件。

Настоящий файл в формате PDF предоставлен библиотечно-архивной службой Международного союза электросвязи (МСЭ) на основе официально созданного электронного файла.

# Radio Regulations

Articles

Edition of 2004



## Radio Regulations

**Articles** 

Edition of 2004





#### **Note by the Secretariat**

This revision of the Radio Regulations, complementing the Constitution and the Convention of the International Telecommunication Union, incorporates the decisions of the World Radio-communication Conferences of 1995 (WRC-95), 1997 (WRC-97), 2000 (WRC-2000) and 2003 (WRC-03). The majority of the provisions of these Regulations shall enter into force as from 1 January 2005; the remaining provisions shall apply as from the special dates of application indicated in Article **59** of the revised Radio Regulations.

In preparing the Radio Regulations, edition of 2004, the Secretariat corrected the typographical errors that were drawn to the attention of WRC-03 and which were approved by WRC-03.

This edition uses the same numbering scheme as the 2001 edition of the Radio Regulations, notably:

With respect to *Article numbers*, this edition follows the standard sequential numbering. The Article numbers are not followed by any abbreviation (such as "(WRC-97)", "(WRC-2000)" or "(WRC-03)"). Consequently, any reference to an Article, in any of the provisions of these Radio Regulations (e.g. in No. 13.1 of Article 13), in the texts of the Appendices as contained in Volume 2 of this edition (e.g. in § 1 of Appendix 2), in the texts of the Resolutions included in Volume 3 of this edition (e.g. in Resolution 1 (Rev.WRC-97)), and in the texts of the Recommendations included in Volume 3 of this edition (e.g. in Recommendation 8), is considered as a reference to the text of the concerned Article which appears in this edition, unless otherwise specified.

With respect to provision numbers in Articles, this edition continues to use composite numbers indicating the number of the Article and the provision number within that Article (e.g. No. 9.2B means provision No. 2B of Article 9). The abbreviation "(WRC-03)", "(WRC-2000)" or "(WRC-97)" at the end of such a provision means that the relevant provision was modified or added by WRC-03, by WRC-2000 or by WRC-97, as applicable. The absence of an abbreviation at the end of the provision means that the provision is identical with the provision of the simplified Radio Regulations as approved by WRC-95, and whose complete text was contained in Document 2 of WRC-97.

With respect to *Appendix numbers*, this edition follows the standard sequential numbering, with the addition of the appropriate abbreviation after the Appendix number (such as "(WRC-97)", "(WRC-2000)" or "(WRC-03)"), where applicable. As a rule, any reference to an Appendix, in any of the provisions of these Radio Regulations, in the texts of the Appendices as contained in Volume 2 of this edition, in the texts of the Resolutions and of the Recommendations included in Volume 3 of this edition, is presented in the standard manner (e.g. "Appendix 30 (Rev.WRC-03)") if not explicitly described in the text (e.g. Appendix 4 as modified by WRC-03). In the texts of Appendices that were partially modified by WRC-03, the provisions that were modified by WRC-03 are indicated with the abbreviation "(WRC-03)" at the end of the concerned text.

Within the text of the Radio Regulations, the symbol,  $\uparrow$ , has been used to represent quantities associated with an uplink. Similarly, the symbol,  $\downarrow$ , has been used to represent quantities associated with a downlink.

Abbreviations have generally been used for the names of world administrative radio conferences and world radiocommunication conferences. These abbreviations are shown below.

Abbreviation	Conference	
WARC Mar	World Administrative Radio Conference to Deal with Matters Relating to the Maritime Mobile Service (Geneva, 1967)	
WARC-71	World Administrative Radio Conference for Space Telecommunications (Geneva, 1971)	
WMARC-74	World Maritime Administrative Radio Conference (Geneva, 1974)	
WARC SAT-77	World Broadcasting-Satellite Administrative Radio Conference (Geneva, 1977)	
WARC-Aer2	World Administrative Radio Conference on the Aeronautical Mobile (R) Service (Geneva, 1978)	
WARC-79	World Administrative Radio Conference (Geneva, 1979)	
WARC Mob-83	World Administrative Radio Conference for the Mobile Services (Geneva, 1983)	
WARC HFBC-84	World Administrative Radio Conference for the Planning of the HF Bands Allocated to the Broadcasting Service (Geneva, 1984)	
WARC Orb-85	World Administrative Radio Conference on the Use of the Geostationary-Satellite Orbit and the Planning of Space Services Utilising It (First Session – Geneva, 1985)	
WARC HFBC-87	World Administrative Radio Conference for the Planning of the HF Bands Allocated to the Broadcasting Service (Geneva, 1987)	
WARC Mob-87	World Administrative Radio Conference for the Mobile Services (Geneva, 1987)	
WARC Orb-88	World Administrative Radio Conference on the Use of the Geostationary-Satellite Orbit and the Planning of Space Services Utilising It (Second Session – Geneva, 1988)	
WARC-92	World Administrative Radio Conference for Dealing with Frequency Allocations in Certain Parts of the Spectrum (Malaga-Torremolinos, 1992)	
WRC-95	World Radiocommunication Conference (Geneva, 1995)	
WRC-97	World Radiocommunication Conference (Geneva, 1997)	
WRC-2000	World Radiocommunication Conference (Istanbul, 2000)	
WRC-03	World Radiocommunication Conference, (Geneva, 2003)	
WRC-07/10	World Radiocommunication Conference, 2007/2010 <sup>1</sup>	

\_

<sup>1</sup> The date of this conference has not been finalized.

## VOLUME 1

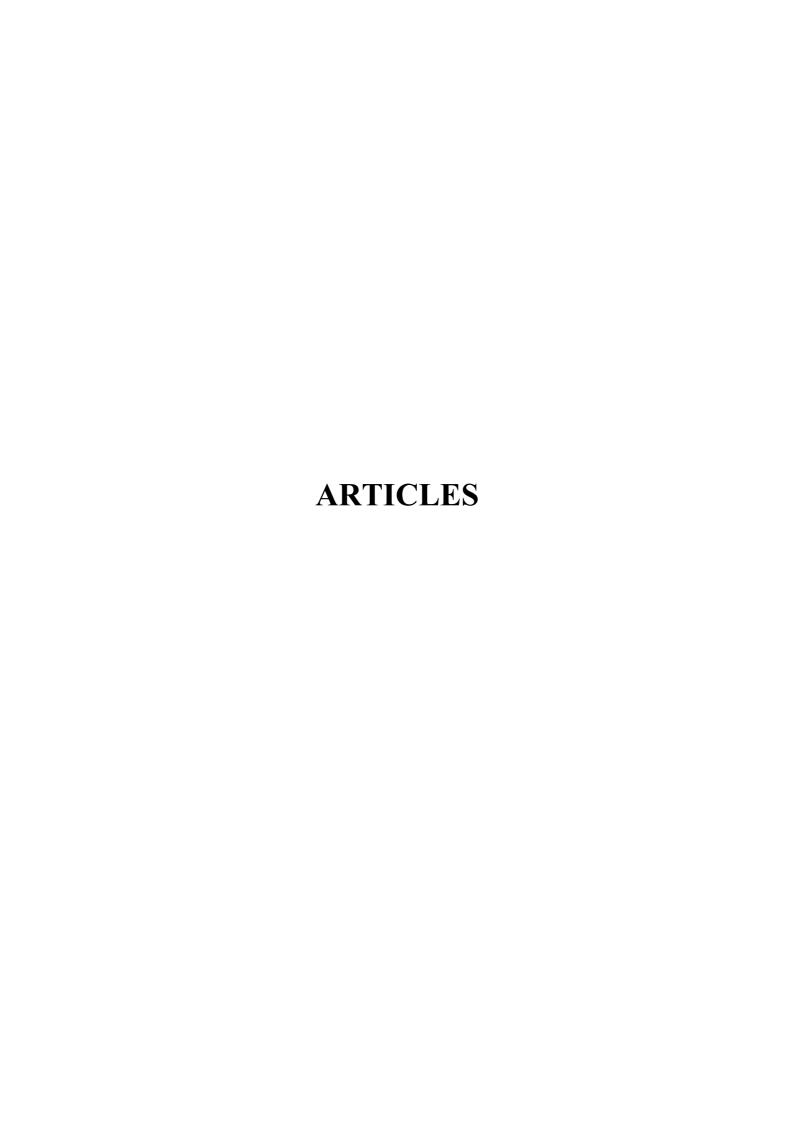
## Articles

## TABLE OF CONTENTS

PREAMBLE	
CHAPTER I	- Terminology and technical characteristics
ARTICLE 1	Terms and definitions
ARTICLE 2	Nomenclature
ARTICLE 3	Technical characteristics of stations
CHAPTER II	- Frequencies
ARTICLE 4	Assignment and use of frequencies
ARTICLE 5	Frequency allocations
ARTICLE 6	Special agreements
	I — Coordination, notification and recording of assignments and Plan modifications
ARTICLE 7	Application of the procedures
ARTICLE 8	Status of frequency assignments recorded in the Master International Frequency Register
ARTICLE 9	Procedure for effecting coordination with or obtaining agreement of other administrations
ARTICLE 10	(Number not used)
ARTICLE 11	Notification and recording of frequency assignments
ARTICLE 12	Seasonal planning of the HF bands allocated to the broadcasting service between 5 900 kHz and 26 100 kHz
ARTICLE 13	Instructions to the Bureau
ARTICLE 14	Procedure for the review of a finding or other decision of the Bureau

		Page
CHAPTER IV -	Interferences	
ARTICLE 15	Interferences	219
ARTICLE 16	International monitoring	225
CHAPTER V - A	Administrative provisions	
ARTICLE 17	Secrecy	229
ARTICLE 18	Licences	231
ARTICLE 19	Identification of stations	233
ARTICLE 20	Service publications	247
CHAPTER VI –	Provisions for services and stations	
ARTICLE 21	Terrestrial and space services sharing frequency bands above 1 GHz	251
ARTICLE 22	Space services	263
ARTICLE 23	Broadcasting services	283
ARTICLE 24	Fixed service	285
ARTICLE 25	Amateur services	287
ARTICLE 26	Standard frequency and time signal service	289
ARTICLE 27	Experimental stations	291
ARTICLE 28	Radiodetermination services	293
ARTICLE 29	Radio astronomy service	297
CHAPTER VII -	Distress and safety communications	
ARTICLE 30	General provisions	301
ARTICLE 31	Frequencies for the global maritime distress and safety system (GMDSS)	305
ARTICLE 32	Operational procedures for distress and safety communications in the global maritime distress and safety system (GMDSS)	307
ARTICLE 33	Operational procedures for urgency and safety communications in the global maritime distress and safety system (GMDSS)	317
ARTICLE 34	Alerting signals in the global maritime distress and safety system (GMDSS)	323

CHAPTER VII	II – Aeronautical services
ARTICLE 35	Introduction
ARTICLE 36	Authority of the person responsible for the station
ARTICLE 37	Operator's certificates
ARTICLE 38	Personnel
ARTICLE 39	Inspection of stations
ARTICLE 40	Working hours of stations
ARTICLE 41	Communications with stations in the maritime services
ARTICLE 42	Conditions to be observed by stations
ARTICLE 43	Special rules relating to the use of frequencies
ARTICLE 44	Order of priority of communications
ARTICLE 45	General communication procedure
CHAPTER IX	<ul> <li>Maritime services</li> </ul>
ARTICLE 46	Authority of the master
ARTICLE 47	Operator's certificates
ARTICLE 48	Personnel
ARTICLE 49	Inspection of stations
ARTICLE 50	Working hours of stations
ARTICLE 51	Conditions to be observed in the maritime services
ARTICLE 52	Special rules relating to the use of frequencies
ARTICLE 53	Order of priority of communications
ARTICLE 54	Selective calling
ARTICLE 55	Morse radiotelegraphy
ARTICLE 56	Narrow-band direct-printing telegraphy
ARTICLE 57	Radiotelephony
ARTICLE 58	Charging and accounting for maritime radiocommunications
ARTICLE 59	Entry into force and provisional application of the Radio Regulations



#### **RADIO REGULATIONS**

#### **Preamble**

0.1	These Regulations are founded on the following principles:
end, they shall end	Members shall endeavour to limit the number of frequencies and the spectrum um essential to provide in a satisfactory manner the necessary services. To that leavour to apply the latest technical advances as soon as possible (No. 195 of the International Telecommunication Union (Geneva, 1992)).
must be used rational Regulations, so the account the special	In using frequency bands for radio services, Members shall bear in mind that and the geostationary-satellite orbit are limited natural resources and that they onally, efficiently and economically, in conformity with the provisions of these at countries or groups of countries may have equitable access to both, taking into I needs of the developing countries and the geographical situation of particular of the Constitution).
Members or of rec	All stations, whatever their purpose, must be established and operated in such a cause harmful interference to the radio services or communications of other ognized operating agencies, or of other duly authorized operating agencies which ervice, and which operate in accordance with the provisions of these Regulations institution).
<b>0.5</b> Union set out in An	With a view to fulfilling the purposes of the International Telecommunication rticle 1 of the Constitution, these Regulations have the following objectives:
<b>0.6</b> radio-frequency sp	to facilitate equitable access to and rational use of the natural resources of the ectrum and the geostationary-satellite orbit;
<b>0.7</b> frequencies provid	to ensure the availability and protection from harmful interference of the ed for distress and safety purposes;
<b>0.8</b> between the radio s	to assist in the prevention and resolution of cases of harmful interference services of different administrations;
<b>0.9</b> services;	to facilitate the efficient and effective operation of all radiocommunication
<b>0.10</b> radiocommunication	to provide for and, where necessary, regulate new applications of on technology.
0.11	The application of the provisions of these Regulations by the International

area.

Telecommunication Union does not imply the expression of any opinion whatsoever on the part of the Union concerning the sovereignty or the legal status of any country, territory or geographical

## CHAPTER I

Terminology and technical characteristics

#### ARTICLE 1

#### Terms and definitions

#### Introduction

1.1 For the purposes of these Regulations, the following terms shall have the meanings defined below. These terms and definitions do not, however, necessarily apply for other purposes. Definitions identical to those contained in the Annex to the Constitution or the Annex to the Convention of the International Telecommunication Union (Geneva, 1992) are marked "(CS)" or "(CV)" respectively.

NOTE – If, in the text of a definition below, a term is printed in italics, this means that the term itself is defined in this Article.

#### Section I – General terms

- **1.2** *administration:* Any governmental department or service responsible for discharging the obligations undertaken in the Constitution of the International Telecommunication Union, in the Convention of the International Telecommunication Union and in the Administrative Regulations (CS 1002).
- **1.3** *telecommunication:* Any transmission, *emission* or reception of signs, signals, writings, images and sounds or intelligence of any nature by wire, *radio*, optical or other electromagnetic systems (CS).
- 1.4 radio: A general term applied to the use of radio waves.
- 1.5 radio waves or hertzian waves: Electromagnetic waves of frequencies arbitrarily lower than 3 000 GHz, propagated in space without artificial guide.
- 1.6 radiocommunication: Telecommunication by means of radio waves (CS) (CV).
- **1.7** *terrestrial radiocommunication:* Any radiocommunication other than space radiocommunication or radio astronomy.
- 1.8 space radiocommunication: Any radiocommunication involving the use of one or more space stations or the use of one or more reflecting satellites or other objects in space.
- 1.9 radiodetermination: The determination of the position, velocity and/or other characteristics of an object, or the obtaining of information relating to these parameters, by means of the propagation properties of radio waves.
- **1.10** *radionavigation: Radiodetermination* used for the purposes of navigation, including obstruction warning.

- **1.11** radiolocation: Radiodetermination used for purposes other than those of radionavigation.
- 1.12 radio direction-finding: Radiodetermination using the reception of radio waves for the purpose of determining the direction of a station or object.
- 1.13 radio astronomy: Astronomy based on the reception of radio waves of cosmic origin.
- **1.14** *Coordinated Universal Time (UTC):* Time scale, based on the second (SI), as defined in Recommendation ITU-R TF.460-6. (WRC-03)

For most practical purposes associated with the Radio Regulations, UTC is equivalent to mean solar time at the prime meridian (0° longitude), formerly expressed in GMT.

1.15 industrial, scientific and medical (ISM) applications (of radio frequency energy): Operation of equipment or appliances designed to generate and use locally radio frequency energy for industrial, scientific, medical, domestic or similar purposes, excluding applications in the field of telecommunications.

#### Section II - Specific terms related to frequency management

- **1.16** *allocation* (of a frequency band): Entry in the Table of Frequency Allocations of a given frequency band for the purpose of its use by one or more terrestrial or space *radiocommunication services* or the *radio astronomy service* under specified conditions. This term shall also be applied to the frequency band concerned.
- **1.17** *allotment* (of a radio frequency or radio frequency channel): Entry of a designated frequency channel in an agreed plan, adopted by a competent conference, for use by one or more administrations for a terrestrial or space *radiocommunication service* in one or more identified countries or geographical areas and under specified conditions.
- **1.18** assignment (of a radio frequency or radio frequency channel): Authorization given by an administration for a radio station to use a radio frequency or radio frequency channel under specified conditions.

#### Section III - Radio services

1.19 radiocommunication service: A service as defined in this Section involving the transmission, emission and/or reception of radio waves for specific telecommunication purposes.

In these Regulations, unless otherwise stated, any radiocommunication service relates to *terrestrial radiocommunication*.

- 1.20 fixed service: A radiocommunication service between specified fixed points.
- 1.21 fixed-satellite service: A radiocommunication service between earth stations at given positions, when one or more satellites are used; the given position may be a specified fixed point or any fixed point within specified areas; in some cases this service includes satellite-to-satellite links, which may also be operated in the inter-satellite service; the fixed-satellite service may also include feeder links for other space radiocommunication services.
- **1.22** *inter-satellite service:* A *radiocommunication service* providing links between artificial *satellites*.
- 1.23 space operation service: A radiocommunication service concerned exclusively with the operation of spacecraft, in particular space tracking, space telemetry and space telecommand.

These functions will normally be provided within the service in which the *space station* is operating.

- 1.24 mobile service: A radiocommunication service between mobile and land stations, or between mobile stations (CV).
- **1.25** *mobile-satellite service:* A radiocommunication service:
  - between *mobile earth stations* and one or more *space stations*, or between *space stations* used by this service; or
  - between mobile earth stations by means of one or more space stations.

This service may also include *feeder links* necessary for its operation.

- 1.26 land mobile service: A mobile service between base stations and land mobile stations, or between land mobile stations.
- 1.27 land mobile-satellite service: A mobile-satellite service in which mobile earth stations are located on land.
- 1.28 maritime mobile service: A mobile service between coast stations and ship stations, or between ship stations, or between associated on-board communication stations; survival craft stations and emergency position-indicating radiobeacon stations may also participate in this service.
- 1.29 maritime mobile-satellite service: A mobile-satellite service in which mobile earth stations are located on board ships; survival craft stations and emergency position-indicating radiobeacon stations may also participate in this service.

1.30 port operations service: A maritime mobile service in or near a port, between coast stations and ship stations, or between ship stations, in which messages are restricted to those relating to the operational handling, the movement and the safety of ships and, in emergency, to the safety of persons.

Messages which are of a *public correspondence* nature shall be excluded from this service.

1.31 ship movement service: A safety service in the maritime mobile service other than a port operations service, between coast stations and ship stations, or between ship stations, in which messages are restricted to those relating to the movement of ships.

Messages which are of a *public correspondence* nature shall be excluded from this service.

- aeronautical mobile service: A mobile service between aeronautical stations and aircraft stations, or between aircraft stations, in which survival craft stations may participate; emergency position-indicating radiobeacon stations may also participate in this service on designated distress and emergency frequencies.
- 1.33 aeronautical mobile (R)\* service: An aeronautical mobile service reserved for communications relating to safety and regularity of flight, primarily along national or international civil air routes.
- **1.34** aeronautical mobile  $(OR)^{**}$  service: An aeronautical mobile service intended for communications, including those relating to flight coordination, primarily outside national or international civil air routes.
- 1.35 aeronautical mobile-satellite service: A mobile-satellite service in which mobile earth stations are located on board aircraft; survival craft stations and emergency position-indicating radiobeacon stations may also participate in this service.
- **1.36** aeronautical mobile-satellite (R)\* service: An aeronautical mobile-satellite service reserved for communications relating to safety and regularity of flights, primarily along national or international civil air routes.
- **1.37** aeronautical mobile-satellite (OR)\*\* service: An aeronautical mobile-satellite service intended for communications, including those relating to flight coordination, primarily outside national and international civil air routes.
- **1.38** broadcasting service: A radiocommunication service in which the transmissions are intended for direct reception by the general public. This service may include sound transmissions, *television* transmissions or other types of transmission (CS).

<sup>\* (</sup>R): route.

<sup>\*\* (</sup>OR): off-route.

**1.39** broadcasting-satellite service: A radiocommunication service in which signals transmitted or retransmitted by space stations are intended for direct reception by the general public.

In the broadcasting-satellite service, the term "direct reception" shall encompass both *individual reception* and *community reception*.

- **1.40** radiodetermination service: A radiocommunication service for the purpose of radiodetermination.
- **1.41** *radiodetermination-satellite service:* A *radiocommunication service* for the purpose of *radiodetermination* involving the use of one or more *space stations*.

This service may also include *feeder links* necessary for its own operation.

- **1.42** radionavigation service: A radiodetermination service for the purpose of radionavigation.
- **1.43** radionavigation-satellite service: A radiodetermination-satellite service used for the purpose of radionavigation.

This service may also include feeder links necessary for its operation.

- **1.44** *maritime radionavigation service:* A *radionavigation service* intended for the benefit and for the safe operation of ships.
- **1.45** *maritime radionavigation-satellite service*: A *radionavigation-satellite service* in which *earth stations* are located on board ships.
- **1.46** aeronautical radionavigation service: A radionavigation service intended for the benefit and for the safe operation of aircraft.
- **1.47** *aeronautical radionavigation-satellite service*: A *radionavigation-satellite service* in which *earth stations* are located on board aircraft.
- **1.48** radiolocation service: A radiodetermination service for the purpose of radiolocation.
- **1.49** *radiolocation-satellite service:* A *radiodetermination-satellite service* used for the purpose of *radiolocation*.

This service may also include the *feeder links* necessary for its operation.

**1.50** *meteorological aids service:* A *radiocommunication service* used for meteorological, including hydrological, observations and exploration.

1.58

1.51 earth stations in which:	Earth exploration-satellite service: A radiocommunication service between s and one or more space stations, which may include links between space stations,
-	information relating to the characteristics of the Earth and its natural henomena, including data relating to the state of the environment, is obtained from ctive sensors or passive sensors on Earth satellites;
_	similar information is collected from airborne or Earth-based platforms;
c	such information may be distributed to earth stations within the system oncerned;
_	platform interrogation may be included.
	This service may also include feeder links necessary for its operation.
1.52 meteorologic	meteorological-satellite service: An earth exploration-satellite service for eal purposes.
	standard frequency and time signal service: A radiocommunication service, technical and other purposes, providing the transmission of specified frequencies, or both, of stated high precision, intended for general reception.
_	standard frequency and time signal-satellite service: A radiocommunication g space stations on earth satellites for the same purposes as those of the standard d time signal service.
	This service may also include feeder links necessary for its operation.
1.55 or other object	space research service: A radiocommunication service in which spacecraft cts in space are used for scientific or technological research purposes.
_	amateur service: A radiocommunication service for the purpose of self- ercommunication and technical investigations carried out by amateurs, that is, by zed persons interested in radio technique solely with a personal aim and without erest.
1.57	amateur-satellite service: A radiocommunication service using space

radio astronomy service: A service involving the use of radio astronomy.

stations on earth satellites for the same purposes as those of the amateur service.

- 1.59 safety service: Any radiocommunication service used permanently or temporarily for the safeguarding of human life and property.
- **1.60** *special service:* A *radiocommunication service*, not otherwise defined in this Section, carried on exclusively for specific needs of general utility, and not open to *public correspondence*.

#### Section IV - Radio stations and systems

**1.61** *station:* One or more transmitters or receivers or a combination of transmitters and receivers, including the accessory equipment, necessary at one location for carrying on a *radiocommunication service*, or the *radio astronomy service*.

Each station shall be classified by the service in which it operates permanently or temporarily.

1.62 *terrestrial station:* A *station* effecting *terrestrial radiocommunication*.

In these Regulations, unless otherwise stated, any *station* is a terrestrial station.

- **1.63** *earth station:* A *station* located either on the Earth's surface or within the major portion of the Earth's atmosphere and intended for communication:
  - with one or more *space stations*; or
  - with one or more *stations* of the same kind by means of one or more reflecting *satellites* or other objects in space.
- 1.64 space station: A station located on an object which is beyond, is intended to go beyond, or has been beyond, the major portion of the Earth's atmosphere.
- **1.65** *survival craft station:* A *mobile station* in the *maritime mobile service* or the *aeronautical mobile service* intended solely for survival purposes and located on any lifeboat, life-raft or other survival equipment.
- **1.66** *fixed station*: A *station* in the *fixed service*.
- **1.66A** *high altitude platform station:* A station located on an object at an altitude of 20 to 50 km and at a specified, nominal, fixed point relative to the Earth.
- **1.67** *mobile station:* A *station* in the *mobile service* intended to be used while in motion or during halts at unspecified points.
- **1.68** *mobile earth station:* An *earth station* in the *mobile-satellite service* intended to be used while in motion or during halts at unspecified points.
- **1.69** *land station:* A *station* in the *mobile service* not intended to be used while in motion.

- 1.70 land earth station: An earth station in the fixed-satellite service or, in some cases, in the mobile-satellite service, located at a specified fixed point or within a specified area on land to provide a feeder link for the mobile-satellite service.
- 1.71 *base station:* A *land station* in the *land mobile service*.
- 1.72 base earth station: An earth station in the fixed-satellite service or, in some cases, in the land mobile-satellite service, located at a specified fixed point or within a specified area on land to provide a feeder link for the land mobile-satellite service.
- 1.73 *land mobile station:* A *mobile station* in the *land mobile service* capable of surface movement within the geographical limits of a country or continent.
- 1.74 *land mobile earth station:* A *mobile earth station* in the *land mobile-satellite service* capable of surface movement within the geographical limits of a country or continent.
- 1.75 coast station: A land station in the maritime mobile service.
- 1.76 coast earth station: An earth station in the fixed-satellite service or, in some cases, in the maritime mobile-satellite service, located at a specified fixed point on land to provide a feeder link for the maritime mobile-satellite service.
- **1.77** *ship station:* A *mobile station* in the *maritime mobile service* located on board a vessel which is not permanently moored, other than a *survival craft station*.
- **1.78** *ship earth station:* A *mobile earth station* in the *maritime mobile-satellite service* located on board ship.
- 1.79 on-board communication station: A low-powered mobile station in the maritime mobile service intended for use for internal communications on board a ship, or between a ship and its lifeboats and life-rafts during lifeboat drills or operations, or for communication within a group of vessels being towed or pushed, as well as for line handling and mooring instructions.
- **1.80** *port station:* A coast station in the port operations service.
- **1.81** *aeronautical station:* A *land station* in the *aeronautical mobile service*.

In certain instances, an aeronautical station may be located, for example, on board ship or on a platform at sea.

**1.82** aeronautical earth station: An earth station in the fixed-satellite service, or, in some cases, in the aeronautical mobile-satellite service, located at a specified fixed point on land to provide a feeder link for the aeronautical mobile-satellite service.

- **1.83** aircraft station: A mobile station in the aeronautical mobile service, other than a survival craft station, located on board an aircraft.
- **1.84** *aircraft earth station:* A *mobile earth station* in the *aeronautical mobile-satellite service* located on board an aircraft.
- 1.85 broadcasting station: A station in the broadcasting service.
- 1.86 radiodetermination Station: A station in the radiodetermination service.
- 1.87 radionavigation mobile station: A station in the radionavigation service intended to be used while in motion or during halts at unspecified points.
- **1.88** radionavigation land station: A station in the radionavigation service not intended to be used while in motion.
- **1.89** *radiolocation mobile station*: A *station* in the *radiolocation service* intended to be used while in motion or during halts at unspecified points.
- **1.90** radiolocation land station: A station in the radiolocation service not intended to be used while in motion.
- **1.91** radio direction-finding station: A radiodetermination station using radio direction-finding.
- 1.92 radiobeacon station: A station in the radionavigation service the emissions of which are intended to enable a mobile station to determine its bearing or direction in relation to the radiobeacon station.
- 1.93 *emergency position-indicating radiobeacon station:* A *station* in the *mobile service* the *emissions* of which are intended to facilitate search and rescue operations.
- 1.94 satellite emergency position-indicating radiobeacon: An earth station in the mobile-satellite service the emissions of which are intended to facilitate search and rescue operations.
- **1.95** *standard frequency and time signal station:* A *station* in the *standard frequency and time signal service.*
- **1.96** *amateur station:* A *station* in the *amateur service*.
- *radio astronomy station:* A *station* in the *radio astronomy service*.
- **1.98** *experimental station:* A *station* utilizing *radio waves* in experiments with a view to the development of science or technique.

This definition does not include *amateur stations*.

meteorological data.

characteristics according to channel quality.

1.109A

1.110

1.99 ship's emergency transmitter: A ship's transmitter to be used exclusively on a distress frequency for distress, urgency or safety purposes. 1.100 radar: A radiodetermination system based on the comparison of reference signals with radio signals reflected, or retransmitted, from the position to be determined. 1.101 primary radar: A radiodetermination system based on the comparison of reference signals with radio signals reflected from the position to be determined. secondary radar: A radiodetermination system based on the comparison of 1.102 reference signals with radio signals retransmitted from the position to be determined. radar beacon (racon): A transmitter-receiver associated with a fixed 1.103 navigational mark which, when triggered by a radar, automatically returns a distinctive signal which can appear on the display of the triggering radar, providing range, bearing and identification information. 1.104 instrument landing system (ILS): A radionavigation system which provides aircraft with horizontal and vertical guidance just before and during landing and, at certain fixed points, indicates the distance to the reference point of landing. 1.105 instrument landing system localizer: A system of horizontal guidance embodied in the instrument landing system which indicates the horizontal deviation of the aircraft from its optimum path of descent along the axis of the runway. 1.106 instrument landing system glide path: A system of vertical guidance embodied in the *instrument landing system* which indicates the vertical deviation of the aircraft from its optimum path of descent. 1.107 marker beacon: A transmitter in the aeronautical radionavigation service which radiates vertically a distinctive pattern for providing position information to aircraft. radio altimeter: Radionavigation equipment, on board an aircraft or 1.108 spacecraft, used to determine the height of the aircraft or the spacecraft above the Earth's surface or another surface. radiosonde: An automatic radio transmitter in the meteorological aids service usually carried on an aircraft, free balloon, kite or parachute, and which transmits

employing space radiocommunication for specific purposes.

adaptive system: A radiocommunication system which varies its radio

space system: Any group of cooperating earth stations and/or space stations

- **1.111** *satellite system:* A *space system* using one or more artificial earth *satellites*.
- **1.112** *satellite network:* A *satellite system* or a part of a *satellite system*, consisting of only one *satellite* and the cooperating *earth stations*.
- **1.113** satellite link: A radio link between a transmitting earth station and a receiving earth station through one satellite.

A satellite link comprises one up-link and one down-link.

**1.114** *multi-satellite link:* A radio link between a transmitting *earth station* and a receiving *earth station* through two or more *satellites*, without any intermediate *earth station*.

A multi-satellite link comprises one up-link, one or more satellite-to-satellite links and one down-link.

1.115 feeder link: A radio link from an earth station at a given location to a space station, or vice versa, conveying information for a space radiocommunication service other than for the fixed-satellite service. The given location may be at a specified fixed point, or at any fixed point within specified areas.

#### Section V - Operational terms

- 1.116 public correspondence: Any telecommunication which the offices and stations must, by reason of their being at the disposal of the public, accept for transmission (CS).
- **1.117** *telegraphy*<sup>1</sup>: A form of telecommunication in which the transmitted information is intended to be recorded on arrival as a graphic document; the transmitted information may sometimes be presented in an alternative form or may be stored for subsequent use (CS 1016).
- **1.118** *telegram:* Written matter intended to be transmitted by *telegraphy* for delivery to the addressee. This term also includes *radiotelegrams* unless otherwise specified (CS).

In this definition the term *telegraphy* has the same general meaning as defined in the Convention.

1.119 radiotelegram: A telegram, originating in or intended for a mobile station or a mobile earth station transmitted on all or part of its route over the radiocommunication channels of the mobile service or of the mobile-satellite service.

<sup>&</sup>lt;sup>1</sup> **1.117.1** A graphic document records information in a permanent form and is capable of being filed and consulted; it may take the form of written or printed matter or of a fixed image.

- 1.120 radiotelex call: A telex call, originating in or intended for a mobile station or a mobile earth station, transmitted on all or part of its route over the radiocommunication channels of the mobile service or the mobile-satellite service.
- **1.121** *frequency-shift telegraphy: Telegraphy* by frequency modulation in which the telegraph signal shifts the frequency of the carrier between predetermined values.
- 1.122 facsimile: A form of telegraphy for the transmission of fixed images, with or without half-tones, with a view to their reproduction in a permanent form.
- **1.123** *telephony:* A form of *telecommunication* primarily intended for the exchange of information in the form of speech (CS 1017).
- 1.124 radiotelephone call: A telephone call, originating in or intended for a mobile station or a mobile earth station, transmitted on all or part of its route over the radiocommunication channels of the mobile service or of the mobile-satellite service.
- **1.125** *simplex operation:* Operating method in which transmission is made possible alternately in each direction of a *telecommunication* channel, for example, by means of manual control<sup>2</sup>.
- **1.126** *duplex operation:* Operating method in which transmission is possible simultaneously in both directions of a *telecommunication* channel<sup>2</sup>.
- **1.127** *semi-duplex operation:* A method which is *simplex operation* at one end of the circuit and *duplex operation* at the other.<sup>2</sup>
- **1.128** *television:* A form of *telecommunication* for the transmission of transient images of fixed or moving objects.
- **1.129** *individual reception* (in the broadcasting-satellite service): The reception of *emissions* from a *space station* in the *broadcasting-satellite service* by simple domestic installations and in particular those possessing small antennae.
- 1.130 community reception (in the broadcasting-satellite service): The reception of emissions from a space station in the broadcasting-satellite service by receiving equipment, which in some cases may be complex and have antennae larger than those used for individual reception, and intended for use:
  - by a group of the general public at one location; or
  - through a distribution system covering a limited area.

<sup>&</sup>lt;sup>2</sup> **1.125.1**, **1.126.1** and **1.127.1** In general, *duplex operation* and *semi-duplex operation* require two frequencies in *radiocommunication*; *simplex operation* may use either one or two.

- **1.131** *telemetry:* The use of *telecommunication* for automatically indicating or recording measurements at a distance from the measuring instrument.
- *radiotelemetry: Telemetry* by means of *radio waves*.
- 1.133 space telemetry: The use of telemetry for the transmission from a space station of results of measurements made in a spacecraft, including those relating to the functioning of the spacecraft.
- **1.134** *telecommand:* The use of *telecommunication* for the transmission of signals to initiate, modify or terminate functions of equipment at a distance.
- **1.135** *space telecommand:* The use of *radiocommunication* for the transmission of signals to a *space station* to initiate, modify or terminate functions of equipment on an associated space object, including the *space station*.
- **1.136** *space tracking:* Determination of the *orbit*, velocity or instantaneous position of an object in space by means of *radiodetermination*, excluding *primary radar*, for the purpose of following the movement of the object.

#### Section VI - Characteristics of emissions and radio equipment

- **1.137** *radiation:* The outward flow of energy from any source in the form of *radio* waves.
- **1.138** *emission: Radiation* produced, or the production of *radiation*, by a radio transmitting *station*.

For example, the energy radiated by the local oscillator of a radio receiver would not be an emission but a *radiation*.

- 1.139 class of emission: The set of characteristics of an emission, designated by standard symbols, e.g. type of modulation of the main carrier, modulating signal, type of information to be transmitted, and also, if appropriate, any additional signal characteristics.
- **1.140** *single-sideband emission:* An amplitude modulated *emission* with one sideband only.
- **1.141** *full carrier single-sideband emission:* A *single-sideband emission* without reduction of the carrier.
- 1.142 reduced carrier single-sideband emission: A single-sideband emission in which the degree of carrier suppression enables the carrier to be reconstituted and to be used for demodulation.
- 1.143 suppressed carrier single-sideband emission: A single-sideband emission in which the carrier is virtually suppressed and not intended to be used for demodulation.

- **1.144** *out-of-band emission\*: Emission* on a frequency or frequencies immediately outside the *necessary bandwidth* which results from the modulation process, but excluding *spurious emissions*.
- 1.145 spurious emission\*: Emission on a frequency or frequencies which are outside the necessary bandwidth and the level of which may be reduced without affecting the corresponding transmission of information. Spurious emissions include harmonic emissions, parasitic emissions, intermodulation products and frequency conversion products, but exclude out-of-band emissions.
- **1.146** unwanted emissions\*: Consist of spurious emissions and out-of-band emissions.
- 1.146A out-of-band domain (of an emission): The frequency range, immediately outside the necessary bandwidth but excluding the *spurious domain*, in which out-of-band emissions generally predominate. Out-of-band emissions, defined based on their source, occur in the out-of-band domain and, to a lesser extent, in the *spurious domain*. Spurious emissions likewise may occur in the out-of-band domain as well as in the *spurious domain*. (WRC-03)
- **1.146B** *spurious domain* (of an emission): The frequency range beyond the *out-of-band domain* in which *spurious emissions* generally predominate. (WRC-03)
- 1.147 assigned frequency band: The frequency band within which the emission of a station is authorized; the width of the band equals the necessary bandwidth plus twice the absolute value of the frequency tolerance. Where space stations are concerned, the assigned frequency band includes twice the maximum Doppler shift that may occur in relation to any point of the Earth's surface.
- 1.148 assigned frequency: The centre of the frequency band assigned to a station.
- **1.149** *characteristic frequency:* A frequency which can be easily identified and measured in a given *emission*.

A carrier frequency may, for example, be designated as the characteristic frequency.

\* The terms associated with the definitions given by Nos. **1.144**, **1.145** and **1.146** shall be expressed in the working languages as follows:

Numbers	In French	In English	In Spanish
1.144	Emission hors bande	Out-of-band emission	Emisión fuera de banda
1.145 Rayonnement non essentiel		Spurious emission	Emisión no esencial
1.146	Rayonnements non désirés	Unwanted emissions	Emisiones no deseadas

- 1.150 reference frequency: A frequency having a fixed and specified position with respect to the assigned frequency. The displacement of this frequency with respect to the assigned frequency has the same absolute value and sign that the displacement of the characteristic frequency has with respect to the centre of the frequency band occupied by the emission.
- 1.151 *frequency tolerance:* The maximum permissible departure by the centre frequency of the frequency band occupied by an *emission* from the *assigned frequency* or, by the *characteristic frequency* of an *emission* from the *reference frequency*.

The frequency tolerance is expressed in parts in  $10^6$  or in hertz.

- 1.152 necessary bandwidth: For a given class of emission, the width of the frequency band which is just sufficient to ensure the transmission of information at the rate and with the quality required under specified conditions.
- 1.153 occupied bandwidth: The width of a frequency band such that, below the lower and above the upper frequency limits, the mean powers emitted are each equal to a specified percentage  $\beta/2$  of the total mean power of a given emission.

Unless otherwise specified in an ITU-R Recommendation for the appropriate class of emission, the value of  $\beta/2$  should be taken as 0.5%.

- 1.154 right-hand (clockwise) polarized wave: An elliptically- or circularly-polarized wave, in which the electric field vector, observed in any fixed plane, normal to the direction of propagation, whilst looking in the direction of propagation, rotates with time in a right-hand or clockwise direction.
- **1.155** *left-hand* (anticlockwise) *polarized wave:* An elliptically- or circularly-polarized wave, in which the electric field vector, observed in any fixed plane, normal to the direction of propagation, whilst looking in the direction of propagation, rotates with time in a left-hand or anticlockwise direction.
- **1.156** *power:* Whenever the power of a radio transmitter, etc. is referred to it shall be expressed in one of the following forms, according to the class of *emission*, using the arbitrary symbols indicated:
  - peak envelope power (PX or pX);
  - *mean power (PY or pY)*;
  - carrier power (PZ or pZ).

For different *classes of emission*, the relationships between *peak envelope* power, mean power and carrier power, under the conditions of normal operation and of no modulation, are contained in ITU-R Recommendations which may be used as a guide.

For use in formulae, the symbol p denotes power expressed in watts and the symbol P denotes power expressed in decibels relative to a reference level.

- **1.157** *peak envelope power* (of a radio transmitter): The average power supplied to the antenna transmission line by a transmitter during one radio frequency cycle at the crest of the modulation envelope taken under normal operating conditions.
- **1.158** *mean power* (of a radio transmitter): The average power supplied to the antenna transmission line by a transmitter during an interval of time sufficiently long compared with the lowest frequency encountered in the modulation taken under normal operating conditions.
- **1.159** *carrier power* (of a radio transmitter): The average power supplied to the antenna transmission line by a transmitter during one radio frequency cycle taken under the condition of no modulation.
- 1.160 gain of an antenna: The ratio, usually expressed in decibels, of the power required at the input of a loss-free reference antenna to the power supplied to the input of the given antenna to produce, in a given direction, the same field strength or the same power flux-density at the same distance. When not specified otherwise, the gain refers to the direction of maximum *radiation*. The gain may be considered for a specified polarization.

Depending on the choice of the reference antenna a distinction is made between:

- a) absolute or isotropic gain  $(G_i)$ , when the reference antenna is an isotropic antenna isolated in space;
- b) gain relative to a half-wave dipole  $(G_d)$ , when the reference antenna is a half-wave dipole isolated in space whose equatorial plane contains the given direction;
- c) gain relative to a short vertical antenna  $(G_{\nu})$ , when the reference antenna is a linear conductor, much shorter than one quarter of the wavelength, normal to the surface of a perfectly conducting plane which contains the given direction.
- **1.161** *equivalent isotropically radiated power (e.i.r.p.):* The product of the power supplied to the antenna and the antenna gain in a given direction relative to an isotropic antenna *(absolute or isotropic gain).*
- 1.162 *effective radiated power (e.r.p.)* (in a given direction): The product of the power supplied to the antenna and its *gain relative to a half-wave dipole* in a given direction.
- **1.163** *effective monopole radiated power (e.m.r.p.)* (in a given direction): The product of the power supplied to the antenna and its *gain relative to a short vertical antenna* in a given direction.
- **1.164** *tropospheric scatter:* The propagation of *radio waves* by scattering as a result of irregularities or discontinuities in the physical properties of the troposphere.
- 1.165 *ionospheric scatter:* The propagation of *radio waves* by scattering as a result of irregularities or discontinuities in the ionization of the ionosphere.

#### Section VII – Frequency sharing

- **1.166** *interference:* The effect of unwanted energy due to one or a combination of *emissions*, *radiations*, or inductions upon reception in a *radiocommunication* system, manifested by any performance degradation, misinterpretation, or loss of information which could be extracted in the absence of such unwanted energy.
- **1.167** *permissible interference*<sup>3</sup>: Observed or predicted *interference* which complies with quantitative *interference* and sharing criteria contained in these Regulations or in ITU-R Recommendations or in special agreements as provided for in these Regulations.
- **1.168** accepted interference<sup>3</sup>: Interference at a higher level than that defined as permissible interference and which has been agreed upon between two or more administrations without prejudice to other administrations.
- 1.169 harmful interference: Interference which endangers the functioning of a radionavigation service or of other safety services or seriously degrades, obstructs, or repeatedly interrupts a radiocommunication service operating in accordance with Radio Regulations (CS).
- **1.170** protection ratio (R.F.): The minimum value of the wanted-to-unwanted signal ratio, usually expressed in decibels, at the receiver input, determined under specified conditions such that a specified reception quality of the wanted signal is achieved at the receiver output.
- 1.171 coordination area: When determining the need for coordination, the area surrounding an earth station sharing the same frequency band with terrestrial stations, or surrounding a transmitting earth station sharing the same bidirectionally allocated frequency band with receiving earth stations, beyond which the level of permissible interference will not be exceeded and coordination is therefore not required. (WRC-2000)
- 1.172 *coordination contour:* The line enclosing the *coordination area*.
- 1.173 coordination distance: When determining the need for coordination, the distance on a given azimuth from an earth station sharing the same frequency band with terrestrial stations, or from a transmitting earth station sharing the same bidirectionally allocated frequency band with receiving earth stations, beyond which the level of permissible interference will not be exceeded and coordination is therefore not required. (WRC-2000)
- 1.174 equivalent satellite link noise temperature: The noise temperature referred to the output of the receiving antenna of the earth station corresponding to the radio frequency noise power which produces the total observed noise at the output of the satellite link excluding noise due to interference coming from satellite links using other satellites and from terrestrial systems.

<sup>&</sup>lt;sup>3</sup> **1.167.1** and **1.168.1** The terms "permissible interference" and "accepted interference" are used in the coordination of frequency assignments between administrations.

**1.175** *effective boresight area* (of a steerable satellite beam): An area on the surface of the Earth within which the boresight of a *steerable satellite beam* is intended to be pointed.

There may be more than one unconnected effective boresight area to which a single *steerable satellite beam* is intended to be pointed.

**1.176** *effective antenna gain contour* (of a steerable satellite beam): An envelope of antenna gain contours resulting from moving the boresight of a *steerable satellite beam* along the limits of the *effective boresight area*.

#### Section VIII – Technical terms relating to space

- 1.177 deep space: Space at distances from the Earth equal to, or greater than,  $2 \times 10^6$  km.
- **1.178** *spacecraft:* A man-made vehicle which is intended to go beyond the major portion of the Earth's atmosphere.
- **1.179** *satellite:* A body which revolves around another body of preponderant mass and which has a motion primarily and permanently determined by the force of attraction of that other body.
- **1.180** *active satellite:* A *satellite* carrying a *station* intended to transmit or retransmit radiocommunication signals.
- **1.181** reflecting satellite: A satellite intended to reflect radiocommunication signals.
- 1.182 active sensor: A measuring instrument in the earth exploration-satellite service or in the space research service by means of which information is obtained by transmission and reception of radio waves.
- **1.183** passive sensor: A measuring instrument in the earth exploration-satellite service or in the space research service by means of which information is obtained by reception of radio waves of natural origin.
- **1.184** *orbit*: The path, relative to a specified frame of reference, described by the centre of mass of a *satellite* or other object in space subjected primarily to natural forces, mainly the force of gravity.
- 1.185 *inclination of an orbit* (of an earth satellite): The angle determined by the plane containing the *orbit* and the plane of the Earth's equator measured in degrees between 0° and 180° and in counter-clockwise direction from the Earth's equatorial plane at the ascending node of the *orbit*. (WRC-2000)

- **1.186** *period* (of a satellite): The time elapsing between two consecutive passages of a *satellite* through a characteristic point on its *orbit*.
- **1.187** *altitude of the apogee* or *of the perigee*: The altitude of the apogee or perigee above a specified reference surface serving to represent the surface of the Earth.
- **1.188** *geosynchronous satellite:* An earth *satellite* whose period of revolution is equal to the period of rotation of the Earth about its axis.
- **1.189** *geostationary satellite:* A *geosynchronous satellite* whose circular and direct *orbit* lies in the plane of the Earth's equator and which thus remains fixed relative to the Earth; by extension, a *geosynchronous satellite* which remains approximately fixed relative to the Earth. (WRC-03)
- **1.190** *geostationary-satellite orbit:* The *orbit* of a *geosynchronous satellite* whose circular and direct *orbit* lies in the plane of the Earth's equator.
- 1.191 steerable satellite beam: A satellite antenna beam that can be re-pointed.

### ARTICLE 2

## **Nomenclature**

## Section I – Frequency and wavelength bands

- 2.1 The radio spectrum shall be subdivided into nine frequency bands, which shall be designated by progressive whole numbers in accordance with the following table. As the unit of frequency is the hertz (Hz), frequencies shall be expressed:
  - in kilohertz (kHz), up to and including 3 000 kHz;
  - in megahertz (MHz), above 3 MHz, up to and including 3 000 MHz;
  - in gigahertz (GHz), above 3 GHz, up to and including 3 000 GHz.

However, where adherence to these provisions would introduce serious difficulties, for example in connection with the notification and registration of frequencies, the lists of frequencies and related matters, reasonable departures may be made.

Band number	Symbols	Frequency range (lower limit exclusive, upper limit inclusive)	Corresponding metric subdivision	Metric abbreviations for the bands
4	VLF	3 to 30 kHz	Myriametric waves	B.Mam
5	LF	30 to 300 kHz	Kilometric waves	B.km
6	MF	300 to 3 000 kHz	Hectometric waves	B.hm
7	HF	3 to 30 MHz	Decametric waves	B.dam
8	VHF	30 to 300 MHz	Metric waves	B.m
9	UHF	300 to 3 000 MHz	Decimetric waves	B.dm
10	SHF	3 to 30 GHz	Centimetric waves	B.cm
11	EHF	30 to 300 GHz	Millimetric waves	B.mm
12		300 to 3 000 GHz	Decimillimetric waves	

NOTE 1: "Band N" (N = band number) extends from  $0.3 \times 10^{N}$  Hz to  $3 \times 10^{N}$  Hz.

NOTE 2: Prefix:  $k = kilo(10^3)$ ,  $M = mega(10^6)$ ,  $G = giga(10^9)$ .

2.2 In communications between administrations and the ITU, no names, symbols or abbreviations should be used for the various frequency bands other than those specified in No. 2.1.

#### Section II – Dates and times

- **2.3** Any date used in relation to radiocommunication shall be according to the Gregorian Calendar.
- 2.4 If in a date the month is not indicated either in full or in an abbreviated form, it shall be expressed in an all-numeric form with the fixed sequence of figures, two of each representing the day, month and year.

## **RR2-2**

- 2.5 Whenever a date is used in connection with Coordinated Universal Time (UTC), this date shall be that of the prime meridian at the appropriate time, the prime meridian corresponding to zero degrees geographical longitude.
- **2.6** Whenever a specified time is used in international radiocommunication activities, UTC shall be applied, unless otherwise indicated, and it shall be presented as a four-digit group (0000-2359). The abbreviation UTC shall be used in all languages.

## **Section III – Designation of emissions**

**2.7** Emissions shall be designated according to their necessary bandwidth and their classification in accordance with the method described in Appendix 1.

# ARTICLE 3

# **Technical characteristics of stations**

3.1 The choice and performance of equipment to be used in a station and any emissions therefrom shall satisfy the provisions of these Regulations.
3.2 Also, as far as is compatible with practical considerations, the choice of transmitting, receiving and measuring equipment shall be based on the most recent advances in the technique as indicated, <i>inter alia</i> , in ITU-R Recommendations.
3.3 Transmitting and receiving equipment intended to be used in a given part of the frequency spectrum should be designed to take into account the technical characteristics of transmitting and receiving equipment likely to be employed in neighbouring and other parts of the spectrum, provided that all technically and economically justifiable measures have been taken to reduce the level of unwanted emissions from the latter transmitting equipment and to reduce the susceptibility to interference of the latter receiving equipment.
3.4 To the maximum extent possible, equipment to be used in a station should apply signal processing methods which enable the most efficient use of the frequency spectrum in accordance with the relevant ITU-R Recommendations. These methods include, <i>inter alia</i> certain bandwidth expansion techniques, and in particular, in amplitude-modulation systems, the use of the single-sideband technique.
3.5 Transmitting stations shall conform to the frequency tolerances specified in Appendix 2.
Transmitting stations shall conform to the maximum permitted power level for spurious emissions or for unwanted emissions in the spurious domain specified in Appendix 3. (WRC-03)
3.7 Transmitting stations shall conform to the maximum permitted power level for out-of-band emissions, or unwanted emissions in the out-of-band domain, specified for certain services and classes of emission in the present Regulations. In the absence of such specified maximum permitted power levels transmitting stations should, to the maximum extent possible, satisfy the requirements relating to the limitation of the out-of-band emissions or unwanted emissions in the out-of-band domain, specified in the most recent ITU-FR Recommendations (see Resolution 27 (Rev.WRC-03)). (WRC-03)

of the service permit.

levels of unwanted emissions at the lowest values which the state of the technique and the nature

Moreover, every effort should be made to keep frequency tolerances and

#### **RR3-2**

- 3.9 The bandwidths of emissions also shall be such as to ensure the most efficient utilization of the spectrum; in general this requires that bandwidths be kept at the lowest values which the state of the technique and the nature of the service permit. Appendix 1 is provided as a guide for the determination of the necessary bandwidth.
- 3.10 Where bandwidth-expansion techniques are used, the minimum spectral power density consistent with efficient spectrum utilization shall be employed.
- 3.11 Wherever necessary for efficient spectrum use, the receivers used by any service should comply as far as possible with the frequency tolerances of the transmitters of that service, due regard being paid to the Doppler effect where appropriate.
- 3.12 Receiving stations should use equipment with technical characteristics appropriate for the class of emission concerned; in particular, selectivity should be appropriate having regard to No. 3.9 on the bandwidths of emissions.
- 3.13 The performance characteristics of receivers should be adequate to ensure that they do not suffer from interference due to transmitters situated at a reasonable distance and which operate in accordance with these Regulations.
- 3.14 To ensure compliance with these Regulations, administrations shall arrange for frequent checks to be made of the emissions of stations under their jurisdiction. For this purpose, they shall use the means indicated in Article 16, if required. The technique of measurements and the intervals of measurements to be employed shall be, as far as is practicable, in accordance with the most recent ITU-R Recommendations.
- The use of damped wave emissions is forbidden in all stations.

CHAPTER II

Frequencies

## ARTICLE 4

## Assignment and use of frequencies

#### Section I - General rules

4.1	Member States shall endeavour to limit the number of frequencies and the
spectrum used to	the minimum essential to provide in a satisfactory manner the necessary
services. To that of	end they shall endeavour to apply the latest technical advances as soon as
possible (CS 195).	

- 4.2 Member States undertake that in assigning frequencies to stations which are capable of causing harmful interference to the services rendered by the stations of another country, such assignments are to be made in accordance with the Table of Frequency Allocations and other provisions of these Regulations.
- 4.3 Any new assignment or any change of frequency or other basic characteristic of an existing assignment (see Appendix 4) shall be made in such a way as to avoid causing harmful interference to services rendered by stations using frequencies assigned in accordance with the Table of Frequency Allocations in this Chapter and the other provisions of these Regulations, the characteristics of which assignments are recorded in the Master International Frequency Register.
- 4.4 Administrations of the Member States shall not assign to a station any frequency in derogation of either the Table of Frequency Allocations in this Chapter or the other provisions of these Regulations, except on the express condition that such a station, when using such a frequency assignment, shall not cause harmful interference to, and shall not claim protection from harmful interference caused by, a station operating in accordance with the provisions of the Constitution, the Convention and these Regulations.
- 4.5 The frequency assigned to a station of a given service shall be separated from the limits of the band allocated to this service in such a way that, taking account of the frequency band assigned to a station, no harmful interference is caused to services to which frequency bands immediately adjoining are allocated.
- **4.6** For the purpose of resolving cases of harmful interference, the radio astronomy service shall be treated as a radiocommunication service. However, protection from services in other bands shall be afforded the radio astronomy service only to the extent that such services are afforded protection from each other.
- **4.7** For the purpose of resolving cases of harmful interference, the space research (passive) service and the earth exploration-satellite (passive) service shall be afforded protection from different services in other bands only to the extent that these different services are protected from each other.

#### **RR4-2**

- 4.8 Where, in adjacent Regions or sub-Regions, a band of frequencies is allocated to different services of the same category (see Sections I and II of Article 5), the basic principle is the equality of right to operate. Accordingly, the stations of each service in one Region or sub-Region must operate so as not to cause harmful interference to any service of the same or higher category in the other Regions or sub-Regions. (WRC-03)
- **4.9** No provision of these Regulations prevents the use by a station in distress, or by a station providing assistance to it, of any means of radiocommunication at its disposal to attract attention, make known the condition and location of the station in distress, and obtain or provide assistance.
- **4.10** Member States recognize that the safety aspects of radionavigation and other safety services require special measures to ensure their freedom from harmful interference; it is necessary therefore to take this factor into account in the assignment and use of frequencies.
- 4.11 Member States recognize that among frequencies which have long-distance propagation characteristics, those in the bands between 5 MHz and 30 MHz are particularly useful for long-distance communications; they agree to make every possible effort to reserve these bands for such communications. Whenever frequencies in these bands are used for short-or medium-distance communications, the minimum power necessary shall be employed.
- 4.12 To reduce requirements for frequencies in the bands between 5 MHz and 30 MHz and thus to prevent harmful interference to long-distance radiocommunications, administrations are encouraged to use, whenever practicable, any other possible means of communication.
- 4.13 When special circumstances make it indispensable to do so, an administration may, as an exception to the normal methods of working authorized by these Regulations, have recourse to the special methods of working enumerated below, on the sole condition that the characteristics of the stations still conform to those inserted in the Master International Frequency Register:
- 4.14 a) a station in the fixed service or an earth station in the fixed-satellite service may, under the conditions defined in Nos. 5.28 to 5.31, transmit to mobile stations on its normal frequencies;
- **4.15** b) a land station may communicate, under the conditions defined in Nos. **5.28** to **5.31**, with fixed stations in the fixed service or earth stations in the fixed-satellite service or other land stations of the same category.
- **4.15A** Transmissions to or from high altitude platform stations shall be limited to bands specifically identified in Article 5.
- **4.16** However, in circumstances involving the safety of life, or the safety of a ship or aircraft, a land station may communicate with fixed stations or land stations of another category.

- 4.17 Any administration may assign a frequency in a band allocated to the fixed service or allocated to the fixed-satellite service to a station authorized to transmit, unilaterally, from one specified fixed point to one or more specified fixed points provided that such transmissions are not intended to be received directly by the general public.
- 4.18 Any mobile station using an emission which satisfies the frequency tolerance applicable to the coast station with which it is communicating may transmit on the same frequency as the coast station on condition that the latter requests such transmission and that no harmful interference is caused to other stations.
- 4.19 In certain cases provided for in Articles 31 and 51, and Appendix 13, aircraft stations are authorized to use frequencies in the bands allocated to the maritime mobile service for the purpose of communicating with stations of that service (see No. 51.73).
- 4.20 Aircraft earth stations are authorized to use frequencies in the bands allocated to the maritime mobile-satellite service for the purpose of communicating, via the stations of that service, with the public telegraph and telephone networks.
- 4.21 In exceptional cases, land mobile earth stations in the land mobile-satellite service may communicate with stations in the maritime mobile-satellite and aeronautical mobile-satellite services. Such operations shall comply with the relevant provisions of the Radio Regulations relating to those services and shall be subject to agreement among administrations concerned, taking due account of No. 4.10.
- 4.22 Any emission capable of causing harmful interference to distress, alarm, urgency or safety communications on the international distress and emergency frequencies established for these purposes by these Regulations is prohibited. Supplementary distress frequencies available on less than a worldwide basis should be afforded adequate protection.

## ARTICLE 5

## Frequency allocations

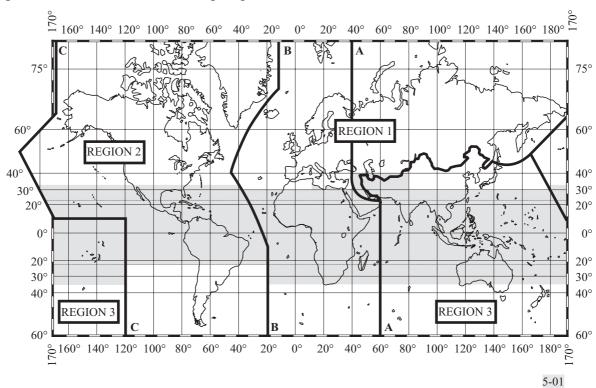
#### Introduction

5.1 In all documents of the Union where the terms *allocation*, *allotment* and *assignment* are to be used, they shall have the meaning given them in Nos. 1.16 to 1.18, the terms used in the three working languages being as follows:

Frequency distribution to	French	English	Spanish
Services	Attribution (attribuer)	Allocation (to allocate)	Atribución (atribuir)
Areas or countries	Allotissement (allotir)	Allotment (to allot)	Adjudicación (adjudicar)
Stations	Assignation (assigner)	Assignment (to assign)	Asignación (asignar)

## Section I - Regions and areas

**5.2** For the allocation of frequencies the world has been divided into three Regions<sup>1</sup> as shown on the following map and described in Nos. **5.3** to **5.9**:



The shaded part represents the Tropical Zones as defined in Nos. 5.16 to 5.20 and 5.21.

<sup>&</sup>lt;sup>1</sup> **5.2.1** It should be noted that where the words "regions" or "regional" are without a capital "R" in these Regulations, they do not relate to the three Regions here defined for purposes of frequency allocation.

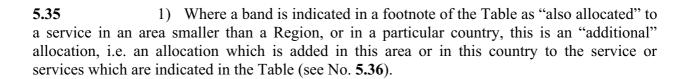
- **5.3** Region 1: Region 1 includes the area limited on the east by line A (lines A, B and C are defined below) and on the west by line B, excluding any of the territory of the Islamic Republic of Iran which lies between these limits. It also includes the whole of the territory of Armenia, Azerbaijan, the Russian Federation, Georgia, Kazakhstan, Mongolia, Uzbekistan, Kyrgyzstan, Tajikistan, Turkmenistan, Turkey and Ukraine and the area to the north of Russian Federation which lies between lines A and C.
- **5.4** Region 2: Region 2 includes the area limited on the east by line B and on the west by line C.
- Region 3: Region 3 includes the area limited on the east by line C and on the west by line A, except any of the territory of Armenia, Azerbaijan, the Russian Federation, Georgia, Kazakhstan, Mongolia, Uzbekistan, Kyrgyzstan, Tajikistan, Turkmenistan, Turkey and Ukraine and the area to the north of Russian Federation. It also includes that part of the territory of the Islamic Republic of Iran lying outside of those limits.
- **5.6** The lines A, B and C are defined as follows:
- 5.7 Line A: Line A extends from the North Pole along meridian 40° East of Greenwich to parallel 40° North; thence by great circle arc to the intersection of meridian 60° East and the Tropic of Cancer; thence along the meridian 60° East to the South Pole.
- 5.8 Line B: Line B extends from the North Pole along meridian  $10^{\circ}$  West of Greenwich to its intersection with parallel  $72^{\circ}$  North; thence by great circle arc to the intersection of meridian  $50^{\circ}$  West and parallel  $40^{\circ}$  North; thence by great circle arc to the intersection of meridian  $20^{\circ}$  West and parallel  $10^{\circ}$  South; thence along meridian  $20^{\circ}$  West to the South Pole.
- 5.9 Line C: Line C extends from the North Pole by great circle arc to the intersection of parallel 65° 30′ North with the international boundary in Bering Strait; thence by great circle arc to the intersection of meridian 165° East of Greenwich and parallel 50° North; thence by great circle arc to the intersection of meridian 170° West and parallel 10° North; thence along parallel 10° North to its intersection with meridian 120° West; thence along meridian 120° West to the South Pole.
- **5.10** For the purposes of these Regulations, the term "African Broadcasting Area" means:
- 5.11 a) African countries, parts of countries, territories and groups of territories situated between the parallels 40° South and 30° North;

- b) islands in the Indian Ocean west of meridian 60° East of Greenwich, situated between the parallel 40° South and the great circle arc joining the points 45° East, 11° 30′ North and 60° East, 15° North;
- 5.13 c) islands in the Atlantic Ocean east of line B defined in No. 5.8 of these Regulations, situated between the parallels 40° South and 30° North.
- 5.14 The "European Broadcasting Area" is bounded on the west by the western boundary of Region 1, on the east by the meridian 40° East of Greenwich and on the south by the parallel 30° North so as to include the northern part of Saudi Arabia and that part of those countries bordering the Mediterranean within these limits. In addition, Iraq, Jordan and that part of the territory of Syrian Arab Republic, Turkey and Ukraine lying outside the above limits are included in the European Broadcasting Area.
- The "European Maritime Area" is bounded to the north by a line extending along parallel 72° North from its intersection with meridian 55° East of Greenwich to its intersection with meridian 5° West, then along meridian 5° West to its intersection with parallel 67° North, thence along parallel 67° North to its intersection with meridian 32° West; to the west by a line extending along meridian 32° West to its intersection with parallel 30° North; to the south by a line extending along parallel 30° North to its intersection with meridian 43° East; to the east by a line extending along meridian 43° East to its intersection with parallel 60° North, thence along parallel 60° North to its intersection with meridian 55° East and thence along meridian 55° East to its intersection with parallel 72° North.
- 5.16 1) The "Tropical Zone" (see map in No. 5.2) is defined as:
- 5.17 a) the whole of that area in Region 2 between the Tropics of Cancer and Capricorn;
- 5.18 b) the whole of that area in Regions 1 and 3 contained between the parallels 30° North and 35° South with the addition of:
- 5.19 i) The area contained between the meridians 40° East and 80° East of Greenwich and the parallels 30° North and 40° North;
- 5.20 ii) that part of Libyan Arab Jamahiriya north of parallel 30° North.
- 5.21 2) In Region 2, the Tropical Zone may be extended to parallel 33° North, subject to special agreements between the countries concerned in that Region (see Article 6).
- **5.22** A sub-Region is an area consisting of two or more countries in the same Region.

# Section II - Categories of services and allocations

5.23	Primary and secondary services
	1) Where, in a box of the Table in Section IV of this Article, a band is s allocated to more than one service, either on a worldwide or Regional basis, such e listed in the following order:
5.25	a) services the names of which are printed in "capitals" (example: FIXED); these are called "primary" services;
5.26	b) services the names of which are printed in "normal characters" (example: Mobile); these are called "secondary" services (see Nos. <b>5.28</b> to <b>5.31</b> ).
<b>5.27</b> MOBILE e	2) Additional remarks shall be printed in normal characters (example: except aeronautical mobile).
5.28	3) Stations of a secondary service:
5.29	a) shall not cause harmful interference to stations of primary services to which frequencies are already assigned or to which frequencies may be assigned at a later date;
5.30	b) cannot claim protection from harmful interference from stations of a primary service to which frequencies are already assigned or may be assigned at a later date;
5.31	c) can claim protection, however, from harmful interference from stations of the same or other secondary service(s) to which frequencies may be assigned at a later date.
	4) Where a band is indicated in a footnote of the Table as allocated to a a secondary basis" in an area smaller than a Region, or in a particular country, this is y service (see Nos. <b>5.28</b> to <b>5.31</b> ).
	5) Where a band is indicated in a footnote of the Table as allocated to a a primary basis", in an area smaller than a Region, or in a particular country, this is a rvice only in that area or country.

#### **5.34** *Additional allocations*



- 5.36 2) If the footnote does not include any restriction on the service or services concerned apart from the restriction to operate only in a particular area or country, stations of this service or these services shall have equality of right to operate with stations of the other primary service or services indicated in the Table.
- **5.37** 3) If restrictions are imposed on an additional allocation in addition to the restriction to operate only in a particular area or country, this is indicated in the footnote of the Table.

#### *5.38 Alternative allocations*

- 5.39 1) Where a band is indicated in a footnote of the Table as "allocated" to one or more services in an area smaller than a Region, or in a particular country, this is an "alternative" allocation, i.e. an allocation which replaces, in this area or in this country, the allocation indicated in the Table (see No. 5.40).
- 5.40 2) If the footnote does not include any restriction on stations of the service or services concerned, apart from the restriction to operate only in a particular area or country, these stations of such a service or services shall have an equality of right to operate with stations of the primary service or services, indicated in the Table, to which the band is allocated in other areas or countries.
- **5.41** 3) If restrictions are imposed on stations of a service to which an alternative allocation is made, in addition to the restriction to operate only in a particular country or area, this is indicated in the footnote.

## **5.42** *Miscellaneous provisions*

- 5.43 1) Where it is indicated in these Regulations that a service or stations in a service may operate in a specific frequency band subject to not causing harmful interference to another service or to another station in the same service, this means also that the service which is subject to not causing harmful interference cannot claim protection from harmful interference caused by the other service or other station in the same service. (WRC-2000)
- **5.43A** 1*bis*) Where it is indicated in these Regulations that a service or stations in a service may operate in a specific frequency band subject to not claiming protection from another service or from another station in the same service, this means also that the service which is subject to not claiming protection shall not cause harmful interference to the other service or other station in the same service. (WRC-2000)

<b>5.44</b> where appearing in propagation.	2) Except if otherwise specified in a footnote, the term "fixed service", n Section IV of this Article, does not include systems using ionospheric scatter
5.45	Not used.
Sec	tion III – Description of the Table of Frequency Allocations
occupies the whol	1) The heading of the Table in Section IV of this Article includes three which corresponds to one of the Regions (see No. 5.2). Where an allocation e of the width of the Table or only one or two of the three columns, this is a ion or a Regional allocation, respectively.
5.47 hand top corner of	2) The frequency band referred to in each allocation is indicated in the left-the part of the Table concerned.
_	3) Within each of the categories specified in Nos. <b>5.25</b> and <b>5.26</b> , services betical order according to the French language. The order of listing does not riority within each category.
<b>5.49</b> Table, that service	4) In the case where there is a parenthetical addition to an allocation in the allocation is restricted to the type of operation so indicated.
<b>5.50</b> service or service allocation concern	5) The footnote references which appear in the Table below the allocated s apply to more than one of the allocated services, or to the whole of the ed. (WRC-2000)
<b>5.51</b> service are applica	6) The footnote references which appear to the right of the name of a able only to that particular service.
5.52 been simplified in	7) In certain cases, the names of countries appearing in the footnotes have order to shorten the text.

# Section IV - Table of Frequency Allocations (See No. 2.1)

# 9-110 kHz

Allocation to services			
Region 1	Region 2	Region 3	
Below 9	(Not allocated)		
	5.53 5.54		
9-14	RADIONAVIGATION		
14-19.95	FIXED		
	MARITIME MOBILE 5.57		
	5.55 5.56		
19.95-20.05	STANDARD FREQUENCY AND	TIME SIGNAL (20 kHz)	
20.05-70	FIXED		
	MARITIME MOBILE 5.57		
	5.56 5.58		
70-72	70-90	70-72	
RADIONAVIGATION 5.60	FIXED	RADIONAVIGATION 5.60	
	MARITIME MOBILE 5.57	Fixed	
	MARITIME RADIO- NAVIGATION 5.60	Maritime mobile 5.57	
	Radiolocation	5.59	
72-84		72-84	
FIXED		FIXED	
MARITIME MOBILE 5.57		MARITIME MOBILE 5.57	
RADIONAVIGATION 5.60		RADIONAVIGATION 5.60	
5.56			
84-86		84-86	
RADIONAVIGATION 5.60		RADIONAVIGATION 5.60	
		Fixed	
		Maritime mobile 5.57	
		5.59	
86-90		86-90	
FIXED		FIXED	
MARITIME MOBILE 5.57		MARITIME MOBILE 5.57	
RADIONAVIGATION		RADIONAVIGATION 5.60	
5.56	5.61		
90-110	RADIONAVIGATION 5.62		
	Fixed		
	5.64		

- 5.53 Administrations authorizing the use of frequencies below 9 kHz shall ensure that no harmful interference is caused thereby to the services to which the bands above 9 kHz are allocated.
- **5.54** Administrations conducting scientific research using frequencies below 9 kHz are urged to advise other administrations that may be concerned in order that such research may be afforded all practicable protection from harmful interference.
- **5.55** Additional allocation: in Armenia, Azerbaijan, Bulgaria, the Russian Federation, Georgia, Kyrgyzstan, Tajikistan and Turkmenistan, the band 14-17 kHz is also allocated to the radionavigation service on a primary basis. (WRC-2000)
- 5.56 The stations of services to which the bands 14-19.95 kHz and 20.05-70 kHz and in Region 1 also the bands 72-84 kHz and 86-90 kHz are allocated may transmit standard frequency and time signals. Such stations shall be afforded protection from harmful interference. In Armenia, Azerbaijan, Belarus, Bulgaria, the Russian Federation, Georgia, Kazakhstan, Mongolia, Kyrgyzstan, Slovakia, the Czech Rep., Tajikistan and Turkmenistan, the frequencies 25 kHz and 50 kHz will be used for this purpose under the same conditions. (WRC-03)
- 5.57 The use of the bands 14-19.95 kHz, 20.05-70 kHz and 70-90 kHz (72-84 kHz and 86-90 kHz in Region 1) by the maritime mobile service is limited to coast radiotelegraph stations (A1A and F1B only). Exceptionally, the use of class J2B or J7B emissions is authorized subject to the necessary bandwidth not exceeding that normally used for class A1A or F1B emissions in the band concerned.
- **5.58** Additional allocation: in Armenia, Azerbaijan, the Russian Federation, Georgia, Kazakhstan, Kyrgyzstan, Tajikistan and Turkmenistan, the band 67-70 kHz is also allocated to the radionavigation service on a primary basis. (WRC-2000)
- **5.59** *Different category of service:* in Bangladesh and Pakistan, the allocation of the bands 70-72 kHz and 84-86 kHz to the fixed and maritime mobile services is on a primary basis (see No. **5.33**). (WRC-2000)
- **5.60** In the bands 70-90 kHz (70-86 kHz in Region 1) and 110-130 kHz (112-130 kHz in Region 1), pulsed radionavigation systems may be used on condition that they do not cause harmful interference to other services to which these bands are allocated.
- 5.61 In Region 2, the establishment and operation of stations in the maritime radionavigation service in the bands 70-90 kHz and 110-130 kHz shall be subject to agreement obtained under No. 9.21 with administrations whose services, operating in accordance with the Table, may be affected. However, stations of the fixed, maritime mobile and radiolocation services shall not cause harmful interference to stations in the maritime radionavigation service established under such agreements.
- **5.62** Administrations which operate stations in the radionavigation service in the band 90-110 kHz are urged to coordinate technical and operating characteristics in such a way as to avoid harmful interference to the services provided by these stations.
- **5.63** (SUP WRC-97)
- 5.64 Only classes A1A or F1B, A2C, A3C, F1C or F3C emissions are authorized for stations of the fixed service in the bands allocated to this service between 90 kHz and 160 kHz (148.5 kHz in Region 1) and for stations of the maritime mobile service in the bands allocated to this service between 110 kHz and 160 kHz (148.5 kHz in Region 1). Exceptionally, class J2B or J7B emissions are also authorized in the bands between 110 kHz and 160 kHz (148.5 kHz in Region 1) for stations of the maritime mobile service.

110-255 kHz

Allocation to services			
Region 1	Region 2	Region 3	
110-112	110-130	110-112	
FIXED	FIXED	FIXED	
MARITIME MOBILE	MARITIME MOBILE	MARITIME MOBILE	
RADIONAVIGATION	MARITIME RADIO- NAVIGATION 5.60	RADIONAVIGATION 5.60	
5.64	Radiolocation	5.64	
112-115		112-117.6	
RADIONAVIGATION 5.60		RADIONAVIGATION 5.60	
115-117.6		Fixed	
RADIONAVIGATION 5.60		Maritime mobile	
Fixed			
Maritime mobile			
5.64 5.66		5.64 5.65	
117.6-126		117.6-126	
FIXED		FIXED	
MARITIME MOBILE		MARITIME MOBILE	
RADIONAVIGATION 5.60		RADIONAVIGATION 5.60	
5.64		5.64	
126-129		126-129	
RADIONAVIGATION 5.60		RADIONAVIGATION 5.60	
		Fixed	
		Maritime mobile	
		5.64 5.65	
129-130		129-130	
FIXED		FIXED	
MARITIME MOBILE		MARITIME MOBILE	
RADIONAVIGATION 5.60		RADIONAVIGATION 5.60	
5.64	5.61 5.64	5.64	
130-148.5	130-160	130-160	
FIXED	FIXED	FIXED	
MARITIME MOBILE	MARITIME MOBILE	MARITIME MOBILE	
5.64 5.67		RADIONAVIGATION	
148.5-255	5.64	5.64	
BROADCASTING	160-190	160-190	
	FIXED	FIXED	
		Aeronautical radionavigation	
	190-200		
	AERONAUTICAL RAD	IONAVIGATION	
5.68 5.69 5.70			

- **5.65** Different category of service: in Bangladesh, the allocation of the bands 112-117.6 kHz and 126-129 kHz to the fixed and maritime mobile services is on a primary basis (see No. **5.33**). (WRC-2000)
- **5.66** Different category of service: in Germany, the allocation of the band 115-117.6 kHz to the fixed and maritime mobile services is on a primary basis (see No. **5.33**) and to the radionavigation service on a secondary basis (see No. **5.32**).
- **5.67** *Additional allocation:* in Azerbaijan, Bulgaria, Mongolia, Kyrgyzstan, Romania and Turkmenistan, the band 130-148.5 kHz is also allocated to the radionavigation service on a secondary basis. Within and between these countries this service shall have an equal right to operate. (WRC-2000)
- **5.68** Alternative allocation: in Angola, Burundi, Congo (Rep. of the), Malawi, the Dem. Rep. of the Congo, Rwanda and South Africa, the band 160-200 kHz is allocated to the fixed service on a primary basis. (WRC-03)
- **5.69** Additional allocation: in Somalia, the band 200-255 kHz is also allocated to the aeronautical radionavigation service on a primary basis.
- **5.70** *Alternative allocation:* in Angola, Botswana, Burundi, Cameroon, the Central African Rep., Congo (Rep. of the), Ethiopia, Lesotho, Madagascar, Malawi, Mozambique, Namibia, Nigeria, Oman, the Dem. Rep. of the Congo, Rwanda, South Africa, Swaziland, Tanzania, Chad, Zambia and Zimbabwe, the band 200-283.5 kHz is allocated to the aeronautical radionavigation service on a primary basis. (WRC-03)

## 200-495 kHz

	Allocation to services	
Region 1 Region 2 Region 3		
	200-275	200-285
255-283.5	AERONAUTICAL	AERONAUTICAL
BROADCASTING	RADIONAVIGATION	RADIONAVIGATION
AERONAUTICAL	Aeronautical mobile	Aeronautical mobile
RADIONAVIGATION	275-285	
5.70 5.71	AERONAUTICAL RADIONAVIGATION	
283.5-315	Aeronautical mobile	
AERONAUTICAL	Maritime radionavigation	
RADIONAVIGATION	(radiobeacons)	
MARITIME RADIONAVIGATION	285-315	
(radiobeacons) 5.73	AERONAUTICAL RADION	AVIGATION
5.72 5.74	MARITIME RADIONAVIGA	
315-325	315-325	315-325
AERONAUTICAL	MARITIME	AERONAUTICAL
RADIONAVIGATION	RADIONAVIGATION	RADIONAVIGATION
Maritime radionavigation	(radiobeacons) 5.73	MARITIME
(radiobeacons) 5.73	Aeronautical radionavigation	RADIONAVIGATION (radiobeacons) 5.73
5.72 5.75		(radiooeacons) 5.75
325-405	325-335	325-405
AERONAUTICAL	AERONAUTICAL	AERONAUTICAL
RADIONAVIGATION	RADIONAVIGATION	RADIONAVIGATION
	Aeronautical mobile	Aeronautical mobile
	Maritime radionavigation (radiobeacons)	
	335-405	
	AERONAUTICAL	
5.70	RADIONAVIGATION	
5.72	Aeronautical mobile	
<b>405-415</b> RADIONAVIGATION 5.76	405-415  RADIONAVIGATION 5.76	
5.72	Aeronautical mobile	
415-435	415-495	
MARITIME MOBILE 5.79	MARITIME MOBILE 5.79 5	5.79A
AERONAUTICAL	Aeronautical radionavigation	
RADIONAVIGATION		- · - <del>-</del>
5.72		
435-495		
MARITIME MOBILE 5.79 5.79A		
Aeronautical radionavigation		
5.72 5.82	5.77 5.78 5.82	

- **5.71** *Alternative allocation:* in Tunisia, the band 255-283.5 kHz is allocated to the broadcasting service on a primary basis.
- 5.72 Norwegian stations of the fixed service situated in northern areas (north of 60° N) subject to auroral disturbances are allowed to continue operation on four frequencies in the bands 283.5-490 kHz and 510-526.5 kHz.
- 5.73 The band 285-325 kHz (283.5-325 kHz in Region 1) in the maritime radionavigation service may be used to transmit supplementary navigational information using narrow-band techniques, on condition that no harmful interference is caused to radiobeacon stations operating in the radionavigation service. (WRC-97)
- **5.74** *Additional Allocation:* in Region 1, the frequency band 285.3-285.7 kHz is also allocated to the maritime radionavigation service (other than radiobeacons) on a primary basis.
- **5.75** *Different category of service:* in Armenia, Azerbaijan, Belarus, the Russian Federation, Georgia, Moldova, Kyrgyzstan, Tajikistan, Turkmenistan, Ukraine and the Black Sea areas of Bulgaria and Romania, the allocation of the band 315-325 kHz to the maritime radionavigation service is on a primary basis under the condition that in the Baltic Sea area, the assignment of frequencies in this band to new stations in the maritime or aeronautical radionavigation services shall be subject to prior consultation between the administrations concerned. (WRC-2000)
- 5.76 The frequency 410 kHz is designated for radio direction-finding in the maritime radionavigation service. The other radionavigation services to which the band 405-415 kHz is allocated shall not cause harmful interference to radio direction-finding in the band 406.5-413.5 kHz.
- 5.77 Different category of service: in Australia, China, the French Overseas Territories of Region 3, India, Indonesia (until 1 January 2005), Iran (Islamic Republic of), Japan, Pakistan, Papua New Guinea and Sri Lanka, the allocation of the band 415-495 kHz to the aeronautical radionavigation service is on a primary basis. Administrations in these countries shall take all practical steps necessary to ensure that aeronautical radionavigation stations in the band 435-495 kHz do not cause interference to reception by coast stations of ship stations transmitting on frequencies designated for ship stations on a worldwide basis (see No. 52.39). (WRC-2000)
- **5.78** *Different category of service:* in Cuba, the United States of America and Mexico, the allocation of the band 415-435 kHz to the aeronautical radionavigation service is on a primary basis.
- **5.79** The use of the bands 415-495 kHz and 505-526.5 kHz (505-510 kHz in Region 2) by the maritime mobile service is limited to radiotelegraphy.
- **5.79A** When establishing coast stations in the NAVTEX service on the frequencies 490 kHz, 518 kHz and 4 209.5 kHz, administrations are strongly recommended to coordinate the operating characteristics in accordance with the procedures of the International Maritime Organization (IMO) (see Resolution **339** (Rev.WRC-97))\*. (WRC-97)
- **5.80** In Region 2, the use of the band 435-495 kHz by the aeronautical radionavigation service is limited to non-directional beacons not employing voice transmission.
- **5.81** (SUP WRC-2000)
- 5.82 In the maritime mobile service, the frequency 490 kHz is, from the date of full implementation of the GMDSS (see Resolution 331 (Rev.WRC-97))\*, to be used exclusively for the transmission by coast stations of navigational and meteorological warnings and urgent information to ships, by means of narrow-band direct-printing telegraphy. The conditions for use of the frequency 490 kHz are prescribed in Articles 31 and 52. In using the band 415-495 kHz for the aeronautical radionavigation service, administrations are requested to ensure that no harmful interference is caused to the frequency 490 kHz. (WRC-97)

<sup>\*</sup> Note by the Secretariat: This Resolution was revised by WRC-03.

495-1 800 kHz

Allocation to services		
Region 1	Region 2	Region 3
495-505	MOBILE (distress and calling)	
	5.83	
505-526.5	505-510	505-526.5
MARITIME MOBILE 5.79 5.79A 5.84	MARITIME MOBILE 5.79	MARITIME MOBILE 5.79 5.79A 5.84
AERONAUTICAL RADIONAVIGATION		AERONAUTICAL RADIONAVIGATION
		Aeronautical mobile
	510-525	Land mobile
	MOBILE 5.79A 5.84	
	AERONAUTICAL RADIONAVIGATION	
5.72	525-535	
526.5-1 606.5	BROADCASTING 5.86	526.5-535
BROADCASTING	AERONAUTICAL	BROADCASTING
	RADIONAVIGATION	Mobile
		5.88
	535-1 605	535-1 606.5
	BROADCASTING	BROADCASTING
5.87 5.87A	1 605-1 625	
1 606.5-1 625	BROADCASTING 5.89	1 606.5-1 800
FIXED		FIXED
MARITIME MOBILE 5.90		MOBILE
LAND MOBILE		RADIOLOCATION
		RADIONAVIGATION
5.92	5.90	
1 625-1 635	1 625-1 705	
RADIOLOCATION	FIXED	
	MOBILE	
	BROADCASTING 5.89	
5.93	Radiolocation	
1 635-1 800	5.90	
FIXED	1 705-1 800	
MARITIME MOBILE 5.90	FIXED	
LAND MOBILE	MOBILE	
	RADIOLOCATION	
	AERONAUTICAL	
5.92 5.96	RADIONAVIGATION	5.91

- **5.83** The frequency 500 kHz is an international distress and calling frequency for Morse radiotelegraphy. The conditions for its use are prescribed in Articles **31** and **52**, and in Appendix **13**.
- 5.84 The conditions for the use of the frequency 518 kHz by the maritime mobile service are prescribed in Articles 31 and 52 and in Appendix 13. (WRC-97)
- **5.85** Not used.
- **5.86** In Region 2, in the band 525-535 kHz the carrier power of broadcasting stations shall not exceed 1 kW during the day and 250 W at night.
- **5.87** *Additional allocation:* in Angola, Botswana, Lesotho, Malawi, Mozambique, Namibia, South Africa, Swaziland and Zimbabwe, the band 526.5-535 kHz is also allocated to the mobile service on a secondary basis. (WRC-03)
- **5.87A** Additional allocation: in Uzbekistan, the band 526.5-1606.5 kHz is also allocated to the radionavigation service on a primary basis. Such use is subject to agreement obtained under No. **9.21** with administrations concerned and limited to ground-based radiobeacons in operation on 27 October 1997 until the end of their lifetime. (WRC-97)
- **5.88** *Additional allocation:* in China, the band 526.5-535 kHz is also allocated to the aeronautical radionavigation service on a secondary basis.
- **5.89** In Region 2, the use of the band 1 605-1 705 kHz by stations of the broadcasting service is subject to the Plan established by the Regional Administrative Radio Conference (Rio de Janeiro, 1988).

The examination of frequency assignments to stations of the fixed and mobile services in the band 1625-1705 kHz shall take account of the allotments appearing in the Plan established by the Regional Administrative Radio Conference (Rio de Janeiro, 1988).

- **5.90** In the band 1605-1705 kHz, in cases where a broadcasting station of Region 2 is concerned, the service area of the maritime mobile stations in Region 1 shall be limited to that provided by ground-wave propagation.
- **5.91** Additional allocation: in the Philippines and Sri Lanka, the band 1 606.5-1 705 kHz is also allocated to the broadcasting service on a secondary basis. (WRC-97)
- 5.92 Some countries of Region 1 use radiodetermination systems in the bands 1 606.5-1 625 kHz, 1 635-1 800 kHz, 1 850-2 160 kHz, 2 194-2 300 kHz, 2 502-2 850 kHz and 3 500-3 800 kHz, subject to agreement obtained under No. 9.21. The radiated mean power of these stations shall not exceed 50 W.
- 5.93 Additional allocation: in Angola, Armenia, Azerbaijan, Belarus, the Russian Federation, Georgia, Hungary, Kazakhstan, Latvia, Lithuania, Moldova, Mongolia, Nigeria, Uzbekistan, Poland, Kyrgyzstan, Slovakia, the Czech Rep., Tajikistan, Chad, Turkmenistan and Ukraine, the bands 1 625-1 635 kHz, 1 800-1 810 kHz and 2 160-2 170 kHz and, in Bulgaria, the bands 1 625-1 635 kHz and 1 800-1 810 kHz, are also allocated to the fixed and land mobile services on a primary basis, subject to agreement obtained under No. 9.21. (WRC-2000)
- **5.94** and **5.95** Not used.
- 5.96 In Germany, Armenia, Austria, Azerbaijan, Belarus, Denmark, Estonia, the Russian Federation, Finland, Georgia, Hungary, Ireland, Iceland, Israel, Kazakhstan, Latvia, Liechtenstein, Lithuania, Malta, Moldova, Norway, Uzbekistan, Poland, Kyrgyzstan, Slovakia, the Czech Rep., the United Kingdom, Sweden, Switzerland, Tajikistan, Turkmenistan and Ukraine, administrations may allocate up to 200 kHz to their amateur service in the bands 1715-1800 kHz and 1850-2000 kHz. However, when allocating the bands within this range to their amateur service, administrations shall, after prior consultation with administrations of neighbouring countries, take such steps as may be necessary to prevent harmful interference from their amateur service to the fixed and mobile services of other countries. The mean power of any amateur station shall not exceed 10 W. (WRC-03)

1 800-2 194 kHz

Allocation to services		
Region 1	Region 2	Region 3
1 800-1 810	1 800-1 850	1 800-2 000
RADIOLOCATION	AMATEUR	AMATEUR
5.93		FIXED
1 810-1 850		MOBILE except aeronautical mobile
AMATEUR		RADIONAVIGATION
5.98 5.99 5.100 5.101		Radiolocation
1 850-2 000	1 850-2 000	
FIXED	AMATEUR	
MOBILE except aeronautical	FIXED	
mobile	MOBILE except aeronautical mobile	
	RADIOLOCATION	
	RADIONAVIGATION	
5.92 5.96 5.103	5.102	5.97
2 000-2 025	2 000-2 065	
FIXED	FIXED	
MOBILE except aeronautical mobile (R)	MOBILE	
5.92 5.103		
2 025-2 045		
FIXED		
MOBILE except aeronautical mobile (R)		
Meteorological aids 5.104		
5.92 5.103		
2 045-2 160		
FIXED	2 065-2 107	
MARITIME MOBILE	MARITIME MOBILE 5.105	
LAND MOBILE	5.106	
5.92	2 107-2 170	
2 160-2 170	FIXED	
RADIOLOCATION	MOBILE	
5.93 5.107		
2 170-2 173.5 M	MARITIME MOBILE	
	MOBILE (distress and calling)	
5.108 5.109 5.110 5.111		
2 190.5-2 194	MARITIME MOBILE	

- 5.97 In Region 3, the Loran system operates either on  $1\,850\,\mathrm{kHz}$  or  $1\,950\,\mathrm{kHz}$ , the bands occupied being  $1\,825-1\,875\,\mathrm{kHz}$  and  $1\,925-1\,975\,\mathrm{kHz}$  respectively. Other services to which the band  $1\,800-2\,000\,\mathrm{kHz}$  is allocated may use any frequency therein on condition that no harmful interference is caused to the Loran system operating on  $1\,850\,\mathrm{kHz}$  or  $1\,950\,\mathrm{kHz}$ .
- **5.98** Alternative allocation: in Angola, Armenia, Azerbaijan, Belarus, Belgium, Bulgaria, Cameroon, Congo (Rep. of the), Denmark, Egypt, Eritrea, Spain, Ethiopia, the Russian Federation, Georgia, Greece, Italy, Kazakhstan, Lebanon, Lithuania, Moldova, the Syrian Arab Republic, Kyrgyzstan, Somalia, Tajikistan, Turisia, Turkmenistan, Turkey and Ukraine, the band 1810-1830 kHz is allocated to the fixed and mobile, except aeronautical mobile, services on a primary basis. (WRC-03)
- **5.99** Additional allocation: in Saudi Arabia, Austria, Bosnia and Herzegovina, Iraq, the Libyan Arab Jamahiriya, Uzbekistan, Slovakia, Romania, Serbia and Montenegro. Slovenia, Chad, and Togo, the band 1810-1830 kHz is also allocated to the fixed and mobile, except aeronautical mobile, services on a primary basis. (WRC-03)
- 5.100 In Region 1, the authorization to use the band 1810-1830 kHz by the amateur service in countries situated totally or partially north of 40° N shall be given only after consultation with the countries mentioned in Nos. 5.98 and 5.99 to define the necessary steps to be taken to prevent harmful interference between amateur stations and stations of other services operating in accordance with Nos. 5.98 and 5.99.
- **5.101** Alternative allocation: in Burundi and Lesotho, the band 1 810-1 850 kHz is allocated to the fixed and mobile, except aeronautical mobile, services on a primary basis.
- **5.102** *Alternative allocation:* in Argentina, Bolivia, Chile, Mexico, Paraguay, Peru, Uruguay and Venezuela, the band 1 850-2 000 kHz is allocated to the fixed, mobile except aeronautical mobile, radiolocation and radionavigation services on a primary basis.
- 5.103 In Region 1, in making assignments to stations in the fixed and mobile services in the bands 1850-2045 kHz, 2194-2498 kHz, 2502-2625 kHz and 2650-2850 kHz, administrations should bear in mind the special requirements of the maritime mobile service.
- **5.104** In Region 1, the use of the band 2 025-2 045 kHz by the meteorological aids service is limited to oceanographic buoy stations.
- 5.105 In Region 2, except in Greenland, coast stations and ship stations using radiotelephony in the band 2065-2107 kHz shall be limited to class J3E emissions and to a peak envelope power not exceeding 1 kW. Preferably, the following carrier frequencies should be used: 2065.0 kHz, 2079.0 kHz, 2082.5 kHz, 2086.0 kHz, 2093.0 kHz, 2096.5 kHz, 2100.0 kHz and 2103.5 kHz. In Argentina and Uruguay, the carrier frequencies 2068.5 kHz and 2075.5 kHz are also used for this purpose, while the frequencies within the band 2072-2075.5 kHz are used as provided in No. 52.165.
- 5.106 In Regions 2 and 3, provided no harmful interference is caused to the maritime mobile service, the frequencies between 2 065 kHz and 2 107 kHz may be used by stations of the fixed service communicating only within national borders and whose mean power does not exceed 50 W. In notifying the frequencies, the attention of the Bureau should be drawn to these provisions.
- **5.107** *Additional allocation:* in Saudi Arabia, Eritrea, Ethiopia, Iraq, the Libyan Arab Jamahiriya, Lesotho, Somalia and Swaziland, the band 2 160-2 170 kHz is also allocated to the fixed and mobile, except aeronautical mobile (R), services on a primary basis. The mean power of stations in these services shall not exceed 50 W. (WRC-03)
- **5.108** The carrier frequency 2 182 kHz is an international distress and calling frequency for radiotelephony. The conditions for the use of the band 2 173.5-2 190.5 kHz are prescribed in Articles **31** and **52** and in Appendix **13**.

- **5.109** The frequencies 2 187.5 kHz, 4 207.5 kHz, 6 312 kHz, 8 414.5 kHz, 12 577 kHz and 16 804.5 kHz are international distress frequencies for digital selective calling. The conditions for the use of these frequencies are prescribed in Article **31**.
- **5.110** The frequencies 2 174.5 kHz, 4 177.5 kHz, 6 268 kHz, 8 376.5 kHz, 12 520 kHz and 16 695 kHz are international distress frequencies for narrow-band direct-printing telegraphy. The conditions for the use of these frequencies are prescribed in Article **31**.
- 5.111 The carrier frequencies 2 182 kHz, 3 023 kHz, 5 680 kHz, 8 364 kHz and the frequencies 121.5 MHz, 156.8 MHz and 243 MHz may also be used, in accordance with the procedures in force for terrestrial radiocommunication services, for search and rescue operations concerning manned space vehicles. The conditions for the use of the frequencies are prescribed in Article 31 and in Appendix 13.

The same applies to the frequencies  $10\,003$  kHz,  $14\,993$  kHz and  $19\,993$  kHz, but in each of these cases emissions must be confined in a band of  $\pm 3$  kHz about the frequency.

## 2 194-3 230 kHz

Allocation to services		
Region 1	Region 2	Region 3
2 194-2 300	2 194-2 300	
FIXED	FIXED	
MOBILE except aeronautical mobile (R)	MOBILE	
5.92 5.103 5.112	5.112	
2 300-2 498	2 300-2 495	
FIXED	FIXED	
MOBILE except aeronautical mobile (R)	MOBILE BROADCASTING 5.113	
BROADCASTING 5.113		
5.103	2 495-2 501	AND TO GLOVE (25001H)
2 498-2 501	STANDARD FREQUENCY	AND TIME SIGNAL (2 500 kHz)
STANDARD FREQUENCY AND TIME SIGNAL (2 500 kHz)		
2 501-2 502	STANDARD FREQUENCY AND T	IME SIGNAL
	Space Research	
2 502-2 625	2 502-2 505	
FIXED	STANDARD FREQUENCY	AND TIME SIGNAL
MOBILE except aeronautical	2 505-2 850	
mobile (R)	FIXED	
5.92 5.103 5.114	MOBILE	
2 625-2 650		
MARITIME MOBILE		
MARITIME RADIONAVIGATION		
5.92		
2 650-2 850		
FIXED		
MOBILE except aeronautical mobile (R)		
5.92 5.103		
2 850-3 025	AERONAUTICAL MOBILE (R)	
	5.111 5.115	
3 025-3 155	AERONAUTICAL MOBILE (OR)	
3 155-3 200	FIXED	
	MOBILE except aeronautical mobile	(R)
	5.116 5.117	
3 200-3 230	FIXED	
	MOBILE except aeronautical mobile	(R)
	BROADCASTING 5.113	
	5.116	

- **5.112** Alternative allocation: in Bosnia and Herzegovina, Denmark, Malta, Serbia and Montenegro. and Sri Lanka, the band 2 194-2 300 kHz is allocated to the fixed and mobile, except aeronautical mobile, services on a primary basis. (WRC-03)
- **5.113** For the conditions for the use of the bands 2 300-2 495 kHz (2 498 kHz in Region 1), 3 200-3 400 kHz, 4 750-4 995 kHz and 5 005-5 060 kHz by the broadcasting service, see Nos. **5.16** to **5.20**, **5.21** and **23.3** to **23.10**.
- **5.114** *Alternative allocation:* in Bosnia and Herzegovina, Denmark, Iraq, Malta, and Serbia and Montenegro, the band 2 502-2 625 kHz is allocated to the fixed and mobile, except aeronautical mobile, services on a primary basis. (WRC-03)
- 5.115 The carrier (reference) frequencies 3 023 kHz and 5 680 kHz may also be used, in accordance with Article 31 and Appendix 13 by stations of the maritime mobile service engaged in coordinated search and rescue operations.
- 5.116 Administrations are urged to authorize the use of the band 3 155-3 195 kHz to provide a common worldwide channel for low power wireless hearing aids. Additional channels for these devices may be assigned by administrations in the bands between 3 155 kHz and 3 400 kHz to suit local needs.

It should be noted that frequencies in the range 3 000 kHz to 4 000 kHz are suitable for hearing aid devices which are designed to operate over short distances within the induction field.

**5.117** *Alternative allocation:* in Bosnia and Herzegovina, Côte d'Ivoire, Denmark, Egypt, Liberia, Malta, Serbia and Montenegro, Sri Lanka and Togo, the band 3 155-3 200 kHz is allocated to the fixed and mobile, except aeronautical mobile, services on a primary basis. (WRC-03)

## 3 230-5 003 kHz

Allocation to services		
Region 1	Region 2	Region 3
3 230-3 400	FIXED	
	MOBILE except aeronautical mobile	
	BROADCASTING 5.113	
	5.116 5.118	
3 400-3 500	AERONAUTICAL MOBILE (R)	
3 500-3 800	3 500-3 750	3 500-3 900
AMATEUR	AMATEUR	AMATEUR
FIXED		FIXED
MOBILE except aeronautical		MOBILE
mobile	5.119	_
5.92	3 750-4 000	
3 800-3 900	AMATEUR	
FIXED	FIXED	
AERONAUTICAL MOBILE (OR)	MOBILE except aeronautical	
LAND MOBILE	mobile (R)	
3 900-3 950		3 900-3 950
AERONAUTICAL MOBILE (OR)		AERONAUTICAL MOBILE
5.123		BROADCASTING
3 950-4 000		3 950-4 000
FIXED		FIXED
BROADCASTING		BROADCASTING
	5.122 5.125	5.126
4 000-4 063	FIXED	1
	MARITIME MOBILE 5.127	
	5.126	
4 063-4 438	MARITIME MOBILE 5.79A 5.109	5.110 5.130 5.131 5.132
	5.128 5.129	
4 438-4 650		4 438-4 650
FIXED		FIXED
MOBILE except aeronautical mobile (R)		MOBILE except aeronautical
		mobile
4 650-4 700	AERONAUTICAL MOBILE (R)	
4 700-4 750	AERONAUTICAL MOBILE (OR)	
4 750-4 850	4 750-4 850	4 750-4 850
FIXED	FIXED	FIXED
AERONAUTICAL MOBILE (OR)	MOBILE except aeronautical	BROADCASTING 5.113
LAND MOBILE	mobile (R)	Land mobile
BROADCASTING 5.113	BROADCASTING 5.113	
4 850-4 995	FIXED	1
	LAND MOBILE	
BROADCASTING 5.113		
STANDARD FREQUENCY AND TIME SIGNAL (5 000 kHz)		

- **5.118** *Additional allocation:* in the United States, Mexico, Peru and Uruguay, the band 3 230-3 400 kHz is also allocated to the radiolocation service on a secondary basis. (WRC-03)
- **5.119** *Additional allocation:* in Honduras, Mexico, Peru and Venezuela, the band 3 500-3 750 kHz is also allocated to the fixed and mobile services on a primary basis.
- **5.120** (SUP WRC-2000)
- **5.121** Not used.
- **5.122** *Alternative allocation:* in Argentina, Bolivia, Chile, Ecuador, Paraguay, Peru and Uruguay, the band 3 750-4 000 kHz is allocated to the fixed and mobile, except aeronautical mobile, services on a primary basis.
- **5.123** *Additional allocation:* in Botswana, Lesotho, Malawi, Mozambique, Namibia, South Africa, Swaziland, Zambia and Zimbabwe, the band 3 900-3 950 kHz is also allocated to the broadcasting service on a primary basis, subject to agreement obtained under No. **9.21**.
- **5.124** (SUP WRC-2000)
- **5.125** Additional allocation: in Greenland, the band 3 950-4000 kHz is also allocated to the broadcasting service on a primary basis. The power of the broadcasting stations operating in this band shall not exceed that necessary for a national service and shall in no case exceed 5 kW.
- **5.126** In Region 3, the stations of those services to which the band 3 995-4 005 kHz is allocated may transmit standard frequency and time signals.
- **5.127** The use of the band 4 000-4 063 kHz by the maritime mobile service is limited to ship stations using radiotelephony (see No. **52.220** and Appendix **17**).
- 5.128 In Afghanistan, Argentina, Armenia, Azerbaijan, Belarus, Botswana, Burkina Faso, the Central African Rep., China, the Russian Federation, Georgia, India, Kazakhstan, Mali, Niger, Kyrgyzstan, Tajikistan, Chad, Turkmenistan and Ukraine, in the bands 4063-4123 kHz, 4130-4133 kHz and 4408-4438 kHz, stations of limited power in the fixed service which are situated at least 600 km from the coast may operate on condition that harmful interference is not caused to the maritime mobile service. (WRC-97)
- 5.129 On condition that harmful interference is not caused to the maritime mobile service, the frequencies in the bands 4063-4123 kHz and 4130-4438 kHz may be used exceptionally by stations in the fixed service communicating only within the boundary of the country in which they are located with a mean power not exceeding 50 W.
- 5.130 The conditions for the use of the carrier frequencies 4125 kHz and 6215 kHz are prescribed in Articles 31 and 52 and in Appendix 13.
- **5.131** The frequency 4 209.5 kHz is used exclusively for the transmission by coast stations of meteorological and navigational warnings and urgent information to ships by means of narrow-band direct-printing techniques. (WRC-97)
- 5.132 The frequencies 4210 kHz, 6314 kHz, 8416.5 kHz, 12579 kHz, 16806.5 kHz, 19680.5 kHz, 22376 kHz and 26100.5 kHz are the international frequencies for the transmission of maritime safety information (MSI) (see Appendix 17).

## 5 003-7 450 kHz

Allocation to services		
Region 1	Region 2	Region 3
5 003-5 005	STANDARD FREQUENCY AND TI	ME SIGNAL
	Space research	
5 005-5 060	FIXED	
	BROADCASTING 5.113	
5 060-5 250	FIXED	
	Mobile except aeronautical mobile	
	5.133	
5 250-5 450	FIXED	
- 1-0 - 100	MOBILE except aeronautical mobile	T 470 7 400
5 450-5 480	5 450-5 480	5 450-5 480
FIXED	AERONAUTICAL MOBILE (R)	FIXED
AERONAUTICAL MOBILE (OR) LAND MOBILE		AERONAUTICAL MOBILE (OR) LAND MOBILE
5 480-5 680	AERONAUTICAL MOBILE (R)	LAND MOBILE
3 400-3 000	5.111 5.115	
5 680-5 730	AERONAUTICAL MOBILE (OR)	
3 000 3 730	5.111 5.115	
5 730-5 900	5 730-5 900	5 730-5 900
FIXED	FIXED	FIXED
LAND MOBILE	MOBILE except aeronautical	Mobile except aeronautical
	mobile (R)	mobile (R)
5 900-5 950	BROADCASTING 5.134	
	5.136	
5 950-6 200	BROADCASTING	
6 200-6 525	MARITIME MOBILE 5.109 5.110 :	5.130 5.132
6 525-6 685	5.137	
	AERONAUTICAL MOBILE (R)	
6 685-6 765 6 765-7 000	AERONAUTICAL MOBILE (OR)	
0 /05-/ 000	FIXED  MORIL F except peropautical mobile (	(P)
	MOBILE except aeronautical mobile (R) 5.138 5.138A 5.139	
7 000-7 100	5.138 5.138A 5.139 AMATEUR	
, 000 / 100	AMATEUR AMATEUR-SATELLITE	
	5.140 5.141 5.141A	
7 100-7 200	AMATEUR	
	5.141A 5.141B 5.141C 5.142	
7 200-7 300	7 200-7 300	7 200-7 300
BROADCASTING	AMATEUR	BROADCASTING
	5.142	
7 300-7 400	BROADCASTING 5.134	
	5.143 5.143A 5.143B 5.143C 5.143	D
7 400-7 450	7 400-7 450	7 400-7 450
BROADCASTING	FIXED	BROADCASTING
5.143B 5.143C	MOBILE except aeronautical mobile (R)	5.143A 5.143C
J.17JU J.17JC	moone (IC)	J.17JA J.17JC

- 5.133 Different category of service: in Armenia, Azerbaijan, Belarus, the Russian Federation, Georgia, Kazakhstan, Latvia, Lithuania, Moldova, Uzbekistan, Kyrgyzstan, Tajikistan, Turkmenistan and Ukraine, the allocation of the band 5 130-5 250 kHz to the mobile, except aeronautical mobile, service is on a primary basis (see No. 5.33).
- 5.134 The use of the bands 5 900-5 950 kHz, 7 300-7 350 kHz, 9 400-9 500 kHz, 11 600-11 650 kHz, 12 050-12 100 kHz, 13 570-13 600 kHz, 13 800-13 870 kHz, 15 600-15 800 kHz, 17 480-17 550 kHz and 18 900-19 020 kHz by the broadcasting service as from 1 April 2007 is subject to the application of the procedure of Article 12. Administrations are encouraged to use these bands to facilitate the introduction of digitally modulated emissions in accordance with the provisions of Resolution 517 (Rev.WRC-03). (WRC-03)
- **5.135** (SUP WRC-97)
- 5.136 The band 5 900-5 950 kHz is allocated, until 1 April 2007, to the fixed service on a primary basis, as well as to the following services: in Region 1 to the land mobile service on a primary basis, in Region 2 to the mobile except aeronautical mobile (R) service on a primary basis, and in Region 3 to the mobile except aeronautical mobile (R) service on a secondary basis, subject to application of the procedure referred to in Resolution 21 (Rev.WRC-95)\*. After 1 April 2007, frequencies in this band may be used by stations in the above-mentioned services, communicating only within the boundary of the country in which they are located, on the condition that harmful interference is not caused to the broadcasting service. When using frequencies for these services, administrations are urged to use the minimum power required and to take account of the seasonal use of frequencies by the broadcasting service published in accordance with the Radio Regulations.
- 5.137 On condition that harmful interference is not caused to the maritime mobile service, the bands 6 200-6 213.5 kHz and 6 220.5-6 525 kHz may be used exceptionally by stations in the fixed service, communicating only within the boundary of the country in which they are located, with a mean power not exceeding 50 W. At the time of notification of these frequencies, the attention of the Bureau will be drawn to the above conditions.
- **5.138** The following bands:

61-61.5 GHz

122-123 GHz

6765-6795 kHz (centre frequency 6780 kHz), 433.05-434.79 MHz (centre frequency 433.92 MHz) in Region 1

except in the countries mentioned in No. 5.280,

(centre frequency 61.25 GHz), (centre frequency 122.5 GHz), and

244-246 GHz (centre frequency 245 GHz)

are designated for industrial, scientific and medical (ISM) applications. The use of these frequency bands for ISM applications shall be subject to special authorization by the administration concerned, in agreement with other administrations whose radiocommunication services might be affected. In applying this provision, administrations shall have due regard to the latest relevant ITU-R Recommendations.

- **5.138A** Until 29 March 2009, the band 6765-7000 kHz is allocated to the fixed service on a primary basis and to the land mobile service on a secondary basis. After this date, this band is allocated to the fixed and the mobile except aeronautical mobile (R) services on a primary basis. (WRC-03)
- **5.139** *Different category of service:* until 29 March 2009, in Armenia, Azerbaijan, Belarus, the Russian Federation, Georgia, Kazakhstan, Latvia, Lithuania, Moldova, Mongolia, Uzbekistan, Kyrgyzstan, Tajikistan, Turkmenistan and Ukraine, the allocation of the band 6765-7000 kHz to the land mobile service is on a primary basis (see No. **5.33**). (WRC-03)
- **5.140** *Additional allocation:* in Angola, Iraq, Kenya, Rwanda, Somalia and Togo, the band 7 000-7 050 kHz is also allocated to the fixed service on a primary basis. (WRC-03)
- **5.141** *Alternative allocation:* in Egypt, Eritrea, Ethiopia, Guinea, the Libyan Arab Jamahiriya and Madagascar, the band 7 000-7 050 kHz is allocated to the fixed service on a primary basis. (WRC-97)
- **5.141A** *Additional allocation:* in Uzbekistan and Kyrgyzstan, the bands 7 000-7 100 kHz and 7 100-7 200 kHz are also allocated to the fixed and land mobile services on a secondary basis. (WRC-03)

<sup>\*</sup> Note by the Secretariat: This Resolution was revised by WRC-03.

- **5.141B** *Additional allocation:* after 29 March 2009, in Algeria, Saudi Arabia, Australia, Bahrain, Botswana, Brunei Darussalam, China, Comoros, Korea (Rep. of), Diego Garcia, Djibouti, Egypt, United Arab Emirates, Eritrea, Indonesia, Iran (Islamic Republic of), Japan, Jordan, Kuwait, the Libyan Arab Jamahiriya, Morocco, Mauritania, New Zealand, Oman, Papua New Guinea, Qatar, the Syrian Arab Republic, Singapore, Sudan, Tunisia, Viet Nam and Yemen, the band 7 100-7 200 kHz is also allocated to the fixed and the mobile, except aeronautical mobile (R), services on a primary basis. (WRC-03)
- **5.141C** In Regions 1 and 3, the band 7 100-7 200 kHz is allocated to the broadcasting service until 29 March 2009 on a primary basis. (WRC-03)
- 5.142 Until 29 March 2009, the use of the band 7 100-7 300 kHz in Region 2 by the amateur service shall not impose constraints on the broadcasting service intended for use within Region 1 and Region 3. After 29 March 2009 the use of the band 7 200-7 300 kHz in Region 2 by the amateur service shall not impose constraints on the broadcasting service intended for use within Region 1 and Region 3. (WRC-03)
- 5.143 The band 7 300-7 350 kHz is allocated, until 1 April 2007, to the fixed service on a primary basis and to the land mobile service on a secondary basis, subject to application of the procedure referred to in Resolution 21 (Rev.WRC-95)\*. After 1 April 2007, frequencies in this band may be used by stations in the above-mentioned services, communicating only within the boundary of the country in which they are located, on condition that harmful interference is not caused to the broadcasting service. When using frequencies for these services, administrations are urged to use the minimum power required and to take account of the seasonal use of frequencies by the broadcasting service published in accordance with the Radio Regulations.
- **5.143A** In Region 3, the band 7 350-7 450 kHz is allocated, until 29 March 2009, to the fixed service on a primary basis and to the land mobile service on a secondary basis. After 29 March 2009, frequencies in this band may be used by stations in the above-mentioned services, communicating only within the boundary of the country in which they are located, on condition that harmful interference is not caused to the broadcasting service. When using frequencies for these services, administrations are urged to use the minimum power required and to take account of the seasonal use of frequencies by the broadcasting service published in accordance with the Radio Regulations. (WRC-03)
- **5.143B** In Region 1, the band 7350-7450 kHz is allocated, until 29 March 2009, to the fixed service on a primary basis and to the land mobile service on a secondary basis. After 29 March 2009, on condition that harmful interference is not caused to the broadcasting service, frequencies in the band 7350-7450 kHz may be used by stations in the fixed and land mobile services communicating only within the boundary of the country in which they are located, each station using a total radiated power that shall not exceed 24 dBW. (WRC-03)
- **5.143C** Additional allocation: after 29 March 2009 in Algeria, Saudi Arabia, Bahrain, Comoros, Djibouti, Egypt, United Arab Emirates, Iran (Islamic Republic of), the Libyan Arab Jamahiriya, Jordan, Kuwait, Morocco, Mauritania, Oman, Qatar, the Syrian Arab Republic, Sudan, Tunisia and Yemen, the bands 7350-7400 kHz and 7400-7450 kHz are also allocated to the fixed service on a primary basis. (WRC-03)
- 5.143D In Region 2, the band 7350-7400 kHz is allocated, until 29 March 2009, to the fixed service on a primary basis and to the land mobile service on a secondary basis. After 29 March 2009, frequencies in this band may be used by stations in the above-mentioned services, communicating only within the boundary of the country in which they are located, on condition that harmful interference is not caused to the broadcasting service. When using frequencies for these services, administrations are urged to use the minimum power required and to take account of the seasonal use of frequencies by the broadcasting service published in accordance with the Radio Regulations. (WRC-03)

<sup>\*</sup> Note by the Secretariat: This Resolution was revised by WRC-03.

## 7 450-13 360 kHz

Allocation to services		
Region 1	Region 2	Region 3
7 450-8 100	FIXED	
	MOBILE except aeronautical mobile (	R)
	5.143E 5.144	
8 100-8 195	FIXED	
	MARITIME MOBILE	
8 195-8 815	MARITIME MOBILE 5.109 5.110 5.132 5.145	
	5.111	
8 815-8 965	AERONAUTICAL MOBILE (R)	
8 965-9 040	AERONAUTICAL MOBILE (OR)	
9 040-9 400	FIXED	
9 400-9 500	BROADCASTING 5.134	
	5.146	
9 500-9 900	BROADCASTING	
	5.147	
9 900-9 995	FIXED	
9 995-10 003	STANDARD FREQUENCY AND TIME SIGNAL (10 000 kHz)	
	5.111	
10 003-10 005	STANDARD FREQUENCY AND TIME SIGNAL	
	Space research	
	5.111	
10 005-10 100	AERONAUTICAL MOBILE (R)	
	5.111	
10 100-10 150	FIXED	
	Amateur	
10 150-11 175	FIXED	
	Mobile except aeronautical mobile (R)	
11 175-11 275	AERONAUTICAL MOBILE (OR)	
11 275-11 400	AERONAUTICAL MOBILE (R)	
11 400-11 600	FIXED	
11 600-11 650	BROADCASTING 5.134	
	5.146	
11 650-12 050	BROADCASTING	
	5.147	
12 050-12 100	BROADCASTING 5.134	
	5.146	
12 100-12 230	FIXED	
12 230-13 200	MARITIME MOBILE 5.109 5.110 5	5.132 5.145
13 200-13 260	AERONAUTICAL MOBILE (OR)	
13 260-13 360	AERONAUTICAL MOBILE (R)	

- **5.143E** Until 29 March 2009, the band 7 450-8 100 kHz is allocated to the fixed service on a primary basis and to the land mobile service on a secondary basis. (WRC-03)
- **5.144** In Region 3, the stations of those services to which the band 7995-8005 kHz is allocated may transmit standard frequency and time signals.
- 5.145 The conditions for the use of the carrier frequencies 8291 kHz, 12290 kHz and 16420 kHz are prescribed in Articles 31 and 52 and in Appendix 13.
- 5.146 The bands 9 400-9 500 kHz, 11 600-11 650 kHz, 12 050-12 100 kHz, 15 600-15 800 kHz, 17 480-17 550 kHz and 18 900-19 020 kHz are allocated to the fixed service on a primary basis until 1 April 2007, subject to application of the procedure referred to in Resolution 21 (Rev.WRC-95)\*. After 1 April 2007, frequencies in these bands may be used by stations in the fixed service, communicating only within the boundary of the country in which they are located, on condition that harmful interference is not caused to the broadcasting service. When using frequencies in the fixed service, administrations are urged to use the minimum power required and to take account of the seasonal use of frequencies by the broadcasting service published in accordance with the Radio Regulations.
- 5.147 On condition that harmful interference is not caused to the broadcasting service, frequencies in the bands 9775-9900 kHz, 11650-11700 kHz and 11975-12050 kHz may be used by stations in the fixed service communicating only within the boundary of the country in which they are located, each station using a total radiated power not exceeding 24 dBW.
- **5.148** (SUP WRC-97)

<sup>\*</sup> Note by the Secretariat: This Resolution was revised by WRC-03.

# 13 360-18 030 kHz

Allocation to services		
Region 1	Region 2 Region 3	
13 360-13 410	FIXED	
	RADIO ASTRONOMY	
	5.149	
13 410-13 570	FIXED	
	Mobile except aeronautical mobile (	(R)
	5.150	
13 570-13 600	BROADCASTING 5.134	
	5.151	
13 600-13 800	BROADCASTING	
13 800-13 870	BROADCASTING 5.134	
	5.151	
13 870-14 000	FIXED	
	Mobile except aeronautical mobile (	(R)
14 000-14 250	AMATEUR	
	AMATEUR-SATELLITE	
14 250-14 350	AMATEUR	
	5.152	
14 350-14 990	FIXED	
	Mobile except aeronautical mobile (	(R)
14 990-15 005	STANDARD FREQUENCY AND	TIME SIGNAL (15 000 kHz)
	5.111	
15 005-15 010	STANDARD FREQUENCY AND	TIME SIGNAL
	Space research	
15 010-15 100	AERONAUTICAL MOBILE (OR)	
15 100-15 600	BROADCASTING	
15 600-15 800	BROADCASTING 5.134	
	5.146	
15 800-16 360	FIXED	
	5.153	
16 360-17 410	MARITIME MOBILE 5.109 5.110	5.132 5.145
17 410-17 480	FIXED	
17 480-17 550	BROADCASTING 5.134	
	5.146	
17 550-17 900	BROADCASTING	
17 900-17 970	AERONAUTICAL MOBILE (R)	
17 970-18 030	AERONAUTICAL MOBILE (OR)	

### 5.149 In making assignments to stations of other services to which the bands:

13 360-13 410 kHz,	4 990-5 000 MHz,	94.1-100 GHz,
25 550-25 670 kHz,	6 650-6 675.2 MHz,	102-109.5 GHz,
37.5-38.25 MHz,	10.6-10.68 GHz,	111.8-114.25 GHz,
73-74.6 MHz in Regions 1 and 3,	14.47-14.5 GHz,	128.33-128.59 GHz,
150.05-153 MHz in Region 1,	22.01-22.21 GHz,	129.23-129.49 GHz,
322-328.6 MHz,	22.21-22.5 GHz,	130-134 GHz,
406.1-410 MHz,	22.81-22.86 GHz,	136-148.5 GHz,
608-614 MHz in Regions 1 and 3,	23.07-23.12 GHz,	151.5-158.5 GHz,
1 330-1 400 MHz,	31.2-31.3 GHz,	168.59-168.93 GHz,
1 610.6-1 613.8 MHz,	31.5-31.8 GHz in Regions 1 and 3,	171.11-171.45 GHz,
1 660-1 670 MHz,	36.43-36.5 GHz,	172.31-172.65 GHz,
1718.8-1722.2 MHz,	42.5-43.5 GHz,	173.52-173.85 GHz,
2 655-2 690 MHz,	42.77-42.87 GHz,	195.75-196.15 GHz,
3 260-3 267 MHz,	43.07-43.17 GHz,	209-226 GHz,
3 332-3 339 MHz,	43.37-43.47 GHz,	241-250 GHz,
3 345.8-3 352.5 MHz,	48.94-49.04 GHz,	252-275 GHz
4 825-4 835 MHz,	76-86 GHz,	
4 950-4 990 MHz,	92-94 GHz,	

are allocated, administrations are urged to take all practicable steps to protect the radio astronomy service from harmful interference. Emissions from spaceborne or airborne stations can be particularly serious sources of interference to the radio astronomy service (see Nos. **4.5** and **4.6** and Article **29**). (WRC-2000)

### **5.150** The following bands:

13 553-13 567 kHz	(centre frequency 13 560 kHz),
26 957-27 283 kHz	(centre frequency 27 120 kHz),
40.66-40.70 MHz	(centre frequency 40.68 MHz),
902-928 MHz	in Region 2 (centre frequency 915 MHz),
2400-2500 MHz	(centre frequency 2450 MHz),
5 725-5 875 MHz	(centre frequency 5800 MHz), and
24-24.25 GHz	(centre frequency 24.125 GHz)

are also designated for industrial, scientific and medical (ISM) applications. Radiocommunication services operating within these bands must accept harmful interference which may be caused by these applications. ISM equipment operating in these bands is subject to the provisions of No. **15.13**.

- 5.151 The bands 13 570-13 600 kHz and 13 800-13 870 kHz are allocated, until 1 April 2007, to the fixed service on a primary basis and to the mobile except aeronautical mobile (R) service on a secondary basis, subject to application of the procedure referred to in Resolution 21 (Rev.WRC-95)\*. After 1 April 2007, frequencies in these bands may be used by stations in the above-mentioned services, communicating only within the boundary of the country in which they are located, on the condition that harmful interference is not caused to the broadcasting service. When using frequencies in these services, administrations are urged to use the minimum power required and to take account of the seasonal use of frequencies by the broadcasting service published in accordance with the Radio Regulations.
- **5.152** Additional allocation: in Armenia, Azerbaijan, China, Côte d'Ivoire, the Russian Federation, Georgia, Iran (Islamic Republic of), Kazakhstan, Uzbekistan, Kyrgyzstan, Tajikistan, Turkmenistan and Ukraine, the band 14250-14350 kHz is also allocated to the fixed service on a primary basis. Stations of the fixed service shall not use a radiated power exceeding 24 dBW. (WRC-03)
- **5.153** In Region 3, the stations of those services to which the band 15 995-16 005 kHz is allocated may transmit standard frequency and time signals.

<sup>\*</sup> Note by the Secretariat: This Resolution was revised by WRC-03.

# 18 030-23 350 kHz

Allocation to services		
Region 1	Region 2 Region 3	
18 030-18 052	FIXED	
18 052-18 068	FIXED	
	Space research	
18 068-18 168	AMATEUR	
	AMATEUR-SATELLITE	
	5.154	
18 168-18 780	FIXED	
	Mobile except aeronautical mobile	
18 780-18 900	MARITIME MOBILE	
18 900-19 020	BROADCASTING 5.134	
	5.146	
19 020-19 680	FIXED	
19 680-19 800	MARITIME MOBILE 5.132	
19 800-19 990	FIXED	
19 990-19 995	STANDARD FREQUENCY AND T	IME SIGNAL
	Space research	
	5.111	
19 995-20 010	STANDARD FREQUENCY AND T	TIME SIGNAL (20 000 kHz)
	5.111	
20 010-21 000	FIXED	
	Mobile	
21 000-21 450	AMATEUR	
	AMATEUR-SATELLITE	
21 450-21 850	BROADCASTING	
21 850-21 870	FIXED 5.155A	
	5.155	
21 870-21 924	FIXED 5.155B	
21 924-22 000	AERONAUTICAL MOBILE (R)	
22 000-22 855	MARITIME MOBILE 5.132	
	5.156	
22 855-23 000	FIXED	
	5.156	
23 000-23 200	FIXED	
	Mobile except aeronautical mobile (F	<b>R</b> )
	5.156	
23 200-23 350	FIXED 5.156A	
	AERONAUTICAL MOBILE (OR)	

- **5.154** *Additional allocation:* in Armenia, Azerbaijan, the Russian Federation, Georgia, Kazakhstan, Kyrgyzstan, Tajikistan, Turkmenistan and Ukraine, the band 18 068-18 168 kHz is also allocated to the fixed service on a primary basis for use within their boundaries, with a peak envelope power not exceeding 1 kW. (WRC-03)
- **5.155** *Additional allocation:* in Armenia, Azerbaijan, Belarus, Bulgaria, the Russian Federation, Georgia, Kazakhstan, Moldova, Mongolia, Uzbekistan, Kyrgyzstan, Slovakia, the Czech Rep., Tajikistan, Turkmenistan and Ukraine, the band 21 850-21 870 kHz is also allocated to the aeronautical mobile (R) services on a primary basis. (WRC-03)
- **5.155A** In Armenia, Azerbaijan, Belarus, Bulgaria, the Russian Federation, Georgia, Kazakhstan, Moldova, Mongolia, Uzbekistan, Kyrgyzstan, Slovakia, the Czech Rep., Tajikistan, Turkmenistan and Ukraine, the use of the band 21 850-21 870 kHz by the fixed service is limited to provision of services related to aircraft flight safety. (WRC-2000)
- **5.155B** The band 21 870-21 924 kHz is used by the fixed service for provision of services related to aircraft flight safety.
- **5.156** *Additional allocation:* in Nigeria, the band 22 720-23 200 kHz is also allocated to the meteorological aids service (radiosondes) on a primary basis.
- **5.156A** The use of the band 23 200-23 350 kHz by the fixed service is limited to provision of services related to aircraft flight safety.

23 350-27 500 kHz

Allocation to services			
Region 1	Region 2 Region 3		
23 350-24 000	FIXED		
	MOBILE except aeronautical mobile 5	5.157	
24 000-24 890	FIXED		
	LAND MOBILE		
24 890-24 990	AMATEUR		
	AMATEUR-SATELLITE		
24 990-25 005	STANDARD FREQUENCY AND TIME	ME SIGNAL (25 000 kHz)	
25 005-25 010	STANDARD FREQUENCY AND TIME SIGNAL		
	Space research		
25 010-25 070	FIXED		
	MOBILE except aeronautical mobile		
25 070-25 210	MARITIME MOBILE		
25 210-25 550	FIXED		
	MOBILE except aeronautical mobile		
25 550-25 670	RADIO ASTRONOMY		
	5.149		
25 670-26 100	BROADCASTING		
26 100-26 175	MARITIME MOBILE 5.132		
26 175-27 500	FIXED		
	MOBILE except aeronautical mobile		
	5.150		

**5.157** The use of the band 23 350-24 000 kHz by the maritime mobile service is limited to inter-ship radiotelegraphy.

**5.158** and **5.159** Not used.

27.5-47 MHz

Allocation to services		
Region 1	Region 2 Region 3	
27.5-28	METEOROLOGICAL AIDS	
	FIXED	
	MOBILE	
28-29.7	AMATEUR	
	AMATEUR-SATELLITE	
29.7-30.005	FIXED	
	MOBILE	
30.005-30.01	SPACE OPERATION (satellite identific	cation)
	FIXED	
	MOBILE	
	SPACE RESEARCH	
30.01-37.5	FIXED	
	MOBILE	
37.5-38.25	FIXED MOBILE	
	Radio astronomy	
	5.149	
38.25-39.986	FIXED	
	MOBILE	
39.986-40.02	FIXED MOBILE	
	Space research	
40.02-40.98	FIXED	
	MOBILE	
	5.150	
40.98-41.015	FIXED	
	MOBILE	
	Space research	
	5.160 5.161	
41.015-44	FIXED	
	MOBILE	
	5.160 5.161	
44-47	FIXED	
	MOBILE	
	5.162 5.162A	

- **5.160** *Additional allocation:* in Botswana, Burundi, Lesotho, Malawi, Dem. Rep. of the Congo, Rwanda and Swaziland, the band 41-44 MHz is also allocated to the aeronautical radionavigation service on a primary basis. (WRC-2000)
- **5.161** *Additional allocation:* in Iran (Islamic Republic of) and Japan, the band 41-44 MHz is also allocated to the radiolocation service on a secondary basis.
- **5.162** *Additional allocation:* in Australia and New Zealand, the band 44-47 MHz is also allocated to the broadcasting service on a primary basis.
- **5.162A** Additional allocation: in Germany, Austria, Belgium, Bosnia and Herzegovina, China, Vatican, Denmark, Spain, Estonia, the Russian Federation, Finland, France, Ireland, Iceland, Italy, Latvia, The Former Yugoslav Republic of Macedonia, Liechtenstein, Lithuania, Luxembourg, Moldova, Monaco, Norway, the Netherlands, Poland, Portugal, Slovakia, the Czech Rep., the United Kingdom, Sweden and Switzerland the band 46-68 MHz is also allocated to the radiolocation service on a secondary basis. This use is limited to the operation of wind profiler radars in accordance with Resolution **217 (WRC-97)**. (WRC-2000)

47-75.2 MHz

Allocation to services		
Region 1	Region 2	Region 3
47-68	47-50	47-50
BROADCASTING	FIXED	FIXED
	MOBILE	MOBILE
		BROADCASTING
		5.162A
	50-54	·
	AMATEUR	
	5.162A 5.166 5.167 5.1	68 5.170
	54-68	54-68
	BROADCASTING	FIXED
	Fixed	MOBILE
	Mobile	BROADCASTING
5.162A 5.163 5.164 5.165		
5.169 5.171	5.172	5.162A
68-74.8	68-72	68-74.8
FIXED	BROADCASTING	FIXED
MOBILE except aeronautical	Fixed	MOBILE
mobile	Mobile	
	5.173	
	72-73	
	FIXED	
	MOBILE	
	73-74.6	
	RADIO ASTRONOMY	
	5.178	
	74.6-74.8	
	FIXED	
	MOBILE	
5.149 5.174 5.175 5.177 5.179		5.149 5.176 5.179
74.8-75.2	AEDONALITICAL DADIONAL	
/4.0-/3.2	AERONAUTICAL RADIONA' 5.180 5.181	VIGATION
	J.10U J.101	

- **5.163** *Additional allocation:* in Armenia, Azerbaijan, Belarus, the Russian Federation, Georgia, Hungary, Kazakhstan, Latvia, Lithuania, Moldova, Mongolia, Uzbekistan, Kyrgyzstan, Slovakia, the Czech Rep., Tajikistan, Turkmenistan and Ukraine, the bands 47-48.5 MHz and 56.5-58 MHz are also allocated to the fixed and land mobile services on a secondary basis. (WRC-03)
- 5.164 Additional allocation: in Albania, Germany, Austria, Belgium, Bosnia and Herzegovina, Botswana, Bulgaria, Côte d'Ivoire, Denmark, Spain, Estonia, Finland, France, Gabon, Greece, Ireland, Israel, Italy, the Libyan Arab Jamahiriya, Jordan, Lebanon, Liechtenstein, Luxembourg, Madagascar, Mali, Malta, Morocco, Mauritania, Monaco, Nigeria, Norway, the Netherlands, Poland, Syrian Arab Republic, the United Kingdom, Serbia and Montenegro, Slovenia, Sweden, Switzerland, Swaziland, Chad, Togo, Tunisia and Turkey, the band 47-68 MHz, in Romania the band 47-58 MHz, in South Africa the band 47-50 MHz, and in the Czech Rep. the band 66-68 MHz, are also allocated to the land mobile service on a primary basis. However, stations of the land mobile service in the countries mentioned in connection with each band referred to in this footnote shall not cause harmful interference to, or claim protection from, existing or planned broadcasting stations of countries other than those mentioned in connection with the band. (WRC-03)
- **5.165** Additional allocation: in Angola, Cameroon, Congo (Rep. of the), Madagascar, Mozambique, Somalia, Sudan, Tanzania and Chad, the band 47-68 MHz is also allocated to the fixed and mobile, except aeronautical mobile, services on a primary basis.
- **5.166** Alternative allocation: in New Zealand, the band 50-51 MHz is allocated to the fixed, mobile and broadcasting services on a primary basis; the band 53-54 MHz is allocated to the fixed and mobile services on a primary basis.
- **5.167** *Alternative allocation:* in Bangladesh, Brunei Darussalam, India, Indonesia, Iran (Islamic Republic of), Malaysia, Pakistan, Singapore and Thailand, the band 50-54 MHz is allocated to the fixed, mobile and broadcasting services on a primary basis.
- **5.168** *Additional allocation:* in Australia, China and the Dem. People's Rep. of Korea, the band 50-54 MHz is also allocated to the broadcasting service on a primary basis.
- **5.169** *Alternative allocation:* in Botswana, Burundi, Lesotho, Malawi, Namibia, the Dem. Rep. of the Congo, Rwanda, South Africa, Swaziland, Zambia and Zimbabwe, the band 50-54 MHz is allocated to the amateur service on a primary basis.
- **5.170** *Additional allocation:* in New Zealand, the band 51-53 MHz is also allocated to the fixed and mobile services on a primary basis.
- **5.171** *Additional allocation:* in Botswana, Burundi, Lesotho, Malawi, Mali, Namibia, Dem. Rep. of the Congo, Rwanda, South Africa, Swaziland and Zimbabwe, the band 54-68 MHz is also allocated to the fixed and mobile, except aeronautical mobile, services on a primary basis.
- **5.172** *Different category of service:* in the French Overseas Departments in Region 2, Guyana, Jamaica and Mexico, the allocation of the band 54-68 MHz to the fixed and mobile services is on a primary basis (see No. **5.33**).
- **5.173** *Different category of service:* in the French Overseas Departments in Region 2, Guyana, Jamaica and Mexico, the allocation of the band 68-72 MHz to the fixed and mobile services is on a primary basis (see No. **5.33**).
- **5.174** Alternative allocation: in Bulgaria, Hungary and Romania, the band 68-73 MHz is allocated to the broadcasting service on a primary basis and used in accordance with the decisions in the Final Acts of the Special Regional Conference (Geneva, 1960). (WRC-03)
- **5.175** *Alternative allocation:* in Armenia, Azerbaijan, Belarus, the Russian Federation, Georgia, Kazakhstan, Latvia, Lithuania, Moldova, Mongolia, Uzbekistan, Kyrgyzstan, Tajikistan, Turkmenistan and Ukraine, the bands 68-73 MHz and 76-87.5 MHz are allocated to the broadcasting service on a primary basis. The services to which these bands are allocated in other countries and the broadcasting service in the countries listed above are subject to agreements with the neighbouring countries concerned. (WRC-2000)
- **5.176** Additional allocation: in Australia, China, Korea (Rep. of), Estonia (subject to agreement obtained under No. **9.21**), the Philippines, the Dem. People's Rep. of Korea and Samoa, the band 68-74 MHz is also allocated to the broadcasting service on a primary basis. (WRC-2000)

- **5.177** *Additional allocation:* in Armenia, Azerbaijan, Belarus, Bulgaria, the Russian Federation, Georgia, Kazakhstan, Latvia, Moldova, Uzbekistan, Kyrgyzstan, Tajikistan, Turkmenistan and Ukraine, the band 73-74 MHz is also allocated to the broadcasting service on a primary basis, subject to agreement obtained under No. **9.21**. (WRC-03)
- **5.178** *Additional allocation:* in Colombia, Costa Rica, Cuba, El Salvador, Guatemala, Guyana, Honduras and Nicaragua, the band 73-74.6 MHz is also allocated to the fixed and mobile services on a secondary basis.
- **5.179** *Additional allocation:* in Armenia, Azerbaijan, Belarus, Bulgaria, China, the Russian Federation, Georgia, Kazakhstan, Lithuania, Moldova, Mongolia, Kyrgyzstan, Slovakia, Tajikistan, Turkmenistan and Ukraine, the bands 74.6-74.8 MHz and 75.2-75.4 MHz are also allocated to the aeronautical radionavigation service, on a primary basis, for ground-based transmitters only. (WRC-03)
- **5.180** The frequency 75 MHz is assigned to marker beacons. Administrations shall refrain from assigning frequencies close to the limits of the guardband to stations of other services which, because of their power or geographical position, might cause harmful interference or otherwise place a constraint on marker beacons.

Every effort should be made to improve further the characteristics of airborne receivers and to limit the power of transmitting stations close to the limits 74.8 MHz and 75.2 MHz.

**5.181** Additional allocation: in Egypt, Israel and the Syrian Arab Republic, the band 74.8-75.2 MHz is also allocated to the mobile service on a secondary basis, subject to agreement obtained under No. **9.21**. In order to ensure that harmful interference is not caused to stations of the aeronautical radionavigation service, stations of the mobile service shall not be introduced in the band until it is no longer required for the aeronautical radionavigation service by any administration which may be identified in the application of the procedure invoked under No. **9.21**. (WRC-03)

# 75.2-137.175 MHz

	Allocation to services	
Region 1	Region 2	Region 3
75.2-87.5	75.2-75.4	
FIXED	FIXED	
MOBILE except aeronautical	MOBILE	
mobile	5.179	
	75.4-76	75.4-87
	FIXED	FIXED
	MOBILE	MOBILE
	76-88	
	BROADCASTING	
	Fixed	5.182 5.183 5.188
	Mobile	87-100
5.175 5.179 5.184 5.187		FIXED
87.5-100		MOBILE
BROADCASTING	5.185	BROADCASTING
	88-100	
5.190	BROADCASTING	
100-108	BROADCASTING	
	5.192 5.194	
108-117.975	AERONAUTICAL RADIONAVIGATION	
	5.197 5.197A	
117.975-137	AERONAUTICAL MOBILE (R)	
	5.111 5.198 5.199 5.200 5.201 5.202 5.203 5.203A 5.203B	
137-137.025	SPACE OPERATION (space-to-	-Earth)
	METEOROLOGICAL-SATELI	LITE (space-to-Earth)
	MOBILE-SATELLITE (space-to-Earth) 5.208A 5.209	
	SPACE RESEARCH (space-to-l	Earth)
	Fixed	
	Mobile except aeronautical mobile	ile (R)
	5.204 5.205 5.206 5.207 5.208	3
137.025-137.175	SPACE OPERATION (space-to-Earth)	
	METEOROLOGICAL-SATELI	LITE (space-to-Earth)
	SPACE RESEARCH (space-to-l	Earth)
	Fixed	
	Mobile-satellite (space-to-Earth)	5.208A 5.209
	Mobile except aeronautical mobile	ile (R)
	5.204 5.205 5.206 5.207 5.208	3

- **5.182** *Additional allocation:* in Western Samoa, the band 75.4-87 MHz is also allocated to the broadcasting service on a primary basis.
- **5.183** Additional allocation: in China, Korea (Rep. of), Japan, the Philippines and the Dem. People's Rep. of Korea, the band 76-87 MHz is also allocated to the broadcasting service on a primary basis.
- **5.184** *Additional allocation:* in Bulgaria and Romania, the band 76-87.5 MHz is also allocated to the broadcasting service on a primary basis and used in accordance with the decisions contained in the Final Acts of the Special Regional Conference (Geneva, 1960). (WRC-97)
- **5.185** *Different category of service:* in the United States, the French Overseas Departments in Region 2, Guyana, Jamaica, Mexico and Paraguay, the allocation of the band 76-88 MHz to the fixed and mobile services is on a primary basis (see No. **5.33**).
- **5.186** (SUP WRC-97)
- **5.187** *Alternative allocation:* in Albania, the band 81-87.5 MHz is allocated to the broadcasting service on a primary basis and used in accordance with the decisions contained in the Final Acts of the Special Regional Conference (Geneva, 1960).
- **5.188** Additional allocation: in Australia, the band 85-87 MHz is also allocated to the broadcasting service on a primary basis. The introduction of the broadcasting service in Australia is subject to special agreements between the administrations concerned.
- **5.189** Not used.
- **5.190** *Additional allocation:* in Monaco, the band 87.5-88 MHz is also allocated to the land mobile service on a primary basis, subject to agreement obtained under No. **9.21**. (WRC-97)
- **5.191** Not used.
- **5.192** *Additional allocation:* in China and Korea (Rep. of), the band 100-108 MHz is also allocated to the fixed and mobile services on a primary basis. (WRC-97)
- **5.193** Not used.
- **5.194** Additional allocation: in Azerbaijan, Lebanon, the Syrian Arab Republic, Kyrgyzstan, Somalia and Turkmenistan, the band 104-108 MHz is also allocated to the mobile, except aeronautical mobile (R), service on a secondary basis. (WRC-97)
- **5.195** and **5.196** Not used.
- 5.197 Additional allocation: in Japan, Pakistan and the Syrian Arab Republic, the band 108-111.975 MHz is also allocated to the mobile service on a secondary basis, subject to agreement obtained under No. 9.21. In order to ensure that harmful interference is not caused to stations of the aeronautical radionavigation service, stations of the mobile service shall not be introduced in the band until it is no longer required for the aeronautical radionavigation service by any administration which may be identified in the application of the procedures invoked under No. 9.21. (WRC-2000)
- **5.197A** The band 108-117.975 MHz may also be used by the aeronautical mobile (R) service on a primary basis, limited to systems that transmit navigational information in support of air navigation and surveillance functions in accordance with recognized international aviation standards. Such use shall be in accordance with Resolution **413 (WRC-03)** and shall not cause harmful interference to nor claim protection from stations operating in the aeronautical radionavigation service which operate in accordance with international aeronautical standards. (WRC-03)
- **5.198** Additional allocation: the band 117.975-136 MHz is also allocated to the aeronautical mobile-satellite (R) service on a secondary basis, subject to agreement obtained under No. **9.21**. (WRC-97)
- **5.199** The bands 121.45-121.55 MHz and 242.95-243.05 MHz are also allocated to the mobile-satellite service for the reception on board satellites of emissions from emergency position-indicating radiobeacons transmitting at 121.5 MHz and 243 MHz (see Appendix **13**).
- 5.200 In the band 117.975-136 MHz, the frequency 121.5 MHz is the aeronautical emergency frequency and, where required, the frequency 123.1 MHz is the aeronautical frequency auxiliary to 121.5 MHz. Mobile stations of the maritime mobile service may communicate on these frequencies under the conditions laid down in Article 31 and Appendix 13 for distress and safety purposes with stations of the aeronautical mobile service.

- **5.201** Additional allocation: in Angola, Armenia, Azerbaijan, Belarus, Bulgaria, Estonia, the Russian Federation, Georgia, Hungary, Iran (Islamic Republic of), Iraq, Japan, Kazakhstan, Latvia, Moldova, Mongolia, Mozambique, Uzbekistan, Papua New Guinea, Poland, Kyrgyzstan, Slovakia, the Czech Rep., Romania, Tajikistan, Turkmenistan and Ukraine, the band 132-136 MHz is also allocated to the aeronautical mobile (OR) service on a primary basis. In assigning frequencies to stations of the aeronautical mobile (OR) service, the administration shall take account of the frequencies assigned to stations in the aeronautical mobile (R) service. (WRC-97)
- 5.202 Additional allocation: in Saudi Arabia, Armenia, Azerbaijan, Belarus, Bulgaria, the United Arab Emirates, the Russian Federation, Georgia, Iran (Islamic Republic of), Jordan, Latvia, Moldova, Oman, Uzbekistan, Poland, the Syrian Arab Republic, Kyrgyzstan, Slovakia, the Czech Rep., Romania, Tajikistan, Turkmenistan and Ukraine, the band 136-137 MHz is also allocated to the aeronautical mobile (OR) service on a primary basis. In assigning frequencies to stations of the aeronautical mobile (OR) service, the administration shall take account of the frequencies assigned to stations in the aeronautical mobile (R) service. (WRC-2000)
- 5.203 In the band 136-137 MHz, existing operational meteorological satellites may continue to operate, under the conditions defined in No. 4.4 with respect to the aeronautical mobile service, until 1 January 2002. Administrations shall not authorize new frequency assignments in this band to stations in the meteorological-satellite service. (WRC-97)
- **5.203A** Additional allocation: in Israel, Mauritania, Qatar and Zimbabwe, the band 136-137 MHz is also allocated to the fixed and mobile, except aeronautical mobile (R), services on a secondary basis until 1 January 2005. (WRC-97)
- **5.203B** Additional allocation: in Saudi Arabia, United Arab Emirates, Oman and Syrian Arab Republic, the band 136-137 MHz is also allocated to the fixed and mobile, except aeronautical mobile, services on a secondary basis until 1 January 2005. (WRC-03)
- **5.204** *Different category of service:* in Afghanistan, Saudi Arabia, Bahrain, Bangladesh, Bosnia and Herzegovina, Brunei Darussalam, China, Cuba, the United Arab Emirates, India, Indonesia, Iran (Islamic Republic of), Iraq, Malaysia, Oman, Pakistan, the Philippines, Qatar, Serbia and Montenegro, Singapore, Thailand and Yemen, the band 137-138 MHz is allocated to the fixed and mobile, except aeronautical mobile (R), services on a primary basis (see No. **5.33**). (WRC-03)
- **5.205** *Different category of service:* in Israel and Jordan, the allocation of the band 137-138 MHz to the fixed and mobile, except aeronautical mobile, services is on a primary basis (see No. **5.33**).
- **5.206** Different category of service: in Armenia, Azerbaijan, Belarus, Bulgaria, Egypt, the Russian Federation, Finland, France, Georgia, Greece, Kazakhstan, Lebanon, Moldova, Mongolia, Uzbekistan, Poland, Kyrgyzstan, the Syrian Arab Republic, Slovakia, the Czech Rep., Romania, Tajikistan, Turkmenistan and Ukraine, the allocation of the band 137-138 MHz to the aeronautical mobile (OR) service is on a primary basis (see No. **5.33**). (WRC-2000)
- **5.207** *Additional allocation:* in Australia, the band 137-144 MHz is also allocated to the broadcasting service on a primary basis until that service can be accommodated within regional broadcasting allocations.
- **5.208** The use of the band 137-138 MHz by the mobile-satellite service is subject to coordination under No. **9.11A**. (WRC-97)
- **5.208A** In making assignments to space stations in the mobile-satellite service in the bands 137-138 MHz, 387-390 MHz and 400.15-401 MHz, administrations shall take all practicable steps to protect the radio astronomy service in the bands 150.05-153 MHz, 322-328.6 MHz, 406.1-410 MHz and 608-614 MHz from harmful interference from unwanted emissions. The threshold levels of interference detrimental to the radio astronomy service are shown in Table 1 of Recommendation ITU-R RA.769-1. (WRC-97)
- **5.209** The use of the bands 137-138 MHz, 148-150.05 MHz, 399.9-400.05 MHz, 400.15-401 MHz, 454-456 MHz and 459-460 MHz by the mobile-satellite service is limited to non-geostationary-satellite systems. (WRC-97)

# 137.175-148 MHz

Allocation to services		
Region 1	Region 2	Region 3
137.175-137.825	SPACE OPERATION (space-to-Earth	n)
	METEOROLOGICAL-SATELLITE (space-to-Earth)	
	MOBILE-SATELLITE (space-to-Eart	th) 5.208A 5.209
	SPACE RESEARCH (space-to-Earth)	
	Fixed	
	Mobile except aeronautical mobile (R)	)
	5.204 5.205 5.206 5.207 5.208	
137.825-138	SPACE OPERATION (space-to-Earth	n)
	METEOROLOGICAL-SATELLITE (	(space-to-Earth)
	SPACE RESEARCH (space-to-Earth)	
	Fixed	
	Mobile-satellite (space-to-Earth) 5.20	8A 5.209
	Mobile except aeronautical mobile (R)	)
	5.204 5.205 5.206 5.207 5.208	
138-143.6	138-143.6	138-143.6
AERONAUTICAL MOBILE (OR)	FIXED	FIXED
	MOBILE	MOBILE
	RADIOLOCATION	Space research (space-to-Earth)
5.210 5.211 5.212 5.214	Space research (space-to-Earth)	5.207 5.213
143.6-143.65	143.6-143.65	143.6-143.65
AERONAUTICAL MOBILE (OR)	FIXED	FIXED
SPACE RESEARCH	MOBILE	MOBILE
(space-to-Earth)	RADIOLOCATION	SPACE RESEARCH
	SPACE RESEARCH	(space-to-Earth)
5.211 5.212 5.214	(space-to-Earth)	5.207 5.213
143.65-144	143.65-144	143.65-144
AERONAUTICAL MOBILE (OR)	FIXED	FIXED
	MOBILE	MOBILE
	RADIOLOCATION	Space research (space-to-Earth)
5.210 5.211 5.212 5.214	Space research (space-to-Earth)	5.207 5.213
144-146	AMATEUR	
	AMATEUR-SATELLITE	
	5.216	T
146-148	146-148	146-148
FIXED	AMATEUR	AMATEUR
MOBILE except aeronautical mobile (R)		FIXED
moune (K)		MOBILE
	5.217	5.217

- **5.210** Additional allocation: in France, Italy, the Czech Rep. and the United Kingdom, the bands 138-143.6 MHz and 143.65-144 MHz are also allocated to the space research service (space-to-Earth) on a secondary basis. (WRC-03)
- 5.211 Additional allocation: in Germany, Saudi Arabia, Austria, Bahrain, Belgium, Bosnia and Herzegovina, Denmark, the United Arab Emirates, Spain, Finland, Greece, Ireland, Israel, Kenya, Kuwait, The Former Yugoslav Republic of Macedonia, Liechtenstein, Luxembourg, Mali, Malta, Norway, the Netherlands, Qatar, the United Kingdom, Serbia and Montenegro, Somalia, Sweden, Switzerland, Tanzania, Tunisia and Turkey, the band 138-144 MHz is also allocated to the maritime mobile and land mobile services on a primary basis. (WRC-2000)
- **5.212** Alternative allocation: in Angola, Botswana, Burundi, Cameroon, the Central African Rep., Congo (Rep. of the), Gabon, Gambia, Ghana, Guinea, Iraq, Libyan Arab Jamahiriya, Jordan, Lesotho, Liberia, Malawi, Mozambique, Namibia, Oman, Uganda, the Dem. Rep. of the Congo, Rwanda, Sierra Leone, South Africa, Swaziland, Chad, Togo, Zambia and Zimbabwe, the band 138-144 MHz is allocated to the fixed and mobile services on a primary basis. (WRC-03)
- **5.213** *Additional allocation:* in China, the band 138-144 MHz is also allocated to the radiolocation service on a primary basis.
- **5.214** *Additional allocation:* in Bosnia and Herzegovina, Croatia, Eritrea, Ethiopia, Kenya, The Former Yugoslav Republic of Macedonia, Malta, Serbia and Montenegro, Somalia, Sudan and Tanzania, the band 138-144 MHz is also allocated to the fixed service on a primary basis. (WRC-2000)
- **5.215** Not used.
- **5.216** *Additional allocation:* in China, the band 144-146 MHz is also allocated to the aeronautical mobile (OR) service on a secondary basis.
- **5.217** *Alternative allocation:* in Afghanistan, Bangladesh, Cuba, Guyana and India, the band 146-148 MHz is allocated to the fixed and mobile services on a primary basis.

# 148-223 MHz

	Allocation to services	
Region 1	Region 2 Region 3	
148-149.9	148-149.9	
FIXED	FIXED	
MOBILE except aeronautical	MOBILE	
mobile (R)	MOBILE-SATELLITE (	Earth-to-space) 5.209
MOBILE-SATELLITE		
(Earth-to-space) 5.209 5.218 5.219 5.221	5.218 5.219 5.221	
149.9-150.05	MOBILE-SATELLITE (Earth-to-	space) 5 200 5 224A
149.9-130.03	RADIONAVIGATION-SATELL	-
	5.220 5.222 5.223	11E 3.224B
150.05-153	150.05-156.7625	
FIXED	FIXED	
MOBILE except aeronautical mobile	MOBILE	
RADIO ASTRONOMY		
5.149		
153-154		
FIXED		
MOBILE except aeronautical mobile (R)		
Meteorological Aids		
154-156.7625		
FIXED		
MOBILE except aeronautical mobile (R)		
5.226 5.227	5.225 5.226 5.227	
156.7625-156.8375	MARITIME MOBILE (distress and	nd calling)
	5.111 5.226	
156.8375-174	156.8375-174	
FIXED	FIXED	
MOBILE except aeronautical mobile	MOBILE	
5.226 5.229	5.226 5.230 5.231 5.232	
174-223	174-216	174-223
BROADCASTING	BROADCASTING	FIXED
	Fixed	MOBILE
	Mobile 5 224	BROADCASTING
	5.234	_
	216-220 FIXED	
	MARITIME MOBILE	
	Radiolocation 5.241	
	5.242	
5.235 5.237 5.243		5.233 5.238 5.240 5.245
5.235 5.237 5.243		5.233 5.238 5.240 5.245

- **5.218** Additional allocation: the band 148-149.9 MHz is also allocated to the space operation service (Earth-to-space) on a primary basis, subject to agreement obtained under No. **9.21**. The bandwidth of any individual transmission shall not exceed  $\pm 25$  kHz.
- **5.219** The use of the band 148-149.9 MHz by the mobile-satellite service is subject to coordination under No. **9.11A**. The mobile-satellite service shall not constrain the development and use of the fixed, mobile and space operation services in the band 148-149.9 MHz.
- 5.220 The use of the bands 149.9-150.05 MHz and 399.9-400.05 MHz by the mobile-satellite service is subject to coordination under No. 9.11A. The mobile-satellite service shall not constrain the development and use of the radionavigation-satellite service in the bands 149.9-150.05 MHz and 399.9-400.05 MHz. (WRC-97)
- Stations of the mobile-satellite service in the band 148-149.9 MHz shall not cause harmful interference to, or claim protection from, stations of the fixed or mobile services operating in accordance with the Table of Frequency Allocations in the following countries: Albania, Algeria, Germany, Saudi Arabia, Australia, Austria, Bahrain, Bangladesh, Barbados, Belarus, Belgium, Benin, Bosnia and Herzegovina, Botswana, Brunei Darussalam, Bulgaria, Cameroon, China, Cyprus, Congo (Rep. of the), Korea (Rep. of), Côte d'Ivoire, Croatia, Cuba, Denmark, Egypt, the United Arab Emirates, Eritrea, Spain, Estonia, Ethiopia, the Russian Federation, Finland, France, Gabon, Ghana, Greece, Guinea, Guinea Bissau, Hungary, India, Iran (Islamic Republic of), Ireland, Iceland, Israel, Italy, the Libyan Arab Jamahiriya, Jamaica, Japan, Jordan, Kazakhstan, Kenya, Kuwait, The Former Yugoslav Republic of Macedonia, Lesotho, Latvia, Lebanon, Liechtenstein, Lithuania, Luxembourg, Malaysia, Mali, Malta, Mauritania, Moldova, Mongolia, Mozambique, Namibia, Norway, New Zealand, Oman, Uganda, Uzbekistan, Pakistan, Panama, Papua New Guinea, Paraguay, the Netherlands, the Philippines, Poland, Portugal, Qatar, the Syrian Arab Republic, Kyrgyzstan, Slovakia, Romania, the United Kingdom, Senegal, Serbia and Montenegro, Sierra Leone, Singapore, Slovenia, Sri Lanka, South Africa, Sweden, Switzerland, Swaziland, Tanzania, Chad, Thailand, Togo, Tonga, Trinidad and Tobago, Tunisia, Turkey, Ukraine, Viet Nam, Yemen, Zambia, and Zimbabwe. (WRC-03)
- **5.222** Emissions of the radionavigation-satellite service in the bands 149.9-150.05 MHz and 399.9-400.05 MHz may also be used by receiving earth stations of the space research service.
- **5.223** Recognizing that the use of the band 149.9-150.05 MHz by the fixed and mobile services may cause harmful interference to the radionavigation-satellite service, administrations are urged not to authorize such use in application of No. **4.4**.
- **5.224** (SUP WRC-97)
- **5.224A** The use of the bands 149.9-150.05 MHz and 399.9-400.05 MHz by the mobile-satellite service (Earthto-space) is limited to the land mobile-satellite service (Earth-to-space) until 1 January 2015. (WRC-97)
- **5.224B** The allocation of the bands 149.9-150.05 MHz and 399.9-400.05 MHz to the radionavigation-satellite service shall be effective until 1 January 2015. (WRC-97)
- **5.225** *Additional allocation:* in Australia and India, the band 150.05-153 MHz is also allocated to the radio astronomy service on a primary basis.
- 5.226 The frequency 156.8 MHz is the international distress, safety and calling frequency for the maritime mobile VHF radiotelephone service. The conditions for the use of this frequency are contained in Article 31 and Appendix 13.

In the bands 156-156.7625 MHz, 156.8375-157.45 MHz, 160.6-160.975 MHz and 161.475-162.05 MHz, each administration shall give priority to the maritime mobile service on only such frequencies as are assigned to stations of the maritime mobile service by the administration (see Articles 31 and 52, and Appendix 13).

Any use of frequencies in these bands by stations of other services to which they are allocated should be avoided in areas where such use might cause harmful interference to the maritime mobile VHF radio-communication service.

However, the frequency 156.8 MHz and the frequency bands in which priority is given to the maritime mobile service may be used for radiocommunications on inland waterways subject to agreement between interested and affected administrations and taking into account current frequency usage and existing agreements.

- 5.227 In the maritime mobile VHF service the frequency 156.525 MHz is to be used exclusively for digital selective calling for distress, safety and calling. The conditions for the use of this frequency are prescribed in Articles 31 and 52, and Appendices 13 and 18.
- **5.228** Not used.
- **5.229** Alternative allocation: in Morocco, the band 162-174 MHz is allocated to the broadcasting service on a primary basis. The use of this band shall be subject to agreement with administrations having services, operating or planned, in accordance with the Table which are likely to be affected. Stations in existence on 1 January 1981, with their technical characteristics as of that date, are not affected by such agreement.
- **5.230** Additional allocation: in China, the band 163-167 MHz is also allocated to the space operation service (space-to-Earth) on a primary basis, subject to agreement obtained under No. **9.21**.
- **5.231** Additional allocation: in Afghanistan, China and Pakistan, the band 167-174 MHz is also allocated to the broadcasting service on a primary basis. The introduction of the broadcasting service into this band shall be subject to agreement with the neighbouring countries in Region 3 whose services are likely to be affected.
- **5.232** *Additional allocation:* in Japan, the band 170-174 MHz is also allocated to the broadcasting service on a primary basis.
- **5.233** Additional allocation: in China, the band 174-184 MHz is also allocated to the space research (space-to-Earth) and the space operation (space-to-Earth) services on a primary basis, subject to agreement obtained under No. **9.21**. These services shall not cause harmful interference to, or claim protection from, existing or planned broadcasting stations.
- **5.234** *Different category of service:* in Mexico, the allocation of the band 174-216 MHz to the fixed and mobile services is on a primary basis (see No. **5.33**).
- **5.235** Additional allocation: in Germany, Austria, Belgium, Denmark, Spain, Finland, France, Israel, Italy, Liechtenstein, Malta, Monaco, Norway, the Netherlands, the United Kingdom, Sweden and Switzerland, the band 174-223 MHz is also allocated to the land mobile service on a primary basis. However, the stations of the land mobile service shall not cause harmful interference to, or claim protection from, broadcasting stations, existing or planned, in countries other than those listed in this footnote.
- **5.236** Not used.
- **5.237** Additional allocation: in Congo (Rep. of the), Eritrea, Ethiopia, Gambia, Guinea, the Libyan Arab Jamahiriya, Malawi, Mali, Sierra Leone, Somali, Chad and Zimbabwe, the band 174-223 MHz is also allocated to the fixed and mobile services on a secondary basis. (WRC-03)
- **5.238** *Additional allocation:* in Bangladesh, India, Pakistan and the Philippines, the band 200-216 MHz is also allocated to the aeronautical radionavigation service on a primary basis.
- **5.239** Not used.
- **5.240** *Additional allocation:* in China and India, the band 216-223 MHz is also allocated to the aeronautical radionavigation service on a primary basis and to the radiolocation service on a secondary basis.
- **5.241** In Region 2, no new stations in the radiolocation service may be authorized in the band 216-225 MHz. Stations authorized prior to 1 January 1990 may continue to operate on a secondary basis.
- **5.242** *Additional allocation:* in Canada, the band 216-220 MHz is also allocated to the land mobile service on a primary basis.
- **5.243** Additional allocation: in Somalia, the band 216-225 MHz is also allocated to the aeronautical radionavigation service on a primary basis, subject to not causing harmful interference to existing or planned broadcasting services in other countries.
- **5.244** (SUP WRC-97)
- **5.245** Additional allocation: in Japan, the band 222-223 MHz is also allocated to the aeronautical radionavigation service on a primary basis and to the radiolocation service on a secondary basis.

# 220-335.4 MHz

	Allocation to services	
Region 1	Region 2	Region 3
	220-225	
223-230	AMATEUR	223-230
BROADCASTING	FIXED	FIXED
Fixed	MOBILE	MOBILE
Mobile	Radiolocation 5.241	BROADCASTING
	225-235	AERONAUTICAL
	FIXED	RADIONAVIGATION
	MOBILE	Radiolocation
5.243 5.246 5.247		5.250
230-235		230-235
FIXED		FIXED
MOBILE		MOBILE
		AERONAUTICAL RADIONAVIGATION
5.247 5.251 5.252		5.250
235-267	FIXED	
	MOBILE	
	5.111 5.199 5.252 5.254 5.25	6 5.256A
267-272	FIXED	
MOBILE		
	Space operation (space-to-Earth	h)
	5.254 5.257	
272-273	SPACE OPERATION (space-to-Earth)	
	FIXED	
	MOBILE	
	5.254	
273-312	FIXED	
	MOBILE	
	5.254	
312-315	FIXED	
	MOBILE	
	Mobile-satellite (Earth-to-space) 5.254 5.255	
315-322	FIXED	
	MOBILE	
	5.254	
322-328.6	FIXED	
	MOBILE	
	RADIO ASTRONOMY	
	5.149	
328.6-335.4	AERONAUTICAL RADIONAVIGATION	
	5.258 5.259	

- **5.246** Alternative allocation: in Spain, France, Israel and Monaco, the band 223-230 MHz is allocated to the broadcasting and land mobile services on a primary basis (see No. **5.33**) on the basis that, in the preparation of frequency plans, the broadcasting service shall have prior choice of frequencies; and allocated to the fixed and mobile, except land mobile, services on a secondary basis. However, the stations of the land mobile service shall not cause harmful interference to, or claim protection from, existing or planned broadcasting stations in Morocco and Algeria.
- **5.247** *Additional allocation:* in Saudi Arabia, Bahrain, the United Arab Emirates, Jordan, Oman, Qatar and Syrian Arab Republic, the band 223-235 MHz is also allocated to the aeronautical radionavigation service on a primary basis.
- **5.248** and **5.249** Not used.
- **5.250** Additional allocation: in China, the band 225-235 MHz is also allocated to the radio astronomy service on a secondary basis.
- **5.251** Additional allocation: in Nigeria, the band 230-235 MHz is also allocated to the aeronautical radionavigation service on a primary basis, subject to agreement obtained under No. **9.21**.
- **5.252** *Alternative allocation:* in Botswana, Lesotho, Malawi, Mozambique, Namibia, South Africa, Swaziland, Zambia and Zimbabwe, the bands 230-238 MHz and 246-254 MHz are allocated to the broadcasting service on a primary basis, subject to agreement obtained under No. **9.21**.
- **5.253** Not used.
- 5.254 The bands 235-322 MHz and 335.4-399.9 MHz may be used by the mobile-satellite service, subject to agreement obtained under No. 9.21, on condition that stations in this service do not cause harmful interference to those of other services operating or planned to be operated in accordance with the Table of Frequency Allocations except for the additional allocation made in footnote No. 5.256A. (WRC-03)
- 5.255 The bands 312-315 MHz (Earth-to-space) and 387-390 MHz (space-to-Earth) in the mobile-satellite service may also be used by non-geostationary-satellite systems. Such use is subject to coordination under No. 9.11A.
- 5.256 The frequency 243 MHz is the frequency in this band for use by survival craft stations and equipment used for survival purposes (see Appendix 13).
- **5.256A** Additional allocation: in China, the Russian Federation, Kazakhstan and Ukraine, the band 258-261 MHz is also allocated to the space research service (Earth-to-space) and space operation service (Earth-to-space) on a primary basis. Stations in the space research service (Earth-to-space) and space operation service (Earth-to-space) shall not cause harmful interference to, nor claim protection from, nor constrain the use and development of the mobile service systems and mobile-satellite service systems operating in the band. Stations in space research service (Earth-to-space) and space operation service (Earth-to-space) shall not constrain the future development of fixed service systems of other countries. (WRC-03)
- 5.257 The band 267-272 MHz may be used by administrations for space telemetry in their countries on a primary basis, subject to agreement obtained under No. 9.21.
- **5.258** The use of the band 328.6-335.4 MHz by the aeronautical radionavigation service is limited to Instrument Landing Systems (glide path).
- **5.259** Additional allocation: in Egypt, Israel, Japan, and the Syrian Arab Republic, the band 328.6-335.4 MHz is also allocated to the mobile service on a secondary basis, subject to agreement obtained under No. **9.21**. In order to ensure that harmful interference is not caused to stations of the aeronautical radionavigation service, stations of the mobile service shall not be introduced in the band until it is no longer required for the aeronautical radionavigation service by any administration which may be identified in the application of the procedure invoked under No. **9.21**. (WRC-2000)

# 335.4-410 MHz

Allocation to services		
Region 1 Region 2 Region 3		
335.4-387	FIXED	
	MOBILE	
	5.254	
387-390	FIXED	
	MOBILE	
	Mobile-satellite (space-to-Earth) 5.20	8A 5.254 5.255
390-399.9	FIXED	
	MOBILE	
	5.254	
399.9-400.05	MOBILE-SATELLITE (Earth-to-space	ee) 5.209 5.224A
	RADIONAVIGATION-SATELLITE	5.222 5.224B 5.260
	5.220	
400.05-400.15	STANDARD FREQUENCY AND TI SATELLITE (400.1 MHz)	ME SIGNAL-
	5.261 5.262	
400.15-401	METEOROLOGICAL AIDS	
	METEOROLOGICAL-SATELLITE (	(space-to-Earth)
	MOBILE-SATELLITE (space-to-Earth) 5.208A 5.209 SPACE RESEARCH (space-to-Earth) 5.263 Space operation (space-to-Earth)	
	5.262 5.264	
01-402 METEOROLOGICAL AIDS		
	SPACE OPERATION (space-to-Earth)  EARTH EXPLORATION-SATELLITE (Earth-to-space)  METEOROLOGICAL-SATELLITE (Earth-to-space)  Fixed	
	Mobile except aeronautical mobile	
402-403	METEOROLOGICAL AIDS	
	EARTH EXPLORATION-SATELLIT	ΓΕ (Earth-to-space)
	METEOROLOGICAL-SATELLITE (	(Earth-to-space)
	Fixed	
	Mobile except aeronautical mobile	
403-406	METEOROLOGICAL AIDS	
	Fixed	
	Mobile except aeronautical mobile	
406-406.1	MOBILE-SATELLITE (Earth-to-space	ce)
	5.266 5.267	
406.1-410	FIXED	
	MOBILE except aeronautical mobile	
	RADIO ASTRONOMY	
	5.149	

- **5.260** Recognizing that the use of the band 399.9-400.05 MHz by the fixed and mobile services may cause harmful interference to the radionavigation satellite service, administrations are urged not to authorize such use in application of No. **4.4**.
- 5.261 Emissions shall be confined in a band of  $\pm 25$  kHz about the standard frequency 400.1 MHz.
- **5.262** *Additional allocation:* in Saudi Arabia, Armenia, Azerbaijan, Bahrain, Belarus, Bosnia and Herzegovina, Botswana, Bulgaria, Colombia, Costa Rica, Cuba, Egypt, the United Arab Emirates, Ecuador, the Russian Federation, Georgia, Hungary, Iran (Islamic Republic of), Iraq, Israel, Jordan, Kazakhstan, Kuwait, Liberia, Malaysia, Moldova, Uzbekistan, Pakistan, the Philippines, Qatar, the Syrian Arab Republic, Kyrgyzstan, Romania, Serbia and Montenegro, Singapore, Somalia, Tajikistan, Turkmenistan and Ukraine, the band 400.05-401 MHz is also allocated to the fixed and mobile services on a primary basis. (WRC-03)
- **5.263** The band 400.15-401 MHz is also allocated to the space research service in the space-to-space direction for communications with manned space vehicles. In this application, the space research service will not be regarded as a safety service.
- **5.264** The use of the band 400.15-401 MHz by the mobile-satellite service is subject to coordination under No. **9.11A**. The power flux-density limit indicated in Annex 1 of Appendix **5** shall apply until such time as a competent world radiocommunication conference revises it.
- **5.265** Not used.
- 5.266 The use of the band 406-406.1 MHz by the mobile-satellite service is limited to low power satellite emergency position-indicating radiobeacons (see also Article 31 and Appendix 13).
- **5.267** Any emission capable of causing harmful interference to the authorized uses of the band 406-406.1 MHz is prohibited.

# 410-460 MHz

Allocation to services					
Region 1	Region 2	Region 3			
410-420	FIXED	•			
	MOBILE except aeronautical mobil	le			
	SPACE RESEARCH (space-to-spa	ce) 5.268			
420-430	FIXED				
	MOBILE except aeronautical mobil	le			
	Radiolocation				
	5.269 5.270 5.271				
430-432	430-432				
AMATEUR	RADIOLOCATION				
RADIOLOCATION	Amateur				
5.271 5.272 5.273 5.274 5.275 5.276 5.277	5.271 5.276 5.277 5.278 5.279				
432-438	432-438				
AMATEUR	RADIOLOCATION				
RADIOLOCATION	Amateur				
Earth exploration-satellite (active) 5.279A	Earth exploration-satellite	(active) 5.279A			
5.138 5.271 5.272 5.276 5.277 5.280 5.281 5.282	5.271 5.276 5.277 5.278	5 279   5 281   5 282			
438-440	438-440				
AMATEUR	RADIOLOCATION				
RADIOLOCATION	Amateur				
5.271 5.273 5.274 5.275					
5.276 5.277 5.283		5.271 5.276 5.277 5.278 5.279			
440-450	FIXED				
	MOBILE except aeronautical mobil	le			
	Radiolocation	200			
450 455	5.269 5.270 5.271 5.284 5.285 5	2.286			
450-455	FIXED MOBILE				
	5.209 5.271 5.286 5.286A 5.286I	P 5 286C 5 286D 5 286E			
455-456	455-456	455-456			
FIXED	FIXED	FIXED			
MOBILE	MOBILE	MOBILE			
MODILL	MOBILE-SATELLITE	OBIDE			
	(Earth-to-space) 5.286A				
	5.286B 5.286C				
5.209 5.271 5.286A 5.286B 5.286C 5.286E	5.209	5.209 5.271 5.286A 5.286B 5.286C 5.286E			
456-459	FIXED	•			
	MOBILE				
	5.271 5.287 5.288				
459-460	459-460	459-460			
FIXED	FIXED	FIXED			
MOBILE	MOBILE	MOBILE			
	MOBILE-SATELLITE				
	(Earth-to-space) 5.286A				
	5.286B 5.286C				
5.209 5.271 5.286A 5.286B 5.286C 5.286E	5.209	5.209 5.271 5.286A 5.286B 5.286C 5.286E			
J.200C J.200E	3.203	J.200C J.200E			

- 5.268 Use of the band 410-420 MHz by the space research service is limited to communications within 5 km of an orbiting, manned space vehicle. The power flux-density at the surface of the Earth produced by emissions from extra-vehicular activities shall not exceed -153 dB(W/m²) for  $0^{\circ} \le \delta \le 5^{\circ}$ , -153 + 0.077 ( $\delta 5$ ) dB(W/m²) for  $5^{\circ} \le \delta \le 70^{\circ}$  and -148 dB(W/m²) for  $70^{\circ} \le \delta \le 90^{\circ}$ , where  $\delta$  is the angle of arrival of the radio-frequency wave and the reference bandwidth is 4 kHz. No. **4.10** does not apply to extra-vehicular activities. In this frequency band the space research (space-to-space) service shall not claim protection from, nor constrain the use and development of, stations of the fixed and mobile services. (WRC-97)
- **5.269** Different category of service: in Australia, the United States, India, Japan and the United Kingdom, the allocation of the bands 420-430 MHz and 440-450 MHz to the radiolocation service is on a primary basis (see No. **5.33**).
- **5.270** Additional allocation: in Australia, the United States, Jamaica and the Philippines, the bands 420-430 MHz and 440-450 MHz are also allocated to the amateur service on a secondary basis.
- **5.271** *Additional allocation:* in Azerbaijan, Belarus, China, India, Latvia, Lithuania, Kyrgyzstan and Turkmenistan, the band 420-460 MHz is also allocated to the aeronautical radionavigation service (radio altimeters) on a secondary basis. (WRC-03)
- **5.272** *Different category of service:* in France, the allocation of the band 430-434 MHz to the amateur service is on a secondary basis (see No. **5.32**).
- **5.273** *Different category of service:* in the Libyan Arab Jamahiriya, the allocation of the bands 430-432 MHz and 438-440 MHz to the radiolocation service is on a secondary basis (see No. **5.32**). (WRC-03)
- **5.274** *Alternative allocation:* in Denmark, Norway and Sweden, the bands 430-432 MHz and 438-440 MHz are allocated to the fixed and mobile, except aeronautical mobile, services on a primary basis.
- **5.275** *Additional allocation:* in Bosnia and Herzegovina, Croatia, Estonia, Finland, Libyan Arab Jamahiriya, Latvia, The Former Yugoslav Republic of Macedonia, Serbia and Montenegro and Slovenia, the bands 430-432 MHz and 438-440 MHz are also allocated to the fixed and mobile, except aeronautical mobile, services on a primary basis. (WRC-97)
- 5.276 Additional allocation: in Afghanistan, Algeria, Saudi Arabia, Bahrain, Bangladesh, Brunei Darussalam, Burkina Faso, Burundi, Egypt, the United Arab Emirates, Ecuador, Eritrea, Ethiopia, Greece, Guinea, India, Indonesia, Iran (Islamic Republic of), Iraq, Israel, Italy, Libyan Arab Jamahiriya, Jordan, Kenya, Kuwait, Lebanon, Liechtenstein, Malaysia, Malta, Nigeria, Oman, Pakistan, the Philippines, Qatar, the Syrian Arab Republic, the Dem. People's Rep. of Korea, Singapore, Somalia, Switzerland, Tanzania, Thailand, Togo, Turkey and Yemen, the band 430-440 MHz is also allocated to the fixed service on a primary basis and the bands 430-435 MHz and 438-440 MHz are also allocated to the mobile, except aeronautical mobile, service on a primary basis. (WRC-97)
- **5.277** Additional allocation: in Angola, Armenia, Azerbaijan, Belarus, Cameroon, Congo (Rep. of the), Djibouti, the Russian Federation, Georgia, Hungary, Israel, Kazakhstan, Mali, Moldova, Mongolia, Uzbekistan, Poland, Kyrgyzstan, Slovakia, the Czech Rep., Romania, Rwanda, Tajikistan, Chad, Turkmenistan and Ukraine, the band 430-440 MHz is also allocated to the fixed service on a primary basis. (WRC-03)
- **5.278** *Different category of service:* in Argentina, Colombia, Costa Rica, Cuba, Guyana, Honduras, Panama and Venezuela, the allocation of the band 430-440 MHz to the amateur service is on a primary basis (see No. **5.33**).
- **5.279** Additional allocation: in Mexico, the bands 430-435 MHz and 438-440 MHz are also allocated on a primary basis to the land mobile service, subject to agreement obtained under No. **9.21**.
- **5.279A** The use of this band by sensors in the Earth exploration-satellite service (active) shall be in accordance with Recommendation ITU-R SA.1260-1. Additionally, the Earth exploration-satellite service (active) in the band 432-438 MHz shall not cause harmful interference to the aeronautical radionavigation service in China. The provisions of this footnote in no way diminish the obligation of the Earth exploration-satellite service (active) to operate as a secondary service in accordance with Nos. **5.29** and **5.30**. (WRC-03)

- 5.280 In Germany, Austria, Bosnia and Herzegovina, Croatia, The Former Yugoslav Republic of Macedonia, Liechtenstein, Portugal, Serbia and Montenegro, Slovenia and Switzerland, the band 433.05-434.79 MHz (centre frequency 433.92 MHz) is designated for industrial, scientific and medical (ISM) applications. Radiocommunication services of these countries operating within this band must accept harmful interference which may be caused by these applications. ISM equipment operating in this band is subject to the provisions of No. 15.13.
- **5.281** *Additional allocation:* in the French Overseas Departments in Region 2 and India, the band 433.75-434.25 MHz is also allocated to the space operation service (Earth-to-space) on a primary basis. In France and in Brazil, the band is allocated to the same service on a secondary basis.
- 5.282 In the bands 435-438 MHz, 1260-1270 MHz, 2400-2450 MHz, 3400-3410 MHz (in Regions 2 and 3 only) and 5650-5670 MHz, the amateur-satellite service may operate subject to not causing harmful interference to other services operating in accordance with the Table (see No. 5.43). Administrations authorizing such use shall ensure that any harmful interference caused by emissions from a station in the amateur-satellite service is immediately eliminated in accordance with the provisions of No. 25.11. The use of the bands 1260-1270 MHz and 5650-5670 MHz by the amateur-satellite service is limited to the Earth-to-space direction.
- **5.283** Additional allocation: in Austria, the band 438-440 MHz is also allocated to the fixed and mobile, except aeronautical mobile, services on a primary basis.
- **5.284** *Additional allocation:* in Canada, the band 440-450 MHz is also allocated to the amateur service on a secondary basis.
- **5.285** *Different category of service:* in Canada, the allocation of the band 440-450 MHz to the radiolocation service is on a primary basis (see No. **5.33**).
- **5.286** The band 449.75-450.25 MHz may be used for the space operation service (Earth-to-space) and the space research service (Earth-to-space), subject to agreement obtained under No. **9.21**.
- **5.286A** The use of the bands 454-456 MHz and 459-460 MHz by the mobile-satellite service is subject to coordination under No. **9.11A**. (WRC-97)
- **5.286B** The use of the band 454-455 MHz in the countries listed in No. **5.286D**, 455-456 MHz and 459-460 MHz in Region 2, and 454-456 MHz and 459-460 MHz in the countries listed in No. **5.286E**, by stations in the mobile-satellite service, shall not cause harmful interference to, or claim protection from, stations of the fixed or mobile services operating in accordance with the Table of Frequency Allocations. (WRC-97)
- **5.286C** The use of the band 454-455 MHz in the countries listed in No. **5.286D**, 455-456 MHz and 459-460 MHz in Region 2, and 454-456 MHz and 459-460 MHz in the countries listed in No. **5.286E**, by stations in the mobile-satellite service, shall not constrain the development and use of the fixed and mobile services operating in accordance with the Table of Frequency Allocations. (WRC-97)
- **5.286D** *Additional allocation:* in Canada, the United States, Mexico and Panama, the band 454-455 MHz is also allocated to the mobile-satellite service (Earth-to-space) on a primary basis. (WRC-97)
- **5.286E** *Additional allocation:* in Cape Verde, Indonesia, Nepal, Nigeria and Papua New Guinea, the bands 454-456 MHz and 459-460 MHz are also allocated to the mobile-satellite (Earth-to-space) service on a primary basis. (WRC-97)

5.287 In the maritime mobile service, the frequencies 457.525 MHz, 457.550 MHz, 457.575 MHz, 467.525 MHz, 467.525 MHz and 467.575 MHz may be used by on-board communication stations. Where needed, equipment designed for 12.5 kHz channel spacing using also the additional frequencies 457.5375 MHz, 457.5625 MHz, 467.5375 MHz and 467.5625 MHz may be introduced for on-board communications. The use of these frequencies in territorial waters may be subject to the national regulations of the administration concerned. The characteristics of the equipment used shall conform to those specified in Recommendation ITU-R M.1174 (see Resolution 341 (WRC-97)\*). (WRC-97)

5.288 In the territorial waters of the United States and the Philippines, the preferred frequencies for use by on-board communication stations shall be 457.525 MHz, 457.550 MHz, 457.575 MHz and 457.600 MHz paired, respectively, with 467.750 MHz, 467.775 MHz, 467.800 MHz and 467.825 MHz. The characteristics of the equipment used shall conform to those specified in Recommendation ITU-R M.1174-1. (WRC-03)

<sup>\*</sup> Note by the Secretariat: This Resolution was abrogated by WRC-03.

#### 460-890 MHz

Allocation to services				
Region 1	Region 2	Region 3		
460-470	FIXED MOBILE Meteorological-Satellite (space-to-Ear 5.287 5.288 5.289 5.290	rth)		
470-790 BROADCASTING	470-512 BROADCASTING Fixed Mobile 5.292 5.293 512-608	470-585 FIXED MOBILE BROADCASTING  5.291 5.298		
5.149 5.291A 5.294 5.296 5.300 5.302 5.304 5.306 5.311 5.312	BROADCASTING 5.297 608-614 RADIO ASTRONOMY Mobile-satellite except aeronautical mobile-satellite (Earth-to-space) 614-806 BROADCASTING Fixed Mobile	585-610 FIXED MOBILE BROADCASTING RADIONAVIGATION 5.149 5.305 5.306 5.307  610-890 FIXED MOBILE 5.317A BROADCASTING		
790-862 FIXED BROADCASTING 5.312 5.314 5.315 5.316 5.319 5.321 862-890 FIXED MOBILE except aeronautical mobile 5.317A BROADCASTING 5.322	5.293 5.309 5.311 806-890 FIXED MOBILE 5.317A BROADCASTING	5.149 5.305 5.306 5.307		
5.319 5.323	5.317 5.318	5.149 5.305 5.306 5.307 5.311 5.320		

- **5.289** Earth exploration-satellite service applications, other than the meteorological-satellite service, may also be used in the bands 460-470 MHz and 1690-1710 MHz for space-to-Earth transmissions subject to not causing harmful interference to stations operating in accordance with the Table.
- 5.290 Different category of service: in Afghanistan, Azerbaijan, Belarus, China, the Russian Federation, Japan, Mongolia, Uzbekistan, Kyrgyzstan, Slovakia, Tajikistan, Turkmenistan and Ukraine, the allocation of the band 460-470 MHz to the meteorological-satellite service (space-to-Earth) is on a primary basis (see No. 5.33), subject to agreement obtained under No. 9.21. (WRC-2000)

- **5.291** *Additional allocation:* in China, the band 470-485 MHz is also allocated to the space research (space-to-Earth) and the space operation (space-to-Earth) services on a primary basis subject to agreement obtained under No. **9.21** and subject to not causing harmful interference to existing and planned broadcasting stations.
- **5.291A** Additional allocation: in Germany, Austria, Denmark, Estonia, Finland, Liechtenstein, Norway, Netherlands, the Czech Rep. and Switzerland, the band 470-494 MHz is also allocated to the radiolocation service on a secondary basis. This use is limited to the operation of wind profiler radars in accordance with Resolution **217** (WRC-97). (WRC-97)
- 5.292 Different category of service: in Mexico and Venezuela, the allocation of the band 470-512 MHz to the fixed and mobile services, and in Argentina and Uruguay to the mobile service, is on a primary basis (see No. 5.33), subject to agreement obtained under No. 9.21.
- **5.293** Different category of service: in Canada, Chile, Colombia, Cuba, the United States, Guyana, Honduras, Jamaica, Mexico, Panama and Peru, the allocation of the bands 470-512 MHz and 614-806 MHz to the fixed and mobile services is on a primary basis (see No. **5.33**), subject to agreement obtained under No. **9.21**. In Argentina and Ecuador, the allocation of the band 470-512 MHz to the fixed and mobile services is on a primary basis (see No. **5.33**), subject to agreement obtained under No. **9.21**. (WRC-2000)
- **5.294** *Additional allocation:* in Burundi, Cameroon, Congo (Rep. of the), Côte d'Ivoire, Ethiopia, Israel, the Libyan Arab Jamahiriya, Kenya, Lebanon, Malawi, the Syrian Arab Republic, Sudan, Chad and Yemen, the band 470-582 MHz is also allocated to the fixed service on a secondary basis. (WRC-03)
- **5.295** Not used.
- **5.296** Additional allocation: in Germany, Austria, Belgium, Côte d'Ivoire, Denmark, Spain, Finland, France, Ireland, Israel, Italy, the Libyan Arab Jamahiriya, Lithuania, Malta, Morocco, Monaco, Norway, the Netherlands, Portugal, the Syrian Arab Republic, the United Kingdom, Sweden, Switzerland, Swaziland and Tunisia, the band 470-790 MHz is also allocated on a secondary basis to the land mobile service, intended for applications ancillary to broadcasting. Stations of the land mobile service in the countries listed in this footnote shall not cause harmful interference to existing or planned stations operating in accordance with the Table in countries other than those listed in this footnote. (WRC-03)
- **5.297** Additional allocation: in Costa Rica, Cuba, El Salvador, the United States, Guatemala, Guyana, Honduras, Jamaica and Mexico, the band 512-608 MHz is also allocated to the fixed and mobile services on a primary basis, subject to agreement obtained under No. **9.21**. (WRC-2000)
- **5.298** *Additional allocation:* in India, the band 549.75-550.25 MHz is also allocated to the space operation service (space-to-Earth) on a secondary basis.
- **5.299** Not used.
- **5.300** Additional allocation: in Israel, the Libyan Arab Jamahiriya, the Syrian Arab Republic and Sudan, the band 582-790 MHz is also allocated to the fixed and mobile, except aeronautical mobile, services on a secondary basis.
- **5.301** Not used.
- **5.302** Additional allocation: in the United Kingdom, the band 590-598 MHz is also allocated to the aeronautical radionavigation service on a primary basis. All new assignments to stations in the aeronautical radionavigation service, including those transferred from the adjacent bands, shall be subject to coordination with the Administrations of the following countries: Germany, Belgium, Denmark, Spain, France, Ireland, Luxembourg, Morocco, Norway and the Netherlands.
- **5.303** Not used.
- **5.304** Additional allocation: in the African Broadcasting Area (see Nos. **5.10** to **5.13**), the band 606-614 MHz is also allocated to the radio astronomy service on a primary basis.
- **5.305** Additional allocation: in China, the band 606-614 MHz is also allocated to the radio astronomy service on a primary basis.

- **5.306** Additional allocation: in Region 1, except in the African Broadcasting Area (see Nos. **5.10** to **5.13**), and in Region 3, the band 608-614 MHz is also allocated to the radio astronomy service on a secondary basis.
- **5.307** *Additional allocation:* in India, the band 608-614 MHz is also allocated to the radio astronomy service on a primary basis.
- **5.308** Not used.
- **5.309** Different category of service: in Costa Rica, El Salvador and Honduras, the allocation of the band 614-806 MHz to the fixed service is on a primary basis (see No. **5.33**), subject to agreement obtained under No. **9.21**.
- **5.310** (SUP WRC-97)
- 5.311 Within the frequency band 620-790 MHz, assignments may be made to television stations using frequency modulation in the broadcasting-satellite service subject to agreement between the administrations concerned and those having services, operating in accordance with the Table, which may be affected (see Resolutions 33 (Rev.WRC-03) and 507 (Rev.WRC-03)). Such stations shall not produce a power flux-density in excess of the value –129 dB(W/m²) for angles of arrival less than 20° (see Recommendation 705) within the territories of other countries without the consent of the administrations of those countries. Resolution 545 (WRC-03) applies. (WRC-03)
- **5.312** *Additional allocation*: in Armenia, Azerbaijan, Belarus, Bulgaria, the Russian Federation, Georgia, Hungary, Kazakhstan, Moldova, Mongolia, Uzbekistan, Poland, Kyrgyzstan, Slovakia, the Czech Rep., Romania, Tajikistan, Turkmenistan and Ukraine, the band 645-862 MHz is also allocated to the aeronautical radionavigation service on a primary basis. (WRC-03)
- **5.313** (SUP WRC-97)
- **5.314** *Additional allocation*: in Austria, Italy, Moldova, Uzbekistan, the United Kingdom and Swaziland, the band 790-862 MHz is also allocated to the land mobile service on a secondary basis. (WRC-2000)
- **5.315** Alternative allocation: in Greece, Italy and Tunisia, the band 790-838 MHz is allocated to the broadcasting service on a primary basis. (WRC-2000)
- 5.316 Additional allocation: in Germany, Saudi Arabia, Bosnia and Herzegovina, Burkina Faso, Cameroon, Côte d'Ivoire, Croatia, Denmark, Egypt, Finland, Greece, Israel, the Libyan Arab Jamahiriya, Jordan, Kenya, The Former Yugoslav Republic of Macedonia, Liechtenstein, Mali, Monaco, Norway, the Netherlands, Portugal, the United Kingdom, the Syrian Arab Republic, Serbia and Montenegro, Sweden and Switzerland, the band 790-830 MHz, and in these same countries and in Spain, France, Gabon and Malta, the band 830-862 MHz, are also allocated to the mobile, except aeronautical mobile, service on a primary basis. However, stations of the mobile service in the countries mentioned in connection with each band referred to in this footnote shall not cause harmful interference to, or claim protection from, stations of services operating in accordance with the Table in countries other than those mentioned in connection with the band. (WRC-03)
- **5.317** Additional allocation: in Region 2 (except Brazil and the United States), the band 806-890 MHz is also allocated to the mobile-satellite service on a primary basis, subject to agreement obtained under No. **9.21**. The use of this service is intended for operation within national boundaries.
- **5.317A** Administrations wishing to implement International Mobile Telecommunications-2000 (IMT-2000) may use those parts of the band 806-960 MHz which are allocated to the mobile service on a primary basis and are used or planned to be used for mobile systems (see Resolution **224 (WRC-2000)**). This identification does not preclude the use of these bands by any application of the services to which they are allocated and does not establish priority in the Radio Regulations. (WRC-2000)
- **5.318** Additional allocation: in Canada, the United States and Mexico, the bands 849-851 MHz and 894-896 MHz are also allocated to the aeronautical mobile service on a primary basis, for public correspondence with aircraft. The use of the band 849-851 MHz is limited to transmissions from aeronautical stations and the use of the band 894-896 MHz is limited to transmissions from aircraft stations.

- **5.319** Additional allocation: in Belarus, the Russian Federation and Ukraine, the bands 806-840 MHz (Earth-to-space) and 856-890 MHz (space-to-Earth) are also allocated to the mobile-satellite, except aeronautical mobile-satellite (R), service. The use of these bands by this service shall not cause harmful interference to, or claim protection from, services in other countries operating in accordance with the Table of Frequency Allocations and is subject to special agreements between the administrations concerned.
- **5.320** Additional allocation: in Region 3, the bands 806-890 MHz and 942-960 MHz are also allocated to the mobile-satellite, except aeronautical mobile-satellite (R), service on a primary basis, subject to agreement obtained under No. **9.21**. The use of this service is limited to operation within national boundaries. In seeking such agreement, appropriate protection shall be afforded to services operating in accordance with the Table, to ensure that no harmful interference is caused to such services.
- **5.321** *Alternative allocation*: in Italy, the band 838-854 MHz is allocated to the broadcasting service on a primary basis as from 1 January 1995.
- **5.322** In Region 1, in the band 862-960 MHz, stations of the broadcasting service shall be operated only in the African Broadcasting Area (see Nos. **5.10** to **5.13**) excluding Algeria, Egypt, Spain, the Libyan Arab Jamahiriya, Morocco, Namibia, Nigeria, South Africa, Tanzania, Zimbabwe and Zambia, subject to agreement obtained under No. **9.21**. (WRC-2000)
- **5.323** Additional allocation: in Armenia, Azerbaijan, Belarus, Bulgaria, the Russian Federation, Hungary, Kazakhstan, Moldova, Mongolia, Uzbekistan, Poland, Kyrgyzstan, Slovakia, the Czech Rep., Romania, Tajikistan, Turkmenistan and Ukraine, the band 862-960 MHz is also allocated to the aeronautical radionavigation service on a primary basis. Such use is subject to agreement obtained under No. **9.21** with administrations concerned and limited to ground-based radiobeacons in operation on 27 October 1997 until the end of their lifetime. (WRC-03)

# 890-1 300 MHz

Allocation to services					
Region 1	Region 2	Region 3			
890-942	890-902	890-942			
FIXED	FIXED	FIXED			
MOBILE except aeronautical mobile 5.317A	MOBILE except aeronautical mobile 5.317A	MOBILE 5.317A BROADCASTING			
BROADCASTING 5.322	Radiolocation	Radiolocation			
Radiolocation	5.318 5.325	Table 10 Carlotte			
	902-928				
	FIXED				
	Amateur				
	Mobile except aeronautical mobile 5.325A				
	Radiolocation				
	5.150 5.325 5.326				
	928-942				
	FIXED				
	MOBILE except aeronautical mobile 5.317A				
	Radiolocation				
5.323	5.325	5.327			
942-960	942-960	942-960			
FIXED	FIXED	FIXED			
MOBILE except aeronautical mobile 5.317A	MOBILE 5.317A	MOBILE 5.317A BROADCASTING			
BROADCASTING 5.322					
5.323		5.320			
960-1 164	AERONAUTICAL RADIONAVIGAT	TION 5.328			
1 164-1 215	AERONAUTICAL RADIONAVIGA	TION 5.328			
	RADIONAVIGATION-SATELLITE (space-to-Earth) (space-to-space) 5.328B				
	5.328A				
1 215-1 240	EARTH EXPLORATION-SATELLIT	E (active)			
	RADIOLOCATION  RADIONAVIGATION-SATELLITE (space-to-Earth) (space-to-space) 5.328B 5.329 5.329A				
	SPACE RESEARCH (active)				
	5.330 5.331 5.332				
1 240-1 300	EARTH EXPLORATION-SATELLITE (active)				
	RADIOLOCATION				
	RADIONAVIGATION-SATELLITE 5.328B 5.329 5.329A	DIONAVIGATION-SATELLITE (space-to-Earth) (space-to-space) 5.328B 5.329 5.329A			
	SPACE RESEARCH (active)				
	Amateur				
	5.282 5.330 5.331 5.332 5.335 5.335A				

- **5.324** Not used.
- **5.325** Different category of service: in the United States, the allocation of the band 890-942 MHz to the radiolocation service is on a primary basis (see No. **5.33**), subject to agreement obtained under No. **9.21**.
- **5.325A** *Different category of service:* in Cuba, the allocation of the band 902-915 MHz to the land mobile service is on a primary basis. (WRC-2000)
- **5.326** Different category of service: in Chile, the band 903-905 MHz is allocated to the mobile, except aeronautical mobile, service on a primary basis, subject to agreement obtained under No. **9.21**.
- **5.327** Different category of service: in Australia, the allocation of the band 915-928 MHz to the radiolocation service is on a primary basis (see No. **5.33**).
- **5.328** The use of the band 960-1215 MHz by the aeronautical radionavigation service is reserved on a worldwide basis for the operation and development of airborne electronic aids to air navigation and any directly associated ground-based facilities. (WRC-2000)
- **5.328A** Stations in the radionavigation-satellite service in the band 1164-1215 MHz shall operate in accordance with the provisions of Resolution **609 (WRC-03)** and shall not claim protection from stations in the aeronautical radionavigation service in the band 960-1215 MHz. No. **5.43A** does not apply. The provisions of No. **21.18** shall apply. (WRC-03)
- **5.328B** The use of the bands 1 164-1 300 MHz, 1 559-1 610 MHz and 5 010-5 030 MHz by systems and networks in the radionavigation-satellite service for which complete coordination or notification information, as appropriate, is received by the Radiocommunication Bureau after 1 January 2005 is subject to the application of the provisions of Nos. **9.12**, **9.12A** and **9.13**. Resolution **610** (WRC-03) shall also apply. (WRC-03)
- 5.329 Use of the radionavigation-satellite service in the band 1215-1300 MHz shall be subject to the condition that no harmful interference is caused to, and no protection is claimed from, the radionavigation service authorized under No. 5.331. Furthermore, the use of the radionavigation-satellite service in the band 1215-1300 MHz shall be subject to the condition that no harmful interference is caused to the radiolocation service. No. 5.43 shall not apply in respect of the radiolocation service. Resolution 608 (WRC-03) shall apply. (WRC-03)
- **5.329A** Use of systems in the radionavigation-satellite service (space-to-space) operating in the bands 1215-1300 MHz and 1559-1610 MHz is not intended to provide safety service applications, and shall not impose any additional constraints on other systems or services operating in accordance with the Table. (WRC-2000)
- **5.330** Additional allocation: in Angola, Saudi Arabia, Bahrain, Bangladesh, Cameroon, China, the United Arab Emirates, Eritrea, Ethiopia, Guyana, India, Indonesia, Iran (Islamic Republic of), Iraq, Israel, the Libyan Arab Jamahiriya, Japan, Jordan, Kuwait, Lebanon, Mozambique, Nepal, Pakistan, the Philippines, Qatar, the Syrian Arab Republic, Somalia, Sudan, Chad, Togo and Yemen, the band 1215-1300 MHz is also allocated to the fixed and mobile services on a primary basis. (WRC-03)
- 5.331 Additional allocation: in Algeria, Germany, Saudi Arabia, Australia, Austria, Bahrain, Belarus, Belgium, Benin, Bosnia and Herzegovina, Brazil, Burkina Faso, Burundi, Cameroon, China, Korea (Rep. of), Croatia, Denmark, Egypt, the United Arab Emirates, Estonia, the Russian Federation, Finland, France, Ghana, Greece, Guinea, Equatorial Guinea, Hungary, India, Indonesia, Iran (Islamic Republic of), Iraq, Ireland, Israel, Jordan, Kenya, Kuwait, The Former Yugoslav Republic of Macedonia, Lesotho, Latvia, Liechtenstein, Lithuania, Luxembourg, Madagascar, Mali, Mauritania, Nigeria, Norway, Oman, the Netherlands, Poland, Portugal, Qatar, the Syrian Arab Republic, Slovakia, the United Kingdom, Serbia and Montenegro, Slovenia, Somalia, Sudan, Sri Lanka, South Africa, Sweden, Switzerland, Thailand, Togo, Turkey, Venezuela and Viet Nam, the band 1 215-1 300 MHz is also allocated to the radionavigation service on a primary basis. In Canada and the United States, the band 1 240-1 300 MHz is also allocated to the radionavigation service, and use of the radionavigation service shall be limited to the aeronautical radionavigation service. (WRC-03)

- **5.332** In the band 1 215-1 260 MHz, active spaceborne sensors in the Earth exploration-satellite and space research services shall not cause harmful interference to, claim protection from, or otherwise impose constraints on operation or development of the radiolocation service, the radionavigation-satellite service and other services allocated on a primary basis. (WRC-2000)
- **5.333** (SUP WRC-97)
- **5.334** *Additional allocation:* in Canada and the United States, the band 1 350-1 370 MHz is also allocated to the aeronautical radionavigation service on a primary basis. (WRC-03)
- **5.335** In Canada and the United States in the band 1 240-1 300 MHz, active spaceborne sensors in the earth exploration-satellite and space research services shall not cause interference to, claim protection from, or otherwise impose constraints on operation or development of the aeronautical radionavigation service. (WRC-97)
- **5.335A** In the band 1260-1300 MHz, active spaceborne sensors in the Earth exploration-satellite and space research services shall not cause harmful interference to, claim protection from, or otherwise impose constraints on operation or development of the radiolocation service and other services allocated by footnotes on a primary basis. (WRC-2000)

# 1 300-1 525 MHz

	Allocation to services				
Region 1	Region 2	Region 3			
1 300-1 350	AERONAUTICAL RADIONAVIGATION 5.337				
	RADIOLOCATION				
	RADIONAVIGATION SATELLITE (Earth-to-space)				
	5.149 5.337A				
1 350-1 400	1 350-1 400				
FIXED	RADIOLOCATION				
MOBILE					
RADIOLOCATION					
5.149 5.338 5.339 5.339A	5.149 5.334 5.339 5.339A				
1 400-1 427	EARTH EXPLORATION-SATELLITE (passive)				
	RADIO ASTRONOMY				
	SPACE RESEARCH (passive)				
	5.340 5.341				
1 427-1 429	SPACE OPERATION (Earth-to-space	<u> </u>			
	FIXED				
	MOBILE except aeronautical mobile				
	5.341				
1 429-1 452	1 429-1 452				
FIXED	FIXED				
MOBILE except aeronautical mobile	MOBILE 5.343				
5.339A 5.341 5.342	5.339A 5.341				
1 452-1 492	1 452-1 492				
FIXED	FIXED				
MOBILE except aeronautical	MOBILE 5.343				
mobile	BROADCASTING 5.345 5.347				
BROADCASTING 5.345 5.347	BROADCASTING-SATELLITE 5.345 5.347 5.347A				
BROADCASTING-SATELLITE 5.345 5.347 5.347A					
5.341 5.342	5.341 5.344				
1 492-1 518	1 492-1 518	1 492-1 518			
FIXED	FIXED	FIXED			
MOBILE except aeronautical mobile	MOBILE 5.343	MOBILE			
5.341 5.342	5.341 5.344	5.341			
1 518-1 525	1 518-1 525	1 518-1 525			
FIXED	FIXED	FIXED			
MOBILE except aeronautical mobile	MOBILE 5.343	MOBILE			
MOBILE-SATELLITE (space-to-Earth) 5.348 5.348A 5.348B 5.348C	MOBILE-SATELLITE (space-to-Earth) 5.348 5.348A 5.348B 5.348C	MOBILE-SATELLITE (space-to-Earth) 5.348 5.348A 5.348B 5.348C			
5.341 5.342	5.341 5.344	5.341			
		<u> </u>			

- **5.336** Not used.
- **5.337** The use of the bands 1 300-1 350 MHz, 2 700-2 900 MHz and 9 000-9 200 MHz by the aeronautical radionavigation service is restricted to ground-based radars and to associated airborne transponders which transmit only on frequencies in these bands and only when actuated by radars operating in the same band.
- **5.337A** The use of the band 1 300-1 350 MHz by earth stations in the radionavigation-satellite service and by stations in the radiolocation service shall not cause harmful interference to, nor constrain the operation and development of, the aeronautical-radionavigation service. (WRC-2000)
- **5.338** In Azerbaijan, Mongolia, Kyrgyzstan, Slovakia, the Czech Rep., Romania and Turkmenistan, existing installations of the radionavigation service may continue to operate in the band 1 350-1 400 MHz. (WRC-03)
- **5.339** The bands 1370-1400 MHz, 2640-2655 MHz, 4950-4990 MHz and 15.20-15.35 GHz are also allocated to the space research (passive) and Earth exploration-satellite (passive) services on a secondary basis.
- **5.339A** Additional allocation: the band 1 390-1 392 MHz is also allocated to the fixed-satellite service (Earthto-space) on a secondary basis and the band 1 430-1 432 MHz is also allocated to the fixed-satellite service (space-to-Earth) on a secondary basis. These allocations are limited to use for feeder links for non-geostationary-satellite networks in the mobile-satellite service with service links below 1 GHz, and Resolution **745 (WRC-03)** applies. (WRC-03)
- **5.340** All emissions are prohibited in the following bands:

```
1400-1427 MHz,
2690-2700 MHz,
                       except those provided for by No. 5.422,
10.68-10.7 GHz,
                       except those provided for by No. 5.483,
15.35-15.4 GHz,
                       except those provided for by No. 5.511,
23.6-24 GHz,
31.3-31.5 GHz,
31.5-31.8 GHz,
                       in Region 2,
48.94-49.04 GHz.
                       from airborne stations
50.2-50.4 \text{ GHz}^2,
52.6-54.25 GHz,
86-92 GHz,
100-102 GHz,
109.5-111.8 GHz,
114.25-116 GHz.
148.5-151.5 GHz,
164-167 GHz,
182-185 GHz,
190-191.8 GHz,
200-209 GHz,
226-231.5 GHz.
250-252 GHz. (WRC-03)
```

<sup>&</sup>lt;sup>2</sup> **5.340.1** The allocation to the Earth exploration-satellite service (passive) and the space research service (passive) in the band 50.2-50.4 GHz should not impose undue constraints on the use of the adjacent bands by the primary allocated services in those bands. (WRC-97)

- **5.341** In the bands 1 400-1 727 MHz, 101-120 GHz and 197-220 GHz, passive research is being conducted by some countries in a programme for the search for intentional emissions of extraterrestrial origin.
- **5.342** *Additional allocation:* in Armenia, Azerbaijan, Belarus, Bulgaria, the Russian Federation, Uzbekistan, Kyrgystan and Ukraine, the band 1 429-1 535 MHz is also allocated to the aeronautical mobile service on a primary basis exclusively for the purposes of aeronautical telemetry within the national territory. As of 1 April 2007, the use of the band 1 452-1 492 MHz is subject to agreement between the administrations concerned. (WRC-2000)
- **5.343** In Region 2, the use of the band 1 435-1 535 MHz by the aeronautical mobile service for telemetry has priority over other uses by the mobile service.
- **5.344** Alternative allocation: in the United States, the band 1452-1525 MHz is allocated to the fixed and mobile services on a primary basis (see also No. **5.343**).
- **5.345** Use of the band 1 452-1 492 MHz by the broadcasting-satellite service, and by the broadcasting service, is limited to digital audio broadcasting and is subject to the provisions of Resolution **528** (WARC-92)\*.
- **5.346** Not used.
- **5.347** *Different category of service:* in Bangladesh, Bosnia and Herzegovina, Botswana, Bulgaria, Burkina Faso, Cuba, Denmark, Egypt, Greece, Ireland, Italy, Mozambique, Portugal, Serbia and Montenegro, Sri Lanka, Swaziland, Yemen and Zimbabwe, the allocation of the band 1 452-1 492 MHz to the broadcasting-satellite service and the broadcasting service is on a secondary basis until 1 April 2007. (WRC-03)
- **5.347A** In the bands:

1 452-1 492 MHz, 1 525-1 559 MHz, 1 613,8-1 626,5 MHz, 2 655-2 670 MHz, 2 670-2 690 MHz, 21.4-22 GHz,

Resolution 739 (WRC-03) applies. (WRC-03)

- 5.348 The use of the band 1518-1525 MHz by the mobile-satellite service is subject to coordination under No. 9.11A. In the band 1518-1525 MHz stations in the mobile-satellite service shall not claim protection from the stations in the fixed service. No. 5.43A does not apply. (WRC-03)
- **5.348A** In the band 1 518-1 525 MHz, the coordination threshold in terms of the power flux-density levels at the surface of the Earth in application of No. **9.11A** for space stations in the mobile-satellite (space-to-Earth) service, with respect to the land mobile service use for specialized mobile radios or used in conjunction with public switched telecommunication networks (PSTN) operating within the territory of Japan, shall be  $-150 \, \text{dB}(\text{W/m}^2)$  in any 4 kHz band for all angles of arrival, instead of those given in Table 5-2 of Appendix **5**. In the band 1 518-1 525 MHz stations in the mobile-satellite service shall not claim protection from stations in the mobile service in the territory of Japan. No. **5.43A** does not apply. (WRC-03)
- **5.348B** In the band 1518-1525 MHz, stations in the mobile-satellite service shall not claim protection from aeronautical mobile telemetry stations in the mobile service in the territory of the United States (see Nos. **5.343** and **5.344**) and in the countries listed in No. **5.342**. No. **5.43A** does not apply. (WRC-03)
- **5.348C** For the use of the bands 1518-1525 MHz and 1668-1675 MHz by the mobile-satellite service, see Resolution **225 (Rev.WRC-03)**. (WRC-03)

<sup>\*</sup> Note by the Secretariat: This Resolution was revised by WRC-03.

### 1 525-1 610 MHz

Allocation to services			
Region 1	Region 2	Region 3	
1 525-1 530	1 525-1 530	1 525-1 530	
SPACE OPERATION (space-to-Earth)	SPACE OPERATION (space-to-Earth)	SPACE OPERATION (space-to-Earth)	
FIXED	MOBILE-SATELLITE	FIXED	
MOBILE-SATELLITE (space-to-Earth) 5.347A 5.351A	(space-to-Earth) 5.347A 5.351A Earth exploration-satellite	MOBILE-SATELLITE (space-to-Earth) 5.347A 5.351A	
Earth exploration-satellite	Fixed	Earth exploration-satellite	
Mobile except aeronautical mobile 5.349	Mobile 5.343	Mobile 5.349	
5.341 5.342 5.350 5.351 5.352A 5.354	5.341 5.351 5.354	5.341 5.351 5.352A 5.354	
1 530-1 535	1 530-1 535		
SPACE OPERATION (space-to-Earth)  MOBILE-SATELLITE (space-to-Earth) 5.347A 5.351A 5.353A	SPACE OPERATION (space-to-Earth)  MOBILE-SATELLITE (space-to-Earth) 5.347A 5.351A 5.353A  Earth exploration-satellite  Fixed		
Earth exploration-satellite	Mobile 5.343		
Fixed			
Mobile except aeronautical mobile			
5.341 5.342 5.351 5.354	5.341 5.351 5.354		
1 535-1 559	MOBILE-SATELLITE (space-to-Earth) 5.347A 5.351A		
	5.341 5.351 5.353A 5.354 5.355 5.356 5.357 5.357A 5.359 5.362A		
1 559-1 610	AERONAUTICAL RADIONAVIGATION		
	RADIONAVIGATION-SATELLITE (space-to-Earth) (space-to-space) 5.328B 5.329A		
	5.341 5.362B 5.362C 5.363		

- **5.349** *Different category of service:* in Saudi Arabia, Azerbaijan, Bahrain, Bosnia and Herzegovina, Cameroon, Egypt, France, Iran (Islamic Republic of), Iraq, Israel, Kazakhstan, Kuwait, The Former Yugoslav Republic of Macedonia, Lebanon, Morocco, Qatar, Syrian Arab Republic, Kyrgyzstan, Romania, Serbia and Montenegro, Turkmenistan and Yemen, the allocation of the band 1 525-1 530 MHz to the mobile, except aeronautical mobile, service is on a primary basis (see No. **5.33**). (WRC-2000)
- **5.350** Additional allocation: in Azerbaijan, Kyrgyzstan and Turkmenistan, the band 1525-1530 MHz is also allocated to the aeronautical mobile service on a primary basis. (WRC-2000)
- **5.351** The bands 1 525-1 544 MHz, 1 545-1 559 MHz, 1 626.5-1 645.5 MHz and 1 646.5-1 660.5 MHz shall not be used for feeder links of any service. In exceptional circumstances, however, an earth station at a specified fixed point in any of the mobile-satellite services may be authorized by an administration to communicate via space stations using these bands.
- **5.351A** For the use of the bands 1525-1544 MHz, 1545-1559 MHz, 1610-1626.5 MHz, 1626.5-1645.5 MHz, 1646.5-1660.5 MHz, 1980-2010 MHz, 2170-2200 MHz, 2483.5-2500 MHz, 2500-2520 MHz and 2670-2690 MHz by the mobile-satellite service, see Resolutions **212** (**Rev.WRC-97**) and **225** (**WRC-2000**)\*. (WRC-2000)

<sup>\*</sup> Note by the Secretariat: This Resolution was revised by WRC-03.

- **5.352** (SUP WRC-97)
- **5.352A** In the band 1 525-1 530 MHz, stations in the mobile-satellite service, except stations in the maritime mobile-satellite service, shall not cause harmful interference to, or claim protection from, stations of the fixed service in France and French overseas territories in Region 3, Algeria, Saudi Arabia, Egypt, Guinea, India, Israel, Italy, Jordan, Kuwait, Mali, Malta, Morocco, Mauritania, Nigeria, Oman, Pakistan, the Philippines, Qatar, Syrian Arab Republic, Tanzania, Viet Nam and Yemen notified prior to 1 April 1998. (WRC-97)
- **5.353** (SUP WRC-97)
- **5.353A** In applying the procedures of Section II of Article **9** to the mobile-satellite service in the bands 1 530-1 544 MHz and 1 626.5-1 645.5 MHz, priority shall be given to accommodating the spectrum requirements for distress, urgency and safety communications of the Global Maritime Distress and Safety System (GMDSS). Maritime mobile-satellite distress, urgency and safety communications shall have priority access and immediate availability over all other mobile satellite communications operating within a network. Mobile-satellite systems shall not cause unacceptable interference to, or claim protection from, distress, urgency and safety communications of the GMDSS. Account shall be taken of the priority of safety-related communications in the other mobile-satellite services. (The provisions of Resolution **222 (WRC-2000)** shall apply.) (WRC-2000)
- 5.354 The use of the bands 1 525-1 559 MHz and 1 626.5-1 660.5 MHz by the mobile-satellite services is subject to coordination under No. 9.11A.
- 5.355 Additional allocation: in Bahrain, Bangladesh, Congo (Rep. of the), Egypt, Eritrea, Iraq, Israel, Kuwait, Lebanon, Malta, Qatar, Syrian Arab Republic, Somalia, Sudan, Chad, Togo and Yemen, the bands 1540-1559 MHz, 1610-1645.5 MHz and 1646.5-1660 MHz are also allocated to the fixed service on a secondary basis. (WRC-03)
- **5.356** The use of the band 1 544-1 545 MHz by the mobile-satellite service (space-to-Earth) is limited to distress and safety communications (see Article 31).
- **5.357** Transmissions in the band 1 545-1 555 MHz from terrestrial aeronautical stations directly to aircraft stations, or between aircraft stations, in the aeronautical mobile (R) service are also authorized when such transmissions are used to extend or supplement the satellite-to-aircraft links.
- 5.357A In applying the procedures of Section II of Article 9 to the mobile-satellite service in the bands 1 545-1 555 MHz and 1 646.5-1 656.5 MHz, priority shall be given to accommodating the spectrum requirements of the aeronautical mobile-satellite (R) service providing transmission of messages with priority 1 to 6 in Article 44. Aeronautical mobile-satellite (R) service communications with priority 1 to 6 in Article 44 shall have priority access and immediate availability, by pre-emption if necessary, over all other mobile-satellite communications operating within a network. Mobile-satellite systems shall not cause unacceptable interference to, or claim protection from, aeronautical mobile-satellite (R) service communications with priority 1 to 6 in Article 44. Account shall be taken of the priority of safety-related communications in the other mobile-satellite services. (The provisions of Resolution 222 (WRC-2000) shall apply.) (WRC-2000)
- **5.358** (SUP WRC-97)
- **5.359** Additional allocation: in Germany, Saudi Arabia, Armenia, Austria, Azerbaijan, Belarus, Benin, Bosnia and Herzegovina, Bulgaria, Cameroon, Spain, the Russian Federation, France, Gabon, Georgia, Greece, Guinea, Guinea-Bissau, Hungary, the Libyan Arab Jamahiriya, Jordan, Kazakhstan, Kuwait, Lebanon, Lithuania, Mauritania, Moldova, Mongolia, Uganda, Uzbekistan, Pakistan, Poland, the Syrian Arab Republic, Kyrgyzstan, the Dem. People's Rep. of Korea, Romania, Swaziland, Tajikistan, Tanzania, Tunisia, Turkmenistan and Ukraine, the bands 1550-1559 MHz, 1610-1645.5 MHz and 1646.5-1660 MHz are also allocated to the fixed service on a primary basis. Administrations are urged to make all practicable efforts to avoid the implementation of new fixed-service stations in these bands. (WRC-03)

**5.360** to **5.362** (SUP - WRC-97)

- **5.362A** In the United States, in the bands 1 555-1 559 MHz and 1 656.5-1 660.5 MHz, the aeronautical mobile-satellite (R) service shall have priority access and immediate availability, by pre-emption if necessary, over all other mobile-satellite communications operating within a network. Mobile-satellite systems shall not cause unacceptable interference to, or claim protection from, aeronautical mobile-satellite (R) service communications with priority 1 to 6 in Article **44**. Account shall be taken of the priority of safety-related communications in the other mobile-satellite services. (WRC-97)
- **5.362B**Additional allocation: The band 1 559-1 610 MHz is also allocated to the fixed service on a primary basis until 1 January 2005 in Germany, Armenia, Azerbaijan, Belarus, Benin, Bosnia and Herzegovina, Bulgaria, Spain, the Russian Federation, France, Gabon, Georgia, Greece, Guinea, Guinea-Bissau, Hungary, Kazakhstan, Lithuania, Moldova, Mongolia, Nigeria, Uganda, Uzbekistan, Pakistan, Poland, Kyrgyzstan, the Dem. People's Rep. of Korea, Romania, Senegal, Swaziland, Tajikistan, Tanzania, Turkmenistan and Ukraine, and until 1 January 2010 in Saudi Arabia, Cameroon, the Libyan Arab Jamahiriya, Jordan, Kuwait, Lebanon, Mali, Mauritania, the Syrian Arab Republic and Tunisia. After these dates, the fixed service may continue to operate on a secondary basis until 1 January 2015, at which time this allocation shall no longer be valid. Administrations are urged to take all practicable steps to protect the radionavigation-satellite service and the aeronautical radionavigation service and not authorize new frequency assignments to fixed-service systems in this band. (WRC-03)
- **5.362C** *Additional allocation:* in Bahrain, Bangladesh, Congo (Rep. of the), Egypt, Eritrea, Iraq, Israel, Jordan, Kuwait, Lebanon, Malta, Morocco, Qatar, the Syrian Arab Republic, Somalia, Sudan, Chad, Togo and Yemen, the band 1559-1610 MHz is also allocated to the fixed service on a secondary basis until 1 January 2015, at which time this allocation shall no longer be valid. Administrations are urged to take all practicable steps to protect the radionavigation-satellite service and not authorize new frequency assignments to fixed-service systems in this band. (WRC-2000)
- **5.363** Alternative allocation: in Sweden, the band 1590-1626.5 MHz is allocated to the aeronautical radionavigation service on a primary basis.

## 1 610-1 660 MHz

Allocation to services			
Region 1	Region 2	Region 3	
1 610-1 610.6	1 610-1 610.6	1 610-1 610.6	
MOBILE-SATELLITE (Earth-to-space) 5.351A	MOBILE-SATELLITE (Earth-to-space) 5.351A	MOBILE-SATELLITE (Earth-to-space) 5.351A	
AERONAUTICAL RADIONAVIGATION	AERONAUTICAL RADIONAVIGATION	AERONAUTICAL RADIONAVIGATION	
	RADIODETERMINATION- SATELLITE (Earth-to-space)	Radiodetermination-satellite (Earth-to-space)	
5.341 5.355 5.359 5.363 5.364			
5.366 5.367 5.368 5.369 5.371 5.372	5.341 5.364 5.366 5.367 5.368 5.370 5.372	5.341 5.355 5.359 5.364 5.366 5.367 5.368 5.369 5.372	
1 610.6-1 613.8	1 610.6-1 613.8	1 610.6-1 613.8	
MOBILE-SATELLITE (Earth-to-space) 5.351A	MOBILE-SATELLITE (Earth-to-space) 5.351A	MOBILE-SATELLITE (Earth-to-space) 5.351A	
RADIO ASTRONOMY	RADIO ASTRONOMY	RADIO ASTRONOMY	
AERONAUTICAL RADIONAVIGATION	AERONAUTICAL RADIONAVIGATION	AERONAUTICAL RADIONAVIGATION	
	RADIODETERMINATION- SATELLITE (Earth-to-space)	Radiodetermination-satellite (Earth-to-space)	
5.149 5.341 5.355 5.359 5.363 5.364 5.366 5.367 5.368 5.369 5.371 5.372	5.149 5.341 5.364 5.366 5.367 5.368 5.370 5.372	5.149 5.341 5.355 5.359 5.364 5.366 5.367 5.368 5.369 5.372	
1 613.8-1 626.5	1 613.8-1 626.5	1 613.8-1 626.5	
MOBILE-SATELLITE (Earth-to-space) 5.351A	MOBILE-SATELLITE (Earth-to-space) 5.351A	MOBILE-SATELLITE (Earth-to-space) 5.351A	
AERONAUTICAL RADIONAVIGATION	AERONAUTICAL RADIONAVIGATION	AERONAUTICAL RADIONAVIGATION	
Mobile-satellite (space-to-Earth) 5.347A	RADIODETERMINATION- SATELLITE	Mobile-satellite (space-to-Earth) 5.347A	
	(Earth-to-space)  Mobile-satellite (space-to-Earth) 5.347A	Radiodetermination-satellite (Earth-to-space)	
5.341 5.355 5.359 5.363 5.364 5.365 5.366 5.367 5.368 5.369 5.371 5.372	5.341 5.364 5.365 5.366 5.367 5.368 5.370 5.372	5.341 5.355 5.359 5.364 5.365 5.366 5.367 5.368 5.369 5.372	
1 626.5-1 660	MOBILE-SATELLITE (Earth-to-space	e) 5.351A	
	5.341 5.351 5.353A 5.354 5.355 5.357A 5.359 5.362A 5.374 5.375 5.376		

- 5.364 The use of the band 1610-1626.5 MHz by the mobile-satellite service (Earth-to-space) and by the radiodetermination-satellite service (Earth-to-space) is subject to coordination under No. 9.11A. A mobile earth station operating in either of the services in this band shall not produce a peak e.i.r.p. density in excess of -15 dB(W/4 kHz)in the part of the band used by systems operating in accordance with the provisions of No. 5.366 (to which No. 4.10 applies), unless otherwise agreed by the affected administrations. In the part of the band where such systems are not operating, the mean e.i.r.p. density of a mobile earth station shall not exceed -3 dB(W/4 kHz). Stations of the mobile-satellite service shall not claim protection from stations in the aeronautical radionavigation service, stations operating in accordance with the provisions of No. 5.366 and stations in the fixed service operating in accordance with the provisions of No. 5.359. Administrations responsible for the coordination of mobile-satellite networks shall make all practicable efforts to ensure protection of stations operating in accordance with the provisions of No. 5.366.
- **5.365** The use of the band 1 613.8-1 626.5 MHz by the mobile-satellite service (space-to-Earth) is subject to coordination under No. **9.11A**.
- **5.366** The band 1610-1626.5 MHz is reserved on a worldwide basis for the use and development of airborne electronic aids to air navigation and any directly associated ground-based or satellite-borne facilities. Such satellite use is subject to agreement obtained under No. **9.21**.
- **5.367** Additional allocation: The bands 1610-1626.5 MHz and 5 000-5150 MHz are also allocated to the aeronautical mobile-satellite (R) service on a primary basis, subject to agreement obtained under No. **9.21**.
- **5.368** With respect to the radiodetermination-satellite and mobile-satellite services the provisions of No. **4.10** do not apply in the band 1610-1626.5 MHz, with the exception of the aeronautical radionavigation-satellite service.
- **5.369** *Different category of service:* in Angola, Australia, Burundi, China, Eritrea, Ethiopia, India, Iran (Islamic Republic of), Israel, the Libyan Arab Jamahiriya, Lebanon, Liberia, Madagascar, Mali, Pakistan, Papua New Guinea, Syrian Arab Republic, the Dem. Rep. of the Congo, Sudan, Swaziland, Togo and Zambia, the allocation of the band 1 610-1 626.5 MHz to the radiodetermination-satellite service (Earth-to-space) is on a primary basis (see No. **5.33**), subject to agreement obtained under No. **9.21** from countries not listed in this provision. (WRC-03)
- **5.370** *Different category of service:* in Venezuela, the allocation to the radiodetermination-satellite service in the band 1 610-1 626.5 MHz (Earth-to-space) is on a secondary basis.
- **5.371** *Additional allocation:* in Region 1, the bands 1610-1626.5 MHz (Earth-to-space) and 2483.5-2500 MHz (space-to-Earth) are also allocated to the radiodetermination-satellite service on a secondary basis, subject to agreement obtained under No. **9.21**.
- **5.372** Harmful interference shall not be caused to stations of the radio astronomy service using the band 1610.6-1613.8 MHz by stations of the radiodetermination-satellite and mobile-satellite services (No. **29.13** applies).
- **5.373** Not used.
- **5.373A** (SUP WRC-97)
- **5.374** Mobile earth stations in the mobile-satellite service operating in the bands 1631.5-1634.5 MHz and 1656.5-1660 MHz shall not cause harmful interference to stations in the fixed service operating in the countries listed in No. **5.359**. (WRC-97)
- **5.375** The use of the band 1 645.5-1 646.5 MHz by the mobile-satellite service (Earth-to-space) and for inter-satellite links is limited to distress and safety communications (see Article 31).
- **5.376** Transmissions in the band 1646.5-1656.5 MHz from aircraft stations in the aeronautical mobile (R) service directly to terrestrial aeronautical stations, or between aircraft stations, are also authorized when such transmissions are used to extend or supplement the aircraft-to-satellite links.

## 1 660-1 710 MHz

Allocation to services			
Region 1	Region 2	Region 3	
1 660-1 660.5	MOBILE-SATELLITE (Earth-to-space) 5.351A		
	RADIO ASTRONOMY		
	5.149 5.341 5.351 5.354 5.362A 5.376A		
1 660.5-1 668	RADIO ASTRONOMY SPACE RESEARCH (passive)		
	Fixed		
	Mobile except aeronautical mobile		
	5.149 5.341 5.379 5.379A		
1 668-1 668.4	MOBILE-SATELLITE (Earth-to-space	e) 5.348C 5.379B 5.379C	
	RADIO ASTRONOMY		
	SPACE RESEARCH (passive)		
	Fixed		
	Mobile except aeronautical mobile		
	5.149 5.341 5.379 5.379A 5.379D		
1 668.4-1 670	METEOROLOGICAL AIDS		
	FIXED		
	MOBILE except aeronautical mobile  MOBILE-SATELLITE (Earth-to-space) 5.348C 5.379B 5.379C  RADIO ASTRONOMY		
	5.149 5.341 5.379D 5.379E		
1 670-1 675	METEOROLOGICAL AIDS FIXED  METEOROLOGICAL-SATELLITE (space-to-Earth)  MOBILE 5.380  MOBILE-SATELLITE (Earth-to-space) 5.348C 5.379B		
	5.341 5.379D 5.379E 5.380A		
1 675-1 690	METEOROLOGICAL AIDS		
	FIXED		
	METEOROLOGICAL-SATELLITE (	space-to-Earth)	
	MOBILE except aeronautical mobile		
	5.341		
1 690-1 700	1 690-1 700		
METEOROLOGICAL AIDS	METEOROLOGICAL AIDS		
METEOROLOGICAL- SATELLITE (space-to-Earth)	METEOROLOGICAL-SATE	ELLITE (space-to-Earth)	
Fixed			
Mobile except aeronautical mobile			
5.289 5.341 5.382	5.289 5.341 5.381		
1700-1710		1 700-1 710	
FIXED		FIXED	
METEOROLOGICAL-SAT	, <del>-</del>	METEOROLOGICAL-	
MOBILE except aeronautica	n moone	SATELLITE (space-to-Earth) MOBILE except aeronautical	
		mobile except aeronautical	
		5.289 5.341 5.384	

- **5.376A** Mobile earth stations operating in the band 1 660-1 660.5 MHz shall not cause harmful interference to stations in the radio astronomy service. (WRC-97)
- **5.377** (SUP WRC-03)
- **5.378** Not used.
- **5.379** *Additional allocation:* in Bangladesh, India, Indonesia, Nigeria and Pakistan, the band 1 660.5-1 668.4 MHz is also allocated to the meteorological aids service on a secondary basis.
- **5.379A** Administrations are urged to give all practicable protection in the band 1 660.5-1 668.4 MHz for future research in radio astronomy, particularly by eliminating air-to-ground transmissions in the meteorological aids service in the band 1 664.4-1 668.4 MHz as soon as practicable.
- **5.379B** The use of the band 1 668-1 675 MHz by the mobile-satellite service is subject to coordination under No. **9.11A**. (WRC-03)
- **5.379C** In order to protect the radio astronomy service in the band  $1\,668\text{-}1\,670\,\text{MHz}$ , the aggregate power flux-density values produced by mobile earth stations in a network of the mobile-satellite service operating in this band shall not exceed  $-181\,\text{dB}(\text{W/m}^2)$  in  $10\,\text{MHz}$  and  $-194\,\text{dB}(\text{W/m}^2)$  in any  $20\,\text{kHz}$  at any radio astronomy station recorded in the Master International Frequency Register, for more than 2% of integration periods of  $2\,000\,\text{s}$ . (WRC-03)
- **5.379D** For sharing of the band 1 668-1 675 MHz between the mobile-satellite service and the fixed, mobile and space research (passive) services, Resolution **744 (WRC-03)** shall apply. (WRC-03)
- **5.379E** In the band 1668.4-1675 MHz, stations in the mobile-satellite service shall not cause harmful interference to stations in the meteorological aids service in China, Iran (Islamic Republic of), Japan and Uzbekistan. In the band 1668.4-1675 MHz, administrations are urged not to implement new systems in the meteorological aids service and are encouraged to migrate existing meteorological aids service operations to other bands as soon as practicable. (WRC-03)
- **5.380** The bands 1 670-1 675 MHz and 1 800-1 805 MHz are intended for use, on a worldwide basis, by administrations wishing to implement aeronautical public correspondence. The use of the band 1 670-1 675 MHz by stations in the systems for public correspondence with aircraft is limited to transmissions from aeronautical stations and the use of the band 1 800-1 805 MHz is limited to transmissions from aircraft stations.
- **5.380A** In the band 1 670-1 675 MHz, stations in the mobile-satellite service shall not cause harmful interference to, nor constrain the development of, existing earth stations in the meteorological-satellite service notified in accordance with Resolution **670 (WRC-03)**. (WRC-03)
- **5.381** Additional allocation: in Afghanistan, Costa Rica, Cuba, India, Iran (Islamic Republic of) and Pakistan, the band 1 690-1 700 MHz is also allocated to the fixed and mobile, except aeronautical mobile, services on a primary basis. (WRC-03)
- **5.382** *Different category of service:* in Saudi Arabia, Armenia, Azerbaijan, Bahrain, Belarus, Bosnia and Herzegovina, Bulgaria, Congo (Rep. of the), Egypt, the United Arab Emirates, Eritrea, Ethiopia, the Russian Federation, Guinea, Hungary, Iraq, Israel, Jordan, Kazakhstan, Kuwait, the Former Yugoslav Republic of Macedonia, Lebanon, Mauritania, Moldova, Mongolia, Oman, Uzbekistan, Poland, Qatar, the Syrian Arab Republic, Kyrgyzstan, Romania, Serbia and Montenegro, Somalia, Tajikistan, Tanzania, Turkmenistan, Ukraine and Yemen, the allocation of the band 1 690-1 700 MHz to the fixed and mobile, except aeronautical mobile, services is on a primary basis (see No. **5.33**), and in the Dem. People's Rep. of Korea, the allocation of the band 1 690-1 700 MHz to the fixed service is on a primary basis (see No. **5.33**) and to the mobile, except aeronautical mobile, service on a secondary basis. (WRC-03)
- **5.383** Not used.
- **5.384** *Additional allocation:* in India, Indonesia and Japan, the band 1700-1710 MHz is also allocated to the space research service (space-to-Earth) on a primary basis. (WRC-97)

## 1 710-2 170 MHz

Allocation to services			
Region 1	Region 2	Region 3	
1 710-1 930	FIXED	•	
	MOBILE 5.380 5.384A 5.388A 5.388B		
	5.149 5.341 5.385 5.386 5.387 5.38	88	
1 930-1 970	1 930-1 970	1 930-1 970	
FIXED	FIXED	FIXED	
MOBILE 5.388A 5.388B	MOBILE 5.388A 5.388B	MOBILE 5.388A 5.388B	
	Mobile-satellite (Earth-to-space)		
5.388	5.388	5.388	
1 970-1 980	FIXED		
	MOBILE 5.388A 5.388B		
	5.388		
1 980-2 010	FIXED		
	MOBILE	> 5 251 A	
	MOBILE-SATELLITE (Earth-to-space	ce) 5.351A	
2.010.2.025	5.388 5.389A 5.389B 5.389F	2.010.2.025	
2 010-2 025	2 010-2 025	2 010-2 025	
FIXED MOBILE 5.388A 5.388B	FIXED MOBILE	FIXED MOBILE 5.388A 5.388B	
MOBILE 3.388A 3.388B	MOBILE-SATELLITE	MOBILE 3.388A 3.388B	
	(Earth-to-space)		
5.388	5.388 5.389C 5.389E 5.390	5.388	
2 025-2 110	SPACE OPERATION (Earth-to-space		
	EARTH EXPLORATION-SATELLI'	ΓΕ (Earth-to-space) (space-to-space)	
	FIXED		
	MOBILE 5.391		
	SPACE RESEARCH (Earth-to-space)	(space-to-space)	
2.110.2.120	5.392		
2 110-2 120	FIXED		
	MOBILE 5.388A 5.388B	outh to among)	
	SPACE RESEARCH (deep space) (Ea	arui-io-space)	
2 120-2 160	2 120-2 160	2 120-2 160	
FIXED	FIXED	FIXED	
MOBILE 5.388A 5.388B	MOBILE 5.388A 5.388B	MOBILE 5.388A 5.388B	
	Mobile-satellite (space-to-Earth)		
5.388	5.388	5.388	
2 160-2 170	2 160-2 170	2 160-2 170	
FIXED	FIXED	FIXED	
MOBILE 5.388A 5.388B	MOBILE	MOBILE 5.388A 5.388B	
	MOBILE-SATELLITE		
	(space-to-Earth)		
5.388 5.392A	5.388 5.389C 5.389E 5.390	5.388	
0.000 0.07211	0.500 0.507C 5.507E 5.570	3.500	

- **5.384A** The bands, or portions of the bands, 1710-1885 MHz and 2500-2690 MHz, are identified for use by administrations wishing to implement International Mobile Telecommunications-2000 (IMT-2000) in accordance with Resolution **223** (WRC-2000). This identification does not preclude the use of these bands by any application of the services to which they are allocated and does not establish priority in the Radio Regulations (WRC-2000).
- **5.385** *Additional allocation:* the band 1718.8-1722.2 MHz is also allocated to the radio astronomy service on a secondary basis for spectral line observations. (WRC-2000)
- **5.386** Additional allocation: the band 1750-1850 MHz is also allocated to the space operation (Earth-to-space) and space research (Earth-to-space) services in Region 2, in Australia, Guam, India, Indonesia and Japan on a primary basis, subject to agreement obtained under No. **9.21**, having particular regard to troposcatter systems. (WRC-03)
- **5.387** *Additional allocation:* in Azerbaijan, Belarus, Georgia, Kazakhstan, Mongolia, Kyrgyzstan, Slovakia, Romania, Tajikistan and Turkmenistan, the band 1770-1790 MHz is also allocated to the meteorological-satellite service on a primary basis, subject to agreement obtained under No. **9.21**. (WRC-03)
- **5.388** The bands 1885-2025 MHz and 2110-2200 MHz are intended for use, on a worldwide basis, by administrations wishing to implement International Mobile Telecommunications-2000 (IMT-2000). Such use does not preclude the use of these bands by other services to which they are allocated. The bands should be made available for IMT-2000 in accordance with Resolution **212** (**Rev.WRC-97**). (See also Resolution **223** (**WRC-2000**).) (WRC-2000)
- **5.388A** In Regions 1 and 3, the bands 1885-1980 MHz, 2010-2025 MHz and 2110-2170 MHz and, in Region 2, the bands 1885-1980 MHz and 2110-2160 MHz may be used by high altitude platform stations as base stations to provide International Mobile Telecommunications-2000 (IMT-2000), in accordance with Resolution **221** (**Rev.WRC-03**). Their use by IMT-2000 applications using high altitude platform stations as base stations does not preclude the use of these bands by any station in the services to which they are allocated and does not establish priority in the Radio Regulations. (WRC-03)
- **5.388B** In Algeria, Saudi Arabia, Bahrain, Benin, Burkina Faso, Cameroon, Comoros, Côte d'Ivoire, China, Cuba, Djibouti, Egypt, United Arab Emirates, Eritrea, Ethiopia, Gabon, Ghana, India, Iran (Islamic Republic of), Israel, the Libyan Arab Jamahiriya, Jordan, Kenya, Kuwait, Mali, Morocco, Mauritania, Nigeria, Oman, Uganda, Qatar, the Syrian Arab Republic, Senegal, Singapore, Sudan, Tanzania, Chad, Togo, Tunisia, Yemen, Zambia and Zimbabwe, for the purpose of protecting fixed and mobile services, including IMT-2000 mobile stations, in their territories from co-channel interference, a high altitude platform station (HAPS) operating as an IMT-2000 base station in neighbouring countries, in the bands referred to in No. **5.388A**, shall not exceed a co-channel power flux-density of  $-127 \text{ dB}(\text{W}/(\text{m}^2 \cdot \text{MHz}))$  at the Earth's surface outside a country's borders unless explicit agreement of the affected administration is provided at the time of the notification of HAPS. (WRC-03)
- **5.389** Not used.
- **5.389A** The use of the bands 1 980-2 010 MHz and 2 170-2 200 MHz by the mobile-satellite service is subject to coordination under No. **9.11A** and to the provisions of Resolution **716 (WRC-95)**\*. The use of these bands shall not commence before 1 January 2000; however the use of the band 1 980-1 990 MHz in Region 2 shall not commence before 1 January 2005.
- **5.389B** The use of the band 1980-1990 MHz by the mobile-satellite service shall not cause harmful interference to or constrain the development of the fixed and mobile services in Argentina, Brazil, Canada, Chile, Ecuador, the United States, Honduras, Jamaica, Mexico, Peru, Suriname, Trinidad and Tobago, Uruguay and Venezuela.
- **5.389C** The use of the bands 2010-2025 MHz and 2160-2170 MHz in Region 2 by the mobile-satellite service shall not commence before 1 January 2002 and is subject to coordination under No. **9.11A** and to the provisions of Resolution **716** (WRC-95)\*. (WRC-97)
- **5.389D** (SUP WRC-03)

<sup>\*</sup> Note by the Secretariat: This Resolution was revised by WRC-2000.

- **5.389E** The use of the bands 2010-2025 MHz and 2160-2170 MHz by the mobile-satellite service in Region 2 shall not cause harmful interference to or constrain the development of the fixed and mobile services in Regions 1 and 3.
- **5.389F** In Algeria, Benin, Cape Verde, Egypt, Iran (Islamic Republic of), Mali, Syrian Arab Republic and Tunisia, the use of the bands 1 980-2 010 MHz and 2 170-2 200 MHz by the mobile-satellite service shall neither cause harmful interference to the fixed and mobile services, nor hamper the development of those services prior to 1 January 2005, nor shall the former service request protection from the latter services. (WRC-2000)
- 5.390 In Argentina, Brazil, Chile, Colombia, Cuba, Ecuador, Suriname and Uruguay, the use of the bands 2 010-2 025 MHz and 2 160-2 170 MHz by the mobile-satellite services shall not cause harmful interference to stations in the fixed and mobile services before 1 January 2005. After this date, the use of these bands is subject to coordination under No. 9.11A and to the provisions of Resolution 716 (WRC-95)\*. (WRC-2000)
- **5.391** In making assignments to the mobile service in the bands 2 025-2 110 MHz and 2 200-2 290 MHz, administrations shall not introduce high-density mobile systems, as described in Recommendation ITU-R SA.1154, and shall take that Recommendation into account for the introduction of any other type of mobile system. (WRC-97)
- **5.392** Administrations are urged to take all practicable measures to ensure that space-to-space transmissions between two or more non-geostationary satellites, in the space research, space operations and Earth exploration-satellite services in the bands 2 025-2 110 MHz and 2 200-2 290 MHz, shall not impose any constraints on Earth-to-space, space-to-Earth and other space-to-space transmissions of those services and in those bands between geostationary and non-geostationary satellites.
- **5.392A** Additional allocation: in the Russian Federation, the band 2 160-2 200 MHz is also allocated to the space research service (space-to-Earth) on a primary basis until 1 January 2005. Stations in the space research service shall not cause harmful interference to, or claim protection from, stations in the fixed and mobile services operating in this frequency band.

<sup>\*</sup> Note by the Secretariat: This Resolution was revised by WRC-2000.

## 2 170-2 520 MHz

Allocation to services				
Region 1	Region 2 Region 3			
2 170-2 200	FIXED MOBILE			
	MOBILE-SATELLITE (space-to-Earth) 5.351A			
	5.388 5.389A 5.389F 5.392A			
2 200-2 290	SPACE OPERATION (space-to-Ear	th) (space-to-space)		
	EARTH EXPLORATION-SATELL	ITE (space-to-Earth) (space-to-space)		
	FIXED			
	MOBILE 5.391			
	SPACE RESEARCH (space-to-Earth	n) (space-to-space)		
	5.392			
2 290-2 300	FIXED			
	MOBILE except aeronautical mobile			
	SPACE RESEARCH (deep space) (s	space-to-Earth)		
2 300-2 450	2 300-2 450			
FIXED	FIXED			
MOBILE	MOBILE			
Amateur	RADIOLOCATION			
Radiolocation	Amateur			
5.150 5.282 5.395	5.150 5.282 5.393 5.394 5	5.150 5.282 5.393 5.394 5.396		
2 450-2 483.5	2 450-2 483.5			
FIXED	FIXED	FIXED		
MOBILE	MOBILE			
Radiolocation	RADIOLOCATION			
5.150 5.397	5.150 5.394			
2 483.5-2 500	2 483.5-2 500	2 483.5-2 500		
FIXED	FIXED	FIXED		
MOBILE	MOBILE	MOBILE		
MOBILE-SATELLITE	MOBILE-SATELLITE	MOBILE-SATELLITE		
(space-to-Earth) 5.351A	(space-to-Earth) 5.351A	(space-to-Earth) 5.351A		
Radiolocation	RADIOLOCATION	RADIOLOCATION		
	RADIODETERMINATION- SATELLITE	Radiodetermination-satellite (space-to-Earth) 5.398		
	(space-to-Earth) 5.398	(space-to-Larur) 5.576		
5.150 5.371 5.397 5.398 5.399	,			
5.400 5.402	5.150 5.402 5.150 5.400 5.402			
2 500-2 520	2 500-2 520			
FIXED 5.409 5.410 5.411	FIXED 5.409 5.411			
MOBILE except aeronautical	FIXED-SATELLITE (space	· · · · · · · · · · · · · · · · · · ·		
mobile 5.384A	MOBILE except aeronautic	al mobile 5.384A		
MOBILE-SATELLITE (space-to-Earth) 5.351A 5.403	MOBILE-SATELLITE (space-to-Earth) 5.351A 5.403			
5.405 5.407 5.412 5.414	5.404 5.407 5.414 5.415A			

- **5.393** Additional allocation: in the United States, India and Mexico, the band 2310-2360 MHz is also allocated to the broadcasting-satellite service (sound) and complementary terrestrial sound broadcasting service on a primary basis. Such use is limited to digital audio broadcasting and is subject to the provisions of Resolution **528 (WARC-92)**\*, with the exception of *resolves* 3 in regard to the limitation on broadcasting-satellite systems in the upper 25 MHz. (WRC-2000)
- **5.394** In the United States, the use of the band 2 300-2 390 MHz by the aeronautical mobile service for telemetry has priority over other uses by the mobile services. In Canada, the use of the band 2 300-2 483.5 MHz by the aeronautical mobile service for telemetry has priority over other uses by the mobile services.
- **5.395** In France and Turkey, the use of the band 2 310-2 360 MHz by the aeronautical mobile service for telemetry has priority over other uses by the mobile service. (WRC-03)
- **5.396** Space stations of the broadcasting-satellite service in the band 2310-2360 MHz operating in accordance with No. **5.393** that may affect the services to which this band is allocated in other countries shall be coordinated and notified in accordance with Resolution **33** (**Rev.WRC-97**)\*. Complementary terrestrial broadcasting stations shall be subject to bilateral coordination with neighbouring countries prior to their bringing into use.
- **5.397** *Different category of service:* in France, the band 2 450-2 500 MHz is allocated on a primary basis to the radiolocation service (see No. **5.33**). Such use is subject to agreement with administrations having services operating or planned to operate in accordance with the Table of Frequency Allocations which may be affected.
- **5.398** In respect of the radiodetermination-satellite service in the band 2 483.5-2 500 MHz, the provisions of No. **4.10** do not apply.
- **5.399** In Region 1, in countries other than those listed in No. **5.400**, harmful interference shall not be caused to, or protection shall not be claimed from, stations of the radiolocation service by stations of the radiodetermination satellite service.
- 5.400 Different category of service: in Angola, Australia, Bangladesh, Burundi, China, Eritrea, Ethiopia, India, Iran (Islamic Republic of), the Libyan Arab Jamahiriya, Lebanon, Liberia, Madagascar, Mali, Pakistan, Papua New Guinea, the Dem. Rep. of the Congo, the Syrian Arab Republic, Sudan, Swaziland, Togo and Zambia, the allocation of the band 2 483.5-2 500 MHz to the radiodetermination-satellite service (space-to-Earth) is on a primary basis (see No. 5.33), subject to agreement obtained under No. 9.21 from countries not listed in this provision. (WRC-03)
- **5.401** Not used.
- 5.402 The use of the band 2483.5-2500 MHz by the mobile-satellite and the radiodetermination-satellite services is subject to the coordination under No. 9.11A. Administrations are urged to take all practicable steps to prevent harmful interference to the radio astronomy service from emissions in the 2483.5-2500 MHz band, especially those caused by second-harmonic radiation that would fall into the 4990-5000 MHz band allocated to the radio astronomy service worldwide.
- 5.403 Subject to agreement obtained under No. 9.21, the band 2 520-2 535 MHz (until 1 January 2005 the band 2 500-2 535 MHz) may also be used for the mobile-satellite (space-to-Earth), except aeronautical mobile-satellite, service for operation limited to within national boundaries. The provisions of No. 9.11A apply.
- **5.404** Additional allocation: in India and Iran (Islamic Republic of), the band 2 500-2 516.5 MHz may also be used for the radiodetermination-satellite service (space-to-Earth) for operation limited to within national boundaries, subject to agreement obtained under No. **9.21**.
- **5.405** *Additional allocation:* in France, the band 2500-2550 MHz is also allocated to the radiolocation service on a primary basis. Such use is subject to agreement with the administrations having services operating or planned to operate in accordance with the Table which may be affected.

<sup>\*</sup> Note by the Secretariat: This Resolution was revised by WRC-03.

- **5.406** Not used.
- 5.407 In the band 2500-2520 MHz, the power flux-density at the surface of the Earth from space stations operating in the mobile-satellite (space-to-Earth) service shall not exceed  $-152~\mathrm{dB}(\mathrm{W/(m^2\cdot 4\;kHz)})$  in Argentina, unless otherwise agreed by the administrations concerned.
- **5.408** (SUP WRC-2000)
- **5.409** Administrations shall make all practicable efforts to avoid developing new tropospheric scatter systems in the band 2 500-2 690 MHz.
- **5.410** The band 2 500-2 690 MHz may be used for tropospheric scatter systems in Region 1, subject to agreement obtained under No. **9.21**.
- **5.411** When planning new tropospheric scatter radio-relay links in the band 2 500-2 690 MHz, all possible measures shall be taken to avoid directing the antennae of these links towards the geostationary-satellite orbit.
- **5.412** Alternative allocation: in Azerbaijan, Bulgaria, Kyrgyzstan and Turkmenistan, the band 2 500-2 690 MHz is allocated to the fixed and mobile, except aeronautical mobile, services on a primary basis. (WRC-2000)
- **5.413** In the design of systems in the broadcasting-satellite service in the bands between 2 500 MHz and 2 690 MHz, administrations are urged to take all necessary steps to protect the radio astronomy service in the band 2 690-2 700 MHz.
- 5.414 The allocation of the frequency band 2 500-2 520 MHz to the mobile-satellite service (space-to-Earth) shall be effective on 1 January 2005 and is subject to coordination under No. 9.11A.
- 5.415 The use of the bands 2 500-2 690 MHz in Region 2 and 2 500-2 535 MHz and 2 655-2 690 MHz in Region 3 by the fixed-satellite service is limited to national and regional systems, subject to agreement obtained under No. 9.21, giving particular attention to the broadcasting-satellite service in Region 1. In the direction space-to-Earth, the power flux-density at the Earth's surface shall not exceed the values given in Article 21, Table 21-4.
- **5.415A** Additional allocation: in India and Japan, subject to agreement obtained under No. **9.21**, the band 2 515-2 535 MHz may also be used for the aeronautical mobile-satellite service (space-to-Earth) for operation limited to within their national boundaries. (WRC-2000)

## 2 520-2 700 MHz

Allocation to services			
Region 1	Region 2	Region 3	
2 520-2 655	2 520-2 655	2 520-2 535	
FIXED 5.409 5.410 5.411	FIXED 5.409 5.411	FIXED 5.409 5.411	
MOBILE except aeronautical	FIXED-SATELLITE	FIXED-SATELLITE	
mobile 5.384A	(space-to-Earth) 5.415	(space-to-Earth) 5.415	
BROADCASTING-SATELLITE 5.413 5.416	MOBILE except aeronautical mobile 5.384A	MOBILE except aeronautical mobile 5.384A	
	BROADCASTING-SATELLITE 5.413 5.416	BROADCASTING-SATELLITE 5.413 5.416	
		5.403 5.415A	
		2 535-2 655	
		FIXED 5.409 5.411	
		MOBILE except aeronautical mobile 5.384A	
		BROADCASTING-SATELLITE 5.413 5.416	
5.339 5.403 5.405 5.412	5.339 5.403 5.417C 5.417D	5.339 5.417A 5.417B 5.417C 5.417D 5.418 5.418A 5.418B	
5.417C 5.417D 5.418B 5.418C	5.418B 5.418C	5.418C	
2 655-2 670	2 655-2 670	2 655-2 670	
FIXED 5.409 5.410 5.411	FIXED 5.409 5.411	FIXED 5.409 5.411	
MOBILE except aeronautical mobile 5.384A	FIXED-SATELLITE (Earth-to-space)	FIXED-SATELLITE (Earth-to-space) 5.415	
BROADCASTING-SATELLITE 5.347A 5.413 5.416	(space-to-Earth) 5.347A 5.415 MOBILE except aeronautical	MOBILE except aeronautical mobile 5.384A	
Earth exploration-satellite	mobile 5.384A	BROADCASTING-SATELLITE	
(passive)	BROADCASTING-SATELLITE	5.347A 5.413 5.416	
Radio astronomy Space research (passive)	5.347A 5.413 5.416 Earth exploration-satellite	Earth exploration-satellite (passive)	
Space resement (passerve)	(passive)	Radio astronomy	
	Radio astronomy	Space research (passive)	
	Space research (passive)		
5.149 5.412 5.420	5.149 5.420	5.149 5.420	
2 670-2 690	2 670-2 690	2 670-2 690	
FIXED 5.409 5.410 5.411	FIXED 5.409 5.411	FIXED 5.409 5.411	
MOBILE except aeronautical	FIXED-SATELLITE	FIXED-SATELLITE	
mobile 5.384A	(Earth-to-space)	(Earth-to-space) 5.415	
MOBILE-SATELLITE	(space-to-Earth) 5.347A 5.415	MOBILE except aeronautical	
(Earth-to-space) 5.351A	MOBILE except aeronautical mobile 5.384A	mobile 5.384A	
Earth exploration-satellite (passive)	MOBILE-SATELLITE	MOBILE-SATELLITE (Earth-to-space) 5.351A	
Radio astronomy	(Earth-to-space) 5.351A	Earth exploration-satellite	
Space research (passive)	Earth exploration-satellite	(passive)	
Spare research (publise)	(passive)	Radio astronomy	
	Radio astronomy	Space research (passive)	
	Space research (passive)		
5.149 5.412 5.419 5.420	5.149 5.419 5.420	5.149 5.419 5.420 5.420A	
2 690-2 700	EARTH EXPLORATION-SATELLIT	ΓΕ (passive)	
RADIO ASTRONOMY			
	SPACE RESEARCH (passive)		
5.340 5.422			

5.416 The use of the band 2 520-2 670 MHz by the broadcasting-satellite service is limited to national and regional systems for community reception, subject to agreement obtained under No. 9.21. (WRC-03)

**5.417** (SUP - WRC-2000)

**5.417A** In applying provision No. **5.418**, in Korea (Rep. of) and Japan, *resolves* 3 of Resolution **528** (Rev.WRC-03) is relaxed to allow the broadcasting-satellite service (sound) and the complementary terrestrial broadcasting service to additionally operate on a primary basis in the band 2 605-2 630 MHz. This use is limited to systems intended for national coverage. An administration listed in this provision shall not have simultaneously two overlapping frequency assignments, one under this provision and the other under No. **5.416**. The provisions of No. **5.416** and Table **21-4** of Article **21** do not apply. Use of non-geostationary-satellite systems in the broadcasting-satellite service (sound) in the band 2 605-2 630 MHz is subject to the provisions of Resolution **539** (Rev.WRC-03). The power flux-density at the Earth's surface produced by emissions from a geostationary broadcasting-satellite service (sound) space station operating in the band 2 605-2 630 MHz for which complete Appendix **4** coordination information, or notification information, has been received after 4 July 2003, for all conditions and for all methods of modulation, shall not exceed the following limits:

$$\begin{array}{lll} -130 & dB(W/(m^2 \cdot MHz)) & \text{for} & 0^\circ \le \theta \le 5^\circ \\ \\ -130 + 0.4 \; (\theta - 5) & dB(W/(m^2 \cdot MHz)) & \text{for} & 5^\circ < \theta \le 25^\circ \\ \\ -122 & dB(W/(m^2 \cdot MHz)) & \text{for} & 25^\circ < \theta \le 90^\circ \end{array}$$

where  $\theta$  is the angle of arrival of the incident wave above the horizontal plane, in degrees. These limits may be exceeded on the territory of any country whose administration has so agreed. In the case of the broadcasting-satellite service (sound) networks of Korea (Rep. of), as an exception to the limits above, the power flux-density value of  $-122 \ dB(W/(m^2 \cdot MHz))$  shall be used as a threshold for coordination under No. **9.11** in an area of 1 000 km around the territory of the administration notifying the broadcasting-satellite service (sound) system, for angles of arrival greater than 35°. (WRC-03)

5.417B In Korea (Rep. of) and Japan, use of the band 2 605-2 630 MHz by non-geostationary-satellite systems in the broadcasting-satellite service (sound), pursuant to No. 5.417A, for which complete Appendix 4 coordination information, or notification information, has been received after 4 July 2003, is subject to the application of the provisions of No. 9.12A, in respect of geostationary-satellite networks for which complete Appendix 4 coordination information, or notification information, is considered to have been received after 4 July 2003, and No. 22.2 does not apply. No. 22.2 shall continue to apply with respect to geostationary-satellite networks for which complete Appendix 4 coordination information, or notification information, is considered to have been received before 5 July 2003. (WRC-03)

**5.417C** Use of the band 2 605-2 630 MHz by non-geostationary-satellite systems in the broadcasting-satellite service (sound), pursuant to No. **5.417A**, for which complete Appendix **4** coordination information, or notification information, has been received after 4 July 2003, is subject to the application of the provisions of No. **9.12**. (WRC-03)

5.417D Use of the band 2 605-2 630 MHz by geostationary-satellite networks for which complete Appendix 4 coordination information, or notification information, has been received after 4 July 2003 is subject to the application of the provisions of No. 9.13 with respect to non-geostationary-satellite systems in the broadcasting-satellite service (sound), pursuant to No. 5.417A, and No. 22.2 does not apply. (WRC-03)

5.418 Additional allocation: in Korea (Rep. of), India, Japan, Pakistan and Thailand, the band 2535-2655 MHz is also allocated to the broadcasting-satellite service (sound) and complementary terrestrial broadcasting service on a primary basis. Such use is limited to digital audio broadcasting and is subject to the provisions of Resolution 528 (Rev.WRC-03). The provisions of No. 5.416 and Table 21-4 of Article 21, do not apply to this additional allocation. Use of non-geostationary-satellite systems in the broadcasting-satellite service (sound) is subject to Resolution 539 (Rev.WRC-03). Geostationary broadcasting-satellite service (sound) systems for which complete Appendix 4 coordination information has been received after 1 June 2005 are limited to systems intended for national coverage. The power flux-density at the Earth's surface produced by emissions from a geostationary broadcasting-satellite service (sound) space station operating in the band 2 630-2 655 MHz, and for which complete

Appendix 4 coordination information has been received after 1 June 2005, shall not exceed the following limits, for all conditions and for all methods of modulation:

$$-130 dB(W/(m^2 \cdot MHz)) for 0^{\circ} \le \theta \le 5^{\circ}$$

$$-130 + 0.4 (\theta - 5) dB(W/(m^2 \cdot MHz)) for 5^{\circ} < \theta \le 25^{\circ}$$

$$-122 dB(W/(m^2 \cdot MHz)) for 25^{\circ} < \theta \le 90^{\circ}$$

where  $\theta$  is the angle of arrival of the incident wave above the horizontal plane, in degrees. These limits may be exceeded on the territory of any country whose administration has so agreed. As an exception to the limits above, the pfd value of  $-122~dB(W/(m^2 \cdot MHz))$  shall be used as a threshold for coordination under No. **9.11** in an area of 1500 km around the territory of the administration notifying the broadcasting-satellite service (sound) system. In addition, the power flux-density value shall not exceed  $-100~dB(W/(m^2 \cdot MHz))$  anywhere on the territory of the Russian Federation.

In addition, an administration listed in this provision shall not have simultaneously two overlapping frequency assignments, one under this provision and the other under No. **5.416** for systems for which complete Appendix **4** coordination information has been received after 1 June 2005. (WRC-03)

- 5.418A In certain Region 3 countries listed in No. 5.418, use of the band 2630-2655 MHz by non-geostationary-satellite systems in the broadcasting-satellite service (sound) for which complete Appendix 4 coordination information, or notification information, has been received after 2 June 2000, is subject to the application of the provisions of No. 9.12A, in respect of geostationary-satellite networks for which complete Appendix 4 coordination information, or notification information, is considered to have been received after 2 June 2000, and No. 22.2 does not apply. No. 22.2 shall continue to apply with respect to geostationary-satellite networks for which complete Appendix 4 coordination information, or notification information, is considered to have been received before 3 June 2000. (WRC-03)
- **5.418B** Use of the band 2 630-2 655 MHz by non-geostationary-satellite systems in the broadcasting-satellite service (sound), pursuant to No. **5.418**, for which complete Appendix **4** coordination information, or notification information, has been received after 2 June 2000, is subject to the application of the provisions of No. **9.12**. (WRC-03)
- **5.418C** Use of the band 2 630-2 655 MHz by geostationary-satellite networks for which complete Appendix 4 coordination information, or notification information, has been received after 2 June 2000 is subject to the application of the provisions of No. **9.13** with respect to non-geostationary-satellite systems in the broadcasting-satellite service (sound), pursuant to No. **5.418** and No. **22.2** does not apply. (WRC-03)
- 5.419 The allocation of the frequency band 2 670-2 690 MHz to the mobile-satellite service shall be effective from 1 January 2005. When introducing systems of the mobile-satellite service in this band, administrations shall take all necessary steps to protect the satellite systems operating in this band prior to 3 March 1992. The coordination of mobile-satellite systems in the band shall be in accordance with No. 9.11A.
- 5.420 The band 2 655-2 670 MHz (until 1 January 2005 the band 2 655-2 690 MHz) may also be used for the mobile-satellite (Earth-to-space), except aeronautical mobile-satellite, service for operation limited to within national boundaries, subject to agreement obtained under No. 9.21. The coordination under No. 9.11A applies.
- **5.420A** Additional allocation: in India and Japan, subject to agreement obtained under No. **9.21**, the band 2 670-2 690 MHz may also be used for the aeronautical mobile-satellite service (Earth-to-space) for operation limited to within their national boundaries. (WRC-2000)
- **5.421** (SUP WRC-03)
- 5.422 Additional allocation: in Saudi Arabia, Armenia, Azerbaijan, Bahrain, Belarus, Bosnia and Herzegovina, Brunei Darussalam, Congo (Rep. of the), Côte d'Ivoire, Cuba, Egypt, the United Arab Emirates, Eritrea, Ethiopia, the Russian Federation, Gabon, Georgia, Guinea, Guinea-Bissau, Iran (Islamic Republic of), Iraq, Israel, Jordan, Lebanon, Mauritania, Moldova, Mongolia, Nigeria, Oman, Uzbekistan, Pakistan, the Philippines, Qatar, Syrian Arab Republic, Kyrgyzstan, the Dem. Rep. of the Congo, Romania, Serbia and Montenegro, Somalia, Tajikistan, Tunisia, Turkmenistan, Ukraine and Yemen, the band 2 690-2 700 MHz is also allocated to the fixed and mobile, except aeronautical mobile, services on a primary basis. Such use is limited to equipment in operation by 1 January 1985. (WRC-03)

## 2 700-4 800 MHz

	Allocation to services		
Region 1	Region 2	Region 3	
2 700-2 900	AERONAUTICAL RADIONAVIGATION 5.337		
	Radiolocation		
	5.423 5.424		
2 900-3 100	RADIOLOCATION 5.424A		
	RADIONAVIGATION 5.426		
	5.425 5.427		
3 100-3 300	RADIOLOCATION		
	Earth exploration-satellite (active	9)	
	Space research (active)		
	5.149 5.428		
3 300-3 400	3 300-3 400	3 300-3 400	
RADIOLOCATION	RADIOLOCATION	RADIOLOCATION	
	Amateur	Amateur	
	Fixed		
	Mobile		
5.149 5.429 5.430	5.149 5.430	5.149 5.429	
3 400-3 600	3 400-3 500	·	
FIXED	FIXED		
FIXED-SATELLITE	FIXED-SATELLITE (spa	ace-to-Earth)	
(space-to-Earth)	Amateur		
Mobile	Mobile		
Radiolocation	Radiolocation 5.433		
	5.282 5.432		
5.431	3 500-3 700		
3 600-4 200	FIXED		
FIXED	FIXED-SATELLITE (space-to-Earth)		
FIXED-SATELLITE	MOBILE except aeronautical mobile		
(space-to-Earth)	Radiolocation 5.433	near moone	
Mobile	5.435		
	3 700-4 200		
	FIXED		
	FIXED-SATELLITE (space-to-Earth)		
	MOBILE except aeronautical mobile		
4 200-4 400	AERONAUTICAL RADIONAV	TIGATION 5.438	
	5.439 5.440		
4 400-4 500	FIXED		
	MOBILE		
4 500-4 800	FIXED		
	FIXED-SATELLITE (space-to-Earth) 5.441		
	MOBILE		

- 5.423 In the band 2 700-2 900 MHz, ground-based radars used for meteorological purposes are authorized to operate on a basis of equality with stations of the aeronautical radionavigation service.
- **5.424** *Additional allocation:* in Canada, the band 2850-2900 MHz is also allocated to the maritime radionavigation service, on a primary basis, for use by shore-based radars.
- **5.424A** In the band 2 900-3 100 MHz, stations in the radiolocation service shall not cause harmful interference to, nor claim protection from, radar systems in the radionavigation service. (WRC-03)
- **5.425** In the band 2 900-3 100 MHz, the use of the shipborne interrogator-transponder (SIT) system shall be confined to the sub-band 2 930 -2 950 MHz.
- **5.426** The use of the band 2 900-3 100 MHz by the aeronautical radionavigation service is limited to ground-based radars.
- 5.427 In the bands 2 900-3 100 MHz and 9 300-9 500 MHz, the response from radar transponders shall not be capable of being confused with the response from radar beacons (racons) and shall not cause interference to ship or aeronautical radars in the radionavigation service, having regard, however, to No. 4.9.
- **5.428** *Additional allocation:* in Azerbaijan, Cuba, Mongolia, Kyrgyzstan, Romania and Turkmenistan, the band 3 100-3 300 MHz is also allocated to the radionavigation service on a primary basis. (WRC-03)
- 5.429 Additional allocation: in Saudi Arabia, Bahrain, Bangladesh, Brunei Darussalam, China, Congo (Rep. of the), Korea (Rep. of), the United Arab Emirates, India, Indonesia, Iran (Islamic Republic of), Iraq, Israel, the Libyan Arab Jamahiriya, Japan, Jordan, Kenya, Kuwait, Lebanon, Malaysia, Oman, Pakistan, Qatar, the Syrian Arab Republic, the Dem. People's Rep. of Korea and Yemen, the band 3 300-3 400 MHz is also allocated to the fixed and mobile services on a primary basis. The countries bordering the Mediterranean shall not claim protection for their fixed and mobile services from the radiolocation service. (WRC-03)
- **5.430** *Additional allocation:* in Azerbaijan, Cuba, Mongolia, Kyrgyzstan, Romania and Turkmenistan, the band 3 300-3 400 MHz is also allocated to the radionavigation service on a primary basis. (WRC-03)
- **5.431** *Additional allocation:* in Germany, Israel and the United Kingdom, the band 3 400-3 475 MHz is also allocated to the amateur service on a secondary basis. (WRC-03)
- **5.432** Different category of service: in Korea (Rep. of), Japan and Pakistan, the allocation of the band 3 400-3 500 MHz to the mobile, except aeronautical mobile, service is on a primary basis (see No. **5.33**). (WRC-2000)
- 5.433 In Regions 2 and 3, in the band 3 400-3 600 MHz the radiolocation service is allocated on a primary basis. However, all administrations operating radiolocation systems in this band are urged to cease operations by 1985. Thereafter, administrations shall take all practicable steps to protect the fixed-satellite service and coordination requirements shall not be imposed on the fixed-satellite service.
- **5.434** (SUP WRC-97)
- 5.435 In Japan, in the band 3 620-3 700 MHz, the radiolocation service is excluded.
- **5.436** Not used.
- **5.437** (SUP WRC-2000)
- **5.438** Use of the band 4 200-4 400 MHz by the aeronautical radionavigation service is reserved exclusively for radio altimeters installed on board aircraft and for the associated transponders on the ground. However, passive sensing in the Earth exploration-satellite and space research services may be authorized in this band on a secondary basis (no protection is provided by the radio altimeters).
- **5.439** Additional allocation: in Iran (Islamic Republic of) and Libyan Arab Jamahiriya, the band 4 200-4 400 MHz is also allocated to the fixed service on a secondary basis. (WRC-2000)

5.440 The standard frequency and time signal-satellite service may be authorized to use the frequency 4 202 MHz for space-to-Earth transmissions and the frequency 6 427 MHz for Earth-to-space transmissions. Such transmissions shall be confined within the limits of  $\pm 2$  MHz of these frequencies, subject to agreement obtained under No. 9.21.

The use of the bands 4500-4800 MHz (space-to-Earth), 6725-7025 MHz (Earth-to-space) by the fixed-satellite service shall be in accordance with the provisions of Appendix 30B. The use of the bands 10.7-10.95 GHz (space-to-Earth), 11.2-11.45 GHz (space-to-Earth) and 12.75-13.25 GHz (Earth-to-space) by geostationary-satellite systems in the fixed-satellite service shall be in accordance with the provisions of Appendix 30B. The use of the bands 10.7-10.95 GHz (space-to-Earth), 11.2-11.45 GHz (space-to-Earth) and 12.75-13.25 GHz (Earth-to-space) by a non-geostationary-satellite system in the fixed-satellite service is subject to application of the provisions of No. 9.12 for coordination with other non-geostationary-satellite systems in the fixed-satellite service. Non-geostationary-satellite systems in the fixed-satellite service shall not claim protection from geostationary-satellite networks in the fixed-satellite service operating in accordance with the Radio Regulations, irrespective of the dates of receipt by the Bureau of the complete coordination or notification information, as appropriate, for the non-geostationary-satellite systems in the fixed-satellite service and of the complete coordination or notification information, as appropriate, for the geostationary-satellite networks, and No. 5.43A does not apply. Non-geostationary-satellite systems in the fixed-satellite service in the above bands shall be operated in such a way that any unacceptable interference that may occur during their operation shall be rapidly eliminated. (WRC-2000)

# 4 800-5 570 MHz

	Allocation to services	
Region 1	Region 2	Region 3
4 800-4 990	FIXED	
	MOBILE 5.442	
	Radio astronomy	
	5.149 5.339 5.443	
4 990-5 000	FIXED	
	MOBILE except aeronautical mobile	
	RADIO ASTRONOMY	
	Space research (passive)	
	5.149	
5 000-5 010	AERONAUTICAL RADIONAVIGA	
	RADIONAVIGATION-SATELLITE	(Earth-to-space)
	5.367	
5 010-5 030	AERONAUTICAL RADIONAVIGA	
	RADIONAVIGATION-SATELLITE	(space-to-Earth) (space-space)
	5.328B 5.443B	
5020 5150	5.367	TION
5 030-5 150	AERONAUTICAL RADIONAVIGA 5.367 5.444 5.444A	HON
5 150 5 350		FION
5 150-5 250	AERONAUTICAL RADIONAVIGAT	
	FIXED-SATELLITE (Earth-to-space) MOBILE except aeronautical mobile	
	*	3.440A 3.440B
5 250-5 255	5.446 5.447 5.447B 5.447C  EARTH EXPLORATION-SATELLITE (active)	
3 230-3 233	RADIOLOCATION	
	SPACE RESEARCH 5.447D	
	MOBILE except aeronautical mobile 5.446A 5.447F	
	5.447E 5.448 5.448A	
5 255- 5 350	EARTH EXPLORATION-SATELLITE (active)	
	RADIOLOCATION	
	SPACE RESEARCH (active)	
	MOBILE except aeronautical mobile 5.446A 5.447F	
	5.447E 5.448 5.448A	
5 350-5 460	EARTH EXPLORATION-SATELLITE (active) 5.448B	
	SPACE RESEARCH (active) 5.448C	
	AERONAUTICAL RADIONAVIGA	TION 5.449
	RADIOLOCATION 5.448D	
5 460-5 470	RADIONAVIGATION 5.449	
	EARTH EXPLORATION-SATELLIT	E (active)
	SPACE RESEARCH (active)	
	RADIOLOCATION 5.448D	
	5.448B	
5 470-5 570	MARITIME RADIONAVIGATION	
	MOBILE except aeronautical mobile	5.446A 5.450A
	EARTH EXPLORATION-SATELLIT	E (active)
	SPACE RESEARCH (active)	
	RADIOLOCATION 5.450B	
	5.448B 5.450 5.451	

- **5.442** In the bands 4 825-4 835 MHz and 4 950-4 990 MHz, the allocation to the mobile service is restricted to the mobile, except aeronautical mobile, service.
- **5.443** *Different category of service:* in Argentina, Australia and Canada, the allocation of the bands 4825-4835 MHz and 4950-4990 MHz to the radio astronomy service is on a primary basis (see No. **5.33**).
- **5.443A** (SUP WRC-03)
- **5.443B** In order not to cause harmful interference to the microwave landing system operating above 5 030 MHz, the aggregate power flux-density produced at the Earth's surface in the band 5 030-5 150 MHz by all the space stations within any radionavigation-satellite service system (space-to-Earth) operating in the band 5 010-5 030 MHz shall not exceed  $-124.5 \, dB(W/m^2)$  in a 150 kHz band. In order not to cause harmful interference to the radio astronomy service in the band 4 990-5 000 MHz, radionavigation-satellite service systems operating in the band 5 010-5 030 MHz shall comply with the limits in the band 4 990-5 000 MHz defined in Resolution **741 (WRC-03)**. (WRC-03)
- 5.444 The band 5 030-5 150 MHz is to be used for the operation of the international standard system (microwave landing system) for precision approach and landing. The requirements of this system shall take precedence over other uses of this band. For the use of this band, No. 5.444A and Resolution 114 (Rev.WRC-03) apply. (WRC-03)
- **5.444A** *Additional allocation:* the band 5 091-5 150 MHz is also allocated to the fixed-satellite service (Earthto-space) on a primary basis. This allocation is limited to feeder links of non-geostationary mobile-satellite systems in the mobile-satellite service and is subject to coordination under No. **9.11A**.

In the band 5 091-5 150 MHz, the following conditions also apply:

- prior to 1 January 2018, the use of the band 5 091-5 150 MHz by feeder links of non-geostationary-satellite systems in the mobile-satellite service shall be made in accordance with Resolution 114 (Rev.WRC-03);
- prior to 1 January 2018, the requirements of existing and planned international standard systems for the aeronautical radionavigation service which cannot be met in the 5 000-5 091 MHz band, shall take precedence over other uses of this band;
- after 1 January 2012, no new assignments shall be made to earth stations providing feeder links of non-geostationary mobile-satellite systems;
- after 1 January 2018, the fixed-satellite service will become secondary to the aeronautical radionavigation service. (WRC-03)
- **5.445** Not used.
- 5.446 Additional allocation: in the countries listed in Nos. 5.369 and 5.400, the band 5 150-5 216 MHz is also allocated to the radiodetermination-satellite service (space-to-Earth) on a primary basis, subject to agreement obtained under No. 9.21. In Region 2, the band is also allocated to the radiodetermination-satellite service (space-to-Earth) on a primary basis. In Regions 1 and 3, except those countries listed in Nos. 5.369 and 5.400, the band is also allocated to the radiodetermination-satellite service (space-to-Earth) on a secondary basis. The use by the radiodetermination-satellite service is limited to feeder links in conjunction with the radiodetermination-satellite service operating in the bands 1 610-1 626.5 MHz and/or 2 483.5-2 500 MHz. The total power flux-density at the Earth's surface shall in no case exceed –159 dB(W/m²) in any 4 kHz band for all angles of arrival.
- **5.446A** The use of the bands 5150-5350 MHz and 5470-5725 MHz by the stations in the mobile service shall be in accordance with Resolution **229 (WRC-03)**. (WRC-03)
- **5.446B** In the band 5150-5250 MHz, stations in the mobile service shall not claim protection from earth stations in the fixed-satellite service. No. **5.43A** does not apply to the mobile service with respect to fixed-satellite service earth stations. (WRC-03)
- **5.447** Additional allocation: in Israel, Lebanon, Pakistan, the Syrian Arab Republic and Tunisia, the band 5150-5250 MHz is also allocated to the mobile service, on a primary basis, subject to agreement obtained under No. **9.21**. In this case, the provisions of Resolution **229 (WRC-03)** do not apply. (WRC-03)

- **5.447A** The allocation to the fixed-satellite service (Earth-to-space) is limited to feeder links of non-geostationary-satellite systems in the mobile-satellite service and is subject to coordination under No. **9.11A**.
- **5.447B** Additional allocation: the band 5 150-5 216 MHz is also allocated to the fixed-satellite service (space-to-Earth) on a primary basis. This allocation is limited to feeder links of non-geostationary-satellite systems in the mobile-satellite service and is subject to provisions of No. **9.11A**. The power flux-density at the Earth's surface produced by space stations of the fixed-satellite service operating in the space-to-Earth direction in the band 5 150-5 216 MHz shall in no case exceed –164 dB(W/m²) in any 4 kHz band for all angles of arrival.
- 5.447C Administrations responsible for fixed-satellite service networks in the band 5 150-5 250 MHz operated under Nos. 5.447A and 5.447B shall coordinate on an equal basis in accordance with No. 9.11A with administrations responsible for non-geostationary-satellite networks operated under No. 5.446 and brought into use prior to 17 November 1995. Satellite networks operated under No. 5.446 brought into use after 17 November 1995 shall not claim protection from, and shall not cause harmful interference to, stations of the fixed-satellite service operated under Nos. 5.447A and 5.447B.
- **5.447D** The allocation of the band 5 250-5 255 MHz to the space research service on a primary basis is limited to active spaceborne sensors. Other uses of the band by the space research service are on a secondary basis. (WRC-97)
- 5.447E Additional allocation: The band 5 250-5 350 MHz is also allocated to the fixed service on a primary basis in the following countries in Region 3: Australia, Korea (Rep. of), India, Indonesia, Iran (Islamic Republic of), Japan, Malaysia, Papua New Guinea, the Philippines, Sri Lanka, Thailand and Viet Nam. The use of this band by the fixed service is intended for the implementation of fixed wireless access systems and shall comply with Recommendation ITU-R F.1613. In addition, the fixed service shall not claim protection from the radio-determination, Earth exploration-satellite (active) and space research (active) services, but the provisions of No. 5.43A do not apply to the fixed service with respect to the Earth exploration-satellite (active) and space research (active) services. After implementation of fixed wireless access systems in the fixed service with protection for the existing radiodetermination systems, no more stringent constraints should be imposed on the fixed wireless access systems by future radiodetermination implementations. (WRC-03)
- **5.447F** In the band 5250-5350 MHz, stations in the mobile service shall not claim protection from the radiolocation service, the Earth exploration-satellite service (active) and the space research service (active). These services shall not impose on the mobile service more stringent protection criteria, based on system characteristics and interference criteria, than those stated in Recommendations ITU-R M.1638 and ITU-R SA.1632. (WRC-03)
- **5.448** *Additional allocation:* in Azerbaijan, Libyan Arab Jamahiriya, Mongolia, Kyrgyzstan, Slovakia, Romania and Turkmenistan, the band 5 250-5 350 MHz is also allocated to the radionavigation service on a primary basis. (WRC-03)
- **5.448A** The Earth exploration-satellite (active) and space research (active) services in the frequency band 5 250-5 350 MHz shall not claim protection from the radiolocation service. No. **5.43A** does not apply. (WRC-03)
- 5.448B The Earth exploration-satellite service (active) operating in the band 5 350-5 570 MHz and space research service (active) operating in the band 5 460-5 570 MHz shall not cause harmful interference to the aeronautical radionavigation service in the band 5 350-5 460 MHz, the radionavigation service in the band 5 460-5 470 MHz and the maritime radionavigation service in the band 5 470-5 570 MHz. (WRC-03)
- **5.448C** The space research service (active) operating in the band 5 350-5 460 MHz shall not cause harmful interference to nor claim protection from other services to which this band is allocated. (WRC-03)
- **5.448D** In the frequency band 5 350-5 470 MHz, stations in the radiolocation service shall not cause harmful interference to, nor claim protection from, radar systems in the aeronautical radionavigation service operating in accordance with No. **5.449**. (WRC-03)
- **5.449** The use of the band 5 350-5 470 MHz by the aeronautical radionavigation service is limited to airborne radars and associated airborne beacons.

- **5.450** *Additional allocation:* in Austria, Azerbaijan, Iran (Islamic Republic of), Mongolia, Kyrgyzstan, Romania, Turkmenistan and Ukraine, the band 5 470-5 650 MHz is also allocated to the aeronautical radionavigation service on a primary basis. (WRC-03)
- **5.450A** In the band 5 470-5 725 MHz, stations in the mobile service shall not claim protection from radio-determination services. Radiodetermination services shall not impose on the mobile service more stringent protection criteria, based on system characteristics and interference criteria, than those stated in Recommendation ITU-R M.1638. (WRC-03)
- **5.450B** In the frequency band 5 470-5 650 MHz, stations in the radiolocation service, except ground-based radars used for meteorological purposes in the band 5 600-5 650 MHz, shall not cause harmful interference to, nor claim protection from, radar systems in the maritime radionavigation service. (WRC-03)
- **5.451** *Additional allocation:* in the United Kingdom, the band 5 470-5 850 MHz is also allocated to the land mobile service on a secondary basis. The power limits specified in Nos. **21.2**, **21.3**, **21.4** and **21.5** shall apply in the band 5 725-5 850 MHz.

## 5 570-7 250 MHz

Allocation to services			
Region 1	Region 2	Region 3	
5 570-5 650	MARITIME RADIONAVIGATION		
	MOBILE except aeronautical mobile	5.446A 5.450A	
	RADIOLOCATION 5.450B		
	5.450 5.451 5.452		
5 650-5 725	RADIOLOCATION		
00000,20	MOBILE except aeronautical mobile	5.446A 5.450A	
	Amateur		
	Space research (deep space)		
	5.282 5.451 5.453 5.454 5.455		
5 725-5 830	5 725-5 830		
FIXED-SATELLITE	RADIOLOCATION		
(Earth-to-space)	Amateur		
RADIOLOCATION	Amateur		
Amateur			
5.150 5.451 5.453 5.455 5.456	5.150 5.453 5.455		
5 830-5 850	5 830-5 850		
FIXED-SATELLITE	RADIOLOCATION		
(Earth-to-space)	Amateur		
RADIOLOCATION	Amateur-satellite (space-to-E	orth)	
Amateur	Amateur-satemite (space-to-E	arui)	
Amateur-satellite (space-to-Earth)			
1.150 5.451 5.453 5.455 5.456	5.150 5.453 5.455		
850-5 925	5 850-5 925	5 850-5 925	
1 050-5 925 FIXED	5 650-5 925 FIXED	5 850-5 925 FIXED	
TIXED TIXED-SATELLITE			
(Earth-to-space)	FIXED-SATELLITE (Earth-to-space)	FIXED-SATELLITE (Earth-to-space)	
MOBILE	MOBILE	MOBILE	
MOBILE	Amateur	Radiolocation	
	Radiolocation	Radiolocation	
.150		5 150	
	5.150	5.150	
925-6 700	FIXED	5 455 4 5 455D	
	FIXED-SATELLITE (Earth-to-space)	5.45/A 5.45/B	
	MOBILE		
	5.149 5.440 5.458		
5 700-7 075	FIXED		
	FIXED-SATELLITE (Earth-to-space)	(space-to-Earth) 5.441	
	MOBILE		
	5.458 5.458A 5.458B 5.458C		
7 075-7 145	FIXED		
	MOBILE		
	5.458 5.459		
7 145-7 235	FIXED		
	MOBILE		
	SPACE RESEARCH (Earth-to-space)	5.460	
	5.458 5.459		
	FIVED		
7 235-7 250	FIXED		
7 235-7 250	MOBILE		

- **5.452** Between 5 600 MHz and 5 650 MHz, ground-based radars used for meteorological purposes are authorized to operate on a basis of equality with stations of the maritime radionavigation service.
- 5.453 Additional allocation: in Saudi Arabia, Bahrain, Bangladesh, Brunei Darussalam, Cameroon, China, Congo (Rep. of the), Korea (Rep. of), Côte d'Ivoire, Egypt, the United Arab Emirates, Gabon, Guinea, Equatorial Guinea, India, Indonesia, Iran (Islamic Republic of), Iraq, Israel, the Libyan Arab Jamahiriya, Japan, Jordan, Kenya, Kuwait, Lebanon, Madagascar, Malaysia, Nigeria, Oman, Pakistan, the Philippines, Qatar, the Syrian Arab Republic, the Dem. People's Rep. of Korea, Singapore, Sri Lanka, Swaziland, Tanzania, Chad, Thailand, Togo, Viet Nam and Yemen, the band 5 650-5 850 MHz is also allocated to the fixed and mobile services on a primary basis. In this case, the provisions of Resolution 229 (WRC-03) do not apply. (WRC-03)
- **5.454** *Different category of service:* in Azerbaijan, the Russian Federation, Georgia, Mongolia, Uzbekistan, Kyrgyzstan, Tajikistan and Turkmenistan, the allocation of the band 5 670-5 725 MHz to the space research service is on a primary basis (see No. **5.33**). (WRC-03)
- **5.455** *Additional allocation:* in Armenia, Azerbaijan, Belarus, Cuba, the Russian Federation, Georgia, Hungary, Kazakhstan, Latvia, Moldova, Mongolia, Uzbekistan, Kyrgyzstan, Tajikistan, Turkmenistan and Ukraine, the band 5 670-5 850 MHz is also allocated to the fixed service on a primary basis. (WRC-03)
- **5.456** Additional allocation: in Cameroon, the band 5755-5850 MHz is also allocated to the fixed service on a primary basis. (WRC-03)
- **5.457** Not used.
- **5.457A** In the bands 5925-6425 MHz and 14-14.5 GHz, earth stations located on board vessels may communicate with space stations of the fixed-satellite service. Such use shall be in accordance with Resolution **902** (WRC-03).
- **5.457B** In the bands 5 925-6 425 MHz and 14-14.5 GHz, earth stations located on board vessels may operate with the characteristics and under the conditions contained in Resolution **902 (WRC-03)** in Algeria, Saudi Arabia, Bahrain, Comoros, Djibouti, Egypt, United Arab Emirates, the Libyan Arab Jamahiriya, Jordan, Kuwait, Morocco, Mauritania, Oman, Qatar, the Syrian Arab Republic, Sudan, Tunisia and Yemen, in the maritime mobile-satellite service on a secondary basis. Such use shall be in accordance with Resolution **902 (WRC-03)**. (WRC-03)
- 5.458 In the band 6425-7075 MHz, passive microwave sensor measurements are carried out over the oceans. In the band 7075-7250 MHz, passive microwave sensor measurements are carried out. Administrations should bear in mind the needs of the Earth exploration-satellite (passive) and space research (passive) services in their future planning of the bands 6425-7025 MHz and 7075-7250 MHz.
- **5.458A** In making assignments in the band 6 700-7 075 MHz to space stations of the fixed-satellite service, administrations are urged to take all practicable steps to protect spectral line observations of the radio astronomy service in the band 6 650-6 675.2 MHz from harmful interference from unwanted emissions.
- **5.458B** The space-to-Earth allocation to the fixed-satellite service in the band 6700-7075 MHz is limited to feeder links for non-geostationary satellite systems of the mobile-satellite service and is subject to coordination under No. **9.11A**. The use of the band 6700-7075 MHz (space-to-Earth) by feeder links for non-geostationary satellite systems in the mobile-satellite service is not subject to No. **22.2**.
- **5.458C** Administrations making submissions in the band 7 025-7 075 MHz (Earth-to-space) for geostationary-satellite systems in the fixed-satellite service after 17 November 1995 shall consult on the basis of relevant ITU-R Recommendations with the administrations that have notified and brought into use non-geostationary-satellite systems in this frequency band before 18 November 1995 upon request of the latter administrations. This consultation shall be with a view to facilitating shared operation of both geostationary-satellite systems in the fixed-satellite service and non-geostationary-satellite systems in this band.
- **5.459** Additional allocation: in the Russian Federation, the frequency bands 7 100-7 155 MHz and 7 190-7 235 MHz are also allocated to the space operation service (Earth-to-space) on a primary basis, subject to agreement obtained under No. **9.21**. (WRC-97)
- **5.460** The use of the band 7 145-7 190 MHz by the space research service (Earth-to-space) is restricted to deep space; no emissions to deep space shall be effected in the band 7 190-7 235 MHz. Geostationary satellites in the space research service operating in the band 7 190-7 235 MHz shall not claim protection from existing and future stations of the fixed and mobile services and No. **5.43A** does not apply. (WRC-03)

## 7 250-8 500 MHz

Allocation to services				
Region 1 Region 2 Region 3				
7 250-7 300	FIXED			
	FIXED-SATELLITE (space-to-Earth)			
	MOBILE			
	5.461			
7 300-7 450	FIXED			
	FIXED-SATELLITE (space-to-Earth)			
	MOBILE except aeronautical mobile			
	5.461			
7 450-7 550	FIXED			
	FIXED-SATELLITE (space-to-Earth)			
	METEOROLOGICAL-SATELLITE (s	pace-to-Earth)		
	MOBILE except aeronautical mobile			
	5.461A			
7 550-7 750	FIXED			
	FIXED-SATELLITE (space-to-Earth)			
	MOBILE except aeronautical mobile			
7 750-7 850	FIXED			
	METEOROLOGICAL-SATELLITE (s	pace-to-Earth) 5.461B		
	MOBILE except aeronautical mobile			
7 850-7 900	FIXED			
	MOBILE except aeronautical mobile			
7 900-8 025	•			
	FIXED-SATELLITE (Earth-to-space)			
	MOBILE			
	5.461			
8 025-8 175	EARTH EXPLORATION-SATELLITE (space-to-Earth)			
	FIXED			
	FIXED-SATELLITE (Earth-to-space)			
	MOBILE 5.463			
	5.462A			
8 175-8 215	EARTH EXPLORATION-SATELLITI	E (space-to-Earth)		
	FIXED			
	FIXED-SATELLITE (Earth-to-space)			
	METEOROLOGICAL-SATELLITE (F	Earth-to-space)		
	MOBILE 5.463			
	5.462A			
8 215-8 400	EARTH EXPLORATION-SATELLITI	E (space-to-Earth)		
	FIXED			
	FIXED-SATELLITE (Earth-to-space)			
	MOBILE 5.463			
	5.462A			
8 400-8 500	FIXED			
	MOBILE except aeronautical mobile			
	SPACE RESEARCH (space-to-Earth)	5.465 5.466		

- **5.461** *Additional allocation:* the bands 7250-7375 MHz (space-to-Earth) and 7900-8025 MHz (Earth-to-space) are also allocated to the mobile-satellite service on a primary basis, subject to agreement obtained under No. **9.21**.
- **5.461A** The use of the band 7450-7550 MHz by the meteorological-satellite service (space-to-Earth) is limited to geostationary-satellite systems. Non-geostationary meteorological-satellite systems in this band notified before 30 November 1997 may continue to operate on a primary basis until the end of their lifetime. (WRC-97)
- **5.461B** The use of the band 7750-7850 MHz by the meteorological-satellite service (space-to-Earth) is limited to non-geostationary satellite systems. (WRC-97)
- **5.462** (SUP WRC-97)
- **5.462A** In Regions 1 and 3 (except for Japan), in the band 8 025-8 400 MHz, the Earth exploration-satellite service using geostationary satellites shall not produce a power flux-density in excess of the following provisional values for angles of arrival  $(\theta)$ , without the consent of the affected administration:

These values are subject to study under Resolution 124 (WRC-97)\*. (WRC-97)

- **5.463** Aircraft stations are not permitted to transmit in the band 8 025-8 400 MHz. (WRC-97)
- **5.464** (SUP WRC-97)
- 5.465 In the space research service, the use of the band 8 400-8 450 MHz is limited to deep space.
- **5.466** *Different category of service:* in Israel, Singapore and Sri Lanka, the allocation of the band 8 400-8 500 MHz to the space research service is on a secondary basis (see No. **5.32**). (WRC-03)

<sup>\*</sup> Note by the Secretariat: This Resolution was revised by WRC-2000.

## 8 500-10 000 MHz

Allocation to services			
Region 1	Region 2 Region 3		
8 500-8 550	RADIOLOCATION		
	5.468 5.469		
8 550-8 650	EARTH EXPLORATION-SATELLITE	(active)	
	RADIOLOCATION		
	SPACE RESEARCH (active)		
	5.468 5.469 5.469A		
8 650-8 750	RADIOLOCATION		
	5.468 5.469		
8 750-8 850	RADIOLOCATION		
	AERONAUTICAL RADIONAVIGATI	ON 5.470	
	5.471		
8 850-9 000 RADIOLOCATION			
	MARITIME RADIONAVIGATION 5.472		
	5.473		
9 000-9 200	AERONAUTICAL RADIONAVIGATION 5.337		
	Radiolocation		
	5.471		
9 200-9 300	RADIOLOCATION		
	MARITIME RADIONAVIGATION 5.472		
	5.473 5.474		
9 300-9 500	RADIONAVIGATION 5.476		
	Radiolocation		
	5.427 5.474 5.475		
9 500-9 800	EARTH EXPLORATION-SATELLITE	(active)	
	RADIOLOCATION		
	RADIONAVIGATION		
	SPACE RESEARCH (active)		
	5.476A		
9 800-10 000	RADIOLOCATION		
	Fixed		
	5.477 5.478 5.479		

- **5.467** (SUP WRC-03)
- **5.468** *Additional allocation:* in Saudi Arabia, Bahrain, Bangladesh, Brunei Darussalam, Burundi, Cameroon, China, Congo (Rep. of the), Costa Rica, Egypt, the United Arab Emirates, Gabon, Guyana, Indonesia, Iran (Islamic Republic of), Iraq, the Libyan Arab Jamahiriya, Jamaica, Jordan, Kenya, Kuwait, Lebanon, Malaysia, Mali, Morocco, Mauritania, Nepal, Nigeria, Oman, Pakistan, Qatar, Syrian Arab Republic, the Dem. People's Rep. of Korea, Senegal, Singapore, Somalia, Swaziland, Tanzania, Chad, Togo, Tunisia and Yemen, the band 8 500-8 750 MHz is also allocated to the fixed and mobile services on a primary basis. (WRC-03)
- **5.469** Additional allocation: in Armenia, Azerbaijan, Belarus, the Russian Federation, Georgia, Hungary, Lithuania, Moldova, Mongolia, Uzbekistan, Poland, Kyrgyzstan, the Czech Rep., Romania, Tajikistan, Turkmenistan and Ukraine, the band 8 500-8 750 MHz is also allocated to the land mobile and radionavigation services on a primary basis. (WRC-03)
- **5.469A** In the band 8 550-8 650 MHz, stations in the Earth exploration-satellite service (active) and space research service (active) shall not cause harmful interference to, or constrain the use and development of, stations of the radiolocation service. (WRC-97)
- **5.470** The use of the band 8750-8850 MHz by the aeronautical radionavigation service is limited to airborne Doppler navigation aids on a centre frequency of 8 800 MHz.
- **5.471** Additional allocation: in Algeria, Germany, Bahrain, Belgium, China, the United Arab Emirates, France, Greece, Indonesia, Iran (Islamic Republic of), the Libyan Arab Jamahiriya, the Netherlands, Qatar and Sudan, the bands 8 825-8 850 MHz and 9 000-9 200 MHz are also allocated to the maritime radionavigation service, on a primary basis, for use by shore-based radars only.
- **5.472** In the bands 8 850-9 000 MHz and 9 200-9 225 MHz, the maritime radionavigation service is limited to shore-based radars.
- **5.473** Additional allocation: in Armenia, Austria, Azerbaijan, Belarus, Bulgaria, Cuba, the Russian Federation, Georgia, Hungary, Moldova, Mongolia, Uzbekistan, Poland, Kyrgyzstan, Romania, Tajikistan, Turkmenistan and Ukraine, the bands 8 850-9 000 MHz and 9 200-9 300 MHz are also allocated to the radionavigation service on a primary basis. (WRC-03)
- **5.474** In the band 9 200-9 500 MHz, search and rescue transponders (SART) may be used, having due regard to the appropriate ITU-R Recommendation (see also Article **31**).
- 5.475 The use of the band 9 300-9 500 MHz by the aeronautical radionavigation service is limited to airborne weather radars and ground-based radars. In addition, ground-based radar beacons in the aeronautical radionavigation service are permitted in the band 9 300-9 320 MHz on condition that harmful interference is not caused to the maritime radionavigation service. In the band 9 300-9 500 MHz, ground-based radars used for meteorological purposes have priority over other radiolocation devices.
- **5.476** In the band 9 300-9 320 MHz in the radionavigation service, the use of shipborne radars, other than those existing on 1 January 1976, is not permitted until 1 January 2001.
- **5.476A** In the band 9 500-9 800 MHz, stations in the Earth exploration-satellite service (active) and space research service (active) shall not cause harmful interference to, or constrain the use and development of, stations of the radionavigation and radiolocation services. (WRC-97)
- 5.477 Different category of service: in Algeria, Saudi Arabia, Bahrain, Bangladesh, Brunei Darussalam, Cameroon, Egypt, the United Arab Emirates, Eritrea, Ethiopia, Guyana, India, Indonesia, Iran (Islamic Republic of), Iraq, Jamaica, Japan, Jordan, Kuwait, Lebanon, Liberia, Malaysia, Nigeria, Oman, Pakistan, Qatar, the Dem. People's Rep. of Korea, Singapore, Somalia, Sudan, Trinidad and Tobago, and Yemen, the allocation of the band 9 800-10 000 MHz to the fixed service is on a primary basis (see No. 5.33). (WRC-03)
- **5.478** *Additional allocation:* in Azerbaijan, Bulgaria, Mongolia, Kyrgyzstan, Romania, Turkmenistan and Ukraine, the band 9 800-10 000 MHz is also allocated to the radionavigation service on a primary basis. (WRC-03)
- **5.479** The band 9 975-10 025 MHz is also allocated to the meteorological-satellite service on a secondary basis for use by weather radars.

10-11.7 GHz

Allocation to services			
Region 1	Region 2	Region 3	
10-10.45	10-10.45	10-10.45	
FIXED	RADIOLOCATION	FIXED	
MOBILE	Amateur	MOBILE	
RADIOLOCATION		RADIOLOCATION	
Amateur		Amateur	
5.479	5.479 5.480	5.479	
10.45-10.5	RADIOLOCATION		
	Amateur		
	Amateur-satellite		
	5.481		
10.5-10.55	10.5-10.55		
FIXED	FIXED		
MOBILE	MOBILE		
Radiolocation	RADIOLOCATION		
10.55-10.6	FIXED		
	MOBILE except aeronautical mobile		
	Radiolocation		
10.6-10.68	EARTH EXPLORATION-SATELLITE (passive)		
	FIXED		
	MOBILE except aeronautical mobile		
	RADIO ASTRONOMY		
	SPACE RESEARCH (passive)		
	Radiolocation		
	5.149 5.482		
10.68-10.7	EARTH EXPLORATION-SATELLITE (passive)		
	RADIO ASTRONOMY		
	SPACE RESEARCH (passive)		
	5.340 5.483		
10.7-11.7	10.7-11.7	10.7-11.7	
FIXED	FIXED	FIXED	
FIXED-SATELLITE (space-to-Earth) 5.441 5.484A (Forth to space) 5.484	FIXED-SATELLITE (space-to-Earth) 5.441 5.484A	FIXED-SATELLITE (space-to-Earth) 5.441 5.484A	
(Earth-to-space) 5.484  MOBILE except aeronautical mobile	MOBILE except aeronautical mobile	MOBILE except aeronautical mobile	

- **5.480** *Additional allocation:* in Argentina, Brazil, Chile, Costa Rica, Cuba, El Salvador, Ecuador, Guatemala, Honduras, Mexico, Paraguay, Peru, Uruguay and Venezuela, the band 10-10.45 GHz is also allocated to the fixed and mobile services on a primary basis. (WRC-2000)
- **5.481** *Additional allocation:* in Germany, Angola, Brazil, China, Costa Rica, Côte d'Ivoire, El Salvador, Ecuador, Spain, Guatemala, Hungary, Japan, Kenya, Morocco, Nigeria, Oman, Uzbekistan, Paraguay, Peru, the Dem. People's Rep. of Korea, Tanzania, Thailand and Uruguay, the band 10.45-10.5 GHz is also allocated to the fixed and mobile services on a primary basis. (WRC-03)
- 5.482 In the band 10.6-10.68 GHz, stations of the fixed and mobile, except aeronautical mobile, services shall be limited to a maximum equivalent isotropically radiated power of 40 dBW and the power delivered to the antenna shall not exceed –3 dBW. These limits may be exceeded subject to agreement obtained under No. 9.21. However, in Saudi Arabia, Armenia, Azerbaijan, Bahrain, Bangladesh, Belarus, China, the United Arab Emirates, Georgia, India, Indonesia, Iran (Islamic Republic of), Iraq, Japan, Kazakhstan, Kuwait, Latvia, Lebanon, Moldova, Nigeria, Pakistan, the Philippines, Qatar, the Syrian Arab Republic, Tajikistan and Turkmenistan, the restrictions on the fixed and mobile, except aeronautical mobile, services are not applicable. (WRC-03)
- 5.483 Additional allocation: in Saudi Arabia, Armenia, Azerbaijan, Bahrain, Belarus, Bosnia and Herzegovina, China, Colombia, Korea (Rep. of), Costa Rica, Egypt, the United Arab Emirates, Georgia, Iran (Islamic Republic of), Iraq, Israel, Jordan, Kazakhstan, Kuwait, Lebanon, Mongolia, Uzbekistan, Qatar, Kyrgyzstan, the Dem. People's Rep. of Korea, Romania, Serbia and Montenegro, Tajikistan, Turkmenistan and Yemen, the band 10.68-10.7 GHz is also allocated to the fixed and mobile, except aeronautical mobile, services on a primary basis. Such use is limited to equipment in operation by 1 January 1985. (WRC-03)
- **5.484** In Region 1, the use of the band 10.7-11.7 GHz by the fixed-satellite service (Earth-to-space) is limited to feeder links for the broadcasting-satellite service.
- 5.484A The use of the bands 10.95-11.2 GHz (space-to-Earth), 11.45-11.7 GHz (space-to-Earth), 11.7-12.2 GHz (space-to-Earth) in Region 2, 12.2-12.75 GHz (space-to-Earth) in Region 3, 12.5-12.75 GHz (space-to-Earth) in Region 1, 13.75-14.5 GHz (Earth-to-space), 17.8-18.6 GHz (space-to-Earth), 19.7-20.2 GHz (space-to-Earth), 27.5-28.6 GHz (Earth-to-space), 29.5-30 GHz (Earth-to-space) by a non-geostationary-satellite system in the fixed-satellite service is subject to application of the provisions of No. 9.12 for coordination with other non-geostationary-satellite systems in the fixed-satellite service shall not claim protection from geostationary-satellite networks in the fixed-satellite service operating in accordance with the Radio Regulations, irrespective of the dates of receipt by the Bureau of the complete coordination or notification information, as appropriate, for the non-geostationary-satellite systems in the fixed-satellite service and of the complete coordination or notification information, as appropriate, for the geostationary-satellite networks, and No. 5.43A does not apply. Non-geostationary-satellite systems in the fixed-satellite service in the above bands shall be operated in such a way that any unacceptable interference that may occur during their operation shall be rapidly eliminated. (WRC-2000)

# 11.7-14 GHz

Allocation to services		
Region 1	Region 2	Region 3
11.7-12.5 FIXED BROADCASTING	11.7-12.1 FIXED 5.486 FIXED-SATELLITE	FIXED MOBILE except aeronautical
BROADCASTING-SATELLITE MOBILE except aeronautical mobile	(space-to-Earth) 5.484A  Mobile except aeronautical mobile 5.485 5.488  12.1-12.2  FIXED-SATELLITE	mobile BROADCASTING BROADCASTING-SATELLITE
	(space-to-Earth) 5.484A 5.485 5.488 5.489 12.2-12.7	5.487 5.487A 5.492 12.2-12.5
5.487 5.487A 5.492	FIXED  MOBILE except aeronautical mobile  BROADCASTING  BROADCASTING-SATELLITE	FIXED FIXED-SATELLITE (space-to-Earth) MOBILE except aeronautical mobile BROADCASTING 5.484A 5.487
12.5-12.75	5.487A 5.488 5.490 5.492	12.5-12.75
FIXED-SATELLITE (space-to-Earth) 5.484A (Earth-to-space)	12.7-12.75 FIXED FIXED-SATELLITE (Earth-to-space) MOBILE except aeronautical	FIXED FIXED-SATELLITE (space-to-Earth) 5.484A MOBILE except aeronautical mobile
5.494 5.495 5.496	mobile	BROADCASTING- SATELLITE 5.493
12.75-13.25  FIXED  FIXED-SATELLITE (Earth-to-space) 5.441  MOBILE  Space research (deep space) (space-to-Earth)		
13.25-13.4	EARTH EXPLORATION-SATELLITE (active) AERONAUTICAL RADIONAVIGATION 5.497 SPACE RESEARCH (active) 5.498A 5.499	
13.4-13.75	EARTH EXPLORATION-SATELLITE (active) RADIOLOCATION SPACE RESEARCH 5.501A Standard frequency and time signal-satellite (Earth-to-space) 5.499 5.500 5.501 5.501B	
13.75-14	FIXED-SATELLITE (Earth-to-space) 5.484A  RADIOLOCATION  Earth exploration-satellite  Standard frequency and time signal-satellite (Earth-to-space)  Space research  5.499 5.500 5.501 5.502 5.503	

- 5.485 In Region 2, in the band 11.7-12.2 GHz, transponders on space stations in the fixed-satellite service may be used additionally for transmissions in the broadcasting-satellite service, provided that such transmissions do not have a maximum e.i.r.p. greater than 53 dBW per television channel and do not cause greater interference or require more protection from interference than the coordinated fixed-satellite service frequency assignments. With respect to the space services, this band shall be used principally for the fixed-satellite service.
- **5.486** *Different category of service:* in Mexico and the United States, the allocation of the band 11.7-12.1 GHz to the fixed service is on a secondary basis (see No. **5.32**).
- 5.487 In the band 11.7-12.5 GHz in Regions 1 and 3, the fixed, fixed-satellite, mobile, except aeronautical mobile, and broadcasting services, in accordance with their respective allocations, shall not cause harmful interference to, or claim protection from, broadcasting-satellite stations operating in accordance with the Regions 1 and 3 Plan in Appendix 30. (WRC-03)
- **5.487A** Additional allocation: in Region 1, the band 11.7-12.5 GHz, in Region 2, the band 12.2-12.7 GHz and, in Region 3, the band 11.7-12.2 GHz, are also allocated to the fixed-satellite service (space-to-Earth) on a primary basis, limited to non-geostationary systems and subject to application of the provisions of No. **9.12** for coordination with other non-geostationary-satellite systems in the fixed-satellite service. Non-geostationary-satellite systems in the fixed-satellite service operating in accordance with the Radio Regulations, irrespective of the dates of receipt by the Bureau of the complete coordination or notification information, as appropriate, for the non-geostationary-satellite systems in the fixed-satellite service and of the complete coordination or notification information, as appropriate, for the geostationary-satellite networks, and No. **5.43A** does not apply. Non-geostationary-satellite systems in the fixed-satellite service in the above bands shall be operated in such a way that any unacceptable interference that may occur during their operation shall be rapidly eliminated. (WRC-03)
- 5.488 The use of the band 11.7-12.2 GHz by geostationary-satellite networks in the fixed-satellite service in Region 2 is subject to application of the provisions of No. 9.14 for coordination with stations of terrestrial services in Regions 1, 2 and 3. For the use of the band 12.2-12.7 GHz by the broadcasting-satellite service in Region 2, see Appendix 30. (WRC-03)
- **5.489** *Additional allocation:* in Peru, the band 12.1-12.2 GHz is also allocated to the fixed service on a primary basis.
- **5.490** In Region 2, in the band 12.2-12.7 GHz, existing and future terrestrial radiocommunication services shall not cause harmful interference to the space services operating in conformity with the broadcasting-satellite Plan for Region 2 contained in Appendix **30**.
- **5.491** (SUP WRC-03)
- 5.492 Assignments to stations of the broadcasting-satellite service which are in conformity with the appropriate regional Plan or included in the Regions 1 and 3 List in Appendix 30 may also be used for transmissions in the fixed-satellite service (space-to-Earth), provided that such transmissions do not cause more interference, or require more protection from interference, than the broadcasting-satellite service transmissions operating in conformity with the Plan or the List, as appropriate. (WRC-2000)
- 5.493 The broadcasting-satellite service in the band 12.5-12.75 GHz in Region 3 is limited to a power flux-density not exceeding  $-111 \, dB(W/(m^2 \cdot 27 \, MHz))$  for all conditions and for all methods of modulation at the edge of the service area. (WRC-97)
- **5.494** Additional allocation: in Algeria, Angola, Saudi Arabia, Bahrain, Cameroon, the Central African Rep., Congo (Rep. of the), Côte d'Ivoire, Egypt, the United Arab Emirates, Eritrea, Ethiopia, Gabon, Ghana, Guinea, Iraq, Israel, the Libyan Arab Jamahiriya, Jordan, Kuwait, Lebanon, Madagascar, Mali, Morocco, Mongolia, Nigeria, Qatar, the Syrian Arab Republic, the Dem. Rep. of the Congo, Somalia, Sudan, Chad, Togo and Yemen, the band 12.5-12.75 GHz is also allocated to the fixed and mobile, except aeronautical mobile, services on a primary basis. (WRC-03)
- **5.495** Additional allocation: in Bosnia and Herzegovina, Croatia, France, Greece, Liechtenstein, Monaco, Uganda, Portugal, Romania, Serbia and Montenegro, Slovenia, Switzerland, Tanzania and Tunisia, the band 12.5-12.75 GHz is also allocated to the fixed and mobile, except aeronautical mobile, services on a secondary basis. (WRC-03)

- **5.496** Additional allocation: in Austria, Azerbaijan, Kyrgyzstan and Turkmenistan, the band 12.5-12.75 GHz is also allocated to the fixed service and the mobile, except aeronautical mobile, service on a primary basis. However, stations in these services shall not cause harmful interference to fixed-satellite service earth stations of countries in Region 1 other than those listed in this footnote. Coordination of these earth stations is not required with stations of the fixed and mobile services of the countries listed in this footnote. The power flux-density limit at the Earth's surface given in Table **21-4** of Article **21**, for the fixed-satellite service shall apply on the territory of the countries listed in this footnote. (WRC-2000)
- **5.497** The use of the band 13.25-13.4 GHz by the aeronautical radionavigation service is limited to Doppler navigation aids.
- **5.498** (SUP WRC-97)
- **5.498A** The Earth exploration-satellite (active) and space research (active) services operating in the band 13.25-13.4 GHz shall not cause harmful interference to, or constrain the use and development of, the aeronautical radionavigation service. (WRC-97)
- **5.499** *Additional allocation:* in Bangladesh, India and Pakistan, the band 13.25-14 GHz is also allocated to the fixed service on a primary basis.
- 5.500 Additional allocation: in Algeria, Angola, Saudi Arabia, Bahrain, Brunei Darussalam, Cameroon, Egypt, the United Arab Emirates, Gabon, Indonesia, Iran (Islamic Republic of), Iraq, Israel, Jordan, Kuwait, Lebanon, Madagascar, Malaysia, Mali, Malta, Morocco, Mauritania, Nigeria, Pakistan, Qatar, the Syrian Arab Republic, Singapore, Sudan, Chad and Tunisia, the band 13.4-14 GHz is also allocated to the fixed and mobile services on a primary basis. (WRC-03)
- **5.501** *Additional allocation:* in Azerbaijan, Hungary, Japan, Mongolia, Kyrgyzstan, Romania, the United Kingdom and Turkmenistan, the band 13.4-14 GHz is also allocated to the radionavigation service on a primary basis. (WRC-03)
- **5.501A** The allocation of the band 13.4-13.75 GHz to the space research service on a primary basis is limited to active spaceborne sensors. Other uses of the band by the space research service are on a secondary basis. (WRC-97)
- **5.501B** In the band 13.4-13.75 GHz, the Earth exploration-satellite (active) and space research (active) services shall not cause harmful interference to, or constrain the use and development of, the radiolocation service. (WRC-97)
- 5.502 In the band 13.75-14 GHz, an earth station of a geostationary fixed-satellite service network shall have a minimum antenna diameter of 1.2 m and an earth station of a non-geostationary fixed-satellite service system shall have a minimum antenna diameter of 4.5 m. In addition, the e.i.r.p., averaged over one second, radiated by a station in the radiolocation or radionavigation services shall not exceed 59 dBW for elevation angles above 2° and 65 dBW at lower angles. Before an administration brings into use an earth station in a geostationary-satellite network in the fixed-satellite service in this band with an antenna size smaller than 4.5 m, it shall ensure that the power flux-density produced by this earth station does not exceed:
  - 115 dB(W/(m<sup>2</sup> · 10 MHz)) for more than 1% of the time produced at 36 m above sea level at the low water mark, as officially recognized by the coastal State;
  - 115 dB(W/(m² · 10 MHz)) for more than 1% of the time produced 3 m above ground at the border of the territory of an administration deploying or planning to deploy land mobile radars in this band, unless prior agreement has been obtained.

For earth stations within the fixed-satellite service having an antenna diameter greater than or equal to 4.5 m, the e.i.r.p. of any emission should be at least 68 dBW and should not exceed 85 dBW. (WRC-03)

- **5.503** In the band 13.75-14 GHz, geostationary space stations in the space research service for which information for advance publication has been received by the Bureau prior to 31 January 1992 shall operate on an equal basis with stations in the fixed-satellite service; after that date, new geostationary space stations in the space research service will operate on a secondary basis. Until those geostationary space stations in the space research service for which information for advance publication has been received by the Bureau prior to 31 January 1992 cease to operate in this band:
  - in the band 13.77-13.78 GHz, the e.i.r.p. density of emissions from any earth station in the fixed-satellite service operating with a space station in geostationary-satellite orbit shall not exceed:
    - i) 4.7D + 28 dB(W/40 kHz), where *D* is the fixed-satellite service earth station antenna diameter (m) for antenna diameters equal to or greater than 1.2 m and less than 4.5 m;
    - ii)  $49.2 + 20 \log(D/4.5) dB(W/40 \text{ kHz})$ , where *D* is the fixed-satellite service earth station antenna diameter (m) for antenna diameters equal to or greater than 4.5 m and less than 31.9 m;
    - iii) 66.2 dB(W/40 kHz) for any fixed-satellite service earth station for antenna diameters (m) equal to or greater than 31.9 m;
    - iv) 56.2 dB(W/4 kHz) for narrow-band (less than 40 kHz of necessary bandwidth) fixed-satellite service earth station emissions from any fixed-satellite service earth station having an antenna diameter of 4.5 m or greater;
  - the e.i.r.p. density of emissions from any earth station in the fixed-satellite service operating with a space station in non-geostationary-satellite orbit shall not exceed 51 dBW in the 6 MHz band from 13.772 to 13.778 GHz.

Automatic power control may be used to increase the e.i.r.p. density in these frequency ranges to compensate for rain attenuation, to the extent that the power flux-density at the fixed-satellite service space station does not exceed the value resulting from use by an earth station of an e.i.r.p. meeting the above limits in clear-sky conditions. (WRC-03)

**5.503A** (SUP - WRC-03)

# 14-15.4 GHz

	Allocation to services	
Region 1	Region 2	Region 3
14-14.25	FIXED-SATELLITE (Earth-to-space) 5.457A 5.457B 5.484A 5.506 5.506B  RADIONAVIGATION 5.504  Mobile-satellite (Earth-to-space) 5.504C 5.506A  Space research	
14.25-14.3	5.504A 5.505  FIXED-SATELLITE (Earth-to-space) 5.457A 5.457B 5.484A 5.506 5.506B  RADIONAVIGATION 5.504  Mobile-satellite (Earth-to-space) 5.506A 5.508A  Space research 5.504A 5.505 5.508 5.509	
14.3-14.4  FIXED  FIXED-SATELLITE  (Earth-to-space) 5.457A 5.457B 5.484A 5.506 5.506B  MOBILE except aeronautical mobile  Mobile-satellite (Earth-to-space) 5.506A 5.509A	14.3-14.4  FIXED-SATELLITE (Earth-to-space) 5.457A 5.484A 5.506 5.506B  Mobile-satellite (Earth-to-space) 5.506A  Radionavigation-satellite	14.3-14.4 FIXED FIXED-SATELLITE (Earth-to-space) 5.457A 5.484A 5.506 5.506B MOBILE except aeronautical mobile Mobile-satellite (Earth-to-space) 5.506A 5.509A
Radionavigation-satellite 5.504A	5.504A	Radionavigation-satellite 5.504A
14.4-14.47	FIXED FIXED-SATELLITE (Earth-to-space) 5.506 5.506B MOBILE except aeronautical mobile Mobile-satellite (Earth-to-space) 5.50 Space research (space-to-Earth) 5.504A	
14.47-14.5	FIXED  FIXED-SATELLITE (Earth-to-space) 5.457A 5.457B 5.484A 5.506 5.506B  MOBILE except aeronautical mobile  Mobile-satellite (Earth-to-space) 5.504B 5.506A 5.509A  Radio astronomy 5.149 5.504A	
14.5-14.8	FIXED FIXED-SATELLITE (Earth-to-space) 5.510 MOBILE Space research	
14.8-15.35	FIXED MOBILE Space research 5.339	
15.35-15.4	EARTH EXPLORATION-SATELLITE (passive) RADIO ASTRONOMY SPACE RESEARCH (passive) 5.340 5.511	

- **5.504** The use of the band 14-14.3 GHz by the radionavigation service shall be such as to provide sufficient protection to space stations of the fixed-satellite service.
- **5.504A** In the band 14-14.5 GHz, aircraft earth stations in the secondary aeronautical mobile-satellite service may also communicate with space stations in the fixed-satellite service. The provisions of Nos. **5.29**, **5.30** and **5.31** apply. (WRC-03)
- **5.504B** Aircraft earth stations operating in the aeronautical mobile-satellite service in the band 14-14.5 GHz shall comply with the provisions of Annex 1, Part C of Recommendation ITU-R M.1643, with respect to any radio astronomy station performing observations in the 14.47-14.5 GHz band located on the territory of Spain, France, India, Italy, the United Kingdom and South Africa. (WRC-03)
- **5.504C** In the band 14-14.25 GHz, the power flux-density produced on the territory of the countries of Saudi Arabia, Botswana, Côte d'Ivoire, Egypt, Guinea, India, Iran (Islamic Republic of), Kuwait, Lesotho, Nigeria, Oman, the Syrian Arab Republic and Tunisia by any aircraft earth station in the aeronautical mobile-satellite service shall not exceed the limits given in Annex 1, Part B of Recommendation ITU-R M.1643, unless otherwise specifically agreed by the affected administration(s). The provisions of this footnote in no way derogate the obligations of the aeronautical mobile-satellite service to operate as a secondary service in accordance with No. **5.29**. (WRC-03)
- **5.505** *Additional allocation:* in Algeria, Angola, Saudi Arabia, Bahrain, Bangladesh, Botswana, Brunei Darussalam, Cameroon, China, Congo (Rep. of the), Korea (Rep. of), Egypt, the United Arab Emirates, Gabon, Guatemala, Guinea, India, Indonesia, Iran (Islamic Republic of), Iraq, Israel, Japan, Jordan, Kuwait, Lesotho, Lebanon, Malaysia, Mali, Morocco, Mauritania, Oman, Pakistan, the Philippines, Qatar, the Syrian Arab Republic, the Dem. People's Rep. of Korea, Singapore, Somalia, Sudan, Swaziland, Tanzania, Chad and Yemen, the band 14-14.3 GHz is also allocated to the fixed service on a primary basis. (WRC-03)
- **5.506** The band 14-14.5 GHz may be used, within the fixed-satellite service (Earth-to-space), for feeder links for the broadcasting-satellite service, subject to coordination with other networks in the fixed-satellite service. Such use of feeder links is reserved for countries outside Europe.
- **5.506A** In the band 14-14.5 GHz, ship earth stations with an e.i.r.p. greater than 21 dBW shall operate under the same conditions as earth stations located on board vessels, as provided in Resolution **902** (WRC-03). This footnote shall not apply to ship earth stations for which the complete Appendix **4** information has been received by the Bureau prior to 5 July 2003. (WRC-03)
- **5.506B** Earth stations located on board vessels communicating with space stations in the fixed-satellite service may operate in the frequency band 14-14.5 GHz without the need for prior agreement from Cyprus, Greece and Malta, within the minimum distance given in Resolution **902 (WRC-03)** from these countries. (WRC-03)
- **5.507** Not used.
- **5.508** *Additional allocation:* in Germany, Bosnia and Herzegovina, France, Italy, Libyan Arab Jamahiriya, The Former Yugoslav Rep. of Macedonia, the United Kingdom, Serbia and Montenegro and Slovenia, the band 14.25-14.3 GHz is also allocated to the fixed service on a primary basis. (WRC-03)
- **5.508A** In the band 14.25-14.3 GHz, the power flux-density produced on the territory of the countries of Saudi Arabia, Botswana, China, Côte d'Ivoire, Egypt, France, Guinea, India, Iran (Islamic Republic of), Italy, Kuwait, Lesotho, Nigeria, Oman, the Syrian Arab Republic, the United Kingdom and Tunisia by any aircraft earth station in the aeronautical mobile-satellite service shall not exceed the limits given in Annex 1, Part B of Recommendation ITU-R M.1643, unless otherwise specifically agreed by the affected administration(s). The provisions of this footnote in no way derogate the obligations of the aeronautical mobile-satellite service to operate as a secondary service in accordance with No. **5.29**. (WRC-03)
- **5.509** Additional allocation: in Japan the band 14.25-14.3 GHz is also allocated to the mobile, except aeronautical mobile, service on a primary basis. (WRC-2000)

- **5.509A** In the band 14.3-14.5 GHz, the power flux-density produced on the territory of the countries of Saudi Arabia, Botswana, Cameroon, China, Côte d'Ivoire, Egypt, France, Gabon, Guinea, India, Iran (Islamic Republic of), Italy, Kuwait, Lesotho, Morocco, Nigeria, Oman, the Syrian Arab Republic, the United Kingdom, Sri Lanka, Tunisia and Viet Nam by any aircraft earth station in the aeronautical mobile-satellite service shall not exceed the limits given in Annex 1, Part B of Recommendation ITU-R M.1643, unless otherwise specifically agreed by the affected administration(s). The provisions of this footnote in no way derogate the obligations of the aeronautical mobile-satellite service to operate as a secondary service in accordance with No. **5.29**. (WRC-03)
- **5.510** The use of the band 14.5-14.8 GHz by the fixed-satellite service (Earth-to-space) is limited to feeder links for the broadcasting-satellite service. This use is reserved for countries outside Europe.
- **5.511** Additional allocation: in Saudi Arabia, Bahrain, Bosnia and Herzegovina, Cameroon, Egypt, the United Arab Emirates, Guinea, Iran (Islamic Republic of), Iraq, Israel, the Libyan Arab Jamahiriya, Kuwait, Lebanon, Pakistan, Qatar, Serbia and Montenegro, the Syrian Arab Republic, Slovenia and Somalia, the band 15.35-15.4 GHz is also allocated to the fixed and mobile services on a secondary basis. (WRC-97)

# 15.4-18.4 GHz

Allocation to services		
Region 1 Region 2 Region 3		
15.4-15.43	AERONAUTICAL RADIONAVIGATION	
	5.511D	
15.43-15.63	FIXED-SATELLITE (Earth-to-space)	5.511A
	AERONAUTICAL RADIONAVIGA	TION
	5.511C	
15.63-15.7	AERONAUTICAL RADIONAVIGA	TION
	5.511D	
15.7-16.6	RADIOLOCATION	
	5.512 5.513	
16.6-17.1	RADIOLOCATION	
	Space research (deep space) (Earth-to	-space)
	5.512 5.513	
17.1-17.2	RADIOLOCATION	
	5.512 5.513	
17.2-17.3	EARTH EXPLORATION-SATELLI	ΓE (active)
	RADIOLOCATION	
	SPACE RESEARCH (active)	
	5.512 5.513 5.513A	
17.3-17.7	17.3-17.7	17.3-17.7
FIXED-SATELLITE	FIXED-SATELLITE	FIXED-SATELLITE
(Earth-to-space) 5.516 (space-to-Earth) 5.516A 5.516B	(Earth-to-space) 5.516	(Earth-to-space) 5.516
Radiolocation	BROADCASTING-SATELLITE	Radiolocation
	Radiolocation	5 5 1 4
5.514	5.514 5.515 5.517	5.514
17.7-18.1	17.7-17.8	17.7-18.1
FIXED	FIXED	FIXED
FIXED-SATELLITE (space-to-Earth) 5.484A	FIXED-SATELLITE (space-to-Earth)	FIXED-SATELLITE (space-to-Earth) 5.484A
(Earth-to-space) 5.516	(Earth-to-space) 5.516	(Earth-to-space) 5.516
MOBILE	BROADCASTING-SATELLITE	MOBILE
	Mobile 5.518	
	5.515 5.517	
	17.8-18.1	_
	FIXED	
	FIXED-SATELLITE	
	(space-to-Earth) 5.484A	
	(Earth-to-space) 5.516	
	MOBILE	
18.1-18.4	FIXED	
	FIXED-SATELLITE (space-to-Earth)	5.484A 5.516B
	(Earth-to-space) 5.520 MOBILE	
	5.519 5.521	

5.511A The band 15.43-15.63 GHz is also allocated to the fixed-satellite service (space-to-Earth) on a primary basis. Use of the band 15.43-15.63 GHz by the fixed-satellite service (space-to-Earth and Earth-to-space) is limited to feeder links of non-geostationary systems in the mobile-satellite service, subject to coordination under No. 9.11A. The use of the frequency band 15.43-15.63 GHz by the fixed-satellite service (space-to-Earth) is limited to feeder links of non-geostationary systems in the mobile-satellite service for which advance publication information has been received by the Bureau prior to 2 June 2000. In the space-to-Earth direction, the minimum earth station elevation angle above and gain towards the local horizontal plane and the minimum coordination distances to protect an earth station from harmful interference shall be in accordance with Recommendation ITU-R S.1341. In order to protect the radio astronomy service in the band 15.35-15.4 GHz, the aggregate power flux-density radiated in the 15.35-15.4 GHz band by all the space stations within any feeder-link of a non-geostationary system in the mobile-satellite service (space-to-Earth) operating in the 15.43-15.63 GHz band shall not exceed the level of -156 dB(W/m²) in a 50 MHz bandwidth, into any radio astronomy observatory site for more than 2% of the time. (WRC-2000)

#### **5.511B** (SUP - WRC-97)

- **5.511C** Stations operating in the aeronautical radionavigation service shall limit the effective e.i.r.p. in accordance with Recommendation ITU-R S.1340. The minimum coordination distance required to protect the aeronautical radionavigation stations (No. **4.10** applies) from harmful interference from feeder-link earth stations and the maximum e.i.r.p. transmitted towards the local horizontal plane by a feeder-link earth station shall be in accordance with Recommendation ITU-R S.1340. (WRC-97)
- **5.511D** Fixed-satellite service systems for which complete information for advance publication has been received by the Bureau by 21 November 1997 may operate in the bands 15.4-15.43 GHz and 15.63-15.7 GHz in the space-to-Earth direction and 15.63-15.65 GHz in the Earth-to-space direction. In the bands 15.4-15.43 GHz and 15.65-15.7 GHz, emissions from a non-geostationary space station shall not exceed the power flux-density limits at the Earth's surface of  $-146 \, \text{dB}(\text{W}/(\text{m}^2 \cdot \text{MHz}))$  for any angle of arrival. In the band 15.63-15.65 GHz, where an administration plans emissions from a non-geostationary space station that exceed  $-146 \, \text{dB}(\text{W}/(\text{m}^2 \cdot \text{MHz}))$  for any angle of arrival, it shall coordinate under No. **9.11A** with the affected administrations. Stations in the fixed-satellite service operating in the band 15.63-15.65 GHz in the Earth-to-space direction shall not cause harmful interference to stations in the aeronautical radionavigation service (No. **4.10** applies). (WRC-97)
- 5.512 Additional allocation: in Algeria, Angola, Saudi Arabia, Austria, Bahrain, Bangladesh, Bosnia and Herzegovina, Brunei Darussalam, Cameroon, Congo (Rep. of the), Costa Rica, Egypt, El Salvador, the United Arab Emirates, Eritrea, Finland, Guatemala, India, Indonesia, Iran (Islamic Republic of), the Libyan Arab Jamahiriya, Jordan, Kenya, Kuwait, Malaysia, Mali, Morocco, Mauritania, Mozambique, Nepal, Nicaragua, Oman, Pakistan, Qatar, Serbia and Montenegro, Singapore, Slovenia, Somalia, Sudan, Swaziland, Tanzania, Chad, Togo and Yemen, the band 15.7-17.3 GHz is also allocated to the fixed and mobile services on a primary basis. (WRC-03)
- **5.513** Additional allocation: in Israel, the band 15.7-17.3 GHz is also allocated to the fixed and mobile services on a primary basis. These services shall not claim protection from or cause harmful interference to services operating in accordance with the Table in countries other than those included in No. **5.512**.
- **5.513A** Spaceborne active sensors operating in the band 17.2-17.3 GHz shall not cause harmful interference to, or constrain the development of, the radiolocation and other services allocated on a primary basis. (WRC-97)
- 5.514 Additional allocation: in Algeria, Angola, Saudi Arabia, Austria, Bahrain, Bangladesh, Bosnia and Herzegovina, Cameroon, Costa Rica, El Salvador, the United Arab Emirates, Finland, Guatemala, India, Iran (Islamic Republic of), Iraq, Israel, Italy, the Libyan Arab Jamahiriya, Japan, Jordan, Kuwait, Lithuania, Nepal, Nicaragua, Nigeria, Oman, Uzbekistan, Pakistan, Qatar, Kyrgyzstan, Serbia and Montenegro, Slovenia and Sudan, the band 17.3-17.7 GHz is also allocated to the fixed and mobile services on a secondary basis. The power limits given in Nos. 21.3 and 21.5 shall apply. (WRC-03)
- 5.515 In the band 17.3-17.8 GHz, sharing between the fixed-satellite service (Earth-to-space) and the broadcasting-satellite service shall also be in accordance with the provisions of § 1 of Annex 4 of Appendix 30A.

The use of the band 17.3-18.1 GHz by geostationary-satellite systems in the fixed-satellite service 5.516 (Earth-to-space) is limited to feeder links for the broadcasting-satellite service. The use of the band 17.3-17.8 GHz in Region 2 by systems in the fixed-satellite service (Earth-to-space) is limited to geostationary satellites. For the use of the band 17.3-17.8 GHz in Region 2 by feeder links for the broadcasting-satellite service in the band 12.2-12.7 GHz, see Article 11. The use of the bands 17.3-18.1 GHz (Earth-to-space) in Regions 1 and 3 and 17.8-18.1 GHz (Earth-to-space) in Region 2 by non-geostationary-satellite systems in the fixed-satellite service is subject to application of the provisions of No. 9.12 for coordination with other non-geostationary-satellite systems in the fixed-satellite service. Non-geostationary-satellite systems in the fixed-satellite service shall not claim protection from geostationary-satellite networks in the fixed-satellite service operating in accordance with the Radio Regulations, irrespective of the dates of receipt by the Bureau of the complete coordination or notification information, as appropriate, for the non-geostationary-satellite systems in the fixed-satellite service and of the complete coordination or notification information, as appropriate, for the geostationary-satellite networks, and No. 5.43A does not apply. Non-geostationary-satellite systems in the fixed-satellite service in the above bands shall be operated in such a way that any unacceptable interference that may occur during their operation shall be rapidly eliminated. (WRC-2000)

**5.516A** In the band 17.3-17.7 GHz, earth stations of the fixed-satellite service (space-to-Earth) in Region 1 shall not claim protection from the broadcasting-satellite service feeder-link earth stations operating under Appendix **30A**, nor put any limitations or restrictions on the locations of the broadcasting-satellite service feeder-link earth stations anywhere within the service area of the feeder link. (WRC-03)

**5.516B** The following bands are identified for use by high-density applications in the fixed-satellite service:

17.3-17.7 GHz	(space-to-Earth) in Region 1,
18.3-19.3 GHz	(space-to-Earth) in Region 2,
19.7-20.2 GHz	(space-to-Earth) in all Regions,
39.5-40 GHz	(space-to-Earth) in Region 1,
40-40.5 GHz	(space-to-Earth) in all Regions,
40.5-42 GHz	(space-to-Earth) in Region 2,
47.5-47.9 GHz	(space-to-Earth) in Region 1,
48.2-48.54 GHz	(space-to-Earth) in Region 1,
49.44-50.2 GHz	(space-to-Earth) in Region 1,
and	
27.5-27.82 GHz	(Earth-to-space) in Region 1,
28.35-28.45 GHz	(Earth-to-space) in Region 2,
28.45-28.94 GHz	(Earth-to-space) in all Regions,
28.94-29.1 GHz	(Earth-to-space) in Region 2 and 3,
29.25-29.46 GHz	(Earth-to-space) in Region 2,
29.46-30 GHz	(Earth-to-space) in all Regions,
48.2-50.2 GHz	(Earth-to-space) in Region 2.

This identification does not preclude the use of these bands by other fixed-satellite service applications or by other services to which these bands are allocated on a co-primary basis and does not establish priority in these Radio Regulations among users of the bands. Administrations should take this into account when considering regulatory provisions in relation to these bands. See Resolution **143 (WRC-03)**. (WRC-03)

5.517 In Region 2, the allocation to the broadcasting-satellite service in the band 17.3-17.8 GHz shall come into effect on 1 April 2007. After that date, use of the fixed-satellite (space-to-Earth) service in the band 17.7-17.8 GHz shall not claim protection from and shall not cause harmful interference to operating systems in the broadcasting-satellite service.

- **5.518** *Different category of service:* in Region 2, the allocation of the band 17.7-17.8 GHz to the mobile service is on a primary basis until 31 March 2007.
- **5.519** *Additional allocation:* the band 18.1-18.3 GHz is also allocated to the meteorological-satellite service (space-to-Earth) on a primary basis. Its use is limited to geostationary satellites and shall be in accordance with the provisions of Article **21**, Table **21-4**.
- **5.520** The use of the band 18.1-18.4 GHz by the fixed-satellite service (Earth-to-space) is limited to feeder links of geostationary-satellite systems in the broadcasting-satellite service. (WRC-2000)
- **5.521** Alternative allocation: in Germany, Denmark, the United Arab Emirates and Greece, the band 18.1-18.4 GHz is allocated to the fixed, fixed-satellite (space-to-Earth) and mobile services on a primary basis (see No. **5.33**). The provisions of No. **5.519** also apply. (WRC-03)

# 18.4-22 GHz

Allocation to services			
Region 1	Region 2 Region 3		
18.4-18.6	FIXED		
FIXED-SATELLITE (space-to-Earth) 5.484A 5.516B			
	MOBILE		
18.6-18.8	18.6-18.8	18.6-18.8	
EARTH EXPLORATION- SATELLITE (passive)	EARTH EXPLORATION- SATELLITE (passive)	EARTH EXPLORATION- SATELLITE (passive)	
FIXED	FIXED	FIXED	
FIXED-SATELLITE (space-to-Earth) 5.522B	FIXED-SATELLITE (space-to-Earth) 5.516B 5.522B	FIXED-SATELLITE (space-to-Earth) 5.522B	
MOBILE except aeronautical mobile	MOBILE except aeronautical mobile	MOBILE except aeronautical mobile	
Space research (passive) 5.522A 5.522C	SPACE RESEARCH (passive) 5.522A	Space research (passive) 5.522A	
	FIXED	3.322A	
	FIXED-SATELLITE (space-to-Earth) MOBILE	5.516.B 5.523A	
	FIXED  FIXED-SATELLITE (space-to-Earth) (Earth-to-space) 5.523B  5.523C 5.523D 5.523E		
	MOBILE		
19.7-20.1	19.7-20.1	19.7-20.1	
FIXED-SATELLITE	FIXED-SATELLITE	FIXED-SATELLITE	
(space-to-Earth) 5.484A 5.516B	(space-to-Earth) 5.484A 5.516B	(space-to-Earth) 5.484A 5.516B	
Mobile-satellite (space-to-Earth)	MOBILE-SATELLITE (space-to-Earth)	Mobile-satellite (space-to-Earth)	
5.524	5.524 5.525 5.526 5.527 5.528 5.529	5.524	
20.1-20.2	FIXED-SATELLITE (space-to-Earth)	5.484A 5.516B	
	MOBILE-SATELLITE (space-to-Eartl	h)	
	5.524 5.525 5.526 5.527 5.528		
20.2-21.2	FIXED-SATELLITE (space-to-Earth)		
	MOBILE-SATELLITE (space-to-Earth	h)	
	Standard frequency and time signal-sat	tellite (space-to-Earth)	
	5.524		
21.2-21.4	EARTH EXPLORATION-SATELLIT	E (passive)	
	FIXED		
	MOBILE		
	SPACE RESEARCH (passive)		
21.4-22	21.4-22	21.4-22	
FIXED	FIXED	FIXED	
MOBILE	MOBILE	MOBILE	
BROADCASTING-SATELLITE 5.347A 5.530		BROADCASTING-SATELLITE 5.347A 5.530	
		5.531	

- **5.522** (SUP WRC-2000)
- **5.522A** The emissions of the fixed service and the fixed-satellite service in the band 18.6-18.8 GHz are limited to the values given in Nos. **21.5A** and **21.16.2**, respectively. (WRC-2000)
- **5.522B** The use of the band 18.6-18.8 GHz by the fixed-satellite service is limited to geostationary systems and systems with an orbit of apogee greater than 20 000 km. (WRC-2000)
- **5.522C** In the band 18.6-18.8 GHz, in Algeria, Saudi Arabia, Bahrain, Egypt, the United Arab Emirates, the Libyan Arab Jamahiriya, Jordan, Lebanon, Morocco, Oman, Qatar, the Syrian Arab Republic, Tunisia and Yemen, fixed-service systems in operation at the date of entry into force of the Final Acts of WRC-2000 are not subject to the limits of No. **21.5A**. (WRC-2000)
- **5.523** (SUP WRC-2000)
- 5.523A The use of the bands 18.8-19.3 GHz (space-to-Earth) and 28.6-29.1 GHz (Earth-to-space) by geostationary and non-geostationary fixed-satellite service networks is subject to the application of the provisions of No. 9.11A and No. 22.2 does not apply. Administrations having geostationary-satellite networks under coordination prior to 18 November 1995 shall cooperate to the maximum extent possible to coordinate pursuant to No. 9.11A with non-geostationary-satellite networks for which notification information has been received by the Bureau prior to that date, with a view to reaching results acceptable to all the parties concerned. Non-geostationary-satellite networks shall not cause unacceptable interference to geostationary fixed-satellite service networks for which complete Appendix 4 notification information is considered as having been received by the Bureau prior to 18 November 1995. (WRC-97)
- **5.523B** The use of the band 19.3-19.6 GHz (Earth-to-space) by the fixed-satellite service is limited to feeder links for non-geostationary-satellite systems in the mobile-satellite service. Such use is subject to the application of the provisions of No. **9.11A**, and No. **22.2** does not apply.
- 5.523C No. 22.2 shall continue to apply in the bands 19.3-19.6 GHz and 29.1-29.4 GHz, between feeder links of non-geostationary mobile-satellite service networks and those fixed-satellite service networks for which complete Appendix 4 coordination information, or notification information, is considered as having been received by the Bureau prior to 18 November 1995. (WRC-97)
- 5.523D The use of the band 19.3-19.7 GHz (space-to-Earth) by geostationary fixed-satellite service systems and by feeder links for non-geostationary-satellite systems in the mobile-satellite service is subject to the application of the provisions of No. 9.11A, but not subject to the provisions of No. 22.2. The use of this band for other non-geostationary fixed-satellite service systems, or for the cases indicated in Nos. 5.523C and 5.523E, is not subject to the provisions of No. 9.11A and shall continue to be subject to Articles 9 (except No. 9.11A) and 11 procedures, and to the provisions of No. 22.2. (WRC-97)
- 5.523E No. 22.2 shall continue to apply in the bands 19.6-19.7 GHz and 29.4-29.5 GHz, between feeder links of non-geostationary mobile-satellite service networks and those fixed-satellite service networks for which complete Appendix 4 coordination information, or notification information, is considered as having been received by the Bureau by 21 November 1997. (WRC-97)
- 5.524 Additional allocation: in Afghanistan, Algeria, Angola, Saudi Arabia, Bahrain, Bangladesh, Brunei Darussalam, Cameroon, China, Congo (Rep. of the), Costa Rica, Egypt, the United Arab Emirates, Gabon, Guatemala, Guinea, India, Iran (Islamic Republic of), Iraq, Israel, Japan, Jordan, Kuwait, Lebanon, Malaysia, Mali, Morocco, Mauritania, Nepal, Nigeria, Oman, Pakistan, the Philippines, Qatar, the Syrian Arab Republic, the Dem. Rep. of the Congo, the Dem. People's Rep. of Korea, Singapore, Somalia, Sudan, Tanzania, Chad, Togo and Tunisia, the band 19.7-21.2 GHz is also allocated to the fixed and mobile services on a primary basis. This additional use shall not impose any limitation on the power flux-density of space stations in the fixed-satellite service in the band 19.7-21.2 GHz and of space stations in the mobile-satellite service in the band 19.7-20.2 GHz where the allocation to the mobile-satellite service is on a primary basis in the latter band. (WRC-2000)

- 5.525 In order to facilitate interregional coordination between networks in the mobile-satellite and fixed-satellite services, carriers in the mobile-satellite service that are most susceptible to interference shall, to the extent practicable, be located in the higher parts of the bands 19.7-20.2 GHz and 29.5-30 GHz.
- 5.526 In the bands 19.7-20.2 GHz and 29.5-30 GHz in Region 2, and in the bands 20.1-20.2 GHz and 29.9-30 GHz in Regions 1 and 3, networks which are both in the fixed-satellite service and in the mobile-satellite service may include links between earth stations at specified or unspecified points or while in motion, through one or more satellites for point-to-point and point-to-multipoint communications.
- **5.527** In the bands 19.7-20.2 GHz and 29.5-30 GHz, the provisions of No. **4.10** do not apply with respect to the mobile-satellite service.
- 5.528 The allocation to the mobile-satellite service is intended for use by networks which use narrow spotbeam antennas and other advanced technology at the space stations. Administrations operating systems in the mobile-satellite service in the band 19.7-20.1 GHz in Region 2 and in the band 20.1-20.2 GHz shall take all practicable steps to ensure the continued availability of these bands for administrations operating fixed and mobile systems in accordance with the provisions of No. 5.524.
- **5.529** The use of the bands 19.7-20.1 GHz and 29.5-29.9 GHz by the mobile-satellite service in Region 2 is limited to satellite networks which are both in the fixed-satellite service and in the mobile-satellite service as described in No. **5.526**.
- 5.530 In Regions 1 and 3, the allocation to the broadcasting-satellite service in the band 21.4-22 GHz shall come into effect on 1 April 2007. The use of this band by the broadcasting-satellite service after that date and on an interim basis prior to that date is subject to the provisions of Resolution 525 (WARC-92)\*.
- **5.531** *Additional allocation:* in Japan, the band 21.4-22 GHz is also allocated to the broadcasting service on a primary basis.

<sup>\*</sup> Note by the Secretariat: This Resolution was revised by WRC-03.

# 22-24.75 GHz

	Allocation to services	
Region 1	Region 2	Region 3
22-22.21	FIXED	
	MOBILE except aeronautical mobile	2
	5.149	
22.21-22.5	EARTH EXPLORATION-SATELLITE (passive)	
	FIXED	
	MOBILE except aeronautical mobile	e
	RADIO ASTRONOMY	
	SPACE RESEARCH (passive)	
	5.149 5.532	
22.5-22.55	FIXED	
	MOBILE	
22.55-23.55	FIXED	
	INTER-SATELLITE	
	MOBILE	
	5.149	
23.55-23.6	FIXED	
	MOBILE	
23.6-24	EARTH EXPLORATION-SATELL	ITE (passive)
	RADIO ASTRONOMY	
	SPACE RESEARCH (passive)	
	5.340	
24-24.05	AMATEUR	
	AMATEUR-SATELLITE	
	5.150	
24.05-24.25	RADIOLOCATION	
	Amateur	
	Earth exploration-satellite (active)	
	5.150	Ta. 22 24 42
24.25-24.45	24.25-24.45	24.25-24.45
FIXED	RADIONAVIGATION	RADIONAVIGATION
		FIXED
24.45.24.65	24.45.24.65	MOBILE 24.45-24.65
<b>24.45-24.65</b> FIXED	24.45-24.65 INTER-SATELLITE	FIXED
INTER-SATELLITE	RADIONAVIGATION	INTER-SATELLITE
INTER-SATELLITE	RADIONAVIGATION	MOBILE
		RADIONAVIGATION
	5.533	5.533
24.65-24.75	24.65-24.75	24.65-24.75
FIXED	INTER-SATELLITE	FIXED
INTER-SATELLITE	RADIOLOCATION-	INTER-SATELLITE
IIII DK-DAT DDLITE	SATELLITE (Earth-to-space)	MOBILE
	, , ,	5.533

- **5.532** The use of the band 22.21-22.5 GHz by the Earth exploration-satellite (passive) and space research (passive) services shall not impose constraints upon the fixed and mobile, except aeronautical mobile, services.
- 5.533 The inter-satellite service shall not claim protection from harmful interference from airport surface detection equipment stations of the radionavigation service.

**5.534** (SUP - WRC-03)

# 24.75-29.9 GHz

24./5-29.9 GHZ		
Allocation to services		
Region 1	Region 2	Region 3
24.75-25.25	24.75-25.25	24.75-25.25
FIXED	FIXED-SATELLITE (Earth-to-space) 5.535	FIXED FIXED-SATELLITE (Earth-to-space) 5.535 MOBILE
25.25-25.5	FIXED INTER-SATELLITE 5.536 MOBILE Stocked for suppressed drives signal actallity (Forth to suppress)	
25.5-27	Standard frequency and time signal-satellite (Earth-to-space)  EARTH EXPLORATION-SATELLITE (space-to Earth) 5.536A 5.536B  FIXED  INTER-SATELLITE 5.536  MOBILE  SPACE RESEARCH (space-to-Earth) 5.536A 5.536C  Standard frequency and time signal-satellite (Earth-to-space)	
27-27.5	27-27.5	
FIXED INTER-SATELLITE 5.536 MOBILE	FIXED FIXED-SATELLITE (Earth-to-space) INTER-SATELLITE 5.536 5.537 MOBILE	
27.5-28.5	FIXED 5.537A FIXED-SATELLITE (Earth-to-space) 5.484A 5.516B 5.539 MOBILE 5.538 5.540	
28.5-29.1	FIXED FIXED-SATELLITE (Earth-to-space) 5.484A 5.516B 5.523A 5.539 MOBILE Earth exploration-satellite (Earth-to-space) 5.541 5.540	
29.1-29.5	FIXED  FIXED-SATELLITE (Earth-to-space) 5.516B 5.523C 5.523E 5.535A 5.539 5.541A  MOBILE  Earth exploration-satellite (Earth-to-space) 5.541 5.540	
29.5-29.9	29.5-29.9	29.5-29.9
FIXED-SATELLITE (Earth-to-space) 5.484A 5.516B 5.539	FIXED-SATELLITE (Earth-to-space) 5.484A 5.516B 5.539	FIXED-SATELLITE (Earth-to-space) 5.484A 5.516B 5.539
Earth exploration-satellite (Earth-to-space) 5.541 Mobile-satellite (Earth-to-space)	MOBILE-SATELLITE (Earth-to-space) Earth exploration-satellite	Earth exploration-satellite (Earth-to-space) 5.541 Mobile-satellite (Earth-to-space)
5.540 5.542	(Earth-to-space) 5.541 5.525 5.526 5.527 5.529 5.540 5.542	5.540 5.542

- **5.535** In the band 24.75-25.25 GHz, feeder links to stations of the broadcasting-satellite service shall have priority over other uses in the fixed-satellite service (Earth-to-space). Such other uses shall protect and shall not claim protection from existing and future operating feeder-link networks to such broadcasting satellite stations.
- **5.535A** The use of the band 29.1-29.5 GHz (Earth-to-space) by the fixed-satellite service is limited to geostationary-satellite systems and feeder links to non-geostationary-satellite systems in the mobile-satellite service. Such use is subject to the application of the provisions of No. **9.11A**, but not subject to the provisions of No. **22.2**, except as indicated in Nos. **5.523C** and **5.523E** where such use is not subject to the provisions of No. **9.11A** and shall continue to be subject to Articles **9** (except No. **9.11A**) and **11** procedures, and to the provisions of No. **22.2**. (WRC-97)
- **5.536** Use of the 25.25-27.5 GHz band by the inter-satellite service is limited to space research and Earth exploration-satellite applications, and also transmissions of data originating from industrial and medical activities in space.
- **5.536A** Administrations operating earth stations in the Earth exploration-satellite service or the space research service shall not claim protection from stations in the fixed and mobile services operated by other administrations. In addition, earth stations in the Earth exploration-satellite service or in the space research service should be operated taking into account Recommendations ITU-R SA.1278 and ITU-R SA.1625, respectively. (WRC-03)
- **5.536B** In Germany, Saudi Arabia, Austria, Belgium, Brazil, Bulgaria, China, Korea (Rep. of), Denmark, Egypt, United Arab Emirates, Spain, Estonia, Finland, France, Hungary, India, Iran (Islamic Republic of), Ireland, Israel, Italy, the Libyan Arab Jamahiriya, Jordan, Kenya, Kuwait, Lebanon, Liechtenstein, Lithuania, Moldova, Norway, Oman, Uganda, Pakistan, the Philippines, Poland, Portugal, the Syrian Arab Republic, Slovakia, the Czech Rep., Romania, the United Kingdom, Singapore, Sweden, Switzerland, Tanzania, Turkey, Viet Nam and Zimbabwe, earth stations operating in the Earth exploration-satellite service in the band 25.5-27 GHz shall not claim protection from, or constrain the use and deployment of, stations of the fixed and mobile services. (WRC-97)
- **5.536C** In Algeria, Saudi Arabia, Bahrain, Botswana, Brazil, Cameroon, Comoros, Cuba, Djibouti, Egypt, United Arab Emirates, Estonia, Finland, Iran (Islamic Republic of), Israel, Jordan, Kenya, Kuwait, Lithuania, Malaysia, Morocco, Nigeria, Oman, Qatar, Syrian Arab Republic, Somalia, Sudan, Tanzania, Tunisia, Uruguay, Zambia and Zimbabwe, earth stations operating in the space research service in the band 25.5-27 GHz shall not claim protection from, or constrain the use and deployment of, stations of the fixed and mobile services. (WRC-03)
- **5.537** Space services using non-geostationary satellites operating in the inter-satellite service in the band 27-27.5 GHz are exempt from the provisions of No. **22.2**.
- **5.537A** In Bhutan, Korea (Rep. of), the Russian Federation, Indonesia, Iran (Islamic Republic of), Japan, Kazakhstan, Lesotho, Malaysia, Maldives, Mongolia, Myanmar, Uzbekistan, Pakistan, the Philippines, Kyrgyzstan, the Dem. People's Rep. of Korea, Sri Lanka, Thailand and Viet Nam, the allocation to the fixed service in the band 27.5-28.35 GHz may also be used by high altitude platform stations (HAPS). The use of HAPS within the band 27.5-28.35 GHz is limited, within the territory of the countries listed above, to a single 300 MHz sub-band. Such use of 300 MHz of the fixed-service allocation by HAPS in the above countries is further limited to operation in the HAPS-to-ground direction and shall not cause harmful interference to, nor claim protection from, other types of fixed-service systems or other co-primary services. Furthermore, the development of these other services shall not be constrained by HAPS. See Resolution **145 (WRC-03)**. (WRC-03)
- **5.538** Additional allocation: the bands 27.500-27.501 GHz and 29.999-30.000 GHz are also allocated to the fixed-satellite service (space-to-Earth) on a primary basis for the beacon transmissions intended for up-link power control. Such space-to-Earth transmissions shall not exceed an equivalent isotropically radiated power (e.i.r.p.) of +10 dBW in the direction of adjacent satellites on the geostationary-satellite orbit. In the band 27.500-27.501 GHz, such space-to-Earth transmissions shall not produce a power flux-density in excess of the values specified in Article **21**, Table **21-4** on the Earth's surface.

- **5.539** The band 27.5-30 GHz may be used by the fixed-satellite service (Earth-to-space) for the provision of feeder links for the broadcasting-satellite service.
- **5.540** *Additional allocation:* the band 27.501-29.999 GHz is also allocated to the fixed-satellite service (space-to-Earth) on a secondary basis for beacon transmissions intended for up-link power control.
- **5.541** In the band 28.5-30 GHz, the earth exploration-satellite service is limited to the transfer of data between stations and not to the primary collection of information by means of active or passive sensors.
- **5.541A** Feeder links of non-geostationary networks in the mobile-satellite service and geostationary networks in the fixed-satellite service operating in the band 29.1-29.5 GHz (Earth-to-space) shall employ uplink adaptive power control or other methods of fade compensation, such that the earth station transmissions shall be conducted at the power level required to meet the desired link performance while reducing the level of mutual interference between both networks. These methods shall apply to networks for which Appendix **4** coordination information is considered as having been received by the Bureau after 17 May 1996 and until they are changed by a future competent world radiocommunication conference. Administrations submitting Appendix **4** information for coordination before this date are encouraged to utilize these techniques to the extent practicable. (WRC-2000)
- 5.542 Additional allocation: in Algeria, Saudi Arabia, Bahrain, Bangladesh, Brunei Darussalam, Cameroon, China, Congo (Rep. of the), Egypt, the United Arab Emirates, Eritrea, Ethiopia, Guinea, India, Iran (Islamic Republic of), Iraq, Japan, Jordan, Kuwait, Lebanon, Malaysia, Mali, Morocco, Mauritania, Nepal, Pakistan, Philippines, Qatar, the Syrian Arab Republic, the Dem. People's Rep. of Korea, Somalia, Sudan, Sri Lanka and Chad, the band 29.5-31 GHz is also allocated to the fixed and mobile services on a secondary basis. The power limits specified in Nos. 21.3 and 21.5 shall apply. (WRC-2000)

# 29.9-34.2 GHz

Allocation to services			
Region 1	Region 2	Region 3	
29.9-30	FIXED-SATELLITE (Earth-to-space) 5.484A 5.516B 5.539		
	MOBILE-SATELLITE (Earth-to-space)		
	Earth exploration-satellite (Earth-to-sp	pace) 5.541 5.543	
	5.525 5.526 5.527 5.538 5.540 5.54	2	
30-31	FIXED-SATELLITE (Earth-to-space)		
	MOBILE-SATELLITE (Earth-to-space	e)	
	Standard frequency and time signal-sat	tellite (space-to-Earth)	
	5.542		
31-31.3	FIXED 5.543A		
	MOBILE		
	Standard frequency and time signal-sat	tellite (space-to-Earth)	
	Space research 5.544 5.545		
	5.149		
31.3-31.5	EARTH EXPLORATION-SATELLIT	TE (passive)	
	RADIO ASTRONOMY		
	SPACE RESEARCH (passive)		
	5.340		
31.5-31.8	31.5-31.8	31.5-31.8	
EARTH EXPLORATION- SATELLITE (passive)	EARTH EXPLORATION- SATELLITE (passive)	EARTH EXPLORATION- SATELLITE (passive)	
RADIO ASTRONOMY	RADIO ASTRONOMY	RADIO ASTRONOMY	
SPACE RESEARCH (passive)	SPACE RESEARCH (passive)	SPACE RESEARCH (passive)	
Fixed		Fixed	
Mobile except aeronautical mobile		Mobile except aeronautical mobile	
5.149 5.546	5.340	5.149	
31.8-32	FIXED 5.547A		
	RADIONAVIGATION		
	SPACE RESEARCH (deep space) (spa	ace-to-Earth)	
	5.547 5.547B 5.548		
32-32.3	FIXED 5.547A		
	RADIONAVIGATION		
	SPACE RESEARCH (deep space) (spa	ace-to-Earth)	
	5.547 5.547C 5.548		
32.3-33	FIXED 5.547A		
	INTER-SATELLITE		
	RADIONAVIGATION		
	5.547 5.547D 5.548		
33-33.4	FIXED 5.547A		
	RADIONAVIGATION		
	5.547 5.547E		
33.4-34.2	RADIOLOCATION		
	5.549		

- **5.543** The band 29.95-30 GHz may be used for space-to-space links in the Earth exploration-satellite service for telemetry, tracking, and control purposes, on a secondary basis.
- In Bhutan, Korea (Rep. of), the Russian Federation, Indonesia, Iran (Islamic Republic of), Japan, 5.543A Kazakhstan, Lesotho, Malaysia, Maldives, Mongolia, Myanmar, Uzbekistan, Pakistan, the Philippines, Kyrgyzstan, the Dem. People's Rep. of Korea, Sri Lanka, Thailand and Viet Nam, the allocation to the fixed service in the band 31-31.3 GHz may also be used by systems using high altitude platform stations (HAPS) in the ground-to-HAPS direction. The use of the band 31-31.3 GHz by systems using HAPS is limited to the territory of the countries listed above and shall not cause harmful interference to, nor claim protection from, other types of fixed-service systems, systems in the mobile service and systems operated under No. 5.545. Furthermore, the development of these services shall not be constrained by HAPS. Systems using HAPS in the band 31-31.3 GHz shall not cause harmful interference to the radio astronomy service having a primary allocation in the band 31.3-31.8 GHz, taking into account the protection criterion as given in Recommendation ITU-R RA.769. In order to ensure the protection of satellite passive services, the level of unwanted power density into a HAPS ground station antenna in the band 31.3-31.8 GHz shall be limited to -106 dB(W/MHz) under clear-sky conditions, and may be increased up to -100 dB(W/MHz) under rainy conditions to take account of rain attenuation, provided the effective impact on the passive satellite does not exceed the impact under clear-sky conditions as given above. See Resolution 145 **(WRC-03)**. (WRC-03)
- **5.544** In the band 31-31.3 GHz the power flux-density limits specified in Article **21**, Table **21-4** shall apply to the space research service.
- **5.545** *Different category of service:* in Armenia, Azerbaijan, Georgia, Mongolia, Kyrgyzstan, Tajikistan and Turkmenistan, the allocation of the band 31-31.3 GHz to the space research service is on a primary basis (see No. **5.33**). (WRC-03)
- **5.546** *Different category of service:* in Saudi Arabia, Armenia, Azerbaijan, Belarus, Egypt, the United Arab Emirates, Spain, Estonia, the Russian Federation, Finland, Georgia, Hungary, Iran (Islamic Republic of), Israel, Jordan, Latvia, Lebanon, Moldova, Mongolia, Uzbekistan, Poland, the Syrian Arab Republic, Kyrgyzstan, Romania, the United Kingdom, South Africa, Tajikistan, Turkmenistan and Turkey, the allocation of the band 31.5-31.8 GHz to the fixed and mobile, except aeronautical mobile, services is on a primary basis (see No. **5.33**). (WRC-03)
- 5.547 The bands 31.8-33.4 GHz, 37-40 GHz, 40.5-43.5 GHz, 51.4-52.6 GHz, 55.78-59 GHz and 64-66 GHz are available for high-density applications in the fixed service (see Resolutions 75 (WRC-2000) and 79 (WRC-2000)). Administrations should take this into account when considering regulatory provisions in relation to these bands. Because of the potential deployment of high-density applications in the fixed-satellite service in the bands 39.5-40 GHz and 40.5-42 GHz (see No. 5.516B), administrations should further take into account potential constraints to high-density applications in the fixed service, as appropriate. (WRC-03)
- **5.547A** Administrations should take practical measures to minimize the potential interference between stations in the fixed service and airborne stations in the radionavigation service in the 31.8-33.4 GHz band, taking into account the operational needs of the airborne radar systems. (WRC-2000)
- **5.547B** *Alternative allocation*: in the United States, the band 31.8-32 GHz is allocated to the radionavigation and space research (deep space) (space-to-Earth) services on a primary basis. (WRC-97)
- **5.547C** Alternative allocation: in the United States, the band 32-32.3 GHz is allocated to the radionavigation and space research (deep space) (space-to-Earth) services on a primary basis. (WRC-03)
- **5.547D** Alternative allocation: in the United States, the band 32.3-33 GHz is allocated to the inter-satellite and radionavigation services on a primary basis. (WRC-97)
- **5.547E** Alternative allocation: in the United States, the band 33-33.4 GHz is allocated to the radionavigation service on a primary basis. (WRC-97)

- 5.548 In designing systems for the inter-satellite service in the band 32.3-33 GHz, for the radionavigation service in the band 32-33 GHz, and for the space research service (deep space) in the band 31.8-32.3 GHz, administrations shall take all necessary measures to prevent harmful interference between these services, bearing in mind the safety aspects of the radionavigation service (see Recommendation 707). (WRC-03)
- **5.549** Additional allocation: in Saudi Arabia, Bahrain, Bangladesh, Egypt, the United Arab Emirates, Gabon, Indonesia, Iran (Islamic Republic of), Iraq, Israel, the Libyan Arab Jamahiriya, Jordan, Kuwait, Lebanon, Malaysia, Mali, Malta, Morocco, Mauritania, Nepal, Nigeria, Oman, Pakistan, the Philippines, Qatar, the Syrian Arab Republic, the Dem. Rep. of the Congo, Singapore, Somalia, Sudan, Sri Lanka, Togo, Tunisia and Yemen, the band 33.4-36 GHz is also allocated to the fixed and mobile services on a primary basis. (WRC-03)

# 34.2-40 GHz

Allocation to services			
Region 1	Region 2 Region 3		
34.2-34.7	RADIOLOCATION		
	SPACE RESEARCH (deep space) (Ear	rth-to-space)	
	5.549		
34.7-35.2	RADIOLOCATION		
	Space research 5.550		
	5.549		
35.2-35.5	METEOROLOGICAL AIDS		
	RADIOLOCATION		
	5.549		
35.5-36	METEOROLOGICAL AIDS		
	EARTH EXPLORATION-SATELLIT	E (active)	
	RADIOLOCATION		
	SPACE RESEARCH (active)		
	5.549 5.549A		
36-37	EARTH EXPLORATION-SATELLIT	E (passive)	
	FIXED		
	MOBILE		
	SPACE RESEARCH (passive)		
	5.149		
37-37.5	FIXED  MOBILE  SPACE RESEARCH (space-to-Earth)		
	5.547		
37.5-38	FIXED		
	FIXED-SATELLITE (space-to-Earth)		
	MOBILE		
	SPACE RESEARCH (space-to-Earth)		
	Earth exploration-satellite (space-to-Ea	arth)	
	5.547		
38-39.5	FIXED		
	FIXED-SATELLITE (space-to-Earth)		
	MOBILE		
	Earth exploration-satellite (space-to-Ea	arth)	
	5.547		
39.5-40	FIXED		
	FIXED-SATELLITE (space-to-Earth)	5.516B	
	MOBILE		
	MOBILE-SATELLITE (space-to-Earth	n)	
	Earth exploration-satellite (space-to-Ea	rth)	
	5.547		

**5.549A** In the band 35.5-36.0 GHz, the mean power flux-density at the Earth's surface, generated by any spaceborne sensor in the Earth exploration-satellite service (active) or space research service (active), for any angle greater than  $0.8^{\circ}$  from the beam centre shall not exceed -73.3 dB(W/m<sup>2</sup>) in this band. (WRC-03)

**5.550** *Different category of service:* in Armenia, Azerbaijan, Belarus, the Russian Federation, Georgia, Mongolia, Uzbekistan, Kyrgyzstan, Tajikistan and Turkmenistan, the allocation of the band 34.7-35.2 GHz to the space research service is on a primary basis (see No. **5.33**). (WRC-03)

**5.551** (SUP - WRC-97)

**5.551A** (SUP - WRC-03)

**5.551AA** (SUP - WRC-03)

# 40-47.5 GHz

Allocation to services		
Region 1	Region 2	Region 3
40-40.5	EARTH EXPLORATION-SATELLITE (Earth-to-space) FIXED	
	FIXED-SATELLITE (space-to-Earth) MOBILE	5.516B
	MOBILE-SATELLITE (space-to-Eart	h)
	SPACE RESEARCH (Earth-to-space)	
	Earth exploration-satellite (space-to-E	arth)
40.5-41	40.5-41	40.5-41
FIXED	FIXED	FIXED
FIXED-SATELLITE (space-to-Earth)	FIXED-SATELLITE (space-to-Earth) 5.516B	FIXED-SATELLITE (space-to-Earth)
BROADCASTING	BROADCASTING	BROADCASTING
BROADCASTING-SATELLITE	BROADCASTING-SATELLITE	BROADCASTING-SATELLITE
Mobile	Mobile	Mobile
	Mobile-satellite (space-to-Earth)	
5.547	5.547	5.547
41-42.5	FIXED	
	FIXED-SATELLITE (space-to-Earth)	5.516B
	BROADCASTING	
	BROADCASTING-SATELLITE	
	Mobile	
	5.547 5.551F 5.551H 5.551I	
42.5-43.5	FIXED	
	FIXED-SATELLITE (Earth-to-space)	5.552
	MOBILE except aeronautical mobile	
	RADIO ASTRONOMY	
	5.149 5.547	
43.5-47	MOBILE 5.553	
	MOBILE-SATELLITE	
	RADIONAVIGATION	
	RADIONAVIGATION-SATELLITE	
	5.554	
47-47.2	AMATEUR	
	AMATEUR-SATELLITE	
47.2-47.5	FIXED	
	FIXED-SATELLITE (Earth-to-space)	5.552
	MOBILE	
	5.552A	

**5.551B** (SUP - WRC-2000)

**5.551C** (SUP - WRC-2000)

**5.551D** (SUP - WRC-2000)

**5.551E** (SUP - WRC-2000)

**5.551F** *Different category of service*: in Japan, the allocation of the band 41.5-42.5 GHz to the mobile service is on a primary basis (see No. **5.33**). (WRC-97)

**5.551G** (SUP - WRC-03)

**5.551H** The equivalent power flux-density (epfd) produced in the band 42.5-43.5 GHz by all space stations in any non-geostationary-satellite system in the fixed-satellite service (space-to-Earth), or in the broadcasting-satellite service (space-to-Earth) operating in the 42-42.5 GHz band, shall not exceed the following values at the site of any radio astronomy station for more than 2% of the time:

-230 dB(W/m<sup>2</sup>) in 1 GHz and -246 dB(W/m<sup>2</sup>) in any 500 kHz of the 42.5-43.5 GHz band at the site of any radio astronomy station registered as a single-dish telescope; and

-209 dB(W/m<sup>2</sup>) in any 500 kHz of the 42.5-43.5 GHz band at the site of any radio astronomy station registered as a very long baseline interferometry station.

These epfd values shall be evaluated using the methodology given in Recommendation ITU-R S.1586 and the reference antenna pattern and the maximum gain of an antenna in the radio astronomy service given in Recommendation ITU-R RA.1631 and shall apply over the whole sky and for elevation angles higher than the minimum operating angle  $\theta_{min}$  of the radiotelescope (for which a default value of 5° should be adopted in the absence of notified information).

These values shall apply at any radio astronomy station that either:

- was in operation prior to 5 July 2003 and has been notified to the Bureau before 4 January 2004; or
- was notified before the date of receipt of the complete Appendix 4 information for coordination or notification, as appropriate, for the space station to which the limits apply.

Other radio astronomy stations notified after these dates may seek an agreement with administrations that have authorized the space stations. In Region 2, Resolution **743 (WRC-03)** shall apply. The limits in this footnote may be exceeded at the site of a radio astronomy station of any country whose administration so agreed. (WRC-03)

**5.5511** The power flux-density in the band 42.5-43.5 GHz produced by any geostationary space station in the fixed-satellite service (space-to-Earth), or the broadcasting-satellite service (space-to-Earth) operating in the 42-42.5 GHz band, shall not exceed the following values at the site of any radio astronomy station:

- $-137~\mathrm{dB(W/m^2)}$  in 1 GHz and  $-153~\mathrm{dB(W/m^2)}$  in any 500 kHz of the 42.5-43.5 GHz band at the site of any radio astronomy station registered as a single-dish telescope; and
- -116 dB(W/m<sup>2</sup>) in any 500 kHz of the 42.5-43.5 GHz band at the site of any radio astronomy station registered as a very long baseline interferometry station.

These values shall apply at the site of any radio astronomy station that either:

- was in operation prior to 5 July 2003 and has been notified to the Bureau before 4 January 2004; or
- was notified before the date of receipt of the complete Appendix 4 information for coordination or notification, as appropriate, for the space station to which the limits apply.

Other radio astronomy stations notified after these dates may seek an agreement with administrations that have authorized the space stations. In Region 2, Resolution **743 (WRC-03)** shall apply. The limits in this footnote may be exceeded at the site of a radio astronomy station of any country whose administration so agreed. (WRC-03)

- 5.552 The allocation of the spectrum for the fixed-satellite service in the bands 42.5-43.5 GHz and 47.2-50.2 GHz for Earth-to-space transmission is greater than that in the band 37.5-39.5 GHz for space-to-Earth transmission in order to accommodate feeder links to broadcasting satellites. Administrations are urged to take all practicable steps to reserve the band 47.2-49.2 GHz for feeder links for the broadcasting-satellite service operating in the band 40.5-42.5 GHz.
- **5.552A** The allocation to the fixed service in the bands 47.2-47.5 GHz and 47.9-48.2 GHz is designated for use by high altitude platform stations. The use of the bands 47.2-47.5 GHz and 47.9-48.2 GHz is subject to the provisions of Resolution **122 (WRC-97)**\*. (WRC-97)
- 5.553 In the bands 43.5-47 GHz and 66-71 GHz, stations in the land mobile service may be operated subject to not causing harmful interference to the space radiocommunication services to which these bands are allocated (see No. 5.43). (WRC-2000)
- 5.554 In the bands 43.5-47 GHz, 66-71 GHz, 95-100 GHz, 123-130 GHz, 191.8-200 GHz and 252-265 GHz, satellite links connecting land stations at specified fixed points are also authorized when used in conjunction with the mobile-satellite service or the radionavigation-satellite service. (WRC-2000)

<sup>\*</sup> Note by the Secretariat: This Resolution was revised by WRC-03.

### 47.5-51.4 GHz

Allocation to services		
Region 1	Region 2 Region 3	
47.5-47.9	47.5-47.9	'
FIXED	FIXED	
FIXED-SATELLITE (Earth-to-space) 5.552 (space-to-Earth) 5.516B 5.554A MOBILE	FIXED-SATELLITE (Earth-to-space) 5.552 MOBILE	
47.9-48.2	FIXED	
	FIXED-SATELLITE (Earth-to-space MOBILE 5.552A	e) 5.552
48.2-48.54	48.2-50.2	
FIXED	FIXED	
FIXED-SATELLITE (Earth-to-space) 5.552 (space-to-Earth) 5.516B 5.554A 5.555B MOBILE	FIXED-SATELLITE (Earth-to-space) 5.516B 5.552 MOBILE	
48.54-49.44		
FIXED		
FIXED-SATELLITE		
(Earth-to-space) 5.552		
MOBILE		
5.149 5.340 5.555		
49.44-50.2		
FIXED		
FIXED-SATELLITE (Earth-to-space) 5.552 (space-to-Earth) 5.516B 5.554A 5.555B		
MOBILE	5.149 5.340 5.555	
50.2-50.4	EARTH EXPLORATION-SATELLI	ITE (passive)
	SPACE RESEARCH (passive)	- ,
	5.340	
50.4-51.4	FIXED	
	FIXED-SATELLITE (Earth-to-space	e)
	MOBILE	
	Mobile-satellite (Earth-to-space)	

- **5.554A** The use of the bands 47.5-47.9 GHz, 48.2-48.54 GHz and 49.44-50.2 GHz by the fixed-satellite service (space-to-Earth) is limited to geostationary satellites. (WRC-03)
- **5.555** *Additional allocation:* the band 48.94-49.04 GHz is also allocated to the radio astronomy service on a primary basis. (WRC-2000)
- **5.555A** (SUP WRC-03)
- **5.555B** The power flux-density in the band 48.94-49.04 GHz produced by any geostationary space station in the fixed-satellite service (space-to-Earth) operating in the bands 48.2-48.54 GHz and 49.44-50.2 GHz shall not exceed -151.8 dB(W/m<sup>2</sup>) in any 500 kHz band at the site of any radio astronomy station. (WRC-03)

51.4-55.78 GHz

Allocation to services			
Region 1	Region 2	Region 3	
51.4-52.6	FIXED		
	MOBILE		
	5.547 5.556		
52.6-54.25	EARTH EXPLORATION-SATELLITE	EARTH EXPLORATION-SATELLITE (passive)	
	SPACE RESEARCH (passive)	SPACE RESEARCH (passive)	
	5.340 5.556		
54.25-55.78	EARTH EXPLORATION-SATELLITE (passive)		
	INTER-SATELLITE 5.556A	INTER-SATELLITE 5.556A	
	SPACE RESEARCH (passive)	SPACE RESEARCH (passive)	
	5.556B		

- **5.556** In the bands 51.4-54.25 GHz, 58.2-59 GHz and 64-65 GHz, radio astronomy observations may be carried out under national arrangements. (WRC-2000)
- **5.556A** Use of the bands 54.25-56.9 GHz, 57-58.2 GHz and 59-59.3 GHz by the inter-satellite service is limited to satellites in the geostationary-satellite orbit. The single-entry power flux-density at all altitudes from 0 km to 1000 km above the Earth's surface produced by a station in the inter-satellite service, for all conditions and for all methods of modulation, shall not exceed  $-147 \, \text{dB}(\text{W}/(\text{m}^2 \cdot 100 \, \text{MHz}))$  for all angles of arrival. (WRC-97)
- **5.556B** *Additional allocation:* in Japan, the band 54.25-55.78 GHz is also allocated to the mobile service on a primary basis for low-density use. (WRC-97)

# 55.78-66 GHz

Allocation to services			
Region 1	n 1 Region 2 Region 3		
55.78-56.9	EARTH EXPLORATION-SATELLITE	E (passive)	
	FIXED 5.557A		
	INTER-SATELLITE 5.556A MOBILE 5.558 SPACE RESEARCH (passive) 5.547 5.557		
56.9-57	EARTH EXPLORATION-SATELLITE (passive)		
	FIXED		
	INTER-SATELLITE 5.558A		
	MOBILE 5.558		
	SPACE RESEARCH (passive)		
	5.547 5.557		
57-58.2	EARTH EXPLORATION-SATELLITE	E (passive)	
	FIXED		
	INTER-SATELLITE 5.556A		
	MOBILE 5.558		
	SPACE RESEARCH (passive)		
	5.547 5.557		
58.2-59	EARTH EXPLORATION-SATELLITE	E (passive)	
	FIXED		
	MOBILE		
	SPACE RESEARCH (passive)		
	5.547 5.556		
59-59.3	EARTH EXPLORATION-SATELLITE	E (passive)	
	FIXED	,	
	INTER-SATELLITE 5.556A		
	MOBILE 5.558		
RADIOLOCATION 5.559			
	SPACE RESEARCH (passive)		
59.3-64	FIXED		
	INTER-SATELLITE		
	MOBILE 5.558		
	RADIOLOCATION 5.559		
	5.138		
64-65	FIXED		
	INTER-SATELLITE		
	MOBILE except aeronautical mobile		
	5.547 5.556		
65-66	EARTH EXPLORATION-SATELLITE	3	
	FIXED	-	
	INTER-SATELLITE		
	MOBILE except aeronautical mobile		
	SPACE RESEARCH		
	5.547		

- **5.557** *Additional allocation:* in Japan, the band 55.78-58.2 GHz is also allocated to the radiolocation service on a primary basis. (WRC-97)
- **5.557A** In the band 55.78-56.26 GHz, in order to protect stations in the Earth exploration-satellite service (passive), the maximum power density delivered by a transmitter to the antenna of a fixed service station is limited to -26 dB(W/MHz). (WRC-2000)
- 5.558 In the bands 55.78-58.2 GHz, 59-64 GHz, 66-71 GHz, 122.25-123 GHz, 130-134 GHz, 167-174.8 GHz and 191.8-200 GHz, stations in the aeronautical mobile service may be operated subject to not causing harmful interference to the inter-satellite service (see No. 5.43). (WRC-2000)
- **5.558A** Use of the band 56.9-57 GHz by inter-satellite systems is limited to links between satellites in geostationary-satellite orbit and to transmissions from non-geostationary satellites in high-Earth orbit to those in low-Earth orbit. For links between satellites in the geostationary-satellite orbit, the single entry power flux-density at all altitudes from 0 km to 1 000 km above the Earth's surface, for all conditions and for all methods of modulation, shall not exceed  $-147 \text{ dB}(\text{W}/(\text{m}^2 \cdot 100 \text{ MHz}))$  for all angles of arrival. (WRC-97)
- 5.559 In the band 59-64 GHz, airborne radars in the radiolocation service may be operated subject to not causing harmful interference to the inter-satellite service (see No. 5.43). (WRC-2000)

66-81 GHz

Allocation to services		
Region 1	Region 2	Region 3
66-71	INTER-SATELLITE MOBILE 5.553 5.558 MOBILE-SATELLITE RADIONAVIGATION RADIONAVIGATION-SATELLITE 5.554	
71-74	FIXED FIXED-SATELLITE (space-to-Earth) MOBILE MOBILE-SATELLITE (space-to-Earth)	
74-76	FIXED FIXED-SATELLITE (space-to-Earth) MOBILE BROADCASTING BROADCASTING-SATELLITE Space research (space-to-Earth) 5.559A 5.561	
76-77.5	RADIO ASTRONOMY RADIOLOCATION Amateur Amateur-satellite Space research (space-to-Earth) 5.149	
77.5-78	AMATEUR AMATEUR-SATELLITE Radio astronomy Space research (space-to-Earth) 5.149	
78-79	RADIOLOCATION Amateur Amateur-satellite Radio astronomy Space research (space-to-Earth) 5.149 5.560	
79-81	RADIO ASTRONOMY RADIOLOCATION Amateur Amateur-satellite Space research (space-to-Earth) 5.149	

- **5.559A** The band 75.5-76 GHz is also allocated to the amateur and amateur-satellite services on a primary basis until the year 2006. (WRC-2000)
- **5.560** In the band 78-79 GHz radars located on space stations may be operated on a primary basis in the Earth exploration-satellite service and in the space research service.
- **5.561** In the band 74-76 GHz, stations in the fixed, mobile and broadcasting services shall not cause harmful interference to stations of the fixed-satellite service or stations of the broadcasting-satellite service operating in accordance with the decisions of the appropriate frequency assignment planning conference for the broadcasting-satellite service. (WRC-2000)

81-86 GHz

Allocation to services			
Region 1	Region 2	Region 3	
81-84	FIXED		
	FIXED-SATELLITE (Earth-to-space)		
	MOBILE MOBILE-SATELLITE (Earth-to-space)		
	RADIO ASTRONOMY		
	Space research (space-to-Earth)		
	5.149 5.561A		
84-86	FIXED		
	FIXED-SATELLITE (Earth-to-space) 5.561B		
	MOBILE		
	RADIO ASTRONOMY		
	5.149		

**5.561A** The 81-81.5 GHz band is also allocated to the amateur and amateur-satellite services on a secondary basis. (WRC-2000)

**5.561B** In Japan, use of the band 84-86 GHz, by the fixed-satellite service (Earth-to-space) is limited to feeder links in the broadcasting-satellite service using the geostationary-satellite orbit. (WRC-2000)

# 86-111.8 GHz

Allocation to services		
Region 1 Region 2 Region 3		
86-92	EARTH EXPLORATION-SATELLITE	E (passive)
	RADIO ASTRONOMY	
	SPACE RESEARCH (passive)	
	5.340	
92-94	FIXED	
	MOBILE	
	RADIO ASTRONOMY	
	RADIOLOCATION	
	5.149	
94-94.1	EARTH EXPLORATION-SATELLITE	E (active)
	RADIOLOCATION	
	SPACE RESEARCH (active)	
	Radio astronomy	
	5.562 5.562A	
94.1-95	FIXED	
	MOBILE	
	RADIO ASTRONOMY	
	RADIOLOCATION	
	5.149	
95-100	FIXED	
<i>70</i> 100	MOBILE	
	RADIO ASTRONOMY	
	RADIOLOCATION	
	RADIONAVIGATION	
	RADIONAVIGATION-SATELLITE	
	5.149 5.554	
100-102		(naccive)
100-102	EARTH EXPLORATION-SATELLITE (passive) RADIO ASTRONOMY	
	SPACE RESEARCH (passive)	
	5.340 5.341	
102-105	FIXED	
102-105	MOBILE	
	RADIO ASTRONOMY	
	5.149 5.341	
105 100 5		
105-109.5	FIXED MOBILE	
	RADIO ASTRONOMY	
	SPACE RESEARCH (passive) 5.562B	
100 5 111 0	5.149 5.341	7 ( )
109.5-111.8	EARTH EXPLORATION-SATELLITE	e (passive)
	RADIO ASTRONOMY	
	SPACE RESEARCH (passive)	
	5.340 5.341	

- **5.562** The use of the band 94-94.1 GHz by the Earth exploration-satellite (active) and space research (active) services is limited to spaceborne cloud radars. (WRC-97)
- **5.562A** In the bands 94-94.1 GHz and 130-134 GHz, transmissions from space stations of the Earth exploration-satellite service (active) that are directed into the main beam of a radio astronomy antenna have the potential to damage some radio astronomy receivers. Space agencies operating the transmitters and the radio astronomy stations concerned should mutually plan their operations so as to avoid such occurrences to the maximum extent possible. (WRC-2000)
- **5.562B** In the bands 105-109.5 GHz, 111.8-114.25 GHz, 155.5-158.5 GHz and 217-226 GHz, the use of this allocation is limited to space-based radio astronomy only. (WRC-2000)

### 111.8-119.98 GHz

Allocation to services			
Region 1	Region 2	Region 3	
111.8-114.25	FIXED		
	MOBILE		
	RADIO ASTRONOMY		
	SPACE RESEARCH (passive) 5.562B		
	5.149 5.341		
114.25-116	EARTH EXPLORATION-SATELLITE (passive)		
	RADIO ASTRONOMY		
	SPACE RESEARCH (passive)		
	5.340 5.341		
116-119.98	EARTH EXPLORATION-SATELLITE (passive)		
	INTER-SATELLITE 5.562C		
	SPACE RESEARCH (passive)		
	5.341		

**5.562C** Use of the band 116-122.25 GHz by the inter-satellite service is limited to satellites in the geostationary-satellite orbit. The single-entry power flux-density produced by a station in the inter-satellite service, for all conditions and for all methods of modulation, at all altitudes from 0 km to 1 000 km above the Earth's surface and in the vicinity of all geostationary orbital positions occupied by passive sensors, shall not exceed  $-148 \text{ dB}(\text{W}/(\text{m}^2 \cdot \text{MHz}))$  for all angles of arrival. (WRC-2000)

### 119.98-151.5 GHz

Allocation to services		
Region 1	Region 2 Region 3	
119.98-122.25	EARTH EXPLORATION-SATELLITE (passive)	
	INTER-SATELLITE 5.562C	
	SPACE RESEARCH (passive)	
	5.138 5.341	
122.25-123	FIXED	
	INTER-SATELLITE	
	MOBILE 5.558	
	Amateur	
	5.138	
123-130	FIXED-SATELLITE (space-to-Earth)	
	MOBILE-SATELLITE (space-to-Earth	)
	RADIONAVIGATION	
	RADIONAVIGATION-SATELLITE	
	Radio astronomy 5.562D	
	5.149 5.554	
130-134	EARTH EXPLORATION-SATELLITE	E (active) 5.562E
	FIXED	
	INTER-SATELLITE	
	MOBILE 5.558	
	RADIO ASTRONOMY	
	5.149 5.562A	
134-136	AMATEUR	
	AMATEUR-SATELLITE	
	Radio astronomy	
136-141	RADIO ASTRONOMY	
	RADIOLOCATION	
	Amateur	
	Amateur-satellite	
	5.149	
141-148.5	FIXED	
	MOBILE	
	RADIO ASTRONOMY	
	RADIOLOCATION	
	5.149	
148.5-151.5	EARTH EXPLORATION-SATELLITE	E (passive)
	RADIO ASTRONOMY	
	SPACE RESEARCH (passive)	
	5.340	

**5.562D** *Additional allocation*: In Korea (Rep. of), the bands 128-130 GHz, 171-171.6 GHz, 172.2-172.8 GHz and 173.3-174 GHz are also allocated to the radio astronomy service on a primary basis until 2015. (WRC-2000)

**5.562E** The allocation to the Earth exploration-satellite service (active) is limited to the band 133.5-134 GHz. (WRC-2000)

151.5-158.5 GHz

Allocation to services			
Region 1	Region 2	Region 3	
151.5-155.5	FIXED		
	MOBILE		
	RADIO ASTRONOMY		
	RADIOLOCATION		
	5.149		
155.5-158.5	EARTH EXPLORATION-SATELLIT	EARTH EXPLORATION-SATELLITE (passive) 5.562F	
	FIXED		
	MOBILE		
	RADIO ASTRONOMY		
	SPACE RESEARCH (passive) 5.562E	3	
	5.149 5.562G		

**5.562F** In the band 155.5-158.5 GHz, the allocation to the Earth exploration-satellite (passive) and space research (passive) services shall terminate on 1 January 2018. (WRC-2000)

**5.562G** The date of entry into force of the allocation to the fixed and mobile services in the band 155.5-158.5 GHz shall be 1 January 2018. (WRC-2000)

# 158.5-202 GHz

Allocation to services		
Region 1	Region 2	Region 3
158.5-164	FIXED	
	FIXED-SATELLITE (space-to-Earth)	
	MOBILE	
	MOBILE-SATELLITE (space-to-Earth)	
164-167	EARTH EXPLORATION-SATELLITE (passive)	
	RADIO ASTRONOMY	
	SPACE RESEARCH (passive)	
	5.340	
167-174.5	FIXED	
	FIXED-SATELLITE (space-to-Earth)	
	INTER-SATELLITE	
	MOBILE 5.558	
	5.149 5.562D	
174.5-174.8	FIXED	
	INTER-SATELLITE	
	MOBILE 5.558	
174.8-182	EARTH EXPLORATION-SATELLITE (passive)	
	INTER-SATELLITE 5.562H	
	SPACE RESEARCH (passive)	
182-185	EARTH EXPLORATION-SATELLITE	(passive)
	RADIO ASTRONOMY SPACE RESEARCH (passive)	
	5.340	
185-190	EARTH EXPLORATION-SATELLITE	(passive)
	INTER-SATELLITE 5.562H	
	SPACE RESEARCH (passive)	
190-191.8	EARTH EXPLORATION-SATELLITE	(passive)
	SPACE RESEARCH (passive)	
	5.340	
191.8-200	FIXED	
	INTER-SATELLITE	
	MOBILE 5.558	
	MOBILE-SATELLITE	
	RADIONAVIGATION	
	RADIONAVIGATION-SATELLITE	
	5.149 5.341 5.554	
200-202	EARTH EXPLORATION-SATELLITE	(passive)
	RADIO ASTRONOMY	· /
	SPACE RESEARCH (passive)	
	5.340 5.341 5.563A	
	5.5 to 5.5 tr 5.505/1	

#### **RR5-134**

**5.562H** Use of the bands 174.8-182 GHz and 185-190 GHz by the inter-satellite service is limited to satellites in the geostationary-satellite orbit. The single-entry power flux-density produced by a station in the inter-satellite service, for all conditions and for all methods of modulation, at all altitudes from 0 to 1 000 km above the Earth's surface and in the vicinity of all geostationary orbital positions occupied by passive sensors, shall not exceed  $-144 \text{ dB}(\text{W}/(\text{m}^2 \cdot \text{MHz}))$  for all angles of arrival. (WRC-2000)

**5.563** (SUP - WRC-03)

**5.563A** In the bands 200-209 GHz, 235-238 GHz, 250-252 GHz and 265-275 GHz, ground-based passive atmospheric sensing is carried out to monitor atmospheric constituents. (WRC-2000)

202-248 GHz

Allocation to services					
Region 1 Region 2 Region 3					
202-209	EARTH EXPLORATION-SATELLITE (p	assive)			
	RADIO ASTRONOMY				
	SPACE RESEARCH (passive)				
	5.340 5.341 5.563A				
209-217	FIXED				
	FIXED-SATELLITE (Earth-to-space)				
	MOBILE				
	RADIO ASTRONOMY				
	5.149 5.341				
217-226	FIXED				
	FIXED-SATELLITE (Earth-to-space)				
	MOBILE				
	RADIO ASTRONOMY				
	SPACE RESEARCH (passive) 5.562B				
	5.149 5.341				
226-231.5	EARTH EXPLORATION-SATELLITE (p	assive)			
	RADIO ASTRONOMY				
	SPACE RESEARCH (passive)				
	5.340				
231.5-232	FIXED				
	MOBILE				
	Radiolocation				
232-235	FIXED				
	FIXED-SATELLITE (space-to-Earth)				
	MOBILE				
225 220	Radiolocation	• \			
235-238	EARTH EXPLORATION-SATELLITE (p	eassive)			
	FIXED-SATELLITE (space-to-Earth)				
	SPACE RESEARCH (passive)				
238-240	5.563A 5.563B				
238-240	FIXED  EIVED SATELLITE (grace to Earth)				
	FIXED-SATELLITE (space-to-Earth) MOBILE				
	RADIOLOCATION				
	RADIONAVIGATION  RADIONAVIGATION				
	RADIONAVIGATION RADIONAVIGATION-SATELLITE				
240-241					
24U-241	FIXED MORILE				
	MOBILE RADIOLOCATION				
241 248					
241-248	RADIO ASTRONOMY				
	RADIOLOCATION				
	Amateur				
	Amateur-satellite				
	5.138 5.149				

**5.563B** The band 237.9-238 GHz is also allocated to the Earth exploration-satellite service (active) and the space research service (active) for spaceborne cloud radars only. (WRC-2000)

#### 248-1 000 GHz

Allocation to services					
Region 1 Region 2 Region 3					
248-250	AMATEUR				
	AMATEUR-SATELLITE				
	Radio astronomy				
	5.149				
250-252	EARTH EXPLORATION-SATELLIT	TE (passive)			
	RADIO ASTRONOMY				
	SPACE RESEARCH (passive)				
	5.340 5.563A				
252-265	FIXED				
	MOBILE				
	MOBILE-SATELLITE (Earth-to-space	ce)			
	RADIO ASTRONOMY				
	RADIONAVIGATION RADIONAVIGATION-SATELLITE				
	5.149 5.554				
265-275	FIXED				
	FIXED-SATELLITE (Earth-to-space)				
	MOBILE				
	RADIO ASTRONOMY				
	5.149 5.563A				
275-1 000	(Not allocated) 5.565				

#### **5.564** (SUP - WRC-2000)

- **5.565** The frequency band 275-1 000 GHz may be used by administrations for experimentation with, and development of, various active and passive services. In this band a need has been identified for the following spectral line measurements for passive services:
  - radio astronomy service: 275-323 GHz, 327-371 GHz, 388-424 GHz, 426-442 GHz, 453-510 GHz, 623-711 GHz, 795-909 GHz and 926-945 GHz;
  - Earth exploration-satellite service (passive) and space research service (passive): 275-277 GHz,
     294-306 GHz, 316-334 GHz, 342-349 GHz, 363-365 GHz, 371-389 GHz, 416-434 GHz, 442-444 GHz, 496-506 GHz, 546-568 GHz, 624-629 GHz, 634-654 GHz, 659-661 GHz, 684-692 GHz, 730-732 GHz, 851-853 GHz and 951-956 GHz.

Future research in this largely unexplored spectral region may yield additional spectral lines and continuum bands of interest to the passive services. Administrations are urged to take all practicable steps to protect these passive services from harmful interference until the date when the allocation Table is established in the abovementioned frequency band. (WRC-2000)

#### **Special agreements**

- **6.1** § 1 Two or more Member States may, under the provisions for special arrangements in the Constitution, conclude special agreements regarding the sub-allocation of bands of frequencies to the appropriate services of the participating countries.
- 6.2 § 2 Two or more Member States may, under the provisions for special arrangements in the Constitution, conclude special agreements, as a result of a conference to which all those Member States concerned have been invited, regarding the assignment of frequencies to those of their stations which participate in one or more specific services within the frequency bands allocated to these services by Article 5, either below 5060 kHz or above 27500 kHz, but not between those limits.
- 6.3 § 3 Member States may, under the provisions for special arrangements in the Constitution, conclude, on a worldwide basis, and as a result of a conference to which all Member States have been invited, special agreements concerning the assignment of frequencies to those of their stations participating in a specific service, on condition that such assignments are within the frequency bands allocated exclusively to that service in Article 5.
- 6.4 § 4 Special agreements concluded in accordance with the provisions of Nos. 6.1 to 6.3 shall not be in conflict with any of the provisions of these Regulations.
- **6.5** § 5 The Secretary-General shall be informed, in advance, of any conference to be convened to conclude such an agreement; he shall also be informed of the terms of the agreement when concluded; and he shall inform the Member States of the existence of such agreements.
- **6.6** § 6 The Director of the Radiocommunication Bureau and the Chairman of the Radio Regulations Board may be invited to send representatives to participate in an advisory capacity in the preparation of these agreements and in the proceedings of the conferences, it being recognized that in the majority of cases such participation is desirable.
- 6.7 § 7 If, besides the action they may take in accordance with No. 6.2, two or more Member States coordinate the use of individual frequencies in any of the frequency bands covered by Article 5 before notifying the frequency assignments concerned, they shall in all appropriate cases inform the Bureau of such coordination.

### CHAPTER III

Coordination, notification and recording of frequency assignments and Plan modifications

#### **Application of the procedures**

- **7.1** The procedures of this Chapter shall be applied by administrations, the Radio Regulations Board (the Board) and the Radiocommunication Bureau (the Bureau) for the purposes of:
- 7.2 a) obtaining coordination with, or the agreement of, other administrations whenever such a requirement is specified in one or more provisions of these Regulations (see Article 9);
- 7.3 Not used.
- 7.4 b) notifying to the Bureau frequency assignments for the purposes of examination and recording in the Master Register (see Article 11).
- **7.4A** Unless otherwise stated in an applicable regulatory provision of these Regulations or in a Resolution relating to the application of the provisions of Articles 9 or 11, the following shall be applied by the Bureau:
- when applying the provisions of No. 9.35 or 9.36, as appropriate, the Bureau shall apply the provisions in force at the date of receipt of the information submitted under No. 9.34;
- when applying the provisions of No. 11.31, the Bureau shall apply the provisions in force at the date of receipt of the complete notice submitted under No. 11.15;
- when applying the provisions of No. 11.32, the Bureau shall apply the provisions in force at the date of receipt of complete information submitted under No. 9.34. In the case where a new form of coordination exists on the date of receipt of notification under Article 11, where no such form existed at the coordination stage, the Bureau shall apply the forms of coordination in force on the date of receipt of complete Appendix 4 data under Article 11;
- in the case where a form of coordination or coordination requirements existed on the date of receipt of complete coordination data under Article 9 where no such form or coordination requirements exist on the date of receipt of complete notification data under Article 11, the Bureau shall not take into account these forms of coordination or coordination requirements. (WRC-03)
- 7.5 Any administration may request the assistance of the Board or the Bureau in the application of any part of the procedures of this Chapter (see Articles 13 and 14).
- **7.5A** If a frequency assignment is brought into use before commencement of the coordination procedure under Article 9 when coordination is required, or before notification when coordination is not required, the operation in advance of the application of the procedure shall, in no way, afford any priority.

#### **RR7-2**

- 7.6 If requested by any administration, particularly by the administration of a country in need of special assistance, the Bureau and, when necessary, the Board shall, using such means at their disposal as are appropriate in the circumstances, render the assistance requested in the application of the procedures of this Chapter.
- 7.7 The Board shall, in accordance with the relevant provisions of the Constitution, the Convention and these Regulations, approve the Rules of Procedure which are to be applied by the Bureau (see Article 13, Section III).
- 7.8 In a case of harmful interference involving the application of the provisions of Article 15, Section VI, except when there is an obligation to eliminate harmful interference under the provisions of this Chapter, administrations are urged to exercise the utmost goodwill and mutual cooperation taking into account all the relevant technical and operational factors of the case.

# Status of frequency assignments recorded in the Master International Frequency Register

8.1 The international rights and obligations of administrations in respect of their own and other administrations' frequency assignments<sup>1</sup> shall be derived from the recording of those assignments in the Master International Frequency Register (the Master Register) or from their conformity, where appropriate, with a plan. Such rights shall be conditioned by the provisions of these Regulations and those of any relevant frequency allotment or assignment plan.

#### 8.2 Not used.

- 8.3 Any frequency assignment recorded in the Master Register with a favourable finding under No. 11.31 shall have the right to international recognition. For such an assignment, this right means that other administrations shall take it into account when making their own assignments, in order to avoid harmful interference. In addition, frequency assignments in frequency bands subject to coordination or to a plan shall have a status derived from the application of the procedures relating to the coordination or associated with the plan.
- A frequency assignment shall be known as a non-conforming assignment when it is not in accordance with the Table of Frequency Allocations or the other<sup>2</sup> provisions of these Regulations. Such an assignment shall be recorded for information purposes, only when the notifying administration states that it will be operated in accordance with No. 4.4 (see also No. 8.5).
- 8.5 If harmful interference to the reception of any station whose assignment is in accordance with No. 11.31 is actually caused by the use of a frequency assignment which is not in conformity with No. 11.31, the station using the latter frequency assignment must, upon receipt of advice thereof, immediately eliminate this harmful interference.

<sup>8.1.1</sup> The expression "frequency assignment", wherever it appears in this Chapter, shall be understood to refer either to a new frequency assignment or to a change in an assignment already recorded in the Master Register. Additionally, wherever the expression relates to a geostationary or non-geostationary space station, it shall be associated with  $\S$  A.4 of Annex 2A to Appendix 4, as relevant, and wherever the expression relates to an earth station associated with a geostationary or non-geostationary space station, it shall be associated with  $\S$  A.4 c) of Annex 2A to Appendix 4, as relevant. (WRC-2000)

<sup>&</sup>lt;sup>2</sup> **8.4.1** The "other provisions" shall be identified and included in the Rules of Procedure.

# **Procedure for effecting coordination with or obtaining agreement of other administrations**<sup>1, 2, 3, 4, 5, 6, 7, 8</sup> (WRC-03)

### Section I – Advance publication of information on satellite networks or satellite systems

#### General

9.1 Before initiating any action under this Article or under Article 11 in respect of frequency assignments for a satellite network or a satellite system, an administration, or one<sup>9</sup> acting on behalf of a group of named administrations, shall, prior to the coordination procedure described in Section II of Article 9 below, where applicable, send to the Bureau a general description of the network or system for advance publication in the International Frequency

For the broadcasting-satellite service and for feeder links for the broadcasting-satellite service in the fixed-satellite service in Region 2, Resolution **42 (Rev.Orb-88)**\* is also applicable. (WRC-2000)

<sup>&</sup>lt;sup>1</sup> **A.9.1** For the application of the provisions of this Article with respect to stations in a space radiocommunication service using frequency bands covered by the fixed-satellite service allotment Plan, see also Appendix **30B**.

<sup>2</sup> **A.9.2** These procedures may be applicable to stations on board satellite launching vehicles.

<sup>3</sup> A.9.3 See Appendices 30 and 30A, as appropriate, for the coordination of:

a) proposed modifications to the Appendix **30** Plans for the broadcasting-satellite service in the frequency bands 11.7-12.2 GHz (in Region 3), 11.7-12.5 GHz (in Region 1) and 12.2-12.7 GHz (in Region 2), or new or modified assignments proposed for inclusion in the Regions 1 and 3 List of additional uses, with respect to frequency assignments in the same service or in other services to which these bands are allocated;

b) frequency assignments in other services to which the frequency bands referred to in § a) above are allocated in the same Region or in another Region, with respect to assignments in the broadcasting-satellite service in the frequency bands 11.7-12.2 GHz (in Region 3), 11.7-12.5 GHz (in Region 1) and 12.2-12.7 GHz (in Region 2);

c) proposed modifications to the Appendix **30A** Plans for feeder links to the broadcasting-satellite service in the frequency bands 17.3-17.8 GHz (in Region 2) and 14.5-14.8 GHz and 17.3-18.1 GHz (in Regions 1 and 3), or new or modified assignments proposed for inclusion in the Regions 1 and 3 Lists of additional uses, with respect to frequency assignments in the same service or in other services to which these bands are allocated;

d) frequency assignments in other services to which the frequency bands referred to in  $\S c$ ) above are allocated in the same Region or in another Region, with respect to assignments in the fixed-satellite service (Earth-to-space) in the frequency bands 17.3-17.8 GHz (in Region 2) and 14.5-14.8 GHz and 17.3-18.1 GHz (in Regions 1 and 3).

<sup>&</sup>lt;sup>4</sup> **A.9.4** Resolution **49 (Rev.WRC-2000)**\* shall also be applied with respect to those satellite networks and satellite systems that are subject to it. (WRC-2000)

<sup>5</sup> **A.9.5** See also Resolution **51 (Rev.WRC-2000)**. (WRC-2000)

<sup>&</sup>lt;sup>6</sup> **A.9.6** The provisions of Appendices **30**, **30A** and **30B** do not apply to non-geostationary service-satellite systems in the fixed-satellite. (WRC-2000)

<sup>&</sup>lt;sup>7</sup> **A.9.6A** For the purpose of this Article, a geostationary satellite is a geosynchronous satellite with an orbit the inclination of which is less than or equal to 15°. (WRC-03)

<sup>8</sup> **A.9.7** See also Resolution **33 (Rev.WRC-03)**. (WRC-03)

<sup>&</sup>lt;sup>9</sup> **9.1.1** Whenever, under this provision, an administration acts on behalf of a group of named administrations, all members of that group retain the right to respond in respect of their own networks or systems.

<sup>\*</sup> Note by the Secretariat. This Resolution was revised by WRC-03.

#### **RR9-2**

Information Circular (BR IFIC) not earlier than seven years and preferably not later than two years before the planned date of bringing into use of the network or system (see also No. 11.44). The characteristics to be provided for this purpose are listed in Appendix 4. The coordination or notification information may also be communicated to the Bureau at the same time; it shall be considered as having been received by the Bureau not earlier than six months after the date of receipt of the information for advance publication where coordination is required by Section II of Article 9. Where coordination is not required by Section II, notification shall be considered as having been received by the Bureau not earlier than six months after the date of publication of the advance publication information. (WRC-03)

- Amendments to the information sent in accordance with the provisions of No. 9.1 shall also be sent to the Bureau as soon as they become available. The use of an additional frequency band or modification of the orbital location by more than  $\pm 6^{\circ}$  for a space station using the geostationary-satellite orbit will require the application of the advance publication procedure for this band or orbital location, as appropriate. (WRC-03)
- **9.2A** If the information is found to be incomplete, the Bureau shall immediately seek from the administration concerned any clarification required and information not provided.
- 9.2B On receipt of the complete information sent under Nos. 9.1 and 9.2, the Bureau shall publish<sup>10</sup> it in a Special Section of its BR IFIC within three months. When the Bureau is not in a position to comply with the time limit referred to above, it shall periodically so inform the administrations, giving the reasons therefore. (WRC-2000)

## Sub-Section IA – Advance publication of information on satellite networks or satellite systems that are not subject to coordination procedure under Section II

9.3 If, upon receipt of the BR IFIC containing information published under No. 9.2B, any administration believes that interference which may be unacceptable may be caused to its existing or planned satellite networks or systems, it shall within four months of the date of publication of the BR IFIC communicate to the publishing administration its comments on the particulars of the anticipated interference to its existing or planned systems. A copy of these comments shall also be sent to the Bureau. Thereafter, both administrations shall endeavour to cooperate in joint efforts to resolve any difficulties, with the assistance of the Bureau, if so requested by either of the parties, and shall exchange any additional relevant information that may be available. If no such comments are received from an administration within the aforementioned period, it may be assumed that the administration concerned has no objections to the planned satellite network(s) of the system on which details have been published.

<sup>9.2</sup>B.1 If the payments are not received in accordance with the provisions of Council Decision 482, as amended, on the implementation of cost recovery for satellite network filings, the Bureau shall cancel the publication, after informing the administration concerned. The Bureau shall inform all administrations of such action, and that the network specified in the publication in question no longer has to be taken into consideration by the Bureau and other administrations. The Bureau shall send a reminder to the notifying administration not later than two months prior to the deadline for the payment in accordance with Council Decision 482 unless the payment has already been received. See also Resolution 87 (WRC-03). (WRC-03)

- 9.4 In the case of difficulties, the administration responsible for the planned satellite network shall explore all possible means to resolve the difficulties without considering the possibility of adjustment to networks of other administrations. If no such means can be found, it may request the other administrations to explore all possible means to meet its requirements. The administrations concerned shall make every possible effort to resolve the difficulties by means of mutually acceptable adjustments to their networks. An administration on behalf of which details of planned satellite networks have been published in accordance with the provisions of No. 9.2B shall, after the period of four months, inform the Bureau of the progress made in resolving any difficulties. If necessary, a further report shall be provided prior to the submission of notices to the Bureau under Article 11.
- **9.5** The Bureau shall inform all administrations of the list of administrations which have sent comments under No. **9.3** and provide a summary of the comments received.
- **9.5A** The procedure of Sub-Section IA shall be considered mainly for the purposes of informing all administrations of developments in the use of space radiocommunications.

### Sub-Section IB – Advance publication of information on satellite networks or satellite systems that are subject to coordination procedure under Section II

9.5B If, upon receipt of the BR IFIC containing information published under No. 9.2B, any administration considers its existing or planned satellite systems or networks or terrestrial stations<sup>11</sup> to be affected, it may send its comments to the publishing administration, so that the latter may take those comments into consideration when initiating the coordination procedure. A copy of these comments may also be sent to the Bureau. Thereafter, both administrations shall endeavour to cooperate in joint efforts to resolve any difficulties, with the assistance of the Bureau, if so requested by either of the parties, and shall exchange any additional relevant information that may be available. (WRC-2000)

- **9.5C** The procedure of Sub-Section IB shall be considered mainly for the purposes of informing all administrations of developments in the use of space radiocommunications.
- 9.5D If the information under No. 9.30 has not been received by the Bureau within a period of 24 months after the date of receipt by the Bureau of the relevant complete information under No. 9.1 or 9.2, as appropriate, the information published under No. 9.2B and not covered by a coordination request under No. 9.30 shall be cancelled, after the administration concerned has been informed at least three months before the end of the 24-month period. The Bureau shall also publish the cancellation in its BR IFIC. (WRC-03)

<sup>11</sup> **9.5B.1** The only terrestrial stations to be taken into account are those for which the requirement to coordinate is under Nos. **9.11**, **9.11A** and **9.21**.

#### Section II – Procedure for effecting coordination<sup>12, 13</sup>

#### **Sub-Section IIA** – Requirement and request for coordination

- **9.6** Before an administration<sup>14, 15, 16</sup> notifies to the Bureau or brings into use a frequency assignment in any of the cases listed below, it shall effect coordination, as required, with other administrations identified under No. **9.27**: (WRC-03)
- 9.7 a) for a station in a satellite network using the geostationary-satellite orbit, in any space radiocommunication service, in a frequency band and in a Region where this service is not subject to a plan, in respect of any other satellite network using that orbit, in any space radiocommunication service in a frequency band and in a Region where this service is not subject to a plan, with the exception of coordination between earth stations operating in the opposite direction of transmission.
- 9.7A  $b)^{17,18}$  for a specific earth station in a geostationary-satellite network in the fixed-satellite service in certain frequency bands, in respect of a non-geostationary-satellite system in the fixed-satellite service; (WRC-2000)
- 9.7B  $c)^{17,18}$  for a non-geostationary-satellite system in the fixed-satellite service in certain frequency bands, in respect of a specific earth station in a geostationary-satellite network in the fixed-satellite service. (WRC-2000)

<sup>&</sup>lt;sup>12</sup> **A.9.II.1** These procedures are also applicable for earth stations of the Earth exploration-satellite, space research, space operation and radiodetermination-satellite services intended to be used while in motion or during halts at unspecified points.

A.9.II.2 The word "coordination" as used throughout this Article refers also to the process of seeking an agreement of other administrations when required under No. 9.21.

<sup>14</sup> **9.6.1** In the case of coordination of an assignment in a satellite network, an administration may act on behalf of a group of named administrations. Whenever, under this provision, an administration acts on behalf of a group of named administrations, all members of the group retain the right to respond in respect of their own services which could affect or be affected by the proposed assignment.

<sup>&</sup>lt;sup>15</sup> **9.6.2** In all cases, the coordination of an earth station with terrestrial stations or other earth stations operating in the opposite direction of transmission shall remain within the authority of the administration on the territory of which this station is located.

<sup>16</sup> **9.6.3** Unless otherwise specified, coordination under any of the particular sharing situations defined in Nos. **9.7** to **9.21** is not applicable when limits for that sharing situation are specified elsewhere in these Regulations. (WRC-03)

<sup>9.7</sup>A.1 and 9.7B.1 The coordination of a specific earth station under Nos. 9.7A or 9.7B shall remain within the authority of the administration on whose territory the station is located. (WRC-2000)

<sup>9.7</sup>A.2 and 9.7B.2 Coordination information relating to a specific earth station received by the Bureau prior to 30 June 2000 is considered as complete information under Nos. 9.7A or 9.7B from the date of receipt of complete information for the associated satellite network under No. 9.7, provided that the maximum isotropic antenna gain, the lowest total receiving system noise temperature of the earth station and the necessary bandwidth of the emission received by the earth station are equal to those of any typical earth station included in the coordination request for the geostationary-satellite network in the fixed-satellite service. (WRC-2000)

- **9.8** (SUP WRC-2000)
- **9.9** (SUP WRC-2000)
- **9.10** Not used;
- 9.11 d) for a space station in the broadcasting-satellite service in any band shared on an equal primary basis with terrestrial services and where the broadcasting-satellite service is not subject to a plan, in respect of terrestrial services;
- 9.11A e) for a station for which the requirement to coordinate is included in a footnote to the Table of Frequency Allocations referring to this provision, the provisions of Nos. 9.12 to 9.16 are applicable; (WRC-2000)
- 9.12 f) for a station in a satellite network using a non-geostationary-satellite orbit, for which the requirement to coordinate is included in a footnote to the Table of Frequency Allocations referring to this provision or to No. 9.11A, in respect of any other satellite network using a non-geostationary-satellite orbit, with the exception of coordination between earth stations operating in the opposite direction of transmission; (WRC-2000)
- 9.12A g) for a station in a satellite network using a non-geostationary-satellite orbit, for which the requirement to coordinate is included in a footnote to the Table of Frequency Allocations referring to this provision or to No. 9.11A, in respect of any other satellite network using the geostationary-satellite orbit, with the exception of coordination between earth stations operating in the opposite direction of transmission; (WRC-2000)
- 9.13 *h)* for a station in a satellite network using the geostationary-satellite orbit, for which the requirement to coordinate is included in a footnote to the Table of Frequency Allocations referring to this provision or to No. 9.11A, in respect of any other satellite network using a non-geostationary-satellite orbit, with the exception of coordination between earth stations operating in the opposite direction of transmission; (WRC-2000)
- 9.14 *i)* for a space station of a satellite network for which the requirement to coordinate is included in a footnote to the Table of Frequency Allocations referring to this provision or to No. 9.11A in respect of stations of terrestrial services where the threshold value is exceeded; (WRC-03)
- 9.15 *j)* for either a specific earth station or typical earth station of a non-geostationary satellite network for which the requirement to coordinate is included in a footnote to the Table of Frequency Allocations referring to No. 9.11A, in respect of terrestrial stations in frequency bands allocated with equal rights to space and terrestrial services and where the coordination area of the earth station includes the territory of another country; (WRC-2000)

#### **RR9-6**

- 9.16 *k)* for a transmitting station of a terrestrial service for which the requirement to coordinate is included in a footnote to the Table of Frequency Allocations referring to No. 9.11A and which is located within the coordination area of an earth station in a non-geostationary-satellite network; (WRC-2000)
- 9.17 *l)* for any specific earth station or typical mobile earth station in frequency bands above 100 MHz allocated with equal rights to space and terrestrial services, in respect of terrestrial stations, where the coordination area of the earth station includes the territory of another country, with the exception of the coordination under No. 9.15; (WRC-2000)
- 9.17A m) for any specific earth station, in respect of other earth stations operating in the opposite direction of transmission or for any typical mobile earth station in respect of specific earth stations operating in the opposite direction of transmission, in frequency bands allocated with equal rights to space radiocommunication services in both directions of transmission and where the coordination area of the earth station includes the territory of another country or the earth station is located within the coordination area of another earth station, with the exception of the coordination under No. 9.19; (WRC-03)
- 9.18 *n)* for any transmitting station of a terrestrial service in the bands referred to in No. 9.17 within the coordination area of an earth station, in respect of this earth station, with the exception of the coordination under Nos. 9.16 and 9.19; (WRC-2000)
- 9.19 o) for any transmitting station of a terrestrial service or any transmitting earth station in the fixed-satellite service (Earth-to-space) in a frequency band shared on an equal primary basis with the broadcasting-satellite service, with respect to typical earth stations included in the service area of a space station in the broadcasting-satellite service. (WRC-2000)
- **9.20** Not used;
- 9.21 p) for any station of a service for which the requirement to seek the agreement of other administrations is included in a footnote to the Table of Frequency Allocations referring to this provision. (WRC-2000)
- **9.22** Not used.
- 9.23 Whenever there is a requirement to effect more than one form of coordination in accordance with No. 9.30, the requests shall be appropriately identified by reference to Nos. 9.7 to 9.14 and 9.21, and they shall as far as possible be sent to the Bureau and, where appropriate, shall be published simultaneously.
- **9.24** and **9.25** Not used.

- 9.26 Coordination may be effected for a satellite network using the information relating to the space station, including its service area, and the parameters of one or more typical earth stations located in all or part of the service area of the space station. Coordination may also be effected for terrestrial stations using the information relating to typical terrestrial stations, except for those mentioned in Nos. 11.18 to 11.23.
- **9.27** Frequency assignments to be taken into account in effecting coordination are identified using Appendix **5**.
- 9.28 In the case of requests for coordination under No. 9.29, the requesting administration shall, by applying the calculation method and criteria contained in Appendix 5 to those frequency assignments, identify, to the extent possible, the administrations with which coordination is to be effected.
- **9.29** Requests for coordination made under Nos. **9.15** to **9.19** shall be sent by the requesting administration to the identified administrations, together with the appropriate information listed in Appendix 4 to these Regulations.
- 9.30 Requests for coordination made under Nos. 9.7 to 9.14 and 9.21 shall be sent by the requesting administration to the Bureau, together with the appropriate information listed in Appendix 4 to these Regulations.
- Nos. 9.15, 9.17 or 9.17A, include a copy of diagrams drawn to appropriate scale indicating, for both transmission and reception, the location of the earth station and its associated coordination area, or the coordination area related to the service area in which it is intended to operate the mobile earth station, and the data on which the diagrams are based. In respect of terrestrial stations, in the cases covered by Nos. 9.16, 9.18 and 9.19 the information shall include the locations of terrestrial stations within the coordination area of the relevant earth station.
- 9.32 If the responsible administration concludes that coordination is not required under Nos. 9.7 to 9.7B, it shall send the relevant information pursuant to Appendix 4 to the Bureau for action under No. 9.34. (WRC-2000)
- 9.32A If the responsible administration, following the application of Nos. 9.15 to 9.19, concludes that coordination is not required, it may send the relevant information pursuant to Appendix 4 to the Bureau for action under Section I of Article 11.
- 9.33 If for any reason an administration cannot act in accordance with No. 9.29, it shall seek the assistance of the Bureau. The Bureau shall then send the request for coordination to the administration concerned and take any necessary further action as appropriate under Nos. 9.45 and 9.46.

- **9.34** On receipt of the complete information sent under No. **9.30** or No. **9.32** the Bureau shall promptly:
- 9.35 a) examine that information with respect to its conformity with No. 11.31<sup>19</sup>; (WRC-2000)
- **9.36** *b)* identify in accordance with No. **9.27** any administration with which coordination may need to be effected<sup>20,21</sup>; (WRC-2000)
- 9.37 c) include their names in the publication under No. 9.38;
- 9.38 d) publish<sup>22</sup>, as appropriate, the complete information in the BR IFIC within four months. Where the Bureau is not in a position to comply with the time-limit referred to above, it shall periodically so inform the administrations, giving the reasons therefor. (WRC-2000)
- **9.39** Not used;
- 9.40 e) inform the administrations concerned of its actions and communicate the results of its calculations, drawing attention to the relevant BR IFIC.
- **9.40A** If the information is found to be incomplete, the Bureau shall immediately seek from the administration concerned any clarification required and information not provided.
- Pollowing receipt of the BR IFIC referring to requests for coordination under Nos. 9.7 to 9.7B, an administration believing that it should have been included in the request or the initiating administration believing that an administration identified under No. 9.36 in accordance with the provisions of No. 9.7 (GSO/GSO) (items 1), 2) and 3) of the frequency band column), No. 9.7A (GSO earth station/non-GSO system) or No. 9.7B (non-GSO system/GSO earth station) of Table 5-1 of Appendix 5 should not have been included in the request, shall, within four months of the date of publication of the relevant BR IFIC, inform the initiating administration or the identified administration, as appropriate, and the Bureau, giving its technical reasons for doing so, and shall request that its name be included or that the name of the identified administration be excluded, as appropriate. (WRC-2000)

<sup>9.35.1</sup> The Bureau shall include the detailed results of its examination under No. 11.31 of compliance with the limits in Tables 22-1 to 22-3 of Article 22 in the publication under No. 9.38. (WRC-2000)

<sup>&</sup>lt;sup>20</sup> **9.36.1** The list of administrations identified by the Bureau under Nos. **9.11** to **9.14** and **9.21** is only for information purposes, to help administrations comply with this procedure.

<sup>21</sup> **9.36.2** In the case of coordination under Nos. **9.7**, **9.7A** and **9.7B**, the Bureau shall also identify the specific satellite networks or earth stations with which coordination needs to be effected. In the case of coordination under No. **9.7** the list of the networks identified by the Bureau under No. **9.27** is for information purposes only, to help administrations comply with this procedure. (WRC-2000)

<sup>9.38.1</sup> If the payments are not received in accordance with the provisions of Council Decision 482, as amended, on the implementation of cost recovery for satellite network filings, the Bureau shall cancel the publication, after informing the administration concerned. The Bureau shall inform all administrations of such action and that the network specified in the publication in question no longer has to be taken into consideration by the Bureau and other administrations. The Bureau shall send a reminder to the notifying administration not later than two months prior to the deadline for the payment in accordance with Council Decision 482 unless the payment has already been received. See also Resolution 87 (WRC-03). (WRC-03)

- 9.42 The Bureau shall study this information on the basis of Appendix 5 and shall inform both administrations of its conclusions. Should the Bureau agree to include or exclude, as appropriate, the administration in the request, it shall publish an addendum to the publication under No. 9.38. (WRC-2000)
- 9.43 Those administrations not responding under No. 9.41 within the time limit specified therein shall be regarded as unaffected and the provisions of Nos. 9.48 and 9.49 shall apply.
- **9.44** The administration requesting coordination and those with which it is requested, or the Bureau when acting pursuant to No. **7.6**, may request any additional information they consider necessary.

#### Sub-Section IIB - Acknowledgement of receipt of a request for coordination

- 9.45 An administration receiving a request for coordination under No. 9.29 shall, within 30 days from the date of the request, acknowledge receipt by telegram to the requesting administration. In the absence of an acknowledgement of receipt of its request within the 30 days, the requesting administration shall send a telegram requesting an acknowledgement.
- 9.46 If there is no acknowledgement of receipt within 15 days of its second request sent under No. 9.45, the requesting administration may seek the assistance of the Bureau. In this event, the Bureau shall forthwith send a telegram to the administration which has failed to reply requesting an immediate acknowledgement.
- **9.47** If there is no acknowledgement of receipt within 30 days after the Bureau's action under No. **9.46**, it shall be deemed that the administration which has failed to acknowledge receipt has undertaken:
- 9.48 a) that no complaint will be made in respect of any harmful interference affecting its own assignments which may be caused by the assignment for which coordination was requested; and
- **9.49** *b)* that the use of its own assignments will not cause harmful interference to the assignment for which coordination was requested.

#### **Sub-Section IIC** – **Action upon a request for coordination**

**9.50** • An administration having received a request for coordination under Nos. **9.7** to **9.21**, or having been included in the procedure following action under No. **9.41**, shall promptly examine the matter with regard to interference which may be caused to or, in certain cases, by its own assignments<sup>23</sup>, identified in accordance with Appendix **5**<sup>24</sup>.

<sup>9.50.1</sup> In the absence of specific provisions in these Regulations relating to the evaluation of interference, the calculation methods and the criteria should be based on relevant ITU-R Recommendations agreed by the administrations concerned. In the event of disagreement on a Recommendation or in the absence of such a Recommendation, the methods and criteria shall be agreed between the administrations concerned. Such agreements shall be concluded without prejudice to other administrations.

<sup>&</sup>lt;sup>24</sup> **9.50.2** Where Appendix 5 specifies a period for which planned assignments may be taken into account, that period may be extended by agreement between the administrations concerned.

#### **RR9-10**

- 9.51 Following its action under No. 9.50, the administration with which coordination was sought under Nos. 9.7 to 9.7B shall, within four months of the date of publication of the BR IFIC under No. 9.38, either inform the requesting administration and the Bureau of its agreement or act under No. 9.52. (WRC-2000)
- **9.51A** Following its action under No. **9.50**, the administration with which coordination was sought under Nos. **9.15** to **9.19** shall, within four months of the date of dispatch of the coordination data under No. **9.29**, either inform the requesting administration of its agreement or act under No. **9.52**.
- 9.52 If an administration, following its action under No. 9.50, does not agree to the request for coordination, it shall, within four months of the date of publication of the BR IFIC under No. 9.38, or of the date of dispatch of the coordination data under No. 9.29, inform the requesting administration of its disagreement and shall provide information concerning its own assignments upon which that disagreement is based. It shall also make such suggestions as it is able to offer with a view to satisfactory resolution of the matter. A copy of that information shall be sent to the Bureau. Where the information relates to terrestrial stations or earth stations operating in the opposite direction of transmission within the coordination area of an earth station, only that information relating to existing radiocommunication stations or to those to be brought into use within the next three months for terrestrial stations, or three years for earth stations, shall be treated as notifications under Nos. 11.2 or 11.9.
- 9.52A In the case of coordination requested under No. 9.14, on receipt of the Special Section of the BR IFIC referred to in No. 9.38, and within the same four-month period from the publication of that Special Section, an administration in need of assistance may inform the Bureau that it has existing or planned terrestrial stations which might be affected by the planned satellite network, and may request the Bureau to determine the need for coordination by applying the Appendix 5 criteria. The Bureau shall inform the administration seeking coordination of this request, indicating the date by which it may be able to provide the results of its analysis. When these results are available, the Bureau shall inform both administrations. This request shall be considered as a disagreement, pending the results of the analysis by the Bureau of the need for coordination.
- **9.52B** When an agreement on coordination is reached, the administration responsible for the terrestrial stations or the earth station operating in the opposite direction of transmission may send to the Bureau the information concerning those stations covered by the agreement which are intended to be notified under Nos. **11.2** or **11.9**. The Bureau shall consider as notifications only that information relating to existing terrestrial or earth stations operating in the opposite direction of transmission or to those to be brought into use within the next three years.
- 9.52C For coordination requests under Nos. 9.11 to 9.14 and 9.21, an administration not responding under No. 9.52 within the same four-month period shall be regarded as unaffected and, in the cases of Nos. 9.11 to 9.14, the provisions of Nos. 9.48 and 9.49 shall apply.

- 9.52D For coordination requests under Nos. 9.12 to 9.14, forty-five days prior to the expiry of the same four-month period the Bureau shall dispatch a circular-telegram to all administrations, bringing the matter to their attention. Upon receipt of the aforementioned circular-telegram, an administration shall acknowledge receipt immediately by telegram. If no acknowledgement is received within thirty days, the Bureau shall dispatch a telegram requesting acknowledgement, to which the receiving administration shall reply within a further period of fifteen days.
- **9.53** Thereafter, the requesting and responding administrations shall make every possible mutual effort to overcome the difficulties, in a manner acceptable to the parties concerned.
- **9.53A** Upon expiry of the deadline for comments in respect of a coordination request under Nos. **9.11** to **9.14** and **9.21**, the Bureau shall, according to its records, publish a Special Section, indicating the list of administrations having submitted their disagreement or other comments within the regulatory deadline. (WRC-2000)
- **9.54** Either the administration seeking coordination or one whose assignments may be affected thereby may request additional information which it may require in order to assess the interference to its own assignments or to assist in resolving the matter.
- 9.55 All administrations may use correspondence, any appropriate means of telecommunication or meetings, as necessary, to assist in resolving the matter. The results thereof shall be communicated to the Bureau, which shall publish them in the BR IFIC, as appropriate.
- **9.56** and **9.57** Not used.
- 9.58 An administration which has initiated coordination, as well as any administration with which coordination is sought, shall communicate to the Bureau any modifications to the published characteristics of their respective networks that were required to reach agreement on the coordination. The Bureau shall publish this information in accordance with No. 9.38, indicating that these modifications resulted from the joint effort of the administrations concerned to reach agreement on coordination and that, for this reason, they should be given special consideration. These modifications may involve the application of Sub-Section IIA of Article 9 with respect to other administrations.
- **9.59** If there is disagreement between the administration seeking coordination and an administration with which coordination is sought concerning the level of acceptable interference, either may seek the assistance of the Bureau; in such a case, it shall provide the necessary information to enable the Bureau to endeavour to effect such coordination.

## Sub-Section IID – Action in the event of no reply, no decision or disagreement on a request for coordination

9.60	f, within the same four-month period specified in Nos. 9.51 or 9.51A, an
administration with	which coordination is sought under Nos. 9.7 to 9.7B and 9.15 to 9.19 fails to
reply or to give a	decision under Nos. 9.51 or 9.51A or, following its disagreement under
No. 9.52, fails to pa	ovide information concerning its own assignments on which its disagreement
is based, the reques	ing administration may seek the assistance of the Bureau. (WRC-2000)

- **9.61** The Bureau, acting on a request for assistance under No. **9.60**, shall forthwith request the administration concerned to give an early decision in the matter or provide the relevant information.
- 9.62 If the administration concerned still fails to respond within thirty days of the Bureau's action under No. 9.61, the provisions of Nos. 9.48 and 9.49 shall apply.
- 9.63 If there is continuing disagreement, or if any administration involved in the matter has requested the assistance of the Bureau, the Bureau shall seek any necessary information to enable it to assess the interference. It shall communicate its conclusions to the administrations involved.
- 9.64 If the disagreement remains unresolved after the Bureau has communicated its conclusions to the administrations involved, the administration which requested coordination shall, having regard to the other provisions of this Section, defer the submission of its notice of frequency assignments under Article 11 to the Bureau for six months from the date of the request or the BR IFIC containing the request for coordination, as appropriate.
- 9.65 If, at the date of receipt of a notice under No. 9.64 above, the Bureau has been informed of a continuing disagreement, the Bureau shall examine the notice under Nos. 11.32A or 11.33<sup>25</sup> and shall act in accordance with No. 11.38.

<sup>&</sup>lt;sup>25</sup> **9.65.1** A notice of a frequency assignment for which coordination was requested under No. **9.21** and in respect of which there is continuing disagreement shall not be examined under Nos. **11.32A** or **11.33**; it shall, however, be examined under No. **11.31**.

### ARTICLE 10 (Number not used)

# **Notification and recording of frequency assignments**<sup>1, 2, 3, 4, 5, 6</sup> (WRC-03)

#### Section I - Notification

11.1 The expression "frequency assignment", wherever it appears in this Article, shall be understood to refer either to a new frequency assignment or to a change in an assignment already recorded in the Master International Frequency Register (hereinafter called the *Master Register*).

For the broadcasting-satellite service in Region 2 and for feeder links in the fixed-satellite service for the broadcasting-satellite service in Region 2, Resolution **42** (**Rev.Orb-88**)\* is also applicable.

See also Appendix 30B for the notification and recording of assignments in the following frequency bands:

All Regions, fixed-satellite service only

4 500-4 800 MHz	(space-to-Earth)	
6725-7025 MHz	(Earth-to-space)	
10.7-10.95 GHz	(space-to-Earth)	
11.2-11.45 GHz	(space-to-Earth)	
12.75-13.25 GHz	(Earth-to-space).	(WRC-2000)

Resolution **49 (Rev.WRC-2000)**\* shall also be applied with respect to those satellite networks and satellite systems that are subject to it. (WRC-2000)

- <sup>4</sup> **A.11.4** The provisions of Appendices **30**, **30A** and **30B** do not apply to non-geostationary-satellite systems in the fixed-satellite service. (WRC-2000)
- <sup>5</sup> **A.11.4A** For the purpose of this Article, a geostationary satellite is a geosynchronous satellite with an orbit the inclination of which is less than or equal to 15°. (WRC-03)

A.11.1 See also Appendices 30 and 30A as appropriate, for the notification and recording of:

a) frequency assignments to stations in the broadcasting-satellite service in the frequency bands 11.7-12.2 GHz (in Region 3), 11.7-12.5 GHz (in Region 1) and 12.2-12.7 GHz (in Region 2);

b) frequency assignments to stations in other services to which the frequency bands referred to in § a) above are allocated in the same Region or in another Region, so far as their relationship to the broadcasting-satellite service is concerned, in the frequency bands 11.7-12.2 GHz (in Region 3), 11.7-12.5 GHz (in Region 1) and 12.2-12.7 GHz (in Region 2);

c) frequency assignments to feeder-link stations in the fixed-satellite service (Earth-to-space) in the frequency bands 14.5-14.8 GHz in Region 1 (see No. **5.510**) and in Region 3, 17.3-18.1 GHz in Regions 1 and 3 and 17.3-17.8 GHz in Region 2, and to stations in other services in these bands;

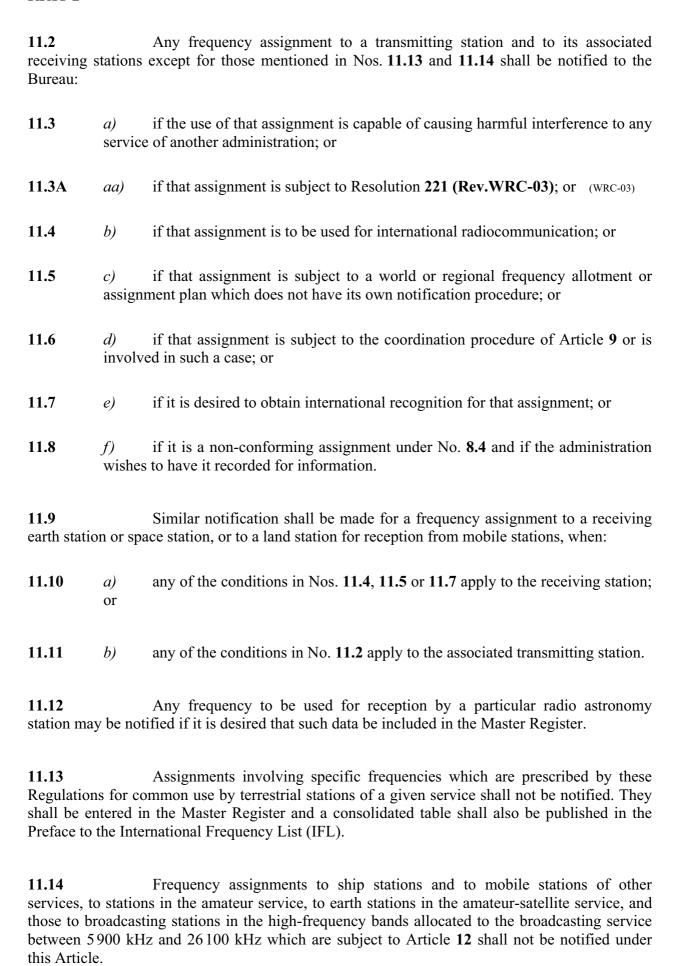
d) frequency assignments to stations in the same service or other services to which the frequency bands referred to in § c) above are allocated in the same Region or in another Region, so far as their relationship to the fixed-satellite service (Earth-to-space) in these bands is concerned.

<sup>&</sup>lt;sup>3</sup> **A.11.3** See also Resolution **51 (Rev.WRC-2000)**. (WRC-2000)

<sup>6</sup> A.11.5 See also Resolution 33 (Rev.WRC-03). (WRC-03)

<sup>\*</sup> Note by the Secretariat: This Resolution was revised by WRC-03.

#### **RR11-2**



11.15 When notifying a frequency assignment, the administration<sup>7</sup> shall provide the relevant characteristics listed in Appendix 4. Alternatively, if an administration has already communicated information to the Bureau under No. 9.30, it may identify that communication as a notification and send to the Bureau only the changes thereto.

#### **11.16** Not used.

- 11.17 Frequency assignments relating to a number of stations or earth stations may be notified in the form of the characteristics of a typical station or a typical earth station and the intended geographical area of operation. Except for mobile earth stations, individual notices of frequency assignments are however necessary in the following cases (see also No. 11.14):
- stations covered by the Allotment Plans in Appendices 25, 26 and 27;
- **11.19** *b)* broadcasting stations;
- 11.20 c) terrestrial stations within the coordination area of an earth station;<sup>8</sup>
- any terrestrial stations in bands shared with space services which exceed the limits specified in Tables 8a, 8b, 8c and 8d of Appendix 7 and in No. 21.3;8
- **11.21A** *e)* any terrestrial stations in bands listed in Table **21-2**;<sup>8</sup>
- 11.21B *f*) any terrestrial station in bands referred to in a footnote which includes a reference to No. 9.21, if it pertains to a service which is subject to the application of the procedure for seeking agreement under No. 9.21; (WRC-03)
- g) earth stations whose coordination area includes the territory of another administration, or where the earth station is located within the coordination area of an earth station operating in the opposite direction of transmission;<sup>8,9</sup> (WRC-03)
- 11.23 *h)* earth stations whose interference potential is greater than that of a coordinated typical earth station.<sup>8</sup> (WRC-03)
- Notices relating to assignments to stations of terrestrial services, except for those referred to in Nos. 11.25, 11.26 or 11.26A, shall reach the Bureau not earlier than three months before the assignments are brought into use. (WRC-03)
- Notices relating to assignments to stations in space services, and to terrestrial stations involved in coordination with a satellite network, shall reach the Bureau not earlier than three years before the assignments are brought into use.

<sup>&</sup>lt;sup>7</sup> **11.15.1** A frequency assignment to a space station or typical earth station as part of the satellite network may be notified by one administration acting on behalf of a group of named administrations. Any further notice (modification or deletion) relating to such an assignment shall, in the absence of information to the contrary, be regarded as having been submitted on behalf of the entire group.

<sup>&</sup>lt;sup>8</sup> **11.20.1**, **11.21.1**, **11.21A.1**, **11.22.1** and **11.23.1** In such cases, individual notices of frequency assignments are required for frequency bands allocated with equal rights to terrestrial and space services where coordination is required under Appendix **5**, Table 5-1.

<sup>&</sup>lt;sup>9</sup> 11.22.2 In such cases, individual notices of frequency assignments are required for frequency bands allocated with equal rights to space services, in the opposite direction of transmission, where coordination is required under Appendix 5, Table 5-1.

#### **RR11-4**

- 11.26 Notices relating to assignments for high altitude platform stations in the fixed service in the bands 47.2-47.5 GHz and 47.9-48.2 GHz shall reach the Bureau not earlier than five years before the assignments are brought into use.
- 11.26A Notices relating to assignments for high altitude platform stations operating as base stations to provide IMT-2000 in the bands identified in **5.388A** shall reach the Bureau not earlier than three years before the assignments are brought into use. (WRC-03)

### Section II – Examination of notices and recording of frequency assignments in the Master Register

- 11.27 Notices not containing those characteristics specified in Appendix 4 as mandatory or required shall be returned with comments to help the notifying administration to complete and resubmit them, unless the information not provided is immediately forthcoming in response to an inquiry by the Bureau.
- 11.28 Complete notices shall be marked by the Bureau with their date of receipt and shall be examined in the date order of their receipt. On receipt of a complete notice the Bureau shall, within no more than two months, publish its contents, with any diagrams and maps and the date of receipt, in the BR IFIC which shall constitute the acknowledgement to the notifying administration of receipt of its notice. When the Bureau is not in a position to comply with the time limit referred to above, it shall periodically so inform the administrations, giving the reasons therefore.
- 11.29 The Bureau shall not postpone the formulation of a finding on a complete notice unless it lacks sufficient data to reach a conclusion thereon. Moreover, the Bureau shall not act upon any notice having a technical bearing on an earlier notice which is still under consideration by the Bureau until it has reached a finding with respect to the earlier notice.
- 11.30 Each notice shall be examined:
- a) with respect to its conformity with the Table of Frequency Allocations<sup>10</sup> and the other provisions<sup>11</sup> of these Regulations, except those relating to conformity with the procedures for obtaining coordination or the probability of harmful interference, or those relating to conformity with a plan, as appropriate, which are the subject of the following sub-paragraphs;<sup>12</sup>

<sup>10 11.31.1</sup> Conformity with the Table of Frequency Allocations implies the successful application of No. 9.21, when necessary. However, the recording of the assignment with respect to those objecting administration(s) whose agreement(s) have not been obtained will be with a favourable finding, subject to the condition that the assignment in question shall not cause harmful interference to nor claim protection from the service(s) of the objecting administration(s) from which the agreement was sought. With respect to the administration(s) which have not objected under No. 9.21, the recording of the assignment shall also be made with a favourable finding. (WRC-03)

<sup>11</sup> **11.31.2** The "other provisions" shall be identified and included in the Rules of Procedure.

<sup>12 11.31.3</sup> Notices relating to radio astronomy stations are examined with respect to No. 11.31 only.

- b) with respect to its conformity with the procedures relating to coordination with other administrations applicable to the radiocommunication service and the frequency band concerned; or
- 11.32A c) with respect to the probability of harmful interference that may be caused to or by assignments recorded with a favourable finding under Nos. 11.36 and 11.37 or 11.38, or recorded in application of No. 11.41, or published under Nos. 9.38 or 9.58 but not yet notified, as appropriate, for those cases for which the notifying administration states that the procedure for coordination under Nos. 9.7, 9.7A, 9.7B, 9.11, 9.12, 9.12A, 9.13 or 9.14, could not be successfully completed (see also No. 9.65); 13 or (WRC-2000)
- 11.33 d) with respect to the probability of harmful interference that may be caused to or by other assignments recorded with a favourable finding in application of Nos. 11.36 and 11.37 or 11.38 or in application of No. 11.41, as appropriate, for those cases for which the notifying administration states that the procedure for coordination or prior agreement under Nos. 9.15<sup>14</sup>, 9.16<sup>14</sup> 9.17<sup>14</sup> 9.17A or 9.18<sup>14</sup> could not be successfully completed (see also No. 9.65);<sup>15</sup> or (WRC-2000)
- 11.34 *e)* where appropriate, with respect to its conformity with a world or regional allotment or assignment plan and the associated provisions.
- 11.35 In cases where the Bureau is not in a position to conduct the examination under No. 11.32A or 11.33, the Bureau shall immediately inform the notifying administration, which may then resubmit its notice under No. 11.41, under the assumption that the finding under No. 11.32A or 11.33 is unfavourable. (WRC-2000)
- When the examination with respect to No. 11.31 leads to a favourable finding, the assignment shall be recorded in the Master Register or examined further with respect to Nos. 11.32 to 11.34, as appropriate. When the finding with respect to No. 11.31 is unfavourable, the assignment shall be recorded in the Master Register for information purposes and subject to application of No. 8.5, only if the administration undertakes that it will be operated in accordance with No. 4.4; otherwise the notice shall be returned with an indication of the appropriate action.

<sup>13</sup> **11.32A.1** The examination of such notices with respect to any other frequency assignment for which a request for coordination under Nos. **9.7**, **9.7A**, **9.7B**, **9.12**, **9.12A** or **9.13**, as appropriate, has been published under No. **9.38** but not yet notified shall be effected by the Bureau in the order of their publication under the same number using the most recent information available. (WRC-2000)

<sup>14</sup> **11.33.1** When typical earth stations are involved, administrations are required to furnish the necessary information to enable the Bureau to effect the examination.

<sup>15</sup> **11.33.2** The examination under No. **11.33** shall also take into account assignments for terrestrial services which are in use or which are to be brought into use within the next three years and have been communicated to the Bureau as a result of continuing disagreement in coordination.

#### **RR11-6**

- 11.37 When the examination with respect to No. 11.32 leads to a favourable finding, the assignment shall be recorded in the Master Register indicating the administrations with which the coordination procedure has been completed. When the finding is unfavourable, the notice shall be returned to the notifying administration, with an indication of the appropriate action, if Nos. 11.32A or 11.33 do not apply.
- 11.38 When the examination with respect to Nos. 11.32A or 11.33 leads to a favourable finding, the assignment shall be recorded in the Master Register indicating the names of the administrations with which coordination was completed and those with which it was not completed but in respect of which the finding was favourable. When the finding is unfavourable, the notice shall be returned with an indication of the appropriate action.
- 11.39 When the examination with respect to No. 11.34 leads to a favourable finding, the assignment shall be recorded in the Master Register. When the finding is unfavourable, the notice shall be returned to the notifying administration, with an indication of the appropriate action. However, notices under Appendices 25, 26 or 27 which are in accordance with the technical principles of the relevant appendix but not with the associated allotment plan shall be treated as follows: (WRC-03)
- 11.39A In the case of a notice in conformity with the technical principles of Appendix 27, but not in conformity with the Allotment Plan, the Bureau shall examine whether the protection specified in Appendix 27 is afforded to the allotments in the Plan and to assignments already recorded in the Master Register with a favourable finding.
- 11.39B When the examination under No. 11.39A leads to a favourable finding, the assignment shall be recorded in the Master Register. When the finding is unfavourable, the assignment shall be recorded in the Master Register with a symbol indicating that it shall cause no harmful interference to any frequency assignment which is either in conformity with the Allotment Plan or recorded in the Master Register with a favourable finding with respect to No. 11.39A.
- 11.39C A notice in conformity with the technical principles of Appendix 26, but not in conformity with the Allotment Plan, shall be examined with respect to the allotments in Part III of Appendix 26.

<sup>16 11.37.1</sup> When the agreement of the administrations affected has been obtained only for a specified period, the Bureau shall be notified accordingly and the frequency assignment shall be recorded in the Master Register with a note indicating that the frequency assignment is valid only for the period specified. The notifying administration using the frequency assignment over a specified period shall not subsequently use this circumstance to justify continued use of the frequency beyond the period specified if it does not obtain the agreement of the administration(s) concerned.

<sup>17</sup> **11.37.2** When a frequency assignment to a space station in the broadcasting-satellite service in a non-planned band is recorded in the Master Register, a note shall be entered in the remarks column indicating that such recording does not prejudge in any way the decisions to be included in the agreements and associated plans referred to in Resolution **507**.

- 11.39D When the examination under No. 11.39C leads to a favourable finding, the assignment shall be recorded in the Master Register. When the finding is unfavourable, the assignment shall be recorded in the Master Register with a symbol indicating that it shall cause no harmful interference to any frequency assignment which is either in conformity with the Allotment Plan or recorded in the Master Register with a favourable finding with respect to No. 11.39C.
- 11.39E In the case of a notice not in conformity with the Allotment Plan of Appendix 25, the assignment may be recorded provisionally in the Master Register on the condition that the administration has initiated the procedure of Appendix 25 in accordance with § 25/1.23 of Section I of Appendix 25.
- 11.39F A notice which is not in conformity with the technical principles of Appendices 25, 26 or 27, as applicable, shall be returned to the notifying administration, unless the administration undertakes that it will be operated in accordance with No. 4.4; in such a case the assignment shall be recorded in the Master Register for information purposes and subject to application of No. 8.5. (WRC-03)

#### **11.40** Not used.

- 11.41 After a notice is returned under No. 11.38, should the notifying administration resubmit the notice and insist upon its reconsideration, the Bureau shall enter the assignment provisionally in the Master Register with an indication of those administrations whose assignments were the basis of the unfavourable finding<sup>18</sup>. The entry shall be changed from provisional to definitive recording in the Master Register only if the Bureau is informed that the new assignment has been in use, together with the assignment which was the basis for the unfavourable finding, for at least four months without any complaint of harmful interference being made (see Nos. 11.47 and 11.49).
- 11.41A Should the assignments that were the basis of the unfavourable finding under Nos. 11.32A or 11.33 not be brought into use within the period specified in Nos. 11.24, 11.25 or 11.44, as appropriate, then the finding of the assignments resubmitted under No. 11.41 shall be reviewed accordingly.
- 11.42 Should harmful interference be caused by an assignment recorded under No. 11.41 to any recorded assignment which was the basis of the unfavourable finding, the station using the frequency assignment recorded under No. 11.41 shall, upon receipt of advice thereof, immediately eliminate this harmful interference.
- 11.43 In every case when a new assignment is recorded in the Master Register it shall, in accordance with the provisions of Article 8 of this Chapter, include an indication of the finding reflecting the status of the assignment. This information shall also be published in the BR IFIC.

<sup>18</sup> **11.41.1** The entry shall be definitive in the case of a frequency assignment to a receiving station, under the condition that the notifying administration has undertaken that no complaint will be made in respect of any harmful interference which may be caused to that assignment by the assignment which was the basis for the unfavourable finding.

#### **RR11-8**

11.43A A notice of a change in the characteristics of an assignment already recorded, as specified in Appendix 4, shall be examined by the Bureau under Nos. 11.31 to 11.34, as appropriate. Any change to the characteristics of an assignment that has been notified and confirmed as having been brought into use shall be brought into use within five years from the date of the notification of the modification. Any change to the characteristics of an assignment that has been notified but not yet brought into use shall be brought into use within the period provided for in No. 11.44.

11.43B In the case of a change in the characteristics of an assignment which is in conformity with No. 11.31, should the Bureau reach a favourable finding with respect to Nos. 11.32 to 11.34, as appropriate, or find that the changes do not increase the probability of harmful interference to assignments already recorded, the amended assignment shall retain the original date of entry in the Master Register. The date of receipt by the Bureau of the notice relating to the change shall be entered in the Master Register.

11.43C Where the notifying administration resubmits the notice and the Bureau finds that the coordination procedures specified in No. 11.32 have been successfully completed with all administrations whose space or terrestrial radiocommunication stations may be affected, the assignment shall be recorded in the Master Register. The date of receipt by the Bureau of the original notice shall be entered in the appropriate column of the Master Register. The date of receipt by the Bureau of the resubmitted notice shall be entered in the "Remarks" column.

11.43D Where the notifying administration resubmits the notice with a request that the Bureau effect the required coordination under Nos. 9.7 to 9.19, the Bureau shall take the necessary action in accordance with the relevant provisions of Articles 9 and 11, as appropriate. However, in any subsequent recording of the assignment, the date of receipt by the Bureau of the resubmitted notice shall be entered in the "Remarks" column.

11.44 The notified date<sup>19</sup> of bringing into use of any assignment to a space station of a satellite network shall be not later than seven years following the date of receipt by the Bureau of the relevant complete information under No. 9.1 or 9.2, as appropriate. Any frequency assignment not brought into use within the required period shall be cancelled by the Bureau after having informed the administration at least three months before the expiry of this period. (WRC-03)

<sup>19</sup> **11.44.1** In the case of space station frequency assignments that are brought into use prior to the completion of the coordination process, and for which the Resolution **49** (Rev.WRC-03) data have been submitted to the Bureau, the assignment shall continue to be taken into consideration for a maximum period of seven years from the date of receipt of the relevant information under No. **9.1**. If the first notice for recording of the assignments in question under No. **11.15** has not been received by the Bureau by the end of this seven-year period, the assignments shall no longer be taken into account by the Bureau and administrations. The Bureau shall inform the notifying administration of its pending actions three months in advance.

In the case of satellite networks for which relevant advance publication information has been received prior to 22 November 1997, the corresponding period will be nine years from the date of publication of this information. (WRC-2000)

11.44A A notice not conforming to No. 11.44 shall be returned to the notifying administration with a recommendation to restart the advance publication procedure.

```
11.44B
            (SUP - WRC-03)
11.44C
            (SUP - WRC-03)
11.44D
            (SUP - WRC-03)
11.44E
            (SUP - WRC-03)
11.44F
            (SUP - WRC-03)
11.44G
            (SUP - WRC-03)
11.44H
            (SUP - WRC-03)
11.44I
            (SUP - WRC-03)
```

- 11.45 The notified date of bringing into use of an assignment to a terrestrial station will be extended at the request of the notifying administration by not more than six months.
- 11.46 In applying the provisions of this Article, any resubmitted notice which is received by the Bureau more than six months after the date on which the original notice was returned by the Bureau shall be considered to be a new notice.
- All frequency assignments notified in advance of their being brought into use shall be entered provisionally in the Master Register. Any frequency assignment provisionally recorded under this provision shall be brought into use by the date specified in the notice, or by the date of expiry of the extension granted under No. 11.44 or No. 11.45. Within thirty days of such an assignment being brought into use, the notifying administration shall so inform the Bureau. If the Bureau does not receive that confirmation within the above period, after sending a reminder, it shall cancel the entry. The Bureau shall however inform the administration concerned before taking such action.
- 11.48 If, after the expiry of the period of seven years from the date of receipt of the relevant complete information referred to in No. 9.1 or 9.2, as appropriate, the administration responsible for the satellite network has not brought the frequency assignments to stations of the network into use, the corresponding information published under Nos. 9.2B and 9.38, as appropriate, shall be cancelled, but only after the administration concerned has been informed at least three months before the expiry date referred to in No. 11.44. (WRC-03)
- 11.49 Where the use of a recorded assignment to a space station is suspended for a period not exceeding eighteen months, the notifying administration shall, as soon as possible, inform the Bureau of the date on which such use was suspended and the date on which the assignment is to be brought back into regular use. This latter date shall not exceed two years from the date of suspension.
- 11.50 The Bureau shall review periodically the Master Register with the aim of maintaining or improving its accuracy, with particular emphasis on the review of the findings so as to adjust them to the changing allocation situation after each conference. (WRC-03)

# Seasonal planning of the HF bands allocated to the broadcasting service between 5900 kHz and 26100 kHz

#### Section I – Introduction

12.1 The use of the frequency bands allocated to high frequency broadcasting (HFBC) between 5900 kHz and 26100 kHz shall be based on the principles given below and shall be in conformity with seasonal planning based on a coordination procedure between administrations (referred in this Article as the Procedure) described in 12.2 to 12.45. An administration may authorize a broadcasting organization (referred to in this Article as a broadcaster), among others, to act on its behalf in this coordination.

#### **Section II – Principles**

- 12.2 § 1 The Procedure shall be based on the principle of equal rights of all countries, large or small, to equitable access to these bands. Attempts shall also be made to achieve efficient use of these frequency bands, account being taken of the technical and economic constraints that may exist in certain cases. On the basis of the foregoing, the following principles shall be applied.
- 12.3 § 2 All broadcasting requirements, formulated by administrations, shall be taken into account and treated on an equitable basis, so as to guarantee the equality of rights referred to in No. 12.2, and to enable each administration to provide a satisfactory service.
- 12.4 § 3 The Procedure shall be based solely on the broadcasting requirements expected to become operational during the schedule period. It shall furthermore be flexible in order to take into account new broadcasting requirements and modifications to existing broadcasting requirements.
- 12.5 § 4 All broadcasting requirements, national<sup>1</sup> and international, shall be treated on an equal basis, with due consideration of the differences between these two kinds of broadcasting requirements.
- 12.6 § 5 In the Procedure, an attempt shall be made to ensure, as far as practicable, continuity of use of a frequency or of a frequency band.

<sup>&</sup>lt;sup>1</sup> 12.5.1 An HF broadcasting requirement is considered as being for the purposes of national coverage when the transmitting station and its associated required service area are both located within the territory of the same country.

### RR12-2

- 12.7 § 6 The Procedure shall be based on double-sideband or single-sideband emissions. Other modulation techniques recommended by ITU-R shall be permitted in place of double-sideband or single-sideband emissions, provided that the level of interference caused to existing emissions is not increased.
- 12.8 § 7 To promote efficient spectrum use, the number of frequencies used shall be the minimum necessary to provide a satisfactory quality of reception. Whenever practicable, only one frequency should be used.
- **12.9** § 8 The Procedure shall include a technical analysis, as specified in the Radio Regulations Board Rules of Procedure.
- 12.10 § 9 The Procedure should encourage administrations or broadcasters empowered to make changes to pursue a continual coordination process to resolve incompatibilities, at meetings (regional<sup>2</sup> or worldwide, bilateral or multilateral) or by correspondence.
- 12.11 § 10 Regional coordination groups, which will facilitate bilateral and multilateral coordination among administrations and broadcasters in various regions of the world, shall identify themselves to the Bureau. Administrations and broadcasters shall be urged to participate in the relevant regional coordination groups. However, such participation would be on a voluntary basis.
- 12.12 § 11 When an administration, in particular the administration of a developing country, requests assistance in the application of the Procedure, the Bureau shall take appropriate action, including, if need be, coordination of the requirements submitted by the requesting administration.
- 12.13 § 12 The regional coordination groups should follow the coordination procedures prescribed in Section III. In the process of coordinating broadcasting requirements, an attempt shall be made to obtain agreement to the maximum number of submitted requirements with the quality level acceptable to administrations or broadcasters.
- 12.14 § 13 In order to ensure maximum success from the Procedure, administrations and broadcasters shall show the utmost goodwill and mutual cooperation, and give due consideration to all the relevant technical and operational factors involved.

### Section III - The Procedure

12.15 The application of the Procedure shall be facilitated and coordinated by the Bureau as defined elsewhere in this Article.

<sup>&</sup>lt;sup>2</sup> **12.10.1** The word "regional" in this Article is not related to the ITU Regions.

- 12.16 Twice yearly, administrations shall submit their projected seasonal broadcasting schedules in the relevant frequency bands to the Bureau. These schedules shall cover the following seasonal periods:
- 12.17 Schedule A: Last Sunday in March to last Sunday in October.
- **12.18** Schedule B: Last Sunday in October to last Sunday in March.
- 12.19 Implementation of these schedules shall start at 0100 UTC.
- 12.20 If an administration considers it necessary to take account of propagation changes during the schedule period, it is recommended, for reasons of spectrum efficiency, that such requirements should be implemented on the following dates:
- **12.21** first Sunday in May;
- **12.22** first Sunday in September.
- 12.23 Implementation of these changes shall start at 0100 UTC on these dates.
- 12.24 Other start and stop dates within a schedule period may be used to accommodate requirements that have different schedule periods, e.g. special events, clock changes on different dates not coincident with the schedule period, etc.
- 12.25 Administrations may include assignments in their schedules up to one year in advance of their use.
- 12.26 In those cases where an administration does not indicate its requirements for a new seasonal schedule, the Bureau shall use the assignments from the previous corresponding seasonal schedule for this administration for the new schedule period. A note in the schedule shall be used to identify such requirements. The Bureau shall follow this practice for two consecutive schedule periods.
- 12.27 Following the action taken in No. 12.26, the Bureau shall notify the administration concerned that the schedule will not include their broadcasting requirements unless the administration advises otherwise.
- 12.28 When an administration decides to cease its broadcasting service in the HF bands, it shall notify the Bureau of that decision.
- 12.29 The frequencies in the schedules should be those that will be used during the season concerned, and should be the minimum number required to provide satisfactory reception of the programmes in each of the areas and for each of the periods intended. In each schedule, to the maximum possible extent, the frequencies to be used in each reception area should remain unchanged from season to season.
- 12.30 Administrations are encouraged to coordinate their schedules with other administrations as far as possible prior to submission. An administration may, on behalf of a group of administrations, submit their coordinated schedules, the frequencies of which shall however have no priority for use over those submitted by other administrations.

### **RR12-4**

- 12.31 The closing dates for receipt by the Bureau of the schedules relating to the two seasons referred to in No. 12.17 and 12.18 shall be established and published by the Bureau.
- 12.32 The schedules shall be submitted with the relevant data as specified in Appendix 4.
- 12.33 Upon receipt of the schedules, the Bureau shall, in accordance with the Rules of Procedure, validate the data where necessary, perform a compatibility analysis and prepare the tentative high frequency broadcasting schedules (the Tentative Schedules). These Schedules shall include all assignments where administrations gave no alternatives, the selections made by the Bureau from any alternatives given, and the frequencies selected by the Bureau in cases where the need for its assistance was indicated by their intentional omission from the individual schedules. (WRC-03)
- 12.34 The Tentative Schedules shall be published two months and one month before the start of each of the two schedule periods in Nos. 12.17 and 12.18. (WRC-03)
- 12.35 Administrations should examine the Tentative Schedule and should coordinate their frequency schedules to resolve or to minimize, as far as possible, any incompatibilities identified by the compatibility analysis, or by the monitoring results of similar assignments, or by a combination of both.
- 12.36 Coordination shall be achieved through bilateral or multilateral meetings of administrations or broadcasters or other means acceptable to the parties concerned.
- Administrations, either jointly or separately, shall inform the Bureau, as quickly as possible, but no later than two weeks prior to the start of the schedule period, of any changes to their requirements resulting from the coordination process. The Bureau shall prepare a new consolidated high frequency broadcasting schedule (the Schedule), and shall perform a new compatibility analysis. The Bureau shall publish the Schedule and the results of the compatibility analysis at the start of the relevant broadcasting season.
- Administrations shall notify the Bureau of changes to their schedules as quickly as possible and the Bureau shall update and make available the Schedule on a monthly basis. The Bureau shall perform new compatibility analyses and publish the updated Schedule and the results of these analyses at regular intervals during the season. (WRC-03)
- 12.39 To facilitate the coordination process, the Bureau shall also forward the schedules to the regional coordination groups.
- 12.40 Regional coordination groups should consider communicating with administrations and broadcasters through the use of any appropriate, mutually agreeable means, such as e-mail, news-groups, bulletin boards and other forms of electronic data transfer.
- 12.41 Each regional coordination group should consider appointing a steering committee to ensure smooth progress of the coordination process.

- During and after the coordination process, the regional coordination groups shall exchange schedule data among themselves with a view to further enhancing the efficacy of the coordination process.
- 12.43 One month after the end of a season, the Bureau shall publish the final high frequency broadcasting schedule (the Final Schedule). If any changes have been notified to the Bureau since the previous consolidated Schedule, the Bureau shall also perform a compatibility analysis and publish it with the Final Schedule.
- 12.44 The Bureau should, as and when required, convene joint meetings of the representatives of all the regional coordination groups to develop strategies for further reduction of incompatibilities and to discuss related matters. The outcome of these meetings shall be circulated among the regional groups and administrations.
- 12.45 In a case of harmful interference involving the application of the provisions of Article 15, administrations are urged to exercise the utmost goodwill and mutual cooperation, taking into account all the relevant technical and operational factors of the case.

### Instructions to the Bureau

# Section 0 — Development of the Rules of Procedure and proposals to resolve inconsistencies encountered in the application of the Radio Regulations (WRC-03)

- 13.0.1 The Board shall develop a new Rule of Procedure only when there is a clear need with proper justification for such a Rule. For all such Rules, the Board shall submit to the coming world radiocommunication conference the necessary modifications to the Radio Regulations, to alleviate such difficulties or inconsistencies and include its suggestions in the Report of the Director to the next world radiocommunication conference. (WRC-03)
- 13.0.2 If such a need is not identified under No. 13.0.1, the Board shall submit also to the coming world radiocommunication conference the necessary modifications to the Radio Regulations to alleviate such difficulties or inconsistencies. (WRC-03)

### Section I – Assistance to administrations by the Bureau

- 13.1 When an administration has difficulty in applying the procedures of Articles 9 and 11 and Appendices 30, 30A and 30B, the Bureau shall, upon request, endeavour to assist in such cases.
- When an administration has difficulty in resolving a case of harmful interference and seeks the assistance of the Bureau, the latter shall, as appropriate, help in identifying the source of the interference and seek the cooperation of the responsible administration in order to resolve the matter, and prepare a report for consideration by the Board, including draft recommendations to the administrations concerned.
- 13.3 When an administration so requests, the Bureau shall, using such means at its disposal as are appropriate in the circumstances, conduct a study of reported cases of alleged contravention or non-observance of these Regulations and shall prepare a report for consideration by the Board, including draft recommendations to the administrations concerned.

### Section II - Maintenance of the Master Register and of World Plans by the Bureau

- 13.4 The Bureau shall be solely responsible for maintenance of the Master Register in accordance with the Rules of Procedure, and shall:
- 13.5 a) following consultation with administrations, from time to time make any necessary adjustments to the format, structure and presentation of data in the Master Register;

### RR13-2

- assignment has not been brought into regular operation in accordance with the notified required characteristics as specified in Appendix 4, or is not being used in accordance with those characteristics, the Bureau shall consult the notifying administration and, subject to its agreement or in the event of non-response after the dispatch of two consecutive reminders, each within a three-month period, shall either cancel, or suitably modify, or retain the basic characteristics of the entry. A decision of the Bureau to cancel the entry in the event of non-response shall be confirmed by the Board.
- 13.7 c) enter in the Master Register and publish in the Preface to the International Frequency List (IFL) all frequencies prescribed by these Regulations for common use;
- 13.8 d) make appropriate entries in the Master Register resulting from its examinations of frequency assignment notices in accordance with Article 11;
- *e)* maintain and periodically update the Preface to the IFL.
- 13.10 The Bureau shall also compile, for publication by the Secretary-General in the form of the IFL, comprehensive listings of entries extracted from the Master Register and such other extracts as may periodically be required.
- 13.11 The Bureau shall maintain master copies of all world frequency allotment or assignment plans contained in Appendices to these Regulations, or adopted by world conferences convened by the Union, including, where applicable, the carrier-to-interference ratios, or margins, as appropriate, associated with each assignment or allotment, and incorporating any modifications resulting from the successful application of the relevant modification procedure, and shall provide such copies in an appropriate form for publication by the Secretary-General when justified by circumstances.

### Section III - Maintenance of the Rules of Procedure by the Bureau

- 13.12 The Board shall approve a set of Rules of Procedure to govern its own activities and those of the Bureau in the application of the Radio Regulations, to ensure the impartial, accurate and consistent processing of frequency assignment notices and to assist in the application of these Regulations.
- **13.12A** In the preparation and development of the Rules of Procedure, the Board, the Bureau and administrations shall apply the following steps:
  - a) the Bureau shall also publish under No. 13.17, on the ITU website, a list of future proposed Rules and the time-frame for their consideration by the Board and for comments by administrations on the list of future proposed Rules;
  - b) any practice used by the Bureau in the application of the provisions of the Radio Regulations shall be identified and proposed for inclusion in the Rules of Procedure in accordance with the procedures of this section;

- c) all draft Rules prepared by the Bureau shall be available to administrations on the ITU website and by Circular Letter at least ten weeks prior to the start of the Board meeting;
- *d*) any comments on these draft Rules of Procedure from administrations shall be submitted to the Bureau at least four weeks before the start of the Board meeting;
- e) in submitting comments administrations should, if possible, suggest the actual text of their proposed Rules;
- f) all comments from administrations shall be posted on the ITU website. However, those comments that do not meet the above time-limits shall not be considered by the Board;
- g) any Rules of Procedure are to be in conformity with the spirit and principle of the Constitution, Convention and the Radio Regulations and shall avoid any relaxation to the application of the corresponding provisions of the Radio Regulation to which the Rules make reference. (WRC-03)
- 13.13 The Rules of Procedure shall include, inter alia, calculation methods and other data required for the application of these Regulations. These shall be based upon the decisions of world radiocommunication conferences and the Recommendations of the Radiocommunication Sector. Where requirements arise for new data for which there are no such decisions or Recommendations the Bureau shall develop such data in accordance with No. 13.14, and shall revise them when appropriate decisions or Recommendations are available.
- 13.14 The Bureau shall submit to the Board the final drafts of all proposed changes to the Rules of Procedure. The Rules of Procedure approved by the Board shall be published and shall be open for comment by administrations. In case of continuing disagreement, the matter shall be submitted by the Director in his report, with the agreement of the concerned administration, to the next world radiocommunication conference. The Director of the Bureau shall also inform the appropriate study groups of this matter. Pending resolution of the matter, the Board and the Bureau shall continue to use the particular Rule of Procedure in dispute but, following resolution of the matter by a decision of a world radiocommunication conference, the Board shall promptly review and revise as necessary the Rules of Procedure and the Bureau shall review all relevant findings.
- 13.15 If an administration, or the Board or the Bureau identifies a need for a special study, in relation to the Rules of Procedure, of any provisions of these Regulations or of a regional agreement with an associated frequency allotment or assignment plan, the case shall be handled under No. 13.14. The same shall apply if as a consequence of the review of a finding or other action by the Board it is necessary to re-examine the Rules of Procedure.
- 13.16 The Rules of Procedure shall be maintained and published in a form that will facilitate easy modification and maximize their value to administrations and other users.

### Section IV - Board documents

- 13.17 The Bureau shall, where appropriate, prepare draft modifications or additions to the Rules of Procedure which shall be made available for comment before being submitted to the Board. One week beforehand, the draft agenda of each Board meeting shall be sent by facsimile, or mailed, to all administrations and shall also be made available in electronic form. At the same time, all documents which are both referred to in that draft agenda and available at that time shall be sent by facsimile, or mailed, to those administrations requesting them as well as simultaneously being made accessible in electronic form.
- 13.18 Within one week after a meeting of the Board, a summary of all decisions, including the reasons for each decision, taken in that meeting shall be made available on the ITU website. After each Board meeting the approved minutes of that meeting shall normally be circulated at least one month before the start of the following meeting to administrations by means of a circular letter and these approved minutes shall also be made available on the ITU website. (WRC-03)
- 13.19 A copy of all documents considered at the Board's meetings, including the minutes, shall be available for public inspection by administrations in the offices of the Bureau, and shall be made available in electronic form as soon as possible. (WRC-2000)

### Procedure for the review of a finding or other decision of the Bureau

- Any administration may request a review of a finding, a review of the results of a special study under these Regulations or under a regional agreement and plan, or a review of any other decision of the Bureau. The review of a finding may also be undertaken on the initiative of the Bureau itself when it considers this is justified.
- 14.2 For this purpose, the administration concerned shall submit a request for a review to the Bureau; it shall also cite the relevant provisions of the Radio Regulations and other references and shall state the action it seeks.
- 14.3 The Bureau shall promptly acknowledge receipt of the request and shall consider the matter forthwith. Thereafter, every effort shall be made with the administration concerned to resolve the matter without adversely affecting the interests of other administrations.
- 14.4 If the outcome of the review successfully resolves the matter with the requesting administration without adversely affecting the interests of other administrations, the Bureau shall publish an outline of the review, the arguments, the settlement and any implications affecting other administrations for the information of all Members of the Union. If this review results in a modification to a finding previously formulated by the Bureau, the Bureau shall reapply the relevant steps of the procedure under which the previous finding had been formulated, including, if appropriate, removal of the corresponding entries from the Master Register or any consequential effect on notices subsequently received by the Bureau.
- 14.5 If the outcome of the review does not successfully resolve the matter, or if it would adversely affect the interests of other administrations, the Bureau shall prepare a report and send it in advance to the administration which requested the review and to any others concerned in order to enable them, if they so desire, to address the Board. The Bureau shall then send the report with all supporting documentation to the Board.
- The decision of the Board on the review, to be taken in accordance with the Convention, shall be regarded as final in so far as the Bureau and the Board are concerned. That decision, together with the supporting information, shall be published as under No. 14.4. If the review results in a modification to a finding previously formulated by the Bureau, the Bureau shall re-apply the relevant steps of the procedure under which the previous finding had been formulated, including, if appropriate, removal of the corresponding entries from the Master Register or any consequential effect on notices subsequently received by the Bureau. However, if the administration which requested the review disagrees with the Board's decision it may raise the matter at a world radiocommunication conference. (WRC-2000)
- 14.7 The Bureau shall then initiate all other necessary action decided by the Board.
- 14.8 Following resolution of the matter by a decision at a world radiocommunication conference, the Bureau shall promptly take the consequential actions, including a request to the Board for reviewing all relevant findings, if necessary.

CHAPTER IV

Interferences

### **Interferences**

### **Section I – Interference from Radio Stations**

- 15.1 § 1 All stations are forbidden to carry out unnecessary transmissions, or the transmission of superfluous signals, or the transmission of false or misleading signals, or the transmission of signals without identification (except as provided for in Article 19).
- 15.2 § 2 Transmitting stations shall radiate only as much power as is necessary to ensure a satisfactory service.
- 15.3 § 3 In order to avoid interference (see also Article 3 and No. 22.1):
- 15.4 a) locations of transmitting stations and, where the nature of the service permits, locations of receiving stations shall be selected with particular care;
- 15.5 b) radiation in and reception from unnecessary directions shall be minimized by taking the maximum practical advantage of the properties of directional antennae whenever the nature of the service permits;
- the choice and use of transmitters and receivers shall be in accordance with the provisions of Article 3;
- the conditions specified under No. 22.1 shall be fulfilled.
- 15.8 § 4 Special consideration shall be given to avoiding interference on distress and safety frequencies, those related to distress and safety identified in Article 31 and Appendix 13, and those related to safety and regularity of flight identified in Appendix 27. (WRC-2000)
- 15.9 § 5 The class of emission to be employed by a station should be such as to achieve minimum interference and to assure efficient spectrum utilization. In general this requires that in selecting the class of emission to meet these objectives every effort shall be made to minimize the bandwidth occupied, taking into account the operational and technical considerations of the service to be performed.
- 15.10 § 6 The out-of-band emissions of transmitting stations should not cause harmful interference to services which operate in adjacent bands in accordance with these Regulations and which use receivers in conformity with Nos. 3.3, 3.11, 3.12, 3.13 and relevant ITU-R Recommendations.
- 15.11 § 7 If, while complying with the provisions of Article 3, a station causes harmful interference through its spurious emissions, special measures shall be taken to eliminate such interference.

# Section II – Interference from electrical apparatus and installations of any kind except equipment used for industrial, scientific and medical applications

15.12 § 8 Administrations shall take all practicable and necessary steps to ensure that the operation of electrical apparatus or installations of any kind, including power and telecommunication distribution networks, but excluding equipment used for industrial, scientific and medical applications, does not cause harmful interference to a radiocommunication service and, in particular, to a radionavigation or any other safety service operating in accordance with the provisions of these Regulations<sup>1</sup>.

## Section III – Interference from equipment used for industrial, scientific and medical applications

15.13 § 9 Administrations shall take all practicable and necessary steps to ensure that radiation from equipment used for industrial, scientific and medical applications is minimal and that, outside the bands designated for use by this equipment, radiation from such equipment is at a level that does not cause harmful interference to a radiocommunication service and, in particular, to a radionavigation or any other safety service operating in accordance with the provisions of these Regulations<sup>1</sup>.

### Section IV - Tests

- 15.14 § 10 1) Before authorizing tests and experiments in any station, each administration, in order to avoid harmful interference, shall prescribe the taking of all possible precautions such as the choice of frequency and of time and the reduction or, in all cases where this is possible, the suppression of radiation. Any harmful interference resulting from tests and experiments shall be eliminated with the least possible delay.
- 15.15 2) For the identification of transmissions made during tests, adjustments or experiments, see Article 19.
- 15.16 3) In the aeronautical radionavigation service, it is undesirable, for safety reasons, to transmit the normal identification during emissions conducted to check or adjust equipment already in service. Unidentified emissions should however be restricted to a minimum.
- 15.17 4) Signals for testing and adjustment shall be chosen in such a manner that no confusion will arise with a signal, abbreviation, etc., having a special meaning defined by these Regulations or by the International Code of Signals.
- 15.18 5) For testing stations in the mobile service see No. 57.9.

<sup>&</sup>lt;sup>1</sup> **15.12.1** and **15.13.1** In this matter, administrations should be guided by the latest relevant ITU-R Recommendations.

### **Section V – Reports of Infringements**

- 15.19 § 11 Infringements of the Constitution, Convention or Radio Regulations shall be reported to their respective administrations by the control organization, stations or inspectors detecting them. For this purpose they shall use forms similar to the specimen given in Appendix 9.
- 15.20 § 12 Representations relating to any serious infringement committed by a station shall be made to the administration of the country having jurisdiction over the station, by the administrations which detect it.
- **15.21** § 13 If an administration has information of an infringement of the Convention or Radio Regulations, committed by a station over which it may exercise authority, it shall ascertain the facts, fix the responsibility and take the necessary action.

### Section VI – Procedure in a case of harmful interference

- 15.22 § 14 It is essential that Member States exercise the utmost goodwill and mutual assistance in the application of the provisions of Article 45 of the Constitution and of this Section to the settlement of problems of harmful interference.
- 15.23 § 15 In the settlement of these problems, due consideration shall be given to all factors involved, including the relevant technical and operating factors, such as: adjustment of frequencies, characteristics of transmitting and receiving antennae, time sharing, change of channels within multichannel transmissions.
- 15.24 § 16 For the purpose of this Section, the term "administration" may include the centralizing office designated by the administration, in accordance with No. 16.3.
- 15.25 § 17 Administrations shall cooperate in the detection and elimination of harmful interference, employing where appropriate the facilities described in Article 16 and the procedures detailed in this Section.
- 15.26 § 18 Where practicable, and subject to agreement by administrations concerned, the case of harmful interference may be dealt with directly by their specially designated monitoring stations or by direct coordination between their operating organizations.
- 15.27 § 19 Full particulars relating to harmful interference shall, whenever possible, be given in the form indicated in Appendix 10.
- 15.28 § 20 Recognizing that transmissions on distress and safety frequencies and frequencies used for the safety and regularity of flight (see Article 31, Appendix 13 and Appendix 27) require absolute international protection and that the elimination of harmful interference to such transmissions is imperative, administrations undertake to act immediately when their attention is drawn to any such harmful interference. (WRC-2000)

### **RR15-4**

- 15.29 § 21 In cases of harmful interference where rapid action is required, communications between administrations shall be transmitted by the quickest means available and, subject to prior authorization by the administrations concerned in such cases, information may be exchanged directly between specially designated stations of the international monitoring system.
- 15.30 § 22 When a case of such harmful interference is reported by a receiving station, it shall give to the transmitting station whose service is being interfered with all possible information which will assist in determining the source and characteristics of the interference.
- 15.31 § 23 If a case of harmful interference so justifies, the administration having jurisdiction over the receiving station experiencing the interference shall inform the administration having jurisdiction over the transmitting station whose service is being interfered with, giving all possible information.
- 15.32 § 24 If further observations and measurements are necessary to determine the source and characteristics of and to establish the responsibility for the harmful interference, the administration having jurisdiction over the transmitting station whose service is being interfered with may seek the cooperation of other administrations, particularly of the administration having jurisdiction over the receiving station experiencing the interference, or of other organizations.
- 15.33 § 25 When cases of harmful interference occur as a result of emissions from space stations, the administrations having jurisdiction over these interfering stations shall, upon request from the administration having jurisdiction over the station experiencing the interference, furnish current ephemeral data necessary to allow determination of the positions of the space stations when not otherwise known.
- 15.34 § 26 Having determined the source and characteristics of the harmful interference, the administration having jurisdiction over the transmitting station whose service is being interfered with shall inform the administration having jurisdiction over the interfering station, giving all useful information in order that this administration may take such steps as may be necessary to eliminate the interference.
- 15.35 § 27 On being informed that a station over which it has jurisdiction is believed to have been the cause of harmful interference, an administration shall, as soon as possible, acknowledge receipt of that information by the quickest means available. Such acknowledgement shall not constitute an acceptance of responsibility. (WRC-2000)
- 15.36 § 28 When a safety service suffers harmful interference the administration having jurisdiction over the receiving station experiencing the interference may also approach directly the administration having jurisdiction over the interfering station. The same procedure may also be followed in other cases with the prior approval of the administration having jurisdiction over the transmitting station whose service is being interfered with.
- 15.37 § 29 An administration receiving a communication to the effect that one of its stations is causing harmful interference to a safety service shall promptly investigate the matter and take any necessary remedial action and respond in a timely manner. (WRC-2000)

- 15.38 § 30 When the service rendered by an earth station suffers harmful interference, the administration having jurisdiction over the receiving station experiencing such interference may also approach directly the administration having jurisdiction over the interfering station.
- 15.39 § 31 If the harmful interference persists in spite of the action taken in accordance with the procedures outlined above, the administration having jurisdiction over the transmitting station whose service is being interfered with may address to the administration having jurisdiction over the interfering station a report of irregularity or infraction in accordance with the provisions of Section V.
- 15.40 § 32 If there is a specialized international organization for a particular service, reports of irregularities and of infractions relating to harmful interference caused or suffered by stations in this service may be addressed to such organization at the same time as to the administration concerned.
- 15.41 § 33 1) If it is considered necessary, and particularly if the steps taken in accordance with the procedures described above have not produced satisfactory results, the administration concerned shall forward details of the case to the Bureau for its information.
- 15.42 2) In such a case, the administration concerned may also request the Bureau to act in accordance with the provisions of Section I of Article 13; but it shall then supply the Bureau with the full facts of the case, including all the technical and operational details and copies of the correspondence.
- 15.43 § 34 1) In the case where an administration has difficulty in identifying a source of harmful interference in the HF bands and urgently wishes to seek the assistance of the Bureau, it shall promptly inform the Bureau.
- 2) On receipt of this information, the Bureau shall immediately request the cooperation of appropriate administrations or specially designated stations of the international monitoring system that may be able to help in identifying the source of harmful interference.
- 15.45 3) The Bureau shall consolidate all reports received in response to requests under No. 15.44 and, using such other information as it has available, shall promptly attempt to identify the source of harmful interference.
- 15.46 4) The Bureau shall thereafter forward its conclusions and recommendations to the administration reporting the case of harmful interference. These shall also be forwarded to the administration believed to be responsible for the source of harmful interference, together with a request for prompt action.

### **International monitoring**

16.1	To assist to the extent practicable in the implementation of these Regulations,
in particular to hel	p ensure efficient and economical use of the radio-frequency spectrum and to
help in the promp	t elimination of harmful interference, administrations agree to continue the
development of me	onitoring facilities and, to the extent practicable, to cooperate in the continued
development of th	ne international monitoring system, taking into account the relevant ITU-R
Recommendations	.1

- 16.2 The international monitoring system comprises only those monitoring stations which have been so nominated by administrations in the information sent to the Secretary-General in accordance with Recommendation ITU-R SM.1139. These stations may be operated by an administration or, in accordance with an authorization granted by the appropriate administration, by a public or private enterprise, by a common monitoring service established by two or more countries, or by an international organization.
- 16.3 Each administration or common monitoring service established by two or more countries, or international organizations participating in the international monitoring system, shall designate a centralizing office to which all requests for monitoring information shall be addressed and through which monitoring information will be forwarded to the Bureau or to centralizing offices of other administrations.
- 16.4 However, these provisions shall not affect private monitoring arrangements made for special purposes by administrations, international organizations, or public or private enterprises.
- 16.5 Administrations shall, as far as they consider practicable, conduct such monitoring as may be requested of them by other administrations or by the Bureau.
- 16.6 Administrative and procedural requirements for use and operation of the international monitoring system should be in accordance with the provisions of Recommendation ITU-R SM.1139.
- 16.7 The Bureau shall record the results supplied by the monitoring stations participating in the international monitoring system, and shall prepare periodically, for publication by the Secretary-General, summaries of the useful monitoring data received by it including a list of the stations contributing the data.

<sup>&</sup>lt;sup>1</sup> **16.1.1** Information on this subject is also provided in the ITU-R Handbook on Spectrum Monitoring.

### RR16-2

16.8 When an administration, in supplying monitoring observations from one of its monitoring stations taking part in the international monitoring system, states to the Bureau that a clearly identified emission is not in conformity with these Regulations, the Bureau shall draw the attention of the administration concerned to those observations.

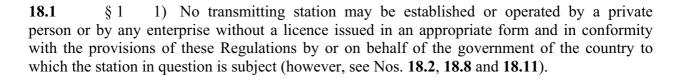
### CHAPTER V

**Administrative provisions** 

### **Secrecy**

- 17.1 In the application of the appropriate provisions of the Constitution and the Convention, administrations bind themselves to take the necessary measures to prohibit and prevent:
- 17.2 *a)* the unauthorized interception of radiocommunications not intended for the general use of the public;
- 17.3 b) the divulgence of the contents, simple disclosure of the existence, publication or any use whatever, without authorization of information of any nature whatever obtained by the interception of the radiocommunications mentioned in No. 17.2.

### Licences



- 18.2 2) However, the government of a country may conclude with the government of one or more neighbouring countries a special agreement concerning one or several stations of its broadcasting service or of its land mobile services, operating on frequencies above 41 MHz, situated in the territory of a neighbouring country and intended to improve national coverage. This agreement, which shall be compatible with the provisions of the present Regulations as well as of those regional agreements to which the countries concerned are signatories, may allow exceptions to the provisions of No. 18.1 and shall be communicated to the Secretary-General in order that it may be brought to the notice of administrations for their information.
- 18.3 3) Mobile stations which are registered in a territory or group of territories which does not have full responsibility for its international relations may be considered, in so far as the issue of licences is concerned, as subject to the authority of that territory or group of territories.
- 18.4 § 2 The holder of a licence is required to preserve the secrecy of telecommunications, as provided in the relevant provisions of the Constitution and the Convention. Moreover, the licence shall mention, specifically or by reference, that if the station includes a receiver, the interception of radiocommunication correspondence, other than that which the station is authorized to receive, is forbidden, and that in cases where such correspondence is involuntarily received, it shall not be reproduced, nor communicated to third parties, nor used for any purpose, and even its existence shall not be disclosed.
- 18.5 § 3 To facilitate the verification of licences issued to mobile stations and mobile earth stations, a translation of the text in one of the working languages of the Union shall be added, when necessary, to the text written in the national language.
- 18.6 § 4 1) The government which issues a licence to a mobile station or a mobile earth station shall indicate therein in clear form the particulars of the station, including its name, call sign and, where appropriate, the public correspondence category, as well as the general characteristics of the installation.
- 18.7 2) For land mobile stations, including stations consisting only of one or more receivers, a clause shall be included in the licence, specifically or by reference, under which the operation of these stations shall be forbidden in countries other than the country in which the licence is issued, except as may be provided by special agreement between the governments of the countries concerned.

### RR18-2

- 18.8 § 5 1) In the case of a new registration of a ship or aircraft in circumstances where delay is likely to occur in the issue of a licence by the country in which it is to be registered, the administration of the country from which the mobile station or mobile earth station wishes to make its voyage or flight may, at the request of the operating company, issue a certificate to the effect that the station complies with these Regulations. This certificate, drawn up in a form determined by the issuing administration, shall give the particulars mentioned in No. 18.6 and shall be valid only for the duration of the voyage or flight to the country in which the registration of the ship or aircraft will be effected, or for a period of three months, whichever is less.
- 18.9 2) The administration issuing the certificate shall inform the administration responsible for issuing the licence of the action taken.
- **18.10** 3) The holder of the certificate shall comply with the provisions of these Regulations applicable to licence holders.
- 18.11 § 6 In the case of hire, lease or interchange of aircraft, the administration having authority over the aircraft operator receiving an aircraft under such an arrangement may, by agreement with the administration of the country in which the aircraft is registered, issue a licence in conformity with that specified in No. 18.6 as a temporary substitute for the original licence.

### **Identification of stations**

### **Section I – General provisions**

- 19.1 § 1 All transmissions shall be capable of being identified either by identification signals or by other means¹.
  19.2 § 2 1) All transmissions with false or misleading identification are prohibited.
- 19.3 2) Where practicable and in appropriate services, identification signals should be automatically transmitted in accordance with relevant ITU-R Recommendations.
- 19.4 3) All transmissions in the following services should, except as provided in Nos. 19.13 to 19.15, carry identification signals:
- 19.5 a) amateur service;
- **19.6** *b)* broadcasting service;
- 19.7 c) fixed service in the bands below 28 000 kHz;
- 19.8 *d)* mobile service;
- 19.9 *e)* standard frequency and time signal service.
- 19.10 4) All operational transmissions by radiobeacons shall carry identification signals. However, it is recognized that, for radiobeacons and for certain other radionavigation services that normally carry identification signals, during periods of malfunction or other non-operational service the deliberate removal of identification signals is an agreed means of warning users that the transmissions cannot safely be used for navigational purposes.
- 19.11 5) All transmissions by satellite emergency position-indicating radio-beacons (EPIRBs) operating in the band 406-406.1 MHz or the band 1 645.5-1 646.5 MHz, or by EPIRBs using digital selective calling techniques, shall carry identification signals.
- 19.12 6) When identification signals are transmitted they shall comply with the provisions of this Article.
- 19.13 7) However, the requirements for certain transmissions to carry identification signals need not apply to:
- 19.14 a) survival craft stations when transmitting distress signals automatically;

<sup>&</sup>lt;sup>1</sup> **19.1.1** In the present state of the technique, it is recognized nevertheless that the transmission of identifying signals for certain radio systems (e.g. radiodetermination, radio relay systems and space systems) is not always possible.

- 19.15 *b)* emergency position-indicating radiobeacons (except for those in No. 19.11).
- 19.16 § 3 In transmissions carrying identification signals a station shall be identified by a call sign, by a maritime mobile service identity or by other recognized means of identification which may be one or more of the following: name of station, location of station, operating agency, official registration mark, flight identification number, selective call number or signal, selective call identification number or signal, characteristic of emission or other clearly distinguishing features readily recognized internationally.
- 19.17 § 4 For transmissions carrying identification signals, in order that stations may be readily identified, each station shall transmit its identification as frequently as practicable during the course of transmissions, including those made for tests, adjustments or experiments. During such transmissions, however, identification signals shall be transmitted at least hourly, preferably within the period from five minutes before to five minutes after the hour (UTC) unless to do so would cause unreasonable interruption of traffic, in which case identification shall be given at the beginning and end of transmissions.
- **19.18** § 5 Identification signals shall wherever practicable be in one of the following forms:
- 19.19 *a)* speech, using simple amplitude or frequency modulation;
- 19.20 *b)* international Morse code transmitted at manual speed;
- 19.21 c) a telegraph code compatible with conventional printing equipment;
- any other form recommended by the Radiocommunication Sector.
- 19.23 § 6 To the extent possible the identification signal should be transmitted in accordance with relevant ITU-R Recommendations.
- **19.24** § 7 Administrations should ensure that wherever practicable superimposed identification methods be employed in accordance with ITU-R Recommendations.
- 19.25 § 8 When a number of stations work simultaneously in a common circuit, either as relay stations, or in parallel on different frequencies, each station shall, as far as practicable, transmit its own identification or those of all the stations concerned.
- 19.26 § 9 Administrations shall ensure, except in the cases mentioned in Nos. 19.13 to 19.15, that all transmissions not carrying identification signals can be identified by other means when they are capable of causing harmful interference to the services of another administration operating in accordance with these Regulations.
- 19.27 § 10 Administrations shall, having regard to the provisions of these Regulations relating to the notification of assignments for recording in the Master Register, adopt their own measures to ensure compliance with the provisions of No. 19.26.

19.28 § 11 Each Member State reserves the right to establish its own measures for identifying its stations used for national defence. However, it shall use, as far as possible, call signs recognizable as such, and containing the distinctive characters of its nationality.

### Section II – Allocation of international series and assignment of call signs

**19.28A** § 11A 1) For the purpose of the supply of identification signals, a *territory* or *geographical area* shall be understood to mean the territory within the limits of which the station is located. For mobile stations, it shall be understood to mean the territory within the limits of which the responsible administration is located. A territory which does not have full responsibility for its international relations shall also be considered as a geographical area for this purpose.

19.28B 2) In all documents of the Union where the terms *allocation of call sign* series and assignment of call signs are to be used, they shall be used with the following meaning:

Identification means	Terms used in these Regulations
International series of call signs (including maritime identification digits (MIDs) and selective call numbers)	Allocation to the administration of a Member State (see definition in No. 1002 of the Constitution)
Call signs (including maritime identification digits (MIDs) and selective call numbers)	Assignment by any administration to stations operating in a territory or geographical area (see No. 19.28A)

- 19.29 § 12 1) All stations open to international public correspondence, all amateur stations, and other stations which are capable of causing harmful interference beyond the boundaries of the territory or geographical area in which they are located, shall have call signs from the international series allocated to its administration as given in the Table of Allocation of International Call Sign Series in Appendix 42.
- 19.30 2) As the need arises, ship stations and ship earth stations to which the provisions of Chapter IX apply, and coast stations or coast earth stations capable of communicating with such ship stations, shall have assigned to them maritime mobile service identities in accordance with Section VI of this Article.
- 19.31 3) It is not compulsory to assign call signs from the international series to stations identified by maritime mobile service identities or which are easily identified by other means (see No. 19.16) and whose signals of identification or characteristics of emission are published in international documents.
- 19.31A 4) Means shall be provided for uniquely identifying mobile stations operating in automated terrestrial or satellite communication systems for the purposes of answering distress calls, for avoiding interference and for billing. Identification of the mobile station by accessing a registration database is satisfactory, provided that the system can associate the mobile station calling number with the particular mobile station user. (WRC-03)

### RR19-4

- 19.32 § 13 Should the available call sign series in Appendix 42 be exhausted, new call sign series may be allocated according to the principles set out in Resolution 13 (Rev.WRC-97) relating to the formation of call signs and the allocation of new international series.
- 19.33 § 14 Between radiocommunication conferences, the Secretary-General is authorized to deal with questions relating to changes in the allocation of series of call signs, on a provisional basis, and subject to confirmation by the following conference (see also No. 19.32).
- 19.34 § 15 The Secretary-General shall be responsible for allocating maritime identification digits (MIDs) to administrations and shall regularly publish information regarding allocated MIDs.
- 19.35 § 16 The Secretary-General shall be responsible for allocating additional maritime identification digits (MIDs) to administrations within the limits specified, provided that it is ascertained that the possibilities offered by the MIDs allocated to an administration will soon be exhausted despite judicious ship station identity assignment as outlined in Section VI. (WRC-03)
- 19.36 § 17 Each administration has been allocated one or more maritime identification digit (MID) for its use. A second or subsequent MID should not be requested<sup>2</sup> unless the previously allocated MID is more than 80% exhausted in the basic category of three trailing zeros and the rate of assignments is such that 90% exhaustion is foreseen. (WRC-03)
- 19.37 § 18 The Secretary-General shall be responsible for supplying series of selective call numbers or signals (see Nos. 19.92 to 19.95) at the request of the administrations concerned.
- 19.38 § 19 1) Each administration shall choose the call signs and, if the selective calling system used is in accordance with Recommendation ITU-R M.257-3, the ship station selective call numbers and the coast station identification numbers of its stations from the international series allocated or supplied to it; and shall notify this information to the Secretary-General together with the information which is to appear in Lists I, IV, V, VI and VIIIA. These notifications do not include call signs assigned to amateur and experimental stations.
- 19.39 2) Each administration shall choose the maritime mobile service identities of its stations from the maritime identification digits allocated to it and notify this information to the Secretary-General for inclusion in the relevant lists, as provided for in Article 20.

#### **19.35.1** (SUP - WRC-03)

<sup>&</sup>lt;sup>2</sup> **19.36.1** In no circumstances may an administration claim more MIDs than the total number of its ship stations notified to ITU divided by 1 000, plus one. Administrations shall make every attempt to reuse the Maritime Mobile Service Identities (MMSI) assigned from earlier MID resources, which become redundant after ships leave their national ship registry. Such numbers should be considered for reassignment after being absent from at least two successive editions of List VIIA of the ITU service publications. Administrations seeking additional MID resources must meet the criteria of having notified all previous assignments, in accordance with No. **20.16**. This criteria applies only to MMSIs in the basic category and to all MIDs assigned to the administration. (WRC-03)

- 19.40 3) The Secretary-General shall ensure that the same call sign, the same maritime mobile service identity, the same selective call number or the same identification number is not assigned more than once and that call signs which might be confused with distress signals, or with other signals of the same nature, are not assigned.
- 19.41 § 20 1) When a fixed station uses more than one frequency in the international service, each frequency may be identified by a separate call sign used solely for this frequency.
- 19.42 2) When a broadcasting station uses more than one frequency in the international service, each frequency may be identified by a separate call sign used solely for this frequency or by some other appropriate means, such as announcing the name of the place and frequency used.
- 19.43 3) When a land station uses more than one frequency, each frequency may, if desired, be identified by a separate call sign.
- **19.44** 4) Where practicable, coast stations should use a common call sign for each frequency series<sup>3</sup>.

### **Section III – Formation of call signs**

- 19.45 § 21 1) The twenty-six letters of the alphabet, as well as digits in the cases specified below, may be used to form call signs. Accented letters are excluded.
- 19.46 2) However, the following combinations shall not be used as call signs:
- 19.47 a) combinations which might be confused with distress signals or with other signals of a similar nature;
- 19.48 b) combinations in Recommendation ITU-R M.1172 that are reserved for the abbreviations to be used in the radiocommunication services. (WRC-03)
- **19.49** (SUP WRC-03)
- 19.50 § 22 Call signs in the international series are formed as indicated in Nos. 19.51 to 19.71. The first two characters shall be two letters or a letter followed by a digit or a digit followed by a letter. The first two characters or in certain cases the first character of a call sign constitute the nationality identification<sup>4</sup>.

<sup>&</sup>lt;sup>3</sup> **19.44.1** By "frequency series" is meant a group of frequencies each of which belongs to one of the different bands between 4 000 kHz and 27 500 kHz that are allocated exclusively to the maritime mobile service.

<sup>&</sup>lt;sup>4</sup> **19.50.1** For call sign series beginning with B, F, G, I, K, M, N, R, W and 2, only the first character is required for nationality identification. In the cases of half series (i.e. when the first two characters are allocated to more than one Member State), the first three characters are required for nationality identification. (WRC-03)

### RR19-6

19.51

Land and fixed stations

19.52	§ 23	1)
	_	two characters and one letter, or
	_	two characters and one letter followed by not more than three digits (other than the digits 0 and 1 in cases where they immediately follow a letter).
19.53 fixed stati	ons con	2) However, it is recommended that, as far as possible, the call signs of sist of:
	_	two characters and one letter followed by two digits (other than the digits 0 and 1 in cases where they immediately follow a letter).
19.54		Ship stations
19.55	§ 24	1)
	_	two characters and two letters, or
	_	two characters, two letters and one digit (other than the digits 0 or 1).
<b>19.56</b> call sign c	onsistin	2) However, ship stations employing only radiotelephony may also use a ag of:
	_	two characters (provided that the second is a letter) followed by four digits (other than the digits 0 or 1 in cases where they immediately follow a letter), or
	-	two characters and one letter followed by four digits (other than the digits 0 or 1 in cases where they immediately follow a letter).
19.57		Aircraft stations
19.58	§ 25	
	_	two characters and three letters.
19.59		Ship's survival craft stations
19.60	§ 26	
	-	the call sign of the parent ship followed by two digits (other than the digits 0 or 1 in cases where they immediately follow a letter).
19.61		Emergency position-indicating radiobeacon stations
19.62	§ 27	
	_	the Morse letter B and/or the call sign of the parent ship to which the radiobeacon belongs.
19.63		Aircraft survival craft stations
19.64	§ 28	
	_	the complete call sign of the parent aircraft (see No. 19.58), followed by a single digit other than 0 or 1.

19.65 *Land mobile stations* 

### **19.66** § 29

- two characters (provided that the second is a letter) followed by four digits (other than the digits 0 or 1 in cases where they immediately follow a letter), or
- two characters and one or two letters followed by four digits (other than the digits 0 or 1 in cases where they immediately follow a letter).

19.67 Amateur and experimental stations

### **19.68** § 30 1)

- one character (provided that it is the letter B, F, G, I, K, M, N, R or W) and a single digit (other than 0 or 1), followed by a group of not more than four characters, the last of which shall be a letter, *or*
- two characters and a single digit (other than 0 or 1), followed by a group of not more than four characters, the last of which shall be a letter. (WRC-03)
- **19.68A** 1A) On special occasions, for temporary use, administrations may authorize use of call signs with more than the four characters referred to in No. **19.68**. (WRC-03)
- 19.69 2) However, the prohibition of the use of the digits 0 and 1 does not apply to amateur stations.
- 19.70 Stations in the space service
- 19.71 § 31 When call signs for stations in the space service are employed, it is recommended that they consist of:
  - two characters followed by two or three digits (other than the digits 0 and 1 in cases where they immediately follow a letter).

### Section IV – Identification of stations using radiotelephony

19.72 § 32 Stations using radiotelephony shall be identified as indicated in Nos. 19.73 to 19.82A. (WRC-03)

### **19.73** § 33 1) *Coast stations*

- a call sign (see No. 19.52); or
- the geographical name of the place as it appears in the List of Coast Stations, followed preferably by the word RADIO or by any other appropriate indication.
- **19.74** 2) *Ship stations* 
  - a call sign (see Nos. **19.55** and **19.56**); or
  - the official name of the ship preceded, if necessary, by the name of the owner on condition that there is no possible confusion with distress, urgency and safety signals; or
  - its selective call number or signal.

### **RR19-8**

- 19.75 3) Ship's survival craft stations
  - a call sign (see No. **19.60**); or
  - a signal of identification consisting of the name of the parent ship followed by two digits.
- 19.76 4) Emergency position-indicating radiobeacon stations

When speech transmission is used (see Appendix 13):

- the name and/or the call sign of the parent ship to which the radiobeacon belongs.

### **19.77** § 34 1) Aeronautical stations

- the name of the airport or geographical name of the place followed, if necessary, by a suitable word indicating the function of the station.

### 19.78 2) Aircraft stations

- a call sign (see No. 19.58), which may be preceded by a word designating the owner or the type of aircraft; *or*
- a combination of characters corresponding to the official registration mark assigned to the aircraft; *or*
- a word designating the airline, followed by the flight identification number.
- 19.79 3) In the exclusive aeronautical mobile frequency bands, aircraft stations using radiotelephony may use other methods of identification, after special agreement between governments, and on condition that they are internationally known.
- **19.80** 4) Aircraft survival craft stations
  - a call sign (see No. **19.64**).
- **19.81** § 35 1) *Base stations* 
  - a call sign (see No. 19.52); or
  - the geographical name of the place followed, if necessary, by any other appropriate indication.
- **19.82** 2) Land mobile stations
  - a call sign (see No. 19.66); or
  - the identity of the vehicle or any other appropriate indication.
- **19.82A** § 35A Amateur stations and experimental stations
  - a call sign (see No. **19.68**). (WRC-03)

### Section V – Selective call numbers in the maritime mobile service

- 19.83 § 36 When stations of the maritime mobile service use selective calling devices in accordance with Recommendations ITU-R M.257-3, ITU-R M.476-5, ITU-R M.625-3 and ITU-R M.627-1, their call numbers shall be assigned by the responsible administrations in accordance with the provisions below.
- **19.84** Formation of ship station selective call numbers and coast station identification numbers
- 19.85 § 37 1) The ten digits from 0 to 9 inclusive shall be used to form selective call numbers.
- 19.86 2) However, combinations of numbers commencing with the digits 00 (zero, zero) shall not be used when forming the identification numbers for coast stations.
- 19.87 3) Ship station selective call numbers and coast station identification numbers in the series are formed as indicated in Nos. 19.88, 19.89 and 19.90.
- **19.88** 4) Coast station identification numbers
  - four digits (see No. 19.86).
- 19.89 5) Ship station selective call numbers
  - five digits.
- **19.90** *6) Predetermined groups of ship stations* 
  - five digits consisting of:
    - the same digit repeated five times; or
    - two different digits repeated alternately.
- **19.91** Assignment of ship station selective call numbers and coast station identification numbers
- 19.92 § 38 1) In cases where selective call numbers for ship stations and identification numbers for coast stations are required for use in the maritime mobile service and the selective calling system is in accordance with Recommendation ITU-R M.257-3, the selective call numbers and identification numbers shall be supplied by the Secretary-General on request. Upon notification by an administration of the introduction of selective calling for use in the maritime mobile service:
- 19.93 *a)* selective call numbers for ships will be supplied as required in blocks of 100 (one hundred);
- 19.94 b) coast station identification numbers will be supplied in blocks of 10 (ten) to meet actual requirements;
- 19.95 c) selective call numbers for selective calling of predetermined groups of ship stations in accordance with No. 19.90 will be supplied as required as single numbers.

#### RR19-10

- 19.96 2) Each administration shall choose the selective call numbers to be assigned to its ship stations from the blocks of the series supplied to it. Administrations shall notify the Bureau immediately in accordance with No. 20.16 when assigning selective call numbers to ship stations.
- 19.96A 3) Five-digit ship station selective call numbers shall be assigned to sequential single frequency selective calling (SSFC) equipment (as described in Recommendation ITU-R M.257-3) for calling in radiotelephony and for the phasing in of narrow-band direct printing (NBDP) equipment (as described in Recommendation ITU-R M.476-5). Within one administration the same five-digit number may be used:
  - for identification of ship stations fitted with both SSFC and NBDP equipment;
  - for identification of ship stations of two different ships fitted with either SSFC or NBDP equipment only. (WRC-03)
- 19.97 4) Each administration shall choose the coast station identification numbers to be assigned to its coast stations from the blocks of the series supplied to it.

# Section VI – Maritime mobile service identities in the maritime mobile service and the maritime mobile-satellite service

- 19.99 § 39 When a station<sup>5</sup> in the maritime mobile service or the maritime mobile-satellite service is required to use maritime mobile service identities, the responsible administration shall assign the identity to the station in accordance with the provisions described in Nos. 19.100 to 19.126; in so doing, it should take into account the relevant ITU-R and ITU-T Recommendations. In accordance with No. 20.16, administrations shall notify the Bureau immediately when assigning maritime mobile service identities
- **19.100** § 40 1) Maritime mobile service identities are formed of a series of nine digits which are transmitted over the radio path in order to uniquely identify ship stations, ship earth stations, coast stations, coast earth stations and group calls.
- 19.101 2) These identities are formed in such a way that the identity or part thereof can be used by telephone and telex subscribers connected to the public telecommunications network principally to call ships automatically in the shore-to-ship direction. Access to public networks may also be achieved by means of free-form numbering plans, so long as the ship can be uniquely identified using the system's registration database (see No. 19.31A) to obtain the ship station identity, call sign or ship name and nationality. (WRC-03)

<sup>&</sup>lt;sup>5</sup> **19.99.1** In this Section a reference to a ship station or a coast station may include the respective earth stations.

19.102 3) There are four kinds of maritime mobile service identities:

19.103 i) ship station identities;

**19.104** ii) group ship station call identities;

19.105 iii) coast station identities;

**19.106** iv) group coast station call identities.

**19.107** Not used.

**19.108** B - Maritime identification digits (MIDs)

**19.108A** § 41 The maritime identification digits  $M_1I_2D_3$  are an integral part of the maritime mobile service identity and denote the geographical area of the administration responsible for the station so identified (see Nos. **19.102** to **19.106**). (WRC-03)

**19.109** (SUP - WRC-03)

**19.110** C – Ship station identities

- **19.111** § 43 1) Administrations should:
- 19.112 *a)* follow the guidelines contained in the most recent version of Recommendation ITU-R M.585 concerning the assignment and use of ship station identities; (WRC-03)
- 19.113 b) make optimum use of the possibilities of forming identities from the single MID allocated to them;
- 19.114 c) take particular care in assigning ship station identities with six significant digits (i.e. having three-trailing-zero identities), which should be assigned only to ship stations which can reasonably be expected to require such an identity for automatic access on a worldwide basis to public switched networks, in particular for mobile-satellite systems accepted for use in the GMDSS on or before 1 February 2002, as long as those systems maintain the MMSI as part of their numbering scheme. (WRC-03)
- **19.115** (SUP WRC-03)
- **19.116** (SUP WRC-03)
- 19.117 2) The 9-digit code constituting a ship station identity is formed as follows:

 $M_1I_2D_3X_4X_5X_6X_7X_8X_9$ 

wherein:

 $M_1I_2D_3$ 

represent the maritime identification digits and X is any figure from 0 to 9.

**19.118** D – Group ship station call identities

**19.119** § 44 1) Group ship station call identities for calling simultaneously more than one ship are formed as follows:

$$0_1M_2I_3D_4X_5X_6X_7X_8X_9$$

where the first figure is zero and X is any figure from 0 to 9.

19.120 2) The MID represents only the territory or geographical area of the administration assigning the group ship station call identity and does not therefore prevent group calls to fleets containing more than one ship nationality.

**19.121** E – Coast station identities

19.122 § 45 1) Coast station identities are formed as follows:

$$0_10_2M_3I_4D_5X_6X_7X_8X_9$$

where the first two figures are zeros and X is any figure from 0 to 9.

19.123 2) The MID reflects the territory or geographical area in which the coast station or coast earth station is located.

**19.124** F – Group coast station call identities

**19.125** § 46 1) Group coast station call identities for calling simultaneously more than one coast station are formed as a subset of coast station identities, as follows:

$$0_10_2M_3I_4D_5X_6X_7X_8X_9$$

where the first two figures are zeros and X is any figure from 0 to 9.

19.126 2) The MID represents only the territory or geographical area of the administration assigning the group coast station call identity. The identity may be assigned to stations of one administration which are located in only one geographical region as indicated in the relevant ITU-T Recommendations.

### Section VII - Special provisions

19.127 § 47 1) In the aeronautical mobile service, after communication has been established by means of the complete call sign, the aircraft station may use, if confusion is unlikely to arise, an abbreviated call sign or identification consisting of:

- 19.128 *a)* in radiotelegraphy, the first character and last two letters of the complete call sign (see No. 19.58);
- **19.129** *b)* in radiotelephony:
  - the first character of the complete call sign; or
  - the abbreviation of the name of the owner of the aircraft (company or individual); *or*
  - the type of aircraft;

followed by the last two letters of the complete call sign (see No. 19.58) or by the last two characters of the registration mark.

- 19.130 2) The provisions of Nos. 19.127, 19.128 and 19.129 may be amplified or modified by agreement between administrations concerned.
- **19.131** § 48 The distinguishing signals allotted to ships for visual and aural signalling shall, in general, agree with the call signs of ship stations.

### ARTICLE 20

# **Service publications** (WRC-03)

### **Section I – Titles and contents of service publications** (WRC-03)

- **20.1** § 1 The following publications shall be issued by the Secretary-General. As circumstances warrant and in response to individual requests by administrations, the published information shall also be available in computer printed form, machine-readable form, film, microfiche or by other appropriate means. (WRC-03)
- **20.2** § 2 List I The International Frequency List.
- **20.3** This List shall contain:
- 20.4 *a)* particulars of frequency assignments recorded in the Master International Frequency Register;
- 20.5 b) the frequencies (e.g. 500 kHz or 2 182 kHz) prescribed by these Regulations for common use by certain services;
- 20.6 c) the allotments in the Allotment Plans included in Appendices 25, 26 and 27.
- **20.7** § 3 List IV List of Coast Stations.
- **20.8** § 4 List  $V List \ of \ Ship \ Stations$ .
- **20.9** § 5 *List VI List of Radiodetermination and Special Service Stations.*
- **20.10** § 6 List VII A List of Call Signs and Numerical Identities of Stations Used by the Maritime Mobile and Maritime Mobile-Satellite Services.
- **20.11** (SUP WRC-2000)
- **20.12** § 8 List VIII List of International Monitoring Stations.
- **20.13** § 9 List VIII A List of Stations in the Space Radiocommunication Services and in the Radio Astronomy Service.
- **20.14** § 10 Manual for Use by the Maritime Mobile and Maritime Mobile-Satellite Services.

#### RR20-2

## **Section II – Preparation and amendment of service publications** (WRC-03)

- **20.15** § 11 The form, the content and the periodicity of each publication shall be decided by the Bureau in consultation with administrations and the international organizations concerned. (WRC-03)
- **20.16** § 12 Administrations shall take all appropriate measures to notify the Bureau immediately of any changes in the operational information contained in Lists IV, V and VI, in view of the importance of this information, particularly with regard to safety. In the case of other publications, administrations shall communicate the changes in the information contained in them as soon as possible. (WRC-03)
- **20.17** § 13 For the purpose of the service publications, a "country" shall be understood to mean the territory within the limits of which the station is located; a territory which does not have full responsibility for its international relations shall also be considered as a country for this purpose. (WRC-03)

# CHAPTER VI

**Provisions for services and stations** 

### ARTICLE 21

# Terrestrial and space services sharing frequency bands above 1 GHz

## Section I – Choice of sites and frequencies

- 21.1 § 1 Sites and frequencies for terrestrial stations and earth stations, operating in frequency bands shared with equal rights between terrestrial radiocommunication and space radiocommunication services, shall be selected having regard to the relevant ITU-R Recommendations with respect to geographical separation between earth stations and terrestrial stations.
- **21.2** § 2 1) As far as practicable, sites for transmitting<sup>1, 3</sup> stations, in the fixed or mobile service, employing maximum values of equivalent isotropically radiated power (e.i.r.p.) exceeding the values given in Table **21-1** in the frequency bands indicated, should be selected so that the direction of maximum radiation of any antenna will be separated from the geostationary-satellite orbit by at least the angle in degrees shown in the Table, taking into account the effect of atmospheric refraction<sup>2</sup>:

**TABLE 21-1** 

Frequency band (GHz)	e.i.r.p. value (dBW) (see also Nos. 21.2 and 21.4)	Minimum separation angle with respect to geostationary-satellite orbit (degrees)
1-10	+35	2
10-15	+45	1.5
25.25-27.5	+24 (in any 1 MHz band)	1.5
Other bands above 15 GHz	+55	No limit <sup>3</sup>

#### **Section II – Power limits for terrestrial stations**

21.3 § 3 1) The maximum equivalent isotropically radiated power (e.i.r.p.) of a station in the fixed or mobile service shall not exceed +55 dBW.

<sup>&</sup>lt;sup>1</sup> **21.2.1** For their own protection receiving stations in the fixed or mobile service operating in bands shared with space radiocommunication services (space-to-Earth) should also avoid directing their antennae towards the geostationary-satellite orbit if their sensitivity is sufficiently high that interference from space station transmissions may be significant.

<sup>&</sup>lt;sup>2</sup> 21.2.2 Information on this subject is given in the most recent version of Recommendation ITU-R SF.765 (see Resolution 27 (Rev.WRC-03)).

**<sup>21.2.3</sup>** Not used.

<sup>&</sup>lt;sup>3</sup> **21.2.4** For frequency bands above 15 GHz (except 25.25-27.5 GHz), there is no restriction on the angular separation for transmitting stations of the fixed or mobile service. This matter is being studied in ITU-R.

- 21.4 2) Where compliance with No. 21.2 for frequency bands between 1 GHz and 10 GHz is impracticable, the maximum equivalent isotropically radiated power (e.i.r.p.) of a station in the fixed or mobile service shall not exceed:
  - +47 dBW in any direction within 0.5° of the geostationary-satellite orbit; or
  - +47 dBW to +55 dBW, on a linear decibel scale (8 dB per degree), in any direction between  $0.5^{\circ}$  and  $1.5^{\circ}$  of the geostationary-satellite orbit, taking into account the effect of atmospheric refraction<sup>4</sup>.
- 21.5 3) The power delivered by a transmitter to the antenna of a station in the fixed or mobile services shall not exceed +13 dBW in frequency bands between 1 GHz and 10 GHz, or +10 dBW in frequency bands above 10 GHz, except as cited in No. 21.5A. (WRC-2000)
- As an exception to the power levels given in No. 21.5, the sharing environment within which the Earth exploration-satellite (passive) and space research (passive) services shall operate in the band 18.6-18.8 GHz is defined by the following limitations on the operation of the fixed service: the power of each RF carrier frequency delivered to the input of each antenna of a station in the fixed service in the band 18.6-18.8 GHz shall not exceed –3 dBW. (WRC-2000)
- 21.6 4) The limits given in Nos. 21.2, 21.3, 21.4, 21.5 and 21.5A apply, where applicable, to the services and frequency bands indicated in Table 21-2 for reception by space stations where the frequency bands are shared with equal rights with the fixed or mobile services: (WRC-2000)

Frequency band	Service	Limit as specified in Nos.
1 610-1 645.5 MHz (No. <b>5.359</b> )	Fixed-satellite	21.2, 21.3,
1 646.5-1 660 MHz (No. <b>5.359</b> )	Meteorological-satellite	21.4 and 21.5
1 980-2 010 MHz	Space research	
2010-2025 MHz (Region 2)	Space operation	
2 025-2 110 MHz	Earth exploration-satellite	
2 200-2 290 MHz	Mobile-satellite	
2 655-2 670 MHz <sup>5</sup> (Regions 2 and 3)		
2 670-2 690 MHz		
5 670-5 725 MHz (Nos. <b>5.453</b> and <b>5.455</b> )		
5 725-5 755 MHz <sup>5</sup> (Region 1 countries listed in		
Nos. <b>5.451</b> , <b>5.453</b> and <b>5.455</b> )		
5 755-5 850 MHz <sup>5</sup> (Region 1 countries listed in Nos. <b>5.451</b> , <b>5.453</b> , <b>5.455</b> and <b>5.456</b> )		
5 850-7 075 MHz		
ut.		I

TABLE **21-2** (WRC-03)

7 145-7 235 MHz\*
7 900-8 400 MHz
8 400-8 500 MHz

<sup>&</sup>lt;sup>4</sup> **21.4.1** Information on this subject is given in the most recent version of Recommendation ITU-R SF.765 (see Resolution **27** (**Rev.WRC-03**)).

<sup>\*</sup> For this frequency band only the limits of Nos. 21.3 and 21.5 apply.

TABLE **21-2** (*end*) (WRC-03)

Frequency band	Service	Limit as specified in Nos.
10.7-11.7 GHz <sup>5</sup> (Region 1)	Fixed-satellite	21.2, 21.3 and 21.5
12.5-12.75 GHz <sup>5</sup> (Nos. <b>5.494</b> and <b>5.496</b> )		
12.7-12.75 GHz <sup>5</sup> (Region 2)		
12.75-13.25 GHz		
13.75-14 GHz (Nos. <b>5.499</b> and <b>5.500</b> )		
14.0-14.25 GHz (No. <b>5.505</b> )		
14.25-14.3 GHz (Nos. <b>5.505</b> , <b>5.508</b> and <b>5.509</b> )		
14.3-14.4 GHz <sup>5</sup> (Regions 1 and 3)		
14.4-14.5 GHz		
14.5-14.8 GHz		
17.7-18.4 GHz	Fixed-satellite	21.2, 21.3, 21.5
18.6-18.8 GHz	Earth exploration-satellite	and <b>21.5A</b>
19.3-19.7 GHz	Space research	
22.55-23.55 GHz	Inter-satellite	
24.45-24.75 GHz (Regions 1 and 3)		
24.75-25.25 GHz (Region 3)		
25.25-29.5 GHz		

21.7 5) Transhorizon systems in the 1700-1710 MHz, 1980-2010 MHz, 2025-2110 MHz and 2200-2290 MHz bands may exceed the limits given in Nos. 21.3 and 21.5, but the provisions of Nos. 21.2 and 21.4 should be observed. Considering the difficult sharing conditions with other services, administrations are urged to keep the number of transhorizon systems in these bands to a minimum. (WRC-2000)

#### Section III - Power limits for earth stations

- 21.8 § 4 1) The equivalent isotropically radiated power (e.i.r.p.) transmitted in any direction towards the horizon by an earth station shall not exceed the following limits except as provided in No. 21.10 or 21.11:
  - a) in frequency bands between 1 GHz and 15 GHz +40 dBW in any 4 kHz band for  $\theta \le 0^{\circ}$  +40 + 3  $\theta$  dBW in any 4 kHz band for  $0^{\circ} < \theta \le 5^{\circ}$ ; and
  - b) in frequency bands above 15 GHz +64 dBW in any 1 MHz band for  $\theta \le 0^{\circ}$ +64 + 3  $\theta$  dBW in any 1 MHz band for  $0^{\circ} < \theta \le 5^{\circ}$ ,

where  $\theta$  is the angle of elevation of the horizon viewed from the centre of radiation of the antenna of the earth station and measured in degrees as positive above the horizontal plane and negative below it.

<sup>&</sup>lt;sup>5</sup> **21.6.1** The equality of right to operate when a band of frequencies is allocated in different Regions to different services of the same category is established in No. **4.8**. Therefore any limits concerning inter-Regional interference which may appear in ITU-R Recommendations should, as far as practicable, be observed by administrations.

#### **RR21-4**

- 21.9 2) For angles of elevation of the horizon greater than 5° there shall be no restriction as to the equivalent isotropically radiated power (e.i.r.p.) transmitted by an earth station towards the horizon.
- 21.10 3) As an exception to the limits given in No. 21.8, the equivalent isotropically radiated power (e.i.r.p.) towards the horizon for an earth station in the space research service (deep space) shall not exceed +55 dBW in any 4 kHz band in frequency bands between 1 GHz and 15 GHz, or +79 dBW in any 1 MHz band in frequency bands above 15 GHz.
- 21.11 4) The limits given in Nos. 21.8 and 21.10, as applicable, may be exceeded by not more than 10 dB. However, when the resulting coordination area extends into the territory of another country, such increase shall be subject to agreement by the administration of that country.
- 21.12 5) The limits given in No. 21.8 apply, where applicable, to the services and frequency bands indicated in Table 21-3 below for transmission by earth stations where the frequency bands are shared with equal rights with the fixed or mobile service:

TABLE **21-3** (WRC-03)

	Frequency band	Services
2 025-2 110 MHz		Fixed-satellite
5 670-5 725 MHz	(for the countries listed in No. 5.454 with respect	Earth-exploration-satellite
	to the countries listed in Nos. 5.453 and 5.455)	Meteorological-satellite
5 725-5 755 MHz <sup>6</sup>	(for Region 1 with respect to the countries listed	Mobile-satellite
3 /23-3 /33 WIIIZ	in Nos. 5.453 and 5.455)	Space operation
5755-5850 MHz <sup>6</sup>	(for Region 1 with respect to the countries listed in Nos. <b>5.453</b> , <b>5.455</b> and <b>5.456</b> )	Space research
5 850-7 075 MHz		
7 190-7 235 MHz		
7 900-8 400 MHz		
10.7-11.7 GHz <sup>6</sup>	(for Region 1)	
12.5-12.75 GHz <sup>6</sup>	(for Region 1 with respect to the countries listed in No. <b>5.494</b> )	
12.7-12.75 GHz <sup>6</sup>	(for Region 2)	
12.75-13.25 GHz		
14.0-14.25 GHz	(with respect to the countries listed in No. 5.505)	
14.25-14.3 GHz	(with respect to the countries listed in Nos. 5.505, 5.508 and 5.509)	
14.3-14.4 GHz <sup>6</sup>	(for Regions 1 and 3)	
14.4-14.8 GHz		

TABLE **21-3** (end) (WRC-03)

	Frequency band	Services
17.7-18.1 GHz		Fixed-satellite
27.0-27.5 GHz <sup>6</sup>	(for Regions 2 and 3)	Earth exploration-satellite
27.5-29.5 GHz		Mobile-satellite
31.0-31.3 GHz	(for the countries listed in No. 5.545)	Space research
34.2-35.2 GHz	(for the countries listed in No. <b>5.550</b> with respect to the countries listed in No. <b>5.549</b> )	

- 21.13 6) The equivalent isotropically radiated power (e.i.r.p.) transmitted in any direction by an earth station in the radiodetermination-satellite service in the band 1610-1626.5 MHz shall not exceed –3 dBW in any 4 kHz band.
- **21.13A** 7) In the band 13.75-14 GHz, the level of off-axis e.i.r.p. emitted by an earth station of a geostationary fixed-satellite service network with an antenna diameter smaller than 4.5 m shall not exceed the following values:

Angle off-axis (degrees)	Maximum e.i.r.p. in any 1 MHz band (dBW)
$2 \le \phi \le 7$	$43-25\log \varphi$
$7 < \varphi \le 9.2$	22
$9.2 < \phi \le 48$	$46-25\log \varphi$
$\varphi > 48$	4 (WRC-03)

### Section IV – Minimum angle of elevation of earth stations

- **21.14** § 5 1) Earth station antennae shall not be employed for transmission at elevation angles of less than 3° measured from the horizontal plane to the direction of maximum radiation, except when agreed to by administrations concerned and those whose services may be affected. In case of reception by an earth station, the above value shall be used for coordination purposes if the operating angle of elevation is less than that value.
- 21.15 2) As an exception to No. 21.14, earth station antennae in the space research service (near Earth) shall not be employed for transmission at elevation angles of less than 5°, and earth station antennae in the space research service (deep space) shall not be employed for transmission at elevation angles of less than 10°, both angles being those measured from the horizontal plane to the direction of maximum radiation. In the case of reception by an earth station, the above values shall be used for coordination purposes if the operating angle of elevation is less than those values.

<sup>&</sup>lt;sup>6</sup> **21.12.1** The equality of right to operate when a band of frequencies is allocated in different Regions to different services of the same category is established in No. **4.8**. Therefore any limits concerning inter-Regional interference which may appear in ITU-R Recommendations should, as far as practicable, be observed by administrations.

# Section V – Limits of power flux-density from space stations

**21.16** § 6 1) The power flux-density at the Earth's surface produced by emissions from a space station, including emissions from a reflecting satellite, for all conditions and for all methods of modulation, shall not exceed the limit given in Table **21-4**. The limit relates to the power flux-density which would be obtained under assumed free-space propagation conditions and applies to emissions by a space station of the service indicated where the frequency bands are shared with equal rights with the fixed or mobile service, unless otherwise stated.

TABLE **21-4** (WRC-03)

Frequency band	Service*			(W/m²) for a ve the horiz		Reference -bandwidth
		0°-5°	5°-25°		25°-90°	Danuwiuth
1 670-1 700 MHz	Earth exploration- satellite Meteorological-satellite	(value b		-133 aring with me s service)	eteorological	1.5 MHz
1 518-1 525 MHz	Mobile-satellite (space-to-Earth)	0° ≤ δ ≤ 4°	4° < δ ≤ 20°	20° < δ < 60°	60° < δ ≤ 90°	4 kHz
(Applicable to the territory of the United States in Region 2 between the longitudes 71° W and 125° W)	(space-to-Eartii)	-181.0	-193.0 + 20 log δ	$-213.3 + 35.6 \log \delta$	-150.0	
1 518-1 525 MHz (Applicable to all other	Mobile-satellite (space-to-Earth)	0° ≤ δ ≤ 43.4°	43.4° <	< δ≤ 60°	60° < δ ≤ 90°	4 kHz
territory of the United States in Region 2)		-155.0	-213.3 +	35.6 log δ	-150.0	
1 525-1 530 MHz <sup>7</sup>	Meteorological-satellite	0°-5°	5°-25°		25°-90°	4 kHz
(Region 1, Region 3) 1 670-1 690 MHz <sup>11</sup>	(space-to-Earth)	-154 9	-154 + 0	$.5(\delta-5)^{-9}$	-144 9	
1 690-1 700 MHz (Nos. <b>5.381</b> and <b>5.382</b> )	Space research (space-to-Earth) (space-to-space)					
1 700-1 710 MHz	Space operation (space-to-Earth)					
2 025-2 110 MHz	(space-to-gard)					
2 200-2 300 MHz	Earth exploration- satellite (space-to-Earth) (space-to-space)					
2 500-2 690 MHz	Fixed-satellite	-152 9	-152 + 0.	$75(\delta-5)^{-9}$	-137 9	4 kHz
2 520-2 670 MHz	Broadcasting-satellite					
2 500-2 516.5 MHz (No. <b>5.404</b> )	Radiodetermination- satellite					
3 400-4 200 MHz	Fixed-satellite (space-to-Earth) (geostationary-satellite orbit)	-152	-152 + 0	$0.5(\delta-5)$	-142	4 kHz

TABLE **21-4** (continued) (WRC-03)

Frequency band	Service*		imit in dB(W/m²) for a val (δ) above the horizon		Reference
1		0°-5°	5°-25°	25°-90°	—bandwidth
3 400-4 200 MHz	Fixed-satellite (space-to-Earth) (non-geostationary- satellite orbit)	-138 - Y	$ \begin{array}{r} -138 - Y \\ + (12 + Y)(\delta - 5)/20 \\ {}_{17, 18} \end{array} $	-126 <sup>18</sup>	1 MHz
4 500-4 800 MHz 5 670-5 725 MHz (Nos. <b>5.453</b> and <b>5.455</b> ) 7 250-7 850 MHz	Fixed-satellite (space-to-Earth) Meteorological-satellite (space-to-Earth) Mobile-satellite Space research	-152	$-152 + 0.5(\delta - 5)$	-142	4 kHz
5 150-5 216 MHz	Fixed-satellite (space-to-Earth)		-164		4 kHz
6700-6825 MHz	Fixed-satellite (space-to-Earth)	-137 14	$-137 + 0.5(\delta - 5)$	-127	1 MHz
6 825-7 075 MHz	Fixed-satellite (space-to-Earth)	-154 and -134	$-154 + 0.5(\delta - 5)$ and $-134 + 0.5(\delta - 5)$	−144 and −124	4 kHz 1 MHz
8 025-8 500 MHz	Earth exploration- satellite (space-to-Earth) Space research (space-to-Earth)	-150	$-150 + 0.5(\delta - 5)$	-140	4 kHz
10.7-11.7 GHz	Fixed-satellite (space-to-Earth) (geostationary-satellite orbit)	-150	$-150 + 0.5(\delta - 5)$	-140	4 kHz
10.7-11.7 GHz	Fixed-satellite (space-to-Earth) (non-geostationary- satellite orbit) <sup>20</sup>	-126	$-126 + 0.5(\delta - 5)$	-116	1 MHz
10.7-11.7 GHz 11.7-12.5 GHz (Region 1) 12.5-12.75 GHz (Region 1 countries listed in Nos. <b>5.494</b> and <b>5.496</b> ) 11.7-12.7 GHz (Region 2) 11.7-12.75 GHz (Region 3)	Fixed-satellite (space-to-Earth) (non-geostationary- satellite orbit) 19	-129 <sup>18</sup>	$-129 + 0.75(\delta - 5)^{-18}$	-114 18	1 MHz
11.7-12.5 GHz (Region 1) 12.5-12.75 GHz (Region 1 countries listed in Nos. <b>5.494</b> and <b>5.496</b> ) 11.7-12.7 GHz (Region 2) 11.7-12.75 GHz (Region 3)	Fixed-satellite (space-to-Earth) (non-geostationary- satellite orbit) 20	-124	$-124 + 0.5(\delta - 5)$	-114	1 MHz

TABLE **21-4** (continued) (WRC-03)

Frequency band	Service*	L of arri	imit in dB(W/m²) for a val (δ) above the horizon	ngles ontal plane	Reference bandwidth	
		0°-5°	5°-25°	25°-90°	Danuwiutii	
12.2-12.75 GHz <sup>7</sup> (Region 3) 12.5-12.75 GHz <sup>7</sup> (Region 1 countries listed in Nos. <b>5.494</b> and <b>5.496</b> )	Fixed-satellite (space-to-Earth) (geostationary-satellite orbit)	-148	$-148 + 0.5(\delta - 5)$	-138	4 kHz	
15.43-15.63 GHz	Fixed-satellite (space-to-Earth)	-127	$5^{\circ}-20^{\circ}:-127$ $20^{\circ}-25^{\circ}:$ $-127 + 0.56(\delta - 20)^{-2}$	25°-29°: -113 29°-31°: -136.9 + 25 log (δ – 20) 31°-90°: -111	1 MHz	
17.7-19.3 GHz <sup>7,8</sup>	Fixed-satellite (space-to-Earth)	-115 <sup>13</sup>	$-115 + 0.5(\delta - 5)^{-13}$	-105 <sup>13</sup>	1 MHz	
	Meteorological-satellite	or	or	or		
	(space-to-Earth)	$-115 - X^{-12}$	$-115 - X + ((10 + X)/20) (\delta - 5)^{-12}$	-105 <sup>12</sup>		
19.3-19.7 GHz 22.55-23.55 GHz 24.45-24.75 GHz 25.25-27.5 GHz	Fixed-satellite (space-to-Earth) Earth exploration- satellite (space-to-Earth) Inter-satellite Space research (space-to-Earth)	<b>–115</b>	$-115 + 0.5(\delta - 5)$	-105	1 MHz	
31.0-31.3 GHz 34.7-35.2 GHz (space-to-Earth transmissions referred to in No. <b>5.550</b> on the territories of countries listed in No. <b>5.549</b> )	Space research	-115	$-115 + 0.5(\delta - 5)$	-105	1 MHz	
31.8-32.3 GHz	Space research	-120 <sup>15</sup>	$-120 + 0.75(\delta - 5)^{-15}$	-105	1 MHz	
32.3-33 GHz	Inter-satellite	-135	$-135 + (\delta - 5)$	-115	1 MHz	
37-38 GHz	Space research (non-geostationary- satellite orbit)	-120 <sup>15</sup>	$-120 + 0.75(\delta - 5)^{-15}$	-105	1 MHz	
37-38 GHz	Space research (geostationary-satellite orbit)	-125	$-125 + (\delta - 5)$	-105	1 MHz	
37.5-40 GHz	Fixed-satellite (non-geostationary- satellite orbit)  Mobile-satellite (non-geostationary- satellite orbit)	-120 10, 16	$-120 + 0.75(\delta - 5)^{-10}$	-105 10,16	1 MHz	

TABLE **21-4** (*end*) (WRC-03)

Frequency band	Service*	of a	`	Limit in $dB(W/m^2)$ for angles arrival ( $\delta$ ) above the horizontal plane		
1 requency band	Service	0°-5°	5°-20°	20°-25°	25°-90°	band- width
37.5-40 GHz	Fixed-satellite (geostationary-satellite orbit)	-127 <sup>16</sup>	$ \begin{array}{c} -127 + (4/3) \\ (\delta - 5)^{16} \end{array} $	$-107 + 0.4$ $(\delta - 20)^{-16}$	-105 <sup>16</sup>	1 MHz
	Mobile-satellite (geostationary-satellite orbit)					
40-40.5 GHz	Fixed-satellite	-115	5°-25	5°	-105	1 MHz
			-115 + 0.5	$\delta(\delta-5)$		
40.5-42 GHz	Fixed-satellite (non-geostationary- satellite orbit)	-115 10, 16	$-115 + 0.5(\delta$	-5) <sup>10, 16</sup>	-105 <sup>10, 16</sup>	1 MHz
	Broadcasting-satellite (non-geostationary- satellite orbit)					
40.5-42 GHz	Fixed-satellite	$-120^{-16}$	5°-15°	15°-25°	-105 16	1 MHz
	(geostationary-satellite orbit)		$-120 + (\delta - 5)^{-16}$	$-110 + 0.5$ $(\delta - 15)^{-16}$		
	Broadcasting-satellite (geostationary-satellite orbit)					
42-42.5 GHz	Fixed-satellite	$-120^{-10, 16}$	5°-25	5°	-105 10, 16	1 MHz
	(non-geostationary- satellite orbit)		-120 + 0.75(8	$(5-5)^{10,16}$		
	Broadcasting-satellite (non-geostationary-satellite orbit)					
42-42.5 GHz	Fixed-satellite	-127 <sup>16</sup>	5°-20°	20°-25°	-105 16	1 MHz
	(geostationary-satellite orbit)		-127 + (4/3) $(\delta - 5)^{16}$	$-107 + 0.4$ $(\delta - 20)^{-16}$		
	Broadcasting-satellite (geostationary-satellite orbit)		(* - ')			
In Region 1:	Fixed-satellite	-115	5°-25°		-105	1 MHz
47.5-47.9 GHz 48.2-48.54 GHz 49.44-50.2 GHz	(geostationary-satellite orbit)		-115 + 0.5	$5(\delta-5)$		

21.17 2) The limits given in Table 21-4 may be exceeded on the territory of any country whose administration has so agreed.

<sup>\*</sup> The references to services are those services which have allocations in Article 5.

<sup>&</sup>lt;sup>7</sup> **21.16.1** The equality of right to operate when a frequency band is allocated in different Regions to different services of the same category is established in No. **4.8**. Therefore, any limits concerning inter-Regional interference which may appear in ITU-R Recommendations should, as far as practicable, be observed by administrations.

12 **21.16.6** The function X is defined as a function of the number, N, of satellites in the non-geostationary satellite constellation in the fixed-satellite service, as follows:

$$X = 0$$
 dB for  $N \le 50$  
$$X = \frac{5}{119}(N - 50)$$
 dB for  $50 < N \le 288$  
$$X = \frac{1}{69}(N + 402)$$
 dB for  $N > 288$ 

In the band 18.8-19.3 GHz, these limits apply to emissions of any space station in a non-geostationary-satellite system in the fixed-satellite service for which complete coordination or notification information, as appropriate, has been received by the Radiocommunication Bureau after 17 November 1995, and which was not operational by that date. (WRC-2000)

13 **21.16.6A** These limits apply to emissions of a space station in the meteorological-satellite service and of a geostationary satellite in the fixed-satellite service. They also apply to emissions of any space station in a non-geostationary-satellite system in the fixed-satellite service in the band 18.8-19.3 GHz for which complete coordination or notification information has been received by the Radiocommunication Bureau by 17 November 1995, or which was in operation by that date. (WRC-2000)

<sup>14</sup> **21.16.7** These power flux-density limits are subject to review by ITU-R and shall apply until they are revised by a competent world radiocommunication conference.

**21.16.8** (SUP - WRC-2000) **21.16.9** (SUP - WRC-2000)

During the launch and near-Earth operational phase of deep-space facilities, non-geostationary satellite systems in the space research service shall not exceed a power flux-density value of:

in any 1 MHz band, where  $\delta$  is the angle of arrival above the horizontal plane. (WRC-2000)

21.16.11 (SUP - WRC-03)
 21.16.12 (SUP - WRC-03)
 21.16.13 (SUP - WRC-03)

 $<sup>^8</sup>$  **21.16.2** In addition to the limits given in Table **21-4**, in the band 18.6-18.8 GHz the sharing environment within which the Earth exploration-satellite (passive) and space research (passive) services shall operate is defined by the following limitations on the operation of the fixed-satellite service: the power flux-density across the 200 MHz band 18.6-18.8 GHz produced at the surface of the Earth by emissions from a space station under assumed free-space propagation conditions shall not exceed  $-95~\mathrm{dB}(\mathrm{W/m^2})$ , except for less than 5% of time, when the limit may be exceeded by up to 3 dB. The provisions of No. **21.17** do not apply in this band. (WRC-2000)

<sup>&</sup>lt;sup>9</sup> **21.16.3** These power flux-density values are derived on the basis of protecting the fixed service using line-of-sight techniques. Where a fixed service using tropospheric scatter operates in the bands listed in the first column and there is insufficient frequency separation, there must be sufficient angular separation between the direction to the space station and the direction of maximum radiation of the antenna of the receiving station of the fixed service using tropospheric scatter, in order to ensure that the interference power at the receiver input of the fixed-service station does not exceed –168 dBW in any 4 kHz band.

The values given in this table entry shall apply to emissions of space stations of non-geostationary satellites in systems operating with 99 or fewer satellites. Further study concerning the applicability of these values is necessary in order to apply them to systems operating with 100 or more satellites. (WRC-2000)

<sup>11</sup> **21.16.5** These values are applicable where this band is shared with equal rights with meteorological aids service.

# Section VI — Protection of aeronautical radionavigation service systems from aggregate emissions of space stations of radionavigation-satellite service systems in the 1164-1215 MHz band (WRC-03)

21.18 § 7 Administrations operating or planning to operate radionavigation-satellite service systems or networks in the 1164-1215 MHz frequency band, for which complete coordination or notification information, as appropriate, was received by the Bureau after 2 June 2000, shall, in accordance with *resolves* 2 of Resolution 609 (WRC-03), take all necessary steps to ensure that the actual aggregate interference into aeronautical radionavigation service systems caused by such radionavigation-satellite service systems or networks operating co-frequency in these frequency bands does not exceed the equivalent power flux-density level shown in *resolves* 1 of Resolution 609 (WRC-03). (WRC-03)

<sup>&</sup>lt;sup>16</sup> **21.16.14** When addressing the sharing conditions between the fixed service and the fixed-satellite service in the bands 37.5-40 GHz and 40.5-42.5 GHz, the power flux-density at the Earth's surface from any FSS satellite should be no greater than the level(s) required to meet the FSS link availability and performance objectives of the subject applications, taking into account the technical and operational requirements of the overall design of the satellite network. In any case, the levels shall not exceed the applicable power flux-density limits in Table **21-4**. (WRC-03)

The value of Y is defined as Y = 0 for  $\max(N_N, N_S) \le 2$ ;  $Y = 5 \log(\max(N_N, N_S))$  for  $\max(N_N, N_S) > 2$ , where  $N_N$  is the maximum number of space stations in a system simultaneously transmitting on a co-frequency basis in the fixed-satellite service in the Northern Hemisphere, and  $N_S$  is the maximum number of space stations in the same system simultaneously transmitting on a co-frequency basis in the fixed-satellite service in the Southern Hemisphere. In determining  $N_N$  and  $N_S$ , two space stations simultaneously transmitting during periods of short-duration handover shall be considered as one satellite. (WRC-03)

<sup>&</sup>lt;sup>18</sup> **21.16.16** The applicability of these limits may need to be reviewed by a future competent conference if the number of co-frequency non-geostationary systems brought into use and simultaneously operating in the same hemisphere is greater than five. (WRC-03)

<sup>&</sup>lt;sup>19</sup> **21.16.17** These limits apply to non-geostationary fixed-satellite service space stations employing an orbit with an inclination angle between 35° and 145° and apogee altitude greater than 18 000 km. (WRC-03)

<sup>&</sup>lt;sup>20</sup> **21.16.18** These limits apply to non-geostationary fixed-satellite service space stations that are not covered by No. **21.16.17**. (WRC-03)

#### ARTICLE 22

# Space services<sup>1</sup>

#### **Section I – Cessation of emissions**

**22.1** § 1 Space stations shall be fitted with devices to ensure immediate cessation of their radio emissions by telecommand, whenever such cessation is required under the provisions of these Regulations.

### Section II – Control of interference to geostationary-satellite systems

- **22.2** § 2 1) Non-geostationary-satellite systems shall not cause unacceptable interference to geostationary-satellite systems in the fixed-satellite service and the broadcasting-satellite service operating in accordance with these Regulations. (WRC-97)
- 22.3 2) Whenever the emissions from geostationary satellites in the inter-satellite service are directed towards space stations at distances from Earth greater than that of the geostationary-satellite orbit, the boresight of the antenna mainbeam of the geostationary satellite shall not be pointed within 15° of any point on the geostationary-satellite orbit.
- **22.4** § 3 In the frequency band 29.95-30 GHz space stations in the Earth exploration-satellite service on board geostationary satellites and operating with space stations in the same service on board non-geostationary satellites shall have the following restriction:

Whenever the emissions from the geostationary satellites are directed towards the geostationary-satellite orbit and cause unacceptable interference to any geostationary-satellite space system in the fixed-satellite service, these emissions shall be reduced to a level at or less than accepted interference.

- 22.5 § 4 In the frequency band  $8\,025-8\,400$  MHz, which the Earth exploration-satellite service using non-geostationary satellites shares with the fixed-satellite service (Earth-to-space) or the meteorological-satellite service (Earth-to-space), the maximum power flux-density produced at the geostationary-satellite orbit by any Earth exploration-satellite service space station shall not exceed -174 dB(W/m<sup>2</sup>) in any 4 kHz band.
- **22.5A** § 5 In the frequency band 6700-7075 MHz, the maximum aggregate power flux-density produced at the geostationary-satellite orbit and within  $\pm 5^{\circ}$  of inclination around the geostationary-satellite orbit by a non-geostationary-satellite system in the fixed-satellite service shall not exceed -168 dB(W/m²) in any 4 kHz band. The maximum aggregate power flux-density shall be calculated in accordance with Recommendation ITU-R S.1256. (WRC-97)

<sup>&</sup>lt;sup>1</sup> **A.22.1** In applying the provisions of this Article, the level of accepted interference (see No. **1.168**) shall be fixed by agreement between the administrations concerned, using the relevant ITU-R Recommendations as a guide.

**22.5B** (SUP - WRC-2000)

- 22.5C § 6 1) The equivalent power flux-density², epfd↓, at any point on the Earth's surface visible from the geostationary-satellite orbit, produced by emissions from all the space stations of a non-geostationary-satellite system in the fixed-satellite service in the frequency bands listed in Tables 22-1A to 22-1E, including emissions from a reflecting satellite, for all conditions and for all methods of modulation, shall not exceed the limits given in Tables 22-1A to 22-1E for the given percentages of time. These limits relate to the equivalent power flux-density which would be obtained under free-space propagation conditions, into a reference antenna and in the reference bandwidth specified in Tables 22-1A to 22-1E, for all pointing directions towards the geostationary-satellite orbit. (WRC-03)
- 22.5CA
  2) The limits given in Tables 22-1A to 22-1E may be exceeded on the territory of any country whose administration has so agreed (see also Resolution 140 (WRC-03)). (WRC-03)

$$epfd = 10 \log_{10} \left[ \sum_{i=1}^{N_a} 10^{\frac{P_i}{10}} \cdot \frac{G_t(\theta_i)}{4 \pi d_i^2} \cdot \frac{G_r(\varphi_i)}{G_{r,max}} \right]$$

where:

- $N_a$ : number of transmit stations in the non-geostationary-satellite system that are visible from the geostationary-satellite system receive station considered on the Earth's surface or in the geostationary orbit, as appropriate
- *i*: index of the transmit station considered in the non-geostationary-satellite system
- $P_i$ : RF power at the input of the antenna of the transmit station, considered in the non-geostationary-satellite system (dBW) in the reference bandwidth
- $\theta_i$ : off-axis angle between the boresight of the transmit station considered in the non-geostationary-satellite system and the direction of the geostationary-satellite system receive station
- $G_t(\theta_i)$ : transmit antenna gain (as a ratio) of the station considered in the non-geostationary-satellite system in the direction of the geostationary-satellite system receive station
- $d_i$ : distance (m) between the transmit station considered in the non-geostationary-satellite system and the geostationary-satellite system receive station
- $\varphi_i$ : off-axis angle between the boresight of the antenna of the geostationary-satellite system receive station and the direction of the *i*-th transmit station considered in the non-geostationary-satellite system
- $G_r(\varphi_i)$ : receive antenna gain (as a ratio) of the geostationary-satellite system receive station in the direction of the *i*-th transmit station considered in the non-geostationary-satellite system
- $G_{r,max}$ : maximum gain (as a ratio) of the antenna of the geostationary-satellite system receive station
- epfd: computed equivalent power flux-density (dB(W/m<sup>2</sup>)) in the reference bandwidth. (WRC-2000)

<sup>&</sup>lt;sup>2</sup> **22.5C.1** The equivalent power flux-density is defined as the sum of the power flux-densities produced at a geostationary-satellite system receive station on the Earth's surface or in the geostationary orbit, as appropriate, by all the transmit stations within a non-geostationary-satellite system, taking into account the off-axis discrimination of a reference receiving antenna assumed to be pointing in its nominal direction. The equivalent power flux-density is calculated using the following formula:

TABLE 22-1A (WRC-03)

Limits to the epfd↓ radiated by non-geostationary-satellite systems in the fixed-satellite service systems in certain frequency bands<sup>3, 4, 5, 6</sup>

Frequency band (GHz)	$\begin{array}{c} epfd \downarrow \\ (dB(W/m^2)) \end{array}$	Percentage of time during which epfd↓ may not be exceeded	Reference bandwidth (kHz)	Reference antenna diameter and reference radiation pattern <sup>7</sup>
10.7-11.7 in all Regions; 11.7-12.2 in Region 2; 12.2-12.5 in Region 3 and	$\begin{array}{c} -175.4 \\ -174 \\ -170.8 \\ -165.3 \\ -160.4 \\ -160 \\ -160 \end{array}$	0 90 99 99.73 99.991 99.997	40	60 cm Recommendation ITU-R S.1428-1
12.5-12.75 in Regions 1 and 3	$\begin{array}{c} -181.9 \\ -178.4 \\ -173.4 \\ -173 \\ -164 \\ -161.6 \\ -161.4 \\ -160.8 \\ -160.5 \\ -160 \\ -160 \end{array}$	0 99.5 99.74 99.857 99.954 99.984 99.991 99.997 99.997 99.9993	40	1.2 m Recommendation ITU-R S.1428-1
	$\begin{array}{c} -190.45 \\ -189.45 \\ -187.45 \\ -182.4 \\ -182 \\ -168 \\ -164 \\ -162 \\ -160 \\ -160 \end{array}$	0 90 99.5 99.7 99.855 99.971 99.988 99.995 99.999	40	3 m Recommendation ITU-R S.1428-1
	-195.45 -195.45 -190 -190 -172.5 -160 -160	0 99 99.65 99.71 99.99 99.998 100	40	10 m Recommendation ITU-R S.1428-1

<sup>&</sup>lt;sup>5</sup> **22.5C.4** In addition to the limits shown in Table **22-1A**, the following single-entry epfd $\downarrow$  limits apply to all antenna sizes greater than 60 cm in the frequency bands listed in Table **22-1A**:

100% of the time epfd↓ (dB(W/(m² · 40 kHz)))	Latitude (North or South) (degrees)	
-160	$0 <  Latitude  \le 57.5$	
-160 + 3.4 (57.5 -  Latitude )/4	$57.5 <  Latitude  \le 63.75$	
-165.3	63.75 <  Latitude	7

(WRC-2000)

<sup>&</sup>lt;sup>3</sup> **22.5C.2** For certain geostationary fixed-satellite service system receive earth stations, see also Nos. **9.7A** and **9.7B**. (WRC-2000)

<sup>&</sup>lt;sup>4</sup> **22.5C.3** In meeting these limits, the administrations intending to develop such systems shall ensure that the assignments appearing in the Plan of Appendix **30B** will be fully protected. (WRC-2000)

<sup>&</sup>lt;sup>6</sup> **22.5C.5** For each reference antenna diameter, the limit consists of the complete curve on a plot which is linear (dB) for the epfd $\downarrow$  levels and logarithmic for the time percentages, with straight lines joining the data points. (WRC-2000)

TABLE~~22-1B~~(WRC-03) Limits to the epfd $\downarrow$  radiated by non-geostationary-satellite systems in the fixed-satellite service in certain frequency bands  $^{3,~6,~8}$ 

Frequency band (GHz)	$\begin{array}{c} epfd_{\downarrow} \\ (dB(W/m^2)) \end{array}$	Percentage of time during which epfd↓ may not be exceeded	Reference bandwidth (kHz)	Reference antenna diameter and reference radiation pattern <sup>7</sup>
17.8-18.6	-175.4 -175.4 -172.5 -167 -164 -164	0 90 99 99.714 99.971 100	40	1 m Recommendation ITU-R S.1428-1
	-161.4 -161.4 -158.5 -153 -150 -150	0 90 99 99.714 99.971 100	1 000	
	-178.4 -178.4 -171.4 -170.5 -166 -164 -164	0 99.4 99.9 99.913 99.971 99.977	40	2 m Recommendation ITU-R S.1428-1
	-164.4 -164.4 -157.4 -156.5 -152 -150	0 99.4 99.9 99.913 99.971 99.977	1 000	
	-185.4 -185.4 -180 -180 -172 -164 -164	0 99.8 99.8 99.943 99.943 99.998	40	5 m Recommendation ITU-R S.1428-1
	-171.4 -171.4 -166 -166 -158 -150 -150	0 99.8 99.8 99.943 99.943 99.998 100	1 000	

<sup>&</sup>lt;sup>7</sup> **22.5C.6** For this Table, reference patterns of Recommendation ITU-R S.1428-1 shall be used only for the calculation of interference from non-geostationary-satellite systems in the fixed-satellite service systems into geostationary-satellite systems in the fixed-satellite service. (WRC-03)

<sup>&</sup>lt;sup>8</sup> **22.5C.7** A non-geostationary-satellite system shall meet the limits of this Table in both the 40 kHz and the 1 MHz reference bandwidths. (WRC-2000)

TABLE~~22-1C~~(WRC-03) Limits to the epfd $_{\downarrow}$  radiated by non geostationary-satelllite systems in the fixed-satellite service in certain frequency bands  $^{3}$ ,  $^{6}$ ,  $^{8}$ 

Frequency band (GHz)	$\begin{array}{c} epfd_{\downarrow} \\ (dB(W/m^2)) \end{array}$	Percentage of time during which epfd↓ may not be exceeded	Reference bandwidth (kHz)	Reference antenna diameter and reference radiation pattern <sup>7</sup>
19.7-20.2	-187.4 -182 -172 -154 -154	0 71.429 97.143 99.983 100	40	70 cm Recommendation ITU-R S.1428-1
	-173.4 -168 -158 -140 -140	0 71.429 97.143 99.983 100	1 000	
	-190.4 -181.4 -170.4 -168.6 -165 -160 -154 -154	0 91 99.8 99.8 99.943 99.943 99.997	40	90 cm Recommendation ITU-R S.1428-1
	-176.4 -167.4 -156.4 -154.6 -151 -146 -140 -140	0 91 99.8 99.8 99.943 99.943 99.997	1 000	
	-196.4 -162 -154 -154	0 99.98 99.99943 100	40	2.5 m Recommendation ITU-R S.1428-1
	-182.4 -148 -140 -140	0 99.98 99.99943 100	1 000	
	-200.4 -189.4 -187.8 -184 -175 -164.2 -154.6 -154	0 90 94 97.143 99.886 99.99 99.999 99.999	40	5 m Recommendation ITU-R S.1428-1
	-186.4 -175.4 -173.8 -170 -161 -150.2 -140.6 -140 -140	0 90 94 97.143 99.886 99.99 99.999 99.999	1 000	

TABLE **22-1D** (WRC-03)

Limits to the epfd↓ radiated by non-geostationary-satellite systems in the fixed-satellite service in certain frequency bands into 30 cm, 45 cm, 60 cm, 90 cm, 120 cm, 180 cm, 240 cm and 300 cm broadcasting-satellite service antennas<sup>6, 9, 10, 11</sup>

Frequency band (GHz)	$\begin{array}{c} epfd_{\downarrow} \\ (dB(W/m^2)) \end{array}$	Percentage of time during which epfd↓ may not be exceeded	Reference bandwidth (kHz)	Reference antenna diameter and reference radiation pattern <sup>12</sup>
11.7-12.5 in Region 1; 11.7-12.2 and 12.5-12.75 in Region 3; 12.2-12.7 in Region 2	-165.841 -165.541 -164.041 -158.6 -158.33 -158.33	0 25 96 98.857 99.429 99.429 100	40	30 cm Recommendation ITU-R BO.1443-1, Annex 1
	-175.441 -172.441 -169.441 -164 -160.75 -160 -160	0 66 97.75 99.357 99.809 99.986 100	40	45 cm Recommendation ITU-R BO.1443-1, Annex 1
	-176.441 -173.191 -167.75 -162 -161 -160.2 -160 -160	0 97.8 99.371 99.886 99.943 99.971 99.997	40	60 cm Recommendation ITU-R BO.1443-1, Annex 1

<sup>&</sup>lt;sup>9</sup> **22.5C.8** For broadcasting-satellite service antenna diameters 180 cm, 240 cm and 300 cm, in addition to the single-entry limits shown in Table **22-1D**, the following single-entry 100% of the time epfd↓ limits also apply in the frequency bands listed in Table **22-1D**:

100% of the time epfd $_{\downarrow}$ (dB(W/(m <sup>2</sup> · 40 kHz)))	Latitude (North or South) (degrees)
-160	$0 <  Latitude  \le 57.5$
-160 + 3.4 (57.5 -  Latitude )/4	57.5 $<  Latitude  \le 63.75$
-165.3	63.75 <  Latitude

(WRC-2000)

<sup>10</sup> **22.5C.9** For a broadcasting-satellite service earth station antenna diameter of 240 cm, in addition to the single-entry 100% of the time epfd↓ limit specified in No. **22.5C.8** to this Table, a single-entry 100% of the time operational epfd↓ limit is specified in Table **22-4C**. (WRC-2000)

<sup>22.5</sup>C.10 In meeting these limits, the administrations intending to develop such systems shall ensure that the assignments appearing in the Plans of Appendix 30 will be fully protected. (WRC-2000)

<sup>&</sup>lt;sup>12</sup> **22.5C.11** For this Table, reference patterns of Annex 1 to Recommendation ITU-R BO.1443-1 shall be used only for the calculation of interference from non-geostationary-satellite systems in the fixed-satellite service into geostationary-satellite systems in the broadcasting-satellite service. (WRC-03)

TABLE **22-1D** (*end*) (WRC-03)

Frequency band (GHz)	$\begin{array}{c} epfd_{\downarrow} \\ (dB(W/m^2)) \end{array}$	Percentage of time during which epfd↓ may not be exceeded	Reference bandwidth (kHz)	Reference antenna diameter and reference radiation pattern <sup>12</sup>
11.7-12.5 in Region 1; 11.7-12.2 and 12.5-12.75 in Region 3; 12.2-12.7 in Region 2	-178.94 -178.44 -176.44 -171 -165.5 -163 -161	0 33 98 99.429 99.714 99.857 99.943 99.991	40	90 cm Recommendation ITU-R BO.1443-1, Annex 1
	-160 -182.44 -180.69 -179.19 -178.44 -174.94 -173.75 -173 -169.5 -167.8 -164 -161.9 -161 -160.4	100 0 90 98.9 98.9 99.5 99.68 99.68 99.85 99.915 99.94 99.97 99.99 99.998	40	120 cm Recommendation ITU-R BO.1443-1, Annex 1
	-160 -184.941 -184.101 -181.691 -176.25 -163.25 -161.5 -160.35 -160 -160	100 0 33 98.5 99.571 99.946 99.974 99.993 99.999 100	40	180 cm Recommendation ITU-R BO.1443-1, Annex 1
	-187.441 -186.341 -183.441 -178 -164.4 -161.9 -160.5 -160	0 33 99.25 99.786 99.957 99.983 99.994 99.999	40	240 cm Recommendation ITU-R BO.1443-1, Annex 1
	-191.941 -189.441 -185.941 -180.5 -173 -167 -162 -160 -160	0 33 99.5 99.857 99.914 99.951 99.983 99.991	40	300 cm Recommendation ITU-R BO.1443-1, Annex 1

TABLE **22-1E** (WRC-03)

# Limits to the epfd $_{\downarrow}$ radiated by non-geostationary-satellite systems in the fixed-satellite service in certain frequency bands

Frequency band (MHz)	epfd↓ (dB(W/m²))	Percentage of time during which epfd↓ may not be exceeded	Reference bandwidth (kHz)	Reference antenna diameter and reference radiation pattern (m)
3 700-4 200	-195.4	100	4	1.8 13
	-197.9	100	4	2.4 13
	-201.6	100	4	3.7 13
	-203.3	100	4	4.5 13
	-204.5	100	4	5.5 13
	-207.5	100	4	8 13
	-208.5	100	4	10 13
	-212.0	100	4	15 13

a) for values of 
$$\left(\frac{D}{\lambda}\right) \ge 100$$
:

$$G(\varphi) = G_{max} - 2.5 \times 10^{-3} \left(\frac{D}{\lambda} \varphi\right)^2$$

for 
$$0 \leq \varphi < \varphi_m$$

$$G(\varphi) = G_1$$

for 
$$\varphi_m \leq \varphi < \varphi_r$$

$$G(\varphi) = 29 - 25 \log \varphi$$

for 
$$\varphi_r \leq \varphi < 20^\circ$$

$$G(\varphi) = -3.5$$

for 
$$20^{\circ} \le \varphi < 26.3^{\circ}$$

$$G(\varphi) = 32 - 25 \log \varphi$$

for 
$$26.3^{\circ} \le \varphi < 48^{\circ}$$

$$G(\varphi) = -10$$

for 
$$48^{\circ} \le \phi \le 180^{\circ}$$

b) for values of 
$$42 \le \left(\frac{D}{\lambda}\right) < 100$$
:

$$G(\varphi) = G_{max} - 2.5 \times 10^{-3} \left(\frac{D}{\lambda} \varphi\right)^2$$

for 
$$0 \leq \varphi < \varphi_m$$

$$G(\varphi) = G_1$$

for 
$$\phi_m \leq \phi < 100 \left(\frac{\lambda}{D}\right)$$

$$G(\varphi) = 29 - 25 \log \varphi$$

for 
$$100 \left(\frac{\lambda}{D}\right) \le \varphi < 20^{\circ}$$

$$G(\varphi) = -3.5$$

for 
$$20^{\circ} \leq \varphi < 26.3^{\circ}$$

$$G(\varphi) = 32 - 25 \log \varphi$$

for 
$$26.3^{\circ} \le \varphi < 48^{\circ}$$

$$G(\varphi) = -10$$

for 
$$48^{\circ} \le \phi \le 180^{\circ}$$

<sup>13</sup> **22.5C.12** The associated reference radiation pattern is defined as follows:

22.5D 3) The equivalent power flux-density¹⁴, epfd↑, produced at any point in the geostationary-satellite orbit by emissions from all the earth stations in a non-geostationary-satellite system in the fixed-satellite service in the frequency bands listed in Table 22-2, for all conditions and for all methods of modulation, shall not exceed the limits given in Table 22-2 for the specified percentages of time. These limits relate to the equivalent power flux-density which would be obtained under free-space propagation conditions, into a reference antenna and in the reference bandwidth specified in Table 22-2, for all pointing directions towards the Earth's surface visible from any given location in the geostationary-satellite orbit. (WRC-2000)

c) for values of 
$$\left(\frac{D}{\lambda}\right) < 42$$
:

$$G(\varphi) = G_{max} - 2.5 \times 10^{-3} \left( \frac{D}{\lambda} \varphi \right)^2$$

$$G(\varphi) = G_1$$
 for  $\varphi_m \le \varphi < 100 \left(\frac{\lambda}{D}\right)$ 

$$G(\varphi) = 32 - 25 \log \varphi$$
 for  $100 \left(\frac{\lambda}{D}\right) \le \varphi < 48^{\circ}$ 

$$G(\varphi) = -10$$
 for  $48^{\circ} \le \varphi \le 180^{\circ}$ 

where:

 $D: \ \ antenna \ diameter \\ \lambda: \ \ wavelength \\ \\ \end{array} \qquad expressed \ in \ the \ same \ units \\$ 

φ: off-axis angle of the antenna (degrees)

 $G_1$ : gain of the first side lobe = 2 + 15 log  $\left(\frac{D}{\lambda}\right)$  dBi

$$\varphi_m = \frac{20\lambda}{D} \sqrt{G_{max} - G_1} \qquad \text{degrees}$$

$$\varphi_r = 15.85 \left(\frac{D}{\lambda}\right)^{-0.6}$$
 degrees

$$G_{max} = 7.7 + 20 \log \left(\frac{D}{\lambda}\right)$$
 dBi (WRC-03)

<sup>14</sup> **22.5D.1** See No. **22.5C.1**. (WRC-2000)

TABLE 22-2 (WRC-03)

Limits to the epfd↑ radiated by non-geostationary-satellite systems in the fixed-satellite service in certain frequency bands 1.5

Frequency band	$\begin{array}{c} epfd_{\uparrow} \\ (dB(W/m^2)) \end{array}$	Percentage of time epfd↑ level may not be exceeded	Reference bandwidth (kHz)	Reference antenna beamwidth and reference radiation pattern <sup>16</sup>
5 925-6 725 MHz	-183.0	100	4	1.5° Recommendation ITU-R S.672-4, $Ls = -20$
12.5-12.75 GHz 12.75-13.25 GHz 13.75-14.5 GHz	-160	100	40	$4^{\circ}$ Recommendation ITU-R S.672-4, $Ls = -20$
17.3-18.1 GHz (Regions 1 and 3) 17.8-18.1 GHz (Region 2) <sup>17</sup>	-160	100	40	$4^{\circ}$ Recommendation ITU-R S.672-4, $Ls = -20$
27.5-28.6 GHz	-162	100	40	$1.55^{\circ}$ Recommendation ITU-R S.672-4, $Ls = -10$
29.5-30 GHz	-162	100	40	$1.55^{\circ}$ Recommendation ITU-R S.672-4, $Ls = -10$

## **22.5E** (SUP - WRC-2000)

22.5F 4) The equivalent power flux-density<sup>18</sup>, epfd<sub>is</sub>, produced at any point in the geostationary-satellite orbit by emissions from all the space stations in a non-geostationary-satellite system in the fixed-satellite service in the frequency bands listed in Table 22-3, including emissions from a reflecting satellite, for all conditions and for all methods of modulation, shall not exceed the limits given in Table 22-3 for the specified percentages of time. These limits relate to the equivalent power flux-density which would be obtained under free-space propagation conditions into a reference antenna and in the reference bandwidth specified in Table 22-3, for all pointing directions towards the Earth's surface visible from any given location in the geostationary-satellite orbit. (WRC-2000)

<sup>15</sup> **22.5D.2** In meeting these limits, the administrations intending to develop such systems shall ensure that the assignments appearing in the Plans of Appendices **30A** and **30B** will be fully protected. (WRC-2000)

<sup>&</sup>lt;sup>16</sup> **22.5D.3** For this Table, reference patterns of Recommendation ITU-R S.672-4 shall be used only for the calculation of interference from non-geostationary-satellite systems in the fixed-satellite service into geostationary-satellite systems in the fixed-satellite service. For the case of Ls = -10, the values a = 1.83 and b = 6.32 shall be used in the equations in Annex 1 to Recommendation ITU-R S.672-4 for single-feed circular beams. In all cases of Ls, the parabolic main beam equation shall start at zero. (WRC-2000)

<sup>17</sup> **22.5D.4** This epfd↑ level also applies to the frequency band 17.3-17.8 GHz to protect broadcasting-satellite service feeder links in Region 2 from non-geostationary fixed-satellite service Earth-to-space transmissions in Regions 1 and 3. (WRC-2000)

<sup>&</sup>lt;sup>18</sup> **22.5F.1** See No. **22.5C.1**. (WRC-2000)

TABLE 22-3 (WRC-2000)

Limits to the epfd<sub>is</sub> radiated by non-geostationary-satellite systems in the fixed-satellite service in certain frequency bands<sup>19</sup>

Frequency band (GHz)	epfd <sub>is</sub> (dB(W/m²))	Percentage of time during which epfd <sub>is</sub> level may not be exceeded	Reference bandwidth (kHz)	Reference antenna beamwidth and reference radiation pattern <sup>20</sup>
10.7-11.7 (Region 1)	-160	100	40	4° Recommendation
12.5-12.75 (Region 1)				ITU-R S.672-4, Ls = -20
12.7-12.75 (Region 2)				
17.8-18.4	-160	100	40	$4^{\circ}$ Recommendation ITU-R S.672-4, $Ls = -20$

## **22.5G** (SUP - WRC-2000)

- 22.5H 5) The limits specified in Nos. 22.5C (except for Table 22-1E) to 22.5D (except for Table 22-2 for the frequency band 5925-6725 MHz) and 22.5F apply to non-geostationary-satellite systems in the fixed-satellite service for which complete coordination or notification information, as appropriate, has been received by the Bureau after 22 November 1997. The limits specified in Table 22-1E and those specified in Table 22-2 for the frequency band 5925-6725 MHz apply to non-geostationary-satellite systems in the fixed-satellite service for which complete notification information has been received by the Bureau after 5 July 2003. The limits in Tables 22-4A, 22-4A1, 22-4B and 22-4C do not apply to non-geostationary-satellite systems in the fixed-satellite service for which complete coordination or notification information, as appropriate, has been received by the Bureau before 22 November 1997. (WRC-03)
- 22.5I 6) An administration operating a non-geostationary-satellite system in the fixed-satellite service which is in compliance with the limits in Nos. 22.5C, 22.5D and 22.5F shall be considered as having fulfilled its obligations under No. 22.2 with respect to any geostationary-satellite network, irrespective of the dates of receipt by the Bureau of the complete coordination or notification information, as appropriate, for the non-geostationary-satellite system and the geostationary-satellite network, provided that the epfd↓ radiated by the non-geostationary-satellite system in the fixed-satellite service into any operating geostationary fixed-satellite service earth station does not exceed the operational and additional operational limits given in Tables 22-4A, 22-4A1, 22-4B and 22-4C, when the diameter of the earth station

<sup>&</sup>lt;sup>19</sup> **22.5F.2** In meeting these limits, the administrations intending to develop such systems shall ensure that the assignments appearing in the feeder-link Plans of Appendix **30A** will be fully protected. (WRC-2000)

<sup>&</sup>lt;sup>20</sup> **22.5F.3** In this Table, the reference pattern of Recommendation ITU-R S.672-4 shall be used only for the calculation of interference from non-geostationary-satellite systems in the fixed-satellite service into geostationary-satellite systems in the fixed-satellite service. In applying the equations of Annex 1 to Recommendation ITU-R S.672-4, the parabolic main beam equation shall start at zero. (WRC-2000)

#### **RR22-12**

antenna is equal to the values given in Table 22-4A, 22-4A1 or 22-4C, or the gain of the earth station is equal to or greater than the values given in Table 22-4B for the corresponding orbital inclination of the geostationary fixed-satellite service satellite. Except as otherwise agreed between concerned administrations, an administration operating a non-geostationary-satellite system in the fixed-satellite service that is subject to the limits in Nos. 22.5C, 22.5D and 22.5F and which radiates epfd↓ into any operating geostationary fixed-satellite service earth station at levels in excess of the operational or additional operational limits given in Tables 22-4A, 22-4A1, 22-4B and 22-4C, when the diameter of the earth station antenna is equal to the values given in Table 22-4A1 or 22-4C, or the gain of the earth station is equal to or greater than the values given in Table 22-4B for the corresponding orbital inclination of the geostationary fixed-satellite service satellite, shall be considered to be in violation of its obligations under No. 22.2, and the provisions of Article 15 (Section V) apply. In addition, administrations are encouraged to use the relevant ITU-R Recommendations to determine whether such a violation has occurred. (WRC-03)

TABLE 22-4A (WRC-2000) Operational limits to the epfd $_{\downarrow}$  radiated by non-geostationary-satellite systems in the fixed-satellite service in certain frequency bands<sup>21, 22, 23</sup>

Frequency band (GHz)	$\begin{array}{c} epfd_{\downarrow} \\ (dB(W/m^2)) \end{array}$	Percentage of time during which epfd↓ may not be exceeded	Reference bandwidth (kHz)	Geostationary- satellite system receive earth station antenna diameter <sup>24</sup> (m)	Orbital inclination of the geostationary satellite (degrees)
10.7-11.7 in all Regions	-163 -166	100	40	3 6	≤ 2.5
11.7-12.2 in Region 2	-167.5 -169.5			9 ≥18	
12.2-12.5 in Region 3, and	-160 -163	100	40	3 6	$> 2.5 \text{ and } \le 4.5$
12.5-12.75 in	-164.5 -166.5			9 ≥ 18	
Regions 1 and 3 (prior to 31 December 2005)	-161.25 -164 -165.5 -167.5	100	40	3 6 9 ≥18	≤ 2.5
	-158.25 -161 -162.5 -164.5	100	40	3 6 9 ≥18	> 2.5 and ≤ 4.5

<sup>21</sup> **22.5H.1** For certain geostationary fixed-satellite service receive earth stations, see also Nos. **9.7A** and **9.7B**. (WRC-2000)

<sup>22</sup> **22.5H.2** In addition to the operational limits shown in Table **22-4A**, the additional operational limits in Table **22-4A1** apply to certain geostationary fixed-satellite service earth station antenna sizes in the frequency bands listed in Table **22-4A**. (WRC-2000)

<sup>&</sup>lt;sup>23</sup> **22.5H.3** The operational limits on the epfd↓ radiated by non-geostationary-satellite systems in the fixed-satellite service shall be the values given in No. **22.5C.4** or Table **22-4A**, whichever are the more stringent. (WRC-2000)

<sup>24</sup> **22.5H.4** For antenna diameters between the values given in this Table, the limits are given by linear interpolation using a linear scale for epfd<sub>1</sub> (dB) and a logarithmic scale for antenna diameter (m). (WRC-2000)

TABLE **22-4A1** (WRC-2000)

Additional operational limits to the epfd↓ radiated by non-geostationary-satellite systems in the fixed-satellite service into 3 m and 10 m geostationary fixed-satellite service earth station antennas

$\begin{array}{c} \text{epfd} \downarrow \\ (\text{dB(W/(m}^2 \cdot 40 \text{ kHz)))} \end{array}$	Percentage of time during which epfd↓ may not be exceeded	Geostationary-satellite system receive earth station antenna diameter (m)
-182	99.9	3
-179	99.94	
-176	99.97	
-171	99.98	
-168	99.984	
-165	99.993	
-163	99.999	
-161.25	99.99975	
-161.25	100	
-185	99.97	10
-183	99.98	
-179	99.99	
-175	99.996	
-171	99.998	
-168	99.999	
-166	99.9998	
-166	100	

TABLE **22-4B** (WRC-2000)

Operational limits to the epfd $_{\downarrow}$  radiated by non-geostationary-satellite systems in the fixed-satellite service in certain frequency bands  $^{21,\,25}$ 

Frequency band (GHz)	$\begin{array}{c} epfd_{\downarrow} \\ (dB(W/m^2)) \end{array}$	Percentage of time during which epfd↓ may not be exceeded	Reference bandwidth (kHz)	Geostationary-satellite system receive earth station antenna gain (dBi)	Orbital inclination of geostationary satellite (degrees)
19.7-20.2	-157	100	40	≥ 49	≤ 2.5
	-157	100	40	$\geq 43^{-25}$	≤ 2.5
	-155	100	40	≥ 49	$> 2.5 \text{ and } \le 4.5$
19.7-20.2	-143	100	1 000	≥ 49	≤ 2.5
	-143	100	1 000	$\geq 43^{-25}$	≤ 2.5
	-141	100	1 000	≥ 49	$> 2.5 \text{ and } \le 4.5$
17.8-18.6	-164	100	40	≥ 49	≤ 2.5
	-162	100	40	≥ 49	$> 2.5 \text{ and } \le 4.5$
17.8-18.6	-150	100	1 000	≥ 49	≤ 2.5
	-148	100	1 000	≥ 49	$> 2.5 \text{ and } \le 4.5$

<sup>&</sup>lt;sup>25</sup> **22.5H.5** The operational limit applies to non-geostationary-satellite systems operating at altitudes of 7 000 km or above in order to protect geostationary-satellite systems in the fixed-satellite service employing adaptive coding. (WRC-2000)

### TABLE **22-4C** (WRC-2000)

# Operational limits to the epfd $_{\downarrow}$ radiated by non-geostationary-satellite systems in the fixed-satellite service in certain frequency bands $^{26}$

Frequency band (GHz)	$\begin{array}{c} epfd \downarrow \\ (dB(W/m^2)) \end{array}$	Percentage of time during which epfd↓ may not be exceeded	Reference bandwidth (kHz)	Geostationary-satellite system receive earth station antenna diameter (m)	Orbital inclination of geostationary satellite (degrees)
12.2-12.7 in Region 2	-167	100	40	≥ 2.4	≤ 0.5

- **22.5J**7) In case of *force majeure*, telecommand and ranging carriers transmitted to non-geostationary satellites in the fixed-satellite service are not subject to the limits given in Table **22-2**. (WRC-2000)
- 22.5K 8) Administrations operating or planning to operate non-geostationary-satellite systems in the fixed-satellite service in the bands listed in Tables 22-1A to 22-1D of No. 22.5C will apply the provisions of Resolution 76 (WRC-2000) to ensure that the actual aggregate interference into geostationary fixed-satellite service and geostationary broadcasting-satellite service networks caused by such systems operating co-frequency in these frequency bands does not exceed the aggregate power levels shown in Tables 1A to 1D of Resolution 76 (WRC-2000). In the event that an administration operating a geostationary-satellite network in conformity with the Radio Regulations identifies equivalent power flux-density levels from non-geostationary-satellite systems in the fixed-satellite service which may be in excess of the aggregate limits contained in Tables 1A to 1D of Resolution 76 (WRC-2000), the administrations responsible for the non-geostationary-satellite systems in the fixed-satellite service will apply the provisions contained in resolves 2 of Resolution 76 (WRC-2000). (WRC-2000)

#### Section III – Station keeping of space stations<sup>27</sup>

- **22.6** § 6 1) Space stations on board geostationary satellites which use any frequency band allocated to the fixed-satellite service or the broadcasting-satellite service<sup>28</sup>:
- 22.7 a) shall have the capability of maintaining their positions within  $\pm 0.1^{\circ}$  of the longitude of their nominal positions;

<sup>&</sup>lt;sup>26</sup> **22.5H.6** These limits apply into geostationary-satellite system earth stations located in Region 2 west of 140° W, north of 60° N, pointing toward geostationary satellites in the broadcasting-satellite service at 91° W, 101° W, 110° W, 119° W and 148° W with elevation angles greater than 5°. This limit is implemented during a transition period of 15 years. (WRC-2000)

A.22.III.1 In the case of space stations on board geosynchronous satellites with circular orbits having an angle of inclination greater than 5°, the positional tolerance shall relate to the nodal point.

<sup>28</sup> **22.6.1** Space stations in the broadcasting-satellite service on geostationary satellites operating in the band 11.7-12.7 GHz are exempted from these provisions but shall maintain their positions in accordance with Appendix **30**.

- 22.8 b) shall maintain their positions within  $\pm 0.1^{\circ}$  of longitude of their nominal positions; but
- 22.9 c) experimental stations on board geostationary satellites need not comply with No. 22.7 nor No. 22.8, but shall maintain their positions within  $\pm 0.5^{\circ}$  of longitude of their nominal positions;
- d) however, space stations need not comply with No. 22.8 nor No. 22.9 as appropriate as long as the satellite network to which the space station belongs does not cause unacceptable interference to any other satellite network whose space station complies with the limits given in Nos. 22.8 and 22.9.
- 22.11 2) Space stations on board geostationary satellites which do not use any frequency band allocated to the fixed-satellite service or the broadcasting-satellite service:
- 22.12 a) shall have the capability of maintaining their positions within  $\pm 0.5^{\circ}$  of the longitude of their nominal positions;
- 22.13 b) shall maintain their positions within  $\pm 0.5^{\circ}$  of longitude of their nominal positions; but
- 22.14 c) need not comply with No. 22.13 as long as the satellite network to which the space station belongs does not cause unacceptable interference to any other satellite network whose space station complies with the limits given in No. 22.13.
- 22.15 3) Space stations<sup>29</sup> on board geostationary satellites which are put into service prior to 1 January 1987, with the advance publication information for the network having been published before 1 January 1982, are exempted from the provisions of Nos. 22.6 to 22.14 inclusive; however they
- 22.16 a) shall have the capability of maintaining their positions within  $\pm 1^{\circ}$  of the longitude of their nominal positions, but efforts should be made to achieve a capability of maintaining their positions at least within  $\pm 0.5^{\circ}$  of the longitude of their nominal positions;
- 22.17 b) shall maintain their positions within  $\pm 1^{\circ}$  of longitude of their nominal positions; but
- 22.18 c) need not comply with No. 22.17 as long as the satellite network to which the space station belongs does not cause unacceptable interference to any other satellite network whose space station complies with the limits given in No. 22.17.

<sup>&</sup>lt;sup>29</sup> **22.15.1** Space stations in the broadcasting-satellite service on geostationary satellites operating in the band 11.7-12.7 GHz are exempted from these provisions but shall maintain their positions in accordance with Appendix **30**.

### Section IV - Pointing accuracy of antennae on geostationary satellites

- **22.19** § 7 1) The pointing direction of maximum radiation of any earthward beam of antennae on geostationary satellites<sup>30</sup> shall be capable of being maintained within:
  - a) 10 % of the half-power beamwidth relative to the nominal pointing direction, or
  - b) 0.3° relative to the nominal pointing direction, whichever is greater. This position applies only when such a beam is intended for less than global coverage.
- 22.20 2) In the event that the beam is not rotationally symmetrical about the axis of maximum radiation, the tolerance in any plane containing this axis shall be related to the half power beamwidth in that plane.
- **22.21** 3) This accuracy shall be maintained only if it is required to avoid unacceptable interference to other systems.

### Section V - Radio astronomy in the shielded zone of the Moon

- **22.22** § 8 1) In the shielded zone of the Moon<sup>31</sup> emissions causing harmful interference to radio astronomy observations<sup>32</sup> and to other users of passive services shall be prohibited in the entire frequency spectrum except in the following bands:
- 22.23 a) the frequency bands allocated to the space research service using active sensors;
- 22.24 b) the frequency bands allocated to the space operation service, the Earth exploration-satellite service using active sensors, and the radiolocation service using stations on spaceborne platforms, which are required for the support of space research, as well as for radiocommunications and space research transmissions within the lunar shielded zone.
- 22.25 2) In frequency bands in which emissions are not prohibited by Nos. 22.22 to 22.24, radio astronomy observations and passive space research in the shielded zone of the Moon may be protected from harmful interference by agreement between administrations concerned.

<sup>&</sup>lt;sup>30</sup> **22.19.1** Transmitting antennae of space stations in the broadcasting-satellite service operating in the band 11.7-12.7 GHz are not subject to these provisions but shall maintain their pointing accuracy in accordance with § 3.14.1 of Annex 5 to Appendix **30**.

The shielded zone of the Moon comprises the area of the Moon's surface and an adjacent volume of space which are shielded from emissions originating within a distance of 100 000 km from the centre of the Earth.

<sup>32</sup> **22.22.2** The level of harmful interference is determined by agreement between the administrations concerned, with the guidance of the relevant ITU-R Recommendations.

# Section VI – Off-axis power limits on earth stations of a geostationary-satellite network in the fixed-satellite service<sup>33, 34</sup> (WRC-2000)

22.26 § 9 The level of equivalent isotropically radiated power (e.i.r.p.) emitted by an earth station of a geostationary-satellite network shall not exceed the following values for any off-axis angle  $\varphi$  which is 3° or more off the main-lobe axis of an earth station antenna:

Off-axis angle	Maximum e.i.r.p.	
$3^{\circ} \leq \phi \leq 7^{\circ}$	$42 - 25 \log \phi  dB(W/40  kHz)$	
$7^{\circ} < \phi \leq 9.2^{\circ}$	21 dB(W/40 kHz)	
$9.2^{\circ} < \phi \le 48^{\circ}$	$45 - 25 \log \phi  dB(W/40  kHz)$	
$48^{\circ} < \phi \le 180^{\circ}$	3 dB(W/40 kHz)	(WRC-2000)

22.27 For frequency-modulated television emissions with energy dispersal, the limits in No. 22.26 above may be exceeded by up to 3 dB, provided that the off-axis total e.i.r.p. of the transmitted frequency-modulated television carrier does not exceed the following values:

Off-axis angle	Maximum e.i.r.p.	
$3^{\circ} \leq \phi \leq 7^{\circ}$	$56 - 25 \log \phi  dBW$	
$7^{\circ} < \phi \leq 9.2^{\circ}$	35 dBW	
$9.2^{\circ} < \phi \le 48^{\circ}$	$59 - 25 \log \phi  dBW$	
$48^{\circ} < \phi \le 180^{\circ}$	17 dBW	(WRC-2000)

**22.28** Frequency-modulated television carriers which operate without energy dispersal should be modulated at all times with programme material or appropriate test patterns. In this case, the off-axis total e.i.r.p. of the emitted frequency-modulated television carrier shall not exceed the following values:

Off-axis angle	Maximum e.i.r.p.	
$3^{\circ} \leq \varphi \leq 7^{\circ}$	$56 - 25 \log \phi  dBW$	
$7^{\circ} < \phi \leq 9.2^{\circ}$	35 dBW	
$9.2^{\circ} < \phi \le 48^{\circ}$	$59 - 25 \log \phi  dBW$	
$48^{\circ} < \phi \le 180^{\circ}$	17 dBW	(WRC-2000)

<sup>&</sup>lt;sup>33</sup> **22.VI.1** The provisions of this section shall not be used for coordination of, or to evaluate interference between, geostationary fixed-satellite service networks (see No. **9.50.1**). (WRC-2000)

<sup>&</sup>lt;sup>34</sup> **22.VI.2** Although the provisions of this section cover off-axis power limitations in all directions, the radiation pattern of geostationary fixed-satellite service earth station antennas in more than two orthogonal planes is not required. (WRC-2000)

22.29 The e.i.r.p. limits given in Nos. 22.26, 22.27 and 22.28 are applicable in the following frequency bands allocated to the fixed-satellite service (Earth-to-space):

12.75-13.25 GHz

13.75-14 GHz

14-14.5 GHz. (WRC-97)

- 22.30 The e.i.r.p. limits given in Nos. 22.26, 22.27, 22.28 and 22.32 do not apply to earth station antennas in service or ready to be in service<sup>35</sup> prior to 2 June 2000, nor to earth stations associated with a satellite network in the fixed-satellite service for which complete coordination or notification information has been received before 2 June 2000. (WRC-2000)
- Telecommand and ranging<sup>36</sup> carriers transmitted to geostationary satellites in the fixed-satellite service in normal mode of operation (i.e. earth station transmitting telecommand and ranging carriers to a directional receiving antenna on the space station) may exceed the levels given in No. **22.26** by no more than 16 dB in the frequency bands 12.75-13.25 GHz and 13.75-14.5 GHz. In all other modes of operation, and in case of *force majeure*, telecommand and ranging carriers transmitted to geostationary satellites in the fixed-satellite service are exempted from the levels given in No. **22.26**. (WRC-2000)
- 22.32 § 10 The level of equivalent isotropically radiated power (e.i.r.p.) density emitted by an earth station in a geostationary-satellite network in the 29.5-30 GHz frequency band shall not exceed the following values for any off-axis angle  $\varphi$  which is 3° or more off the main-lobe axis of an earth station antenna:

Off-axis angle	Maximum e.i.r.p. density	
$3^{\circ} \leq \phi \leq 7^{\circ}$	$28-25\log\phidB(W/40\;kHz)$	
$7^{\circ} < \phi \leq 9.2^{\circ}$	7 dB(W/40 kHz)	
$9.2^{\circ} < \phi \le 48^{\circ}$	$31 - 25 \log \phi  dB(W/40  kHz)$	
$48^{\circ} < \phi \le 180^{\circ}$	-1  dB(W/40  kHz)	(WRC-2000)

### **22.33** Not used. (WRC-2000)

Telecommand and ranging carriers transmitted to geostationary satellites in the fixed-satellite service in normal mode of operation (i.e. earth station transmitting telecommand and ranging carriers to a directional receiving antenna on the space station) may exceed the levels given in No. 22.32 by no more than 10 dB in the frequency band 29.5-30 GHz. In all other modes of operation, and in case of *force majeure*, telecommand and ranging carriers transmitted to geostationary satellites in the fixed-satellite service are exempted from the levels given in No. 22.32. (WRC-2000)

<sup>35</sup> **22.30.1** "Ready to be in service" relates to the case where antennas have been installed but the start of service has been delayed due to *force majeure*. (WRC-2000)

<sup>&</sup>lt;sup>36</sup> **22.31.1** Measurement of the distance to the satellite. (WRC-2000)

- 22.35 For geostationary-satellite systems in which the earth stations are expected to transmit simultaneously in the same 40 kHz band, e.g. for geostationary-satellite systems employing code-division multiple access, the maximum e.i.r.p. values given in No. 22.32 should be decreased by  $10 \log(N)$  dB, where N is the number of earth stations which are in the receive satellite beam of the satellite with which these earth stations are communicating and which are expected to transmit simultaneously on the same frequency. (WRC-2000)
- Earth stations operating in the frequency band 29.5-30 GHz should be designed in such a manner that 90% of their peak off-axis e.i.r.p. density levels do not exceed the values given in No. 22.32. Further study is needed to determine the off-axis angular range over which these exceedences would be permitted, taking into account the interference level into adjacent satellites. The statistical processing of the off-axis e.i.r.p. density peaks should be carried out using the method given in Recommendation ITU-R S.732. (WRC-2000)
- 22.37 The limits given in Nos. 22.26 to 22.28 and 22.32 apply under clear-sky conditions. During rain-fade conditions, the limits may be exceeded by earth stations when using uplink power control. (WRC-2000)
- 22.38 Earth stations in the fixed-satellite service operating in the 29.5-30 GHz band, which have lower elevation angles to the geostationary-satellite orbit, will require higher e.i.r.p. levels relative to the same terminals at higher elevation angles to achieve the same power flux-densities at the geostationary-satellite orbit, due to the combined effect of increased distance and atmospheric absorption. Earth stations with low elevation angles may exceed the levels given in No. 22.32 by the following amounts:

Elevation angle to geostationary-satellite density orbit, 
$$\varepsilon$$
 (dB) 
$$\varepsilon \leq 5^{\circ} \qquad \qquad 2.5 \\ 5^{\circ} < \varepsilon \leq 30^{\circ} \qquad \qquad 0.1(25 - \varepsilon) + 0.5 \qquad \text{(WRC-2000)}$$

22.39 The values in No. 22.32 applicable to the off-axis angle range from 48° to 180° are intended to account for spillover effects. (WRC-2000)

# **Broadcasting services**

### Section I – Broadcasting service



- 23.2 § 1 1) The establishment and use of broadcasting stations (sound broadcasting and television broadcasting stations) on board ships, aircraft or any other floating or airborne objects outside national territories is prohibited.
- 23.3 2) In principle, except in the frequency band 3 900-4 000 kHz, broadcasting stations using frequencies below 5 060 kHz or above 41 MHz shall not employ power exceeding that necessary to maintain economically an effective national service of good quality within the frontiers of the country concerned.

### B - Broadcasting in the Tropical Zone

- 23.5 § 2 1) In these Regulations, the expression "broadcasting in the Tropical Zone" indicates a type of broadcasting for internal national use in countries in the zone defined in Nos. 5.16 to 5.21, where it may be shown that because of the difficulty of high atmospheric noise level and propagation it is not possible to provide economically a more satisfactory service by using low, medium, or very high frequencies.
- **23.6** 2) The use by the broadcasting service of the bands listed below is restricted to the Tropical Zone:

2300-2498 kHz	(Region 1)
2300-2495 kHz	(Regions 2 and 3)
3 200-3 400 kHz	(all Regions)
4750-4995 kHz	(all Regions)
5 005-5 060 kHz	(all Regions).

- 23.7 3) The carrier power of the transmitters operating in this service in the bands listed in No. 23.6 shall not exceed 50 kW.
- 23.8 4) Within the Tropical Zone, the broadcasting service has priority over the other services with which it shares the bands listed in No. 23.6.
- 23.9 5) However, in that part of Libya north of parallel 30° North the broadcasting service in the bands listed in No. 23.6 has equal rights to operate with other services in the Tropical Zone with which it shares these bands.
- 23.10 6) The broadcasting service operating inside the Tropical Zone, and other services operating outside this zone, are subject to the provisions of No. 4.8.

- 23.11 *C HF bands allocated to the broadcasting service except the bands as referred to in No.* 23.6 (WRC-03)
- 23.12 § 3 Transmitting stations of the broadcasting service operating in the HF bands allocated to the broadcasting service, except the bands as referred to in No. 23.6, shall meet the system specifications contained in Appendix 11. (WRC-03)

### Section II - Broadcasting-satellite service

- 23.13 § 4 In devising the characteristics of a space station in the broadcasting-satellite service, all technical means available shall be used to reduce, to the maximum, the radiation over the territory of other countries unless an agreement has been previously reached with such countries.
- 23.13A If the Bureau receives an indication of a written agreement under No. 23.13, it shall include reference to that agreement when the assignments to the system are recorded with reference to No. 23.13 in the Remarks column of the Master International Frequency Register or included in the Regions 1 and 3 List. (WRC-2000)
- 23.13B If, within the four-month period following the publication of the Special Section for a broadcasting-satellite service (except sound broadcasting) network submitted for coordination under Article 9 or Appendix 30, an administration informs the Bureau that all technical means have not been used to reduce the radiation over its territory, the Bureau shall draw the attention of the responsible administration to the comments received. The Bureau shall request the two administrations to make every effort possible in order to resolve the issue. Either administration may request the Bureau to study the matter and submit its report to the administrations concerned. If no agreement can be reached, then the Bureau shall delete the territory of the objecting administration from the service area without adversely affecting the rest of the service area and inform the responsible administration. (WRC-2000)
- 23.13C If, after the four-month period mentioned above, an administration objects to remaining in the service area, the Bureau shall delete the territory of the objecting administration from the service area of the broadcasting-satellite service (except sound broadcasting) network concerned without adversely affecting the rest of the service area and inform the responsible administration. (WRC-2000)

# **Fixed service**

- **24.1** Administrations are urged to discontinue, in the fixed service, the use of double-sideband radiotelephone (class A3E) transmissions.
- **24.2** Class F3E or G3E emissions are prohibited in the fixed service in the bands below 30 MHz.
- **24.3** (SUP WRC-03)
- **24.4** (SUP WRC-03)
- **24.5** (SUP WRC-03)
- **24.6** (SUP WRC-03)

### **Amateur services**

### Section I - Amateur service

- **25.1** § 1 Radiocommunication between amateur stations of different countries shall be permitted unless the administration of one of the countries concerned has notified that it objects to such radiocommunications. (WRC-03)
- **25.2** § 2 1) Transmissions between amateur stations of different countries shall be limited to communications incidental to the purposes of the amateur service, as defined in No. **1.56** and to remarks of a personal character. (WRC-03)
- 25.2A 1A) Transmissions between amateur stations of different countries shall not be encoded for the purpose of obscuring their meaning, except for control signals exchanged between earth command stations and space stations in the amateur-satellite service. (WRC-03)
- 25.3 2) Amateur stations may be used for transmitting international communications on behalf of third parties only in case of emergencies or disaster relief. An administration may determine the applicability of this provision to amateur stations under its jurisdiction. (WRC-03)
- **25.4** (SUP WRC-03)
- **25.5** § 3 1) Administrations shall determine whether or not a person seeking a licence to operate an amateur station shall demonstrate the ability to send and receive texts in Morse code signals. (WRC-03)
- 25.6 2) Administrations shall verify the operational and technical qualifications of any person wishing to operate an amateur station. Guidance for standards of competence may be found in the most recent version of Recommendation ITU-R M.1544. (WRC-03)
- **25.7** § 4 The maximum power of amateur stations shall be fixed by the administrations concerned. (WRC-03)
- **25.8** § 5 1) All pertinent Articles and provisions of the Constitution, the Convention and of these Regulations shall apply to amateur stations. (WRC-03)
- 25.9 2) During the course of their transmissions, amateur stations shall transmit their call sign at short intervals.
- **25.9A** § 5A Administrations are encouraged to take the necessary steps to allow amateur stations to prepare for and meet communication needs in support of disaster relief. (WRC-03)
- **25.9B** § 5B An administration may determine whether or not to permit a person who has been granted a licence to operate an amateur station by another administration to operate an amateur station while that person is temporarily in its territory, subject to such conditions or restrictions it may impose. (WRC-03)

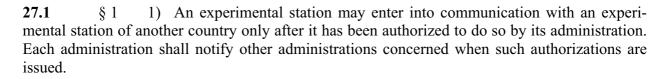
### **Section II – Amateur-satellite service**

- **25.10** § 6 The provisions of Section I of this Article shall apply equally, as appropriate, to the amateur-satellite service.
- **25.11** § 7 Administrations authorizing space stations in the amateur-satellite service shall ensure that sufficient earth command stations are established before launch to ensure that any harmful interference caused by emissions from a station in the amateur-satellite service can be terminated immediately (see No. **22.1**). (WRC-03)

# Standard frequency and time signal service

- **26.1** § 1 1) To facilitate more efficient use of the radio frequency spectrum and to assist other technical and scientific activities, administrations providing or intending to provide a standard frequency and time signal service shall coordinate, in accordance with the provisions in this Article, the establishment and operation of such a service on a worldwide basis. Attention should be given to the extension of this service to those areas of the world not adequately served.
- 26.2 2) To this end, each administration shall take steps to coordinate, with the assistance of the Bureau, any new standard frequency or time signal transmission or any change in existing transmissions in the standard frequency bands. For this purpose, administrations shall exchange between themselves, and furnish to the Bureau, all relevant information. On this matter, the Bureau shall consult other international organizations having a direct and substantial interest in the subject.
- 26.3 3) In so far as is practicable, a new frequency assignment in the standard frequency bands should not be made or notified to the Bureau until appropriate coordination has been completed.
- **26.4** § 2 Administrations shall cooperate in reducing interference in the frequency bands to which the standard frequency and time signal service is allocated.
- **26.5** § 3 Administrations which provide this service shall cooperate through the Bureau in the collation and distribution of the results of the measurements of standard frequencies and time signals, as well as details concerning adjustments to the frequencies and time signals.
- **26.6** § 4 In selecting the technical characteristics of standard frequency and time signal transmissions, administrations shall be guided by the relevant ITU-R Recommendations.

## **Experimental stations**



- 27.2 2) The administrations concerned determine by special arrangement the conditions under which communications may be established.
- **27.3** § 2 Administrations shall take such measures as they judge necessary to verify the operational and technical qualifications of any person wishing to operate the apparatus of an experimental station.
- **27.4** § 3 The administrations concerned shall fix the maximum power of experimental stations, having regard to the purpose for which their establishment has been authorized and the conditions under which they are to operate.
- 27.5 § 4 1) All the general rules of the Constitution, the Convention and of these Regulations shall apply to experimental stations. In particular, experimental stations shall comply with the technical conditions imposed upon transmitters operating in the same frequency bands, except where the technical principles of the experiments prevent this. In such a case, the administration which authorizes the operation of these stations may grant a dispensation in an appropriate form.
- 27.6 2) During the course of their transmissions, experimental stations shall transmit, at short intervals, their call sign or any other recognized form of identification (see Article 19).
- 27.7 § 5 Where there is no risk of an experimental station causing harmful interference to a service of another country, the administration concerned may, if considered desirable, adopt different provisions from those contained in this Article.

### Radiodetermination services

### Section I – General provisions

- **28.1** § 1 Administrations which have established a radiodetermination service shall take the necessary steps to ensure the effectiveness and regularity of that service; however they accept no responsibility for the consequences that might arise from the use of inaccurate information furnished, defective working, or failure of their stations.
- 28.2 § 2 In the case of doubtful or unreliable observations, the station taking the bearing or fixing the position shall, whenever possible, notify the station to which this information is given of any such doubt or unreliability.
- 28.3 § 3 Administrations shall notify to the Bureau the characteristics of each radiodetermination station providing an international service of value to the maritime mobile service and, if considered necessary, for each station or group of stations, the sectors in which the information furnished is normally reliable. This information is published in the List of Radiodetermination and Special Service Stations, and the Bureau shall be notified of any change of a permanent nature.
- **28.4** § 4 The method of identification of radiodetermination stations shall be so chosen as to avoid any doubt as to their identity.
- **28.5** § 5 Signals sent by radiodetermination stations shall be such as to permit accurate and precise measurements.
- **28.6** § 6 Any information concerning modification or irregularity of working of a radiodetermination station shall be notified without delay in the following manner:
- a) land stations of countries operating a radiodetermination service shall send out daily, if necessary, notices of modifications or irregularities in working until such time as normal working is restored or, if a permanent alteration has been made, until such time as it can reasonably be taken that all navigators interested have been warned;
- **28.8** b) permanent alterations or irregularities of long duration shall be published as soon as possible in the relevant notices to navigators.

### Section II – Provisions for the radiodetermination-satellite service

- **28.9** § 7 1) The provisions of Nos. **28.1** to **28.8**, excluding No. **28.2**, shall be applied to the maritime radionavigation-satellite service.
- 28.10 2) The provisions of Nos. 28.1 to 28.8, excluding Nos. 28.2 and 28.3, shall be applied to the aeronautical radionavigation-satellite service.

28.11 3) The provisions of Nos. 28.1 to 28.8, excluding Nos. 28.2 and 28.3, shall be applied to the radiodetermination-satellite service.

### Section III - Radio direction-finding stations

- **28.12** § 8 1) In the maritime radionavigation service, the radiotelegraph frequency normally used for radio direction-finding is 410 kHz. All direction-finding stations of the maritime radionavigation service using radiotelegraphy shall be able to use this frequency. They shall, in addition, be able to take bearings on 500 kHz, especially for locating stations sending signals of distress, alarm and urgency.
- 28.13 2) Where a radio direction-finding service is provided in the authorized bands between 1606.5 kHz and 2850 kHz, the radio direction-finding stations should be able to take bearings on the radiotelephone distress and calling frequency 2182 kHz. (WRC-03)
- 28.14 3) Where a radio direction-finding station as defined in No. 1.12, operates in the bands between 156 MHz and 174 MHz, it should be able to take bearings on the VHF distress and calling frequency 156.8 MHz and on the VHF digital selective calling frequency 156.525 MHz.
- **28.15** Not used.
- **28.16** § 9 In the absence of prior arrangements, an aircraft station which calls a radio direction-finding station for a bearing shall use for this purpose a frequency on which the station called normally keeps watch.
- **28.17** § 10 In the aeronautical radionavigation service, the procedure contemplated for radio direction-finding in this Section is applicable, except where special procedures are in force as a result of arrangements concluded between the administrations concerned.

### Section IV - Radiobeacon stations

- **28.18** § 11 When an administration thinks it desirable in the interests of navigation to organize a service of radiobeacon stations, it may use for this purpose:
- 28.19 a) radiobeacons properly so-called, established on land or on ships permanently moored or, exceptionally, on ships navigating in a restricted area, the limits of which are known and published. The emissions of these radiobeacons may have either directional or non-directional patterns;
- **28.20** *b)* fixed stations, coast stations or aeronautical stations designated to function as radiobeacons, at the request of mobile stations.
- **28.21** § 12 1) Radiobeacons properly so-called shall use the frequency bands which are available to them under Chapter **II**.
- 28.22 2) Other stations notified as radiobeacons shall use for this purpose their normal working frequency and their normal class of emission.

- 28.23 3) The power radiated by each radiobeacon properly so-called shall be adjusted to the value necessary to produce the stipulated field strength at the limit of the range required (see Appendix 12).
- **28.24** § 13 Special rules applicable to aeronautical radio beacons operating in the bands between 160 kHz and 535 kHz and to the maritime radio beacons operating in the bands between 283.5 kHz and 335 kHz are given in Appendix **12**.

# Radio astronomy service

### Section I – General provisions

- **29.1** § 1 Administrations shall cooperate in protecting the radio astronomy service from interference, bearing in mind:
- 29.2 a) the exceptionally high sensitivity of radio astronomy stations;
- 29.3 b) the frequent need for long periods of observation without harmful interference; and
- 29.4 c) that the small number of radio astronomy stations in each country and their known locations often make it practicable to give special consideration to the avoidance of interference.
- 29.5 § 2 The locations of the radio astronomy stations to be protected and their frequencies of observation shall be notified to the Bureau in accordance with No. 11.12 and published in accordance with No. 20.16 for communication to Member States.

### Section II - Measures to be taken in the radio astronomy service

- **29.6** § 3 The locations of radio astronomy stations shall be selected with due regard to the possibility of harmful interference to these stations.
- 29.7 § 4 All practicable technical means shall be adopted at radio astronomy stations to reduce their susceptibility to interference. The development of improved techniques for reducing susceptibility to interference shall be pursued, including participation in cooperative studies through the Radiocommunication Sector.

### Section III - Protection of the radio astronomy service

- 29.8 § 5 The status of the radio astronomy service in the various frequency bands is specified in the Table of Frequency Allocations (Article 5). Administrations shall provide protection from interference to stations in the radio astronomy service in accordance with the status of this service in those bands (see also Nos. 4.6, 22.22 to 22.24 and 22.25).
- **29.9** § 6 In providing protection from interference to the radio astronomy service on a permanent or temporary basis, administrations shall use appropriate means such as geographical separation, site shielding, antenna directivity and the use of time-sharing and the minimum practicable transmitter power.
- **29.10** § 7 In bands adjacent to those in which observations are carried out in the radio astronomy service, operating in accordance with these Regulations, administrations are urged, when assigning frequencies to stations of other services, to take all practicable steps to protect

### RR29-2

the radio astronomy service from harmful interference in accordance with No. 4.5. In addition to the measures referred to in No. 29.9, technical means for minimizing the power radiated at frequencies within the band used for radio astronomy should be given special consideration (see also No. 4.6).

- **29.11** § 8 When assigning frequencies to stations in other bands, administrations are urged, as far as practicable, to take into consideration the need to avoid spurious emissions which could cause harmful interference to the radio astronomy service operating in accordance with these Regulations (see also No. **4.6**).
- **29.12** § 9 In applying the measures outlined in this Section, administrations should bear in mind that the radio astronomy service is extremely susceptible to interference from space and airborne transmitters (for further information, see the most recent version of Recommendation ITU-R RA.769). (WRC-03)
- **29.13** § 10 Administrations shall take note of the relevant ITU-R Recommendations with the aim of limiting interference to the radio astronomy service from other services.

# CHAPTER VII

Distress and safety communications<sup>1</sup>

 $<sup>^1</sup>$  **C.VII** For the purposes of this Chapter, distress and safety communications include distress, urgency and safety calls and messages.

## **General provisions**

### Section I – Introduction

- 30.1 § 1 This Chapter contains the provisions for the operational use of the global maritime distress and safety system (GMDSS), which is fully defined in the International Convention for the Safety of Life at Sea (SOLAS), 1974, as amended. Distress, urgency and safety transmissions may also be made, using Morse telegraphy or radiotelephony techniques, in accordance with the provisions of Appendix 13 and relevant ITU-R Recommendations. Stations of the maritime mobile service, when using frequencies and techniques in conformity with Appendix 13, shall comply with the appropriate provisions of that Appendix.
- **30.2** § 2 No provision of these Regulations prevents the use by a mobile station or a mobile earth station in distress of any means at its disposal to attract attention, make known its position, and obtain help (see also No. **4.9**).
- 30.3 § 3 No provision of these Regulations prevents the use by stations on board aircraft, ships engaged in search and rescue operations, land stations, or coast earth stations, in exceptional circumstances, of any means at their disposal to assist a mobile station or a mobile earth station in distress (see also Nos. 4.9 and 4.16).

### **Section II – Maritime provisions**

- **30.4** § 4 The provisions specified in this Chapter are obligatory (see Resolution **331** (Rev.WRC-97)\*) in the maritime mobile service and the maritime mobile-satellite service for all stations using the frequencies and techniques prescribed for the functions set out herein (see also No. **30.5**). However, stations of the maritime mobile service, when fitted with equipment used by stations operating in conformity with Appendix **13**, shall comply with the appropriate provisions of that Appendix.
- **30.5** § 5 The International Convention for the Safety of Life at Sea (SOLAS), 1974 as amended, prescribes which ships and which of their survival craft shall be provided with radio equipment, and which ships shall carry portable radio equipment for use in survival craft. It also prescribes the requirements which shall be met by such equipment.

<sup>\*</sup> Note by the Secretariat: This Resolution was revised by WRC-03.

### RR30-2

- **30.6** § 6 Ship earth stations located at rescue coordination centres<sup>1</sup> may be authorized by an administration to communicate for distress and safety purposes with any other station using bands allocated to the maritime mobile-satellite service, when special circumstances make it essential, notwithstanding the methods of working provided for in these Regulations.
- 30.7 § 7 Mobile stations<sup>2</sup> of the maritime mobile service may communicate, for safety purposes, with stations of the aeronautical mobile service. Such communications shall normally be made on the frequencies authorized, and under the conditions specified in Section I of Article 31 (see also No. 4.9).

### **Section III – Aeronautical provisions**

- **30.8** § 8 The procedure specified in this Chapter is obligatory for communications between stations on board aircraft and stations of the maritime mobile-satellite service, wherever this service or stations of this service are specifically mentioned.
- **30.9** § 9 Certain provisions of this Chapter are applicable to the aeronautical mobile service, except in the case of special arrangements between the governments concerned.
- **30.10** § 10 Mobile stations of the aeronautical mobile service may communicate, for distress and safety purposes, with stations of the maritime mobile service in conformity with the provisions of this Chapter.
- 30.11 § 11 Any station on board an aircraft required by national or international regulations to communicate for distress, urgency or safety purposes with stations of the maritime mobile service that comply with the provisions of this Chapter, shall be capable of transmitting and receiving class J3E emissions when using the carrier frequency 2182 kHz, or class J3E emissions when using the carrier frequency 4125 kHz, or class G3E emissions when using the frequency 156.8 MHz and, optionally, the frequency 156.3 MHz.

<sup>&</sup>lt;sup>1</sup> **30.6.1** The term "rescue coordination centre", as defined in the International Convention on Maritime Search and Rescue (1979) refers to a unit responsible for promoting the efficient organization of search and rescue services and for coordinating the conduct of search and rescue operations within a search and rescue region.

<sup>&</sup>lt;sup>2</sup> **30.7.1** Mobile stations communicating with the stations of the aeronautical mobile (R) service in bands allocated to the aeronautical mobile (R) service shall conform to the provisions of the Regulations which relate to that service and, as appropriate, to any special arrangements between the governments concerned by which the aeronautical mobile (R) service is regulated.

# **Section IV – Land mobile provisions**

- **30.12** § 12 Stations of the land mobile service in uninhabited, sparsely populated or remote areas may, for distress and safety purposes, use the frequencies provided for in this Chapter.
- **30.13** § 13 The procedure specified in this Chapter is obligatory for stations of the land mobile service when using frequencies provided in these Regulations for distress and safety communications.

# Frequencies for the global maritime distress and safety system (GMDSS)

### Section I - General

- 31.1 § 1 The frequencies to be used for the transmission of distress and safety information under the GMDSS are contained in Appendix 15. In addition to the frequencies listed in Appendix 15, coast stations should use other appropriate frequencies for the transmission of safety messages.
- 31.2 § 2 Any emission causing harmful interference to distress and safety communications on any of the discrete frequencies identified in Appendices 13 and 15 is prohibited.
- 31.3 § 3 The number and duration of test transmissions shall be kept to a minimum on the frequencies identified in Appendix 15; they should be coordinated with a competent authority, as necessary, and, wherever practicable, be carried out on artificial antennas or with reduced power. However, testing on the distress and safety calling frequencies should be avoided, but where this is unavoidable, it should be indicated that these are test transmissions.
- 31.4 § 4 Before transmitting for other than distress purposes on any of the frequencies identified in Appendix 15 for distress and safety, a station shall, where practicable, listen on the frequency concerned to make sure that no distress transmission is being sent.
- **31.5** Not used.

### Section II - Survival craft stations

- **31.6** § 5 1) Equipment for radiotelephony use in survival craft stations shall, if capable of operating on any frequency in the bands between 156 MHz and 174 MHz, be able to transmit and receive on 156.8 MHz and at least one other frequency in these bands.
- 31.7 2) Equipment for transmitting locating signals from survival craft stations shall be capable of operating in the 9 200-9 500 MHz band.
- 31.8 3) Equipment with digital selective calling facilities for use in survival craft shall, if capable of operating:
- 31.9 a) in the bands between 1606.5 kHz and 2850 kHz, be able to transmit on 2187.5 kHz; (WRC-03)
- 31.10 b) in the bands between 4000 kHz and 27500 kHz, be able to transmit on 8414.5 kHz:
- 31.11 c) in the bands between 156 MHz and 174 MHz, be able to transmit on 156.525 MHz.

### Section III - Watchkeeping

### 31.12 A - Coast stations

31.13 § 6 Those coast stations assuming a watch-keeping responsibility in the GMDSS shall maintain an automatic digital selective calling watch on frequencies and for periods of time as indicated in the information published in the List of Coast Stations.

### B – Coast earth stations

**31.15** § 7 Those coast earth stations assuming a watch-keeping responsibility in the GMDSS shall maintain a continuous automatic watch for appropriate distress alerts relayed by space stations.

# 31.16 C – Ship stations

- 31.17 § 8 1) Ship stations, where so equipped, shall, while at sea, maintain an automatic digital selective calling watch on the appropriate distress and safety calling frequencies in the frequency bands in which they are operating. Ship stations, where so equipped, shall also maintain watch on the appropriate frequencies for the automatic reception of transmissions of meteorological and navigational warnings and other urgent information to ships. However, ship stations shall also continue to apply the appropriate watch-keeping provisions of Appendix 13 (see Resolution 331 (Rev.WRC-97)\*).
- 31.18 2) Ship stations complying with the provisions of this Chapter should, where practicable, maintain a watch on the frequency 156.650 MHz for communications related to the safety of navigation.

# 31.19 D – Ship earth stations

**31.20** § 9 Ship earth stations complying with the provisions of this Chapter shall, while at sea, maintain watch except when communicating on a working channel.

<sup>\*</sup> Note by the Secretariat: This Resolution was revised by WRC-03.

# Operational procedures for distress and safety communications in the global maritime distress and safety system (GMDSS)

### Section I – General

32.1	§ 1	Distress	and safet	y commur	nications	rely	on 1	the use	of	terrestrial	MF,	HF
and VHF radiocommunications and communications using satellite techniques.												

- 32.2 § 2 1) The distress alert (see No. 32.9) shall be sent through a satellite either with absolute priority in general communication channels or on exclusive distress and safety frequencies or, alternatively, on the distress and safety frequencies in the MF, HF and VHF bands using digital selective calling.
- 32.3 2) The distress alert (see No. 32.9) shall be sent only on the authority of the person responsible for the ship, aircraft or other vehicle carrying the mobile station or the mobile earth station.
- 32.4 § 3 All stations which receive a distress alert transmitted by digital selective calling shall immediately cease any transmission capable of interfering with distress traffic and shall continue watch until the call has been acknowledged.
- 32.5 § 4 Digital selective calling shall be in accordance with the relevant ITU-R Recommendations.
- 32.5A § 4A Each administration shall ensure that suitable arrangements are made for assigning and registering identities used by ships participating in the GMDSS, and shall make registration information available to rescue coordination centres on a 24-hour day, 7-day week basis. Where appropriate, administrations shall notify responsible organizations immediately of additions, deletions and other changes in these assignments (see Nos. 19.39, 19.96 and 19.99). Registration information shall be in accordance with Resolution 340 (WRC-97).
- **32.5B** § 4B Any GMDSS shipboard equipment which is capable of transmitting position coordinates as part of a distress alert message and which does not have an integral electronic position-fixing system receiver shall be interconnected to a separate navigation receiver, if one is installed, to provide that information automatically.
- **32.6** § 5 Transmissions by radiotelephony shall be made slowly and distinctly, each word being clearly pronounced to facilitate transcription.

32.7 § 6 The phonetic alphabet and figure code in Appendix 14 and the abbreviations and signals in accordance with the most recent version of Recommendation ITU-R M.1172 should be used where applicable<sup>1</sup>. (WRC-03)

### Section II - Distress alerting

#### 

- **32.9** § 7 1) The transmission of a distress alert indicates that a mobile unit<sup>2</sup> or person<sup>3</sup> is threatened by grave and imminent danger and requests immediate assistance. The distress alert is a digital selective call using a distress call format<sup>4</sup> in the bands used for terrestrial radiocommunication or a distress message format, in which case it is relayed through space stations.
- **32.10** 2) The distress alert shall provide<sup>5</sup> the identification of the station in distress and its position.
- **32.10A** § 7A A distress alert is false if it was transmitted without any indication that a mobile unit or person was in distress and required immediate assistance (see No. **32.9**). Administrations receiving a false distress alert shall report this infringement in accordance with Section V of Article **15**, if that alert:
  - a) was transmitted intentionally;
  - b) was not cancelled in accordance with Resolution 349 (WRC-97);
  - c) could not be verified as a result of either the ship's failure to keep watch on appropriate frequencies in accordance with Nos. **31.16** to **31.20**, or its failure to respond to calls from an authorized rescue authority;
  - d) was repeated; or
  - e) was transmitted using a false identity.

Administrations receiving such a report shall take appropriate steps to ensure that the infringement does not recur. No action should normally be taken against any ship or mariner for reporting and cancelling a false distress alert.

<sup>&</sup>lt;sup>1</sup> **32.7.1** The use of the Standard Marine Communication Phrases and, where language difficulties exists, the International Code of Signals, both published by the International Maritime Organization (IMO), is also recommended.

<sup>&</sup>lt;sup>2</sup> **32.9.1** Mobile unit: a ship, aircraft or other vehicle.

<sup>&</sup>lt;sup>3</sup> **32.9.2** In this Article, where the case is of a person in distress, the application of the procedures may require adaptation to meet the needs of the particular circumstances.

<sup>&</sup>lt;sup>4</sup> **32.9.3** The format of distress calls and distress messages shall be in accordance with the relevant ITU-R Recommendations (see Resolution 27 (Rev.WRC-03).

<sup>&</sup>lt;sup>5</sup> **32.10.1** The distress alert may also contain information regarding the nature of the distress, the type of assistance required, the course and speed of the mobile unit, the time that this information was recorded and any other information which might facilitate rescue.

### 32.11

### *B* – *Transmission of a distress alert*

- B1 Transmission of a distress alert by a ship station or a ship earth station
- 32.12 § 8 Ship-to-shore distress alerts are used to alert rescue coordination centres via coast stations or coast earth stations that a ship is in distress. These alerts are based on the use of transmissions via satellites (from a ship earth station or a satellite EPIRB) and terrestrial services (from ship stations and EPIRBs).
- 32.13 § 9 Ship-to-ship distress alerts are used to alert other ships in the vicinity of the ship in distress and are based on the use of digital selective calling in the VHF and MF bands. Additionally, the HF band may be used.
  - B2 Transmission of a shore-to-ship distress alert relay
- 32.14 § 10 1) A station or a rescue coordination centre which receives a distress alert shall initiate the transmission of a shore-to-ship distress alert relay addressed, as appropriate, to all ships, to a selected group of ships or to a specific ship by satellite and/or terrestrial means.
- 32.15 2) The distress alert relay shall contain the identification of the mobile unit in distress, its position and all other information which might facilitate rescue.
  - B3 Transmission of a distress alert by a station not itself in distress
- **32.16** § 11 A station in the mobile or mobile-satellite service which learns that a mobile unit is in distress shall initiate and transmit a distress alert in any of the following cases:
- 32.17 a) when the mobile unit in distress is not itself in a position to transmit the distress alert;
- 32.18 b) when the master or person responsible for the mobile unit not in distress or the person responsible for the land station considers that further help is necessary.
- 32.19 § 12 A station transmitting a distress alert relay in accordance with Nos. 32.16, 32.17, 32.18 and 32.31 shall indicate that it is not itself in distress.
- **32.20** C Receipt and acknowledgement of distress alerts
  - C1 Procedure for acknowledgement of receipt of distress alerts
- 32.21 § 13 Acknowledgement by digital selective calling of receipt of a distress alert in the terrestrial services shall be in accordance with relevant ITU-R Recommendations (see Resolution 27 (Rev.WRC-03)).

### **RR32-4**

- 32.22 § 14 Acknowledgement through a satellite of receipt of a distress alert from a ship earth station shall be sent immediately (see No. 32.26).
- **32.23** § 15 1) Acknowledgement by radiotelephony of receipt of a distress alert from a ship station or a ship earth station shall be given in the following form:
  - the distress signal MAYDAY;
  - the call sign or other identification of the station sending the distress message, spoken three times;
  - the words THIS IS (or DE spoken as DELTA ECHO in case of language difficulties);
  - the call sign or other identification of the station acknowledging receipt, spoken three times;
  - the word RECEIVED (or RRR spoken as ROMEO ROMEO in case of language difficulties);
  - the distress signal MAYDAY.
- 32.24 2) The acknowledgement by direct-printing telegraphy of receipt of a distress alert from a ship station shall be given in the following form:
  - the distress signal MAYDAY;
  - the call sign or other identification of the station sending the distress alert;
  - the word DE;
  - the call sign or other identification of the station acknowledging receipt of the distress alert;
  - the signal RRR;
  - the distress signal MAYDAY.
- 32.25 § 16 The acknowledgement by direct-printing telegraphy of receipt of a distress alert from a ship earth station shall be given by the coast earth station receiving the distress alert, by retransmitting the ship station identity of the ship transmitting the distress alert.
  - C2 Receipt and acknowledgement of receipt by a coast station, a coast earth station or a rescue coordination centre
- 32.26 § 17 Coast stations and appropriate coast earth stations in receipt of distress alerts shall ensure that they are routed as soon as possible to a rescue coordination centre. Receipt of a distress alert is to be acknowledged as soon as possible by a coast station, or by a rescue coordination centre via a coast station or an appropriate coast earth station.
- 32.27 § 18 A coast station using digital selective calling to acknowledge a distress call shall transmit the acknowledgement on the distress calling frequency on which the call was received and should address it to all ships. The acknowledgement shall include the identification of the ship whose distress call is being acknowledged.

32.28 § 19 1) Ship or ship earth stations in receipt of a distress alert shall, as soon as possible, inform the master or person responsible for the ship of the contents of the distress alert.

C3 – Receipt and acknowledgement of receipt by a ship station or ship earth station

32.29 2) In areas where reliable communications with one or more coast stations are practicable, ship stations in receipt of a distress alert should defer acknowledgement for a

short interval so that receipt may be acknowledged by a coast station.

- 32.30 § 20 1) Ship stations operating in areas where reliable communications with a coast station are not practicable which receive a distress alert from a ship station which is, beyond doubt, in their vicinity, shall, as soon as possible and if appropriately equipped, acknowledge receipt and inform a rescue coordination centre through a coast station or coast earth station (see No. 32.18).
- 32.31 2) However, a ship station receiving an HF distress alert shall not acknowledge it but shall observe the provisions of Nos. 32.36 to 32.38, and shall, if the alert is not acknowledged by a coast station within 3 minutes, relay the distress alert.
- 32.32 § 21 A ship station acknowledging receipt of a distress alert in accordance with No. 32.29 or No. 32.30 should:
- 32.33 *a)* in the first instance, acknowledge receipt of the alert by using radiotelephony on the distress and safety traffic frequency in the band used for the alert;
- 32.34 b) if acknowledgement by radiotelephony of the distress alert received on the MF or VHF distress alerting frequency is unsuccessful, acknowledge receipt of the distress alert by responding with a digital selective call on the appropriate frequency.
- 32.35 § 22 A ship station in receipt of a shore-to-ship distress alert (see No. 32.14) should establish communication as directed and render such assistance as required and appropriate.
- D Preparations for handling of distress traffic
- 32.37 § 23 On receipt of a distress alert transmitted by use of digital selective calling techniques, ship stations and coast stations shall set watch on the radiotelephone distress and safety traffic frequency associated with the distress and safety calling frequency on which the distress alert was received.

### **RR32-6**

32.38 § 24 Coast stations and ship stations with narrow-band direct-printing equipment shall set watch on the narrow-band direct-printing frequency associated with the distress alert signal if it indicates that narrow-band direct-printing is to be used for subsequent distress communications. If practicable, they should additionally set watch on the radiotelephone frequency associated with the distress alert frequency.

### Section III - Distress traffic

- A General and search and rescue coordinating communications
- **32.40** § 25 Distress traffic consists of all messages relating to the immediate assistance required by the ship in distress, including search and rescue communications and on-scene communications. The distress traffic shall as far as possible be on the frequencies contained in Article **31**.
- **32.41** § 26 1) The distress signal consists of the word MAYDAY, pronounced in radiotelephony as the French expression "m'aider".
- 32.42 2) For distress traffic by radiotelephony, when establishing communications, calls shall be prefixed by the distress signal MAYDAY.
- **32.43** § 27 1) Error correction techniques in accordance with relevant ITU-R Recommendations shall be used for distress traffic by direct-printing telegraphy. All messages shall be preceded by at least one carriage return, a line feed signal, a letter shift signal and the distress signal MAYDAY.
- 32.44 2) Distress communications by direct-printing telegraphy should normally be established by the ship in distress and should be in the broadcast (forward error correction) mode. The ARQ mode may subsequently be used when it is advantageous to do so.
- 32.45 § 28 1) The Rescue Coordination Centre responsible for controlling a search and rescue operation shall also coordinate the distress traffic relating to the incident or may appoint another station to do so.
- 32.46 2) The rescue coordination centre coordinating distress traffic, the unit coordinating search and rescue operations<sup>6</sup> or the coast station involved may impose silence on stations which interfere with that traffic. This instruction shall be addressed to all stations or to one station only, according to circumstances. In either case, the following shall be used:
- *a)* in radiotelephony, the signal SEELONCE MAYDAY, pronounced as the French expression "silence, m'aider";

<sup>&</sup>lt;sup>6</sup> **32.46.1** In accordance with the International Convention on Maritime Search and Rescue (1979) this is the on-scene commander (OSC) or the coordinator surface search (CSS).

- 32.48 b) in narrow-band direct-printing telegraphy normally using forward-error correcting mode, the signal SILENCE MAYDAY. However, the ARQ mode may be used when it is advantageous to do so.
- 32.49 § 29 Until they receive the message indicating that normal working may be resumed (see No. 32.51), all stations which are aware of the distress traffic, and which are not taking part in it, and which are not in distress, are forbidden to transmit on the frequencies in which the distress traffic is taking place.
- 32.50 § 30 A station of the mobile service which, while following distress traffic, is able to continue its normal service, may do so when the distress traffic is well established and on condition that it observes the provisions of No. 32.49 and that it does not interfere with distress traffic
- 32.51 § 31 When distress traffic has ceased on frequencies which have been used for distress traffic, the rescue coordination centre controlling a search and rescue operation shall initiate a message for transmission on these frequencies indicating that distress traffic has finished.
- 32.52 § 32 1) In radiotelephony, the message referred to in No. 32.51 consists of:
  - the distress signal MAYDAY;
  - the call "Hello all stations" or CQ (spoken as CHARLIE QUEBEC) spoken three times;
  - the words THIS IS (or DE spoken as DELTA ECHO in the case of language difficulties);
  - the call sign or other identification of the station sending the message;
  - the time of handing in of the message;
  - the name and call sign of the mobile station which was in distress;
  - the words SEELONCE FEENEE pronounced as the French words "silence fini".
- 32.53 2) In direct-printing telegraphy, the message referred to in No. 32.51 consists of:
  - the distress signal MAYDAY;
  - the call CQ;
  - the word DE;
  - the call sign or other identification of the station sending the message;
  - the time of handing in of the message;
  - the name and call sign of the mobile station which was in distress; and
  - the words SILENCE FINI.

#### B - On-scene communications

32.55 § 33 1) On-scene communications are those between the mobile unit in distress and assisting mobile units, and between the mobile units and the unit coordinating search and rescue operations<sup>6</sup>.

32.56 2) Control of on-scene communications is the responsibility of the unit coordinating search and rescue operations<sup>6</sup>. Simplex communications shall be used so that all on-scene mobile stations may share relevant information concerning the distress incident. If direct-printing telegraphy is used, it shall be in the forward error-correcting mode.

32.57 § 34 1) The preferred frequencies in radiotelephony for on-scene communications are 156.8 MHz and 2182 kHz. The frequency 2174.5 kHz may also be used for ship-to-ship on-scene communications using narrow-band direct-printing telegraphy in the forward error correcting mode.

32.58 2) In addition to 156.8 MHz and 2182 kHz, the frequencies 3023 kHz, 4125 kHz, 5680 kHz, 123.1 MHz and 156.3 MHz may be used for ship-to-aircraft on-scene communications.

**32.59** § 35 The selection or designation of on-scene frequencies is the responsibility of the unit coordinating search and rescue operations<sup>6</sup>. Normally, once an on-scene frequency is established, a continuous aural or teleprinter watch is maintained by all participating on-scene mobile units on the selected frequency.

# **32.60** C – Locating and homing signals

**32.61** § 36 1) Locating signals are radio transmissions intended to facilitate the finding of a mobile unit in distress or the location of survivors. These signals include those transmitted by searching units, and those transmitted by the mobile unit in distress, by survival craft, by float-free EPIRBs, by satellite EPIRBs and by search and rescue radar transponders to assist the searching units.

32.62 2) Homing signals are those locating signals which are transmitted by mobile units in distress, or by survival craft, for the purpose of providing searching units with a signal that can be used to determine the bearing to the transmitting stations.

<sup>&</sup>lt;sup>6</sup> **32.55.1**, **32.56.1** and **32.59.1** In accordance with the International Convention on Maritime Search and Rescue (1979) this is the on-scene commander (OSC) or the coordinator surface search (CSS).

32.63 3) Locating signals may be transmitted in the following frequency bands:

117.975-136 MHz;

156-174 MHz;

406-406.1 MHz;

1 645.5-1 646.5 MHz; and

9200-9500 MHz.

32.64 4) Locating signals shall be in accordance with the relevant ITU-R Recommendations (see Resolution 27 (Rev.WRC-03)).

# Operational procedures for urgency and safety communications in the global maritime distress and safety system (GMDSS)

### Section I – General

33.1 § 1 Urgency and safety communications include: 33.2 navigational and meteorological warnings and urgent information; a) 33.3 *b*) ship-to-ship safety of navigation communications; 33.4 c)ship reporting communications; 33.5 d) support communications for search and rescue operations; 33.6 e)other urgency and safety messages; and 33.7 communications relating to the navigation, movements and needs of ships and weather observation messages destined for an official meteorological service.

# **Section II – Urgency communications**

- 33.8 § 2 In a terrestrial system the announcement of the urgency message shall be made on one or more of the distress and safety calling frequencies specified in Section I of Article 31 using digital selective calling and the urgency call format. A separate announcement need not be made if the urgency message is to be transmitted through the maritime mobile-satellite service.
- 33.9 § 3 The urgency signal and message shall be transmitted on one or more of the distress and safety traffic frequencies specified in Section I of Article 31, or via the maritime mobile-satellite service or on other frequencies used for this purpose.
- 33.10 § 4 The urgency signal consists of the words PAN PAN. In radiotelephony each word of the group shall be pronounced as the French word "panne".
- 33.11 § 5 The urgency call format and the urgency signal indicate that the calling station has a very urgent message to transmit concerning the safety of a mobile unit or a person.
- 33.12 § 6 1) In radiotelephony, the urgency message shall be preceded by the urgency signal (see No. 33.10), repeated three times, and the identification of the transmitting station.
- 33.13 2) In narrow-band direct-printing, the urgency message shall be preceded by the urgency signal (see No. 33.10) and the identification of the transmitting station.

- 33.14 § 7 1) The urgency call format or urgency signal shall be sent only on the authority of the master or the person responsible for the mobile unit carrying the mobile station or mobile earth station.
- 33.15 2) The urgency call format or the urgency signal may be transmitted by a land station or a coast earth station with the approval of the responsible authority.
- 33.16 § 8 When an urgency message which calls for action by the stations receiving the message has been transmitted, the station responsible for its transmission shall cancel it as soon as it knows that action is no longer necessary.
- **33.17** § 9 1) Error correction techniques in accordance with relevant ITU-R Recommendations shall be used for urgency messages by direct-printing telegraphy. All messages shall be preceded by at least one carriage return, a line feed signal, a letter shift signal and the urgency signal PAN PAN.
- 33.18 2) Urgency communications by direct-printing telegraphy should normally be established in the broadcast (forward error correction) mode. The ARQ mode may subsequently be used when it is advantageous to do so.

# Section III - Medical transports

- 33.19 § 10 The term "medical transports", as defined in the 1949 Geneva Conventions and Additional Protocols, refers to any means of transportation by land, water or air, whether military or civilian, permanent or temporary, assigned exclusively to medical transportation and under the control of a competent authority of a party to a conflict or of neutral States and of other States not parties to an armed conflict, when these ships, craft and aircraft assist the wounded, the sick and the shipwrecked.
- 33.20 § 11 For the purpose of announcing and identifying medical transports which are protected under the above-mentioned Conventions, the procedure of Section II of this Article is used. The urgency signal shall be followed by the addition of the single word MEDICAL in narrow-band direct-printing and by the addition of the single word MAY-DEE-CAL pronounced as in French "médical", in radiotelephony.
- 33.21 § 12 The use of the signals described in No. 33.20 indicates that the message which follows concerns a protected medical transport. The message shall convey the following data:
- call sign or other recognized means of identification of the medical transport;
- b) position of the medical transport;
- number and type of vehicles in the medical transport;
- 33.25 *d)* intended route;
- estimated time en route and of departure and arrival, as appropriate;

- 33.27 *f)* any other information, such as flight altitude, radio frequencies guarded, languages used and secondary surveillance radar modes and codes.
- 33.28 § 13 1) The identification and location of medical transports at sea may be conveyed by means of appropriate standard maritime radar transponders (see Recommendation 14 (Mob-87)).
- 33.29 2) The identification and location of aircraft medical transports may be conveyed by the use of the secondary surveillance radar (SSR) system specified in Annex 10 to the Convention on International Civil Aviation.
- 33.30 § 14 The use of radiocommunications for announcing and identifying medical transports is optional; however, if they are used, the provisions of these Regulations and particularly of this Section and of Articles 30 and 31 shall apply.

# Section IV - Safety communications

- 33.31 § 15 In a terrestrial system the announcement of the safety message shall be made on one or more of the distress and safety calling frequencies specified in Section I of Article 31 using digital selective calling techniques. A separate announcement need not be made if the message is to be transmitted through the maritime mobile-satellite service.
- 33.31A Safety messages transmitted by coast stations in accordance with a predefined timetable should not be announced by digital selective calling techniques. (WRC-03)
- 33.32 § 16 The safety signal and message shall normally be transmitted on one or more of the distress and safety traffic frequencies specified in Section I of Article 31, or via the maritime mobile-satellite service or on other frequencies used for this purpose.
- 33.33 § 17 The safety signal consists of the word SECURITE. In radiotelephony, it shall be pronounced as in French.
- 33.34 § 18 The safety call format or the safety signal indicates that the calling station has an important navigational or meteorological warning to transmit.
- 33.35 § 19 1) In radiotelephony, the safety message shall be preceded by the safety signal (see No. 33.33) repeated three times, and the identification of the transmitting station.
- 2) In narrow-band direct-printing, the safety message shall be preceded by the safety signal (see No. 33.33), and the identification of the transmitting station.
- 33.37 § 20 1) Error correction techniques in accordance with relevant ITU-R Recommendations shall be used for safety messages by direct-printing telegraphy. All messages shall be preceded by at least one carriage return, a line feed signal, a letter shift signal and the safety signal SECURITE.

33.38 2) Safety communications by direct-printing telegraphy should normally be established in the broadcast (forward error correction) mode. The ARQ mode may subsequently be used when it is advantageous to do so.

# Section V - Transmission of maritime safety information<sup>1</sup>

### 33.39 A – General

- **33.39A** § 20A 1) Messages from ship stations containing information concerning the presence of cyclones shall be transmitted, with the least possible delay, to other mobile stations in the vicinity and to the appropriate authorities at the first point of the coast with which contact can be established. These transmissions shall be preceded by the safety signal.
- 33.39B 2) Messages from ship stations containing information on the presence of dangerous ice, dangerous wrecks, or any other imminent danger to marine navigation, shall be transmitted as soon as possible to other ships in the vicinity, and to the appropriate authorities at the first point of the coast with which contact can be established. These transmissions shall be preceded by the safety signal.
- 33.40 § 21 The operational details of the stations transmitting maritime safety information in accordance with Nos. 33.43, 33.45, 33.46, 33.48 and 33.50 shall be indicated in the List of Radiodetermination and Special Service Stations (see also Appendix 13).
- 33.41 § 22 The mode and format of the transmissions mentioned in Nos. 33.43, 33.45, 33.46 and 33.48 shall be in accordance with the relevant ITU-R Recommendations.

# 33.42 B – International NAVTEX system

33.43 § 23 Maritime safety information shall be transmitted by means of narrow-band direct-printing telegraphy with forward error correction using the frequency 518 kHz in accordance with the international NAVTEX system (see Appendix 15).

# 33.44 C - 490 kHz and 4209.5 kHz

- 33.45 § 24 1) The frequency 490 kHz may be used for the transmission of maritime safety information by means of narrow-band direct-printing telegraphy with forward error correction (see Appendix 15). (WRC-03)
- 33.46 2) The frequency 4 209.5 kHz is used exclusively for NAVTEX-type transmission by means of narrow-band direct-printing telegraphy with forward error correction.

<sup>&</sup>lt;sup>1</sup> **33.V.1** Maritime safety information includes navigation and meteorological warnings, meteorological forecasts and other urgent messages pertaining to safety normally transmitted to or from ships, between ships and between ship and coast stations or coast earth stations.

33.48 § 25 Maritime safety information is transmitted by means of narrow-band direct-printing telegraphy with forward error correction using the frequencies 4210 kHz, 6314 kHz, 8416.5 kHz, 12579 kHz, 16806.5 kHz, 19680.5 kHz, 22376 kHz and 26100.5 kHz.

# 33.49 E - Maritime safety information via satellite

33.50 § 26 Maritime safety information may be transmitted via satellite in the maritime mobile-satellite service using the band 1530-1545 MHz (see Appendix 15).

# Section VI - Intership navigation safety communications

- 33.51 § 27 1) Intership navigation safety communications are those VHF radiotelephone communications conducted between ships for the purpose of contributing to the safe movement of ships.
- 33.52 2) The frequency 156.650 MHz is used for intership navigation safety communications (see also Appendix 15 and note k) in Appendix 18).

### Section VII – Use of other frequencies for distress and safety

33.53 § 28 Radiocommunications for distress and safety purposes may be conducted on any appropriate communications frequency, including those used for public correspondence. In the maritime mobile-satellite service, frequencies in the bands 1530-1544 MHz and 1626.5-1645.5 MHz are used for this function as well as for distress alerting purposes (see No. 32.2).

### Section VIII - Medical advice

- 33.54 § 29 1) Mobile stations requiring medical advice may obtain it through any of the land stations shown in the List of Radiodetermination and Special Service Stations.
- 33.55 2) Communications concerning medical advice may be preceded by the urgency signal.

# Alerting signals in the global maritime distress and safety system (GMDSS)

# Section I – Emergency position-indicating radiobeacon (EPIRB) and satellite EPIRB signals

34.1 § 1 The emergency position-indicating radiobeacon signal transmitted on 156.525 MHz and satellite EPIRB signals in the band 406-406.1 MHz or 1645.5-1646.5 MHz shall be in accordance with relevant ITU-R Recommendations (see Resolution 27 (Rev.WRC-03)).

# Section II - Digital selective calling

34.2 § 2 The characteristics of the "distress call" (see No. 32.9) in the digital selective calling system shall be in accordance with relevant ITU-R Recommendations (see Resolution 27 (Rev.WRC-03)).

# CHAPTER VIII **Aeronautical services**

# Introduction

35.1 § 1 With the exception of Articles 36, 37, 39, 42, 43 and No. 44.2, the other provisions of this Chapter may be governed by special arrangements concluded pursuant to Article 42 of the Constitution of the International Telecommunication Union (Geneva, 1992), or by intergovernmental agreements<sup>1</sup> provided their implementation does not cause harmful interference to the radio services of other countries.

<sup>&</sup>lt;sup>1</sup> **35.1.1** For example, the International Civil Aviation Organization (ICAO) has agreed upon standards and recommended practices adapted to the needs of aircraft operation which have been proven in practice and are well established in current use.

# Authority of the person responsible for the station

- **36.1** § 1 The service of a mobile station is placed under the supreme authority of the person responsible for the aircraft or other vehicle carrying the mobile station.
- 36.2 § 2 The person holding this authority shall require that each operator comply with these Regulations and that the mobile station for which the operator is responsible is used, at all times, in accordance with these Regulations.
- **36.3** § 3 Except as otherwise provided for in these Regulations, the person responsible, as well as all the persons who may have knowledge of any information whatever obtained by means of the radiocommunication service, are placed under the obligation of observing and ensuring the secrecy of correspondence.
- 36.4 § 4 The provisions of Nos. 36.1, 36.2 and 36.3 shall also apply to personnel of aircraft earth stations.

# Operator's certificates

# Section I - General provisions

37.1 § 1 1) The service of every aircraft station and every aircraft earth station shall be controlled by an operator holding a certificate issued or recognized by the government to which the station is subject. Provided the station is so controlled, other persons besides the holder of the certificate may use the radiotelephone equipment.
2) In order to meet special needs, special agreements between administrations may fix the conditions to be fulfilled in order to obtain a radiotelephone operator's certificate intended to be used in aircraft radiotelephone stations and aircraft earth stations complying with certain technical conditions and certain operating conditions. These agreements, if made, shall be on the condition that harmful interference to international services shall not result therefrom. These conditions and agreements shall be mentioned in the certificates issued to such operators.
37.3 3) The service of automatic communication devices <sup>1</sup> installed in an aircraft station or aircraft earth station shall be controlled by an operator holding a certificate issued or recognized by the government to which the station is subject. Provided the devices are so controlled, they may be used by other persons.
37.4 4) Nevertheless, in the service of aircraft stations and aircraft earth stations operating radiotelephony solely on frequencies above 30 MHz, each government shall decide for itself whether a certificate is necessary and, if so, shall define the conditions for obtaining it.
37.5 5) The provisions of No. 37.4 shall not, however, apply to any aircraft station or aircraft earth station working on frequencies assigned for international use.
37.6 § 2 1) In the case of complete unavailability of the operator in the course of a flight, and solely as a temporary measure, the person responsible for the station may authorize an operator holding a certificate issued by the government of another Member State to perform the radiocommunication service.
37.7 2) When it is necessary to employ a person without a certificate or an operator not holding an adequate certificate as a temporary operator, his performance as such must be limited solely to signals of distress, urgency and safety, messages relating thereto, messages relating directly to the safety of life and essential messages relating to the navigation and safe movement of the aircraft.

 $<sup>^1</sup>$  37.3.1 The term "automatic communication devices" is intended to include such equipment as teleprinters, data transfer systems, etc.

- 37.8 3) In all cases, such temporary operators must be replaced as soon as possible by operators holding the certificate prescribed in § 1 of this Article.

  37.9 § 3 1) Each administration shall take the necessary steps to prevent, to the maximum extent possible, the fraudulent use of certificates. For this purpose, such certificates shall bear the holder's signature and shall be authenticated by the issuing administration. Administrations may employ, if they wish, other means of identification such as photographs, fingerprints, etc.

  2) To facilitate verification of certificates, these may carry, if necessary, in
- 37.10 2) To facilitate verification of certificates, these may carry, if necessary, in addition to the text in the national language, a translation of this text in a working language of the Union.
- 37.11 § 4 Each administration shall take the necessary steps to place operators under the obligation to preserve the secrecy of correspondence as provided for in No. 18.4.

# Section II - Classes and categories of certificates

- **37.12** § 5 1) There are two categories of radiotelephone operators' certificates, general and restricted.
- 37.13 2) The holder of a radiotelephone operator's general certificate may carry out the radiotelephone service of any aircraft station or of any aircraft earth station.
- 37.14 3) The holder of a radiotelephone operator's restricted certificate may carry out the radiotelephone service of any aircraft station or aircraft earth station operating on frequencies allocated exclusively to the aeronautical mobile service or the aeronautical mobile-satellite service, provided that the operation of the transmitter requires only the use of simple external switching devices.

# Section III - Conditions for the issue of operators' certificates

### 37.15 *A - General*

- **37.16** § 6 1) The conditions to be imposed for obtaining the various certificates are contained in the following paragraphs and represent the minimum requirements.
- **37.17** 2) Each administration is free to fix the number of examinations necessary to obtain each certificate.
- 37.18 § 7 1) The administration which issues a certificate may, before authorizing an operator to carry out the service on board aircraft, require the fulfilment of other conditions (for example: experience with automatic communication devices; further technical and professional knowledge relating particularly to navigation; physical fitness; the completion as an operator of a certain number of flying hours; etc.).
- 37.19 2) Administrations should take whatever steps they consider necessary to ensure the continued proficiency of operators after prolonged absences from operational duties.

# B-Radiotelephone operators' certificates

- 37.21 § 8 The radiotelephone operator's general certificate is issued to candidates who have given proof of the knowledge and professional qualifications enumerated below (see also No. 37.13):
- a knowledge of the elementary principles of radiotelephony;
- 37.23 *b)* detailed knowledge of the practical operation and adjustment of radiotelephone apparatus;
- 37.24 *c)* ability to send correctly and to receive correctly by radiotelephone in one of the working languages of the Union;
- detailed knowledge of the Regulations applying to radiotelephone communications and specifically of that part of those Regulations relating to the safety of life.
- **37.26** § 9 1) The radiotelephone operator's restricted certificate is issued to candidates who have given proof of the knowledge and professional qualifications enumerated below:
- 37.27 a) practical knowledge of radiotelephone operation and procedure;
- 37.28 *b)* ability to send correctly and to receive correctly by radiotelephone in one of the working languages of the Union;
- 37.29 c) general knowledge of the Regulations applying to radiotelephone communications and specifically of that part of those Regulations relating to the safety of life.
- 37.30 2) For aircraft radiotelephone stations and aircraft earth stations operating on frequencies allocated exclusively to the aeronautical mobile service or the aeronautical mobile-satellite service, each administration may itself fix the conditions for obtaining a radiotelephone operator's restricted certificate, provided that the operation of the transmitter requires only the use of simple external switching devices. The administration shall ensure that the operator has an adequate knowledge of radiotelephone operation and procedure particularly as far as distress, urgency and safety are concerned. This in no way contravenes the provisions of No. 37.2.
- 37.31 § 10 A radiotelephone operator's certificate shall show whether it is a general certificate or a restricted certificate and, in the latter case, if it has been issued in conformity with the provisions of No. 37.30.

# Personnel

38.1 Administrations shall ensure that the staff on duty in aeronautical stations and in aeronautical earth stations shall be adequately qualified to operate the stations efficiently.

# **Inspection of stations**

39.1	§ 1	1)	The	inspectors	of	governments	or	appropriate	administrations	of
countrie	s who visi	it an	aircra	ift station or	air	craft earth stati	on 1	nay require t	he production of	the
licence 1	for examin	natio	n. Th	e operator o	of th	ne station, or th	ne p	erson respons	sible for the stati	ion,
shall fac	ilitate this	s exa	minat	ion. The lice	ence	shall be kept i	n sı	ich a way tha	t it can be produ	ced
upon rec	juest.					-		_	-	
•	•									

- 39.2 2) The inspectors shall have in their possession an identity card or badge, issued by the competent authority, which they shall show on request of the person responsible for the aircraft.
- 39.3 When the licence cannot be produced or when manifest irregularities are observed, governments or administrations may inspect the radio installations in order to satisfy themselves that these conform to the conditions imposed by these Regulations.
- 39.4 4) In addition, inspectors have the right to require the production of the operators' certificates, but proof of professional knowledge may not be demanded.
- 39.5 § 2 1) When a government or administration has found it necessary to adopt the course indicated in No. 39.3, or when the operator's certificates cannot be produced, the government or administration to which the aircraft station or aircraft earth station is subject shall be so informed without delay. In addition, the procedure specified in Section V of Article 15 is followed when necessary.
- 39.6 2) Before leaving, the inspector shall report the result of his inspection to the person responsible for the aircraft. If any breach of the conditions imposed by these Regulations is observed, the inspector shall make this report in writing.
- 39.7 § 3 Member States undertake not to impose upon foreign aircraft stations or aircraft earth stations which are temporarily within their territorial limits or which make a temporary stay in their territory, technical and operating conditions more severe than those contemplated in these Regulations. This undertaking in no way affects arrangements which are made under international agreements relating to air navigation, and which are therefore not covered by these Regulations.
- **39.8** § 4 The frequencies of emissions of aircraft stations shall be checked by the inspection service to which these stations are subject.

# Working hours of stations

- **40.1** § 1 Every station of the aeronautical mobile service and the aeronautical mobile-satellite service shall have an accurate clock correctly regulated to Coordinated Universal Time (UTC).
- **40.2** § 2 The service of an aeronautical station or an aeronautical earth station shall be continuous throughout the period during which it bears responsibility for the radiocommunication service to aircraft in flight.
- 40.3 § 3 Aircraft stations and aircraft earth stations in flight shall maintain service to meet the essential communications needs of the aircraft with respect to safety and regularity of flight and shall maintain watch as required by the competent authority and shall not cease watch, except for reasons of safety, without informing the aeronautical station or aeronautical earth station concerned.

# Communications with stations in the maritime services

41.1 Stations on board aircraft may communicate, for purposes of distress, and for public correspondence<sup>1</sup>, with stations of the maritime mobile or maritime mobile-satellite services. For these purposes, they shall conform to the relevant provisions of Chapter VII and Chapter IX, Articles 51 (Section III), 53, 54, 55, 57 and 58 and Appendix 13 (see also Nos. 4.19, 4.20 and 43.4).

<sup>&</sup>lt;sup>1</sup> **41.1.1** Stations on board aircraft may communicate, for public correspondence purposes as long as watch is maintained on the frequencies provided for safety and regularity of flight.

# Conditions to be observed by stations

- 42.1 § 1 The energy radiated by receiving apparatus shall be reduced to the lowest practical value and shall not cause harmful interference to other stations.
- 42.2 § 2 Administrations shall take all practicable steps necessary to ensure that the operation of any electrical or electronic apparatus installed in mobile stations and mobile earth stations does not cause harmful interference to the essential radio services of stations which are operating in accordance with the provisions of these Regulations.
- **42.3** § 3 Mobile stations and mobile earth stations other than survival craft stations shall be provided with the documents enumerated in the appropriate section of Appendix **16** (Section VI, "Aircraft stations").
- 42.4 § 4 The operation of a broadcasting service (see No. 1.38) by an aircraft station at sea and over the sea is prohibited (see also No. 23.2).

# Special rules relating to the use of frequencies

- 43.1 § 1 Frequencies in any band allocated to the aeronautical mobile (R) service and the aeronautical mobile-satellite (R) service are reserved for communications relating to safety and regularity of flight between any aircraft and those aeronautical stations and aeronautical earth stations primarily concerned with flight along national or international civil air routes.
- 43.2 § 2 Frequencies in any band allocated to the aeronautical mobile (OR) service and the aeronautical mobile-satellite (OR) service are reserved for communications between any aircraft and aeronautical stations and aeronautical earth stations other than those primarily concerned with flight along national or international civil air routes.
- 43.3 § 3 Frequencies in the bands allocated to the aeronautical mobile service between 2 850 kHz and 22 000 kHz (see Article 5) shall be assigned in conformity with the provisions of Appendices 26 and 27 and the other relevant provisions of these Regulations.
- 43.4 § 4 Administrations shall not permit public correspondence in the frequency bands allocated exclusively to the aeronautical mobile service or to the aeronautical mobile-satellite service.
- 43.5 § 5 In order to reduce interference, aircraft stations shall, within the means at their disposal, endeavour to select for calling the band with the most favourable propagational characteristics for effecting reliable communication. In the absence of more precise data, an aircraft station shall, before making a call, listen for the signals of the station with which it desires to communicate. The strength and intelligibility of such signals are useful as a guide to propagational conditions and indicate which is the preferable band for calling.
- **43.6** § 6 Governments may, by agreement, decide the frequencies to be used for call and reply in the aeronautical mobile service and the aeronautical mobile-satellite service.

# Order of priority of communications

- 44.1 § 1 The order of priority for communications<sup>1</sup> in the aeronautical mobile service and the aeronautical mobile-satellite service shall be as follows, except where impracticable in a fully automated system in which, nevertheless, Category 1 shall receive priority:
  - 1 Distress calls, distress messages and distress traffic.
  - 2 Communications preceded by the urgency signal.
  - 3 Communications relating to radio direction-finding.
  - 4 Flight safety messages.
  - 5 Meteorological messages.
  - 6 Flight regularity messages.
  - 7 Messages relating to the application of the United Nations Charter.
  - 8 Government messages for which priority has been expressly requested.
  - 9 Service communications relating to the working of the telecommunication service or to communications previously exchanged.
  - 10 Other aeronautical communications.
- 44.2 § 2 Categories 1 and 2 shall receive priority over all other communications irrespective of any agreement under the provisions of No. 35.1.

<sup>&</sup>lt;sup>1</sup> **44.1.1** The term *communications* as used in this Article includes radiotelegrams, radiotelephone calls and radiotelex calls.

# General communication procedure

- 45.1 § 1 As a general rule, it rests with the aircraft station to establish communication with the aeronautical station. For this purpose, the aircraft station may call the aeronautical station only when it comes within the designated operational coverage<sup>1</sup> area of the latter.
- 45.2 § 2 An aeronautical station having traffic for an aircraft station may call this station if it has reason to believe that the aircraft station is keeping watch and is within the designated operational coverage area (see No. 45.1.1) of the aeronautical station.
- 45.3 § 3 When an aeronautical station receives calls in close succession from several aircraft stations, it decides on the order in which these stations may transmit their traffic. Its decision shall be based on the priority in Article 44.
- 45.4 § 4 If an aeronautical station finds it necessary to intervene in communications between aircraft stations, these stations shall comply with the instructions given by the aeronautical station.
- **45.5** § 5 Before transmitting, a station shall take precautions to ensure that it will not interfere with a communication already in progress and that the station called is not in communication with another station.
- **45.6** § 6 When a radiotelephone call has been made to an aeronautical station, but no answer has been received, a period of at least ten seconds should elapse before a subsequent call is made to that station.
- 45.7 § 7 Aircraft stations shall not radiate carrier waves between calls.

<sup>&</sup>lt;sup>1</sup> **45.1.1** Designated operational coverage is that volume of airspace needed operationally in order to provide a particular service and within which the facility is afforded frequency protection.

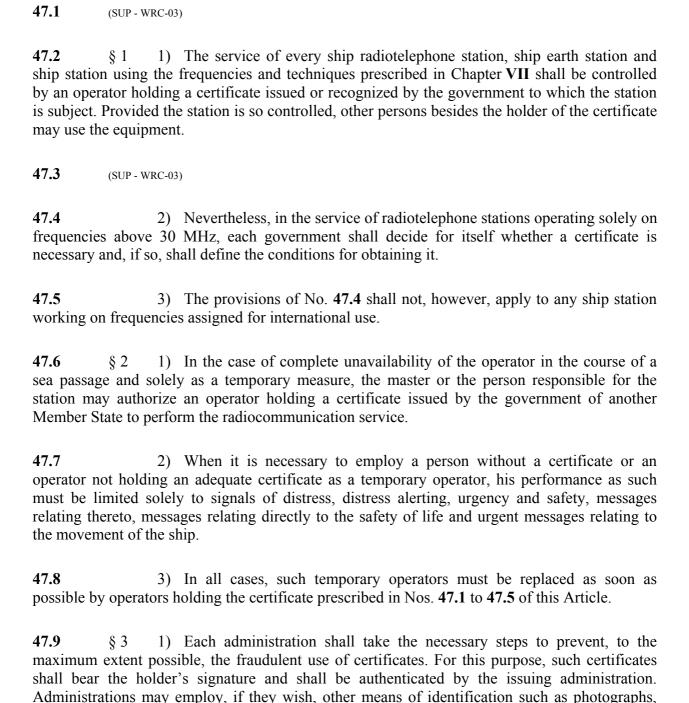
# CHAPTER IX Maritime services

# Authority of the master

- 46.1 § 1 The service of a ship station is placed under the supreme authority of the master or of the person responsible for the ship or other vessel carrying the station.
- 46.2 § 2 The person holding this authority shall require that each operator comply with these Regulations and that the ship station for which the operator is responsible is used, at all times, in accordance with these Regulations.
- 46.3 § 3 The master or the person responsible, as well as all persons who may have knowledge of the text or even of the existence of a radiotelegram, or of any information whatever obtained by means of the radiocommunication service, are placed under the obligation of observing and ensuring the secrecy of correspondence.
- 46.4 § 4 The provisions of Nos. 46.1, 46.2 and 46.3 shall also apply to personnel of ship earth stations.

# **Operator's certificates**

# **Section I – General provisions**



1 January 1978 shall bear the photograph of the holder and the holder's date of birth.

2) In the maritime mobile service the certificates issued after

fingerprints, etc.

47.10

#### **RR47-2**

- **47.11** 3) To facilitate verification of certificates, these may carry, if necessary, in addition to the text in the national language, a translation of this text in a working language of the Union.
- 47.12 4) In the maritime mobile service all certificates not in one of the working languages of the Union and issued after 1 January 1978 shall carry at least the following information in one of these working languages:
- 47.13 *a)* the name and date of birth of the holder;
- 47.14 b) the title of the certificate and its date of issue;
- 47.15 c) if applicable, the number and period of validity of the certificate;
- **47.16** *d)* the issuing administration.
- 47.17 § 4 Each administration shall take the necessary steps to place operators under the obligation to preserve the secrecy of correspondence as provided for in No. 18.4.
- 47.18 § 5 Each administration may determine the conditions under which personnel holding certificates specified in Appendix 13 may be granted certificates specified in Nos. 47.20 to 47.23.

# **Section II – Categories of operator's certificates**

- **47.19** § 6 1) There are four categories of certificates, shown in descending order of requirements, for personnel of ship stations and ship earth stations using the frequencies and techniques prescribed in Chapter **VII**. An operator meeting the requirements of a certificate automatically meets all of the requirements of lower order certificates.
- 47.20 *a)* First-class radio electronic certificate.
- **47.21** *b)* Second-class radio electronic certificate.
- 47.22 *c)* General operator's certificate.
- 47.23 *d)* Restricted operator's certificate.
- 47.24 2) The holder of one of the certificates specified in Nos. 47.20 to 47.23 may carry out the service of ship stations or ship earth stations using the frequencies and techniques prescribed in Chapter VII.

# **Section III – Conditions for the issue of certificates**

47.25 § 7 The requirements of the certificates of this section, for which candidates must show proof of the technical and professional knowledge and qualification, are shown in Table 47-1.

TABLE 47-1

Requirements for radio electronic and operator's certificates

The relevant certificate is issued to a candidate who has given proof of the technical and professional knowledge and qualifications enumerated below, as indicated by an asterisk in the appropriate box	1st-class radio electronic certificate	2nd-class radio electronic certificate	General operator's certificate	Restricted operator's certificate
Knowledge of the principles of electricity and the theory of radio and of electronics sufficient to meet the requirements specified below:	*	*		
Theoretical knowledge of GMDSS radiocommunication equipment, including narrow-band direct-printing telegraph and radiotelephone transmitters and receivers, digital selective calling equipment, ship earth stations, emergency position-indicating radiobeacons, marine antenna systems, radio equipment for survival craft together with all auxiliary items, including power supplies, as well as general knowledge of the principles of other equipment generally used for radionavigation, with particular reference to maintaining equipment in service.	*			
General theoretical knowledge of GMDSS radio-communication equipment, including narrow-band direct-printing telegraph and radiotelephone transmitters and receivers, digital selective calling equipment, ship earth stations, emergency position-indicating radiobeacons, marine antenna systems, radio equipment for survival craft together with all auxiliary items, including power supplies, as well as general knowledge of the principles of other equipment generally used for radionavigation, with particular reference to maintaining equipment in service.		*		
Practical knowledge of the operation and knowledge of the preventive maintenance of the equipment indicated above.	*	*		
Practical knowledge necessary for the location and repair (using appropriate testing equipment and tools) of faults in the equipment mentioned above which may occur during a voyage.	*			
Practical knowledge necessary for effecting repairs in the case of faults in the equipment indicated above, using the means available on board and, if necessary, replacing modular units.		*		

# TABLE **47-1** (end)

The relevant certificate is issued to a candidate who has given proof of the technical and professional knowledge and qualifications enumerated below, as indicated by an asterisk in the appropriate box	1st-class radio electronic certificate	2nd-class radio electronic certificate	General operator's certificate	Restricted operator's certificate
Detailed practical knowledge of the operation of all the GMDSS sub-systems and equipment.	*	*	*	
Practical knowledge of the operation of all the GMDSS sub-systems and equipment which is required while the ship is within the range of VHF coast stations (see NOTE 1).				*
Ability to send and to receive correctly by radiotelephone and direct-printing telegraphy.	*	*	*	
Ability to send and to receive correctly by radio-telephone.				*
Detailed knowledge of the regulations applying to radiocommunications, knowledge of the documents relating to charges for radiocommunications and knowledge of those provisions of the International Convention for the Safety of Life at Sea (SOLAS), 1974, as amended which relate to radio.	*	*	*	
Knowledge of the regulations applying to radio- telephone communications and specifically of that part of those regulations relating to the safety of life.				*
Sufficient knowledge of one of the working languages of the Union. Candidates should be able to express themselves satisfactorily in that language, both orally and in writing.	*	*	*	
An elementary knowledge of one of the working languages of the Union. Candidates should be able to express themselves satisfactorily in that language, both orally and in writing. Administrations may waive the above language requirements for holders of a restricted operator's certificate when the ship station is confined to a limited area specified by the administration concerned. In such cases the certificate shall be suitably endorsed.				*

NOTE 1 – A restricted operator's certificate covers only the operation of GMDSS equipment required for GMDSS sea areas A1, and does not cover the operation of GMDSS A2/A3/A4 equipment fitted on a ship over and above the basic A1 requirements, even if the ship is in a sea area A1. GMDSS sea areas A1, A2, A3 and A4 are identified in the International Convention for the Safety of Life at Sea, (SOLAS), 1974, as amended.

### Section IV – Qualifying service<sup>1</sup> (WRC-03)

47.26	§ 8	1) Th	e hold	der o	of a rac	liocommu	nication	ge	neral oper	ator	's certificate o	r a
first- or s	second-cl	ass radio	otelegi	aph	operate	or's certif	icate sha	ıll t	e authoriz	ed to	o embark as ch	nief
operator	of a shi	p statio	n of	the	fourth	category	(which	is	described	in	Recommendat	ion
ITU-R M	I.1169).	(WRC-03)										

- 47.27 2) However, before becoming chief or sole operator of a ship station of the fourth category (in accordance with Recommendation ITU-R M.1169) which is required by international agreements to carry a radiotelegraph operator, the holder of a radiocommunication general operator's certificate or a first- or second-class radiotelegraph operator's certificate shall have had adequate experience as operator on board ship at sea. (WRC-03)
- 47.28 3) Before becoming chief operator of a ship station of the second or third category (in accordance with Recommendation ITU-R M.1169), the holder of a radiocommunication general operator's certificate or a first- or second-class radiotelegraph operator's certificate shall have had, as operator on board ship or in a coast station, at least six months' experience of which at least three months shall have been on board ship. (WRC-03)
- 47.29 4) Before becoming chief operator of a ship station of the first category (in accordance with Recommendation ITU-R M.1169), the holder of a radiocommunication general operator's certificate or a first-class radiotelegraph operator's certificate shall have had, as operator on board ship or in a coast station, at least one year's experience of which at least six months shall have been on board ship. (WRC-03)

<sup>&</sup>lt;sup>1</sup> **47.IV.1** The categories of certificates referred to in this Section are described in Appendix **13**, Part B, Section I. (CMR-03)

#### **Personnel**

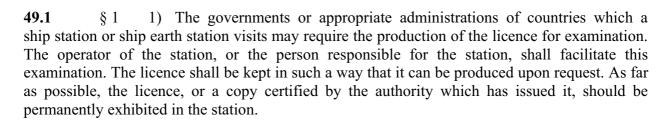
#### Section I – Personnel of coast stations and coast earth stations

**48.1** § 1 Administrations shall ensure that the staff on duty in coast stations and in coast earth stations are adequately qualified to operate the stations efficiently.

# Section II – Class and minimum number of personnel for ship stations and ship earth stations

- **48.2** § 2 Administrations shall ensure that the personnel of ship stations and ship earth stations are adequately qualified to enable efficient operation of the station, and shall take steps to ensure the operational availability and maintenance of equipment for distress and safety communications in accordance with the relevant international agreements.
- **48.3** § 3 An adequately qualified person shall be available to act as a dedicated communications operator in cases of distress.
- 48.4 § 4 The personnel of ship stations and ship earth stations for which a radio installation is compulsory under international agreements and which use the frequencies and techniques prescribed in Chapter VII shall, with respect to the provisions of Article 47, include:
- 48.5 a) for stations on board ships which sail beyond the range of VHF coast stations, taking into account the provisions of the International Convention for the Safety of Life at Sea (SOLAS), 1974, as amended: a holder of a first- or second-class radio electronic certificate or a general operator's certificate;
- 48.6 b) for stations on board ships which sail solely within the range of VHF coast stations, taking into account the provisions of the International Convention for the Safety of Life at Sea (SOLAS), 1974, as amended: a holder of a first- or second-class radio electronic certificate or a general operator's certificate or a restricted operator's certificate.
- **48.7** § 5 The personnel of ship stations and ship earth stations for which a radio installation is not compulsory either under international agreements or national regulations and which use the frequencies and techniques prescribed in Chapter **VII** shall be adequately qualified and certificated in accordance with the administration's requirements. Guidance concerning appropriate qualifications and certification is provided in Resolution **343** (**WRC-97**). That Resolution describes two appropriate certificates for use by personnel of ship stations and ship earth stations for which a radio installation is not compulsory.

# **Inspection of stations**



- 49.2 2) The inspectors shall have in their possession an identity card or badge, issued by the competent authority, which they shall show on request of the master or person responsible for the ship or other vessel carrying the ship station or the ship earth station.
- 49.3 3) When the licence cannot be produced or when manifest irregularities are observed, governments or administrations may inspect the radio installations in order to satisfy themselves that these conform to the conditions imposed by these Regulations.
- 49.4 4) In addition, inspectors have the right to require the production of the operators' certificates, but proof of professional knowledge may not be demanded.
- 49.5 § 2 1) When a government or an administration has found it necessary to adopt the course indicated in No. 49.3, or when the operators' certificates cannot be produced, the government or administration to which the ship station or ship earth station is subject shall be so informed without delay. In addition, the procedure specified in Article 15 is followed when necessary.
- 49.6 2) Before leaving, the inspector shall report the result of his inspection to the master, or the person responsible for the ship or other vessel carrying the ship station or ship earth station. If any breach of the conditions imposed by these Regulations is observed, the inspector shall make this report in writing.
- 49.7 § 3 Member States undertake not to impose upon foreign ship stations or upon foreign ship earth stations, which are temporarily within their territorial waters or which make a temporary stay in their territory, technical and operating conditions more severe than those contemplated in these Regulations. This undertaking in no way affects arrangements which are made under international agreements relating to maritime navigation, and which are therefore not covered by these Regulations.
- **49.8** § 4 The frequencies of emissions of ship stations shall be checked by the inspection service to which these stations are subject.

# Working hours of stations

- **50.1** § 1 In order to permit the application of the following rules on the subject of hours of watch, every station of the maritime mobile service and the maritime mobile-satellite service shall have an accurate clock correctly regulated to Coordinated Universal Time (UTC).
- **50.2** § 2 Coordinated Universal Time (UTC), reckoned from 0000 to 2359 h beginning at midnight, shall be used for all entries in the radiocommunication service log and in all similar documents of ships compulsorily equipped with radiocommunication apparatus in compliance with an international agreement; this same provision will apply, as far as possible, to other ships.
- **50.3** § 3 1) The services of coast stations and coast earth stations are, as far as possible, continuous (day and night). Certain coast stations, however, may have a service of limited duration. Each administration or recognized private operating agency duly authorized to that effect fixes the hours of service for coast stations under its jurisdiction.
- 50.4 2) These hours of service shall be notified to the Secretary-General who shall publish them in the List of Coast Stations.
- 50.5 § 4 Coast stations whose service is not continuous shall not close before:
- 50.6 a) finishing all operations resulting from a distress call or from an urgency or safety signal;
- 50.7 b) exchanging all traffic originating in or destined for ship stations which are situated within their service area and have indicated their presence before the actual cessation of work;
- 50.8 c) making a general call to all stations announcing the closing down of the service and advising the time of reopening, if other than their normal hours of service.
- **50.9** § 5 The services of ship stations for international public correspondence shall be provided in accordance with the provisions of Recommendation ITU-R M.1169.

# Conditions to be observed in the maritime services

#### Section I – Maritime mobile service

# 51.1 A - General

- 51.2 § 1 The energy radiated by receiving apparatus shall be reduced to the lowest practical value and shall not cause harmful interference to other stations.
- **51.3** § 2 Administrations shall take all practicable steps necessary to ensure that the operation of any electrical or electronic apparatus installed in ship stations does not cause harmful interference to the essential radio services of stations which are operating in accordance with the provisions of these Regulations.
- **51.4** § 3 1) Changes of frequency in the sending and receiving apparatus of any ship station shall be capable of being made as rapidly as possible.
- **51.5** 2) Installations of any ship station shall be capable, once communication is established, of changing from transmission to reception and vice versa in as short a time as possible.
- 51.5A 3) The operation of a broadcasting service (see No. 1.38) by a ship station at sea is prohibited (see also No. 23.2).
- 51.6 § 4 Ship stations and ship earth stations other than survival craft stations shall be provided with the documents enumerated in the appropriate section of Appendix 16.
- 51.7 § 5 When any ship station transmitter itself cannot be controlled in such a way that its frequency satisfies the tolerance specified in Appendix 2, the ship station shall be provided with a device, having a precision equal to at least one-half of this tolerance, for measuring the frequency of the emission.

# 51.8 *B – Ship stations using Morse radiotelegraphy*

51.9 § 6 Ship stations equipped with radiotelegraph apparatus intended to be used for normal traffic by Morse telegraphy shall be provided with devices permitting changeover from transmission to reception and vice versa without manual switching. In addition these stations should be able to listen on the reception frequency during the course of periods of transmission.

# **51.10** B1 – Bands between 415 kHz and 535 kHz

**51.11** § 7. Transmitters used in ship stations working in the authorized bands between 415 kHz and 535 kHz shall be provided with devices readily permitting a material reduction of power.

#### **RR51-2**

- **51.12** § 8 All ship stations equipped with Morse radiotelegraph apparatus to work in the authorized bands between 415 kHz and 535 kHz shall be able to:
- send either class A2A and A2B\* or H2A and H2B\* emissions and receive class A2A, A2B\*, H2A and H2B\* emissions with a carrier frequency of 500 kHz;
- 51.14 b) send, in addition, class A1A emissions on at least two working frequencies;
- 51.15 c) receive, in addition, class A1A emissions on all the other frequencies necessary for their service.
- **51.16** § 9 The provisions of Nos. **51.14** and **51.15** do not apply to apparatus provided solely for distress, urgency and safety purposes.
- 51.17 B2 Bands between 1 606.5 kHz and 2 850 kHz (WRC-03)
- **51.18** § 10 In Region 2, any Morse radiotelegraph station installed on board a ship which uses frequencies in the band 2089.5-2092.5 kHz for call and reply shall be provided with at least one other frequency in the authorized bands between 1606.5 kHz and 2850 kHz. (WRC-03)
- **51.19** B3 Bands between 4000 kHz and 27500 kHz
- **51.20** § 11 In ship stations, all apparatus using class A1A emissions for Morse telegraphy on frequencies in the authorized bands between 4000 kHz and 27500 kHz shall satisfy the following conditions:
- 51.21 a) in each of the bands necessary to carry on the station's service, it shall have at least two working frequencies in addition to one in the calling band (see No. 52.87);
- 51.22 b) changes of frequency in transmitting apparatus shall be effected as quickly as practicable, but within fifteen seconds in any event;
- 51.23 c) in the matter of frequency changing, receiving apparatus shall be capable of a performance equal to that of the transmitting apparatus.
- 51.24 *C Ship stations using digital selective calling*
- 51.25 § 12 The characteristics of the digital selective calling equipment shall be in accordance with ITU-R Recommendations (see Resolution 27 (Rev.WRC-03)).

<sup>\*</sup> This is to cater for the automatic reception of the radiotelegraph alarm signal.

#### **51.26** C1 – Bands between 415 kHz and 535 kHz

- 51.27 § 13 All ship stations equipped with apparatus for digital selective calling to work in the authorized bands between 415 kHz and 535 kHz shall be able to send and receive class F1B or J2B emissions on at least two digital selective calling channels necessary for their service.
- **51.28** C2 Bands between 1 606.5 kHz and 4 000 kHz (WRC-03)
- **51.29** § 14 All ship stations equipped with digital selective calling apparatus to work in the authorized bands between 1 606.5 kHz and 4 000 kHz shall be able to: (WRC-03)
- 51.30 a) send and receive class F1B or J2B emissions on the frequency 2 187.5 kHz;
- 51.31 b) in addition, send and receive class F1B or J2B emissions on other digital selective calling frequencies in this band necessary to carry out their service.
- 51.32 C3 Bands between 4000 kHz and 27500 kHz
- **51.33** § 15 All ship stations equipped with digital selective calling apparatus to work in the authorized bands between 4 000 kHz and 27 500 kHz shall be able to:
- 51.34 *a)* send and receive class F1B or J2B emissions on the frequencies designated for digital selective distress calling in each of the maritime HF bands in which they are operating (see also No. 32.9);
- 51.35 b) send and receive class F1B or J2B emissions on an international calling channel (identified in Recommendation ITU-R M.541-8) in each of the HF maritime mobile bands necessary for their service; (WRC-03)
- 51.36 c) send and receive class F1B or J2B emissions on other digital selective calling channels in each of the HF maritime mobile bands necessary for their service.
- 51.37 C4 Bands between 156 MHz and 174 MHz
- **51.38** § 16 All ship stations equipped with apparatus for digital selective calling to work in the authorized bands between 156 MHz and 174 MHz shall be able to send and receive class G2B emissions on the frequency 156.525 MHz.
- 51.39 *CA Ship stations using narrow-band direct-printing telegraphy*
- **51.40** § 17 1) All ship stations using narrow-band direct-printing telegraphy equipment shall be able to send and receive on the frequency designated for distress traffic by narrow-band direct-printing telegraphy in the frequency bands in which they are operating.

#### **RR51-4**

51.41 2) The characteristics of the narrow-band direct-printing equipment shall be in accordance with Recommendations ITU-R M.476-5, ITU-R M.625-3 and ITU-R M.627-1.

#### **51.42** CA1 – Bands between 415 kHz and 535 kHz

- **51.43** § 18 All ship stations equipped with narrow-band direct-printing telegraphy apparatus to work in the authorized bands between 415 kHz and 535 kHz shall be able to:
- 51.44 *a)* send and receive class F1B or J2B emissions on the working frequencies necessary to carry out their service;
- 51.45 b) receive class F1B emissions on 518 kHz, if complying with the provisions of Chapter VII.
- **51.46** CA2 Bands between 1 606.5 kHz and 4 000 kHz (WRC-03)
- **51.47** § 19 All ship stations equipped with narrow-band direct-printing telegraphy apparatus to work in the authorized bands between 1606.5 kHz and 4000 kHz shall be able to send and receive class F1B or J2B emissions on working frequencies necessary to carry out their service. (WRC-03)
- **51.48** CA3 Bands between 4 000 kHz and 27 500 kHz
- **51.49** § 20 All ship stations equipped with narrow-band direct-printing telegraphy apparatus to work in the authorized bands between 4000 kHz and 27500 kHz shall be able to send and receive class F1B or J2B emissions on working frequencies in each of the HF maritime mobile bands necessary to carry out their service.
- 51.50 D Ship stations using radiotelephony
- 51.51 D1 Bands between 1 606.5 kHz and 4 000 kHz (WRC-03)
- **51.52** § 21 All ship stations equipped with radiotelephony apparatus to work in the authorized bands between 1 606.5 kHz and 2 850 kHz shall be able to:
- 51.53 a) send class J3E emissions on a carrier frequency of 2 182 kHz and receive class J3E emissions on a carrier frequency of 2 182 kHz, except for such apparatus as is referred to in No. 51.56 (see also Appendix 13);
- 51.54 b) send, in addition, J3E emissions on at least two working frequencies<sup>1</sup>;
- 51.55 c) receive, in addition, J3E emissions on all other frequencies necessary for their service.

<sup>&</sup>lt;sup>1</sup> 51.54.1 In certain areas, administrations may reduce this requirement to one working frequency.

51.56 § 22 The provisions of Nos. 51.54 and 51.55 do not apply to apparatus provided solely for distress, urgency and safety purposes.

#### 51.57 D2 – Bands between 4 000 kHz and 27 500 kHz

51.58 § 23 All ship stations equipped with radiotelephony to work in the authorized bands between 4000 kHz and 27500 kHz and which do not comply with the provisions of Chapter VII should be able to send and receive on the carrier frequencies 4125 kHz and 6215 kHz (see Appendix 13). However, all ship stations which comply with the provisions of Chapter VII shall be able to send and receive on the carrier frequencies designated in Article 31 for distress and safety traffic by radiotelephony for the frequency bands in which they are operating.

#### 51.59 D3 – Bands between 156 MHz and 174 MHz

- **51.60** § 24 All ship stations equipped with radiotelephony to work in the authorized bands between 156 MHz and 174 MHz (see No. **5.226** and Appendix **18**) shall be able to send and receive class G3E emissions on:
- 51.61 a) the distress, safety and calling frequency 156.8 MHz;
- 51.62 b) the primary intership frequency 156.3 MHz;
- 51.63 c) the intership navigation safety frequency 156.65 MHz;
- 51.64 d) all the frequencies necessary for their service.

### Section II - Maritime mobile-satellite service

- 51.65 § 25 The energy radiated by receiving apparatus shall be reduced to the lowest practical value and shall not cause harmful interference to other stations.
- **51.66** § 26 Administrations shall take all practicable steps necessary to ensure that the operation of any electrical or electronic apparatus installed in ship earth stations does not cause harmful interference to the essential radio services of stations which are operating in accordance with the provisions of these Regulations.

# Section III – Stations on board aircraft communicating with stations of the maritime mobile service and the maritime mobile-satellite service

# 51.67 A – General provisions

- **51.68** § 27 1) Stations on board aircraft may communicate with stations of the maritime mobile or maritime mobile-satellite services. They shall conform to those provisions of these Regulations which relate to these services.
- 51.69 2) For this purpose stations on board aircraft should use the frequencies allocated to the maritime mobile or maritime mobile-satellite services.

#### **RR51-6**

- 51.70 3) Stations on board aircraft, when handling public correspondence with stations of the maritime mobile service or of the maritime mobile-satellite service, shall comply with all the provisions applicable to the handling of public correspondence in the maritime mobile or maritime mobile-satellite services (see particularly Articles 53, 54, 55, 57 and 58).
- **51.71** § 28 In the case of communication between stations on board aircraft and stations of the maritime mobile service, radiotelephone calling may be renewed as specified in Recommendation ITU-R M.1171 and radiotelegraph calling may be renewed after an interval of five minutes, notwithstanding the procedure contained in the most recent version of Recommendation ITU-R M.1170. (WRC-03)

# 51.72 B – Provisions relating to the use of frequencies between 156 MHz and 174 MHz

- **51.73** § 29 1) Having regard to interference which may be caused by aircraft stations at high altitudes, frequencies in the maritime mobile bands above 30 MHz shall not be used by aircraft stations, with the exception of those frequencies between 156 MHz and 174 MHz specified in Appendix **18** which may be used provided that the following conditions are observed:
- 51.74 a) the altitude of aircraft stations shall not exceed 300 m (1 000 feet), except for reconnaissance aircraft participating in ice-breaking operations, where an altitude of 450 m (1 500 feet) is allowed;
- 51.75 b) the mean power of aircraft station transmitters shall not exceed 5 W; however, a power of 1 W or less shall be used to the maximum extent possible;
- 51.76 c) aircraft stations shall use the channels designated for this purpose in Appendix 18;
- 51.77 d) except as provided in No. 51.75, aircraft station transmitters shall comply with the technical characteristics given in Recommendation ITU-R M.489-2;
- be the communications of an aircraft station shall be brief and limited to operations in which stations of the maritime mobile service are primarily involved and where direct communication between the aircraft and the ship or coast station is required.
- 51.79 2) The frequency 156.3 MHz may be used by stations on board aircraft for safety purposes. It may also be used for communication between ship stations and stations on board aircraft engaged in coordinated search and rescue operations (see Appendices 13 and 15).
- 51.80 3) The frequency 156.8 MHz may be used by stations on board aircraft for safety purposes only (see Appendices 13 and 15).

# Special rules relating to the use of frequencies

# **Section I – General provisions**

- 52.1 A Single-sideband radiotelegraph transmissions
- **52.2** § 1 1) Where these provisions specify A1A emission, class A1B or J2A emissions shall be considered equivalent.
- 52.3 2) Where these provisions specify class F1B emission, class J2B and J2D emissions shall be considered equivalent. However, class J2D emission shall not be used with the HF distress and safety frequencies listed in Appendix 15.
- **52.4** B B and S between 415 kHz and 535 kHz
- 52.5 § 2 Ship stations authorized to work in the bands between 415 kHz and 535 kHz shall transmit on the frequencies indicated in this Article (see No. 52.39).
- **52.6** § 3 1) In the maritime mobile service, no assignments shall be made on the frequency 518 kHz other than for transmission by coast stations of meteorological and navigational warnings and urgent information to ships by means of automatic narrow-band direct-printing telegraphy (International NAVTEX System).
- **52.7** 2) In the maritime mobile service, the frequency 490 kHz is used exclusively for the transmission by coast stations of meteorological and navigational warnings and urgent information to ships by means of narrow-band direct-printing telegraphy. (WRC-03)
- **52.8**  $C Bands \ between \ 1606.5 \ kHz \ and \ 4000 \ kHz \ (WRC-03)$
- **52.9** § 4 1) In Region 1, frequencies assigned to stations operating in the bands between 1850 kHz and 3800 kHz (see Article **5**) should, whenever possible, be in accordance with the following subdivision:
  - 1850-1950 kHz: Coast stations, single-sideband radiotelephony.
  - 1950-2045 kHz: Ship stations, single-sideband radiotelephony.
  - 2194-2262.5 kHz: Ship stations, single-sideband radiotelephony.
  - 2262.5-2498 kHz: Intership, single-sideband radiotelephony.

#### RR52-2

_	2 502-2 578 kHz:	Ship stations, narrow-band direct-printing telegraphy.
-	2578-2850 kHz:	Coast stations, narrow-band direct-printing telegraphy and single-sideband radiotelephony.
_	3 155-3 200 kHz:	Ship stations, narrow-band direct-printing telegraphy.
_	3 200-3 340 kHz:	Ship stations, single-sideband radiotelephony.
-	3 340-3 400 kHz:	Intership, single-sideband radiotelephony.
-	3 500-3 600 kHz:	Intership, single-sideband radiotelephony.
_	3 600-3 800 kHz:	Coast stations, single-sideband radiotelephony.

**52.10** 2) In Region 1, frequencies assigned to stations operating in the bands listed below shall be in accordance with the following subdivision:

_	1 606.5-1 625 kHz:	Coast stations, narrow-band direct-printing telegraphy, digital selective calling.
_	1 635-1 800 kHz:	Coast stations, single-sideband radiotelephony.
_	2 045-2 141.5 kHz:	Ship stations, single-sideband radiotelephony.

- 2 141.5-2 160 kHz: Ship stations, narrow-band direct-printing telegraphy, digital selective calling.

**52.11** § 5 In Regions 2 and 3, the carrier frequencies 2 635 kHz (assigned frequency 2 636.4 kHz) and 2 638 kHz (assigned frequency 2 639.4 kHz) are used as single-sideband intership radiotelephony working frequencies in addition to the frequencies prescribed for common use in certain services. The carrier frequencies 2 635 kHz and 2 638 kHz should be used with class J3E emissions only. In Region 3 these frequencies are protected by a guardband between 2 634 kHz and 2 642 kHz.

#### **52.12** $D - Bands \ between 4000 \ kHz \ and 27500 \ kHz$

**52.13** § 6 Bands exclusively allocated to the maritime mobile service between 4000 kHz and 27500 kHz (see Article **5**) are subdivided into categories and sub-bands as indicated in Appendix **17**.

# **52.14** E-B and between 156 MHz and 174 MHz

**52.15** § 7 The ship movement service should be operated only on frequencies allocated to the maritime mobile service in the band 156-174 MHz.

### Section II – Use of frequencies for Morse radiotelegraphy

# **52.16** *A – General*

- **52.17** § 8 Stations employing single-sideband Morse radiotelegraph transmissions shall use upper-sideband emissions. The frequencies specified in these Regulations for class H2A and H2B\* emissions, such as 500 kHz and 8 364 kHz, shall be used as carrier frequencies.
- **52.18** § 9 Whenever the class of emission A2A, A2B\*\*, H2A or H2B\* is mentioned in the present Regulations for use in the maritime mobile service, the type of transmission shall, except for selective calling purposes, be telegraphy by on-off keying of the modulated emission, to the exclusion of on-off keying of the modulating audio frequencies only.
- **52.19** *B Bands between 415 kHz and 535 kHz*

#### B1 – Call and reply

- **52.20** § 10 1) The frequency 500 kHz is the international distress frequency for Morse radiotelegraphy (see Appendix **13** for details of its use for distress, urgency and safety purposes).
- 52.21 2) In addition, 500 kHz may be used only:
- 52.22 a) for call and reply using Morse telegraphy (see Nos. 52.27 and 52.31);
- by coast stations to announce by means of Morse telegraphy the transmission of their traffic lists under the conditions provided for in the most recent version of Recommendation ITU-R M.1170. (WRC-03)
- 52.24 3) In order to facilitate the reception of distress calls, other transmissions on the frequency 500 kHz shall be reduced to a minimum, and in any case shall not exceed one minute.
- 52.25 4) Before transmitting on 500 kHz, stations must listen on this frequency for a reasonable period to make sure that no distress traffic is being sent (see the most recent version of Recommendation ITU-R M.1170). (WRC-03)
- 52.26 5) The provisions of No. 52.25 do not apply to stations in distress.

<sup>\*</sup> This is to cater for the automatic reception of the radiotelegraph alarm signal and for selective calling.

<sup>\*\*</sup> This is to cater for the automatic reception of the radiotelegraph alarm signal.

#### **RR52-4**

- **52.27** § 11 1) The general calling frequency which, except as provided under Recommendation ITU-R M.492-6, shall be used by any ship station or coast station engaged in radiotelegraphy in the authorized bands between 415 kHz and 535 kHz, and by aircraft stations desiring to enter into communication with a station of the maritime mobile service using frequencies in these bands, is the frequency 500 kHz.
- 52.28 2) However, in order to reduce interference in regions of heavy traffic, administrations may consider the requirements of No. 52.27 as satisfied when the calling frequencies assigned to coast stations open to public correspondence are not separated by more than 2 kHz from the general calling frequency 500 kHz.
- **52.29** § 12 1) A ship station calling a coast station shall, wherever possible and particularly in regions of heavy traffic, indicate to the coast station that it is ready to receive on the working frequency of that station.
- 52.30 2) The ship station should make sure beforehand that this frequency is not already being used by the coast station.
- **52.31** § 13 1) The frequency for replying to a call sent on the general calling frequency (see No. **52.27**) shall be as follows:
  - either 500 kHz,
  - or the frequency specified by the calling station (see No. **52.29** and the most recent version of Recommendation ITU-R M.1170). (WRC-03)
- 52.32 2) In regions of heavy traffic, coast stations may answer calls made by ship stations of their own nationality in accordance with special arrangements made by the administration concerned (see the most recent version of Recommendation ITU-R M.1170). (WRC-03)
- **52.33** § 14 Selective calling under the provisions of Section II of Article **54** may be carried out on the frequency 500 kHz in the shore-to-ship, ship-to-shore and ship-to-ship directions.

#### B2 - Traffic

- **52.34** § 15 1) Coast stations working in the authorized bands between 415 kHz and 535 kHz shall be able to use at least one frequency in addition to 500 kHz. One of these additional frequencies, which is printed in heavy type in the List of Coast Stations, is the normal working frequency of the station.
- 52.35 2) In addition to their normal working frequency, coast stations may use, in the authorized bands, additional frequencies which are shown in ordinary type in the List of Coast Stations.
- **52.36** 3) The working frequencies of coast stations shall be chosen so as to avoid interference with neighbouring stations.
- **52.37** 4) Coast stations and ship stations shall use class A1A emissions on their working frequencies.

52.38 As an exception to the provisions of Appendix 13 and Nos. 52.21, 52.22 and **52.23** and on condition that signals of distress, urgency and safety, and calls and replies are not interfered with, 500 kHz may be used outside regions of heavy traffic for direction-finding but with discretion. 52.39 1) Ship stations operating in the authorized bands between 415 kHz and 535 kHz shall use working frequencies chosen from the following: 425 kHz in Regions 2 and 3, 458 kHz in Region 1, 454 kHz, 468 kHz, 480 kHz and 512 kHz, except as permitted by No. 4.18. However, when a regional radiocommunication conference has established a frequency plan, the frequencies specified in that plan may be used in the Region concerned. 52.40 2) Coast stations are prohibited from transmitting on the working frequencies designated for the use of ship stations on a worldwide basis. 52.41 3) The frequency 512 kHz may be used by ship stations as a supplementary calling frequency using Morse telegraphy when 500 kHz is being used for distress. 52,42 4) During these periods coast stations may: 52.43 use 512 kHz as a supplementary frequency for call and reply; or a) 52.44 make use of other arrangements for call and reply which shall have been *b*) specified in the List of Coast Stations. 52.45 5) When 500 kHz is in use for distress, ship stations shall not use 512 kHz as a working frequency in those areas where it is in use as a supplementary calling frequency. 52.46 C – Bands between 1606.5 kHz and 4000 kHz (WRC-03) Additional provisions applicable in Region 3 areas north of the Equator only 52.47 1) The band 2089.5-2092.5 kHz is the calling and safety band for Morse radiotelegraphy in those parts of the band between 1606.5 kHz and 2850 kHz in which Morse radiotelegraphy is authorized. (WRC-03) 2) Frequencies in the band 2089.5-2092.5 kHz may be used for calls, 52.48 replies and safety. These frequencies may also be used for messages preceded by the urgency or safety signals.

as possible, maintain watch on this band during its working hours.

52.49

3) Each coast station using the calling band 2089.5-2092.5 kHz shall, as far

- 52.50 4) Coast stations which use frequencies in the band 2089.5-2092.5 kHz for calling shall be able to use at least one other frequency in those parts of the band between 1606.5 kHz and 2850 kHz in which Morse radiotelegraphy is authorized. (WRC-03)
- 5) One of these frequencies is printed in heavy type in the List of Coast Stations to indicate that it is the normal working frequency of the station. Supplementary frequencies, if any, are shown in ordinary type.
- **52.52** 6) Working frequencies of coast stations shall be chosen in such a manner as to avoid interference with other stations.
- **52.53** *D Bands between 4 000 kHz and 27 500 kHz*

#### D1 – General

- **52.54** § 19 1) Ship Morse radiotelegraph stations equipped to operate in the bands specified in Appendix **17**, Part B, Sections IV and V, shall employ the classes of emission mentioned in No. **52.2** for Morse telegraphy at speeds not exceeding 40 Bd. Survival craft stations may use class A2A or H2A emissions in these bands (see Appendix **13**)<sup>1</sup>.
- 52.55 2) Except as provided for in Nos. 52.222.1 and 52.54.1, coast Morse radiotelegraph stations operating in the bands exclusively allocated to the maritime mobile service between 4000 kHz and 27 500 kHz shall not use Type 2 emissions (see No. 52.18).
- 52.56 3) Coast Morse radiotelegraph stations employing single-channel class A1A emissions and operating in the bands exclusively allocated to the maritime mobile service between 4 000 kHz and 27 500 kHz shall at no time use a mean power in excess of the following:

Band		Maximum mean power
4	MHz	5 kW
6	MHz	5 kW
8	MHz	10 kW
12	MHz	15 kW
16	MHz	15 kW
18/1	9 MHz	15 kW
22	MHz	15 kW
25/26 MHz		15 kW

<sup>&</sup>lt;sup>1</sup> **52.54.1** Additionally, use of class J2B and J2D emissions are permitted on a non-interference basis to A1A Morse operations. However, these emissions shall not be used on the HF safety and distress frequencies listed in Appendix **15**.

52.57 § 20 Provisions of Appendix 17 show those parts of the band exclusively allocated to the maritime mobile service between 4000 kHz and 27 500 kHz which are to be used by coast stations and ship stations for Morse radiotelegraphy.

#### D2 – Call and reply

- **52.58** § 21 1) In order to establish communication with a coast station, each ship station shall use an appropriate Morse radiotelegraphy calling frequency in one of the bands listed in Appendix **17**.
- 52.59 2) Frequencies in the A1A Morse telegraphy calling bands are assigned to each ship station in accordance with the provisions of Nos. 52.75 to 52.83.
- **52.60** § 22 In order to reduce interference, ship stations shall, within the means at their disposal, endeavour to select for calling the band with the most favourable propagation characteristics for effecting reliable communication. In the absence of more precise data, a ship station shall, before making a call, listen for the signals of the station with which it desires to communicate. The strength and intelligibility of such signals are useful as a guide to propagation conditions and indicate which is the preferable band for calling.
- **52.61** § 23 In order to reduce interference on the common calling channels, they shall be used only when a ship cannot use a calling frequency within the group indicated as a coast station receiving channel of the station with which it desires to communicate or when the coast station has indicated that it is keeping watch only on the common calling channels.
- **52.62** § 24 1) The calling frequency to be used for Morse radiotelegraphy by a coast station, in each of the bands for which it is equipped, is its normal working frequency as shown in heavy type in the List of Coast Stations.
- 52.63 2) So far as is practicable, a coast station shall transmit its calls at specified times in the form of traffic lists on the frequency or frequencies indicated in the List of Coast Stations (see the most recent version of Recommendation ITU-R M.1170). (WRC-03)
- **52.64** § 25 Unless the calling station specifies otherwise, the frequency for reply to a call is as follows:
- 52.65 a) for a ship station, one of its assigned calling frequencies in the same band, with due regard to No. 52.61;
- 52.66 b) for a coast station, its normal working frequency in the same band as that used by the calling station.
- **52.67** § 26 Administrations shall indicate, in respect of each coast station, in which of the ship calling bands and on which coast station receiving channels that coast station keeps watch and, as far as possible, the approximate hours of watchkeeping in Coordinated Universal Time (UTC). This information shall be published in the List of Coast Stations.

#### **RR52-8**

- **52.68** § 27 Exceptionally, a coast station may indicate that it is keeping watch on calling frequencies other than those specified as its own receiving frequencies.
- **52.69** § 28 In order to reduce interference on Morse radiotelegraphy calling frequencies, a coast station shall take adequate steps to ensure, under normal conditions, the prompt receipt of Morse radiotelegraphy calls (see the most recent version of Recommendation ITU-R M.1170). (WRC-03)

#### D3 - Traffic

- **52.70** § 29 1) A ship station, after establishing communication on a Morse radiotelegraphy calling frequency (see No. **52.58**), shall change to a Morse radiotelegraphy working frequency for the transmission of traffic. The use of frequencies in the Morse radiotelegraphy calling bands for any purpose other than Morse radiotelegraphy calling shall be prohibited.
- 52.71 2) Morse radiotelegraphy working frequencies shall be assigned to ship stations in accordance with the provisions of Nos. 52.85 and 52.87.
- **52.72** § 30 1) A coast station shall transmit its traffic on its normal working frequency or on other working frequencies assigned to it.
- 52.73 2) Countries which share a Morse radiotelegraphy channel in one of the bands exclusively allocated to the maritime mobile service between 4000 kHz and 27500 kHz should give special consideration to the countries among them which have no other Morse radiotelegraphy channel in the same band and should endeavour to use their primary Morse radiotelegraphy channel to the greatest extent possible, in order to permit the latter countries to satisfy their minimum communication requirements.

### E-Assignment of frequencies to ship stations

# E1 – Calling frequencies of ship stations

- **52.75** § 31 Each Morse radiotelegraphy calling band between 4 000 kHz and 27 500 kHz indicated in Appendix **17** is divided into four groups of channels and two common channels. The 25 MHz band is divided into three channels of which one is a common channel.
- **52.76** § 32 1) When providing international service as published in the List of Coast Stations, coast stations shall keep watch on the Morse radiotelegraphy common calling channels in each band throughout their hours of service in the bands concerned, and on the appropriate Morse radiotelegraphy group channel or channels during busy periods. The times during which watch will be kept on the Morse radiotelegraphy group channel or channels shall be published for each country in the List of Coast Stations.
- **52.77** 2) If necessary, an indication of the Morse radiotelegraphy channels on which watch is kept may be included in the coast station transmissions.

- § 33 In the bands between 4000 kHz and 27 500 kHz, the administration to which a ship station is subject shall assign to it at least two Morse radiotelegraphy calling frequencies in each band in which the station is equipped to transmit. One of the calling frequencies in each band shall be within one of the common coast station receiving channels contained in Appendix 17; another in each band shall be selected from within the other channels listed in Appendix 17, taking account of the receiving channel or channels of the coast station with which the ship station most frequently communicates. In the 25 MHz band, administrations shall assign to ship stations under their control a frequency within the common channel. Another calling frequency in this band shall be selected from within channel A or B of Appendix 17, taking account of the receiving channel of the coast station with which the ship station most frequently communicates.
- **52.79** § 34 A ship station should, wherever possible, be assigned additional Morse radiotelegraphy calling frequencies (see No. **52.61**).
- **52.80** § 35 If it is not intended to maintain watch on all the Morse radiotelegraphy receiving channels within a group, the administration concerned, in order to ensure an even distribution of calls, shall determine the channel or channels on which watch will be maintained, but only after coordination as far as possible with administrations sharing the same group (see Resolution 312 (Rev.WRC-97)\*).
- **52.81** § 36 Administrations which assign frequencies to their ship stations in two or more Morse radiotelegraphy calling channels within their group shall take the necessary steps to distribute such assignments uniformly throughout the channels taken into use.
- **52.82** § 37 In order to ensure an even distribution of Morse radiotelegraphy calls on the common calling channels, administrations should, as far as practicable, assign frequencies in each of the two channels to an equal number of their ships.
- **52.83** § 38 Administrations shall ensure, as far as possible, that ship stations under their jurisdiction are capable of keeping their transmission within the limits of the assigned Morse radiotelegraphy channels (see Appendix 2).
- **52.84** *Channel spacing and assignment of frequencies*
- **52.85** § 39 In all bands, the working frequencies for ship stations using A1A Morse telegraphy, at speeds not exceeding 40 Bd, are spaced 0.5 kHz apart.
- **52.86** *Working frequencies for ship stations using A1A Morse telegraphy*
- **52.87** § 40 Each administration shall assign to each ship station under its jurisdiction a sufficient number of Morse radiotelegraphy working frequencies, in any of the 4, 6, 8, 12, 16, 22 and 25 MHz bands, to meet the traffic needs of the ship. In each band used, preferably not less than two Morse radiotelegraphy working frequencies should be assigned to each ship. Administrations shall ensure a uniform distribution of assignments throughout the bands.

<sup>\*</sup> Note by the Secretariat: This Resolution was abrogated by WRC-03.

#### RR52-10

- **52.88** § 41 In cases of poor receiving conditions on the Morse radiotelegraphy working frequency stated by the ship station, the coast station may request the ship station to change the transmission on any other Morse radiotelegraphy working frequency, whenever the ship is technically able to do so. Such capability is indicated by the transmission of the code QOO.
- **52.89** § 42 For the exclusive purpose of communication by Morse radiotelegraphy with stations of the maritime mobile service, an aircraft station may be assigned one or more Morse radiotelegraphy working frequencies in the bands shown in Appendix 17. These frequencies shall be assigned in accordance with the same principles of uniform distribution as for ship stations.
- **52.90** *Abbreviations for the indication of Morse radiotelegraphy working frequencies*
- **52.91** § 43 In the bands between 4000 kHz and 27500 kHz the following abbreviations may be used to designate a Morse radiotelegraphy working frequency:
- 52.92 *a)* if the frequency expressed in kHz has no decimal value, the last three figures shall be transmitted;
- 52.93 b) if the frequency expressed in kHz has a decimal value, the last three figures before the decimal point, the letter R and the first decimal figure shall be transmitted.

# Section III - Use of frequencies for narrow-band direct-printing telegraphy

**52.95** § 44 Frequencies assigned to coast stations for narrow-band direct-printing telegraphy shall be indicated in the List of Coast Stations (List IV). This List shall also indicate any other useful information concerning the service performed by each coast station.

**52.96** *B – Bands between 415 kHz and 535 kHz* 

**52.97** § 45 All ship stations equipped with narrow-band direct-printing apparatus to work in the authorized bands between 415 kHz and 535 kHz shall be able to send and receive class F1B emissions as specified in No. **51.44**. Additionally, ship stations complying with the provisions of Chapter **VII** shall be able to receive class F1B emissions on 518 kHz (see No. **51.45**).

**52.98** (SUP - WRC-03)

### **52.99** $C - Bands \ between \ 1606.5 \ kHz \ and \ 4000 \ kHz \ (WRC-03)$

- **52.100** § 46 1) All ship stations equipped with narrow-band direct-printing telegraph apparatus to work in the authorized bands between 1 606.5 kHz and 4 000 kHz shall be able to send and receive class F1B or J2B emissions on at least two working frequencies. (WRC-03)
- **52.101** 2) Narrow-band direct-printing telegraphy is forbidden in the band 2170-2194 kHz except as provided for in Appendix **13.**

#### **52.102** *D - Bands between 4 000 kHz and 27 500 kHz*

- **52.103** § 47 All ship stations equipped with narrow-band direct-printing telegraph apparatus to work in the authorized bands between 4000 kHz and 27500 kHz shall be able to send and receive class F1B emissions as specified in No. **51.49**. The assignable frequencies are indicated in Appendix **17**.
- **52.104** § 48 Coast stations employing class F1B emissions and operating in the bands exclusively allocated to the maritime mobile service between 4 000 kHz and 27 500 kHz shall at no time use mean powers in excess of the following:

Band		Maximum
		mean power
4	MHz	5 kW
6	MHz	5 kW
8	MHz	10 kW
12	MHz	15 kW
16	MHz	15 kW
18/19 MHz		15 kW
22	MHz	15 kW
25/26 MHz		15 kW

1) In all bands, the working frequencies for ship stations using narrow-band direct-printing telegraphy at speeds not exceeding 100 Bd for FSK and 200 Bd for PSK, including those paired with the working frequencies assignable to coast stations (see Appendix 17), are spaced 0.5 kHz apart. The frequencies assignable to ship stations which are paired with those used by coast stations are shown in Appendix 17. The frequencies assignable to ship stations which are not paired with those used by coast stations are shown in Appendix 17.

#### **52.106** (SUP - WRC-03)

#### RR52-12

52.107 2) Each administration shall, if necessary, assign to each ship station under its jurisdiction and employing non-paired narrow-band direct-printing telegraphy one or more frequencies reserved for this purpose and shown in Appendix 17.

#### **52.108** *E - Bands between 156 MHz and 174 MHz*

**52.109** § 49 All ship stations equipped with direct-printing telegraph apparatus may work in the authorized bands between 156 MHz and 174 MHz and shall conform to the provisions of Appendix **18**.

# Section IV - Use of frequencies for digital selective-calling

#### **52.110** *A - General*

- **52.111** § 50 The provisions described in this Section are applicable to calling and acknowledgement, when digital selective-calling techniques are used, except in cases of distress, urgency and safety, to which the provisions of Chapter **VII** apply.
- 52.112 § 51 The characteristics of the digital selective-calling equipment shall be in accordance with the relevant ITU-R Recommendations (see Resolution 27 (Rev.WRC-03)).
- **52.113** § 52 The frequencies on which coast stations provide services using digital selective-calling techniques shall be indicated in the List of Coast Stations, which shall also supply any other useful information concerning such services.

# **52.114** *B - Bands between 415 kHz and 526.5 kHz*

#### B1 – Mode of operation

- **52.115** § 53 1) The class of emission to be used for digital selective-calling and acknowledgement in the authorized bands between 415 kHz and 526.5 kHz shall be F1B.
- 52.116 2) When transmitting digital selective calls and acknowledgements in the bands between 415 kHz and 526.5 kHz, coast stations should use the minimum power necessary to cover their service area.
- 52.117 § 54 Transmissions of digital selective calls and acknowledgements by ship stations shall be limited to a mean power of 400 W.

# B2 - Call and acknowledgement

**52.118** § 55 For call and acknowledgement by digital selective-calling techniques, an appropriate channel shall be used.

- **52.119** § 56 The international digital selective-calling frequency 455.5 kHz may be assigned to any coast station. In order to reduce interference on this frequency, it may be used as a general rule by coast stations to call ships of another nationality, or in cases where it is not known on which digital selective-calling frequencies within these bands the ship station is maintaining watch.
- **52.120** § 57 The international digital selective-calling frequency 458.5 kHz may be used by any ship station. In order to reduce interference on this frequency, it shall only be used when calling cannot be made on national frequencies assigned to the coast station.
- **52.121** § 58 The frequency to be used for transmission of an acknowledgement shall normally be the frequency paired with the calling frequency used.

#### B3 - Watch

- **52.122** § 59 1) A coast station providing international public correspondence service using digital selective-calling techniques within the bands between 415 kHz and 526.5 kHz should, during its hours of service, maintain automatic digital selective-calling watch on appropriate national or international calling frequencies. The hours and frequencies shall be indicated in the List of Coast Stations.
- 52.123 2) Ship stations equipped with apparatus for digital selective-calling to work in the authorized bands between 415 kHz and 526.5 kHz should, when within the coverage area of coast stations providing services using digital selective-calling techniques in these bands, maintain an automatic digital selective-calling watch on one or more appropriate digital selective-calling frequencies within these bands, taking into account the digital selective-calling frequencies operated by the coast stations.
- **52.124**  $C Bands \ between \ 1606.5 \ kHz \ and \ 4000 \ kHz \ (WRC-03)$

#### C1 – Mode of operation

- **52.125** § 60 1) The class of emission to be used for digital selective-calling and acknowledgement in the bands between 1 606.5 kHz and 4 000 kHz shall be F1B. (WRC-03)
- 52.126 2) Coast stations should, when transmitting digital selective calls and acknowledgements in the bands between 1606.5 kHz and 4000 kHz, use the minimum power necessary to cover their service area. (WRC-03)
- 52.127 3) In Region 1, transmissions of digital selective calls and acknowledgements by ship stations shall be limited to a mean power of 400 W.

#### C2 – Call and acknowledgement

- **52.128** § 61 1) When calling a coast station by digital selective-calling techniques, ship stations should use for the call, in order of preference:
- 52.129 a) a national digital selective-calling channel on which the coast station is maintaining watch;
- **52.130** *b)* subject to the provisions of No. **52.131**, the international digital selective-calling frequency 2 189.5 kHz.
- 52.131 2) The international digital selective-calling frequency 2 189.5 kHz may be assigned to any ship station. In order to reduce interference on this frequency, it may be used as a general rule by ship stations to call coast stations of another nationality.
- 52.132 3) A ship station calling another ship station by digital selective-calling techniques should use the frequency 2177 kHz for the call. Acknowledgements of such calls should also be made on this frequency.
- **52.133** § 62 1) When calling ship stations by digital selective-calling techniques, coast stations should use for the call, in the order of preference:
- 52.134 *a)* a national digital selective-calling channel on which the coast station is maintaining watch;
- **52.135** *b)* subject to the provisions of No. **52.136**, the international digital selective-calling frequency 2 177 kHz.
- 52.136 2) The international digital selective-calling frequency 2177 kHz may be assigned to any coast station. In order to reduce interference on this frequency, it may be used as a general rule by coast stations to call ships of another nationality, or in cases where it is not known on which digital selective-calling frequencies within the bands between 1606.5 kHz and 4000 kHz the ship station is maintaining watch. (WRC-03)
- **52.137** § 63 The frequency to be used for transmission of an acknowledgement shall normally be the frequency paired with the frequency used for the call received, as indicated in the List of Coast Stations (see also No. **52.113**).

#### C3 - Watch

- **52.138** § 64 1) The provisions detailed in this Sub-section are applicable to watch-keeping by digital selective-calling, except for distress, urgency and safety purposes, to which the provisions of Section III of Article **31** apply.
- 52.139 2) A coast station providing international public correspondence service using digital selective-calling techniques within the bands between 1606.5 kHz and 4000 kHz should, during its hours of service, maintain automatic digital selective-calling watch on appropriate national or international calling frequencies. The hours and frequencies shall be indicated in the List of Coast Stations. (WRC-03)

52.140 3) Ship stations equipped with apparatus for digital selective-calling to work in the authorized bands between 1606.5 kHz and 4000 kHz should, when within the coverage area of coast stations providing services using digital selective-calling techniques in these bands, maintain an automatic digital selective-calling watch on one or more appropriate digital selective-calling frequencies within these bands, taking into account the digital selective-calling frequencies operated by the coast stations. (WRC-03)

**52.141** *D* – *Bands between 4 000 kHz and 27 500 kHz* 

#### D1 – Mode of operation

- **52.142** § 65 1) The class of emission to be used for digital selective-calling and acknowledgement in the authorized bands between 4000 kHz and 27 500 kHz shall be F1B.
- 52.143 2) When transmitting digital selective calls and acknowledgements in the bands between 4000 kHz and 27500 kHz, coast stations shall at no time use a mean power in excess of the following values:

Band		Maximum
		mean power
4	MHz	5 kW
6	MHz	5 kW
8	MHz	10 kW
12	MHz	15 kW
16	MHz	15 kW
18/19	9 MHz	15 kW
22	MHz	15 kW
25/20	6 MHz	15 kW

52.144 3) Transmissions of digital selective calls and acknowledgements by ship stations in the bands between 4000 kHz and 27500 kHz shall be limited to a mean power of 1.5 kW.

#### D2 - Call and acknowledgement

- **52.145** § 66 A station calling another station by digital selective-calling techniques within the authorized bands between 4000 kHz and 27500 kHz should choose an appropriate digital selective-calling frequency, taking into account propagation characteristics.
- **52.146** § 67 1) When calling a coast station by digital selective-calling techniques on frequencies within the authorized bands between 4000 kHz and 27500 kHz, ship stations should use for the call, in order of preference:
- **52.147** *a)* a national digital selective-calling channel on which the coast station is maintaining watch;

- 52.148 b) subject to the provisions of No. 52.149, one of the international digital selective-calling frequencies indicated in Recommendation ITU-R M.541-8.
- 52.149 2) The international digital selective-calling frequencies indicated in Recommendation ITU-R M.541-8 may be used by any ship station. In order to reduce interference on these frequencies, they shall only be used when calling cannot be made on nationally assigned frequencies.
- **52.150** § 68 1) When calling ship stations by digital selective-calling techniques on frequencies within the bands between 4 000 kHz and 27 500 kHz coast stations should use for the call, in order of preference:
- 52.151 *a)* a national digital selective-calling channel on which the coast station is maintaining watch;
- 52.152 b) subject to the provisions of No. 52.153, one of the international digital selective-calling frequencies indicated in Recommendation ITU-R M.541-8.
- 52.153 2) The international digital selective-calling frequencies indicated in Recommendation ITU-R M.541-8 may be assigned to any coast station. In order to reduce interference on these frequencies, they may be used as a general rule by coast stations to call ships of another nationality, or in cases where it is not known on which digital selective-calling frequencies within the bands concerned the ship station is maintaining watch.

#### D3 – Watch

- **52.154** § 69 1) The provisions detailed in this Sub-section are applicable to watch-keeping by digital selective-calling, except for distress, urgency and safety purposes, to which the provisions of Section III of Article **31** apply.
- 52.155 2) A coast station providing international public correspondence service using digital selective-calling techniques within the bands between 4 000 kHz and 27 500 kHz should, during its hours of service, maintain automatic digital selective-calling watch on the appropriate digital selective-calling frequencies as indicated in the List of Coast Stations.
- 52.156 3) Ship stations equipped with apparatus for digital selective-calling to work in the authorized bands between 4000 kHz and 27500 kHz should maintain automatic digital selective-calling watch on appropriate digital selective-calling frequencies within these bands, taking into account propagation characteristics and the calling frequencies for coast stations providing service using digital selective-calling techniques.

#### **52.157** *E – Bands between 156 MHz and 174 MHz*

#### E1 – Mode of operation

**52.158** § 70 The class of emission to be used for digital selective-calling and acknowledgement in the authorized bands between 156 MHz and 174 MHz shall be G2B.

#### E2 – Call and acknowledgement

- **52.159** § 71 1) The frequency 156.525 MHz is an international frequency in the maritime mobile service used for distress, urgency, safety and calling by digital selective-calling techniques (see Nos. **33.8** and **33.31**, Appendix **15** and Recommendation ITU-R M.541-8).
- 52.160 2) Calling by digital selective-calling techniques within the authorized bands between 156 MHz and 174 MHz, from ship to coast station, from coast station to ship and from ship to ship should, as a general rule, be made on the digital selective-calling frequency 156.525 MHz.

#### E3 - Watch

- **52.161** § 72 Information concerning watch-keeping by automatic digital selective-calling on the frequency 156.525 MHz by coast stations shall be given in the List of Coast Stations (see also No. **31.13**).
- **52.162** § 73 Ship stations equipped with apparatus for digital selective-calling to work in the authorized bands between 156 MHz and 174 MHz should, while at sea, maintain an automatic digital selective-calling watch on the frequency 156.525 MHz (see also No. **31.17**).

## Section V – Use of frequencies for wide-band telegraphy, facsimile, special transmission systems and oceanographic data transmissions

- **52.163** A Wide-band telegraphy, facsimile and special transmission systems
- **52.164** A1 Bands between 1 606.5 kHz and 4 000 kHz (WRC-03)
- **52.165** § 74 In Region 2, the frequencies in the band 2068.5-2078.5 kHz are assigned to ship stations using wide-band telegraphy, facsimile and special transmission systems. The provisions of No. **52.171** apply.
- **52.166** A2 Bands between 4 000 kHz and 27 500 kHz
- **52.167** § 75 In all bands, the working frequencies for ship stations equipped to use wideband telegraphy, facsimile and special transmission systems are spaced 4 kHz apart. The assignable frequencies are shown in Appendix **17**.
- **52.168** § 76 1) Each administration shall assign to each ship station under its jurisdiction and employing wide-band telegraphy, facsimile and special transmission systems one or more series of the working frequencies reserved for this purpose shown in Appendix **17**. The total number of series assigned to each ship station shall be determined by traffic requirements.

#### **RR52-18**

- 52.169 2) When ship stations employing wide-band telegraphy, facsimile and special transmission systems are assigned less than the total number of working frequencies in a band, the administration concerned shall assign working frequencies to such ships in accordance with an orderly system of rotation that will ensure approximately the same number of assignments on any one working frequency.
- 52.170 3) However, within the limits of the bands given in Appendix 17, administrations may, to meet the needs of specific systems, assign frequencies in a different manner from that shown in Appendix 17. Nevertheless administrations shall take into account, as far as possible, the provisions of Appendix 17, concerning channelling and the 4 kHz spacing.
- **52.171** § 77 Ship stations equipped for wide-band telegraphy, facsimile and special transmission systems may, in the frequency bands reserved for such use, employ any class of emission provided that such emissions can be contained within the wide-band channels indicated in Appendix **17**. However, the use of A1A Morse telegraphy and telephony is excluded except for circuit alignment purposes.
- **52.172** § 78 Coast radiotelegraph stations employing multichannel telegraph emissions and operating in the bands allocated exclusively to the maritime mobile service between 4000 kHz and 27500 kHz shall at no time use a mean power in excess of 2.5 kW per 500 Hz bandwidth.

#### **52.173** B – Oceanographic data transmission systems

- **52.174** § 79 In all bands, the assignable frequencies for oceanographic data transmissions are spaced 0.3 kHz apart. The assignable frequencies are shown in Appendix **17**.
- **52.175** § 80 The frequency bands for oceanographic data transmission systems (see Appendix **17**) may also be used by buoy stations for oceanographic data transmission and by stations interrogating these buoys.

#### Section VI - Use of frequencies for radiotelephony

#### 

- **52.177** § 81 Except with regard to the provisions of Article **11** concerning notification and recording of frequencies, when designating frequencies for single-sideband radiotelephony the carrier frequency is always to be designated. The assigned frequency shall be 1400 Hz higher than the carrier frequency.
- **52.178** § 82 Coast stations shall not occupy idle radiotelephone channels by emitting identification signals, such as those generated by call slips or tapes. Exceptionally, a coast station, when requested by a ship station for the purpose of establishing a radiotelephone call, may emit a receiver tuning signal of not more than 10 s duration.

- **52.179** § 83 However, coast stations in automatic service in the UHF band may emit marking signals. The emission power of the signals shall however be limited to the minimum value necessary for effective operation of the signalling. Such emissions shall not cause harmful interference to the maritime mobile service in other countries.
- **52.180** § 84 The frequencies of transmission (and reception when these frequencies are in pairs as in the case of duplex radiotelephony) assigned to each coast station shall be indicated in the List of Coast Stations. This List shall also indicate any other useful information concerning the service performed by each coast station.
- **52.181** § 85 Single-sideband apparatus in radiotelephone stations of the maritime mobile service operating in the bands allocated to this service between 1606.5 kHz and 4000 kHz and in the bands allocated exclusively to this service between 4000 kHz and 27500 kHz shall satisfy the technical and operational conditions specified in Recommendation ITU-R M.1173. (WRC-03)
- **52.182**  $B Bands \ between \ 1606.5 \ kHz \ and \ 4000 \ kHz \ (WRC-03)$ 
  - B1 Mode of operation of stations
- **52.183** § 86 1) Unless otherwise specified in the present Regulations (see Nos. **51.53**, **52.188**, **52.189**, **52.199** and Appendix **13**), the class of emission to be used in the bands between 1 606.5 kHz and 4 000 kHz shall be J3E. (WRC-03)
- 52.184 2) The peak envelope power of coast radiotelephone stations operating in the authorized bands allocated between 1 606.5 kHz and 4 000 kHz shall not exceed: (WRC-03)
- 52.185 5 kW for coast stations located north of latitude 32° N;
- **52.186** 10 kW for coast stations located south of latitude 32° N.
- **52.187** 3) The normal mode of operation for each coast station shall be indicated in the List of Coast Stations.
- 52.188 4) Transmissions in the bands 2170-2173.5 kHz and 2190.5-2194 kHz with the carrier frequency 2170.5 kHz and the carrier frequency 2191 kHz, respectively, are limited to class J3E emissions and are limited to a peak envelope power of 400 W. However, on the frequency 2170.5 kHz and with the same power limit, coast stations may also use class H2B emissions when using the selective calling system defined in Recommendation ITU-R M.257-3 and exceptionally, in Regions 1 and 3 and in Greenland, may also use class H3E for safety messages.

#### B2 – Call and reply

**52.189** § 87 1) The frequency 2182 kHz<sup>2</sup> is an international distress frequency for radiotelephony (see Appendix **13** for details of its use for distress, urgency, safety and emergency position-indicating radiobeacon (EPIRB) purposes).

- **52.190** 2) The frequency 2 182 kHz may also be used:
- **52.191** *a)* for call and reply in accordance with the provisions of Article **57**;
- by coast stations to announce the transmission, on another frequency, of traffic lists as specified in Recommendation ITU-R M.1171. (WRC-03)
- **52.193** 3) In addition, an administration may assign to its stations other frequencies for call and reply.
- **52.194** § 88 To facilitate use of the frequency 2182 kHz for distress purposes, all transmissions on 2182 kHz shall be kept to a minimum.
- **52.195** § 89 1) Before transmitting on the carrier frequency 2 182 kHz, a station shall, in accordance with Recommendation ITU-R M.1171, listen on this frequency for a reasonable period to make sure that no distress traffic is being sent. (WRC-03)
- 52.196 2) The provisions of No. 52.195 do not apply to stations in distress.

#### B3 - Traffic

- **52.197** § 90 1) Coast stations which use 2 182 kHz for calling shall be able to use at least one other frequency in the authorized bands between 1 606.5 kHz and 2 850 kHz. (WRC-03)
- 52.198 2) Coast stations authorized to use radiotelephony on one or more frequencies other than 2 182 kHz in the authorized bands between 1 606.5 kHz and 2 850 kHz shall use class J3E emissions on those frequencies (see also No. 52.188). (WRC-03)
- 52.199 3) Coast stations open to the public correspondence service on one or more frequencies between 1 606.5 kHz and 2 850 kHz shall also be capable of transmitting class H3E and J3E emissions with a carrier frequency of 2 182 kHz, and of receiving class A3E, H3E and J3E emissions with a carrier frequency of 2 182 kHz. (WRC-03)

<sup>&</sup>lt;sup>2</sup> **52.189.1** Where administrations provide at their coast stations a watch on 2 182 kHz for receiving class J3E emissions as well as class A3E and H3E emissions, ship stations may call those coast stations for safety purposes using class H3E or J3E emissions.

- 52.200 4) One of the frequencies which coast stations are required to be able to use (see No. 52.197) is printed in heavy type in the List of Coast Stations to indicate that it is the normal working frequency of the stations. Supplementary frequencies, if assigned, are shown in ordinary type.
- **52.201** 5) Working frequencies of coast stations shall be chosen in such a manner as to avoid interference with other stations.

#### B4 – Additional provisions applying to Region 1

- **52.202** § 91 The peak envelope power of ship radiotelephone stations operating in the authorized bands between 1 606.5 kHz and 2 850 kHz shall not exceed 400 W. (WRC-03)
- **52.203** § 92 1) All stations on ships making international voyages should be able to use:
- 52.204 a) the following ship-to-shore working frequency, if required by their service:
- 52.205 carrier frequency 2 045 kHz (assigned frequency 2 046.4 kHz) for class J3E emissions:
- **52.206** *b)* the following intership frequency, if required by their service:
- 52.207 carrier frequency 2048 kHz (assigned frequency 2049.4 kHz) for class J3E emissions;
- **52.208** This frequency may be used as an additional ship-to-shore frequency.
- **52.209** 2) This frequency shall not be used for working between stations of the same nationality\*.
- **52.210** § 93 1) Ships frequently exchanging correspondence with a coast station of a nationality other than their own may use the same frequencies as ships of the nationality of the coast station:
- **52.211** where mutually agreed by the administrations concerned; or
- 52.212 where the facility is open to ships of all nationalities by virtue of a note against each of the frequencies concerned in the List of Coast Stations.
- 52.213 2) In exceptional circumstances, if frequency usage according to Nos. 52.203 to 52.208 or No. 52.210 is not possible, a ship station may use one of its own assigned national ship-to-shore frequencies for communication with a coast station of another nationality, under the express condition that the coast station as well as the ship station shall take

<sup>\*</sup> Note by the Secretariat: The provisions of No. **52.209** would apply to both carrier frequencies, 2 045 kHz and 2 048 kHz.

#### RR52-22

precautions, in accordance with Recommendation ITU-R M.1171, to ensure that the use of such a frequency will not cause harmful interference to the service for which the frequency in question is authorized. (WRC-03)

- **52.214** § 94 The following ship-to-shore frequencies:
  - carrier frequency 2051 kHz (assigned frequency 2052.4 kHz),
  - carrier frequency 2054 kHz (assigned frequency 2055.4 kHz), and
  - carrier frequency 2057 kHz (assigned frequency 2058.4 kHz),

may be assigned to coast stations as receiving frequencies.

B5 – Additional provisions applying to Regions 2 and 3

**52.215** § 95 All stations on ships making international voyages should, if required by their service, be able to use the intership carrier frequencies:

2635 kHz (assigned frequency 2636.4 kHz)

2638 kHz (assigned frequency 2639.4 kHz).

The conditions of use of these frequencies are specified in No. 52.11.

**52.216** *C – Bands between 4 000 kHz and 27 500 kHz* 

C1 – Mode of operation of stations

- **52.217** § 96 1) The class of emission to be used for analogue radiotelephony in the bands between 4000 kHz and 26175 kHz shall be J3E; for digital telecommunications in those bands, the class of emission shall be J2D. (WRC-03)
- **52.218** 2) The normal mode of operation of each coast station is indicated in the List of Coast Stations.
- 52.219 3) Coast stations employing class J3E or J2D emissions in accordance with No. 52.217 in the bands between 4000 kHz and 27500 kHz shall use the minimum power necessary to cover their service area and shall at no time use a peak envelope power in excess of 10 kW per channel.
- 52.220 4) Ship stations employing class J3E or J2D emissions in accordance with No. 52.217 in the bands between 4000 kHz and 27500 kHz shall at no time use a peak envelope power in excess of 1.5 kW per channel.

#### C2 – Call and reply

**52.220A** 5) Administrations should encourage the coast stations and ship stations under their jurisdiction to use digital selective calling techniques for call and reply. (WRC-2000)

**52.220B** § 96A When calling by radiotelephony is necessary, it should be done (in order of preference): (WRC-2000)

**52.220C** 1) on the working frequencies assigned to the coast stations; or (WRC-2000)

**52.220D** 2) when this is not possible, on the calling frequencies listed under No. **52.221** or **52.221A** below. (WRC-2000)

**52.221** § 97 1) Ship stations may use the following carrier frequencies for calling in radiotelephony:

4125 kHz<sup>3, 4, 5</sup>

6215 kHz<sup>4,5</sup>

8255 kHz

12 290 kHz<sup>5</sup> (see also No. **52.221A**)

16420 kHz<sup>5</sup> (see also No. **52.221A**)

18795 kHz

22060 kHz

25 097 kHz (WRC-2000)

52.221A 2) Calling on the carrier frequencies 12 290 kHz and 16 420 kHz shall be permitted only to and from rescue coordination centres (see No. 30.6.1), subject to the safeguards of Resolution 352 (WRC-03). The alternative carrier frequencies 12 359 kHz and 16 537 kHz may be used by ship stations and coast stations for calling on a simplex basis, provided that the peak envelope power does not exceed 1 kW. (WRC-03)

<sup>&</sup>lt;sup>3</sup> **52.221.1** In the United States, the carrier frequency 4 125 kHz is also authorized for common use by coast and ship stations for single-sideband radiotelephony on a simplex basis, provided the peak envelope power of such stations does not exceed 1 kW (see also No. **52.222.2**).

<sup>&</sup>lt;sup>4</sup> **52.221.2** The carrier frequencies 4 125 kHz and 6 215 kHz are also authorized for common use by coast and ship stations for single-sideband radiotelephony on a simplex basis for call and reply purposes, provided that the peak envelope power of such stations does not exceed 1 kW. The use of these frequencies for working purposes is not permitted (see also Appendix **13** and No. **52.221.1**).

<sup>&</sup>lt;sup>5</sup> **52.221.3** The carrier frequencies 4125 kHz, 6215 kHz, 8291 kHz, 12290 kHz and 16420 kHz are also authorized for common use by coast and ship stations for single-sideband radiotelephony on a simplex basis for distress and safety traffic.

**52.222** 3) Coast stations may use the following carrier frequencies for calling in radiotelephony<sup>6</sup>:

4417 kHz<sup>7</sup>

6516 kHz<sup>7</sup>

8779 kHz

13 137 kHz (see No. **52.222A**)

17302 kHz (see No. **52.222A**)

19770 kHz

22756 kHz

26172 kHz (WRC-2000)

- 52.222A 4) The carrier frequencies 13 137 kHz and 17 302 kHz shall not be used as calling frequencies after 31 December 2003. The alternative carrier frequencies 12 359 kHz and 16 537 kHz may be used by ship stations and coast stations for calling on a simplex basis, provided that the peak envelope power does not exceed 1 kW. (WRC-2000)
- **52.223** § 98 The hours of service of coast stations open to public correspondence and the frequency or frequencies on which watch is maintained shall be indicated in the List of Coast Stations.
- **52.224** § 99 1) Before transmitting on the carrier frequencies 4125 kHz, 6215 kHz, 8291 kHz, 12290 kHz or 16420 kHz a station shall, in accordance with Recommendation ITU-R M.1171, listen on the frequency for a reasonable period to make sure that no distress traffic is being sent (see No. **52.221A**). (WRC-03)
- 52.225 2) The provisions of No. 52.224 do not apply to stations in distress.

C3 - Traffic

- **52.226** § 100 1) For the conduct of duplex telephony, the transmitting frequencies of the coast stations and of the corresponding ship stations shall be associated in pairs, as indicated in Appendix 17, except temporarily in cases where working conditions prohibit the use of paired frequencies in order to meet operational needs.
- 52.227 2) The frequencies to be used for the conduct of simplex radiotelephony are shown in Appendix 17, Section B. In these cases, the peak envelope power of the coast station transmitter shall not exceed 1 kW.

<sup>&</sup>lt;sup>6</sup> **52.222.1** These frequencies may also be used by coast stations with class H2B emission, when using the selective calling system defined in Recommendation ITU-R M.257-3.

<sup>&</sup>lt;sup>7</sup> **52.222.2** The carrier frequencies 4417 kHz and 6516 kHz are also authorized for common use by coast and ship stations for single-sideband radiotelephony on a simplex basis, provided that the peak envelope power of such stations does not exceed 1 kW. The use of 6516 kHz for this purpose should be limited to daytime operation (see also No. **52.221.1**).

- 52.228 3) The frequencies indicated in Appendix 17 for ship station transmissions may be used by ships of any category according to traffic requirements.
- 52.229 4) Transmitters used for radiotelephony in the bands between 4 000 kHz and 27 500 kHz shall comply with technical characteristics specified in Recommendation ITU-R M.1173. (WRC-03)
- **52.230** *D Bands between 156 MHz and 174 MHz*

#### D1 – Call and reply

- **52.231** § 101 1) The frequency 156.8 MHz is the international frequency for distress traffic and for calling by radiotelephony when using frequencies in the authorized bands between 156 MHz and 174 MHz (see Appendix **13** for details of use). The class of emission to be used for radiotelephony on the frequency 156.8 MHz shall be G3E (as specified in Recommendation ITU-R M.489-2). (WRC-03)
- 52.232 2) The frequency 156.8 MHz may also be used:
- 52.233 a) by coast and ship stations for call and reply in accordance with the provisions of Articles 54 and 57;
- **52.234** *b)* by coast stations to announce the transmission on another frequency of traffic lists, in accordance with Recommendation ITU-R M.1171, and important maritime information. (WRC-03)
- 52.235 3) The frequency 156.8 MHz may be used by ship stations and coast stations for selective calling in accordance with Recommendation ITU-R M.257-3. (WRC-03)
- 52.236 4) Any one of the channels designated in Appendix 18 for public correspondence may be used as a calling channel if an administration so desires. Such use shall be indicated in the List of Coast Stations.
- 5) Ship and coast stations in the public correspondence service may use a working frequency, for calling purposes, as provided in Articles **54** and **57**.
- 52.238 6) All emissions in the band 156.7625-156.8375 MHz capable of causing harmful interference to the authorized transmissions of stations of the maritime mobile service on 156.8 MHz are forbidden.
- 52.239 7) To facilitate the reception of distress calls and distress traffic, all transmissions on 156.8 MHz shall be kept to a minimum and shall not exceed one minute.
- **52.240** 8) Before transmitting on the frequency 156.8 MHz, a station shall, in accordance with Recommendation ITU-R M.1171, listen on this frequency for a reasonable period to make sure that no distress traffic is being sent. (WRC-03)
- 52.241 9) The provisions of No. 52.240 do not apply to stations in distress.

#### D2 – Watch

- **52.242** § 102 1) In addition to the watch referred to in Appendix **13**, a coast station open to the international public correspondence service should, during its hours of service, maintain watch on its receiving frequency or frequencies indicated in the List of Coast Stations.
- **52.243** 2) The method of watch on a working frequency shall be no less efficient than watch by an operator.
- 52.244 3) Ship stations should, where practicable, maintain watch on 156.8 MHz when within the service area of a coast station providing international maritime mobile radio-telephone service in the band 156-174 MHz. Ship stations fitted only with VHF radiotelephone equipment operating in the authorized bands between 156 MHz and 174 MHz should maintain watch on 156.8 MHz when at sea.
- 52.245 4) Ship stations, when in communication with a port station, may, on an exceptional basis and subject to the agreement of the administration concerned, continue to maintain watch on the appropriate port operations frequency only, provided that watch on 156.8 MHz is being maintained by the port station.
- 5) Ship stations, when in communication with a coast station in the ship movement service and subject to the agreement of the administration concerned, may continue to maintain watch on the appropriate ship movement service frequency only, provided that watch on 156.8 MHz is being maintained by that coast station.
- **52.247** § 103 A coast station in the port operations service in an area where 156.8 MHz is being used for distress, urgency or safety shall, during its working hours, keep an additional watch on 156.6 MHz or another port operations frequency indicated in heavy type in the List of Coast Stations.
- **52.248** § 104 A coast station in the ship movement service in an area where 156.8 MHz is being used for distress, urgency and safety shall, during its working hours, keep an additional watch on the ship movement frequencies indicated in heavy type in the List of Coast Stations.

#### D3 - Traffic

- **52.249** § 105 1) Where practicable, coast stations open to the international public correspondence service shall be capable of working with ship stations equipped for duplex or semi-duplex operation.
- 52.250 2) The method of working (single-frequency or two-frequency) specified in Appendix 18 for each channel should be used in the international services.

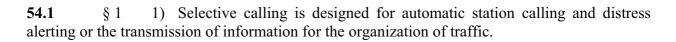
- **52.251** § 106 Communications in the port operations service shall be restricted to those relating to operational handling, the movement and the safety of ships and, in emergency, to the safety of persons. Messages of a public correspondence nature shall be excluded from this service.
- **52.252** § 107 Communications in the ship movement service shall be restricted to those relating to the movement of ships. Messages of a public correspondence nature shall be excluded from this service.
- **52.253** § 108 1) Coast stations which use 156.8 MHz for calling shall be able to use at least one other authorized channel in the international maritime mobile radiotelephone service in the band 156-174 MHz.
- 52.254 2) In the band 156-174 MHz administrations shall, where practicable, assign frequencies to coast and ship stations in accordance with the Table of transmitting frequencies given in Appendix 18 for such international services as administrations consider necessary.
- **52.255** (SUP WRC-03)
- 52.256 3) In assigning frequencies to their coast stations, administrations should collaborate in cases where harmful interference might occur.
- 52.257 4) Channels are designated by numbers in the Table of transmitting frequencies given in Appendix 18.
- **52.258** § 109 1) In assigning frequencies to stations of authorized services, other than maritime mobile, administrations shall avoid the possibility of interference to international maritime services in the bands between 156 MHz and 174 MHz.
- 52.259 2) The use of channels for maritime mobile purposes other than those indicated in the Table of transmitting frequencies given in Appendix 18 shall not cause harmful interference to services which operate in accordance with that table and shall not prejudice the future development of such services.
- **52.260** § 110 The carrier power of ship station transmitters shall not exceed 25 W.

### Order of priority of communications

- 53.1 § 1 All stations in the maritime mobile service and the maritime mobile-satellite service shall be capable of offering four levels of priority in the following order:
  - 1) Distress calls, distress messages, and distress traffic.
  - 2) Urgency communications.
  - 3) Safety communications.
  - 4) Other communications.
- 53.2 § 2 In a fully automated system, where it is impracticable to offer all four levels of priority, category 1 shall receive priority until such time as intergovernmental agreements<sup>1</sup> remove exemptions granted for such systems from offering the complete order of priority.

<sup>&</sup>lt;sup>1</sup> **53.2.1** Requirements and performance standards for radio systems and equipment for maritime distress and safety radiocommunications are developed and adopted by the International Maritime Organization (IMO).

### **Selective calling**



54.2	2) Selective	calling may b	be carried out u	ising a sec	quential s	ingle-frequer	су
code system in ac	cordance with	Recommenda	tion ITU-R M.	257-3 or a	a digital s	selective-call	ing
system in accorda	nce with Recor	nmendations l	TU-R M.493-9	, ITU-R N	M.541-8,	ITU-R M.82	1-1
and ITU-R M.825	-2 in the shore-	to-ship, ship-t	o-shore and shi	p-to-ship	directions	S.	

### Morse radiotelegraphy

55.1 The recommended procedure for conducting radiotelegraph communications is detailed in the most recent version of Recommendation ITU-R M.1170. (WRC-03)

### Narrow-band direct-printing telegraphy

- 56.1 § 1 Stations using narrow-band direct-printing telegraphy shall comply with the provisions of Articles 51 and 52.
- **56.2** § 2 The procedures specified in Recommendation ITU-R M.492-6 should be employed except in cases of distress, urgency, or safety, in which case alternate or non-standard procedures may be used.
- **56.3** § 3 Before transmitting, a station shall take precautions to ensure that its emissions will not interfere with transmissions already in progress; if such interference is likely, the station shall await an appropriate break in the communications in progress. This obligation does not apply to stations where unattended operation is possible through automatic means (see No. **47.3**).
- **56.4** § 4 1) For communication between two stations the ARQ mode should be used when available.
- 56.5 2) For transmissions from one coast or ship station to two or more other stations the forward-error-correcting mode should be used when available.
- 56.6 § 5 The services provided by each station open to public correspondence shall be indicated in the List of Coast Stations and in the List of Ship Stations, together with information on charging.
- **56.7** § 6 Where transmission over the telecommunication channels open to public correspondence (excluding the telecommunication channels of the mobile service and of the mobile-satellite service and its feeder links) is involved, the provisions of the International Telecommunication Regulations and the relevant ITU-T Recommendations should be taken into account.

#### Radiotelephony

57.1	§ 1	The	procedure	detailed	in	Recor	nmendati	on I	TU-R	M.117	71	shall	be
applicable	to radio	teleph	one stations	s, except	in c	ases of	distress,	urgen	cy or	safety,	to	which	the
provisions	of Appe	endix 1	13 are applic	cable. (	WRC-0	3)							

- 57.2 § 2 The radiotelephone public correspondence service provided on ships should, if possible, be operated on a duplex basis.
- 57.3 § 3 1) Devices providing for the emission of a signal to indicate that a call is in progress on a channel may be used in this service on a non-interference basis to the service provided by coast stations.
- 57.4 2) The use of devices for continuous or repetitive calling or identification in a manually operated radiotelephony service is not permitted.
- 57.5 3) A station may not transmit identical information simultaneously on two or more frequencies when communicating with only one other station.
- 57.6 4) A station shall not emit any carrier wave between calls. However, stations in an automatically operated radiotelephone system may emit marking signals under the conditions provided for in No. 52.179.
- 57.7 5) When it is necessary to spell out certain expressions, difficult words, service abbreviations, figures, etc., the phonetic spelling tables in Appendix 14 shall be used.
- 57.8 § 4 Calling, and signals preparatory to traffic, shall not exceed one minute when made on the carrier frequency 2 182 kHz or on 156.8 MHz, except in cases of distress, urgency or safety to which the provisions of Appendix 13 apply.
- **57.9** § 5 When it is necessary for a ship station to send signals for testing or adjustments which are liable to interfere with the working of neighbouring coast stations, the consent of these stations shall be obtained before such signals are sent.
- 57.10 § 6 When it is necessary for a station to make test signals, either for the adjustment of a transmitter before making a call or for the adjustment of a receiver, such signals shall be kept to a minimum but in any event, shall not exceed ten seconds, and shall include the call sign or other identification of the station emitting the test signals. This call sign or other identification shall be spoken slowly and distinctly.

## Charging and accounting for maritime radiocommunications

**58.1** The provisions of the International Telecommunications Regulations, taking into account ITU-T Recommendations, shall apply.

# Entry into force and provisional application of the Radio Regulations (WRC-2000)

- These Regulations, which complement the provisions of the Constitution and Convention of the International Telecommunication Union, and as revised and contained in the Final Acts of WRC-95, WRC-97, WRC-2000 and WRC-03, shall be applied, pursuant to Article 54 of the Constitution, on the following basis. (WRC-03)
- The provisions of these Regulations, as revised by WRC-95, concerning new or modified frequency allocations (including any new or modified conditions applying to existing allocations) and the related provisions of Articles **S21**\* and **S22**\*, and Appendix **S4**\*, apply provisionally as of 1 January 1997.
- 59.3 The other provisions of these Regulations, as revised by WRC-95 and WRC-97, apply provisionally as of 1 January 1999, with the following exceptions: (WRC-2000)
- the revised provisions for which other effective dates of application are stipulated in Resolutions:

49 (WRC-97), 51 (WRC-97), 52 (WRC-97)\*\*, 54 (WRC-97)\*\*, 130 (WRC-97)\*\*, 533 (WRC-97), 534 (WRC-97)\*\* and 538 (WRC-97)\*\*.

- 59.5 The other provisions of these Regulations, as revised by WRC-2000, shall enter into force on 1 January 2002, with the following exceptions: (WRC-2000)
- 59.6 the revised provisions for which other effective dates of application are stipulated in Resolutions:

49 (Rev.WRC-2000), 51 (Rev.WRC-2000), 53 (Rev.WRC-2000)\*\*\*, 55 (WRC-2000), 56 (WRC-2000), 58 (WRC-2000), 59 (WRC-2000)\*\*\*, 77 (WRC-2000)\*\*\*, 84 (WRC-2000)\*\*\*, 122 (Rev.WRC-2000), 128 (Rev.WRC-2000)\*\*\*, 533 (Rev.WRC-2000), 539 (WRC-2000), 540 (WRC-2000)\*\*\*, 541 (WRC-2000)\*\*\*, 542 (WRC-2000)\*\*\*, 604 (WRC-2000)\*\*\* and 605 (WRC-2000)\*\*\*. (WRC-2000)

- 59.7 The other provisions of these Regulations, as revised by WRC-03, shall enter into force on 1 January 2005, with the following exceptions: (WRC-03)
- 59.8 the revised provisions for which other effective dates of application are stipulated in Resolutions:

56 (Rev.WRC-03), 85 (WRC-03), 87 (WRC-03), 96 (WRC-03), 122 (Rev.WRC-03), 142 (WRC-03), 145 (WRC-03), 146 (WRC-03), 221 (Rev.WRC-03), 413 (WRC-03), 539 (Rev.WRC-03), 546 (WRC-03), 743 (WRC-03) and 902 (WRC-03). (WRC-03)

<sup>\*</sup> Note by the Secretariat: In view of the changes in the numbering scheme used in this edition of the Radio Regulations, these references correspond now to Articles 21 and 22, and to Appendix 4, as appropriate.

<sup>\*\*</sup> Note by the Secretariat: This Resolution was abrogated by WRC-2000.

<sup>\*\*\*</sup> Note by the Secretariat: This Resolution was abrogated by WRC-03.