

LEGEND

1: 25 000 scale



Customer Information

©Crown copyright 2017. All rights reserved. Version 2017-02

While we have endeavoured to ensure that the information in this product is accurate, we cannot guarantee that it is free from errors and omissions, in particular in relation to information sourced from third parties. Ordnance Survey, OS, and OS logos are registered trade marks of Ordnance Survey Limited, Britain's mapping agency.

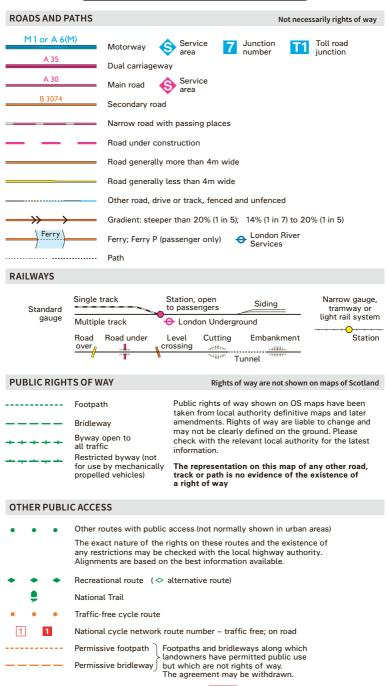
Reproduction in whole or in part by any means is prohibited without the prior written permission of Ordnance Survey Limited.

Additional data sourced from third parties, including public sector information licensed under the Open Government Licence.

Technical Information

Base map constructed on Transverse Mercator Projection, Airy Ellipsoid, OSGB (1936) datum. Vertical datum mean sea level. The latitude, longitude graticule overlay is on the ETRS89 datum and is compatible with the WGS84 datum used by satellite navigation devices.

Communications and Access



ANGER AREA Firing and test ranges in the area. Danger! Observe warning notices



Access permitted within managed controls, for example, local byelaws.

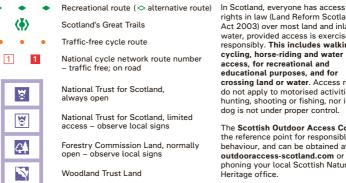
For more information: gov.uk/guidance/public-access-to-military-areas

ACCESS LAND (England and Wales)

	Access	Access land portrayed on this map is intended as a
Ø	information point	guide to land normally available for access on foot, for example access land created under the Countryside
\square	Access land	and Rights of Way Act 2000, and land managed by National Trust, Forestry Commission, Woodland Trust and Natural Resources Wales. Some restrictions will
	Access land in wooded area	apply; some land shown as access land may not have open access rights; always refer to local signage.
	within sand	The depiction of rights of access does not imply or express any warranty as to its accuracy or
0,0,0,0,0,0,0,0,0,0,0,0,0,0,0,0,0,0,0,0,	Coastal margin	completeness. Observe local signs and follow the Countryside Code. Visit: gov.uk/government/ publications/the-countryside-code

All land within the 'coastal margin' (where it already exists) is associated with the England Coast Path (nationaltrail.co.uk/england-coast-path) and is by default access land, but in some areas it contains land not subject to access rights - for example cropped land, buildings and their curtilage, gardens and land subject to local restrictions including many areas of saltmarsh and flat that are not suitable for public access. The coastal margin is often steep, unstable and not readily accessible. Please take careful note of conditions and local signage on the ground.

PUBLIC ACCESS (Scotland)



rights in law (Land Reform Scotland Act 2003) over most land and inland water, provided access is exercised responsibly. This includes walking, cycling, horse-riding and water access, for recreational and educational purposes, and for crossing land or water. Access rights do not apply to motorised activities, hunting, shooting or fishing, nor if your dog is not under proper control.

The Scottish Outdoor Access Code is the reference point for responsible behaviour, and can be obtained at outdooraccess-scotland.com or by phoning your local Scottish Natural Heritage office.

editions published after 2016

General Information

GENERAL FEATURES

	Gravel pit	Δ	Triangulation pillar
	Sand pit	Ĩ	Mast
Second Second		X	Windmill with or without sails
and a start of the	Other pit or quarry	ľ	Wind pump
000	Landfill site or slag/spoil heap	ĭ* ∤	Wind turbine
pylon pole			Building; important building
	Electricity transmission line	\boxtimes	Glasshouse
	Solar farm		Youth hostel
			Bunkhouse, camping barn or other hostel
umumumu	Slopes		Bus or coach station
+	Place of worship	贫丸	Lighthouse; disused lighthouse
Current or former place of worship;		\land	Beacon
± *	with tower with spire, minaret or dome		* Symbol being replaced on new editions published after 2016

ABBREVIATIONS See we

BP	Boundary post	MP; MS	Milepost; Milestone
BS	Boundary stone	Mon	Monument
CG	Cattle grid	PO	Post office
CH	Clubhouse	Pol Sta	Police station
F Sta	Fire Station	Resr	Reservoir
FB	Footbridge	Sch	School
Ind Est	Industrial Estate	TH	Town hall
Liby	Library	NTL	Normal tidal limit
Mkt	Market	Wks	Works
Meml	Memorial	∘W; Spr	Well; spring

BOUNDARIES

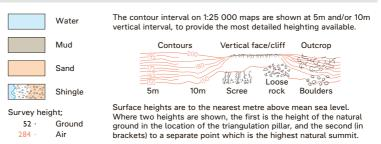
- + - +	National		Civil Parish (CP); England or Community (C); Wales
_ · _ · _ ·	County; England		National Park boundary
	Unitary Authority (UA), London Borough (LB), Metropolitan District (Met Dist) or District		
	(Scotland & Wales are solely Unitary Authorities)		

ARCHAEOLOGICAL AND HISTORICAL INFORMATION

৵	Site of antiquity	VILLA	Roman	*	Visible earthwork
» 1066	Site of battle (with date)	Castle	Non-Roman		

Information sourced from Historic England, Historic Environment Scotland and the Royal Commission on the Ancient and Historical Monuments of Wales.

HEIGHTS AND NATURAL FEATURES



VEGETATION		Limits of vegetation are defined by positioning of symbols		
	** ** * **	Coniferous trees	00- 00- 00-	Scrub
	ф. ф.	Non-coniferous trees	ണ്ട് ന സ്റ്റർ	Bracken, heath or rough grassland
	Har Har Har Har	Coppice		Marsh, reeds or saltings
e	، ۵، ۹، ۹، ۹	Orchard		

Tourist & Leisure Information

‡ Symbol being replaced on new editions published after 2016

* Symbol no longer shown on new editions published after 2016

亩	Art gallery (notable / important)	M	Museum
۹	Boat hire	*	National Trust
\$	b [‡] Boat trips	1	Nature reserve
A	Building of historic interest		Other tourist feature
E	Cadw	Ρ	Parking
Ă	Camp site	P&R	Park and ride, all year
Æ	Camping and caravan site	P&R	Park and ride, seasonal
,	Caravan site	6 66 *	Phone; public, emergency, roadside assistance
	Castle or fort	X	Picnic site
+	Cathedral or abbey		Preserved railway
ĬĬ	Country park	_	Public house(s)
R	Craft centre	P	C [‡] Public toilets
679	Cycle hire	$\langle $	Recreation, leisure or sports centre
র্ক্ষ	Cycle trail	1	Slipway
#	English Heritage	2	Theme or pleasure park
ð	Fishing		Viewpoint
4	Forestry Commission visitor centre	V	Visitor centre
**	Garden or arboretum	•	Walks or trails
	Golf course or links	▲ [‡]	Water activities
<u>₩</u>	Heritage centre	<u>S</u>	Water activities (board)
$\overline{\mathbf{a}}$	Historic Scotland	<u>i</u>	Water activities (paddle)
U	Horse riding	3	Water activities (powered)
i	Information centre		Water activities (sailing)
i	Information centre, seasonal		Watersports centre (multi-activity)
	Mountain bike trail	\bigcirc	World Heritage site / area

UNIQUE SYMBOLS

HADRIAN'S WALL



Roman site

NORFOLK BROADS





Moorings (free)

EASTBOURNE & BEACHY HEAD



Point of access to the foreshore

Electric boat charging point

ISLES OF SCILLY WILDLIFE TRUST



Closed

Always open

Limited opening

MINISTRY OF DEFENCE (MOD) AREA - Purbeck & South Dorset



Range walk starting point

🗕 💻 💻 Range walks



Restricted access to the public within Firing Ranges. Contact MOD for Range Live Firing and Access information: gov.uk/guidance/public-access-to-military-areas