

FREEHOLD, NJ

MARKET PROFILE 2016



PROPERTY TYPE: Super-regional

TOTAL SQUARE FEET: 1,669,000

MAJOR RETAILERS:

Nordstrom, Macy's, The Apple Store, Primark, Lord & Taylor, JCPenney, Sears, Dick's Sporting Goods, L.L. Bean, ULTA Beauty, Arhaus

RESTAURANTS & ENTERTAINMENT:

The Cheesecake Factory, AMC Theatres, P.F. Chang's China Bistro, BRIO Tuscan Grille, Ruby Tuesday, Bobby's Burger Palace, Qdoba Mexican Grill, Nordstrom Café

> FOOD COURT: 14 units BUILT / RENOVATED: 1990 / 2007

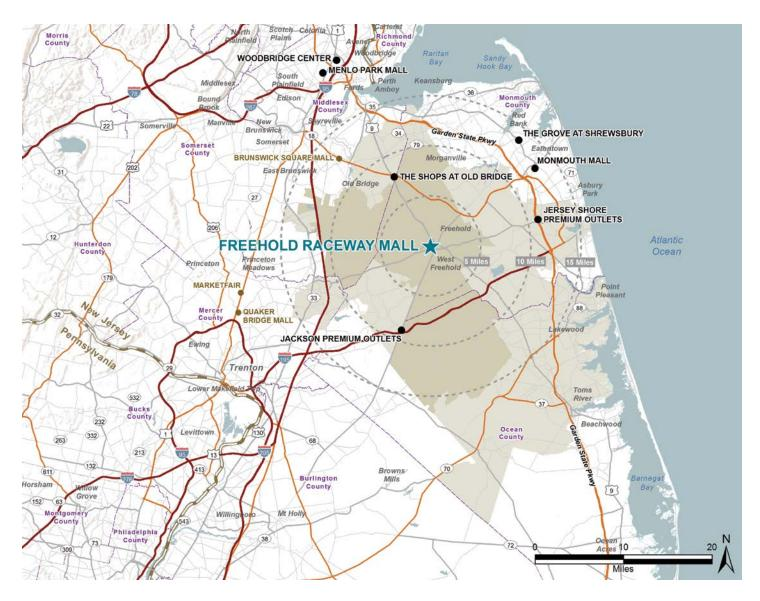
FOR INFORMATION: 315-410-6270 Macerich.com



DEMOGRAPHIC SUMMARY

POPULATION	PRIMARY TF	PRIMARY TRADE AREA TOTAL TRADE AREA		DE AREA	NEW YORK-NEWARK-JERSEY CITY, NY-NJ-PA [MSA]		
2015 Total Population	243,472		842,057		19,986,850		
2020 Total Population	248,677		855,342		20,524,783		
2015-2020 Population Growth	2.1%		1.6%		2.7%		
HOUSEHOLDS							
2015 Total Households	87,433		311,739		7,321,351		
2020 Total Households	89,407		315,987		7,529,783		
2015-2020 Household Growth	2.3%		1.4%		2.8%		
INCOME							
Average Household Income	\$121,735		\$97,819		\$96,321		
Median Household Income	\$91,839		\$71,462		\$65,897		
Per Capita Income	\$43,924		\$36,405		\$35,577		
HOUSEHOLD INCOME RANGES							
\$50,000 +	63,963	73.2%	195,775	62.8%	4,447,726	60.8%	
\$75,000 +	52,411	59.9%	151,135	48.5%	3,341,217	45.6%	
\$100,000 +	40,506	46.3%	109,582	35.2%	2,462,980	33.6%	
\$150,000 +	24,341	27.8%	58,641	18.8%	1,334,641	18.2%	
AGE							
Median Age	44.2		42.6		38.4		
EDUCATION/OCCUPATION LEVELS							
Bachelor's Degree Plus	72,633	42.4%	203,083	34.7%	5,193,831	37.8%	
White Collar	84,430	72.3%	259,869	67.0%	6,222,277	64.4%	
RACE/ETHNICITY							
White	198,712	81.6%	692,129	82.2%	11,578,729	57.9%	
Black	11,154	4.6%	48,861	5.8%	3,486,160	17.4%	
American Indian	332	0.1%	1,669	0.2%	98,115	0.5%	
Asian	23,354	9.6%	56,040	6.7%	2,137,883	10.7%	
Pacific Islander	52	0.0%	249	0.0%	9,727	0.0%	
Other Race	9,868	4.1%	43,109	5.1%	2,676,237	13.4%	
Hispanic or Latino	22,849	9.4%	90,190	10.7%	4,855,364	24.3%	
Not Hispanic or Latino	220,623	90.6%	751,867	89.3%	15,131,486	75.7%	
DAYTIME EMPLOYMENT							
Total Businesses	10,244		36,095		867,418		
Total Employees	116,532		373,784		10,107,397		

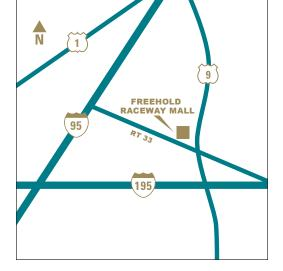
TRADE AREA MAP



LEGEND

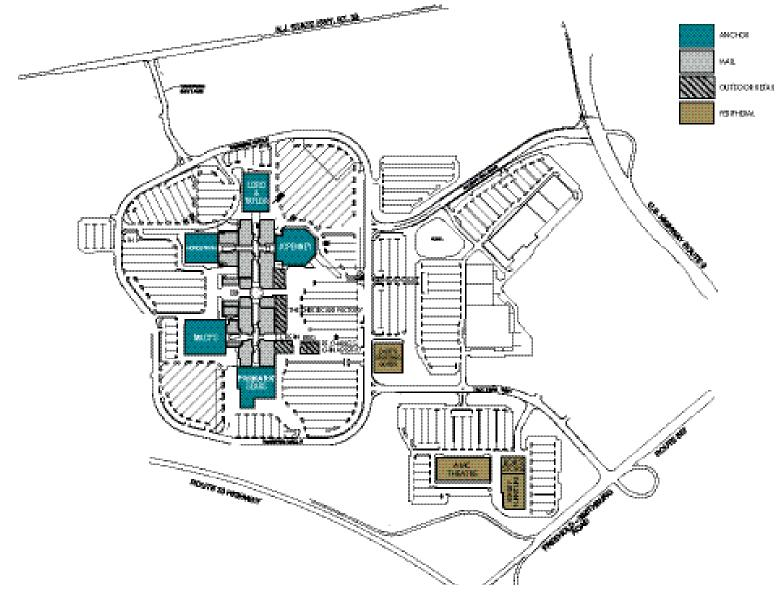
- ★ FREEHOLD RACEWAY MALL
- PRIMARY TRADE AREA
- SECONDARY TRADE AREA N
- COMPETITIVE CENTERS
- OTHER CENTERS







SITE PLAN



- Freehold Raceway Mall is the dominant super-regional shopping center in Central New Jersey (Monmouth County). With a trade area that caters to 842,057 people, the shopping center serves households that call New Jersey, as well as New York, home. According to data from the U.S. Census Bureau, Monmouth County is one of five New Jersey counties which have some of the largest concentrations of wealth in the United States, as defined by the percentage of households with an income of \$200,000 or more. This further solidifies the buying power that exists in the Freehold Raceway Mall community.
- The shopping center offers a dynamic mix of department stores that includes Nordstrom, Macy's, Lord & Taylor, JCPenney, Primark and Sears, as well as specialty retailers Pandora, Apple, Lucky Brand, Vera Bradley, Lush, Arhaus, Disney, Microsoft, J.Crew, Lego and Sephora, and new retailers Michael Kors, lululemon, bebe, Uniqlo, David's Tea and Kicks USA. Freehold Raceway Mall has more than 200 retailers and eateries, reinforcing the center's role as a premier shopping destination.
- In recent years, Freehold Raceway Mall expanded to offer patrons an outdoor shopping/dining experience.
 L.L. Bean opened a two-level store joining P.F. Chang's China Bistro, Brio Tuscan Grille, Jared the Galleria of Jewelry, The Cheesecake Factory, Bobby's Burger Palace, Sleep Number by Select Comfort, White House | Black Market, Chico's, Qdoba Mexican Grill, Liberty Travel and Arhaus Furniture in creating a well-rounded outdoor shopping/dining hub.

MARKET INFORMATION

MA	JOR EMPLOYERS	YEARLY SALES			
		EMPLOYEE COUNT	MONTH	SALES %	
1	MERIDIAN HEALTH SYSTEM	10,197	JAN	6.6%	
2	ST. BARNABAS HEALTHCARE	7,200	FEB	6.4%	
3	AT&T	4,100	MAR	7.7%	
4	SAKER SHOPRITE	3,186	APR	7.0%	
5	SIX FLAGS GREAT ADVENTURE	3,000	MAY	7.4%	
6	AIR SAFETY EQUIPMENT	2,669	JUN	8.3%	
7	NAVAL ENGINEERING STATION	2,400	JULY	7.7%	
8	MONMOUTH MEDICAL CENTER	2,100	AUG	8.6%	
9	COMMVAULT	1,973	SEPT	8.2%	
10	VNA	1,700	OCT	7.3%	
11	HOVNANIAN ENTERPRISES	1,629	NOV	9.1%	
12	COUNTY OF MONMOUTH	1,375	DEC	15.7%	
13	MONMOUTH UNIVERSITY	1,375	·		
14	CENTRA STATE HEALTHCARE SYSTEM	1,258			
15	VONAGE	1,258			

HOUSING								
NEW HOUSING PERMITS - SINGLE & MULTI FAMILY	2007	2008	2009	2010	2011	2012	2013	2014
MONMOUTH COUNTY	2,054	1,526	964	915	864	1,034	1,663	1,480
OCEAN COUNTY	2,160	1,527	902	1,325	933	1,125	2,171	2,753
MIDDLESEX COUNTY	1,597	1,020	1,018	1,568	1,225	1,307	1,652	1,898
MERCER COUNTY	700	625	269	655	400	444	964	368

SCHOOLS

MONMOUTH COUNTY PUBLIC SCHOOLS OCEAN COUNTY PUBLIC SCHOOLS MONMOUTH COUNTY PRIVATE SCHOOLS OCEAN COUNTY PRIVATE SCHOOLS	NUMBER OF SCHOOLS 190 114 150 105	NUMBER OF STUDENTS 104,478 71,985 14,381 19,305	
COLLEGE/UNIVERSITY	LOCATION	STUDENT POPULATION	
RUTGERS UNIVERSITY	NEW BRUNSWICK	40,720	
BROOKDALE COMMUNITY COLLEGE	LINCROFT/FREEHOLD	15,783	
OCEAN COUNTY COLLEGE	TOMS RIVER	10,367	
GEORGIAN COURT UNIVERSITY	LAKEWOOD	2,885	
MONMOUTH UNIVERSITY	WEST LONG BRANCH	6,395	
RIDER UNIVERSITY	LAWRENCE TWP	5,776	
THE COLLEGE OF NJ	EWING TWP	7,115	



OWNED OTHER **PRIMARK/SE**

JCPENNE

c

NORDSTROM

LORD & TAYLOR