

JAPAN COAST GUARD

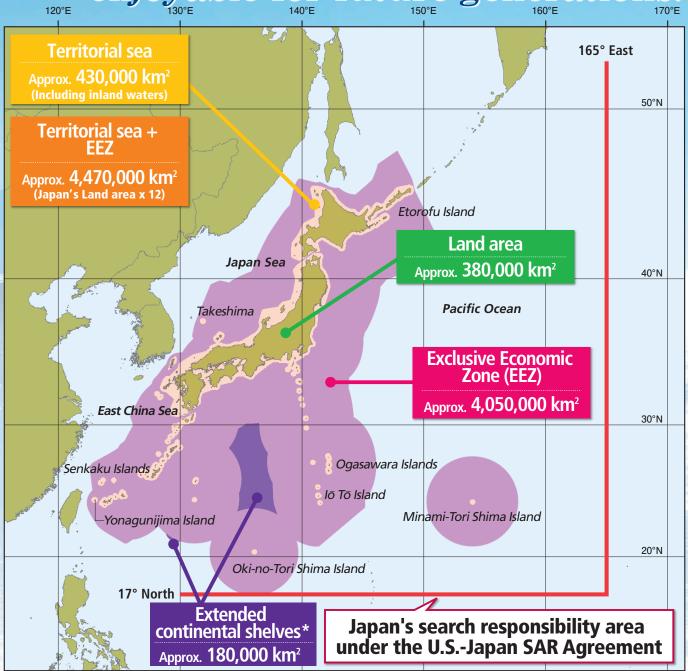


JAPAN'COAST GUARD

Justice and Humanity



JCG - Keeping the oceans safe and enjoyable for future generations!



*Areas of the sea as defined in Article 2 (2) of the Exclusive Economic Zone and Continental Shelf Act.
For illustration purposes, this map also shows geographical intermediate lines in waters in which borders with neighboring countries have yet to be demarcated.

Despite ranking only 61st in the world in terms of land area (380,000 km²), Japan's territorial waters and exclusive economic zone combined are 12 times larger (4,470,000 km²) than its land area.

In December 1986, the Agreement between the Government of the United States of America and the Government of Japan on Maritime Search and Rescue (U.S.-Japan SAR Agreement) was concluded, under which Japan is responsible for coordinating search and rescue activities in the vast expanse of ocean that extends northward from 17° North and westward from 165° East.

Surrounded on all sides by wide expanses of ocean, Japan is a maritime nation that enjoys the benefits of the sea in the forms of maritime trade and fishing. However, these waters are also plagued by various problems, including maritime accidents, marine crime such as smuggling and illegal migration, and international disputes over the sovereignty of territorial possessions and maritime resources.

Since its establishment in May 1948, the Japan Coast Guard (JCG) has been engaged night and day in a variety of activities, including criminal investigations, maritime security operations, search and rescue work, marine environment preservation, disaster mitigation, oceanographic research, and maritime safety operations, and also working to strengthen collaboration and cooperation with other countries, all so that the people of Japan can use and enjoy the various blessings of the ocean environment.

Contents

Organizational Structure



Vessels and Craft/Aircraft



- Vessels and Craft
- Aircraft

Topics



- 70th Anniversary of the Japan Coast Guard
- Ministerial Council on the Strengthening of the Coast Guard System

Guarding Territorial Waters and the EEZ



- The JCG's Guard of Territorial Waters
- Response in waters near the Senkaku Islands
- Response to Unlawful Acts by Foreign Oceanographic Research Vessels

Connecting the Seas



- Coast Guard Global Summit
- Establishment of the Marine Safety and Security Policy Program
- Maintaining Safety and Security in the Seas around Japan
- Maintaining Sea Lane Safety and Security
- Participation in International Organizations

Maintaining Maritime Order



- Present State of Maritime Crime
- Countermeasures against Domestic Poaching
- Countermeasures Against Illegal Operations, etc. by Foreign Fishing Vessels
- Countermeasures against Smuggling and Illegal **Immigration**
- Ensuring the Security at sea
- Responses to drifting/drifted ashore wooden boats
- Terrorism Countermeasures
- Piracy Countermeasures
- Responses to Suspicious Vessels / Spy Ships

Saving Lives



- Marine Rescue
- Enhancing / Strengthening the Emergency Rescue System
- Gathering Information on Marine Accidents
- Cooperation with Other Organizations

Protecting the Marine Environment



- Marine Environment Preservation Programs
- Countermeasures against Marine **Environmental Crime**

Preparing for Disasters



- Accident / Disaster Countermeasures
- Natural Disaster Countermeasures
- Improvement of Information Service against Disaster

Exploring the Ocean



- Exploring Seafloor Topography
- Exploring Structure under the Seafloor
- Exploring Crustal Motion
- Exploring the Ocean Currents
- Exploring Seawater and Seafloor Sediment Components
- Provision of Marine Information

Creating a Maritime Safety System



- Safety Measures for Each Sea Area
- Activities for Prevention of the Marine Accident
- Types and Management of Aids to Navigation

Become a JCG Officer!



- Coast Guard Academy
- Coast Guard School
- Student Life
- National Public Servant Main Career Track Recruitment (Technical Staff)
- Female JCG Officers Taking an Active Role in Various Workplaces
- Diverse Career Advancement Paths

Uniforms / Rank Insignia



Information





Organizational Structure

With its headquarters in Tōkyō, the JCG has divided the nation into 11 regions to facilitate its coast guard operations. Each region has a Regional Coast Guard Headquarters under which there are various Coast Guard Offices, Coast Guard Air Stations, Coast Guard Stations, Traffic Advisory Service Centers, Air Stations, and Hydrographic Observatories.

Organization As of April 1, 2018 Commandant **Vice Commandant** Vice Commandant for Operations **Internal Departments** Administration Department Coast Guard Research Center **Equipment and Technology Department** Guard and Rescue Department Hydrographic and Oceanographic Department Maritime Traffic Department Adoministrative Inspector General **Attached Institutes** Coast Guard Academy (Kure) Coast Guard School (Maizuru) Moji Branch (Kitakyushu) Miyagi Branch (Iwanuma) **Regional Organizations** Regional Coast Guard HQs (1st - 11th) **Internal Departments** -Administration Department -Finance and Supply Department (excluding 4th, 8th, 9th, and 10th HQs) -Ship Technology Department (excluding 2nd, 4th, 9th, 10th, and 11th HQs) -Guard and Rescue Department -Hydrographic and Oceanographic Department (excluding 11th HQ) -Maritime Traffic Department (excluding 11th HQ) Offices of Regional Coast Guard HQs Coast Guard Air Stations 2 -Coast Guard Stations61 -Vessel Traffic Service Centers 7 -Air Stations...... 12 -Transnational Organized Crime Strike Force Station 1 -Special Security Station 1 -Special Rescue Station...... 1 -National Strike Team Station 1

-Hydrographic Observatory 1

Fleet Strength

As of April 1, 2018

Vessels and Craft

Patrol vessels	134
Patrol craft	238
Special guard and rescue craft.	63
Hydrographic survey vessels	
Lighthouse service vessels	
Training boats	3
ŭ	Total : 457
Aircraft	
Airplanes	31
Helicopters	52
·	Total: 83
Aids to Navigation	
Visual aids to navigation	5,147
Radio aids to navigation	63
Other aids to navigation	
G	Total : 5,251

Budget and Personnel

Budget	211,231 million yen
	(the beginning of the fiscal year 2018)
Personne	
	(the end of the fiscal year 2018)



Vessels and Craft/Aircraft

Vessels and Craft



Yashima, PLH-type vessel (two-helicopters carrying capacity)



Izu, PL-type vessel (3,500 tons)



Kurikoma, PL-type vessel (1,000 tons)



Yonakuni, PL-type vessel (1,000 tons)



Akitsushima, PLH-type vessel (two-helicopters carrying capacity)



Sōya, PLH-type vessel (one-helicopter carrying capacity)



Hida, PL-type vessel (2,000 tons)



Suzuka, PL-type vessel (1,000 tons)



Wakasa, PL-type vessel (1,000 tons)



lyo, PM-type vessel (500 tons)



Natsui, PM-type vessel (350 tons)



Kaimon, PS-type special high-speed patrol vessel



Sanrei, PS-type vessel (180 tons)



Shigira, PS-type vessel (180 tons)



Hiryū, FL-type firefighting vessel



Nachi, PC-type craft (35 meters)



Nagozuki, PC-type craft (30 meters)



Satsukaze, CL-type craft (20 meters)



Katsuren, radioactivitymonitoring Boat



Shōyō, HL-type hydrographic survey vessel



Kōun, LM-type light-house service vessel (23 meters)

PLH-type	(Patrol vessel Large with Helicopter) 14				
PL-type	(Patrol vessel Large)				
PM-type	(Patrol vessel Medium)				
PS-type	(Patrol vessel Small)				
FL-type	(Fire fighting boat Large)1				
Patrol Cra	ft				
PC-type	(Patrol Craft)				
CL-type	(Craft Large)				
	Patrol Vessels / Craft Total : 372				
Special Guard and Rescue Craft 63 Radioactivity-Monitoring Boats 3 Guard Craft 2 Surveillance Service Boats 58					
Surveillair	ce service boats				
Hydrograp	hic Survey Vessels 13				
HL-type	(Hydrographic survey vessel Large)5				
HS-type	(Hydrographic survey vessel Small)8				
Lighthouse	e Tenders 6				
LM-type	(Lighthouse service vessel Medium)3				
LS-type	(Lighthouse service vessel Small)3				
Training Boats					
Total number of vessels and craft					

457 As of April 1, 2018

Aircraft



Umiwashi, Gulfstream V airplane



Churawashi, Falcon 900 airplane



Mihowashi, Bombardier 300 airplane



Hayabusa, Saab 340 airplane



Umikamome, Beechcraft 350 airplane



Amatsubame, Cessna 172 airplane

Compass Mark

The stylized symbol of a compass, which serves as an aid for safe navigation, is featured on the official flag of the JCG, the guardians of maritime safety.



S-Mark

Painted in blue on JCG patrol vessels, aircraft, and the like, this stylized letter "S" is the symbol of the JCG. The S-mark embodies the JCG's missions of security, search and rescue, safety, and surveying, as well as its key ideals of speed, smartness, smiles, and service.





Mimizuku, Super Puma 225 helicopter



Raichō, Agusta 139 helicopter



Shimafukurō, Sikorsky 76C helicopter



Ōruri, Bell 206 helicopter



Wakawashi, Super Puma 332 helicopter



Shimawashi, Sikorsky 76D helicopter



Isetaka, Bell 412 helicopter

	Airplanes 31 Helicopters	52			
	Gulfstream V 2 Super Puma	2255			
	Falcon 900 2 Super Puma	3323			
	Bombardier 300 9 Agusta 139	18			
	Saab 340 4 Sikorsky 760	33			
	Beechcraft 350 9 Sikorsky 76E) 11			
	Cessna 172 5 Bell 412	5			
	Bell 206	3			
	Bell 505	4			
Airplanes and Helicopters Total: 83					
	As of April 1, 2018				

Topics

70th Anniversary of the Japan Coast Guard

The Japan Coast Guard Act was enforced on May 1, 1948. In May 2018, we celebrate the 70th anniversary of the foundation of Japan's coast guard system. Over the past 70 years, the role of the JCG has significantly expanded, and its organizational structure and equipment such as vessels and aircraft have undergone major changes.

Based on the foundation with the history of 70 years, the JCG will continue to fully engage in coast guard duties in order to protect the safety and security of people in Japan.



Takeo Ōkubo First commandant of JCG flag up in May 12, 1948

Logo mark design image

The text of "70th" represents the image of the JCG leading maritime safety, not only in Japan but also all around the world. At the same time, it shows the image of the JCG preserving world order, with a world map in the background.

The compass placed at the top represents a star leading the world to safety. There are three plum flowers and a map of Japan in the circle representing the "0 (zero)" of the "70th." Plum trees bloom no matter



70th Anniversary of the Japan Coast Guard

how harsh the conditions they are in, and their fruit enriches people's body.

This design gives the image of the JCG continue to fully engage, based on the foundation of 70 years's spirit of "Justice and Humanity."

Ministerial Council on the Strengthening of the Coast Guard System

The second" Ministerial Council on the Strengthening of the Coast Guard System" was held on December 18, 2017, following its first meeting in December 2016. In this meeting, the ministers agreed to continue the Strengthening of the Coast Guard System, in accordance with the "Policy on the Strengthening of the Coast Guard System", which was approved at the first meeting.

- Strengthening of the security system of the territorial sea around the Senkaku Islands and the improvement of systems to respond to simultaneous occurrences of large-scale incidents (cases)
- Strengthening of the maritime monitoring systems capable of monitoring the vast sea area around Japan
- Strengthening of the response system for important cases such as countermeasures against terrorism and security of the territorial sea in the remote islands and in areas of ocean far from the land
- Strengthening of the marine research system to protect our marine interests
- Improvement of the infrastructure such as training human resources to support the above systems



The first Ministerial Council on the Strengthening of the Coast Guard System (December, 2016)



The second Ministerial Council on the Strengthening of the Coast Guard System (December, 2017)

Guarding Territorial Waters and the EEZ

The JCG's Guard of Territorial Waters

In strict compliance with international laws and regulations, the JCG conducts day-and-night surveillance of official vessels, oceanographic research vessels, and vessels carrying foreign activists seeking to stake territorial claims, etc.

Response in waters near the Senkaku Islands

Located in the southwestern area of the East China Sea, the Senkaku Islands are a part of Ishigaki City, Okinawa Prefecture, and include Uotsuri Island, Kitakojima Island, Minamikojima Island, Kuba Island, Taisho Island, Okinokitaiwa Island, Okinominamiiwa Island, and Tobise Island.

In the seas surrounding the Senkaku Islands, there have been cases in which official vessels from China and Taiwan have intruded into Japan's territorial waters, and activists from those countries have sought to stake territorial claims there. In recent years, with the exception of stormy days, official vessels from China have navigated within Japan's contiguous zone on an almost daily basis and intruded into the territorial waters surrounding the Senkaku Islands. In August 2016, as Chinese fishing boats operated within Japan's contiguous zone around the Senkaku Islands, official vessels from China seemed to be pulled along with the fishing boats and thereby repeatedly intruded into Japan's territorial waters.

In accordance with the relevant international and domestic laws, the JCG dispatches patrol vessels/craft and aircraft to those waters to take any and all necessary measures, such as giving warnings, demanding departure, and exercising other forms of control, thereby calmly and resolutely responding to these cases in the area.



Patrol vessel in the seas around the Senkaku Islands



A patrol vessel (foreground) conducting surveillance of a Chinese official vessel (background)



A patrol vessel conducting surveillance of fishing boats from China



Patrol vessels taking regulatory measures against vessels carrying activists that seek to stake territorial claims





Uotsuri Island



Taisho Island



Kuba Island



Kitakojima Island (background), Minamikojima Island (foreground)

Response to Unlawful Acts by Foreign Oceanographic Research Vessels

All foreign vessels wishing to conduct surveys in Japan's Exclusive Economic Zone (EEZ) and other areas are required to undergo the prescribed procedures in accordance with the United Nations Convention on the Law of the Sea, which include obtaining prior consent from Japan. Nonetheless, in recent years there have



A Chinese oceanographic research vessel engaging in survey activities

been cases where foreign vessels have conducted surveys and other activities without Japan's consent.

Upon detection of such activities, the JCG shares information with relevant ministries and agencies and sends cease and desist warnings and other messages from its patrol vessels/craft and aircraft.

Connecting the Seas

All of the JCG's duties are linked with other countries via the ocean and are performed in close relation to the international situation. In order to ensure maritime safety and security, it is vital to cooperate and collaborate with foreign coast guard agencies. The international activities described below are thus becoming increasingly important.

The Coast Guard Global Summit

In September 2017, the JCG and the Nippon Foundation cohosted the inaugural "Coast Guard Global Summit". Gathering the heads of coast guard agencies from 34 countries, one region, and three international organizations, the meeting was held in order that the coast guard agencies around the world, beyond the regional frameworks, can tackle global changes in environments and the resulting issues.

During the meeting, some pioneering activities in each of the following three agenda items were presented and discussed; "maritime safety and environment protection", "maritime security", and "human resource development". To overcome the challenges the world faces today, the Chairman's Summary was released with emphasis on the importance of reinforced cooperation and increased dialogue among these agencies.

Prior to the meeting, a welcome reception was hosted at the State Guesthouse, Akasaka Palace, in which Prime Minister Shinzo Abe participated.



Coast Guard Global Summit



Prime Minister Shinzo Abe giving a speech (at the welcome reception for the Coast Guard Global Summit)

Commencement ceremony



the first and second graduating class with Prime Minister Shinzo Abe

Maritime Safety and Security Policy Program

With a view toward promoting multilateral collaboration and cooperation to ensure maritime safety and security by fostering mutual understanding and exchange among Asian countries' coast guard agencies and achieving a shared recognition of the importance of reinforcing a maritime order in which the rule of law prevails, the Maritime Safety and Security Policy Program was established under the National Graduate Institute for Policy Studies and Japan Coast Guard Academy in October 2015 as the first program of its kind in the world to provide master's degree-level education on maritime safety and security policies to junior coast guard officers from the JCG and its counterparts in Asian countries. By the end of September 2017, 16 students from Japan, the Philippines, Malaysia, Indonesia, and Vietnam earned a master's degree (Policy Studies).

Going forward, the JCG will accelerate its drive to establish an international network in the coast guard field by inviting students from more countries, while at the same time constantly improving its curricula.

Maintaining Safety and Security on the Seas around Japan

Multilateral Cooperation

The heads of coast guard agencies from six countries in the North Pacific region (Japan, Canada, China, Korea, Russia, and the U.S.) meet at the North Pacific Coast Guard Forum(NPCGF) to promote mutual cooperation and collaboration designed to ensure maritime safety and security, preserve the marine environment, etc.

Following discussions at the High-Level Meeting (summit), practical approaches including Multi-lateral Multimission Exercise are promoted within the framework.

Bilateral Cooperation

The JCG conducts High-Level Meetings and joint exercises with Russia, Korea, and other countries to strengthen cooperation and collaboration in various areas, such as search and rescue, preventing marine pollution, maritime navigation safety, and maritime security, etc.



Multi-lateral Multi-mission Exercise conducted under the framework of the NPCGF (The United States)



Japan-Russia Coast Guard Summit Meeting (Russia)



The 18th North Pacific Coast Guard Forum (NPCGF) (Tokyo)



Japan-Korea Joint Search and Rescue Exercises (Shimane)

Maintaining Safety and Security on Sea Lanes

Multilateral Cooperation

The heads of Asian coast guard agencies (from 20 countries and one region in Asia, including ASEAN countries, China, Korea, India, Australia) gather at the Heads of Asian Coast Guard Agencies Meeting (HACGAM) to strengthen regional cooperation in Asia, which possesses some of the world's most important maritime traffic routes including the Straits of Malacca and Singapore.

At the meeting, discussions and cooperative activities are conducted focusing on the four common areas of issue among the member countries; namely, search and rescue, environmental protection, preventing and controlling unlawful acts at sea, and capacity building.



The 13th Heads of Asian Coast Guard Agencies Meeting (Pakistan)

Bilateral Cooperation

Following the M/V Alondra Rainbow case in 1999, the JCG has had high-level meetings and joint exercises with the Indian Coast Guard since 2000, and has been working closely with them to reinforce measures against piracy.

With regard to bilateral cooperation with coast guard agencies in Southeast Asia, the JCG has had working-level meetings with the Vietnam Coast Guard pursuant to the Memorandum of Cooperation exchanged in 2015. The JCG also exchanged the Memorandum of Cooperation with the Philippine Coast Guard (PCG) in January 2017, which is designed to reinforce cooperation and collaboration between two agencies.



Japan-India joint exercise



Japan-Vietnam Working-Level Meeting



Memorandum of Cooperation between the JCG and the PCG

Capacity Building Support for Foreign Coast Guard Agencies

Since it is extremely important that coast quard agencies in Southeast Asian countries and coastal countries near Somalia and the Gulf of Aden improve their capacity in order to ensure safety and security on sea lanes, the JCG proactively offers support by sending its patrol vessels and aircraft for joint exercises, dispatching experts, and accepting trainees from those countries.

In addition, a dedicated team that supports foreign coast guard agencies in improving their capabilities, the "Japan Coast Guard Mobile Corporation Team," started operations in October 2017. In November 2017, as its first activity, the JCGMCT was dispatched to the Philippine Coast Guard to provide on-site training and coaching.



Drainage diffusion training for oil control (Sri Lanka)



Onboard training on training vessel Kojima (Vietnam)



Support for improvement of operational capabilities at a Vessel Traffic Services Center (Indonesia)



Japan Coast Guard Mobile Cooperation Team launched

Participation in International Organizations

The JCG participates in the activities of various international organizations, including the International Maritime Organization (IMO), International Hydrographic Organization (IHO), International Association of Marine Aids to Navigation and Lighthouse Authorities (IALA), Cospas-Sarsat Council, and Regional Cooperation Agreement on Combating Piracy and Armed Robbery against Ships in Asia - Information Sharing Centre (ReCAAP-ISC). It also joins international emergency relief efforts in countries that have suffered from major damage due to natural disasters.



The First Assembly of International Hydrographic Organization (IHO)



A Disaster Relief Team dispatched to Mexico (photo by JICA)

Maintaining Maritime Order



Joint operation drills for countermeasures against terrorism in Tokyo Port

Present State of Maritime Crime

Accounted for 44% of crimes referred to the competent authorities by the JCG in 2017 were maritime law violations such as navigation by non-inspected vessels and transportation of passengers in excess of capacity. The second largest category of such crimes was fisheries law violations, such as poaching, which accounted for 34%.



A Boats and other equipment used for poaching

Countermeasures against Domestic Poaching

There is a variety of poaching cases, ranging from heinous, organized poaching using diving apparatus, to poaching for personal consumption of marine resources which are raised and managed by fishermen, using releasing and other methods.

The JCG, in cooperation with relevant agencies and fishermen, is striving to eliminate poaching through stringent surveillance and control.



Crabs confiscated from poachers

Countermeasures Against Illegal Operations, etc. by Foreign Fishing Vessels

Illegal operations and other unlawful acts by foreign fishing vessels are being carried out increasingly in malicious and ingenious ways. To combat this trend, the JCG works to coordinate and cooperate with the relevant organizations in Japan and abroad, collects and analyzes information, and conducts rigorous monitoring and surveillance activities in its efforts to assess fishery operations by foreign fishing vessels.



JCG patrol craft investigating foreign fishing vessel which carried out illegal operations on the ocean.



JCG patrol vessels repelling North Korean fishing vessels by water cannon at Japan Sea.

Countermeasures against Smuggling and Illegal Immigration

Smuggling and illegal immigration have a serious impact on public order in Japan, and international crime syndicates are involved in some of these activities.

To put a stop to such crimes at the water's edge, the JCG works together with relevant organizations both in Japan and overseas, and carries out strict monitoring and surveillance activities.



Stimulants Sized by the JCG(Stimulants smuggling case by members of Organized Crime Group (Boryokudan))



Gold seized by the JCG (Gold Smuggling case by Chinese people)

Ensuring the Security at sea

The JCG deploys patrol vessel and craft to enhance the level of security for needed, for example when foreign warships and vessels call at Japanese ports and nuclear materials are transported by sea, important international conferences or events are held in seaside areas.



JCG on the lookout during 2017 Sailing World Cup Series - Gamagori, Aichi

Responses to drifting/drifted ashore wooden boats

It has been confirmed that a number of wooden boats supposed to be from Korean Peninsula are drifting/ drifted ashore on the coastal area of the Sea of Japan in winter.

The JCG is conducting thorough patrol over the area, sharing information with local governments and relevant organizations, and ensuring immediate communication with them.

The JCG is also striving for early detection of drifting/ drifted ashore wooden boats, encouraging reports of suspicious events from fishermen and local residents.



The JCG officers holding a drifting wooden boat at sea

Terrorism Countermeasures

Since the September 11 terrorist attacks in the U.S. in 2001, countries around the world have taken coordinated actions against terrorism. Nevertheless, acts of terrorism have continued to occur frequently around the world, including cases that claimed lives of Japanese citizens in Dacca, Bangladesh, in July 2016.

The JCG is making absolutely sure that any and all terrorist attempts are checked by continuing its conventional approaches that include deployment of patrol vessels and aircraft for vigilance and surveillance activities at coastal facilities like nuclear power plants. As Tokyo will soon host the 2020 Olympic and Paralympic Games, one of the new initiatives through public-private partnership is the holding of a "Conference concerning Countermeasures against Terrorism at Sea and in Coastal Areas," which is a framework for the JCG and other public organizations and industries concerned to jointly discuss how to prevent terrorist attacks at sea and in coastal areas.



High speed maneuvers by special boarding unit



Patrol vessel and other craft guard the waters near a nuclear power plant



The holding of a "Conference concerning Countermeasures against Terrorism at sea and in Coastal Areas

Japan-Malaysia combined exercise in counter piracy activities

Piracy Countermeasures

The JCG has implemented countermeasures against piracy off the coast of Somalia, in the Gulf of Aden, and in Southeast Asian waters. Off the coast of Somalia and in the Gulf of Aden, the JCG has dispatched its officers onboard the Japan Maritime Self Defense Force destroyers deployed to the Gulf of Aden for anti-piracy operations, to conduct judicial police activities in the event of piracy incident. The JCG is committed to the appropriate implementation of the Act on Special Measures concerning the Guarding of Japanese Ships in Pirate-Infested Waters, which enables private guards with rifles to conduct such guarding.

In Southeast Asian waters, the JCG works on promoting collaboration/cooperation partnership by dispatching its patrol vessels and aircraft to the coastal countries in the region for conducting combined exercises and enhancing information exchange on anti-piracy with the coast guard agencies in those countries. In addition, the JCG actively provides capacity building assistances on law enforcement such as providing trainings towards personnel of coast guard agencies in the coastal countries in the regions mentioned above.

Responses to Suspicious Vessels / Spy Ships

The JCG maintains patrol and surveillance in the sea surrounding Japan against suspicious vessels/spy ships.

The JCG conducts exercises concerned with highperformance, high-speed patrol vessels and conducting joint exercises together with the Maritime Self-Defense Force for carrying out its mission successfully.



joint exercises together with the Maritime Self-Defense Force

Saving Lives

A mobile rescue technician saving on the scene



Marine Rescue

Accidents may occur while people are engaged in marine leisure activities. Vessels can collide, capsize, run aground, or catch fire, and swimmers can be caught in rip currents and pulled out to sea.

The JCG works to enhance sea rescue preparedness and collaboration/cooperation with private rescue organizations and other entities. When accidents do occur at sea, every effort is made to respond promptly and save lives.



A helicopter heading to a standed ship for rescue operation

Enhancing / Strengthening the Emergency Rescue System

Diver

Scuba divers are in charge of rescuing survivors from capsized or sunken ships and searching for the missing underwater.

Divers are selected from the crew of patrol vessels and craft, and undergo rigorous diving trainings before being assigned to patrol vessels or craft designated for diving operations.



Divers conducting a search in a capsized boat

Mobile Rescue Technicians (MRT)

Mobile rescue technicians will rush to the sites of marine accidents by helicopter to save victims of marine accidents.

Equipped with the necessary skills for descending from helicopters and scuba diving, roughly one half of the JCG's mobile rescue technicians are also qualified as an emergency medical technicians.

With groups of nine mobile rescue technicians deployed at nine air stations around the country, they cover most of the coastal waters of Japan together with the Special Rescue Team.



A mobile rescue technician hoisting up a survivor

Special Rescue Team (SRT)

SRT members are rescue specialists trained to cope with special maritime accidents that require advanced rescue techniques and expert knowledge, such as saving people from capsized ships or ships on fire that are carrying dangerous materials, and fighting shipboard fires.

With a total of 36 members, including emergency medical technicians, and grouped into six teams, members are on standby around the clock to promptly arrive by air at the scenes of specialized types of maritime accidents.



A member of SRT searching a survivor under the sea

Gathering Information on Marine Accidents

It is important that the JCG be notified as soon as possible when trouble occurs in areas of the ocean far from land.

For this reason, the JCG operates a maritime accident reporting radio service 24 hours a day based on the Global Maritime Distress and Safety System (GMDSS).

The JCG can be guickly reached with reports of incidents / accidents and requests for help by dialing 118 on a mobile or onboard phone.





Receiving "118" emergency calls

Cooperation with Other Organizations

In order to save many lives at the sea, it is important to maintain a collaboration and cooperation with public and private rescue organizations, including police and fire departments. To respond to marine accidents within coastal waters, in particular, the JCG attempts to enhance its collaborative and cooperative

system with private rescue organizations, such as Marine Rescue Japan. Through these attempts, JCG ensure the safety sea that there is not a single area in which rescue services are not available and rescue activities are carried out smoothly.

When a maritime accident occurs in a remote area of the ocean, the JCG conducts rescue activities through cooperation with the maritime rescue organizations of the relevant countries. In an effort to strengthen its collaborative ties, the JCG also conducts joint search and rescue exercises and other activities with maritime rescue organizations in other countries.



Japan-Korea search and rescue exercise

Medical Evacuation on the Sea

When someone on a ship gets sick or injured on the sea far away from land and require emergency medical treatment by doctor, doctors are rapidly dispatched by the JCG patrol vessels, aircraft, or other vehicles. The sick or injured individuals are then transported to the vessel,

aircraft, or other vehicle and treated by a physician en route to a hospital. This pioneering rescue system is organized by Marine Rescue Japan.

Since its launch in 1985, more than 900 people have been rescued by this service.



Collaborating with a relevant organization to transport an emergency patient

Medical Control System by the JCG

The Medical Control System of JCG guarantees the quality of first aid services provided by emergency medical technicians posted at the Special Rescue Station and other facilities from the perspectives of both medicine and management.

In order to maintain this medical control system, the JCG conducts after-the-fact reviews of emergency first aid provided by emergency medical technicians and compiles emergency first aid standards and training/education guidelines based on the findings of such reviews.



Providing first aid in a JCG helicopter

Protecting the Marine Environment



Marine environment preservation activities for the general public

Marine Environment Preservation Programs

Guidance / Education Activities on Preservation of the Marine Environment

Under the slogan, "Preserving Blue Sea for the Future," the JCG works together with local governments and volunteer organizations to conduct activities to raise awareness and provide guidance for preserving the marine environment.

The JCG's main initiatives in this area include boarding ships for instructional visits and conducting marine environment preservation seminars. Awarenessraising events are concentrated especially in June, which is Marine Environment Preservation Month.



Shipboard instructional visit on preventing spillages of oil and other substances

Marine Pollution Surveys

The JCG has been studying the various components of seawater and sediment for the sake of marine environment conservation and assessment of radiation levels. The results of these investigations are released via the Internet and other channels.

Preserving Blue Sea for the Future - JCG Drawing Competition

Children bearing the future can raise the interests in the sea and nurture the spirits to protect the marine environment by the competition that is held by cooperation of JCG and Japan Coast Guard Foundation.



Winner of the Minister of Land, Infrastructure, Transport and Tourism Award in the 18th Preserving Blue Seas for the Future – JCG Drawing Competition

Countermeasures against Marine Environmental Crime

So far there seems to be no end in sight to the illegal discharge of wastewater from businesses and oil and other substances from ships, the illegal dumping of waste and scrapped vessels, and crimes committed in attempts to avoid paying proper costs for waste disposal or equipment maintenance. These forms of these crimes are also appearing malicious, and subtle, with waste, oil, and other substances being dumped under the cover of night and ships being abandoned after their names and numbers have been removed.

To combat such crime, the JCG has collaborated with relevant organizations to build a system for sharing information on crimes affecting the marine environment, and has also stepped up its surveillance activities.



An abandoned ship being investigated



The sea contaminated by oil spills



Sampling of oil discharged from a vessel

Coast Guard Research Center

The Coast Guard Research Center conducts "research on vessels, Aids to Navigation, and commercial materials and equipment" and "analysis and testing of evidence sent from JCG offices around the country." Located on the premises of the Tachikawa Wide-Area Disaster Prevention Base (Tachikawa City, Tōkyō), the Center can serve as the JCG's disaster operation base in the event that the JCG's Kasumigaseki building has been hit by a disaster.







The National Bay Renaissance Project


In a highly closed-off area of sea surrounded by a metropolitan area, the inflow of domestic wastewater and other effluent and difficulties in exchanging water between the bay and the surrounding ocean result in many problems occurring, such as red tide and diminished sea life.


In the "Countrywide Bay Renaissance Projects," specific action plans are worked out for regenerating each of Tōkyō Bay,

Ōsaka Bay, Ise Bay, and Hiroshima Bay. Based on those plans, the Government, local governments, universities, research institutions, and private-sector companies are collaboratively promoting various policy measures, including measures for improving the environment of waters, the reduction of pollution coming from the land, and environmental monitoring.

The JCG has a responsibility to in taking measures to improve and monitor the marine environments in the bays of Tōkyō, Ōsaka, Ise, and Hiroshima.

Observations of water quality, current and wind by monitoring posts and survey vessels





Continuous observation of red tides, etc. by artificial satellites (Ise Bay)

Preparing for Disasters


Patrol vessels discharge water onto a burning ship

Accident / Disaster Countermeasures

Fires, collisions, sinking, and other accidents with vessels not only threaten lives and properties, but also have a serious impact on the natural environment and the lives of people living in the surrounding area, as oil and Hazardous and Noxious Substances spill into the water in the wake of such accidents.

While working to prevent such accidents and disasters, the JCG has positioned firefighting ships and disaster mitigation equipment around the country to enable prompt and accurate responses. This provides the JCG with a system that is always ready to be mobilized and is also useful for such tasks as predicting how oil spills will spread and drift in order to facilitate effective cleanup work.

The JCG also works toward maritime disaster prevention by conducting exercises and organizing workshops with private sector disaster prevention organizations in Japan and overseas, thereby reinforcing collaboration/ cooperation with such organizations.



Oil spill skimming drill

Natural Disaster Countermeasures

The JCG makes every effort to keep its systems in good order and to strengthen cooperative ties with relevant organizations in order to promptly and precisely carry out emergency relief operations, including rescue of disaster victims, provision of emergency transportation of personnel and relief supplies, and surveys of disaster-stricken areas, whenever natural disasters such as earthquakes, tsunami, typhoons, and volcano eruptions occur. It also compiles disaster prevention maps for public use, and is in the process of compiling a database of information acquired from its regular observations and emergency surveys of submarine volcanoes and volcanic islands.

Furthermore, to obtain the basic information necessary for predicting major earthquakes, the JCG conducts seafloor geodetic observation, topographical survey and geological investigation.



Transporting injured individuals by aircraft



Rescue operation of stranded people by aircraft



JCG officer distributing rice balls

Improvement of Information Service against Disaster

The JCG gathers "coastal area environmental protection information" that can be used, in case of oil spill, to grasp and assess an impact on the environment and minimize the damage. This information is made available on the Internet so as to be utilized by organizations involved in oil removal as well as local municipalities and private groups.

Coastal Environmental Information Service web site (CeisNet)

http://www4.kaiho.mlit.go.jp/CeisNetWebGIS/ (only available in Japanese)

For smartphones

http://www4.kaiho.mlit.go.jp/Ceisnet mobile/top.htm (only available in Japanese)





CeisNet

National Strike Team

A group of marine disaster prevention specialists, the National Strike Team provides guidance and advice on how to control oil and Hazardous and Noxious Substances that have spilled into the sea, as well as how to extinguish and prevent the spread of fires at sea. It also coordinates with the parties concerned and carries out its own cleanup measures as the situation demands.



National Strike Team

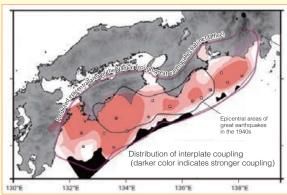


National Strike Team training operators tasked to prevent/remove oil spills

Seafloor Geodetic Observation

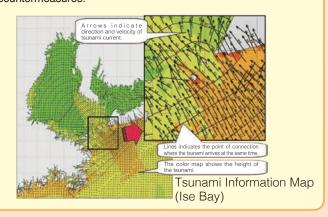
In the Pacific coast of Japan, the JCG has been continuously carrying out seafloor geodetic observation to monitor the crustal deformation due to plate motion and earthquake.

Observations until June 2015 revealed coupling condition between the continental and oceanic plates near the Nankai Trough, which is predicted to be the epicentral area of a future megathrust earthquake.



Tsunami Information Map

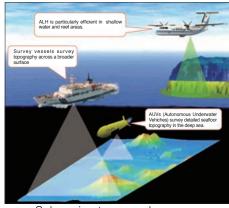
Behavior of tsunami mainly depends on bathymetric features there and seafloor displacement which accompanies the earthquake. The JCG has been conducting tsunami simulation with detailed bathymetric data and making tsunami information maps including current velocity and water height of tsunami. The tsunami information maps are designed for mariners and Port Authorities to implement tsunami disaster-prevention countermeasures.



Exploring the Ocean

Exploring Seafloor Topography

To ensure safe navigation of vessels with varying sizes, the JCG measures the precise depth of seafloor and utilizes it to update nautical charts. These topographic data are also used as the basic information to extend the continental shelf, to make investigations concerning earthquakes, to conduct simulations of tsunami propagation, and to develop marine resources. For example, investigations by the JCG discovered a distinctive geographical



Submarine topography survey

feature of hydrothermal mineral deposits. Such findings in seafloor topography have made significant contributions to the exploration and development of seabed resources. Precise investigations of shoreline are made to determine and record the locations of low-water line (the borders between land and sea at nearly lowest low-water) on nautical charts, which are used as baselines to decide territorial waters.

Using sonar

Water depth is measured by transmitting sound from survey vessels to the seafloor. Using a sonar called Multi-Beam Echo Sounder, we investigate seafloor topography efficiently and precisely.

Using laser beams

Airborne Laser Hydrography (ALH) uses laser beams transmitted from aircraft that are reflected from the sea bottom to determine water depth.

ALH is particularly efficient in difficult-to-measure shallow waters and reef areas, and is capable of collecting more than 10,000 points of bathymetric data per second.

Exploring Structure under the Seafloor

The geological structure provides important information on earthquake and tsunami occurrence. Data on crustal rock types and thicknesses from the seafloor to the mantle are fundamental to claiming extension of the continental shelf limits in conformity with UNCLOS.

Crustal structure survey

Using reflected waves

Seismic signals reflected from the boundaries between crustal layers give basic data for the mapping sediment and fault distribution below the seafloor. An air-gun array as a controlled seismic source and a hydrophone streamer cable with a length of 3 km as a receiver are used in this exploration. Both the air-gun array and streamer cable are towed from the vessel.

Using refracted waves

Ocean bottom seismograph (OBS)s also record seismic waves generated by the air-gun array. Especially, OBSs can record very small refracted signals propagated in the deeper structure bellow the seafloor. Because each crustal rock has an individual seismic wave speed, the rock types composing the crust are inferred from the analysis of the refracted waves.

Exploring Crustal Motion

To determine the global position of Japan and monitor the crustal deformation due to the plate motion, the JCG has continuously performed the geodetic observations.

Using laser pulses

The JCG has been carrying out Satellite Laser Ranging (SLR) observation at the Shimosato Hydrographic Observatory in Wakayama Prefecture since 1982. We determine the

precise position of Japan

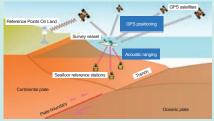
on the earth by measuring round-trip travel times of laser pulses between geodetic satellites and the station.

Satellite laser ranging observation

Using acoustic waves

The JCG has been carrying out seafloor geodetic observation with the GPS-acoustic combination technique to monitor crustal movements on the seafloor around Japan, where large earthquakes have repeatedly occurred.

Our results on the observation Referen provide the valuable information to estimate the amount of accumulated strain on the plate boundary.



Observation of ocean crust movements

Exploring the Ocean Currents

Ocean currents (such as the Kuroshio Current) and seawater flows (such as tidal currents), which vary from hour to hour due to the flow and ebb of tides, have strong impacts on the safety and cost effectiveness of vessel operations. In the event of a marine accident, accurately understanding the direction of seawater flow is very important for predicting the movements of missing persons, floating materials, and oil spills.

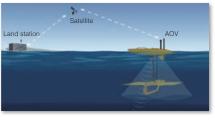
Using sonar

To observe the movement of seawater flows, JCG boats and buoys are mounted with an ultrasonic flow meter designed to measure the direction and velocity of the flows by emitting an ultrasonic wave into the seawater and detecting reflected waves.

Using AOV

The Autonomous Ocean Vehicle (AOV) uses wave power to propel itself and is capable of performing long-term unmanned observation. The AOV gathers marine information, such as ocean and tidal currents, wind velocity, wave height, and water temperature, on a real-time basis to add to oceanographic data on the sea areas surrounding Japan.

Real-time gathering of oceanographic information



Mobile web site for oceanic conditions / rapid currents

http://www1.kaiho.mlit.go.jp/KANKYO/ KAIYO/gboc/keitai/index.html



Exploring Seawater and Seafloor Sediment Components

Seawater and marine surface sediment contain substances generated as a result of human activities. In order to design countermeasures against marine pollution, it is thus important to continuously measure the amounts of such substances in nature and observe how much they increase due to human activities.

Sampling water

In order to determine a minute amount of chemical substances contained in the ocean, seawater is sampled from various depths in varying quantities between 10 and 100 liters to conduct precision chemical analysis of various substances. To analyze radioactive substances, the quantities of elements that have been produced as a result of radioactive decay are also measured.

Sampling mud

To conduct analysis similar to that of seawater, sand and mud are carefully sampled from the seafloor sediment so as not to damage the strata.



Sampling water



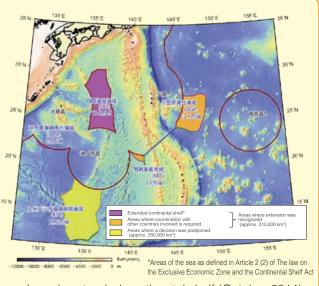
Sampling mud

Continental Shelf

The United Nations Convention on the Law of the Sea defines continental shelves as areas in which coastal states have the right to develop seabed resources, extending to a distance of 200 nautical miles from the coast. Even if areas lie beyond 200 nautical miles, such areas may be regarded as a part of the continental shelf so long as the submarine topography and geology are deemed to be a natural prolongation of the country's land territory.

Over a 25-year period from 1983, the JCG conducted precise investigations of submarine topography, geology, and other parameters to define Japan's extended continental shelf. This project eventually involved multiorganizational efforts under the total coordination by the Cabinet Secretariat in 2003. Based on the survey findings, in 2008 Japan submitted the information on the limits of its continental shelf that extended beyond 200 nautical miles to the United Nations for recognition. In 2012, the United Nations recommended an extension of the Japan's continental shelf area by approximately 310,000 km², which is equivalent to 80% of the country's land area.

In October 2014, an ordinance to extend Japan's continental shelf outside its exclusive economic zone was effected.



Provision of Marine Information

Provision of Information for safe navigation

Based on surveys of coastlines, sounding, tidal currents, and tides, the JCG compiles and provides nautical charts and publications (e.g., sailing directions and tide tables).

Notices to Mariners / Navigational Warnings

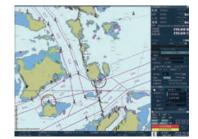
The JCG publishes safety information as Notices to Mariners to keep their nautical charts and other nautical

publications updated, and also broadcasts urgent safety-related messages concerning to such as the existence of drifting hazards as Navigational Warnings.

The JCG also provides visual information of MSI (Maritime Safety Information) with mariners on the web.

■ Visual Data website

http://www1.kaiho.mlit.go.jp/TUHO/vpage/visualpage.html



Electronic navigational chart (Western Part of Bisan-Seto)



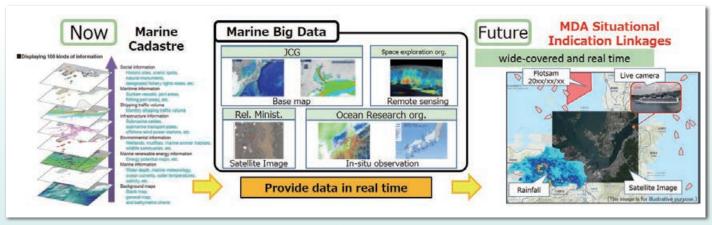
Nautical chart (Western Part of Bisan-Seto)



Marine Cadastre · MDA Situational Indication Linkages

Under the overall coordination of the Headquarters for Ocean Policy of Japan, the Marine Cadastre is an online service that allows users to choose from various kinds of oceanographic information and data provided by Japan's Ministries, and display them on the screen in layers based on their needs.

In addition, as a part of the initiatives for Japan's capability improvements in Maritime Domain Awareness (MDA), MDA Situational Indication Linkages has been developing to provide wide-covered and real time marine big data, which are not included in the Marine Cadastre, with aiming to start its operation in 2019.



Marine Cadastre • MDA Situational Indication Linkages

Marine Cadastre web site

http://www.kaiyoudaichou.go.jp/



Marine Information Clearing House

As part of efforts of general policy to integrate marine information, the JCG operates the Marine Information Clearing House (a.k.a.Marine Page). The Marine Page contains location information, including overviews and methods for obtaining them, of a variety of marine information and data held by each marine organization in Japan.

Marine Information Clearing House

http://www.mich.go.jp/



Creating a Maritime Safety System



Kasayamahana Lighthouse in Nagasaki

Activities for Prevention of the Marine Accident

Marine Safety Promotion Campaigns

Many marine accidents are attributable to the carelessness of the victims, such as vessel collision and grounding accidents caused by insufficient surveillance and inappropriate ship handling, and drowning is the result of making light of a downturn in weather and hydrographic conditions.

The JCG is taking the following activities to prevent these marine accidents:

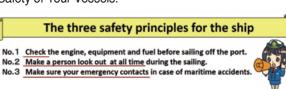
Specific activities

In a bid to prevent marine accidents, the JCG is analyzing daily marine accident data. At the end of each fiscal year, the JCG summarizes the status of marine accidents and preventive measures to be taken, etc. and publicizes them on its homepage, as the "Status of and Measures against Marine Accidents."

In addition, the JCG shares the status of marine leisure-related accidents and safety

measures with concerned private bodies utilizing their network. The JCG is also involved in community-based activities in collaboration with private volunteers like marine safety coaches and life savers.

To raise safety awareness among small vessel operators about "Protect Your Own Safety by Yourself," the JCG prepared new rules called, "Three Rules for the Safety of Your Vessels."



The three safety principles for the ship



The current status and countermeasures against maritime accidents



Boarding a boat for instructional visit



Marine safety class



Raising awareness among fishers

Marine Safety Information (Maritime Information and Communication System)

Aiming to prevent marine accidents, and for the benefit of the operators of pleasure boats, fishing boats, etc., and marine leisure fans enjoying sea bathing, fishing, etc., the JCG provides the following information as "Maritime Safety Information": a) the status of local weather and hydrographic conditions observed at lighthouses and other facilities all around the country, including wind direction, wind velocity, and wave height, b) weather warnings and advisories announced by the Japan Meteorological Agency, c) emergency information relating to missile launches, evacuation calls, etc., d) marine safety information such as the status of ongoing offshore construction and events, etc., and e) live videos in which sea conditions can be understood.



The "Maritime Safety Information" is available on PCs, smartphones, and other handheld devices. This site is handy, particularly on the Web site for smartphones. Based on GPS information, the status of weather and hydrographic conditions, emergency information, and other information near the present location can be displayed on a map screen on a smartphone. Regardless of the location, the user can easily access to necessary information.

The JCG also provides a service that delivers the status of weather and hydrographic conditions, weather warnings and advisories, and emergency information via email to pre-registered addresses.

Safety Measures for Each Sea Area

Safety Measures for Congested Areas

Specific traffic rules apply in areas that are heavily congested with vessel traffic, such as Tōkyō Bay, Ise Bay, the Seto Inland Sea, and key ports. In such areas, Vessel Traffic Services Centers monitor the movement of vessels, in order to provide necessary vessel traffic information, direct the interval of large vessels for the safety of Navigation, etc. In conjunction with patrol vessels and craft, they provide guidance to vessels that are navigating inappropriately.

Safety Measures for nearly Congested Areas

New recommended route based on the IMO resolution on Ships' Routing became effective from January 2018. It was proposed for the off western coast of Izu O shima Island as a safety measure to reduce and mitigate collision accidents in the area. This proposal was approved by the 98th session of IMO Maritime Safety Committee in June 2017 and this is the first recommended route marked by virtual AIS Aids to Navigation in the world.

Safety Measures within Ports

Under the Act on Port Regulations, the JCG has selected 87 ports as "Specified Port" throughout the country, where it monitors vessel's status of departure and entry, grants permission for the handling of dangerous cargoes, and designates anchorages, thereby ensuring maritime traffic safety.

Safety Measures in Coastal Sea Areas

The JCG operates the AIS* in order to warn AIS-equipped vessels in coastal areas that are at risk of running aground or dragging anchor, and to provide them with a variety of safety information.

*The AIS (Automatic Identification System) is a system that automatically provides information on a ship, such as its name, position, course, speed, navigational status, etc.

The operation of the new Tokyo wan Vessel Traffic Service Center.

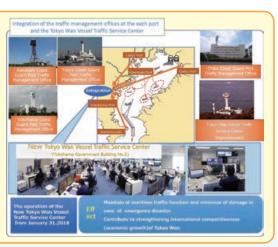
In order to make ships evacuate in case of an emaergency disaster such as the issue of the Major Tsunami Warning in Tokyo Wan and to ensure the safe and efficient maritime traffic, the JCG

integrated 4 traffic management offices at each port and the Tokyo Wan Vessel Traffic Service Center.

The operation of the new center started on 31st January 2018.

The facility observation by Mr. Keiichi Ishii, the Minister of Land, Infrastructure, Transport and Tourism





Types and Management of Aids to Navigation

The JCG manages 5,251 Aids to Navigation, which are indispensable to navigation safety (see page 3 for more details). These Aids to Navigation encompass a variety of types, including lighthouses, lighted buoys, differential GPS stations providing supplementary information to increase GPS precision, vessel traffic signal stations providing information on vessel traffic, and AIS and current signal stations.



Disaster Mitigation Measures

In order to ensure the safety of marine transportation routes in the wake of large-scale earthquakes and tsunami that are predicted in the future, the JCG reinforces Aids

to Navigation against the effects of earthquakes and waves and strengthens light sources (LED lamps) against wave damage.



Reinforcing a light source against wave damage

Symbol of Reconstruction

In the wake of the Great East Japan Earthquake of 2011, a total of 129 Aids to Navigation along the Pacific coast of Tōhoku were destroyed or damaged.

The JCG has since been restoring those Aids to Navigation, and 122 have been restored as of April 1, 2018.



Symbol of Reconstruction



Kojirahama Port East Lighthouse (Kamaishi City, Iwate Prefecture)

Development of New Technologies

The JCG is working on the optimal design of Aids to Navigation facilities and development of related equipment and information systems by taking into consideration the maritime traffic environment, including the natural conditions and realities of maritime traffic in each marine area, the needs of users in those areas, and economic efficiency.

In addition, the JCG is keeping track of international technical trends and the latest systems. At the same time, aiming for the international standardization of navigation support systems, the JCG is studying ideas and plans in the Expert Committee, and is sharing information in international workshops.



The 21st ENAV Committee Meeting (France) of International Association of Lighthouse Authorities (IALA)



Practical Examination for Powered LED

Lighthouse 150th Anniversary

The first European style modern lighthouse in Japan "Kannnon-saki lighthouse" had started to build in 1868 (the first year of Meiji era) November 1st.

This year is the 150th anniversary of the first modern lighthouse in Japan. The JCG is planning some memorial events and made the 150th anniversary logo mark.



Kannon-saki lighthouse (Yokosuka)

150th IGHTHOUSE ANNIVERSARY

Lighthouse 150th Anniversary logo mark

Initiatives for Maritime Traffic Safety

In the sea areas surrounding Japan, around 2,200 vessels are involved in marine accidents each year.

Once such marine accidents occur, not only are precious lives and property are lost, but the Japan's economic activities and the marine environment also suffer heavily.

In the "Initiatives for Maritime Traffic Safety" which was reported by the Council of Traffic Policy in October 2013, a course of action and concrete measures (seven issues and three goals) for vessel traffic safety policy over about the next five years were presented.

With this proposal positioned as the "Third Marine Traffic Vision," JCG's policy measures for achieving the proposed targets proved to be effective to a certain degree, and the proposal has been implemented almost as scheduled.

Seven issues

- 1. Safety measures for congested sea areas
- 2. Safety measures for semi-congested sea areas
- 3. Efficiency and safety measures for vessel traffic in ports
- 4. Safety measures for small vessels
- 5. Policy for the maintenance and management of Aids to Navigation
- Safety measures for vessel traffic in the event of largescale disasters
- 7. Strategic technological development

Three goals

- Maintain the low occurrence levels of collisions / running aground in congested sea areas
- 2. Reduction of collisions / running aground in ports, etc.
- 3. Reduction of accidents involving small boats

Long-term goal

A 50% reduction of the current number of vessels involved in marine accidents by the end of the 2020s

In 2018, the Third Marine Traffic Vision entered its fifth year. The JCG is studying policy measures to ensure marine safety from a more extensive perspective, in preparation for the formulation of the Fourth Marine Traffic Vision, and along with conventional policy measures for marine traffic safety.

Become a Jeg Officer!

Coast Guard Academy

Kure, Hiroshima

Introduction

The Japan Coast Guard Academy is an educational institution established for the purpose of training the cadets who are going to become next generation of JCG officers. At present, about 220 students belong to the Academy.

The period of education and training at the Academy is for 4 years and 9 months in total. They take Regular Course for 4 years and study more after their graduation in a 6-month postgraduate course and a training course for international topics.

Its curricula are based upon the School Education Law and it enables the cadets to get the Bachelor of Science and Coast Guard operations and Law Enforcement. The JCGA is the only place where people can get the degree.

The cadets live in dormitories on the premises and through various group activities they form friendships that will last forever. They mutually hone their skills each other and learn about leadership from experiences that they have at the Academy.

The Graduates are assigned to patrol vessels and crafts as junior-grade officers. They alternately work at land-based offices and coast guard vessels in order to build their career in that process.



Hoisting the National flag, the flag of the JCG and Academy

Subjects

General subjects

The Cadets study a broad spectrum of subjects ranging from physics to philosophy in order to learn education that they need as members of society.

Specialized basic subjects

From their junior year, along with the common subjects that every student is required to take, such as international politics, policy science, information science, and meteorology, the cadets also study cluster subjects separated into 3 groups, marine engineering, and information and communications.

Specialized subjects

The Cadets learn specialized knowledge on international maritime laws, naval police theory, maritime traffic policy, etc.

Training subjects

The cadets learn subjects that are directly linked to coast guard duties and designed to improve their mental and physical strengths.

Practices subjects

The objective of these subjects are to learn navigation, maritime engineering and communication skills to handle small boats when they work for coast guard missions.

Training ship Kojima



Training cruise around the world

After the cadets graduate from the Academy, they go to a training cruise around the world for 3 months. The purposes of the voyage are to acquire the international way of thinking and necessary navigational skills.

Campus



Introduction

The Coast Guard School is an educational institution that trains JCG staff in all fields. At present, about 640 students belong to the School.

The students select one of the five programs described below when taking a recruitment examination. Its period of education and training is either one year or two years. Those who take the Information Systems Program and VTS Operator Course study for two years. All students take certain common subjects that are required of them for coast guard duties. In addition, students also study specialized subjects that are specific to their individual programs or courses.



Main Gate

The students live in dormitories on the premises. The group life with the classmates helps them develop a spirit of cooperation. Besides, they can study hard by competing with each other. Depending on their experience and performance, there is a way to be an officer if they pass screening examinations to join the Officer Candidate Course. They can be a Coast Guard Officer after accomplishing it.

Programs

Navigational Systems Program

Upon admission, students choose one course from the Navigation, Marine Engineering, and Accounting courses, through which they gain the knowledge and skills involved in operating patrol vessels. The Graduates go on to positions in vessel operations based on their course of study and also perform guard and rescue missions.

Aviation Program

The Students gain the knowledge and skills necessary for aviation. They take further training after graduation and go on to serve as pilots.

Information Systems Program

The Students gain knowledge and skills related to information communications and navigation support through this program. The Graduates are assigned duties pertaining to information communications and marine traffic.

VTS Operator Course

This Program provides the students with the knowledge and skills required for vessel traffic service. The Graduates from this Program work as an operator to manage marine traffic.

Ocean navigation training

Students undergo ocean navigation training on a training ship. They gain practical experience related to the duties that they would handle as graduates based on their program of enrollment (such as navigation or conducting observations and measurements from a ship).

Training ship Miura



Ocean Science Program

The Students learn scientific knowledge about the seas and knowledge and skills in marine scientific research. The Graduates go on mainly to take on hydrographic and oceanographic duties.



Moji Branch

This is a branch school of the JCGS for eligible people. Those who already have either a seamen, aircraft pilot, or radio operator's license are entitled to take its entrance exam. After passing it, they are hired as new staff members and take a 6-month course of study here.



Maritime Security Service Practice

Miyagi Branch

This is a facility to train aviation staff. The graduates of the Coast Guard School's Aviation Program, as well as flight personnel already working in the field, take training here to obtain new certifications and improve their skills.



Flight training

The Cadets and students of the Coast Guard Academy and Coast Guard School live a group life in their dormitories to develop spirit and physical strength to get through Coast Guard's missions.

Both the Academy and the School hold annual student festivals and offer an open campus which provide an opportunity for prospective students to experience the atmosphere of the campus firsthand.



Entrance Ceremony



Students march in single file




In class



Exercise of martial arts



Students in self-study



Long-distance swimming



Onboard training



Training on a cutter



Training cruise around the world -in Honolulu-(only JCG Academy)

Recruitment Information

For information on recruitment examinations, please visit the website below or contact the nearest JCG office from the list on the back cover of this brochure.

JCG recruitment examination website Includes details on exam dates, prerequisites, etc. http://www.kaiho.mlit.go.jp/ope/siken.html





National Public Servant Main Career Track Recruitment (Technical Staff)

The JCG Hydrographic and Oceanographic Department and Maritime Traffic Department recruit technical staff members for the national public servant main career track. Technical staff members on the main career track are expected to gain experience in policy planning, technological development and research, and other areas, to become involved in coast guard administration as executive members in the future.

Standard career path



Experience at other organizations and entities Ministry of Land, Infrastructure, Transport and Tourism Study/training abroad Ocean navigation practice on training ship Kojima

Antarctic research expedition, etc. Officer, Section Manager Officer Assistant, vestigation and observation / research technological development Staff Member Policy planning / organization management

Experience at other organizations and entities International organizations Embassies Cabinet Secretariat Coast Guard Academy, etc. Assistant Division Chief Chief Officer



Managerial position

Hydrographic and Oceanographic Department

Members of this Department engage in planning policies concerning hydrographic surveys, observation technology research, collection and provision of marine information, and other matters. They are

also given a wide range of career opportunities, including temporary transfers to other ministries, or overseas assignments at an international organization (in Monaco) or embassies.



A staff member receiving a JICA training program (male, 6th year of service)

Maritime Traffic Department

Members of this Department engage in planning policies concerning technological development and maintenance about Maritime Traffic Safety. They are also given global career opportunities, including

overseas dispatches as experts on JICA (Japan International Cooperation Agency) assignments and participation in international conferences.



Presentation at an international conference on aids to navigation (male, 6th year of service)

Frequently asked questions (FAQs) about the employment of general management officers

- Q:Does the JCG limit the employment of general management officers to only Hydrographic and Oceanographic Department or Maritime Traffic Department?
- A:At present, the JCG employs general management officers only for these two departments. The JCG employs general management officers from among successful applicants in the following test categories:
 - Hydrographic and Oceanographic Department: "engineering," "mathematical science, physics, geoscience," "chemistry, biology, pharmacy," "agrology, fisheries"
 - Maritime Traffic Department: "engineering," "mathematical science, physics, geoscience"
- Q:Is the score of the Examination for the National Public Service factored into the JCG's selection criteria?
- A:Yes, the JCG takes that score into consideration. But the JCG is more interested in those candidates who have wider vision and can respond flexibly to changes of the times.
- ${\tt Q:} Are there opportunities for temporary assignments in other ministries/agencies or studying abroad?\\$
- A:The JCG regards temporary assignments in other ministries/agencies as important from the viewpoint of human resource development. In fact, JCG officers were temporarily assigned, not only to the Ministry of Land, Infrastructure, Transport and Tourism, but also to other ministries/ agencies such as the Cabinet Secretariat, the Cabinet Office, the Ministry of Foreign Affairs, the Ministry of Internal Affairs and Communications, the Ministry of the Environment, and the Fisheries Agency. In addition, there are JCG officers who are studying abroad and working at Japanese embassies in foreign countries.

For details, please see the JCG National Public Servant Main Career Track Recruitment website. http://www1.kaiho.mlit.go.jp/saiyo/index.html

Female JCG Officers Taking an Active Role in Various Workplaces

In line with recent policies and initiatives by the Japanese government that have been designed to promote women's further participation in society and good work-life balance, the JCG is accelerating its efforts to create a workplace environment in which its female staff members are kept motivated. From assignments at the frontline to positions requiring expert knowledge and skills, female JCG officers are making a difference.



A captain steering a vessel



A operator at work



A pilot preparing for flight



A staff conducting ocean observations

Diverse Career Advancement Paths

Most JCG officers are assigned to patrol vessels and craft after they have graduated from the Academy or School. As they accumulate postgraduate experience, they focus on advancing their careers by receiving various kinds of training in keeping with their aptitudes and desires.

In the Japan Coast Guard Academy's Officer Candidate Course, graduates of the Japan Coast Guard School and its Moji Branch are given training as future executive officer candidates. The Diver Training Course for divers, the Language Training Course for international investigators, and numerous other career opportunities for specialists in various fields are open to JCG officers.

In addition to the above, JCG officers are given a diverse range of other career opportunities, including land-based assignments and overseas assignments at embassies, as well as maritime assignments on patrol vessels and craft. Due to the diversity of their assignments, JCG officers are required to possess not only a broad range of knowledge and skills, but also the professional competence necessary for special operations.

ID Officers

As a part of the initial investigation of a maritime accident, such as collision and running aground of vessels or onboard theft, ID Officers use their scientific knowledge and skills to collect and analyze important evidence that can provide an overall picture of the accident and, in the case of fatalities, investigate causes of death by medical examination.



International **Investigators**

International Investigators are investigators who specialize in crimes committed by non-Japanese. Not only interpreting and translating foreign languages (Russian, Chinese, Korean, and others), they also use their linguistic skills to interrogate suspects and conduct on-the-spot inspections.



Pilots

Pilots engage in diverse operations, including, of course, using their flight expertise and techniques to fly helicopters and other aircraft, and also utilizing their knowledge and skills as JCG officers to crack down on maritime crimes, guard territorial waters, and carry out maritime rescue operations.



Aircraft **Mechanics**

Flight Mechanics ensure that helicopters and other aircraft, which need to fly over vast stretches of ocean on a daily basis, are properly maintained, and work onboard to conduct marine surveillance and search operations in cooperation with their fellow JCG officers.



Emergency Medical **Technicians**

Emergency Medical Technicians (nationally certified) provide emergency first aid services that are appropriate to the conditions of sick or injured victims of maritime accidents while they are transporting to medical institutions or other facilities.



Operators

Operators use high performance radar equipment, the Automatic Identification System (AIS), cameras, and other devices to monitor the developments of sailing craft and provide them with information needed for safe navigation. When necessary, they also offer advice and instructions to assure the safety of craft in accordance with the Act on Port Regulations and Act on Maritime Traffic Safety. Furthermore, they coordinate route entry times for large vessels and craft carrying dangerous articles.



Uniforms

The JCG uniform system was established in November 1948 for the purposes of maintaining refined and dignified deportment among the organization's staff, and to make them easily identifiable as proud members of the JCG. It is also expected that clear displays of rank through the respective insignia will encourage members to act with strict discipline.









Service Uniform I (winter)

Service Uniform II (summer)

Coast Guard Officer

2nd Grade

Service Uniform III (winter)

Service Uniform IV (summer)

Junior Coast Guard Officer

2nd Grade

3rd Grade

Rank Insignia



3rd Grade

1st Grade

1st Grade

Epaulet

NFORMATION

Japan Coast Guard Band

The Japan Coast Guard Band was organized in 1988, commemorating the 40th anniversary of the foundation of Japan's coast guard system, and celebrates its 30th anniversary this year.

The objectives of the Japan Coast Guard Band are to improve the effectiveness of the JCG's public relations efforts by creating a bridge to the public through music and to maintain high morale among Guard personnel. With this in mind, the band performs on a variety of occasions, including JCG ceremonies, regularly scheduled performances, national events, and events related to the seas.

All of the band members are active JCG officers, who meet to practice and perform while also fulfilling their duties at the JCG Headquarters in Kasumigaseki and other

offices just like their fellow officers. All music lovers are heartily welcomed to attend the performances.

Web site (Past and future concert dates can be found here.)

http://www.kaiho.mlit.go.jp/doc/band/ ongaku.html



Friends of the JCG

The Friends of the JCG was established in April 1988 as an organization of likeminded individuals who share a passion for ships and the sea. The group's purpose is to help its members to deepen their understanding of the JCG's work and foster friendships among themselves and JCG officers. The group now has around 7,000 members nationwide that are organized into 37 branches, each of which coordinates its own individual activities.

Members are invited to a variety of events organized by the JCG. For membership information, please contact the General

Affairs Division of your nearest regional CG

Web site: http:// kaiho-tomonokai. blue.coocan.jp/



Coast Guard Museum, Kure

The Coast Guard Museum was established in 1980 to pass on its legacy to future generations. On display at the Museum are nearly 1,000 exhibits, including photographs of retired patrol vessels and craft, airplanes, and helicopters, models of helicopter-carrying patrol vessels currently in service, and panels and models introducing the JCG's operations.

Also on display is the bridge of the patrol vessel Amami, which received gunfire while in pursuit of a suspicious vessel in an ocean area southwest of Kyūshū Island in December.

Coast Guard Academy, 5-1, Wakaba-chō, Kure City, Location:

Hiroshima

Hours: 09:00 - 16:00

Closed: Saturdays and Sundays,

national holidays, and New Year holiday period (Decem-

ber 28 - January 4)

Admission: free

Contact point: General Affairs, Secretariat,

Coast Guard Academy Tel.: 0823-21-4961 Fax: 0823-31-8105





Coast Guard Museum, Yokohama (Spy Ship Display)

The Coast Guard Museum, Yokohama was opened on December 10, 2004, to raise awareness among the Japanese people about the current situation in the oceans surrounding Japan and the importance of maritime policing. Exhibits include the spy ship and materials salvaged from an incident on December 22, 2001 involving an unidentified vessel in waters southwest of Kyūshū Island.

Yokohama Maritime Disaster Prevention Base Location:

(next to Yokohama Red Brick Park)

Hours: 10:00 - 17:00 (last admission at 16:30) Closed:

Mondays (following business day if Monday is a holiday),

New Year holiday period (December 29 - January 3)

Admission: free

Contact point: General Affairs Division,

3rd Regional Coast Guard HQ (Tel.: 045-211-1118) Japan Coast Guard Muse-

um, Yokohama (Tel.: 045-662-1185)





Hydrographic and Oceanographic Museum

The museum is a place to introduce the hydrographic and oceanographic services of JCG, such as hydrographic surveys, oceanographic observation, and chart compilation, etc. Visitors can not only see historic charts, models of survey vessels, and various survey instruments

for hydrographic and oceanographic work, but can also find historic data by a archive system.



Marine Consultation Service

JHOD offers consultation services for marine researchers, companies and maritime leisure activities

Marine Consultation Service provides data and information on marine information and data for survey, research and marine leisure. Visitors can also view nautical charts of foreign countries as well as new and old charts of Japan.

*Similar service is also provided at each 11 other Regional Coast Guard Headquarters.

E-mail form address: http://www1.kaiho.mlit.go.jp/JODC/SODAN/annai.html


Location: 2-5-18, Aomi, Kōtō-ku, Tōkyō

Hours: 10:00 -17:00

Closed: Tuesdays, Thursdays and Saturdays, and New Year holidays period (December 29 -Jan-

uary 3)

Admission: free Contact point: Tel: 03-5500-7155



Japan Coast Guard

2-1-3, Kasumigaseki, Chiyoda-ku, Tōkyō 100-8976 Tel.: 03-3591-6361

- JCG web site: http://www.kaiho.mlit.go.jp/
- Official JCG Twitter account: @JCG koho

For further information, please contact the following offices.

Japan Coast Guard	2-1-3, Kasumigaseki, Chiyoda-ku, Tōkyō 100-8976	Tel. 03-3591-6361
Hydrographic and Oceanographic Department	3-1-1, Kasumigaseki, Chiyoda-ku, Tōkyō 100-8932	Tel. 03-3595-3601
Coast Guard Academy	5-1, Wakaba-chō, Kure, Hiroshima 737-8512	Tel. 0823-21-4961
Coast Guard School	2001, Aza Nagahama, Maizuru, Kyōto 625-8503	Tel. 0773-62-3520
Coast Guard School Moji Branch	3-3-1, Shiranoe, Moji-ku, Kitakyūshū, Fukuoka 801-0802	Tel. 093-341-8131
Coast Guard School Miyagi Branch	4, Aza Kitanaganuma, Shimonogō, Iwanuma, Miyagi 989-2421	Tel. 0223-24-2338
● 1st Regional Coast Guard Headquarters	5-2, Minato-machi, Otaru, Hokkaidō 047-8560	Tel. 0134-27-0118
2nd Regional Coast Guard Headquarters	3-4-1, Teizandōri, Shiogama, Miyagi 985-8507	Tel. 022-363-0111
3rd Regional Coast Guard Headquarters	5-57, Kitanakadōri, Naka-ku, Yokohama, Kanagawa 231-8818	Tel. 045-211-1118
4th Regional Coast Guard Headquarters	2-3-12, Irifune, Minato-ku, Nagoya, Aichi 455-8528	Tel. 052-661-1611
● 5th Regional Coast Guard Headquarters	1-1, Hatoba-chō, Chūō-ku, Kōbe, Hyōgo 650-8551	Tel. 078-391-6551
6th Regional Coast Guard Headquarters	3-10-17, Ujinakaigan, Minami-ku, Hiroshima, Hiroshima 734-8560	Tel. 082-251-5111
● 7th Regional Coast Guard Headquarters	1-3-10, Nishikaigan, Moji-ku, Kitakyūshū, Fukuoka 801-8507	Tel. 093-321-2931
8th Regional Coast Guard Headquarters	901, Aza Shimofukui, Maizuru, Kyōto 624-8686	Tel. 0773-76-4100
9th Regional Coast Guard Headquarters	1-2-1, Misaki-chō, Chūō-ku, Niigata, Niigata 950-8543	Tel. 025-285-0118
● 10th Regional Coast Guard Headquarters	4-1, Higashikoorimoto-chō, Kagoshima, Kagoshima, 890-8510	Tel. 099-250-9800
11th Regional Coast Guard Headquarters	2-11-1, Minato-machi, Naha, Okinawa 900-8547	Tel. 098-867-0118

JCG Logo

The JCG logo uses the initials of the organization's name in English. The red color signifies the passion with which JCG officers go about their work, maintaining a strong sense of duty and keen moral sense in carrying out their missions in spite of harsh conditions. In addition to representing the work of the JCG, the wavelike shapes symbolize the diversity and dynamism of domestic and foreign affairs – thus, placing "JCG" over the waves also

represents Coast Guard officers' fulfillment of their missions and appropriate responses to turbulent social conditions and environmental changes.





JCG "118"

"118" is the number for JCG's emergency reporting service. In any of the following situations, dial "118" and tell us briefly and calmly "what," "when," and "where":

- Involved in or witnessed an accident resulting in injury/death at sea
- O Discovered an oil spill, etc.
- Discovered a suspicious vessel
- Gained information on smuggling, illegal immigration, etc.

You can call us from your subscribed telephone, public phone, mobile phone, PHS, maritime mobile radiotelephone, etc.



Coast Guard Reports

The JCG's official annual reports take the form of Coast Guard Reports, which are published each May to keep the public updated on its marine safety operations and

give the future outlook of such operations.

Previous Coast Guard Reports can be found on the JCG website.

http://www.kaiho.mlit.go.jp/doc/band/ongaku.html

