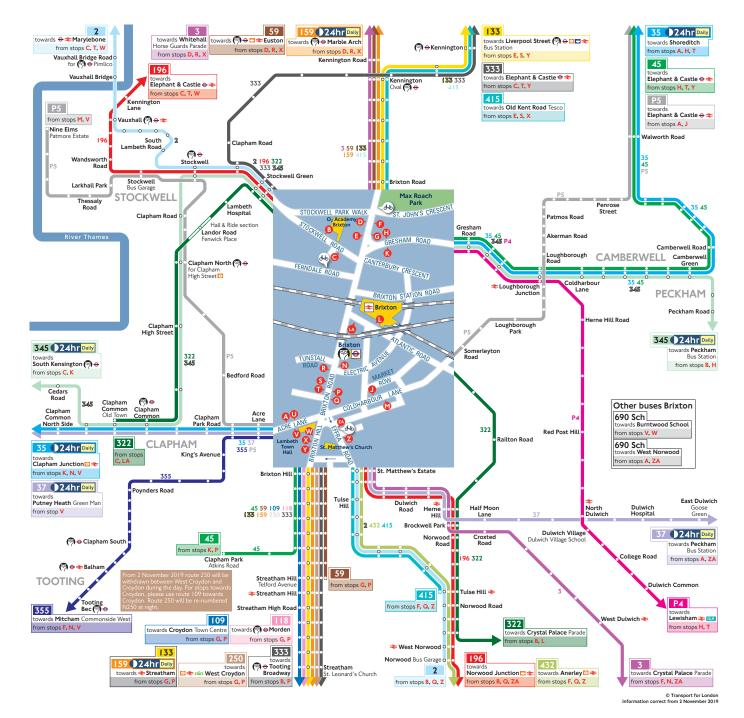
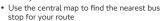
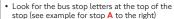
Buses from Brixton



How to use this map

- Find your destination on the map or in the
- See the coloured lines on the map and numbers in the Destination finder for the bus routes that go to your destination
- · Check the Destination finder and map (at the end of each coloured line) for the bus stops to catch your bus from







Key

	0	Connections with London Underground
	0	Connections with London Overground
	Ð	Connections with TfL Rail
	≠	Connections with National Rail
	DLR	Connections with DLR
	n i n	Connections with London Trams
	-	Connections with river boats
	&6	Cycle hire docking station
	(→	Tube station with 24-hour service Friday and
		Saturday nights
	Sch	School journeys

Ways to pay



Use contactless (card or device). It's the same fare as Oyster pay as you go and you don't need to top up



Download the free TfL app to top up or buy a ticket anytime, anywhere, or visit tfl.gov.uk/oyster.

Alternatively, find your nearest Oyster Ticket Stop at tfl.gov.uk/ticketstopfinder or visit your nearest TfL station

> The Hopper fare offers you unlimited pay as you go Bus and Tram journeys within one hour for £1.50. Always use the same card or device to touch in

If you fail to show on demand a ticket, validated smartcard or other travel authority valid for the whole of your journey you may be liable for a penalty fare or prosecuted.