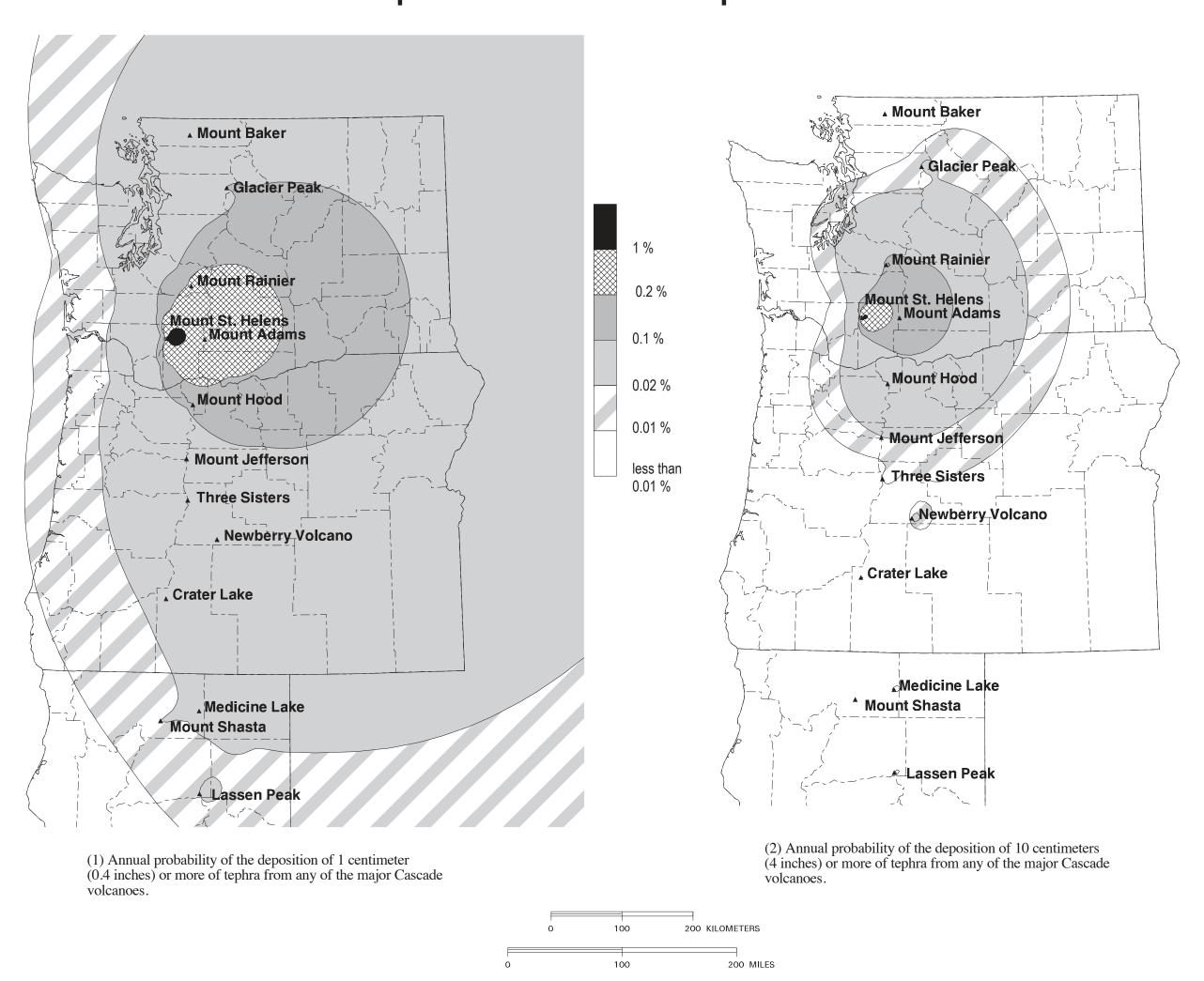
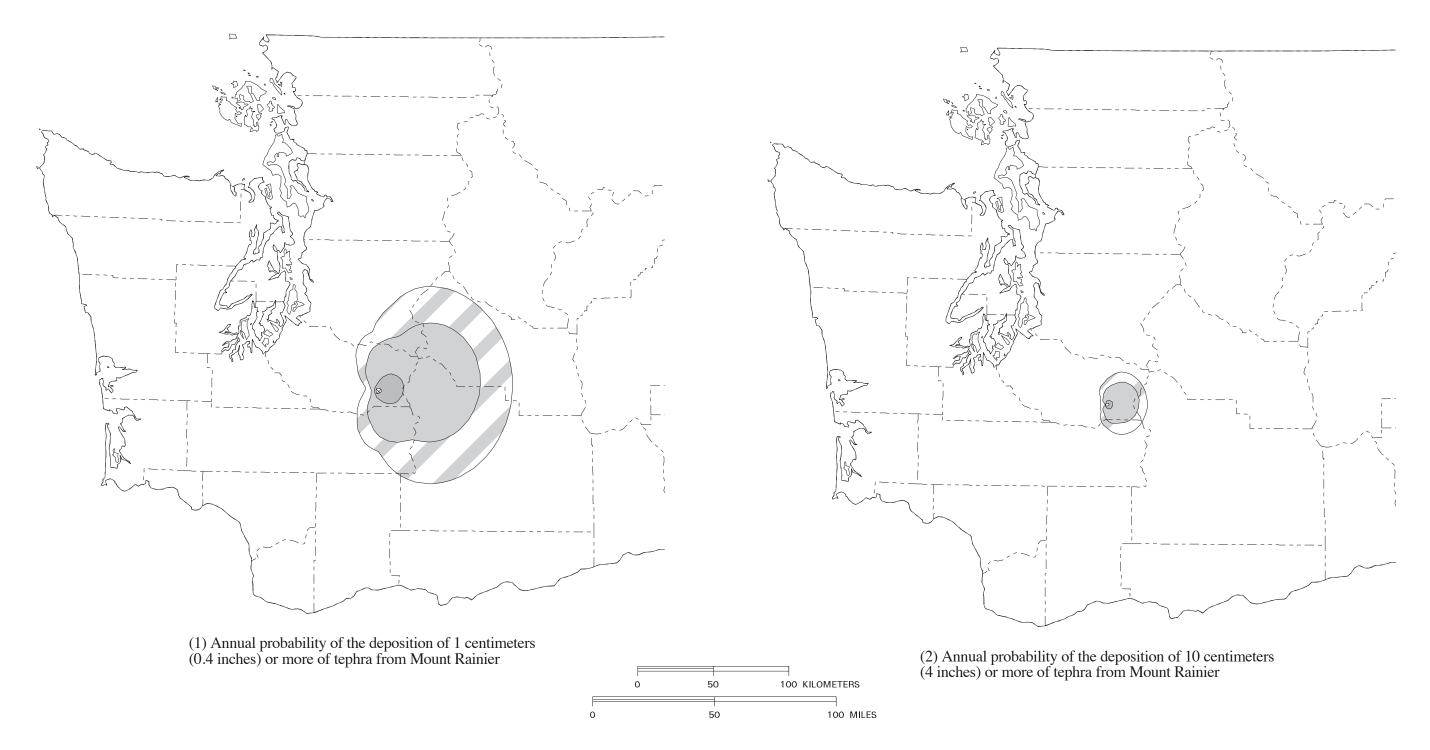
U.S. DEPARTMENT OF THE INTERIOR
U.S. GEOLOGICAL SURVEY
OPEN-FILE REPORT
OFR 98-428

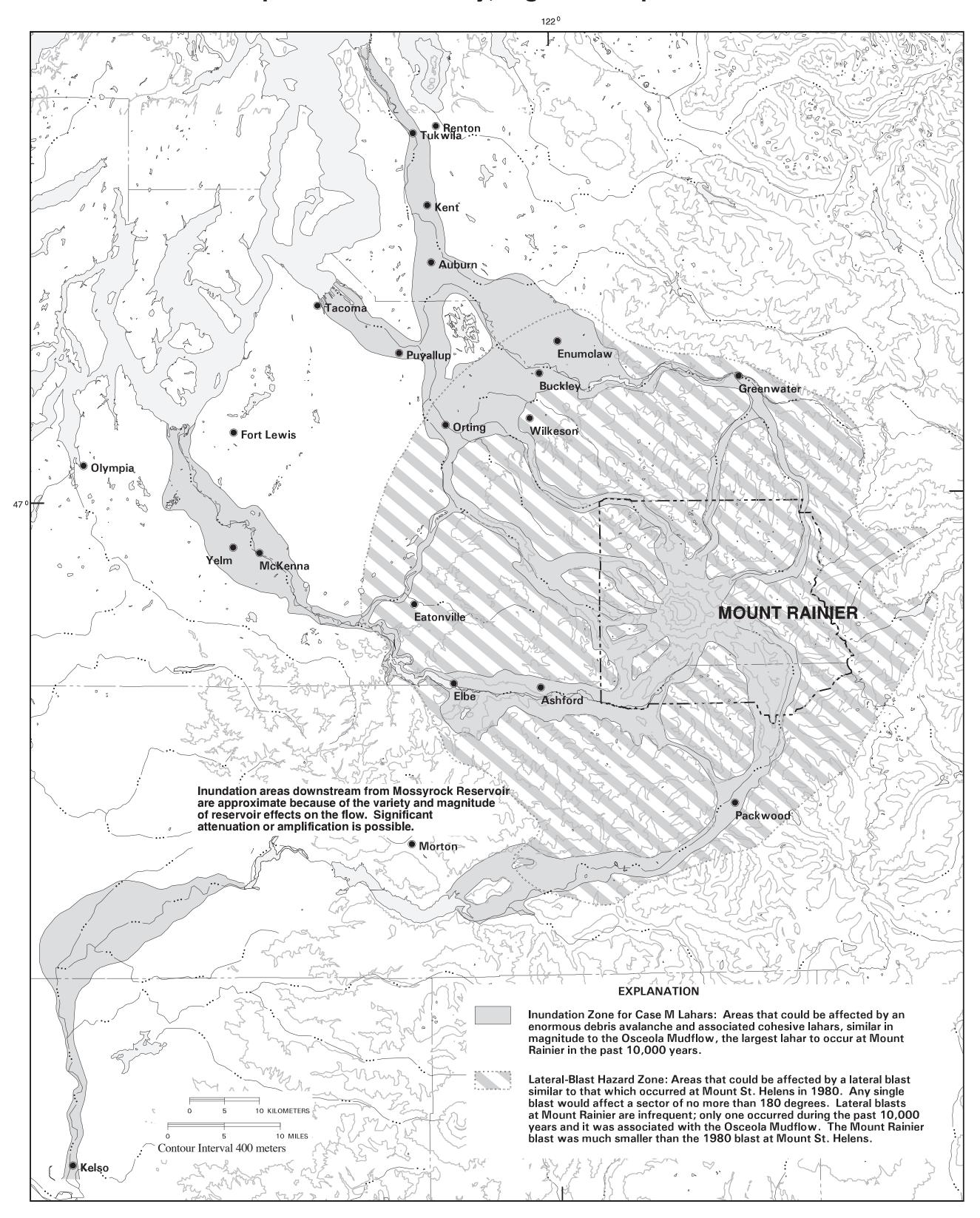
## Map A: Total Cascades Tephra Hazards



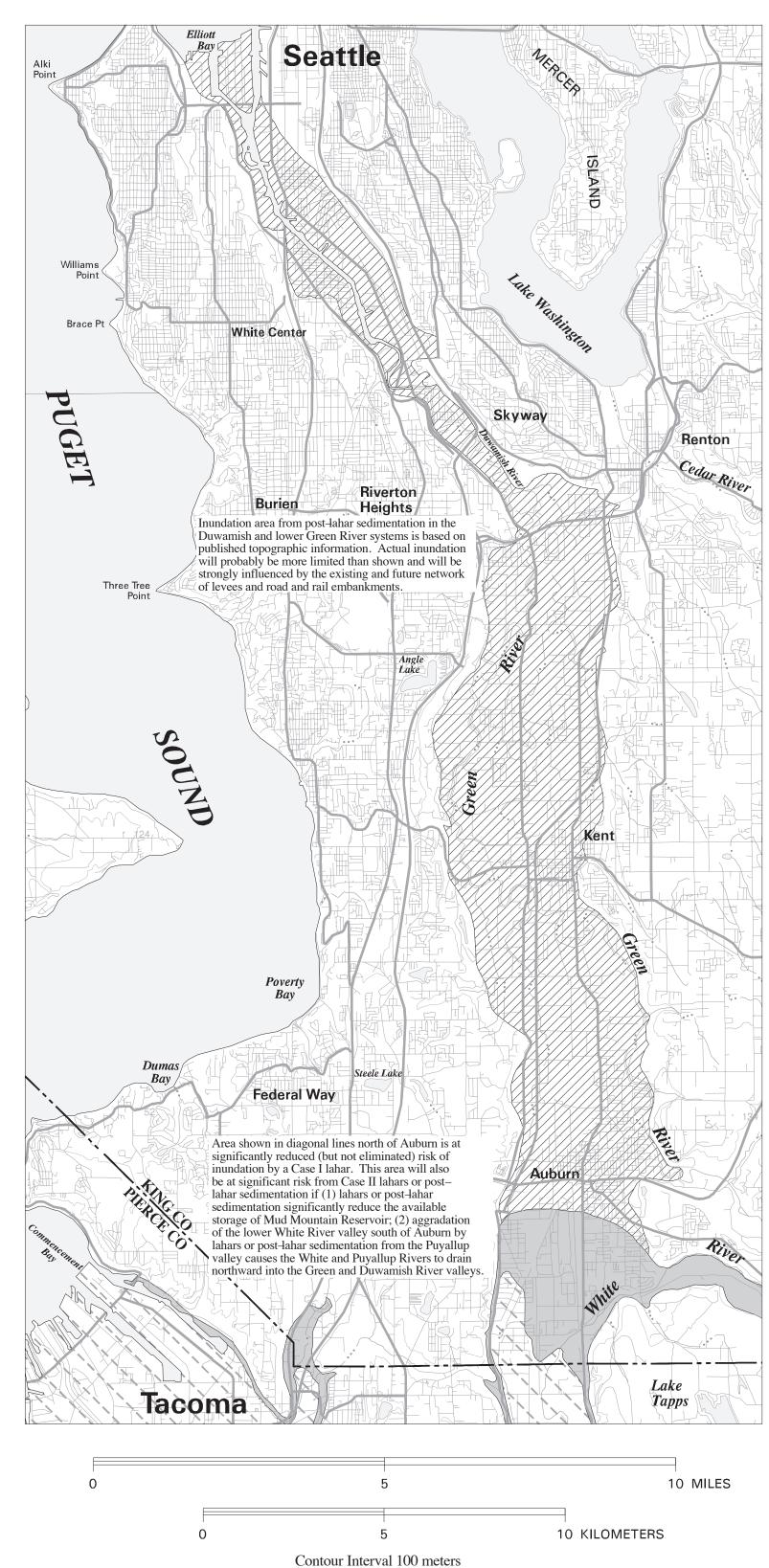
Map B: Mount Rainier Tephra Hazards



Map C: Low-Probability, High-Consequence Events



Map D: Lower White and Green Rivers, and Duwamish River (continued from Plate I)



Map E: Lower Nisqually River (continued from Plate I)

