Current or <b>Historic</b> Place	1 1 -	Developing						
<b></b>	Locale	Remarks						
Acty		rail station found on a map dating from 1915						
Alaflora	SE	PO in operation 1932-1939 (Smith)						
Alco	44-SE	incorporated in 1888, named for the Alabama Lumber Company, PO 1888-1897 (Harris) (Smith)						
Alexander		found on a map dating from 1920						
Appleton	NE	PO established in 1901 and discontinued in 1907 (Smith)						
Argos		ail station appearing on a map dating from 1915						
Ashley and Jays Watermill		found on a map dating from 1865, also known as Cedar Creek Mill						
Astoreth	60-NE	earlier known as Downing, Astoreth appears on maps dating from 1912-1920						
Atmore	SW	ginally Williams, PO established in 1895 with the name change, incorporated in 1907 (Owen)						
Balentine		pears on maps dating from 1912 to 1920						
Barnett Crossroads	NW	ned for a local family (Foscue)						
Berrylum	35-SW	iant for Osaka before the mid 1950's						
Bethea PO		, ,						
Blacksher Mill	68-NE	a sawmill on Big Juniper Creek operated by the Blacksher brothers (EHQ)						
Blockers	59-NE	found on maps dating from 1920						
Booneville	NW	also spelled Boonville, Booneville PO in operation 1907-1917 (Smith)						
Boykin	NE	named for early settler R.H. Boykin, PO open 1883-1909 (Foscue) (Smith)						
Bradley	SE	first called Bradley Dam, PO in operation 1892-1915 (Foscue) (Smith)						
Bradley Still Quarters	92-SE	found on a map dating from 1913						
Brewton		first Crossroads, then Newport, Brewton PO 1869, county seat 1880, incorporated in 1885 (Foscue)						
Brock	87-SW	rail station found on a map dating from 1915						
Burnt Corn	83-NE	found on a map dating from 1874						
Bush Still	23-NE	found on a map dating from 1913						
Camp G	76-NW	appears on maps dating from 1905 and 1906						
Camp McMillan	NE	first appears on the 1984 edition of the county highway map						
Camp Williams	SE	first appears on a map dating from 1937						
Canoe	SW	anoe Station PO open 1869-1871, 1879-1915, Canoe PO 1915-1966 (Smith)						
Carney	28-SW	ound on maps dating from 1929						
Carey and Stallworths Mill	19-NE	a steam mill in operation during the Civil War (ЕНО)						
Cedar Creek Mill	17-NE	also known as Ashley and Jays Watermill in 1848 (EHQ)						
Ceylon PO	4-NW	in operation 1906-1909 (Smith)						
Concord	5-NW	former site of Concord School						
Conley	7-NW	appears on a map dating from 1913						
Crossroads		variant for Brewton						
Craveys								
0.410,0		rail station found on maps dating from 1904 and 1915						
Creston								
		rail station found on maps dating from 1904 and 1915						
Creston	89-SW NE NE	rail station found on maps dating from 1904 and 1915 rail station appearing on a map dating from 1915						
Creston Damascus	89-SW NE	rail station found on maps dating from 1904 and 1915 rail station appearing on a map dating from 1915 settled before 1825 around a church at the site						
Creston Damascus Dixie	89-SW NE NE	rail station found on maps dating from 1904 and 1915 rail station appearing on a map dating from 1915 settled before 1825 around a church at the site PO in operation 1874-1875, 1902-1907, 1914-1917 (Smith)						
Creston Damascus Dixie Dixonville	89-SW  NE  NE  SE  50-SE  61-NE	rail station found on maps dating from 1904 and 1915 rail station appearing on a map dating from 1915 settled before 1825 around a church at the site PO in operation 1874-1875, 1902-1907, 1914-1917 (Smith) PO open 1893-1894, 1906-1914, named for a local miller, John T. Dixon (Harris) (Smith)						
Creston Damascus Dixie Dixonville Douglasville PO	89-SW	rail station found on maps dating from 1904 and 1915 rail station appearing on a map dating from 1915 settled before 1825 around a church at the site PO in operation 1874-1875, 1902-1907, 1914-1917 (Smith) PO open 1893-1894, 1906-1914, named for a local miller, John T. Dixon (Harris) (Smith) established in 1876 and discontinued in 1893 (Smith) PO established in 1891 and closed the following year, later Astoreth (Smith) found on a map dating from 1874						
Creston Damascus Dixie Dixonville Douglasville PO Downing	89-SW	rail station found on maps dating from 1904 and 1915 rail station appearing on a map dating from 1915 settled before 1825 around a church at the site PO in operation 1874-1875, 1902-1907, 1914-1917 (Smith) PO open 1893-1894, 1906-1914, named for a local miller, John T. Dixon (Harris) (Smith) established in 1876 and discontinued in 1893 (Smith) PO established in 1891 and closed the following year, later Astoreth (Smith)						
Creston Damascus Dixie Dixonville Douglasville PO Downing Durants East Brewton Erie	89-SW	rail station found on maps dating from 1904 and 1915 rail station appearing on a map dating from 1915 settled before 1825 around a church at the site PO in operation 1874-1875, 1902-1907, 1914-1917 (Smith) PO open 1893-1894, 1906-1914, named for a local miller, John T. Dixon (Harris) (Smith) established in 1876 and discontinued in 1893 (Smith) PO established in 1891 and closed the following year, later Astoreth (Smith) found on a map dating from 1874						
Creston Damascus Dixie Dixonville Douglasville PO Downing Durants East Brewton Erie Escambia PO	89-SW  NE  NE  SE  50-SE  61-NE  75-NW  SE  84-SW  16-NE	rail station found on maps dating from 1904 and 1915 rail station appearing on a map dating from 1915 settled before 1825 around a church at the site PO in operation 1874-1875, 1902-1907, 1914-1917 (Smith) PO open 1893-1894, 1906-1914, named for a local miller, John T. Dixon (Harris) (Smith) established in 1876 and discontinued in 1893 (Smith) PO established in 1891 and closed the following year, later Astoreth (Smith) found on a map dating from 1874 once site of Fort Crawford, incorporated in 1918, PO established in 1940 (Smith) variant for Wahl in 1904 established and discontinued in 1880 (Smith)						
Creston  Damascus  Dixie  Dixonville  Douglasville PO  Downing  Durants  East Brewton  Erie  Escambia PO  Evansville PO	89-SW  NE  NE  SE  50-SE  61-NE  75-NW  SE  84-SW  16-NE  33-SW	rail station found on maps dating from 1904 and 1915 rail station appearing on a map dating from 1915 settled before 1825 around a church at the site PO in operation 1874-1875, 1902-1907, 1914-1917 (smith) PO open 1893-1894, 1906-1914, named for a local miller, John T. Dixon (Harris) (Smith) established in 1876 and discontinued in 1893 (smith) PO established in 1891 and closed the following year, later Astoreth (smith) found on a map dating from 1874 once site of Fort Crawford, incorporated in 1918, PO established in 1940 (Smith) variant for Wahl in 1904 established and discontinued in 1880 (smith) open from 1871 until 1873 (smith)						
Creston  Damascus  Dixie  Dixonville  Douglasville PO  Downing  Durants  East Brewton  Erie  Escambia PO  Evansville PO  Fannie	89-SW  NE  NE  SE  50-SE  61-NE  75-NW  SE  84-SW  16-NE  33-SW  64-SW	rail station found on maps dating from 1904 and 1915 rail station appearing on a map dating from 1915 settled before 1825 around a church at the site PO in operation 1874-1875, 1902-1907, 1914-1917 (smith) PO open 1893-1894, 1906-1914, named for a local miller, John T. Dixon (Harris) (Smith) established in 1876 and discontinued in 1893 (smith) PO established in 1891 and closed the following year, later Astoreth (smith) found on a map dating from 1874 once site of Fort Crawford, incorporated in 1918, PO established in 1940 (smith) variant for Wahl in 1904 established and discontinued in 1880 (smith) open from 1871 until 1873 (smith) PO in operation 1890-1917 (smith)						
Creston  Damascus  Dixie  Dixonville  Douglasville PO  Downing  Durants  East Brewton  Erie  Escambia PO  Evansville PO  Fannie  Fillmore	89-SW NE NE SE 50-SE 61-NE 75-NW SE 84-SW 16-NE 33-SW 64-SW 36-SW	rail station found on maps dating from 1904 and 1915 rail station appearing on a map dating from 1915 settled before 1825 around a church at the site PO in operation 1874-1875, 1902-1907, 1914-1917 (Smith) PO open 1893-1894, 1906-1914, named for a local miller, John T. Dixon (Harris) (Smith) established in 1876 and discontinued in 1893 (Smith) PO established in 1891 and closed the following year, later Astoreth (Smith) found on a map dating from 1874 once site of Fort Crawford, incorporated in 1918, PO established in 1940 (Smith) variant for Wahl in 1904 established and discontinued in 1880 (Smith) open from 1871 until 1873 (Smith) PO in operation 1890-1917 (Smith) for President Millard Fillmore, PO 1851-1852 and 1905-1907 (Owen) (Smith)						
Creston Damascus Dixie Dixonville Douglasville PO Downing Durants East Brewton Erie Escambia PO Evansville PO Fannie Fillmore Fishpond	89-SW  NE  NE  SE  50-SE  61-NE  75-NW  SE  84-SW  16-NE  33-SW  64-SW	rail station found on maps dating from 1904 and 1915 rail station appearing on a map dating from 1915 settled before 1825 around a church at the site PO in operation 1874-1875, 1902-1907, 1914-1917 (smith) PO open 1893-1894, 1906-1914, named for a local miller, John T. Dixon (Harris) (Smith) established in 1876 and discontinued in 1893 (smith) PO established in 1891 and closed the following year, later Astoreth (smith) found on a map dating from 1874 once site of Fort Crawford, incorporated in 1918, PO established in 1940 (smith) variant for Wahl in 1904 established and discontinued in 1880 (smith) open from 1871 until 1873 (smith) PO in operation 1890-1917 (smith)						
Creston  Damascus  Dixie  Dixonville  Douglasville PO  Downing  Durants  East Brewton  Erie  Escambia PO  Evansville PO  Fannie  Fillmore	89-SW	rail station found on maps dating from 1904 and 1915 rail station appearing on a map dating from 1915 settled before 1825 around a church at the site PO in operation 1874-1875, 1902-1907, 1914-1917 (Smith) PO open 1893-1894, 1906-1914, named for a local miller, John T. Dixon (Harris) (Smith) established in 1876 and discontinued in 1893 (Smith) PO established in 1891 and closed the following year, later Astoreth (Smith) found on a map dating from 1874 once site of Fort Crawford, incorporated in 1918, PO established in 1940 (Smith) variant for Wahl in 1904 established and discontinued in 1880 (Smith) open from 1871 until 1873 (Smith) PO in operation 1890-1917 (Smith) for President Millard Fillmore, PO 1851-1852 and 1905-1907 (Owen) (Smith) PO established in 1906 and discontinued in 1910 (Smith) in operation 1880-1882 (Smith)						
Creston Damascus Dixie Dixonville Douglasville PO Downing Durants East Brewton Erie Escambia PO Evansville PO Fannie Fillmore Fishpond	89-SW  NE  NE  SE  50-SE  61-NE  75-NW  SE  84-SW  16-NE  33-SW  64-SW  NE	rail station found on maps dating from 1904 and 1915 rail station appearing on a map dating from 1915 settled before 1825 around a church at the site PO in operation 1874-1875, 1902-1907, 1914-1917 (Smith) PO open 1893-1894, 1906-1914, named for a local miller, John T. Dixon (Harris) (Smith) established in 1876 and discontinued in 1893 (Smith) PO established in 1891 and closed the following year, later Astoreth (Smith) found on a map dating from 1874 once site of Fort Crawford, incorporated in 1918, PO established in 1940 (Smith) variant for Wahl in 1904 established and discontinued in 1880 (Smith) open from 1871 until 1873 (Smith) PO in operation 1890-1917 (Smith) for President Millard Fillmore, PO 1851-1852 and 1905-1907 (Owen) (Smith) PO established in 1906 and discontinued in 1910 (Smith)						
Creston Damascus Dixie Dixonville Douglasville PO Downing Durants East Brewton Erie Escambia PO Evansville PO Fannie Fillmore Fishpond Fleta PO	89-SW	rail station found on maps dating from 1904 and 1915 rail station appearing on a map dating from 1915 settled before 1825 around a church at the site PO in operation 1874-1875, 1902-1907, 1914-1917 (Smith) PO open 1893-1894, 1906-1914, named for a local miller, John T. Dixon (Harris) (Smith) established in 1876 and discontinued in 1893 (Smith) PO established in 1891 and closed the following year, later Astoreth (Smith) found on a map dating from 1874 once site of Fort Crawford, incorporated in 1918, PO established in 1940 (Smith) variant for Wahl in 1904 established and discontinued in 1880 (Smith) open from 1871 until 1873 (Smith) PO in operation 1890-1917 (Smith) for President Millard Fillmore, PO 1851-1852 and 1905-1907 (Owen) (Smith) PO established in 1906 and discontinued in 1910 (Smith) in operation 1880-1882 (Smith)						
Creston Damascus Dixie Dixonville Douglasville PO Downing Durants East Brewton Erie Escambia PO Evansville PO Fannie Fillmore Fishpond Fleta PO Flomaton	89-SW	rail station found on maps dating from 1904 and 1915 rail station appearing on a map dating from 1915 settled before 1825 around a church at the site PO in operation 1874-1875, 1902-1907, 1914-1917 (smith) PO open 1893-1894, 1906-1914, named for a local miller, John T. Dixon (Harris) (Smith) established in 1876 and discontinued in 1893 (smith) PO established in 1891 and closed the following year, later Astoreth (smith) found on a map dating from 1874 once site of Fort Crawford, incorporated in 1918, PO established in 1940 (smith) variant for Wahl in 1904 established and discontinued in 1880 (smith) open from 1871 until 1873 (smith) PO in operation 1890-1917 (smith) for President Millard Fillmore, PO 1851-1852 and 1905-1907 (owen) (smith) PO established in 1906 and discontinued in 1910 (smith) in operation 1880-1882 (smith) PO established in 1884, incorporated in 1908, first known as Pensacola Junction (Owen) (smith) variant for Wallace before 1880 (Foscue) operated by Thomas M. Floyd (EHQ)						
Creston Damascus Dixie Dixonville Douglasville PO Downing Durants East Brewton Erie Escambia PO Evansville PO Fannie Fillmore Fishpond Fleta PO Flomaton Florence	89-SW  NE  NE  SE  50-SE  61-NE  75-NW  SE  84-SW  16-NE  33-SW  64-SW  NE  10-NW  SW  62-NW  69-SE  47-SE	rail station found on maps dating from 1904 and 1915 rail station appearing on a map dating from 1915 settled before 1825 around a church at the site PO in operation 1874-1875, 1902-1907, 1914-1917 (Smith) PO open 1893-1894, 1906-1914, named for a local miller, John T. Dixon (Harris) (Smith) established in 1876 and discontinued in 1893 (smith) PO established in 1891 and closed the following year, later Astoreth (Smith) found on a map dating from 1874 once site of Fort Crawford, incorporated in 1918, PO established in 1940 (Smith) variant for Wahl in 1904 established and discontinued in 1880 (smith) open from 1871 until 1873 (smith) PO in operation 1890-1917 (smith) for President Millard Fillmore, PO 1851-1852 and 1905-1907 (owen) (Smith) PO established in 1906 and discontinued in 1910 (Smith) in operation 1880-1882 (smith) PO established in 1884, incorporated in 1908, first known as Pensacola Junction (Owen) (Smith) variant for Wallace before 1880 (Foscue) operated by Thomas M. Floyd (EHQ) established in 1815 for the Jackson campaign, PO open 1822-1827, 1852-60 (Harris2) (Smith)						
Creston Damascus Dixie Dixonville Douglasville PO Downing Durants East Brewton Erie Escambia PO Evansville PO Fannie Fillmore Fishpond Fleta PO Flomaton Florence Floyd Mill	89-SW NE NE SE 50-SE 61-NE 75-NW SE 84-SW 16-NE 33-SW 64-SW NE 10-NW SW 62-NW 69-SE	rail station found on maps dating from 1904 and 1915 rail station appearing on a map dating from 1915 settled before 1825 around a church at the site PO in operation 1874-1875, 1902-1907, 1914-1917 (smith) PO open 1893-1894, 1906-1914, named for a local miller, John T. Dixon (Harris) (Smith) established in 1876 and discontinued in 1893 (smith) PO established in 1891 and closed the following year, later Astoreth (Smith) found on a map dating from 1874 once site of Fort Crawford, incorporated in 1918, PO established in 1940 (smith) variant for Wahl in 1904 established and discontinued in 1880 (smith) open from 1871 until 1873 (smith) PO in operation 1890-1917 (smith) for President Millard Fillmore, PO 1851-1852 and 1905-1907 (owen) (Smith) PO established in 1906 and discontinued in 1910 (smith) in operation 1880-1882 (smith) PO established in 1884, incorporated in 1908, first known as Pensacola Junction (Owen) (Smith) variant for Wallace before 1880 (Foscue) operated by Thomas M. Floyd (EHQ)						

Current or <b>Historic</b> Place	Locale	Remarks							
Freemanville		settled by homesteading African Americans in the early 1840s, PO 1908-1955 (Foscue) (Smith)							
		rail station found on a map dating from 1908							
Fuller									
Good Way PO		in operation 1875-1878 (Smith)							
Grab Mill		a second mill operated by T. R. Miller (EHQ)							
Gravel Switch		also found as Gravel Pit on maps from 1892-1908							
Hammac PO		variant for Foshee, PO established in 1891 and closed in 1914 (Foscue) (Smith)							
Hanberry		a cemetery remains with interments from 1888 to the present (Remington)							
Harold Mill		found on maps dating from 1913-1930							
Henley Bridge		found on a map dating from 1913-1930							
Henley Roberts	SE	munity around a school found on a map dating from 1955							
Herrington PO		ed for Jesse Herrington who built a resort hotel here, PO 1893-1909 (Harris) (Smith)							
Hilberta		ears on a map dating from 1929							
Hoomesville	24-NE	a cemetery remains with interments dating from 1846 to the present (Remington)							
Huxford	NW	also known as Weatherford in 1895 and Local until 1928 with the est. of Huxford PO (Harris) (Smith)							
Huxfords Still	14-NW	found on a map dating from 1937							
Jack Springs	NW	PO opened and discontinued in 1879 (Smith)							
Jonesville	3-NW	also known as Vickery in 1914							
Jordan	86-NW	rail station found on a map dating from 1915							
Journagan and McLeans Mill	34-SW	found on a map dating from 1856							
Keego	SE	established in the 1890's (Foscue)							
Kirkland	NE	also spelled Kirklin, founded in 1836, PO open 1883-1916 (Foscue) (Smith)							
Little River	74-NW	found on a map dating from 1896							
Little Rock	SW	also known as Ridgeway							
Local	2-NW	variant for Huxford, PO in operation 1903-1928 (Smith)							
Louis Station PO		o spelled Lewis Station, PO in operation 1859-1885 (Smith)							
Macauleys Bridge		and on a map dating from 1865, variant for McGowin							
Magnolia		variant for Stanleys Crossroads (Foscue)							
Malta	SW	first appears on a map dating from 1937							
Marietta	_	ill appears on the current USGS 7.5 minute quadrangle map							
Marka PO		operation 1912-1914 (Smith)							
Martins Station		found on maps prior to 1889 as One Hundred Mile Siding							
Martinville	SW	community around a school found on a map dating from 1937							
Mason		PO in operation 1880-1917 (Smith)							
Mattie PO		established in 1888 and closed in 1894 (Smith)							
Mayo Toll Bridge		found on a map dating from1865							
McCall	SW	community around a school found on a map dating from 1955							
McCullough		PO in operation 1914-1989, named for Warren Hill McCullough (Foscue) (Smith)							
		found on a map dated 1913, found as McGowan Bridge on a 1930 map							
McGowin		1 7							
Mendenhall Mill		the first commercial sawmill in the county (EHQ)							
Miles		rail station which appears on maps dating from 1866 to 1915							
Millers Mill		the first of T. R. Miller's two mills in the county (EHQ)							
Miriamville		variant for Wallace 1880-1881 (Foscue)							
Mortimer PO		in operation 1900-1919 (smith)							
Mozelle PO		in operation 1904-1906 (Smith)							
Mt. Gillis		found on a map dating from 1937							
Natansville PO		also spelled Nathansville, PO open 1838-1846, 1849-1866 (Smith)							
New Grove		community around a church and school found on a map dating from 1937							
Newport	45-SE	variant for Brewton, Newport PO open 1860-1866 (Smith)							
Niger PO		in operation 1901-1903 (Smith)							
Nokomis	SW	also known as Wilson, PO open 1900-1954 (TPT) (Smith)							
One Hundred Mile Siding	60-NE	appears on maps from 1881-1889, later known as Martins Station							
Osaka	SW	also known as Berrylum to the mid 1950's							
Owensville PO	12-NW	in operation 1878-1886 (Smith)							
Parker Bridge	67-SE	found on maps dating from 1865-1930							
Parker Springs	SE	named for a local family who owned mineral springs at site (Foscue)							

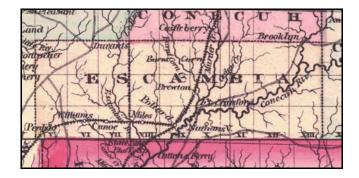
Current or <b>Historic</b> Place	Locale	Remarks						
Pea Ridge	SE	irst appears on the 1984 edition of the county highway map						
Pensacola Junction	57-SW	variant for Flomaton before 1884						
Pilgrims Rest	46-SE	found on a map dating from 1865						
Pineview	SW	community around a school found on a map dating from 1937						
Pleasant Hill	SW	community around a church found on a map dating from 1913						
Poarch	SW	PO established in 1905 and closed in 1918 (Smith)						
Pollard	SW	pen 1865-1972, first county seat 1868-80, Incorporated in 1895 (Foscue) (Smith)						
Ralyea	82-NW	ears on a map dating from 1929						
Reutersville	57-SW	variant for Flomaton in 1871 with PO briefly open (Smith)						
Ridgeway	32-SW	iant for Little Rock, PO in operation 1903-1910 (Smith)						
Riverview	SE	incorporated in 1964 (Heritage 27)						
Roberts	SE	PO in operation 1884-1916 (Smith)						
Robinson PO	9-NW	in operation 1878-79 (Smith)						
Robinsonville	SW	named for local family, PO established in 1904 and closed in 1916 (Foscue) (Smith)						
Rock Creek	SE	first appears on the 1955 edition of the county highway map						
Rock Hill	SE	first appears on the 1952 edition of the county highway map						
Sardine	NW	PO in operation 1898-1900, 1902-1916 (Smith)						
Sizemore	78-SW	appears on maps dating from 1912 to 1920						
Sky PO	42-SE	in operation 1881-1883 (Smith)						
Spring Hill	SE	first appears on the 1984 edition of the county highway map						
Stanleys Crossroads	NW	st called Sardine, then Magnolia, renamed Stanley's Crossroads in 1900 (Foscue)						
Steadham PO	6-NW	operation 1884-1915 (Smith)						
Steadham Station	85-NE	riant for McCullough in the 1890's						
Stewart	8-NW	und on a map dating from 1913						
Still PO	20-NE	in operation 1898-1905 (Smith)						
Sullivan Mill	55-SW	found on maps dating from 1892-1896						
Sullivan PO	29-SW	established in 1889 and closed in 1898 (Smith)						
Teddy	NE	PO in operation 1900-1917, named for Theodore Roosevelt (Smith) (Heritage 27)						
Travis	40-SE	a cemetery remains with interments dated from 1882 to the present (Remington)						
Travis Toll Bridge	43-SE	found on a map dating from 1865						
Vickery PO	3-NW	established and discontinued in 1900, also known as Jonesville in 1914 (Smith)						
Volga PO	26-NE	in operation 1903-1904 (Smith)						
Wahl	SW	also known as Erie in 1904						
Walkens	88-SW	rail station appearing on a map dating from 1915						
Wallace	NW	first Florence, then Miriamville in 1880, Wallace PO operational 1881-1953 (Foscue) (Smith)						
Wawbeek	SW	PO in operation 1901-1914 (Smith)						
Weatherford	2-NW	variant for Huxford in 1892-1900						
Welka	SW	first appears on maps dating from 1912						
Whiting	57-SW	variant for Flomaton, Whiting PO open 1870-1884 (Foscue) (Smith)						
Whittey PO	53-SE	in operation 1916-1919 (Smith)						
Williams Station	31-SW	variant for Atmore before 1895, PO in operation 1871-1895 (Foscue) (Smith)						
Wilson	30-SW	variant for Nokomis before 1900, Wilson PO open 1877-1900 (Smith)						

## **Numerical Listing of Historical Places**

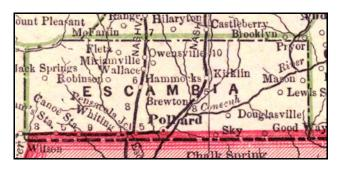
1	Mortimer PO	19	Carey and Stallworth Mill	39	Natansville PO	57	Whiting	75	Durants
2	Weatherford	20	Still PO	40	Travis	58	Miles	76	Camp G
2	Local	21	Bethea PO	41	Mozelle PO	59	Blockers	77	Alexander
3	Vickery PO	22	Marka PO	42	Sky PO	60	One Hundred Mile Siding	78	Sizemore
3	Jonesville	23	Bush Still	43	Travis Toll Bridge	60	Martins Station	79	Balentine
4	Ceylon PO	24	Hoomesville	44	Alco	61	Astoreth	80	Gravel Switch
5	Concord	25	McGowin	45	Crossroads	61	Downing	81	Craveys
6	Steadham PO	25	Macauleys Bridge	45	Newport	62	Florence	82	Raylea
7	Conley	26	Volga PO	46	Pilgrims Rest	62	Miriamville	83	Burnt Corn
8	Stewart	27	Mason	47	Fort Crawford	63	Magnolia	84	Erie
9	Robinson PO	28	Carney	48	Harold Mill	64	Fannie	85	Steadham Station
10	Fleta PO	29	Sullivan PO	49	Mayo Toll Bridge	65	Mt. Gillis	86	Jordan
11	Mattie PO	30	Wilson	50	Douglasville PO	66	Henley Bridge	87	Brock
12	Owensville PO	31	Williams Station	51	Niger PO	67	Parker Bridge	88	Walkens
13	Hanberry	32	Ridgeway	52	Louis Station PO	68	Blackshers Mill	89	Creston
14	Huxfords Still	33	Evansville PO	53	Whittey PO	69	Floyd Mill	90	Acty
15	New Grove	34	Journagan & McLeans Mill	54	Good Way PO	70	Mendenhall Mill	91	Argos
16	Escambia PO	35	Berrylum	55	Sullivan Mill	71	Grab Mill	92	Bradley Still Quarters
17	Ashley and Jays Watermill	36	Fillmore	56	Hilberta	72	Franklin Mill	93	Fuller
17	Cedar Creek Mill	37	Hammac PO	57	Pensacola Junction	73	Millers Mill		
18	Marietta	38	Herrington PO	57	Reutersville	74	Little River		

## U.S. Census of Population by Decade

Towns	2000	1990	1980	1970	1960	1950	1940	1930	1920	1910	1900	1890	1880
Alco												249	
Atmore	7,676	8,046	8,789	8,293	8,173	5,720	3,200	3,035	1,775	1,060			,
Brewton	5,498	5,885	6,680	6,747	6,309	5,146	3,223	2,818	2,682	2,185	1,382	1,115	
East Brewton	2,496	2,579	3,012	2,336	2,511	2,173	1,340	1,002	826				
Flomaton	1,588	1,811	1,882	1,584	1,454	1,036	837	915	724	539			
Pollard	120	100	144	86	210	271	339	304	631	599	267	389	374
Riverview	99	90	132	110				-					



Taintor Brothers & Merrill, 1870

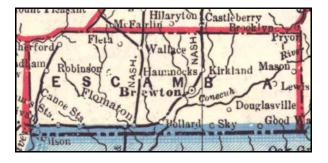


Brewton

Brown Spring

Robrison Wallace Cowenistile

Hudgins & Company, 1882



G.F. Cram, 1885

People's Publishing, 1889